U.S. Department of Energy Report 2002 LANL Radionuclide Air Emissions

Site Name: Los Alamos National Laboratory
Location: County of Los Alamos, New Mexico

Operations Office Information:

Office: Los Alamos Site Operations

Address: U.S. Department of Energy

Los Alamos Site Operations Los Alamos, NM 87544

Contact: Joseph C. Vozella Phone: (505) 665-6351

Site Information:

Operator: University of California

Address: Los Alamos National Laboratory

PO Box 1663

Los Alamos, NM 87545

Contact: Jean M. Dewart **Phone:** (505) 665-8855

Compliance Assessment:

2002 **EDE:** 1.69 mrem

UNCLASSIFIED

Preface

Amendments to the Clean Air Act, which added radionuclides to the National Emissions Standards for Hazardous Air Pollutants (NESHAPs), went into effect in 1990. Specifically, a new subsection (H) of 40 CFR 61 established an annual limit on the impact to the public attributable to emissions of radionuclides from U.S. Department of Energy (DOE) Facilities, such as the Los Alamos National Laboratory (LANL). As part of the new NESHAP regulations, LANL must also submit an annual report to the U.S. Environmental Protection Agency (EPA) headquarters and the regional office in Dallas by June 30. This report includes results of monitoring at LANL and the dose calculations for the calendar year (CY) 2002.

Executive Summary

Presented is the LANL-wide certified report regarding radioactive effluents released into the air by LANL in 2002. This information is required under the Clean Air Act and is being reported to the U.S. EPA. The highest effective dose equivalent (EDE) to an off-site member of the public was calculated using procedures specified by the U.S. EPA and described in this report. The "Rad-NESHAPs" section of LANL's Meteorology and Air Quality Group (MAQ) prepared this report.

To comply with the Radionuclide-NESHAP regulation, LANL monitors radionuclide emissions at 30 release points or stacks. Also, the Air Quality group uses a network of air samplers around LANL to monitor airborne levels of radionuclides. In addition, LANL maintains and operates meteorological monitoring systems.

The highest EDE to any member of the public at any off-site location where there is a residence, school, business office, for CY 2002, was 1.69 mrem. This location was a business office located at 2470 East Gate Drive, on the northeastern boundary of LANL. The majority of this dose is due to air-borne effluents from a linear particle accelerator located at the Los Alamos Neutron Science Center (LANSCE) near the northeastern boundary of LANL. Doses reported to the U.S. EPA for the past seven years are shown in Table i. The U.S. EPA annual dose limit is 10 mrem.

In 2002, LANSCE operated in the same configuration as 2001, with beam operation to the "1L Target" and the Lujan Neutron Scattering Center. In late 2002, a small scale delay-line was installed at the "1L Target." As a result, total emissions from the exhaust stack for Building #7 at LANSCE decreased in 2002 (Figure i). The facility operated with the "beam on" from May to December of 2002. In previous years, emissions from LANSCE have contributed to over 90% of the total off-site dose. In 2002, the contribution was about 81% of the total value. Future emissions from LANSCE are expected to remain near the CY 2002 level.

Table i. Eight Year Summary of NESHAPs Dose Assessment for LANL

| Year | EDE (mrem) | Highest EDE location |
|------|------------|------------------------|
| 1995 | 5.05 | 2470 East Gate Dr |
| 1996 | 1.93 | 2470 East Gate Dr |
| 1997 | 3.51 | 2470 East Gate Dr |
| 1998 | 1.72 | 2470 East Gate Dr |
| 1999 | 0.32 | County Landfill Office |
| 2000 | 0.64 | 2470 East Gate Dr |
| 2001 | 1.84 | 2470 East Gate Dr |
| 2002 | 1.69 | 2470 East Gate Dr |

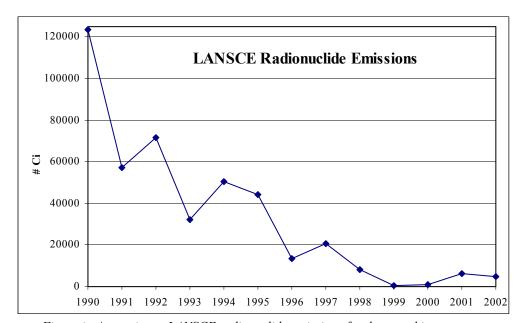


Figure i. Approximate LANSCE radionuclide emissions for the past thirteen years.

2002 Events

Just prior to 2002, the MAQ Group identified the need for a new air-sampling site for the compliance network. Consequently, a new sampler #68, was added at the entrance to the Airport Road. Results from this new sampling location are included with this report

Six new procedures were developed and finalized during the first quarter of 2002. Also, a revision of the Rad-NESHAP Quality Assurance Project Plan was initiated to incorporate changes to the EPA's Rad-NESHAP regulations, which went into effect in January 2003. The new regulations incorporate the new ANSI standard for stack sampling (ANSI N13.1-1999). LANL's QA plan

serves as a tool to describe all the tasks required and performed for Rad-NESHAP compliance; the new revision should be finalized in late May 2003.

The third external audit of LANL's Rad-NESHAPs project began in June of 2002. The audit was conducted by the Radiological Assessments Corporation and was monitored by both the Institute for Energy and Environmental Research and the Concerned Citizens for Nuclear Safety. The final audit report was issued in October; the report stated that LANL was in compliance with EPA's NESHAPs standards.

The dismantling and demolition of a tritium facility, located at TA-33, was initiated during 2002. Stack monitoring was conducted as long as feasibly possible while the work was ongoing. These monitoring results are provided along with the other stack monitoring results given in this report.

Another old tritium facility, TA-41-4, had the remainder of its tritium inventory removed in June 2002. The MAQ continued to monitor the facility for about six months and then shut down the stack sampler in December 2002. The facility's continued off-gassing will be insignificant and continued monitoring is not warranted. However, this facility will continue to be tracked as part of LANL's non-monitored stacks program.

A presentation on the new database used for the Rad-NESHAP's Radioactive Materials Usage Survey was given at the 47th Annual meeting of the Health Physics Society. The Usage Survey serves an important role in documenting the potential emissions from facilities handling radioactive materials at LANL. The database allows for the rapid and accurate evaluation of potential EDE from these facilities.

Late in the year, members of the Rad-NESHAPs team visited the regional office of the EPA.

Ongoing work and incorporation of the new ANSI standard regarding the stack sampling requirements were discussed with EPA representatives. The new standards impose inspection and maintenance requirements on monitored stacks, and establish design requirements for sampling systems at new or modified facilities.

This report contains two major divisions. The first division primarily describes the "Rad-NESHAP" program and compliance activities at LANL and is organized into five sections. The second division consists mainly of data tables required for reporting purposes; in this section, Table 14 provides doses calculated at various public locations around LANL. Table 15 summarizes the different LANL contributions to the total highest dose for CY 2002.

Section I. Facility Information

61.94(b)(1) Name and Location of Facility

Los Alamos National Laboratory (LANL or the Laboratory) and the associated residential areas of Los Alamos and White Rock are located in Los Alamos County, in north-central New Mexico, approximately 100 km (60 mi.) north-northeast of Albuquerque and 40 km (25 mi.) northwest of Santa Fe (Figure 1).

61.94(b)(2) List of Radioactive Materials Used at LANL

Since the Laboratory's inception in 1943, its primary mission has been nuclear weapons research and development. Programs include weapons development, nonproliferation, magnetic and inertial fusion, nuclear fission, nuclear safeguards and security, and laser isotope separation. There is also basic research in the areas of physics, chemistry, and engineering, and in biology that complements and draws upon basic research in the physical sciences.

The primary facilities involved in the emissions of radioactivity are outlined in this section. The facility locations are designated by technical area (TA) and building. For example, the facility designation TA-3-29 is Building 29 at Technical Area 3 (see Figure 2 showing the technical areas at LANL). Potential radionuclide release points are listed in several tables that follow. Some of the sources described below are characterized as non-point. Beginning in 1995, air sampling results from LANL's air sampling network (AIRNET) were used, with EPA approval, to calculate off-site impacts resulting from diffuse and fugitive emissions of radioactive particles and tritium oxide from non-point sources.

Radioactive materials used at LANL include weapons-grade plutonium, heat-source plutonium, enriched uranium, depleted uranium, and tritium. Also, a variety of materials are generated through the process of activation; consequent emissions occur as gaseous mixed activation products (GMAP) and other activation products occur in particulate and vapor form (P/VAP).

The radionuclides emitted from point sources at LANL in CY 2002 are listed in the subsequent tables. Tritium is released as tritium oxide and elemental tritium. Plutonium contains traces of ²⁴¹Am, a transformation product of ²⁴¹Pu. Some of the uranium emissions are from open-air explosive tests involving depleted uranium. GMAP emissions include ⁴¹Ar, ¹¹C, ¹³N, ¹⁶N, ¹⁴O, and ¹⁵O. Various radionuclides such as ¹⁹³Hg, ¹⁹⁷Hg, ⁶⁸Ge, and ⁶⁸Ga make up the majority of the P/VAP emissions.

61.94(b)(3) Handling and Processing of Radioactive Materials at LANL Technical Areas

Additional descriptions of LANL technical areas can be found in the annual environmental report for LANL. More thorough descriptions of LANL operations can be found in the annual yearbooks published by LANL's Site-Wide Issues Program Office, the most recent being published in 2001.¹

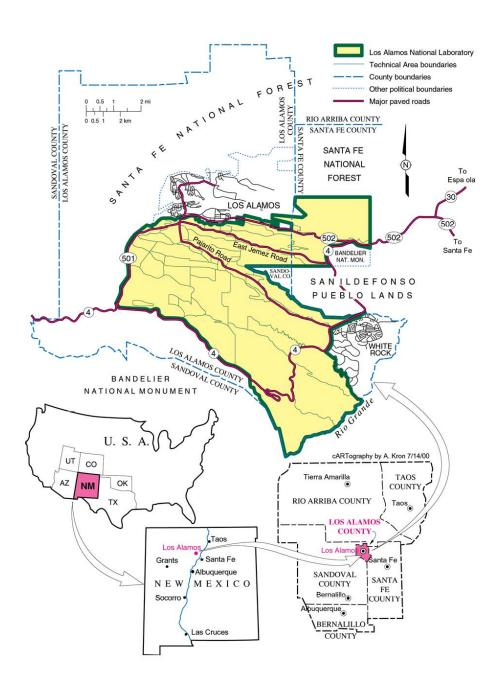


Figure 1. Location of Los Alamos National Laboratory.

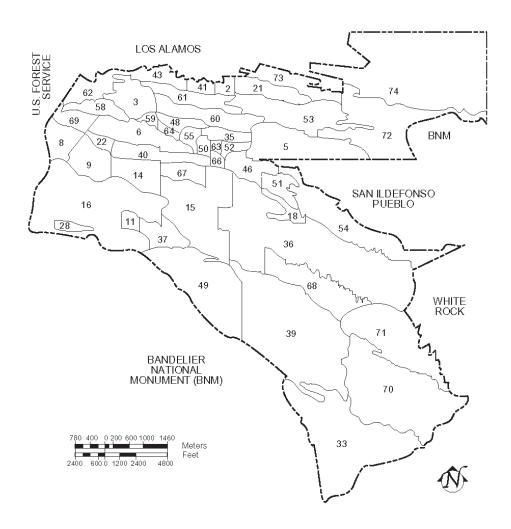


Figure 2. Los Alamos National Laboratory technical areas by number.

The primary facilities responsible for radiological airborne emissions are as follows.

TA-3-29: The Chemistry and Metallurgy Research (CMR) facility conducts chemical and metallurgical research. The principal radionuclides used are isotopes of plutonium as well as other actinides. There are a variety of activities involving plutonium and uranium which support many LANL and other DOE programs conducted primarily at other facilities.

TA-3-66: This building and three other main buildings are used for a variety of nuclear materials work, primarily for dealing with metallic and ceramic items, including depleted uranium.

TA-3-102: This machine shop is used for the metalworking of radioactive materials, primarily depleted uranium.

TA-3-1698: This relatively new two-story building is designated as the Materials Science Laboratory. The building was designed to accommodate a wide variety of chemicals used in small amounts that are typical of many university and industrial labs conducting research in materials science.

TA-15-PHERMEX and TA-36: These facilities conduct open-air explosive tests involving depleted uranium and weapons development testing.

TA-15-312-DARHT: This new facility conducts high-explosive-driven experiments to investigate weapons functions and behavior during nonnuclear tests using advanced radiography.

TA-16-205-WETF: This facility is located in Buildings 205 and 205A in the southeast section of TA-16. Building 205 was specifically designed and built to process tritium safely and to meet user needs and specifications. The operations at WETF are divided into two categories: tritium processing and activities that support tritium processing. Examples of tritium-processing operations include the repackaging of tritium into smaller quantities and the packaging of tritium and other gases to user-specified pressures. Other operations include reacting tritium with other materials to form compounds and analyzing the effects of tritium.

TA-21: Many of the facilities at this decommissioned radiochemistry site are undergoing decontamination and demolition (D&D). Some of these operations may contribute to diffuse emissions of uranium and plutonium into the air. The DP West area has been in the D&D program since 1992; six buildings have been demolished.

TA-21-155, and **TA-21-209:** These facilities, located in the DP East area, previously conducted operations involving tritium. Programs included the testing of tritium-control systems for the nuclear fusion program (TA-21-155), the preparation of targets containing tritium for laser-fusion research, and the handling of tritium for defense programs. Building 155 is being prepared for D&D in the near future. Tritium recovery operations from old equipment are being conducted at TA-21-209.

TA-18: This nuclear facility studies the behavior of nuclear materials using critical assemblies. Some of the assemblies are used as a source of fission neutrons for experimental purposes, resulting in a diffuse source of ⁴¹Ar emissions.

TA-33-86: An old, high-pressure, tritium-handling facility located here was phased out and dismantled in 2002. Also, an intelligence technology group and the National Radio Astronomy Observatory's Very Long Baseline Array Telescope are located at this site.

TA-41-4: This building was formerly used as a tritium-handling facility. The tritium sources were removed in 2002. Emissions primarily result from residual tritium contamination and cleanup operations.

TA-48-1: The principal activities carried out in this facility are radiochemical separations supporting the medical radioisotope production program, the Yucca Mountain program, nuclear chemistry experiments, and geochemical and environmental research. These separations involve nCi to Ci (hot cell) amounts of radioactive materials and use a wide range of analytical chemical separation techniques, such as ion exchange, solvent extraction, mass spectroscopy, plasma emission spectroscopy, and ion chromatography.

TA-50-1: This waste management site consists of a industrial low-level (radioactive) liquid waste treatment plant. There is a wastewater outfall from TA-50-1 that may result in a diffuse source of airborne tritium.

TA-50-37: This controlled air incinerator was decommissioned in 1996 and is no longer active. It has been remodeled to house the Radioactive Materials Research Operations Demonstration (RAMROD) project.

TA-50-69: This waste management site consists of a waste characterization, reduction, and repackaging facility.

TA-53: This technical area houses the Los Alamos Neutron Science Center (LANSCE), a linear particle accelerator complex. The accelerator is used to conduct research in stockpile stewardship, radiobiology, materials science, and isotope production, among other areas. LANSCE consists of the Manuel Lujan Neutron Scattering Center, the Proton Storage Ring, the Weapons Neutron Research facilities, the Proton Radiography facility, and the high-intensity beam line (Line A).

The facility accelerates protons and H⁻ ions to an energy of 800 MeV into target materials such as graphite and tungsten to produce neutrons and other subatomic particles. The design current of the accelerator is approximately 1000 microamperes. The primary high-intensity beam line (Line A) and medical isotope production facility did not operate in 2002. Medium (100 microamp) intensity beam operations to the Proton Storage Ring (PSR) and the Manuel Lujan Neutron Scattering Center were conducted from May to December of 2002. Lowintensity beam (up to 10 microamps) operations to the PSR, the Weapons Neutron Research facility, and the Proton Radiography facility were conducted throughout the same period.

Airborne radioactive emissions result from proton beams and secondary particles passing through and activating air in target cells, beam stop, and surrounding areas, or activating water used in target cooling systems. The majority of the emissions are short-lived activation products such as 11 C, 13 N, and 15 O. Most of the activated air is vented through the main stacks; however, a fraction of the activated air becomes a fugitive emission from the target areas. In addition, there are three wastewater lagoons at TA-53 that used to receive radioactive liquid effluents from the accelerator; however, none of these received wastewater in 2002, and the old lagoons are being cleaned up. Two new solar evaporative basins were constructed and began operation in 1999 to evaporate

wastewater from the accelerator. Evaporation of water from these facilities can result in a diffuse source of airborne tritium.

TA-54: This waste management site consists of active and inactive shallow land burial sites for solid waste and is the primary storage area for mixed and transuranic radioactive waste. Area G at TA-54 is a known source of diffuse emissions of tritium vapor. Resuspension of soil contaminated with low levels of plutonium/americium has also created a diffuse source. Shipments of transuranic waste for disposal at the Waste Isolation Pilot Plant began in 1999 and continued on into 2002.

TA-55-4: As discussed in the *Site-Wide Environmental Impact Statement for Continued Operation of the Los Alamos National Laboratory*, this facility is slated for a plutonium pit production mission while it continues its traditional role of housing research-and-development applications in chemical and metallurgical processes for recovering, purifying, and converting plutonium and other actinides.² A wide range of activities (e.g. the heating, dissolution, forming, welding, etc., of special nuclear materials) is also conducted. Additional activities include the means to safely ship, receive, handle, and store nuclear materials, and manage wastes and residues from TA-55.

Section II. Air Emissions Data

61.94(b)(4) Point Sources

Monitored and unmonitored exhaust stacks or point sources at LANL are listed in Table 1. The point sources are identified using an eight-digit identification number for each exhaust stack (ESIDNUM); the first two digits represent the LANL technical area, the next four the building, and the last two digits the stack number. Also listed in Table 1 are type, number, and efficiency of the effluent controls used on the release points. Each stage of the high-efficiency particulate air (HEPA) exhaust filters is tested at least once every 12 months. The performance criteria for HEPA filter systems are a maximum penetration of 5×10^{-4} for one stage and 2.5×10^{-7} for two stages in series, in which penetration equals the concentration of aerosol downstream of the air cleaner divided by concentration upstream.

The distance between each of the 30 monitored point sources and the nearest receptor is provided in Table 2. The nearest receptor can be a residence, school, business, or office. In this report, the nearest receptor is defined as the public receptor most impacted by a given release point; that is, the air dispersion pattern is taken into account to determine the nearest or most critical receptor location. The distance to the nearest farm producing milk is 20 km east of the Laboratory's eastern boundary; the nearest farms producing meat and vegetables adjoin the Laboratory's eastern boundary, about 4 km from the main exhaust stack at LANSCE. More detailed agricultural information can be found in a supplemental LANL report.³ At this time, LANL is not using this site-specific agricultural data in the CAP88 model; preprogrammed or default values for New Mexico are utilized for the number of beef and milk cattle and for agricultural productivity.

In addition to the 30 monitored release points, approximately 40 unmonitored release points in more than 30 LANL buildings are included in Table 1. Under 40 CFR 61.93(b)(4)(i), sampling of these release points is not

required because each release point has a potential effective dose equivalent (EDE) of less than 0.1 mrem/yr at the critical receptor. However, in order to verify that emissions from unmonitored point sources remain low, LANL conducts periodic confirmatory measurements in the form of the Radioactive Materials Usage Survey. The purpose of this survey is to collect and analyze radioactive materials usage and process information for the monitored and unmonitored point sources at LANL.

Guided by Appendix D to 40 CFR 61, we have used data collected from the facilities in conjunction with engineering calculations and other methods to develop conservative emissions estimates from unmonitored point sources. Estimated potential effective dose equivalents (PEDEs) are calculated by modeling these emissions estimates using the EPA-approved CAP88 dose modeling software. A comprehensive survey of all of LANL's monitored and unmonitored point sources is conducted annually or biannually, depending on the magnitude of potential emissions. Results of the 2002 Usage Survey can be found in the report 2002 Radioactive Materials Usage Survey for Point Sources.⁴ The Laboratory has established administrative requirements to evaluate all potential new sources. These requirements are established for the review of new Laboratory activities and projects ensuring that air quality regulatory requirements will be met before the activity or project begins.⁵

Non-point Sources

There are a variety of non-point sources within the 111 km² of land occupied by LANL. Non-point sources can occur as diffuse or large-area sources or as leaks or fugitive emissions from facilities. Examples of non-point sources of airborne radionuclides include surface impoundments, shallow land burial sites, open burn sites, live firing sites, outfalls, container storage areas, unvented buildings, waste-treatment areas, solid waste management units, and tanks. The Laboratory measures the annual average ambient concentrations of important airborne radionuclides (other than activated gases) at a number of potential receptor locations.

Beginning in 1995, LANL began summarizing the potential impacts of non-point sources by analyzing and reporting air concentration measurements collected at ambient air-sampling sites around the Laboratory. Previously, LANL had estimated emissions from the most significant non-point sources and determined the impacts using EPA's dose assessment computer program. The Laboratory and EPA negotiated this new method of assessing non-point sources as part of a Federal Facility Compliance Agreement (FFCA).⁶ Results of the air sampling analysis are provided in Section III of this report. There were no unusual results recorded by the air sampling stations for 2002.

Radionuclide Emissions

Radionuclides released from monitored point sources, along with the annual emissions for each radionuclide, are documented in Table 9. The point sources are identified using an eight-digit identification number for each exhaust stack (ESIDNUM): the first two digits represent the LANL technical area, the next four digits the building and the last two digits the stack number. No detectable emissions is denoted as ND. A map showing the general locations of the facilities continuously monitored for radionuclide emissions is shown in Figure 3.

Figure 3. Locations of facilities with continuously operated stacksampling systems for radionuclide emissions.

This page has been removed for operational security purposes. Please contact ENV-MAQ at (505) 665-8855 for a hard copy of the locations of facilities with continuously operated stack-sampling systems for radionuclide emissions.

Pollution Controls

At Los Alamos National Laboratory the most common type of filtration for emission control purposes is the HEPA filter. HEPA filters are constructed of submicrometer glass fibers that are pressed and glued into a compact, paper-like, pleated media. The media is folded alternately over corrugated separators and mounted into a metal or wood frame in eight standard sizes and airflow capacities. A Type I nuclear- grade HEPA filter is capable of removing 99.97% of 0.3 µm particles at rated airflow. Other types of filters used in ventilation systems are Aerosol 95, RIGA-FLOW 220, and FARR 30/30. These units are typically used as prefilters in HEPA filtration systems. These filters are significantly less efficient than HEPA filters and are typically used for collecting particulate matter larger than 5 µm. The above mentioned filters are only effective for particles. When the contaminant of concern is in the form of a gas, activated charcoal beds can be used. Charcoal beds collect the gas contaminant through an adsorption process in which the gas comes in contact with the charcoal and adheres to the surface of the charcoal. The charcoal can be coated with different types of materials to make the adsorption process more efficient for different types of contaminants. Typically charcoal beds can achieve an efficiency of 98% capture.

Tritium effluent controls are generally composed of a catalytic reactor and a molecular sieve bed (CR/MS). Tritium-contaminated effluent is passed through a catalyst that converts elemental tritium (HT) into tritium oxide (HTO). This HTO is then collected as water on a molecular sieve bed. This process can be repeated until the tritium level is at, or below, the desired level. The effluent is then vented through the stack.

A delay system is used to reduce some of the short-lived radionuclides generated by activation at LANSCE. Emissions from the highest source of activated gas (the off-gas system for the 1L target cooling loops) are directed into a long transport line to hold up the radionuclide gases prior to their emission. This delay system provided a 60% reduction in radionuclide emissions from the 1L target area.

Section III. Dose Assessment

61.94(b)(7) Description of Dose Calculations

Effective dose equivalent (or dose) calculations for point sources, unmonitored point sources, and non-point gaseous activation products from LANSCE and TA-18 were performed with the mainframe CAP88 version of AIRDOS. This procedure included using PREPAR to prepare the input file to AIRDOS and using the DARTAB preprocessor to prepare the dose conversion factor input file for DARTAB. The calculations used dose conversion factors taken from the RADRISK database that was distributed along with the CAP88 programs. Verification of the CAP88 code is performed regularly by running the EPA test cases originally distributed with the mainframe version.

Development of Source Term

Tritium emissions

Tritium emissions from the Laboratory's tritium facilities are measured using a collection device known as a bubbler. This device enables the Laboratory to determine not only the total amount of tritium released but also whether it is in the elemental (HT) or oxide (HTO) form. The bubbler operates by pulling a continuous sample of air from the stack, which is then "bubbled" through three sequential vials containing ethylene glycol. The ethylene glycol collects the water vapor from the sample of air, including any tritium that is part of a water molecule (tritium oxide or HTO). After "bubbling" through these three vials, essentially all the HTO is removed from the air, leaving elemental tritium or HT. The sample, containing the elemental tritium, is then passed through a palladium catalyst that converts the elemental tritium to HTO. The sample is pulled through three additional vials containing ethylene glycol, which collects the newly formed HTO. The amount of HTO and HT is determined by analyzing the ethylene glycol for the presence of tritium using liquid scintillation counting (LSC). Although LANL's measurement device can distinguish the presence of HTO from HT, all emissions of tritium are assumed to be HTO for modeling the offsite dose. Because HTO contributes approximately 20,000 times more dose than an equivalent amount of HT, this is a conservative measure further ensuring that the dose to an off-site receptor is not underestimated.

Tritium emissions from LANSCE do not require monitoring under 40 CFR 61.93(b)(4)(i). The primary source for airborne tritium emissions at LANSCE is activation of water vapor in air and activation and subsequent evaporation of water in the cooling system of beam targets. Because of the low relative contribution of tritium to the off-site dose at LANSCE, formal monitoring for tritium was discontinued after July 2001. However, the tritium emissions for 2002 can be calculated based on the measured rate of generation from 2001. Using these rate-of-generation calculations, the tritium emissions from LANSCE stacks in 2002 were calculated to be about 0.6 Ci from 53000303 and 4.4 Ci from 53000702.

Radioactive particle emissions

Emissions of radioactive particulate matter, generated by operations at facilities such as the Chemistry and Metallurgy Research (CMR) Building and the Plutonium Facility (TA-55), are sampled using a glass-fiber filter. A continuous sample of stack air is pulled through the filter, where small particles of radioactive material are captured. These samples are analyzed weekly using gross alpha/beta counting and gamma spectroscopy to identify any increase in emissions and to identify short-lived radioactive materials. Every six months, LANL composites these samples for subsequent analysis at an off-site Laboratory. These composite samples are analyzed to determine the total activity of materials such as ²³⁴U, ²³⁵U, ²³⁸Pu, ²³⁸Pu, ²³⁹Pu, and ²⁴¹Am. These data are then combined with estimates of sampling losses and stack and sample flows to calculate emissions. For the case of radionuclides that have short-lived daughters, LANL includes these progeny in the source term. For example, the analytical laboratory measures the parent radionuclide ²³⁸U, and its short-lived progeny (²³⁴Th and ^{234m}Pa) are assumed to be in equilibrium with ²³⁸U.

Vapor form emissions

Vapor emissions, generated by LANSCE operations and by hot-cell activities at CMR and TA-48, are sampled using a charcoal filter or canister. A continuous sample of stack air is pulled through a charcoal filter upon which vaporous emissions of radionuclides are adsorbed. The amount and identity of the radionuclide(s) present on the filter are determined through the use of gamma spectroscopy. This information is then used to calculate emissions. Examples of radionuclides of this type include ¹⁹³Hg, ¹⁹⁷Hg, ⁶⁸Ge, ⁶⁸Ga, and ⁸²Br.

Gaseous mixed activation products (GMAP)

GMAP emissions, resulting from activities at LANSCE, are measured using near real-time monitoring data. A sample of stack air is pulled through an ionization chamber that measures the total amount of radioactivity in the sample. Specific radioisotopes are identified through the use of gamma spectroscopy and decay curves. This information is then used to calculate emissions. Radionuclides of this type include ¹¹C, ¹³N, and ¹⁵O.

Summary of input parameters

Effective dose equivalents to potential receptors were calculated for all radioactive air emissions from sampled LANL point sources. Input parameters for these point sources are provided in Table 3. The geographic locations of the release points, given in NM State Plane coordinates, are provided in Table 4. The relationships of receptor locations to the individual release points are provided in Table 5. The nearest receptor location is different for each point source. However, because the majority of the yearly dose has historically been caused by LANSCE emissions, the LANSCE critical receptor location has historically been the maximum dose location for all Laboratory emissions. This location is a business office approximately 800 m north-northeast of the LANSCE stacks. Emissions and doses from LANSCE are calculated on a monthly basis during beam operations to ensure continued compliance with the 10 mrem/yr standard.

Other site-specific parameters and the sources of these data are provided in Table 6. The LANL Meteorology and Air Quality Group (MAQ) operates an on-site network of meteorological monitoring towers. Data gathered by the towers are summarized and formatted for input to the CAP88 program. For 2002, data from four different towers were used for the air-dispersion modeling; the tower data that is most representative of the release point is applied. Copies of the meteorological data files used for the 2002 dose assessment are provided in Table 7.

The MAQ Group also inputs population array data to the CAP88 program. The data file represents a 16-sector polar-type array, with 20 radial distances for each sector. Population arrays are developed for each release point using U.S. Census data, updated with annual projections from the New Mexico Bureau of Business and Economic Research. An example of the population array used for the LANSCE facility is provided in Table 8. For agricultural array input, LANL is currently using the default values in CAP88. Finally, the radionuclide inputs for the point sources monitored in 2002 are provided in Table 9.

Public receptors

Compliance with the annual dose standard is determined by calculating the highest EDE to any member of the public at any off-site point where there is a residence, school, business, or office. Late in the calendar year, a visual tour of the laboratory vicinity was completed to identify new locations inhabited by the public; that is, new off-site public receptors that had not existed in the year previous to this assessment. Some new businesses and residences were noted in the 2002 tour. In this report, the nearest off-site point is defined to be the area of public inhabitation where the highest off-site dose occurs for a given emissions source. For the 2002 compliance assessment, LANL-wide doses were evaluated at the nearest off-site point for each monitored emissions stack, as well as a number of additional key locations.

Starting in CY 2001, LANL began leasing some office buildings and property to parties not directly employed by LANL. One such example is the ICON facility located at TA-46. Another case is the establishment of office and workspace for U.S. Forest Service Personnel to be housed on-site during periods of increased danger from wildfires. In neither case are these personnel determined to be public receptors. Personnel of this type are considered to be subcontractors to DOE, similar to security guards and maintenance workers. These workers must carry a LANL identification badge and pass through a gate controlled for access to LANL/DOE employees and contractors only. This determination in concurrent with the EPA guidance on leased DOE facilities.⁹

Point Source Emissions Modeling

The CAP88 program was used to calculate doses from both the monitored and unmonitored point sources at LANL. The CAP88 program uses on-site meteorological data to calculate atmospheric dispersion and transport of the radioactive effluents. There are a number of radionuclides monitored in LANL effluents that are not included in the dose factor database used by CAP88.⁸ For these radionuclides, such as ¹⁹³Hg, ¹⁹⁷Hg, ⁶⁸Ge, ⁶⁸Ga, ¹⁰C and ¹⁴O, etc., LANL uses the CAP88 code to calculate airborne concentrations. We then apply exposure-to-dose conversion factors from EPA approved sources, such as dose conversation factors from U.S. DOE reports ^{10,11} or EPA's Federal Guidance Reports. ^{12,13} At the LANL-wide maximum dose location for 2002, the total estimated dose arising from emissions of radionuclides not included in the CAP88 library was about 0.03 mrem. This number is included in the total annual dose. The LANL MAQ Group has informed the regional office of the U.S. EPA of the various steps and methods used to calculate the doses from such radionuclides. ¹⁴

LANSCE Fugitive Emission Modeling

Some of the GMAP created at the accelerator target cells migrate into room air and into the environment. These fugitive sources are continuously monitored throughout the beam-operating period. In 2002, approximately 140 Ci of ¹¹C and 6 Ci of ⁴¹Ar were released from LANSCE as fugitive emissions. This source was modeled as an area source using CAP88 and meteorological data coinciding with the LANSCE run cycle. Fugitive effluents were modeled from two areas at LANSCE; additional source information is provided in Table 10.

TA-18 Non-point Emission Modeling

This site consists of a variety of nuclear assemblies that are operated at near-critical conditions. During the near-critical operations, neutrons are generated that, in turn, activate argon atoms in the air surrounding the assembly. Operations conducted in 2002 were evaluated for their potential to create ⁴¹Ar gas. In 2002, approximately 0.2 Ci of ⁴¹Ar was generated, and the dose was evaluated with CAP88. Additional source information is provided in Table 10.

Environmental Data

The net annual average ambient concentration of airborne radionuclides measured at 18 air sampling stations (Figure 4) is calculated by subtracting an appropriate background concentration value. The net concentration at each air sampler is converted to the annual EDE using Table 2 of Appendix E of 40 CFR 61 and applying the valid assumption that each table value is equivalent to 10 mrem/yr from all appropriate exposure pathways (100% occupancy assumed at the respective location). Dose assessment results from each air sampler are given in Table 11. The operational performance and analytical completeness of each air sampler is provided in Table 12.

LANSCE Monthly Assessments

The MAQ group evaluates the dose from short-lived radioactive gases released from LANSCE on a monthly basis. The monthly dose values are evaluated with the actual meteorology for the month and these doses are given in Table 13. The MAQ group also evaluates the annual LANSCE emissions with annual average meteorology and compares the results to the monthly values summed for the calendar year; the values for these two assessments were 1.25 and 1.28 mrem, respectively. The values would not be expected to match, but should show satisfactory agreement between each other.

Highest EDE Determination

A major change to the procedure for determining the highest EDE was necessary for CY 1999 because of significantly reduced emissions from the LANSCE facility. Over the previous nine years, the off-site EDE from LANSCE operations has averaged about 5 mrem. For 1999, the highest off-site EDE from the LANSCE facility was about 0.01 mrem. The highest offsite EDE location for LANSCE effluents is a business office in the East Gate area (2470 East Gate Drive). Because the contribution from LANSCE for 1999 was greatly reduced, the location of the highest off-site dose was not as readily established as had been in the past.

In late 1999, LANL began working on a plan to ensure that the location of the highest public dose could be determined. This plan uses a multi-step approach, and the steps used were presented to the local Citizen's Advisory Board (CAB) for LANL for their review and comment. This approach was approved by the CAB for CY 1999 and has since been used in all subsequent dose assessments. Table 14 shows the sites identified by LANL for the purposes of finding the location of the highest off-site dose. Also shown in the table is the AIRNET sampling station that the MAQ group associated with the selected public receptor location. The LANL-wide doses at these

various off-site locations are provided in Table 14. The highest off-site dose location was determined to be the East Gate area because of increased emissions from LANSCE in 2002 as compared to the 1999 emissions.

61.92 Compliance Assessment

The highest effective dose equivalent (EDE) to any member of the public at any off-site point where there is a residence, school, or business office was 1.69 mrem for radionuclides released by LANL in 2002. This dose was calculated by adding up the doses for each of the point sources at LANL, the diffuse and fugitive gaseous activation products from LANSCE and TA-18, and the dose measured by the ambient air sampler in the vicinity of the public receptor location. The compliance assessment also includes a potential dose contribution of 0.21 mrem from unmonitored stacks. Because the emissions estimates do not account for pollution control systems, the actual dose will be significantly less for the unmonitored point sources. Also, this dose includes an approximate 0.03 mrem contribution from radionuclides not included in CAP88. Table 15 of this report provides the compliance assessment summary. The location of the off-site point of highest EDE for 2002 was a business office at 2470 East Gate Drive; this location is the same as the location of the previous year's assessment.

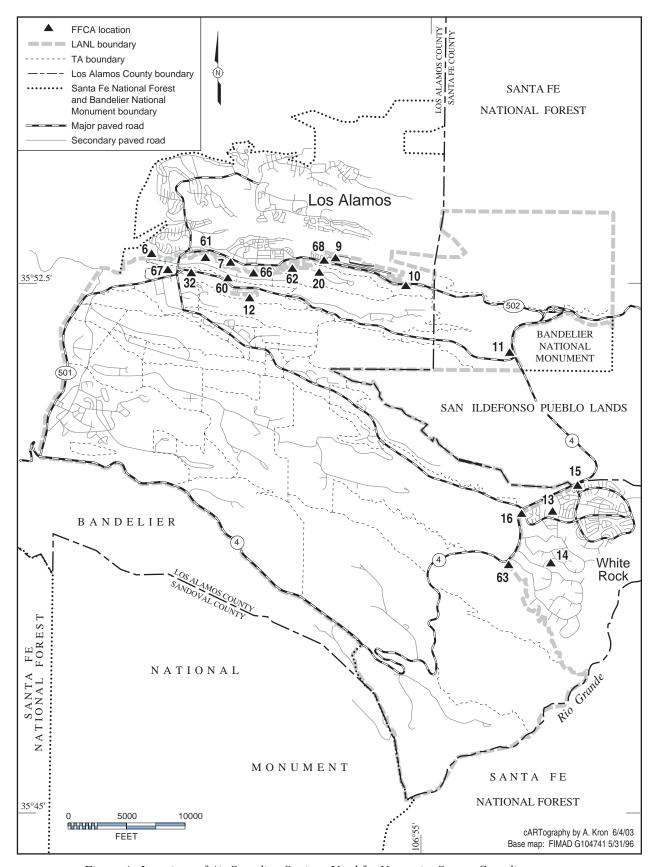


Figure 4. Locations of Air Sampling Stations Used for Non-point Source Compliance.

Section IV. Constructions and Modifications

61.94(b)(8) Constructions and Modifications

A brief description of constructions and modifications that were completed and/or reviewed in 2002 but for which the requirement to apply for approval to construct or modify was waived under 61.96 is normally provided here. The MAQ Group for LANL/DOE maintains the documents developed to support the waiver. We are providing additional information on other Rad-NESHAP activities noteworthy for 2002.

Mobile Modular Waste Characterization System

On March 6, 2002, the EPA approved the preconstruction application submitted by LANL for the Mobile Modular Waste Characterization System. The operations will characterize and repackage waste that is destined for the Waste Isolation Pilot Plant (WIPP). These operations are performed to ensure that the waste shipments meet WIPP acceptance criteria and Department of Transportation requirements. However, start-up of the Mobile Modular Waste Characterization System has been delayed; therefore, LANL will submit an updated preconstruction application prior to start-up.

Omega West Reactor Decontamination and Decommissioning

In 2002, LANL initiated the Decontamination and Decommissioning (D&D) of the Omega West Reactor. This project involves the removal of the TA-2-1 structure, including the Omega West Reactor (OWR) located inside the structure. All historical contamination will be removed and treated or disposed. The removal of the contaminated structure will prevent the potential spread of contamination. The OWR is a tank-type research reactor that was light water moderated and cooled, and used aluminum-clad fuel elements. The fuel used was highly enriched (~93%) ²³⁵U. Review of the D&D activities at LANL clearly indicates that overall facility emissions decrease as result of the D&D, despite temporary potential increases during operations. Therefore, D&D projects are evaluated on a case-by-case basis to determine the requirements for preconstruction approval or emissions monitoring under 40 CFR 61- Subpart H (NESHAP). For this project, the uncontrolled dose was estimated, using CAP88, to be 0.06 mrem/yr.

TRU Decontamination and Volume Reduction System (DVRS) Project (99-0109)

The DVRS started operating in 2002. The decontamination and volume reduction process reduces the volume of TRU waste, using an integrated system of technology and equipment for assaying, confinement, decontamination, and volume reduction. The key performance specification is to decontaminate the oversized metallic TRU waste inventory into low-level waste, thus improving areas of safety, risk, and cost of waste management operations. This structure operation is located at TA-54.

(61.96) Activity Relocations

By the EPA definition of modification, the relocations of existing activities at LANL do not require preconstruction approval from EPA. Therefore, the relocations does not require reporting as constructions or modifications for which the requirement for approval was waived under §61.96. However, the relocations are presented as the construction of new release points and the first-time use of radionuclides in an existing building.

TA-16-202 Transfer of Laboratory Activities

Radionuclide air emissions were released from TA-16-202 for the first time in calendar year 2002. The activities that contributed to the emissions include ongoing research and development that were previously conducted at TA-41 and TA-21. No new activities were performed and exhausted from the building. For research and development activities at TA-16-202, the uncontrolled dose from 2002 activities was estimated, using CAP88, to be 1.11E-5 mrem/yr.

TA-36-1 Transfer of Laboratory Activities

Radionuclide air emissions were released from TA-36-1 for the first time in calendar year 2002. The activities that contribute to the emissions include ongoing tritium calibration operations that were previously conducted at TA-3 buildings 40 and 130. No new activities were performed and exhausted from the building. For the newly relocated activities at TA-36-1, the uncontrolled dose from 2002 activities was estimated, using CAP88, to be 5.33E-7 mrem/yr.

Section V. Additional Information

This following section is provided pursuant to DOE guidance and is not required by Subpart-H reporting requirements.

Unplanned Releases

During 2002, the Laboratory had no instances of increased airborne emissions of radioactive materials that required reporting to the EPA. There were no instances of an unplanned event.

Environmental Monitoring

The MAQ Group operates an extensive environmental monitoring network that includes several environmental monitoring stations located near the LANSCE boundary inhabited by the public. Measurement systems at these stations include LiF thermoluminescent dosimeters, continuously operated air samplers, and in situ high-pressure ion chambers. The combination of these measurement systems allows for monitoring of radionuclide air concentrations and the radiation exposure rate. Results for air sampling are published here; results for all monitoring data are published in the Annual Site Environmental Surveillance Report for DOE Order compliance.

Other Supplemental Information

- Eighty-km collective effective (population) dose equivalent for 2002 airborne releases: 1.4 person-rem.
- Compliance with Subparts Q and T of 40 CFR 61—Radon-222 Emissions.

 These regulations apply to ²²²Rn emissions from DOE storage/disposal facilities that contain byproduct material. "Byproduct material" is the tailings or wastes produced by the extraction or concentration of uranium from ore. Although this regulation targets uranium mills, LANL has likely stored small amounts of byproduct material used in experiments in the TA-54 low-level waste facility, Area G; this practice makes the Laboratory subject to this regulation. Subject facilities cannot exceed an emissions rate of 20 pCi/m² s of ²²²Rn. In 1993 and 1994, LANL conducted a study to characterize emissions from the Area G disposal site. ¹⁶ This study showed an average emission rate of 0.14 pCi/m² s for Area G. The performance assessment for Area G has determined that there will not be a significant increase in ²²²Rn emissions in the future. ¹⁷
- Potential to exceed 0.1 mrem from LANL sources of ²²²Rn or ²²⁰Rn emissions: not applicable at LANL.
- Status of compliance with EPA effluent monitoring requirements: As of June 3, 1996, LANL came into compliance with EPA effluent monitoring requirements.

Table 1. 40-61.94(b)(4-5) Release Point Data

| ESIDNUM | Location | Control Description | Number of Effluent Controls | Control Efficiency | Monitored |
|----------|------------|------------------------|--------------------------------|-----------------------|--------------|
| 03001608 | TA-03-16 | none | 0 | 0% | |
| 03001609 | TA-03-16 | none | 0 | 0% | |
| 03001614 | TA-03-16 | none | 0 | 0% | |
| 03001616 | TA-03-16 | none | 0 | 0% | |
| 03001621 | TA-03-16 | none | 0 | 0% | |
| 03001641 | TA-03-16 | none | 0 | 0% | |
| 03002913 | TA-03-29-1 | unknown | 0 | 0% | |
| 03002914 | TA-03-29-2 | HEPA | 2 | 99.95% each | \checkmark |
| 03002915 | TA-03-29-2 | HEPA | 2 | 99.95% each | ✓ |
| 03002919 | TA-03-29-3 | Aerosol 95 | 1 | 80% | ✓ |
| 03002920 | TA-03-29-3 | Aerosol 95 | 1 | 80% | \checkmark |
| 03002923 | TA-03-29-4 | FARR 30/30 | 1 | $\sim 20\%$ | ✓ |
| 03002924 | TA-03-29-4 | FARR 30/30 | 1 | $\sim 20\%$ | \checkmark |
| 03002928 | TA-03-29-5 | HEPA | 2 | 99.95% each | ✓ |
| 03002929 | TA-03-29-5 | HEPA | 2 | 99.95% each | \checkmark |
| 03002932 | TA-03-29-7 | HEPA | 2 | 99.95% each | \checkmark |
| 03002933 | TA-03-29-7 | HEPA | 2 | 99.95% each | \checkmark |
| 03002937 | TA-03-29-V | HEPA | 2 | 99.95% each | ✓ |
| 03002944 | TA-03-29-9 | RIGA-Flow 220 | 1 | 80% | ✓ |
| 03002945 | TA-03-29-9 | RIGA-Flow 220 | 1 | 80% | ✓ |
| 03002946 | TA-03-29-9 | RIGA-Flow 220 | 1 | 80% | ✓ |
| 03003401 | TA-03-34 | none | 0 | 0% | |
| 03003435 | TA-03-34 | none | 0 | 0% | |
| 03003501 | TA-03-35 | HEPA | 1 | 99.95% | |
| 03003599 | TA-3-35 | unknown | 0 | 0% | |
| 03003999 | TA-3-39 | none | 0 | 0% | |
| 03004025 | TA-03-40 | HEPA | 1 | 99.95% | |
| 03006601 | TA-03-66 | none | 0 | 0% | |
| 03006602 | TA-03-66 | none | 0 | 0% | |

| ESIDNUM | Location | Control Description | Number of Effluent Controls | Control Efficiency | Monitored |
|----------|------------|------------------------|--------------------------------|-----------------------|--------------|
| 03006603 | TA-03-66 | none | 0 | 0% | |
| 03006604 | TA-03-66 | none | 0 | 0% | |
| 03006605 | TA-03-66 | none | 0 | 0% | |
| 03006606 | TA-03-66 | none | 0 | 0% | |
| 03006625 | TA-03-66 | none | 0 | 0% | |
| 03006626 | TA-03-66 | HEPA | 1 | 99.95% | |
| 03006699 | TA-03-66 | none | 0 | 0% | |
| 03010222 | TA-03-102 | HEPA | 1 | 99.95% | \checkmark |
| 03010225 | TA-03-102 | HEPA | 1 | 99.95% | |
| 03169800 | TA-03-1698 | none | 0 | 0% | |
| 09002103 | TA-09-21 | none | 0 | 0% | |
| 16020299 | TA-16-202 | unknown | 0 | 0% | |
| 16020504 | TA-16-205 | CR/MS | 1 | >99% | \checkmark |
| 16020599 | TA-16-205 | none | 0 | 0% | |
| 18016899 | TA-18-168 | none | 0 | 0% | |
| 21000507 | TA-21-5 | HEPA | 2 | 99.95% each | |
| 21015001 | TA-21-150 | HEPA | 1 | 99.95% | |
| 21015505 | TA-21-155 | CR/MS | 1 | >99% | \checkmark |
| 21020901 | TA-21-209 | CR/MS | 1 | >99% | \checkmark |
| 21020999 | TA-21-209 | none | 0 | 0% | |
| 21021399 | TA-21-213 | none | 0 | 0% | |
| 21025704 | TA-21-257 | none | 0 | 0% | |
| 33008606 | TA-33-86 | none | 0 | 0% | \checkmark |
| 35000200 | TA-35-2 | none | 0 | 0% | |
| 35021305 | TA-35-213 | none | 0 | 0% | |
| 35021308 | TA-35-213 | none | 0 | 0% | |
| 36000104 | TA-36-1 | unknown | 0 | 0% | |
| 41000104 | TA-41-1 | HEPA | 2 | 99.95% each | |
| 41000417 | TA-41-4 | none | 0 | 0% | ~ |
| 43000109 | TA-43-1 | none | 0 | 0% | |
| 43000110 | TA-43-1 | none | 0 | 0% | |

| ESIDNUM | Location | Control Description | Number of Effluent Controls | Control Efficiency | Monitored |
|----------|------------|------------------------|--------------------------------|-----------------------|--------------|
| 43000112 | TA-43-1 | none | 0 | 0% | |
| 43000134 | TA-43-1 | none | 0 | 0% | |
| 46002401 | TA-46-24 | none | 0 | 0% | |
| 46003100 | TA-46-31 | none | 0 | 0% | |
| 46004106 | TA-46-41 | none | 0 | 0% | |
| 46015405 | TA-46-154 | none | 0 | 0% | |
| 46015810 | TA-46-158 | none | 0 | 0% | |
| 46020099 | TA-46-200 | none | 0 | 0% | |
| 48000107 | TA-48-1 | HEPA/Charcoal Bed | 1 2 | 99.95% each | \checkmark |
| 48000111 | TA-48-1 | none | 0 | 0% | |
| 48000115 | TA-48-1 | none | 0 | 0% | |
| 48000135 | TA-48-1 | none | 0 | 0% | |
| 48000145 | TA-48-1 | none | 0 | 0% | |
| 48000154 | TA-48-1 | HEPA | 2 | 99.95% each | ✓ |
| 48000160 | TA-48-1 | HEPA | 1 | 99.95% | ✓ |
| 48000166 | TA-48-1 | HEPA | 2 | 99.95% each | |
| 48000167 | TA-48-1 | HEPA | 2 | 99.95% each | |
| 48004500 | TA-48-45 | none | 0 | 0% | |
| 50000102 | TA-50-1 | HEPA | 1 | 99.95% each | \checkmark |
| 50000299 | TA-50-2 | none | 0 | 0% | |
| 50003701 | TA-50-37 | HEPA | 2 | 99.95% each | \checkmark |
| 50006901 | TA-50-69 | HEPA | 1 | 99.95% | |
| 50006902 | TA-50-69 | HEPA | 1 | 99.95% | |
| 50006903 | TA-50-69 | HEPA | 2 | 99.95% each | ✓ |
| 53000303 | TA-53-3 | HEPA | 1 | 99.95% | \checkmark |
| 53000702 | TA-53-7 | HEPA | 1 | 99.95% | \checkmark |
| 53000799 | TA-53-7 | none | 0 | 0% | |
| 53036599 | TA-53-365 | none | 0 | 0% | |
| 53109010 | TA-53-1090 | none | 0 | 0% | |
| 54003399 | TA-54-33 | HEPA | 1 | 99.95% | |
| 54003699 | TA-54-36 | HEPA | 1 | 99.95% | |

| ESIDNUM | Location | Control Description | Number of Effluent Controls | Control Efficiency | Monitored | |
|----------|------------|------------------------|--------------------------------|-----------------------|--------------|--|
| 54004999 | TA-54-49 | unknown | 0 | 0% | | |
| 54028101 | TA-54-281 | HEPA | 1 | 99.95% | | |
| 54041201 | TA-54-412 | unknown | 0 | 0% | | |
| 54100199 | TA-54-1001 | none | 0 | 0% | | |
| 54100999 | TA-54-1009 | none | 0 | 0% | | |
| 55000415 | TA-55-4 | HEPA | 4 | 99.95% each | \checkmark | |
| 55000416 | TA-55-4 | HEPA | 4 | 99.95% each | \checkmark | |
| 59000100 | TA-59-1 | none | 0 | 0% | | |

Table 2. 40-61.94(b)(6) Distances from Monitored Release Points to Nearest Receptor

| 03002914 731 NE 03002915 732 NE 03002919 836 NNE 03002920 835 NNE 03002923 845 NE 03002924 846 NE 03002928 936 NE 03002929 937 NE 03002932 856 NNE 03002933 855 NNE 03002937 870 NE 03002944 937 NNE 03002945 939 NNE 03002946 938 NNE 03010222 746 N 16020504 778 SSW 21015505 680 NNW 21020901 712 NNW 33008606 977 WSW 41000417 197 N 48000107 750 NNE |
|---|
| 03002919 836 NNE 03002920 835 NNE 03002923 845 NE 03002924 846 NE 03002928 936 NE 03002929 937 NE 03002932 856 NNE 03002933 855 NNE 03002937 870 NE 03002944 937 NNE 03002945 939 NNE 03002946 938 NNE 03010222 746 N 16020504 778 SSW 21015505 680 NNW 21020901 712 NNW 33008606 977 WSW 41000417 197 N 48000107 750 NNE |
| 03002920 835 NNE 03002923 845 NE 03002924 846 NE 03002928 936 NE 03002929 937 NE 03002932 856 NNE 03002933 855 NNE 03002937 870 NE 03002944 937 NNE 03002945 939 NNE 03002946 938 NNE 03010222 746 N 16020504 778 SSW 21015505 680 NNW 21020901 712 NNW 33008606 977 WSW 41000417 197 N 48000107 750 NNE |
| 03002923 845 NE 03002924 846 NE 03002928 936 NE 03002929 937 NE 03002932 856 NNE 03002933 855 NNE 03002937 870 NE 03002944 937 NNE 03002945 939 NNE 03002946 938 NNE 03010222 746 N 16020504 778 SSW 21015505 680 NNW 21020901 712 NNW 33008606 977 WSW 41000417 197 N 48000107 750 NNE |
| 03002924 846 NE 03002928 936 NE 03002929 937 NE 03002932 856 NNE 03002933 855 NNE 03002937 870 NE 03002944 937 NNE 03002945 939 NNE 03002946 938 NNE 03010222 746 N 16020504 778 SSW 21015505 680 NNW 21020901 712 NNW 33008606 977 WSW 41000417 197 N 48000107 750 NNE |
| 03002928 936 NE 03002929 937 NE 03002932 856 NNE 03002933 855 NNE 03002937 870 NE 03002944 937 NNE 03002945 939 NNE 03002946 938 NNE 03010222 746 N 16020504 778 SSW 21015505 680 NNW 21020901 712 NNW 33008606 977 WSW 41000417 197 N 48000107 750 NNE |
| 03002929 937 NE 03002932 856 NNE 03002933 855 NNE 03002937 870 NE 03002944 937 NNE 03002945 939 NNE 03002946 938 NNE 03010222 746 N 16020504 778 SSW 21015505 680 NNW 21020901 712 NNW 33008606 977 WSW 41000417 197 N 48000107 750 NNE |
| 03002932 856 NNE 03002933 855 NNE 03002937 870 NE 03002944 937 NNE 03002945 939 NNE 03002946 938 NNE 03010222 746 N 16020504 778 SSW 21015505 680 NNW 21020901 712 NNW 33008606 977 WSW 41000417 197 N 48000107 750 NNE |
| 03002933 855 NNE 03002937 870 NE 03002944 937 NNE 03002945 939 NNE 03002946 938 NNE 03010222 746 N 16020504 778 SSW 21015505 680 NNW 21020901 712 NNW 33008606 977 WSW 41000417 197 N 48000107 750 NNE |
| 03002937 870 NE 03002944 937 NNE 03002945 939 NNE 03002946 938 NNE 03010222 746 N 16020504 778 SSW 21015505 680 NNW 21020901 712 NNW 33008606 977 WSW 41000417 197 N 48000107 750 NNE |
| 03002944 937 NNE 03002945 939 NNE 03002946 938 NNE 03010222 746 N 16020504 778 SSW 21015505 680 NNW 21020901 712 NNW 33008606 977 WSW 41000417 197 N 48000107 750 NNE |
| 03002945 939 NNE 03002946 938 NNE 03010222 746 N 16020504 778 SSW 21015505 680 NNW 21020901 712 NNW 33008606 977 WSW 41000417 197 N 48000107 750 NNE |
| 03002946 938 NNE 03010222 746 N 16020504 778 SSW 21015505 680 NNW 21020901 712 NNW 33008606 977 WSW 41000417 197 N 48000107 750 NNE |
| 03010222 746 N 16020504 778 SSW 21015505 680 NNW 21020901 712 NNW 33008606 977 WSW 41000417 197 N 48000107 750 NNE |
| 16020504 778 SSW 21015505 680 NNW 21020901 712 NNW 33008606 977 WSW 41000417 197 N 48000107 750 NNE |
| 21015505 680 NNW 21020901 712 NNW 33008606 977 WSW 41000417 197 N 48000107 750 NNE |
| 21020901 712 NNW 33008606 977 WSW 41000417 197 N 48000107 750 NNE |
| 33008606 977 WSW 41000417 197 N 48000107 750 NNE |
| 41000417 197 N 48000107 750 NNE |
| 48000107 750 NNE |
| |
| 40000154 |
| 48000154 751 NNE |
| 48000160 764 NNE |
| 50000102 1183 N |
| 50003701 1171 N |
| 50006903 1186 N |
| 53000303 800 NNE |
| 53000702 944 NNE |
| 55000415 1016 NNE |
| 55000416 1089 NNE |

Table 3. 40-61.94(b)(7) User-Supplied Data— Monitored Stack Parameters

| EGIDNI | | D. () | | Nearest Meteorological | |
|---------|--------|--------------|---------------------|---------------------------|--|
| ESIDNU! | 8 \ / | Diameter (m) | Exit Velocity (m/s) | Tower | |
| 0300291 | | 1.07 | 7.64 | TA-6 | |
| 0300291 | | 1.05 | 24.56 | TA-6 | |
| 0300291 | | 1.07 | 22.43 | TA-6 | |
| 0300292 | | 1.07 | 18.18 | TA-6 | |
| 0300292 | | 1.07 | 23.85 | TA-6 | |
| 0300292 | | 1.06 | 15.26 | TA-6 | |
| 0300292 | | 1.05 | 19.88 | TA-6 | |
| 0300292 | 9 15.9 | 1.07 | 25.28 | TA-6 | |
| 0300293 | 2 15.9 | 1.07 | 16.30 | TA-6 | |
| 0300293 | 3 15.9 | 1.06 | 26.11 | TA-6 | |
| 0300293 | 7 16.8 | 0.20 | 14.58 | TA-6 | |
| 0300294 | 4 16.5 | 1.52 | 5.67 | TA-6 | |
| 0300294 | 5 16.5 | 1.52 | 11.05 | TA-6 | |
| 0300294 | 6 16.5 | 1.88 | 5.87 | TA-6 | |
| 0301022 | 2 13.4 | 0.91 | 1.09 | TA-6 | |
| 1602050 | 4 18.3 | 0.46 | 20.70 | TA-6 | |
| 2101550 | 5 29.9 | 0.79 | 8.68 | TA-53 | |
| 2102090 | 1 22.9 | 1.22 | 10.94 | TA-53 | |
| 3300860 | 6 23.4 | 0.61 | 10.72 | TA-49 | |
| 4100041 | 7 30.8 | 1.52 | 1.87 | TA-6 | |
| 4800010 | 7 13.4 | 0.30 | 18.84 | TA-6 | |
| 4800015 | 4 13.1 | 0.91 | 4.96 | TA-6 | |
| 4800016 | 0 12.4 | 0.38 | 9.00 | TA-6 | |
| 5000010 | 2 15.5 | 1.82 | 11.09 | TA-6 | |
| 5000370 | 1 12.4 | 0.91 | 7.06 | TA-6 | |
| 5000690 | 3 10.5 | 0.31 | 5.27 | TA-6 | |
| 5300030 | 3 33.5 | 0.91 | 10.56 | TA-53 | |
| 5300070 | 2 13.1 | 0.91 | 8.98 | TA-53 | |
| 5500041 | 5 9.5 | 0.93 | 6.75 | TA-6 | |
| 5500041 | 6 9.5 | 0.94 | 11.76 | TA-6 | |
| | | | | | |

Table 4. 69.94(b)(7) User-Supplied Data - Monitored Stack Parameters - NM State Plane Coordinates (NAD '83)

This information has been removed for operational security reasons.

Please contact ENV-MAQ at (505) 665-8855 for a hard copy.

Table 4

Table 5. 40-61.94(b)(7) User-Supplied Data - Highest Off-site Dose Location for Monitored Release Points

| ESHIDNUM | Associated Meteorological Tower | Distance to LANL Highest Dose Location (m) | Direction to LANL Highest Dose Location |
|----------|------------------------------------|---|--|
| 03002914 | TA-06 | 5,981 | E |
| 03002915 | TA-06 | 5,983 | E |
| 03002919 | TA-06 | 5,969 | E |
| 03002920 | TA-06 | 5,967 | E |
| 03002923 | TA-06 | 6,130 | E |
| 03002924 | TA-06 | 6,132 | E |
| 03002928 | TA-06 | 6,116 | E |
| 03002929 | TA-06 | 6,118 | E |
| 03002932 | TA-06 | 5,966 | E |
| 03002933 | TA-06 | 5,965 | E |
| 03002937 | TA-06 | 6,054 | E |
| 03002944 | TA-06 | 6,055 | E |
| 03002945 | TA-06 | 6,057 | E |
| 03002946 | TA-06 | 6,057 | E |
| 03010222 | TA-06 | 6,249 | E |
| 16020504 | TA-06 | 9,799 | ENE |
| 21015505 | TA-53 | 1,525 | E |
| 21020901 | TA-53 | 1,453 | E |
| 33008606 | TA-49 | 10,362 | N |
| 41000417 | TA-53 | 3,832 | E |
| 48000107 | TA-06 | 4,730 | ENE |
| 48000154 | TA-06 | 4,714 | ENE |
| 48000160 | TA-06 | 4,733 | ENE |
| 50000102 | TA-06 | 4,131 | ENE |
| 50003701 | TA-06 | 4,242 | ENE |
| 50006903 | TA-06 | 4,297 | ENE |
| 53000303 | TA-53 | 800 | NNE |
| 53000702 | TA-53 | 944 | NNE |
| 55000415 | TA-53 | 4,434 | ENE |
| 55000416 | TA-53 | 4,508 | ENE |

Table 6. 40-61.94(b)(7) User-Supplied Data— Other Input Parameters

| Description | Value | Units | CAP88 Variable Name | Reference |
|---|-------|-------|---------------------|------------------|
| Annual rainfall rate | 45.3 | cm/y | RR | Bowen (1990) |
| Lid height | 1525 | m | LIPO | Holzworth (1972) |
| Annual median temp | 281.9 | K | TA | Bowen (1990) |
| E-vertical temperature gradient | 0.02 | K/m | TG | EPA (1995) |
| F-vertical temperature gradient | 0.035 | K/m | TG | EPA (1995) |
| G-vertical temperature gradient | 0.035 | K/m | TG | EPA (1995) |
| Food supply fraction - local vegetables | 0.076 | | F1V | EPA (1989) |
| Food supply fraction - vegetable regional | 0.924 | | F2V | EPA (1989) |
| Food supply fraction - vegetable imported | 0 | | F3V | EPA (1989) |
| Food supply fraction - meat local | 0.008 | | F1B | EPA (1989) |
| Food supply fraction - meat regional | 0.992 | | F2B | EPA (1989) |
| Food supply fraction - meat imported | 0 | | F3B | EPA (1989) |
| Food supply fraction - milk local | 0 | | F1M | EPA (1989) |
| Food supply fraction - milk regional | 1 | | F2M | EPA (1989) |
| Food supply fraction - milk imported | 0 | | F3M | EPA (1989) |
| Ground surface roughness factor | 0.5 | | GSCFAC | EPA (1989) |

Brent M. Bowen, "Los Alamos Climatology," Los Alamos National Laboratory report LA-11735-MS (1990).

George C. Holzworth, "Mixing Heights, Wind Speeds, and Potential for Urban Air Pollution throughout the Contiguous United States," U.S. Environmental Protection Agency Office of Air Programs report (1972).

U.S. Environmental Protection Agency, "User's Guide for the Industrial Source Complex (ISC3) Dispersion Models Volume II - Description of Model Algorithms," EPA-454/B-95-003b (1995).

U.S. Environmental Protection Agency, "Risk Assessments Methodology, Environmental Impact Statement, NESHAPS for Radionuclides, Background Information Document - Volume 1," EPA/520/189-005 (1989).

Table 7. 40-61.94(b)(7) User-Supplied Data—Wind Frequency Arrays

CAP88 Input Data For 2002 TA-6 Meteorological Tower (99.4% Data Completeness)

```
0.001000.000230.000000.000000.000000.00000
1
1
      0.001780.000720.000000.000000.000000.00000
      0.002760.001030.000000.000000.000000.00000
1
1
      0.005860.003130.000000.000000.000000.00000
1
      0.008410.004130.000000.000000.000000.00000
1
      0.005200.004570.000000.000000.000000.00000
1
      0.004590.004740.000000.000000.000000.00000
1
     0.004080.004420.000030.000000.000000.00000
1
      0.002580.002900.000000.000000.000000.00000
1 10
     0.001030.001440.000000.000000.000000.00000
1 11
      0.000920.000520.000060.000000.000000.00000
1 12
      0.000520.000400.000000.000000.000000.00000
1 13
      0.000460.000290.000060.000000.000000.00000
1 14
      0.000720.000260.000060.000000.000000.00000
1 15
      0.000660.000260.000030.000000.000000.00000
1 16
      0.000780.000400.000060.000000.000000.00000
      0.000230.000490.000110.000000.000000.00000
2
  1
2
      0.000460.000720.000000.000000.000000.00000
      0.000980.001810.000170.000000.000000.00000
2
      0.001640.002810.000110.000000.000000.00000
2
      0.002150.004190.000000.000000.000000.00000
2
      0.001350.004110.000060.000000.000000.00000
      0.001120.004250.000060.000000.000000.00000
2
2
     0.001320.005480.000140.000000.000000.00000
2
     0.000780.003790.000720.000000.000000.00000
2 10
      0.000430.001380.000400.000000.000000.00000
2 11
     0.000370.000800.000400.000000.000000.00000
2 12
      0.000060.000550.000060.000000.000000.00000
2 13
      0.000060.000370.000090.000000.000000.00000
2 14
      0.000200.000260.000030.000000.000000.00000
2 15
      0.000060.000370.000140.000000.000000.00000
2
 16
      0.000260.000400.000060.000030.000000.00000
3
      0.000520.000860.000230.000000.000000.00000
3
      0.001060.002150.000550.000060.000000.00000
3
      0.001290.004800.001640.000030.000000.00000
3
      0.001670.006120.000830.000000.000000.00000
3
      0.003070.005400.000110.000000.000000.00000
3
     0.001810.005570.000550.000030.000000.00000
3
      0.001440.006600.001350.000000.000000.00000
3
   8
      0.001520.014620.006980.000110.000000.00000
3
  9
      0.001550.014040.017140.000290.000000.00000
     0.000630.006750.011230.000750.000000.00000
3 10
3 11
      0.000490.002760.006520.000550.000000.00000
3 12
      0.000170.001230.003730.000260.000000.00000
3 13
      0.000200.000800.001870.000030.000000.00000
3 14
      0.000110.000720.001380.000030.000000.00000
3 15
      0.000170.000980.002100.000110.000000.00000
      0.000110.000630.001030.000030.000000.00000
```

Table 7. (continued)

```
0.004080.006690.002040.000200.000000.00000
     0.005480.010710.006000.000780.000000.00000
     0.004590.007840.002440.000400.000000.00000
4
4
     0.004420.003620.000600.000030.000000.00000
     0.003910.002530.000140.000000.000000.00000
4
     0.004360.002410.000170.000000.000000.00000
4
     0.004420.003790.000720.000030.000000.00000
     0.005020.008530.002530.000090.000000.00000
4
4
     0.006400.021100.013150.001060.000000.00000
4 10
     0.006370.029430.015910.002580.000370.00000
4 11
     0.005280.022510.020640.004650.000230.00000
4 12
     0.004590.011030.015330.011030.001060.00000
     0.003680.007810.017000.013380.002180.00011
4 13
4 14
     0.003360.007670.015050.010680.002730.00146
     0.004510.010310.012290.003730.000720.00009
4 15
     0.005280.006580.002560.000260.000000.00000
     0.003330.006400.000400.000000.000000.00000
5
5
     0.002730.003700.000320.000000.000000.00000
5
     0.001690.000920.000060.000000.000000.00000
5
     0.001440.000370.000030.000000.000000.00000
5
     0.001090.000170.000000.000000.000000.00000
5
     0.001060.000200.000000.000000.000000.00000
5
     0.001440.000200.000000.000000.000000.00000
5
  8
     0.001670.000570.000000.000000.000000.00000
5
   9
     0.002640.003070.000630.000000.000000.00000
5
     0.005080.010280.000830.000000.000000.00000
5 11
     0.004130.018290.000860.000000.000000.00000
5 12
     0.003760.015650.000920.000000.000000.00000
5 13
     0.002560.009450.001750.000000.000000.00000
     0.002300.007980.004740.000000.000000.00000
5 14
     0.003470.017290.001120.000000.000000.00000
5 15
     0.003330.008410.000110.000000.000000.00000
5 16
     0.005200.002180.000000.000000.000000.00000
6
  1
     0.002900.000750.000000.000000.000000.00000
6
     0.001440.000140.000000.000000.000000.00000
6
6
     0.001150.000030.000000.000000.000000.00000
6
     0.000660.000000.000000.000000.000000
6
     0.000630.000000.000000.000000.000000.00000
6
     0.000780.000060.000000.000000.000000.00000
     0.001060.000000.000000.000000.000000.00000
  9
     0.001460.000340.000000.000000.000000.00000
     0.003880.000860.000000.000000.000000.00000
6 10
     0.006750.004160.000000.000000.000000.00000
     0.007610.015020.000260.000000.000000.00000
6 12
6 13
     0.008150.025960.000460.000000.000000.00000
6 14
     0.006830.020270.000690.000000.000000.00000
6 15
     0.007920.014960.000030.000000.000000.00000
6 16
     0.007240.004740.000000.000000.000000.00000
```

Table 7. (continued)

CAP88 Input Data For 2002 TA-53 Meteorological Tower (99.1% Data Completeness)

```
1
      0.000920.000290.000000.000000.000000.00000
      0.002020.000860.000030.000000.000000.00000
1
      0.004580.001870.000000.000000.000000.00000
1
      0.006280.004670.000000.000000.000000.00000
1
1
      0.005730.005470.000000.000000.000000.00000
1
      0.004000.003970.000030.000000.000000.00000
      0.003630.003370.000000.000000.000000.00000
1
1
      0.003020.002740.000000.000000.000000.00000
1
      0.001990.002130.000000.000030.000000.00000
1 10
      0.000720.001070.000060.000000.000000.00000
      0.000580.000690.000000.000000.000000.00000
1
 11
1 12
      0.000580.000490.000000.000000.000000.00000
1 13
      0.000400.000370.000060.000000.000000.00000
      0.000550.000460.000000.000000.000000.00000
1 14
      0.000400.000200.000030.000000.000000.00000
      0.000630.000660.000060.000000.000000.00000
 16
1
2
      0.000200.000230.000170.000000.000000.00000
2
      0.000400.000490.000060.000000.000000.00000
2
      0.001300.001700.000030.000000.000000.00000
2
      0.001790.003920.000000.000000.000000.00000
2
   5
      0.001380.004410.000030.000000.000000.00000
2
      0.000860.002910.000030.000000.000000.00000
2
      0.000630.002300.000030.000000.000000.00000
2
      0.000780.002450.000030.000000.000000.00000
2
   9
      0.000490.002070.000030.000000.000000.00000
 10
      0.000060.001150.000060.000000.000000.00000
2 11
      0.000090.000490.000000.000000.000000.00000
2 12
      0.000120.000550.000120.000000.000000.00000
2 13
      0.000030.000430.000200.000000.000000.00000
2 14
      0.000120.000350.000090.000000.000000.00000
2
 15
      0.000170.000430.000120.000000.000000.00000
2
 16
      0.000030.000290.000030.000000.000000.00000
3
  1
      0.000430.000630.000260.000000.000000.00000
3
  2
      0.000810.001810.000860.000000.000000.00000
3
      0.001670.004410.001090.000030.000000.00000
3
      0.002070.006620.000660.000000.000000.00000
3
      0.001670.006190.000600.000000.000000.00000
3
      0.000980.004640.000400.000000.000000.00000
3
      0.000430.004150.000260.000000.000000.00000
3
      0.000840.006390.000780.000000.000000.00000
3
   9
      0.000860.005130.001990.000030.000000.00000
3 10
      0.000290.002390.001180.000030.000000.00000
3 11
      0.000230.001560.001380.000090.000000.00000
3 12
      0.000140.001380.002650.000260.000000.00000
3 13
      0.000230.001010.003020.000320.000000.00000
3 14
      0.000140.001150.001930.000170.000000.00000
      0.000200.000860.000690.000000.000000.00000
3 15
      0.000200.000490.000400.000000.000000.00000
3 16
```

Table 7. (continued)

```
4
      0.006590.009100.006570.002160.000030.00000
      0.006080.010680.009680.002450.000290.00000
      0.005410.011060.005620.001120.000090.00000
      0.004840.008670.002220.000140.000000.00000
4
4
     0.003710.005410.000950.000120.000000.00000
4
     0.002970.004030.000920.000090.000030.00000
4
      0.002510.004380.001530.000430.000000.00000
4
   8
     0.002910.011810.013190.004870.000520.00000
     0.003970.018000.033890.015260.000460.00009
4
4 10
     0.003080.015950.039400.019840.001120.00035
      0.002820.017110.026090.010480.001150.00012
4 11
4 12
      0.001810.007800.016180.013910.002300.00009
4 13
      0.002480.007430.014430.006450.000920.00000
      0.002650.006360.010800.004950.000690.00020
4 14
      0.003770.004000.004810.001580.000980.00020
4 15
4 16
     0.005670.005440.003250.001010.000060.00006
      0.006800.009100.001380.000000.000000.00000
      0.005930.006510.001840.000000.000000.00000
5
5
     0.003570.004780.001010.000000.000000.00000
5
     0.002420.003050.000230.000000.000000.00000
5
  5
     0.002040.001700.000000.000000.000000.00000
5
     0.001700.001320.000030.000000.000000.00000
5
  7
     0.000860.001240.000030.000000.000000.00000
5
     0.001530.002070.000370.000000.000000.00000
      0.001350.006080.002620.000000.000000.00000
5
  9
5 10
      0.002420.021110.020390.000000.000000.00000
5
 11
      0.003050.023670.009760.000000.000000.00000
5 12
      0.002990.015750.012530.000000.000000.00000
5 13
      0.002990.015410.007920.000000.000000.00000
5 14
      0.002760.009240.002390.000000.000000.00000
      0.004640.005730.001320.000000.000000.00000
5 15
      0.006130.008010.001900.000000.000000.00000
5 16
      0.004290.000860.000000.000000.000000.00000
  1
      0.003860.000810.000000.000000.000000.00000
6
  3
     0.005010.000750.000030.000000.000000.00000
6
     0.003080.000350.000000.000000.000000.00000
6
6
     0.002480.000120.000000.000000.000000.00000
6
     0.002560.000320.000000.000000.000000.00000
   7
6
      0.002530.000370.000000.000000.000000.00000
6
      0.003050.000980.000000.000000.000000.00000
      0.003480.003200.000030.000000.000000.00000
6 10
      0.004180.005670.000060.000000.000000.00000
      0.003230.001530.000000.000000.000000.00000
6 11
      0.002250.003950.000200.000000.000000.00000
      0.002280.003080.000170.000000.000000.00000
6 13
6 14
     0.002360.003770.000060.000000.000000.00000
6 15
      0.002940.001090.000000.000000.000000.00000
     0.003460.000860.000030.000000.000000.00000
```

Table 7. (continued)

CAP88 Input Data For 2002 TA-49 Meteorological Tower (99.6% Data Completeness)

```
0.000630.000340.000000.000000.000000.00000
      0.000770.000200.000000.000000.000000.00000
1
      0.001000.000320.000000.000000.000000.00000
1
1
      0.001550.000800.000000.000000.000000.00000
1
      0.002350.002040.000000.000000.000000.00000
1
      0.002210.001950.000000.000000.000000.00000
   7
      0.001840.001840.000000.000000.000000.00000
1
1
      0.001290.001380.000030.000000.000000.00000
      0.001290.001000.000000.000000.000000.00000
1
1
  10
      0.000770.000570.000030.000000.000000.00000
      0.000600.000400.000000.000000.000000.00000
1
  11
      0.000340.000230.000000.000000.000000.00000
  12
1
      0.000430.000170.000000.000000.000000.00000
 13
      0.000340.000170.000030.000000.000000.00000
1 14
      0.000260.000290.000000.000000.000000.00000
      0.000460.000170.000000.000000.000000.00000
 16
2
      0.000060.000230.000000.000000.000000.00000
2
   2
      0.000140.000200.000000.000000.000000.00000
2
      0.000030.000520.000060.000000.000000.00000
2
      0.000550.000890.000000.000000.000000.00000
2
      0.000860.002010.000000.000000.000000.00000
2
      0.000660.002240.000000.000000.000000.00000
2
      0.000490.001720.000000.000000.000000.00000
2
      0.000490.001610.000030.000000.000000.00000
2
   9
      0.000340.001720.000000.000000.000000.00000
 10
      0.000340.000550.000030.000000.000000.00000
 11
      0.000090.000400.000000.000000.000000.00000
      0.000030.000170.000060.000000.000000.00000
      0.000110.000140.000060.000000.000000.00000
2
 14
      0.000090.000110.000060.000000.000000.00000
2
  15
      0.000030.000170.000060.000000.000000.00000
2
  16
      0.000030.000260.000000.000000.000000.00000
3
      0.000090.000340.000110.000000.000000.00000
3
      0.000340.000660.000060.000000.000000.00000
3
      0.000430.001520.000030.000000.000000.00000
3
      0.000550.002610.000030.000000.000000.00000
3
   5
      0.001350.005850.000340.000000.000000.00000
3
      0.001150.004130.000170.000000.000000.00000
3
   7
      0.000490.003330.000340.000000.000000.00000
      0.000490.005310.000490.000000.000000.00000
3
3
   9
      0.000400.006080.000750.000000.000000.00000
3 10
      0.000400.001810.000490.000000.000000.00000
      0.000320.000800.000490.000000.000000.00000
3 12
      0.000140.000490.000600.000030.000000.00000
3 13
      0.000030.000800.001090.000090.000000.00000
      0.000230.000400.001320.000000.000000.00000
      0.000200.000370.000520.000000.000000.00000
3 15
      0.000090.000340.000110.000000.000000.00000
3 16
```

Table 7. (continued)

```
4
      0.002980.007060.004130.001120.000060.00000
     0.004190.009550.006370.001780.000060.00000
     0.003930.014230.009210.002270.000170.00000
4
      0.002960.011620.004360.000660.000090.00000
      0.003210.008410.001690.000140.000000.00000
4
4
      0.002470.005080.001550.000340.000030.00000
4
   7
      0.002210.004620.002550.000750.000030.00000
4
     0.001950.008030.009270.004220.000370.00000
4
   9
      0.002810.020200.043610.033510.003010.00003
      0.003100.017760.027910.018420.002640.00066
4 10
      0.002960.010160.016980.010620.002180.00017
4 11
4 12
      0.002780.008690.012740.014340.002730.00017
      0.001810.007750.013830.012820.002270.00003
 13
 14
      0.001920.007060.011620.007920.001410.00032
 15
      0.001810.005020.008640.003670.000950.00029
      0.002520.006940.004930.002520.000200.00003
 16
      0.002150.011100.006830.000000.000000.00000
5
      0.002090.008060.002670.000000.000000.00000
5
      0.001690.002980.000860.000000.000000.00000
5
      0.001290.001750.000200.000000.000000.00000
5
   5
      0.000830.001090.000060.000000.000000.00000
5
     0.001000.000520.000030.000000.000000.00000
   6
5
  7
      0.000600.001180.000260.000000.000000.00000
5
      0.001290.001260.000750.000000.000000.00000
5
   9
      0.001150.005970.004020.000000.000000.00000
5
      0.002350.017130.009550.000000.000000.00000
 10
      0.002240.018560.008490.000000.000000.00000
      0.002180.010870.005880.000000.000000.00000
 12
      0.001950.007690.003900.000000.000000.00000
 13
      0.001690.009700.009700.000000.000000.00000
      0.002010.008750.004650.000000.000000.00000
5 15
5
      0.002440.007920.003330.000000.000000.00000
 16
      0.005160.009980.001580.000000.000000.00000
6
      0.004710.002580.000140.000000.000000.00000
6
6
      0.002810.000950.000000.000000.000000.00000
6
     0.001780.000290.000000.000000.000000.00000
6
      0.001120.000110.000000.000000.000000.00000
6
      0.001150.000140.000000.000000.000000.00000
   7
6
      0.000890.000230.000000.000000.000000.00000
6
      0.001180.000460.000030.000000.000000.00000
   9
      0.001810.002180.000030.000000.000000.00000
6 10
      0.002780.005190.000170.000000.000000.00000
      0.003640.009930.000430.000000.000000.00000
6 11
      0.004220.018480.001950.000000.000000.00000
      0.003530.023750.006970.000000.000000.00000
6 13
6 14
      0.003530.012850.004330.000000.000000.00000
      0.004530.011790.003040.000000.000000.00000
     0.004880.019910.009640.000000.000000.00000
```

Table 7. (continued)

```
CAP88 Input Data For 2002 TA-54 Meteorological Tower
  (99.2% Data Completeness)
      0.000690.000230.000000.000000.000000.00000
1
      0.000920.000720.000000.000000.000000.00000
1
      0.001700.002040.000000.000000.000000.00000
1
      0.004430.004690.000000.000000.000000.00000
1
      0.008290.009210.000030.000000.000000.00000
      0.006760.007280.000030.000000.000000.00000
1
      0.006390.004750.000000.000000.000000.00000
1
   7
      0.002620.003600.000000.000000.000000.00000
1
   9
      0.001730.002390.000000.000000.000000.00000
1 10
      0.000950.001550.000000.000000.000000.00000
      0.000630.000660.000000.000000.000000.00000
1 11
      0.000490.000460.000000.000000.000000.00000
      0.000490.000490.000000.000000.000000.00000
1 13
1
 14
      0.000350.000370.000000.000000.000000.00000
1
  15
      0.000460.000230.000000.000000.000000.00000
1
  16
      0.000430.000400.000000.000000.000000.00000
2
      0.000090.000320.000000.000000.000000.00000
2
      0.000350.000890.000000.000000.000000.00000
2
      0.000520.001840.000000.000000.000000.00000
2
      0.001040.003140.000090.000000.000000.00000
2
      0.001060.003250.000140.000000.000000.00000
2
      0.000810.002160.000140.000000.000000.00000
      0.000460.001500.000000.000000.000000.00000
2
2
      0.000550.001900.000000.000000.000000.00000
2
      0.000290.002070.000000.000000.000000.00000
   9
2 10
      0.000140.001500.000090.000000.000000.00000
2 11
      0.000140.000580.000030.000000.000000.00000
2 12
      0.000090.000320.000030.000000.000000.00000
2
  13
      0.000090.000370.000030.000000.000000.00000
2
  14
      0.000090.000230.000060.000000.000000.00000
2
 15
      0.000120.000290.000090.000000.000000.00000
2
 16
      0.000060.000120.000030.000000.000000.00000
      0.000200.000830.000140.000000.000000.00000
3
   2
      0.000290.002160.000200.000000.000000.00000
3
      0.000950.006390.000780.000000.000000.00000
3
      0.001180.005350.000720.000000.000000.00000
3
      0.000780.002190.000370.000090.000000.00000
3
      0.000750.001640.000350.000000.000000.00000
3
  7
      0.000580.002270.000320.000000.000000.00000
3
      0.000660.003740.000320.000000.000000.00000
3
      0.000490.006700.002130.000000.000000.00000
   9
3 10
      0.000350.004720.001610.000030.000000.00000
3
      0.000260.001520.000830.000000.000000.00000
 11
3 12
      0.000200.000950.001990.000140.000000.00000
3 13
      0.000120.000980.002820.000200.000000.00000
3 14
      0.000120.001120.002650.000200.000000.00000
      0.000140.000780.000580.000000.000000.00000
3 15
     0.000120.000350.000140.000000.000000.00000
3 16
```

Table 7. (continued)

```
4
      0.003970.005120.002650.001240.000000.00000
     0.004890.011570.011250.003340.000170.00000
     0.004860.015910.009180.001010.000000.00000
4
      0.003830.005010.001090.000060.000000.00000
      0.001870.001320.000200.000000.000000.00000
4
4
      0.001840.000810.000060.000030.000000.00000
4
   7
      0.001930.001750.001150.000140.000000.00000
4
     0.002010.003420.004780.003480.000140.00000
4
   9
      0.002100.009700.023500.014130.000350.00000
      0.002450.016920.052300.032160.001750.00066
4 10
      0.002760.013290.019790.010760.001320.00009
4 11
4 12
      0.003540.008170.010240.007880.000580.00000
      0.003280.006790.008920.005150.000140.00000
 13
      0.004230.005350.007160.002330.000290.00000
 14
      0.004720.006500.006210.001210.000060.00000
 15
      0.004600.005260.001990.000490.000030.00000
 16
      0.004490.005150.002850.000000.000000.00000
5
      0.002500.004110.002130.000000.000000.00000
5
      0.001840.002930.000520.000000.000000.00000
5
      0.001210.001270.000030.000000.000000.00000
5
   5
      0.000830.000430.000030.000000.000000.00000
5
     0.000580.000060.000000.000000.000000.00000
5
  7
      0.000660.000230.000000.000000.000000.00000
5
      0.000580.000980.000120.000000.000000.00000
      0.001090.002620.001580.000000.000000.00000
5
   9
5
      0.001730.010390.010070.000000.000000.00000
 10
      0.001700.013920.016250.000000.000000.00000
      0.002300.009610.002040.000000.000000.00000
 12
      0.003510.013090.000950.000000.000000.00000
 13
      0.006930.015250.000920.000000.000000.00000
      0.007420.022210.000630.000000.000000.00000
5 15
5
      0.007160.011080.000780.000000.000000.00000
 16
      0.006360.007540.000370.000000.000000.00000
6
      0.004780.004690.000230.000000.000000.00000
6
6
      0.002160.001700.000060.000000.000000.00000
6
     0.000720.000290.000000.000000.000000.00000
6
      0.000230.000000.000000.000000.000000.00000
6
      0.000290.000000.000000.000000.000000.00000
   7
6
      0.000260.000060.000000.000000.000000.00000
6
      0.000490.000140.000000.000000.000000.00000
      0.000890.001010.000060.000000.000000.00000
      0.001350.004860.000400.000000.000000.00000
6 10
      0.002300.015790.002910.000000.000000.00000
6 11
      0.003140.023100.003680.000000.000000.00000
      0.008690.024650.002190.000000.000000.00000
6 13
6 14
      0.013410.017840.000030.000000.000000.00000
      0.010760.028480.000230.000000.000000.00000
     0.006010.012110.000860.000000.000000.00000
```

Table 8. 40-61.94(b)(7) User-Supplied Data—Population Array

Estimated 2002 Population within 80 km of Los Alamos National Laboratory

| | | | | | | Di | stance fro | om TA-5 | 3-LANS | CE (km) | | | | | | |
|-----------|---------|---------|---------|---------|---------|---------|------------|---------|---------|---------|---------|--------|-------|-------|-------|-------|
| Direction | 0.8-1.0 | 1.0-1.5 | 1.5-2.0 | 2.0-2.5 | 2.5-3.0 | 3.0-3.5 | 3.5-4.0 | 4.0-5.0 | 5.0-6.0 | 6.0-7.0 | 7.0-8.0 | 8.0-10 | 10-20 | 20-30 | 30-40 | 40-80 |
| N | 9 | 17 | 56 | 5 27 | 53 | 82 | 94 | 139 | 0 | 0 | 0 | 0 | 16 | 97 | 1003 | 1483 |
| NNW | 7 | 17 | 48 | 3 230 | 169 | 89 | 257 | 278 | 21 | 0 | 0 | 0 | 8 | 22 | 276 | 492 |
| NW | 9 | 17 | 21 | . 57 | 320 | 384 | 208 | 678 | 415 | 393 | 54 | 0 | 2 | 26 | 53 | 1076 |
| WNW | 0 | 0 | 10 | 15 | 68 | 210 | 819 | 1047 | 1866 | 2613 | 723 | 0 | 0 | 33 | 38 | 3195 |
| W | 0 | 0 | C | 0 | 0 | 0 | 96 | 163 | 0 | 0 | 0 | 0 | 9 | 80 | 356 | 175 |
| WSW | 0 | 0 | C | 0 | 0 | 0 | 0 | 0 | 0 | 0 | 0 | 2 | 9 | 45 | 493 | 2909 |
| SW | 0 | 0 | C | 0 | 0 | 0 | 0 | 0 | 0 | 0 | 0 | 4 | 4 | 0 | 0 | 2932 |
| SSW | 0 | 0 | C | 0 | 0 | 0 | 0 | 0 | 0 | 0 | 0 | 35 | 4 | 1048 | 1564 | 72580 |
| S | 0 | 0 | C | 0 | 0 | 0 | 0 | 0 | 0 | 0 | 0 | 19 | 7 | 20 | 177 | 3953 |
| SSE | 0 | 0 | C | 0 | 0 | 0 | 0 | 0 | 0 | 336 | 220 | 313 | 56 | 349 | 6351 | 3057 |
| SE | 0 | 0 | C | 0 | 0 | 0 | 0 | 0 | 0 | 1546 | 3305 | 563 | 1 | 1160 | 81840 | 9164 |
| ESE | 0 | 0 | C | 0 | 0 | 0 | 0 | 0 | 0 | 0 | 0 | 11 | 13 | 788 | 9029 | 3085 |
| E | 0 | 0 | C | 0 | 0 | 0 | 0 | 0 | 0 | 0 | 2 | 1 | 1928 | 4593 | 447 | 490 |
| ENE | 0 | 0 | C | 0 | 0 | 0 | 0 | 0 | 0 | 0 | 0 | 0 | 2309 | 5111 | 3953 | 3153 |
| NE | 7 | 10 | 2 | 2 0 | 0 | 0 | 0 | 0 | 0 | 0 | 0 | 0 | 1298 | 15818 | 2690 | 6744 |
| NNE | 7 | 17 | 53 | 8 | 38 | 32 | 25 | 24 | 0 | 0 | 0 | 0 | 15 | 2514 | 413 | 1047 |

LA-14058-PR UNCLASSIFIED Table 8

Table 9. 40-61.94(b)(7) User-Supplied Data—Radionuclide Emissions

| StackID | Nuclide ^a | Emission (Ci) |
|----------|----------------------|---------------|
| 03002914 | Pu-238 | 3.57E-10 |
| 03002914 | Pu-239 | 9.00E-10 |
| 03002914 | U-234 | 3.00E-09 |
| 03002914 | U-235 | 1.02E-09 |
| 03002914 | U-238 | 3.56E-09 |
| 03002914 | Th-234 (p) | 3.56E-09 |
| 03002914 | Pa-234m (p) | 3.56E-09 |
| 03002915 | U-238 | 9.08E-09 |
| 03002915 | Th-234 (p) | 9.08E-09 |
| 03002915 | Pa-234m (p) | 9.08E-09 |
| 03002919 | Am-241 | 1.68E-06 |
| 03002919 | Pu-238 | 1.77E-06 |
| 03002919 | Pu-239 | 1.47E-05 |
| 03002919 | U-234 | 1.88E-08 |
| 03002919 | U-238 | 3.44E-09 |
| 03002919 | Th-234 (p) | 3.44E-09 |
| 03002919 | • , | 3.44E-09 |
| 03002920 | Am-241 | 3.45E-08 |
| 03002920 | Pu-238 | 2.51E-08 |
| 03002920 | Pu-239 | 2.35E-07 |
| 03002920 | Th-230 | 2.03E-08 |
| 03002923 | Am-241 | 9.07E-09 |
| 03002923 | Pu-238 | 2.98E-08 |
| 03002923 | Pu-239 | 3.69E-08 |
| 03002923 | Th-230 | 2.05E-08 |
| 03002923 | U-234 | 3.27E-06 |
| 03002923 | U-235 | 1.10E-07 |
| 03002923 | U-238 | 1.76E-07 |
| 03002923 | Th-234 (p) | 1.76E-07 |
| 03002923 | Pa-234m (p) | 1.76E-07 |
| 03002924 | Am-241 | 4.21E-09 |
| 03002924 | Pu-238 | 3.84E-08 |
| 03002924 | Pu-239 | 1.98E-08 |
| 03002924 | Th-228 | 8.64E-08 |
| 03002924 | U-234 | 1.88E-06 |
| 03002924 | U-235 | 2.87E-08 |
| 03002928 | Am-241 | 1.02E-07 |
| 03002928 | Pu-238 | 1.41E-06 |
| 03002928 | Pu-239 | 6.70E-07 |
| 03002928 | Th-230 | 1.86E-08 |
| 03002928 | Th-232 | 9.79E-09 |
| 03002928 | U-238 | 1.34E-08 |
| 03002928 | Th-234 (p) | 1.34E-08 |
| 03002928 | Pa-234m (p) | 1.34E-08 |
| 03002929 | Pu-238 | 2.41E-09 |
| 03002929 | Th-230 | 1.00E-07 |
| 03002929 | U-234 | 1.11E-08 |

| StackID | Nuclide ^a | Emission (Ci) |
|----------------------|----------------------|----------------------|
| 03002932 | Am-241 | 7.52E-09 |
| 03002932 | Pu-238 | 3.03E-09 |
| 03002932 | Pu-239 | 7.44E-08 |
| 03002932 | Th-230 | 4.04E-08 |
| 03002932 | U-238 | 4.11E-09 |
| 03002932 | Th-234 (p) | 4.11E-09 |
| 03002932 | Pa-234m (p) | 4.11E-09 |
| 03002933 | Pu-238 | 9.35E-09 |
| 03002933 | Pu-239 | 1.09E-08 |
| 03002933 | Th-228 | 9.69E-09 |
| 03002933 | Th-230 | 2.13E-08 |
| 03002933 | Th-232 | 9.58E-09 |
| 03002933 | U-238 | 7.74E-10 |
| 03002937 | Th-234 (p) | 7.74E-10 7.74E-10 |
| 03002937 | · , | |
| 03002937 | Pu-238 | 1.52E-08 |
| 03002944 | Pu-238 Pu-239 | 1.32E-08 5.39E-09 |
| 03002944 | U-234 | 3.39E-09 1.26E-08 |
| | | |
| 03002944 03002945 | U-235 | 8.14E-09 |
| | Pu-239 | 2.81E-09 |
| 03002945 | U-234 | 1.43E-08 |
| 03002945 | U-238 | 1.21E-08 |
| 03002945 | Th-234 (p) | 1.21E-08 |
| 03002945 | Pa-234m (p) | 1.21E-08 |
| 03002946 | Am-241 | 2.91E-08 |
| 03002946 | Pu-238 | 1.07E-08 |
| 03002946 | Pu-239 | 9.75E-08 |
| 03002946 | Sr-90 | 2.22E-07 |
| 03002946 | U-234 | 2.37E-08 |
| 03002946 | U-238 | 5.08E-09 |
| 03002946 | Th-234 (p) | 5.08E-09 |
| 03002946 | 4 / | 5.08E-09 |
| 03010222 | Pu-239 | 3.92E-10 |
| 03010222 | Th-228 | 7.96E-10 |
| 03010222 | U-234 | 8.72E-08 |
| 03010222 | U-235 | 3.79E-09 |
| 03010222 | U-238 | 5.02E-09 |
| 03010222 | Th-234 (p) | 5.02E-09 |
| 03010222 | Pa-234m (p) | 5.02E-09 |
| 16020504 | H-3(Gas) | 3.00E+02 |
| 16020504 | H-3(HTO) | 1.03E+02 |
| 21015505 | H-3(Gas) | 4.05E+01 |
| 21015505 | H-3(HTO) | 4.77E+02 |
| 21020901 | H-3(Gas) | 2.57E+01 |
| 21020901 | H-3(HTO) | 5.80E+02 |
| 33008606 | H-3(Gas) | 2.16E+01 |
| 33008606 | H-3(HTO) | 2.39E+02 |

Table 9. 40-61.94(b)(7) User-Supplied Data—Radionuclide Emissions (continued)

| Stool-ID | Nuclidea | Emiggion (Ci) |
|----------|----------------|---------------|
| StackID | | Emission (Ci) |
| 41000417 | H-3(Gas) | 2.21E+01 |
| 41000417 | H-3(HTO) | 1.18E+01 |
| 48000107 | As-73 As-74 | 2.31E-03 |
| 48000107 | | 1.21E-03 |
| 48000107 | Ge-68 | 3.44E-03 |
| 48000107 | Ga-68 (p) | 3.44E-03 |
| 48000107 | Se-75 | 3.85E-07 |
| 48000154 | Pu-238 | 2.29E-10 |
| 48000154 | | 1.51E-09 |
| 48000160 | | 4.71E-06 |
| 48000160 | As-74 | 2.14E-06 |
| 48000160 | Ge-68 | 1.06E-05 |
| 48000160 | Ga-68 (p) | 1.06E-05 |
| 50000102 | Am-241 | 1.31E-08 |
| 50000102 | Pu-238 | 1.63E-08 |
| 50000102 | Pu-239 | 3.12E-08 |
| 50000102 | U-238 | 2.54E-08 |
| 50000102 | Th-234 (p) | 2.54E-08 |
| 50000102 | (I) | 2.54E-08 |
| 50003701 | | 5.83E-10 |
| 50003701 | Pu-239 | 8.90E-10 |
| 50006903 | Am-241 | |
| 50006903 | Pu-238 | 5.02E-10 |
| 50006903 | Pu-239 | 4.23E-10 |
| 50006903 | U-234 | 2.38E-10 |
| 50006903 | U-238 | 8.94E-11 |
| 50006903 | Th-234 (p) | 8.94E-11 |
| 50006903 | (1) | 8.94E-11 |
| 53000303 | C-10 | 1.80E-03 |
| 53000303 | C-11 | 1.66E+00 |
| 53000303 | H-3(HTO) | 5.68E-01 |
| 53000702 | Ar-41 | 1.92E+01 |
| 53000702 | C-10 | 7.27E-01 |
| 53000702 | C-11 | 2.62E+03 |

| ſ | Cto al-ID | Ninol: daa | Emiggies (C:) |
|---|-----------|----------------------|---------------|
| - | StackID | Nuclide ^a | Emission (Ci) |
| | 53000702 | N-13 | 1.23E+02 |
| | 53000702 | N-16 | 4.73E-01 |
| | 53000702 | O-14 | 1.49E+01 |
| | 53000702 | O-15 | 1.48E+03 |
| | 53000702 | H-3(HTO) | 4.40E+00 |
| | 53000702 | Br-82 | 5.96E-03 |
| | 53000702 | Hg-193 | 4.38E-01 |
| | 53000702 | Hg-193m | 4.72E-04 |
| | 53000702 | Hg-195m | 7.98E-03 |
| | 53000702 | Hg-197 | 1.62E-01 |
| | 53000702 | Hg-197m | 3.99E-04 |
| | 53000702 | Hg-203 | 6.19E-04 |
| | 55000415 | Am-241 | 7.77E-09 |
| | 55000415 | Pu-239 | 8.74E-09 |
| | 55000415 | Th-228 | 2.57E-08 |
| | 55000415 | Th-230 | 2.13E-08 |
| | 55000415 | Th-232 | 1.70E-08 |
| | 55000415 | U-234 | 2.12E-08 |
| | 55000415 | U-238 | 3.26E-08 |
| | 55000415 | Th-234 (p) | 3.26E-08 |
| | 55000415 | Pa-234m (p) | 3.26E-08 |
| | 55000416 | Am-241 | 7.77E-09 |
| | 55000416 | H-3(Gas) | 5.91E+01 |
| | 55000416 | H-3(HTO) | 1.58E+00 |
| | 55000416 | Pu-238 | 1.40E-08 |
| | 55000416 | Pu-239 | 7.25E-08 |
| | 55000416 | Th-228 | 3.70E-08 |
| | 55000416 | Th-232 | 1.68E-08 |
| | 55000416 | U-234 | 4.71E-08 |
| | 55000416 | U-238 | 1.30E-07 |
| | 55000416 | Th-234 (p) | 1.30E-07 |
| | 55000416 | Pa-234m (p) | 1.30E-07 |
| | | | |

NOTES:

^a Radionuclides with the designator "(p)" are short-lived progeny in secular equilibrium with their parent radionuclide; e.g., Ga-68 (progeny) is in equilibrium with Ge-68 (parent).

Table 10. 40-61.94(b)(7) User-supplied Data—
Modeling Parameters for LANL Non Point Sources

LANL Air Activation Sources

| | | Emission | Area of source | Distance to LANL Maximum Dose Location | Direction to LANL Maximum Dose Location |
|-----------------------|-------------------------------------|----------------|----------------|--|---|
| Source | Radionuclide | (Ci) | (m^2) | (m) | |
| TA-53 Switchyard | ⁴¹ Ar ¹¹ C | 0.37 8.94 | 484 484 | 774 774 | NNE NNE |
| TA-53-1L Service Area | ⁴¹ Ar ¹¹ C | 5.45 130.83 | 1.0 1.0 | 943 943 | NNE NNE |
| TA-18 | ⁴¹ Ar | 0.16 | 31,400 | 3,894 | NNE |

Table 11. Environmental Data—FFCA Stations

2002 Effective Dose Equivalent (net in mrem) at Air Sampling Locations around LANL

| - | ` | | - | U | | | | |
|--------------------------------|--------|-------|--------|--------|-------|-------|-------|---------|
| | | | | | | |] | Rounded |
| Site Number and Name | Am-241 | H-3 | Pu-238 | Pu-239 | U-234 | U-235 | U-238 | Total |
| 6 48th Street | -0.001 | 0.009 | 0.000 | -0.003 | 0.000 | 0.001 | 0.000 | 0.01 |
| 8 McDonalds | -0.002 | 0.041 | -0.001 | 0.002 | 0.010 | 0.001 | 0.012 | 0.06 |
| 9 Los Alamos Airport | -0.001 | 0.088 | -0.001 | 0.002 | 0.004 | 0.001 | 0.006 | 0.10 |
| 10 East Gate | 0.001 | 0.068 | 0.000 | -0.004 | 0.006 | 0.002 | 0.009 | 0.08 |
| 11 Well PM-1 (East Jemez Road) | 0.002 | 0.017 | -0.001 | -0.001 | 0.006 | 0.002 | 0.011 | 0.04 |
| 12 Royal Crest Trailer Court | -0.002 | 0.026 | 0.000 | 0.000 | 0.012 | 0.002 | 0.022 | 0.06 |
| 13 Rocket Park | 0.036 | 0.019 | 0.003 | 0.100 | 0.004 | 0.002 | 0.008 | 0.17 |
| 14 Pajarito Acres | -0.006 | 0.010 | 0.000 | 0.001 | 0.006 | 0.002 | 0.008 | 0.02 |
| 15 White Rock Fire Station | -0.003 | 0.013 | 0.001 | 0.007 | 0.009 | 0.002 | 0.009 | 0.04 |
| 16 Nazarene Church | 0.002 | 0.027 | 0.001 | 0.006 | 0.003 | 0.001 | 0.007 | 0.05 |
| 20 TA-21 Area B | 0.003 | 0.069 | 0.002 | 0.023 | 0.007 | 0.001 | 0.010 | 0.12 |
| 32 County Landfill | -0.003 | 0.020 | -0.001 | 0.004 | 0.052 | 0.006 | 0.050 | 0.13 |
| 60 LA Canyon | -0.003 | 0.021 | -0.001 | 0.006 | 0.009 | 0.001 | 0.008 | 0.04 |
| 61 LA Hospital | -0.003 | 0.015 | 0.000 | 0.000 | 0.009 | 0.000 | 0.007 | 0.03 |
| 62 Crossroads Bible Church | 0.003 | 0.036 | 0.000 | 0.014 | 0.012 | 0.003 | 0.018 | 0.09 |
| 63 Monte Rey South | -0.001 | 0.012 | -0.001 | 0.001 | 0.006 | 0.001 | 0.004 | 0.02 |
| 66 Los Alamos Inn—South | 0.003 | 0.029 | 0.000 | 0.165 | 0.009 | 0.000 | 0.007 | 0.21 |
| 67 TA-3 Research Park | 0.000 | 0.015 | 0.000 | 0.001 | 0.013 | 0.002 | 0.013 | 0.04 |
| 68 Airport Road | 0.000 | 0.066 | -0.002 | -0.002 | 0.011 | 0.001 | 0.011 | 0.08 |
| | | | | | | | | |

Table 12. Air Sampler Operation and Analytical Completeness Summary

| Air Sampler | | Percent | | Percent Analytical | | |
|-------------|--------------------|-------------|----------|-----------------------|--|--|
| Site # | Site Name | Run Time | Analysis | Completeness | | |
| 06 | 10th Cturest | 100.0 | | | | |
| 06 | 48th Street | 100.0 | Am-241 | 100.0 | | |
| | | | H-3 | 100.0 | | |
| | | | Pu-238 | 100.0 | | |
| | | | Pu-239 | 100.0 | | |
| | | | U-234 | 100.0 | | |
| | | | U-235 | 100.0 | | |
| | | | U-238 | 100.0 | | |
| 08 | McDonalds | 100.0 | 2 -2 2 | | | |
| | | | Am-241 | 100.0 | | |
| | | | H-3 | 100.0 | | |
| | | | Pu-238 | 100.0 | | |
| | | | Pu-239 | 100.0 | | |
| | | | U-234 | 100.0 | | |
| | | | U-235 | 100.0 | | |
| | | | U-238 | 100.0 | | |
| 09 | Los Alamos Airport | 100.0 | | | | |
| | - | | Am-241 | 100.0 | | |
| | | | H-3 | 100.0 | | |
| | | | Pu-238 | 100.0 | | |
| | | | Pu-239 | 100.0 | | |
| | | | U-234 | 100.0 | | |
| | | | U-235 | 100.0 | | |
| | | | U-238 | 100.0 | | |
| 10 | Eastgate | 100.0 | | | | |
| | | | Am-241 | 100.0 | | |
| | | | H-3 | 100.0 | | |
| | | | Pu-238 | 100.0 | | |
| | | | Pu-239 | 100.0 | | |
| | | | U-234 | 100.0 | | |
| | | | U-235 | 100.0 | | |
| | | | U-238 | 100.0 | | |

Table 12. Air Sampler Operation and Analytical Completeness Summary (continued)

| Air Sampler | | Percent Run | | Percent Analytical |
|-------------|-----------------------------|----------------|----------|-----------------------|
| Site # | Site Name | Time | Analysis | Completeness |
| 11 | Well PM-1 (E. Jemez Road) | 98.4 | | |
| 11 | Wen I Wi-1 (E. Jeniez Road) | 70.4 | Am-241 | 100.0 |
| | | | H-3 | 100.0 |
| | | | Pu-238 | 100.0 |
| | | | Pu-239 | 100.0 |
| | | | U-234 | 100.0 |
| | | | U-235 | 100.0 |
| | | | U-238 | 100.0 |
| 12 | Royal Crest Trailer Court | 98.7 | 2 -2 2 | |
| | , | | Am-241 | 100.0 |
| | | | H-3 | 100.0 |
| | | | Pu-238 | 100.0 |
| | | | Pu-239 | 100.0 |
| | | | U-234 | 100.0 |
| | | | U-235 | 100.0 |
| | | | U-238 | 100.0 |
| 13 | Rocket Park | 98.7 | | |
| | | | Am-241 | 100.0 |
| | | | H-3 | 100.0 |
| | | | Pu-238 | 100.0 |
| | | | Pu-239 | 100.0 |
| | | | U-234 | 100.0 |
| | | | U-235 | 100.0 |
| | | | U-238 | 100.0 |
| 14 | Pajarito Acres | 100.0 | | |
| | 3 | | Am-241 | 100.0 |
| | | | H-3 | 100.0 |
| | | | Pu-238 | 100.0 |
| | | | Pu-239 | 100.0 |
| | | | U-234 | 100.0 |
| | | | U-235 | 100.0 |
| | | | U-238 | 100.0 |
| 15 | White Rock Fire Station | 100.0 | | |
| | | | Am-241 | 100.0 |
| | | | H-3 | 100.0 |
| | | | Pu-238 | 100.0 |
| | | | Pu-239 | 100.0 |
| | | | U-234 | 100.0 |
| | | | U-235 | 100.0 |
| | | | U-238 | 100.0 |

Table 12. Air Sampler Operation and Analytical Completeness Summary (continued)

| Air Sampler | | Percent Run | | Percent Analytical |
|-------------|----------------------------|----------------|----------|-----------------------|
| Site # | Site Name | Time | Analysis | Completeness |
| | | | | |
| 16 | White Rock Nazarene Church | 98.8 | | |
| | | | Am-241 | 100.0 |
| | | | H-3 | 100.0 |
| | | | Pu-238 | 100.0 |
| | | | Pu-239 | 100.0 |
| | | | U-234 | 100.0 |
| | | | U-235 | 100.0 |
| | | | U-238 | 100.0 |
| 20 | TA-21 Area B | 99.3 | | |
| | | | Am-241 | 100.0 |
| | | | H-3 | 100.0 |
| | | | Pu-238 | 100.0 |
| | | | Pu-239 | 100.0 |
| | | | U-234 | 100.0 |
| | | | U-235 | 100.0 |
| | | | U-238 | 100.0 |
| 32 | County Landfill | 100.0 | | |
| | | | Am-241 | 100.0 |
| | | | H-3 | 100.0 |
| | | | Pu-238 | 100.0 |
| | | | Pu-239 | 100.0 |
| | | | U-234 | 100.0 |
| | | | U-235 | 100.0 |
| | | | U-238 | 100.0 |
| 60 | LA Canyon | 99.8 | | |
| | | | Am-241 | 100.0 |
| | | | H-3 | 100.0 |
| | | | Pu-238 | 100.0 |
| | | | Pu-239 | 100.0 |
| | | | U-234 | 100.0 |
| | | | U-235 | 100.0 |
| | | | U-238 | 100.0 |
| 61 | LA Hospital | 100.0 | | |
| | | | Am-241 | 100.0 |
| | | | H-3 | 100.0 |
| | | | Pu-238 | 100.0 |
| | | | Pu-239 | 100.0 |
| | | | U-234 | 100.0 |
| | | | U-235 | 100.0 |
| | | | U-238 | 100.0 |

Table 12. Air Sampler Operation and Analytical Completeness Summary (continued)

| Air Sampler | | Percent Run | | Percent Analytical |
|-------------|--------------------------|----------------|----------|-----------------------|
| Site # | Site Name | Time | Analysis | Completeness |
| (2) | | 100.0 | | |
| 62 | Crossroads Bible Church | 100.0 | Am-241 | 100.0 |
| | | | H-3 | 100.0 |
| | | | Pu-238 | 100.0 |
| | | | Pu-239 | 100.0 |
| | | | U-234 | 100.0 |
| | | | U-235 | 100.0 |
| | | | U-238 | 100.0 |
| 63 | Monte Rey South | 100.0 | 0-238 | 100.0 |
| 03 | Monte Rey South | 100.0 | Am-241 | 100.0 |
| | | | H-3 | 100.0 |
| | | | Pu-238 | 100.0 |
| | | | Pu-239 | 100.0 |
| | | | U-234 | 100.0 |
| | | | U-235 | 100.0 |
| | | | U-238 | 100.0 |
| 66 | Los Alamos Inn - South | 100.0 | 0-238 | 100.0 |
| 00 | Los Alamos IIII - Soutii | 100.0 | Am-241 | 100.0 |
| | | | H-3 | 100.0 |
| | | | Pu-238 | 100.0 |
| | | | Pu-239 | 100.0 |
| | | | U-234 | 100.0 |
| | | | U-235 | 100.0 |
| | | | U-238 | 100.0 |
| 67 | TA-3 Research Park | 100.0 | 0-236 | 100.0 |
| 07 | 1A-3 Research Lark | 100.0 | Am-241 | 100.0 |
| | | | H-3 | 100.0 |
| | | | Pu-238 | 100.0 |
| | | | Pu-239 | 100.0 |
| | | | U-234 | 100.0 |
| | | | U-235 | 100.0 |
| | | | U-238 | 100.0 |
| 68 | Airport Road | 99.6 | 0-230 | 100.0 |
| 00 | / inport itous | 77.0 | Am-241 | 100.0 |
| | | | H-3 | 100.0 |
| | | | Pu-238 | 100.0 |
| | | | Pu-239 | 100.0 |
| | | | U-234 | 100.0 |
| | | | U-235 | 100.0 |
| | | | U-238 | 100.0 |
| | | | S 230 | 100.0 |
| | | | | |

Table 13. LANSCE Monthly Assessments and Summary

Dose at East Gate description **ESIDNUM** Receptor LANSCE-stack-January 53000303 na LANSCE-stack-February 53000303 na LANSCE-stack-March 53000303 na LANSCE-stack-April 53000303 na LANSCE stack-May 53000303 1.13E-05 LANSCE stack-June 53000303 4.16E-05 LANSCE stack-July 53000303 6.07E-05 LANSCE stack-August 53000303 4.61E-05 LANSCE stack-September 53000303 2.81E-05 LANSCE-stack-October 53000303 5.23E-05 LANSCE-stack-November 53000303 5.39E-05 LANSCE-stack-December 53000303 2.91E-05 LANSCE-stack-PVAP* 53000303 2.81E-05 LANSCE-Non-CAP88 Radionuclides 53000303 2.76E-07 LANSCE-stack-January 53000702 na LANSCE-stack-February 53000702 na LANSCE-stack-March 53000702 na LANSCE-stack-April 53000702 na LANSCE stack-May 53000702 8.22E-04 LANSCE stack-June 53000702 1.04E-02 LANSCE stack-July 53000702 9.55E-02 2.94E-01 53000702 LANSCE stack-August LANSCE stack-September 53000702 3.59E-01 LANSCE-stack-October 53000702 1.74E-01 LANSCE-stack-November 53000702 2.12E-01 LANSCE-stack-December 53000702 1.03E-01 LANSCE-stack-PVAP* 53000702 5.13E-04 LANSCE-Non-CAP88 Radionuclides 53000702 2.79E-02 LANSCE-Fugitive Emissions - Switchyard 530003sy 7.58E-03 LANSCE-Fugitive Emissions - 1L Area 5300071L 7.49E-02

LANSCE Summary 1.36E+00

^{*}Annual Value

Table 14. 40-61.92 Effective Dose Equivalent at Selected Public Locations

| | Location | Easting | Northing | Nearest AIRNET Location | AIRNET Number | LANL- Wide EDE (mrem)* |
|----|-----------------------------------|-----------|-----------|------------------------------|------------------|------------------------------|
| 1 | Barranca School | 1,630,910 | 1,783,870 | Barranca School [†] | 04 | 7.23E-02 |
| 2 | Residence Near Urban Park | 1,618,400 | 1,780,000 | Urban Park [†] | 05 | 4.66E-02 |
| 3 | Residence on Fairway Drive | 1,618,602 | 1,776,052 | 48 th Street | 06 | 1.96E-02 |
| 4 | Los Alamos Shell / Trinity Drive | 1,624,450 | 1,775,300 | Los Alamos Inn-S | 66 | 2.35E-01 |
| 5 | Los Alamos McDonald's | 1,626,450 | 1,775,350 | LA McDonald's | 08 | 9.50E-02 |
| 6 | Los Alamos Airport | 1,632,902 | 1,776,247 | Los Alamos Airport | 09 | 1.68E-01 |
| 7 | Tsankawi Visitor Center | 1,648,105 | 1,758,380 | Well PM-1 | 11 | 2.03E-01 |
| 8 | Royal Crest Trailer Court - West | 1,624,256 | 1,773,065 | Royal Crest Tlr. Crt. | 12 | 9.09E-02 |
| 9 | Royal Crest Trailer Court - East | 1,625,778 | 1,772,955 | Royal Crest Trl. Crt. | 12 | 9.59E-02 |
| 10 | Residence near WR Rocket Park | 1,651,950 | 1,755,300 | Rocket Park | 13 | 1.09E-01 |
| 11 | Residence in Pajarito Acres | 1,650,770 | 1,750,520 | Pajarito Acres | 14 | 3.68E-02 |
| 12 | White Rock Fire Station | 1,653,580 | 1,756,630 | WR Fire Station | 15 | 5.61E-02 |
| 13 | White Rock Nazarene Church | 1,648,778 | 1,754,676 | WR Nazarene Ch. | 16 | 6.79E-02 |
| 14 | Bandelier Fire Lookout | 1,635,700 | 1,739,005 | Bandelier [†] | 17 | 3.17E-02 |
| 15 | Residence on Nambe Loop | 1,621,568 | 1,776,046 | Airport Road | 68 | 1.52E-01 |
| 16 | Ponderosa Campground | 1,608,575 | 1,758,460 | TA-49 [†] | 26 | 6.54E-02 |
| 17 | County Landfill Office | 1,620,569 | 1,774,763 | County Landfill | 32 | 1.46E-01 |
| 18 | Los Alamos Ice Rink | 1,617,852 | 1,775,692 | LA Canyon | 60 | 5.50E-02 |
| 19 | Los Alamos Hospital | 1,620,200 | 1,776,300 | LA Hospital | 61 | 4.39E-02 |
| 20 | Crossroads Bible Church | 1,629,200 | 1,776,000 | Cross. Bible Church | 62 | 1.26E-01 |
| 21 | Residence on Monte Rey South | 1,647,976 | 1,750,376 | Monte Rey South | 63 | 3.85E-02 |
| 22 | Los Alamos Inn | 1,624,450 | 1,775,300 | Los Alamos Inn-S | 66 | 2.37E-01 |
| 23 | Research Park | 1,618,300 | 1,774,600 | TA-3 Research Park | 67 | 2.28E-01 |
| 24 | Business on DP Road | 1,630,445 | 1,775,350 | TA-21 Area B | 20 | 1.73E-01 |
| 25 | 2470 East Gate (NNE sector) | 1,638,825 | 1,774,097 | East Gate | 10 | 1.48E+00 |
| 26 | Residence at East Gate (N sector) | 1,638,616 | 1,774,231 | East Gate | 10 | 1.00E+00 |
| 27 | Business at East Gate (NE sector) | 1,640,230 | 1,774,090 | East Gate | 10 | 8.91E-01 |

^{*}Note, to allow for more meaningful comparisons, these doses do not include the estimated contribution from unmonitored point sources.

[†]Note, these samplers are not part of the regular NESHAPs compliance network for LANL.

Table 15. 61.92 Highest Effective Dose Equivalent Summary

| 03002914 CMR Stack 1.02E-06 7.85E-08 03002915 CMR Stack 5.16E-07 5.17E-08 03002920 CMR Stack 3.10E-03 3.23E-04 03002923 CMR Stack 5.85E-05 5.87E-06 03002924 CMR Stack 2.15E-04 2.35E-05 03002928 CMR Stack 1.55E-04 1.54E-05 03002929 CMR Stack 3.18E-04 3.71E-05 03002929 CMR Stack 1.04E-05 1.27E-06 03002931 CMR Stack 2.17E-05 2.20E-06 03002937 CMR Stack 7.81E-06 8.53E-07 03002944 CMR Stack 5.10E-06 5.24E-07 03002945 CMR Stack 2.00E-06 2.23E-07 03002946 CMR Stack 2.90E-06 2.23E-07 03002945 CMR Stack 2.90E-06 2.23E-07 03002946 CMR Stack 2.90E-06 7.37E-07 1602054 WETF Stack 1.90E-02 2.07E-03 18000001 TA-18 Diffuse | ESIDNUM | description | Dose for Release Site Receptor | Dose at East Gate Receptor |
|--|----------|--|-----------------------------------|-------------------------------|
| 03002919 CMR Stack 3.10E-03 3.23E-04 03002920 CMR Stack 5.85E-05 5.87E-06 03002923 CMR Stack 2.15E-04 2.35E-05 03002924 CMR Stack 1.54E-05 03002929 CMR Stack 1.04E-05 1.27E-06 03002929 CMR Stack 1.04E-05 1.27E-06 03002931 CMR Stack 2.17E-05 2.20E-06 03002932 CMR Stack 7.81E-06 8.53E-07 03002937 CMR Stack 7.81E-06 8.53E-07 03002940 CMR Stack 5.10E-06 5.24E-07 03002945 CMR Stack 2.00E-06 2.23E-07 03002946 CMR Stack 2.09E-06 2.32E-07 03010222 Shops Addition Stack 9.95E-06 7.37E-07 16020504 WETF Stack 1.90E-02 2.07E-03 18000001 TA-18 Diffuse Emissions 9.35E-06 9.35E-06 21015505 TSTA Stack 2.05E-02 1.15E-02 2102091 TSFF Stack <td>03002914</td> <td>CMR Stack</td> <td>1.02E-06</td> <td></td> | 03002914 | CMR Stack | 1.02E-06 | |
| 03002920 CMR Stack 5.85E-05 5.87E-06 03002923 CMR Stack 2.15E-04 2.35E-05 03002924 CMR Stack 1.55E-04 1.54E-05 03002929 CMR Stack 3.18E-04 3.71E-05 03002929 CMR Stack 1.04E-05 1.27E-06 03002932 CMR Stack 2.17E-05 2.20E-06 03002933 CMR Stack 7.81E-06 8.53E-07 03002944 CMR Stack 6.52E-08 5.29E-09 03002945 CMR Stack 2.00E-06 2.23E-07 03002946 CMR Stack 2.00E-06 2.23E-07 03002946 CMR Stack 2.93E-05 3.10E-06 03010222 Shops Addition Stack 9.95E-06 7.3TE-07 16020504 WETF Stack 1.90E-02 2.07E-02 1200501 TA-18 Diffuse Emissions 9.35E-06 9.35E-06 21015555 TSTA Stack 2.05E-02 1.15E-02 21020901 TSFF Stack 2.06E-02 1.55E-02 33008606 <td>03002915</td> <td>CMR Stack</td> <td>5.16E-07</td> <td>5.17E-08</td> | 03002915 | CMR Stack | 5.16E-07 | 5.17E-08 |
| 03002923 CMR Stack 2.15E-04 2.35E-05 03002924 CMR Stack 1.55E-04 1.54E-05 03002928 CMR Stack 3.18E-04 3.71E-05 03002929 CMR Stack 1.04E-05 1.27E-06 03002932 CMR Stack 2.17E-05 2.20E-06 03002937 CMR Stack 7.81E-06 8.53E-07 03002944 CMR Stack 5.10E-06 5.24E-07 03002945 CMR Stack 2.00E-06 2.23E-07 03002946 CMR Stack 2.93E-05 3.10E-06 03010222 Shops Addition Stack 9.95E-06 7.37E-07 16020504 WETF Stack 1.90E-02 2.07E-03 1800001 TA-18 Diffuse Emissions 9.35E-06 9.35E-06 210120901 TSFF Stack 2.05E-02 1.15E-02 21020901 TSFF Stack 2.66E-02 1.55E-02 33008606 HP-Site Stack 5.93E-03 7.22E-04 48000107 Radiochemistry Stack/non-CAP88 radionuclides 1.93E-02 1.73E-03 | 03002919 | CMR Stack | 3.10E-03 | 3.23E-04 |
| 03002924 CMR Stack 1.55E-04 1.54E-05 03002928 CMR Stack 3.18E-04 3.71E-05 03002929 CMR Stack 1.04E-05 1.27E-06 03002932 CMR Stack 2.17E-05 2.20E-06 03002933 CMR Stack 7.81E-06 8.53E-07 03002937 CMR Stack 6.52E-08 5.29E-09 03002944 CMR Stack 2.00E-06 5.24E-07 03002945 CMR Stack 2.00E-06 5.24E-07 03002946 CMR Stack 2.93E-05 3.10E-06 03010222 Shops Addition Stack 2.93E-05 3.10E-06 03010222 Shops Addition Stack 9.95E-06 7.3TE-07 16020504 WETF Stack 1.90E-02 2.07E-03 18000001 TA-18 Diffuse Emissions 9.35E-06 9.35E-06 21015505 TSTA Stack 2.05E-02 1.15E-02 21020901 TSFF Stack 2.06E-02 1.55E-02 33008606 HP-Site Stack 5.93E-03 7.22E-04 | 03002920 | CMR Stack | 5.85E-05 | 5.87E-06 |
| 03002928 CMR Stack 3.18E-04 3.71E-05 03002929 CMR Stack 1.04E-05 1.27E-06 03002932 CMR Stack 2.17E-05 2.20E-06 03002933 CMR Stack 7.81E-06 8.53E-07 03002937 CMR Stack 6.52E-08 5.29E-09 03002944 CMR Stack 5.10E-06 5.24E-07 03002945 CMR Stack 2.00E-06 2.23E-07 03002946 CMR Stack 2.93E-05 3.10E-06 03010222 Shops Addition Stack 9.95E-06 7.3TE-07 16020504 WETF Stack 1.90E-02 2.07E-03 18000001 TA-18 Diffuse Emissions 9.35E-06 9.35E-06 21015505 TSTA Stack 2.05E-02 1.15E-02 21020901 TSFF Stack 2.66E-02 1.55E-02 33008606 HP-Site Stack 5.93E-03 7.22E-04 48000107 Radiochemistry Stack/non-CAP88 radionuclides 1.93E-02 1.73E-07 48000154 Radiochemistry Stack/non CAP88 radionuclides 5.30E-07 | 03002923 | CMR Stack | 2.15E-04 | 2.35E-05 |
| 03002929 CMR Stack 1.04E-05 1.27E-06 03002932 CMR Stack 2.17E-05 2.20E-06 03002933 CMR Stack 7.81E-06 8.53E-07 03002937 CMR Stack 6.52E-08 5.29E-09 03002944 CMR Stack 5.10E-06 5.24E-07 03002945 CMR Stack 2.00E-06 2.23E-07 03002946 CMR Stack 2.93E-05 3.10E-06 03010222 Shops Addition Stack 2.95E-05 3.10E-06 03010222 Shops Addition Stack 9.95E-06 7.37E-07 16020504 WETF Stack 1.90E-02 2.07E-03 18000001 TA-18 Diffuse Emissions 9.35E-06 9.35E-06 21015505 TSTA Stack 2.05E-02 1.15E-02 21020901 TSFF Stack 2.66E-02 1.55E-02 33008606 HP-Site Stack 2.66E-02 1.55E-02 48000107 Radiochemistry Stack/non-CAP88 radionuclides 1.93E-02 1.73E-03 48000108 Radiochemistry Stack/non CAP88 radionuclides < | 03002924 | CMR Stack | 1.55E-04 | 1.54E-05 |
| 03002932 CMR Stack 2.17E-05 2.20E-06 03002933 CMR Stack 7.81E-06 8.53E-07 03002937 CMR Stack 6.52E-08 5.29E-09 03002944 CMR Stack 5.10E-06 5.24E-07 03002945 CMR Stack 2.00E-06 2.23E-07 03002946 CMR Stack 2.93E-05 3.10E-06 03010222 Shops Addition Stack 9.95E-06 7.37E-07 16020504 WETF Stack 1.90E-02 2.07E-03 18000001 TA-18 Diffuse Emissions 9.35E-06 9.35E-06 21015505 TSTA Stack 2.05E-02 1.15E-02 21020901 TSFF Stack 2.66E-02 1.55E-02 33008606 HP-Site Stack 2.66E-02 1.55E-02 34000417 W-Site Stack 5.93E-03 7.22E-04 48000107 Radiochemistry Stack/non-CAP88 radionuclides 1.93E-02 1.73E-03 48000154 Radiochemistry Stack/non CAP88 radionuclides 6.17E-05 5.14E-06 500004010 Waste Management Stack | 03002928 | CMR Stack | 3.18E-04 | 3.71E-05 |
| 03002933 CMR Stack 7.81E-06 8.53E-07 03002937 CMR Stack 6.52E-08 5.29E-09 03002945 CMR Stack 5.10E-06 5.24E-07 03002946 CMR Stack 2.00E-06 2.23E-07 03010222 Shops Addition Stack 2.93E-05 3.10E-06 03010222 Shops Addition Stack 9.95E-06 7.37E-07 16020504 WETF Stack 1.90E-02 2.07E-03 1800001 TA-18 Diffuse Emissions 9.35E-06 9.35E-06 21015505 TSTA Stack 2.05E-02 1.15E-02 21020901 TSFF Stack 2.66E-02 1.55E-02 33008606 HP-Site Stack 5.93E-03 7.22E-04 48000107 Radiochemistry Stack/non-CAP88 radionuclides 1.93E-02 1.73E-03 48000154 Radiochemistry Stack/non CAP88 radionuclides 6.17E-05 5.14E-06 50000701 Waste Management Stack 5.00E-07 5.62E-08 50003030 Waste Management Stack 2.20E-07 5.62E-08 5000603 | 03002929 | CMR Stack | 1.04E-05 | 1.27E-06 |
| 03002937 CMR Stack 5.29E-08 5.29E-09 03002944 CMR Stack 5.10E-06 5.24E-07 03002945 CMR Stack 2.00E-06 2.23E-07 03002946 CMR Stack 2.93E-05 3.10E-06 03010222 Shops Addition Stack 9.95E-06 7.37E-07 16020504 WETF Stack 1.90E-02 2.07E-03 18000001 TA-18 Diffuse Emissions 9.35E-06 9.35E-06 21015505 TSTA Stack 2.05E-02 1.15E-02 21020901 TSFF Stack 2.66E-02 1.55E-02 33008606 HP-Site Stack 5.93E-03 7.22E-04 48000107 Radiochemistry Stack/non-CAP88 radionuclides 1.93E-02 1.73E-03 48000154 Radiochemistry Stack/non CAP88 radionuclides 6.17E-05 5.14E-06 50003701 Waste Management Stack 7.40E-06 2.03E-06 50003701 Waste Management Stack 1.65E-07 4.00E-08 53000303 LANSCE-Stack-Annual 3.51E-04 3.51E-04 530000303 <t< td=""><td>03002932</td><td>CMR Stack</td><td>2.17E-05</td><td>2.20E-06</td></t<> | 03002932 | CMR Stack | 2.17E-05 | 2.20E-06 |
| 03002944 CMR Stack 5.10E-06 5.24E-07 03002945 CMR Stack 2.00E-06 2.23E-07 03002946 CMR Stack 2.93E-05 3.10E-06 03010222 Shops Addition Stack 9.95E-06 7.37E-07 16020504 WETF Stack 1.90E-02 2.07E-03 18000001 TA-18 Diffuse Emissions 9.35E-06 9.35E-06 21015505 TSTA Stack 2.05E-02 1.15E-02 21020901 TSFF Stack 2.66E-02 1.55E-02 33008606 HP-Site Stack 5.93E-03 7.22E-04 41000417 W-Site Stack 1.55E-03 2.84E-04 48000107 Radiochemistry Stack/non-CAP88 radionuclides 1.93E-02 1.73E-03 48000154 Radiochemistry Stack/non CAP88 radionuclides 6.17E-05 5.14E-06 50000102 Waste Management Stack 7.40E-06 2.03E-06 50003701 Waste Management Stack 2.20E-07 5.62E-08 50006903 Waste Management Stack 2.76E-07 2.76E-07 53000303 | 03002933 | CMR Stack | 7.81E-06 | 8.53E-07 |
| 03002945 CMR Stack 2.00E-06 2.23E-07 03002946 CMR Stack 2.93E-05 3.10E-06 03010222 Shops Addition Stack 9.95E-06 7.37E-07 16020504 WETF Stack 1.90E-02 2.07E-03 18000001 TA-18 Diffuse Emissions 9.35E-06 9.35E-06 21015505 TSTA Stack 2.05E-02 1.15E-02 21020901 TSFF Stack 2.66E-02 1.55E-03 33008606 HP-Site Stack 5.93E-03 7.22E-04 41000417 W-Site Stack 1.55E-03 2.84E-04 48000107 Radiochemistry Stack/non-CAP88 radionuclides 1.93E-02 1.73E-03 48000154 Radiochemistry Stack/non CAP88 radionuclides 6.17E-05 5.14E-06 50000102 Waste Management Stack 7.40E-06 2.03E-06 50003701 Waste Management Stack 2.20E-07 5.62E-08 50006903 Waste Management Stack 1.65E-07 4.00E-08 53000303 LANSCE-Stack-Annual 3.51E-04 3.51E-04 530000702 | 03002937 | CMR Stack | 6.52E-08 | 5.29E-09 |
| 03002946 CMR Stack 2.93E-05 3.10E-06 03010222 Shops Addition Stack 9.95E-06 7.37E-07 16020504 WETF Stack 1.90E-02 2.07E-03 18000001 TA-18 Diffuse Emissions 9.35E-06 9.35E-06 21015505 TSTA Stack 2.05E-02 1.15E-02 21020901 TSFF Stack 2.66E-02 1.55E-02 33008606 HP-Site Stack 5.93E-03 7.22E-04 41000417 W-Site Stack 1.55E-03 7.22E-04 48000107 Radiochemistry Stack/non-CAP88 radionuclides 1.93E-02 1.73E-03 48000154 Radiochemistry Stack/non CAP88 radionuclides 6.17E-05 5.14E-06 50000102 Waste Management Stack 7.40E-06 2.03E-06 50003701 Waste Management Stack 2.20E-07 5.62E-08 50006903 Waste Management Stack 1.65E-07 4.00E-08 53000303 LANSCE-Stack-Annual 3.51E-04 3.51E-04 530000702 LANSCE-Stack-Annual 1.25E+00 1.25E+00 <t< td=""><td>03002944</td><td>CMR Stack</td><td>5.10E-06</td><td>5.24E-07</td></t<> | 03002944 | CMR Stack | 5.10E-06 | 5.24E-07 |
| 03010222 Shops Addition Stack 9.95E-06 7.37E-07 16020504 WETF Stack 1.90E-02 2.07E-03 18000001 TA-18 Diffuse Emissions 9.35E-06 9.35E-06 21015505 TSTA Stack 2.05E-02 1.15E-02 21020901 TSFF Stack 2.66E-02 1.55E-02 33008606 HP-Site Stack 5.93E-03 7.22E-04 41000417 W-Site Stack 1.55E-03 2.84E-04 48000107 Radiochemistry Stack/non-CAP88 radionuclides 1.93E-02 1.73E-03 48000154 Radiochemistry Stack/non CAP88 radionuclides 6.17E-05 5.14E-06 50000102 Waste Management Stack 7.40E-06 2.03E-06 50003701 Waste Management Stack 2.20E-07 5.62E-08 50006903 Waste Management Stack 1.65E-07 4.00E-08 53000303 LANSCE-Stack-Annual 3.51E-04 3.51E-04 53000702 LANSCE-Stack/non CAP88 radionuclides 2.76E-07 2.76E-07 53000702 LANSCE-Stack/non CAP88 radionuclides 2.79E-02 | 03002945 | CMR Stack | 2.00E-06 | 2.23E-07 |
| 16020504 WETF Stack 1.90E-02 2.07E-03 18000001 TA-18 Diffuse Emissions 9.35E-06 9.35E-06 21015505 TSTA Stack 2.05E-02 1.15E-02 21020901 TSFF Stack 2.66E-02 1.55E-02 33008606 HP-Site Stack 5.93E-03 7.22E-04 41000417 W-Site Stack 1.55E-03 2.84E-04 48000107 Radiochemistry Stack/non-CAP88 radionuclides 1.93E-02 1.73E-03 48000154 Radiochemistry Stack/non CAP88 radionuclides 6.17E-05 5.14E-06 50000102 Waste Management Stack 7.40E-06 2.03E-06 50003701 Waste Management Stack 2.20E-07 5.62E-08 50006903 Waste Management Stack 1.65E-07 4.00E-08 53000303 LANSCE-Stack-Annual 3.51E-04 3.51E-04 53000303 LANSCE-Stack/non CAP88 radionuclides 2.76E-07 2.76E-07 53000702 LANSCE-Stack-Annual 1.25E+00 1.25E+00 5300071L LANSCE-Stack/non CAP88 radionuclides 2.79E-02 2 | 03002946 | CMR Stack | 2.93E-05 | 3.10E-06 |
| 18000001 TA-18 Diffuse Emissions 9.35E-06 9.35E-06 21015505 TSTA Stack 2.05E-02 1.15E-02 21020901 TSFF Stack 2.66E-02 1.55E-02 33008606 HP-Site Stack 5.93E-03 7.22E-04 41000417 W-Site Stack 1.55E-03 2.84E-04 48000107 Radiochemistry Stack/non-CAP88 radionuclides 1.93E-02 1.73E-03 48000154 Radiochemistry Stack/non CAP88 radionuclides 6.17E-05 5.14E-06 48000160 Radiochemistry Stack/non CAP88 radionuclides 6.17E-05 5.14E-06 50003701 Waste Management Stack 7.40E-06 2.03E-06 50006903 Waste Management Stack 2.20E-07 5.62E-08 53000303 LANSCE-Stack-Annual 3.51E-04 3.51E-04 53000303 LANSCE Fuguitive Emissions-Switch Yard 7.58E-03 7.58E-03 53000702 LANSCE-Stack/non CAP88 radionuclides 2.79E-02 2.79E-02 53000712 LANSCE-Stack/non CAP88 radionuclides 2.79E-02 2.79E-02 53000712 LANSCE-Stack/n | 03010222 | Shops Addition Stack | 9.95E-06 | 7.37E-07 |
| 21015505 TSTA Stack 2.05E-02 1.15E-02 21020901 TSFF Stack 2.66E-02 1.55E-02 33008606 HP-Site Stack 5.93E-03 7.22E-04 41000417 W-Site Stack 1.55E-03 2.84E-04 48000107 Radiochemistry Stack/non-CAP88 radionuclides 1.93E-02 1.73E-03 48000154 Radiochemistry Stack 5.30E-07 4.62E-08 48000160 Radiochemistry Stack/non CAP88 radionuclides 6.17E-05 5.14E-06 50000102 Waste Management Stack 7.40E-06 2.03E-06 50003701 Waste Management Stack 2.20E-07 5.62E-08 50006903 Waste Management Stack 1.65E-07 4.00E-08 53000303 LANSCE-Stack-Annual 3.51E-04 3.51E-04 53000303 LANSCE Fuguitive Emissions-Switch Yard 7.58E-03 7.58E-03 53000702 LANSCE-Stack/non CAP88 radionuclides 2.79E-02 2.79E-02 5300071L LANSCE Fuguitive Emissions-IL Service Area 7.49E-02 7.49E-02 55000416 Plutonium Facility Stack | 16020504 | WETF Stack | 1.90E-02 | 2.07E-03 |
| 21020901 TSFF Stack 2.66E-02 1.55E-02 33008606 HP-Site Stack 5.93E-03 7.22E-04 41000417 W-Site Stack 1.55E-03 2.84E-04 48000107 Radiochemistry Stack/non-CAP88 radionuclides 1.93E-02 1.73E-03 48000154 Radiochemistry Stack 5.30E-07 4.62E-08 48000160 Radiochemistry Stack/non CAP88 radionuclides 6.17E-05 5.14E-06 50000102 Waste Management Stack 7.40E-06 2.03E-06 50003701 Waste Management Stack 2.20E-07 5.62E-08 50006903 Waste Management Stack 1.65E-07 4.00E-08 53000303 LANSCE-Stack-Annual 3.51E-04 3.51E-04 53000303 LANSCE-Stack/non CAP88 radionuclides 2.76E-07 2.76E-07 53000090 LANSCE Fuguitive Emissions-Switch Yard 7.58E-03 7.58E-03 53000702 LANSCE-Stack/non CAP88 radionuclides 2.79E-02 2.79E-02 5300071L LANSCE Fuguitive Emissions-1L Service Area 7.49E-02 7.49E-02 55000416 Plutoni | 18000001 | TA-18 Diffuse Emissions | 9.35E-06 | 9.35E-06 |
| 33008606 HP-Site Stack 5.93E-03 7.22E-04 41000417 W-Site Stack 1.55E-03 2.84E-04 48000107 Radiochemistry Stack/non-CAP88 radionuclides 1.93E-02 1.73E-03 48000154 Radiochemistry Stack 5.30E-07 4.62E-08 48000160 Radiochemistry Stack/non CAP88 radionuclides 6.17E-05 5.14E-06 50003701 Waste Management Stack 7.40E-06 2.03E-06 50003701 Waste Management Stack 2.20E-07 5.62E-08 50006903 Waste Management Stack 1.65E-07 4.00E-08 53000303 LANSCE-Stack-Annual 3.51E-04 3.51E-04 53000303 LANSCE-Stack/non CAP88 radionuclides 2.76E-07 2.76E-07 53000702 LANSCE-Stack-Annual 1.25E+00 1.25E+00 53000702 LANSCE-Stack/non CAP88 radionuclides 2.79E-02 2.79E-02 5300071L LANSCE Fuguitive Emissions-IL Service Area 7.49E-02 7.49E-02 55000416 Plutonium Facility Stack 1.98E-05 2.77E-06 55000416 Plutonium Fa | 21015505 | TSTA Stack | 2.05E-02 | 1.15E-02 |
| 41000417 W-Site Stack 1.55E-03 2.84E-04 48000107 Radiochemistry Stack/non-CAP88 radionuclides 1.93E-02 1.73E-03 48000154 Radiochemistry Stack 5.30E-07 4.62E-08 48000160 Radiochemistry Stack/non CAP88 radionuclides 6.17E-05 5.14E-06 50000102 Waste Management Stack 7.40E-06 2.03E-06 50003701 Waste Management Stack 2.20E-07 5.62E-08 50006903 Waste Management Stack 1.65E-07 4.00E-08 53000303 LANSCE-Stack-Annual 3.51E-04 3.51E-04 53000303 LANSCE-Stack/non CAP88 radionuclides 2.76E-07 2.76E-07 53000090 LANSCE Fuguitive Emissions-Switch Yard 7.58E-03 7.58E-03 53000702 LANSCE-Stack/non CAP88 radionuclides 2.79E-02 2.79E-02 5300071L LANSCE Fuguitive Emissions-1L Service Area 7.49E-02 7.49E-02 55000416 Plutonium Facility Stack 1.98E-05 2.77E-06 55000416 Plutonium Facility Stack 4.64E-03 8.81E-04 99000000 | 21020901 | TSFF Stack | 2.66E-02 | 1.55E-02 |
| 48000107 Radiochemistry Stack/non-CAP88 radionuclides 1.93E-02 1.73E-03 48000154 Radiochemistry Stack 5.30E-07 4.62E-08 48000160 Radiochemistry Stack/non CAP88 radionuclides 6.17E-05 5.14E-06 50000102 Waste Management Stack 7.40E-06 2.03E-06 50003701 Waste Management Stack 2.20E-07 5.62E-08 50006903 Waste Management Stack 1.65E-07 4.00E-08 53000303 LANSCE-Stack-Annual 3.51E-04 3.51E-04 53000303 LANSCE-Stack/non CAP88 radionuclides 2.76E-07 2.76E-07 530000sy LANSCE Fuguitive Emissions-Switch Yard 7.58E-03 7.58E-03 53000702 LANSCE-Stack/non CAP88 radionuclides 2.79E-02 2.79E-02 5300071L LANSCE Fuguitive Emissions-1L Service Area 7.49E-02 7.49E-02 55000415 Plutonium Facility Stack 1.98E-05 2.77E-06 55000416 Plutonium Facility Stack 4.64E-03 8.81E-04 99000000 Unmonited Stacks-gross 2.12E-01 2.12E-01 | 33008606 | HP-Site Stack | 5.93E-03 | 7.22E-04 |
| 48000154 Radiochemsitry Stack 5.30E-07 4.62E-08 48000160 Radiochemistry Stack/non CAP88 radionuclides 6.17E-05 5.14E-06 50000102 Waste Management Stack 7.40E-06 2.03E-06 50003701 Waste Management Stack 2.20E-07 5.62E-08 50006903 Waste Management Stack 1.65E-07 4.00E-08 53000303 LANSCE-Stack-Annual 3.51E-04 3.51E-04 53000303 LANSCE-Stack/non CAP88 radionuclides 2.76E-07 2.76E-07 5300009y LANSCE Fuguitive Emissions-Switch Yard 7.58E-03 7.58E-03 53000702 LANSCE-Stack/non CAP88 radionuclides 2.79E-02 2.79E-02 5300071L LANSCE Fuguitive Emissions-1L Service Area 7.49E-02 7.49E-02 55000415 Plutonium Facility Stack 1.98E-05 2.77E-06 55000416 Plutonium Facility Stack 4.64E-03 8.81E-04 99000000 Unmonited Stacks-gross 2.12E-01 2.12E-01 | 41000417 | W-Site Stack | 1.55E-03 | 2.84E-04 |
| 48000160 Radiochemistry Stack/non CAP88 radionuclides 6.17E-05 5.14E-06 50000102 Waste Management Stack 7.40E-06 2.03E-06 50003701 Waste Management Stack 2.20E-07 5.62E-08 50006903 Waste Management Stack 1.65E-07 4.00E-08 53000303 LANSCE-Stack-Annual 3.51E-04 3.51E-04 53000303 LANSCE-Stack/non CAP88 radionuclides 2.76E-07 2.76E-07 53000090 LANSCE Fuguitive Emissions-Switch Yard 7.58E-03 7.58E-03 53000702 LANSCE-Stack/non CAP88 radionuclides 2.79E-02 2.79E-02 5300071L LANSCE Fuguitive Emissions-1L Service Area 7.49E-02 7.49E-02 55000415 Plutonium Facility Stack 1.98E-05 2.77E-06 55000416 Plutonium Facility Stack 4.64E-03 8.81E-04 99000000 Unmonited Stacks-gross 2.12E-01 2.12E-01 | 48000107 | Radiochemistry Stack/non-CAP88 radionuclides | 1.93E-02 | 1.73E-03 |
| 50000102 Waste Management Stack 7.40E-06 2.03E-06 50003701 Waste Management Stack 2.20E-07 5.62E-08 50006903 Waste Management Stack 1.65E-07 4.00E-08 53000303 LANSCE-Stack-Annual 3.51E-04 3.51E-04 53000303 LANSCE-Stack/non CAP88 radionuclides 2.76E-07 2.76E-07 53000039 LANSCE Fuguitive Emissions-Switch Yard 7.58E-03 7.58E-03 53000702 LANSCE-Stack-Annual 1.25E+00 1.25E+00 53000702 LANSCE-Stack/non CAP88 radionuclides 2.79E-02 2.79E-02 5300071L LANSCE Fuguitive Emissions-1L Service Area 7.49E-02 7.49E-02 55000415 Plutonium Facility Stack 1.98E-05 2.77E-06 55000416 Plutonium Facility Stack 4.64E-03 8.81E-04 99000000 Unmonited Stacks-gross 2.12E-01 2.12E-01 | 48000154 | Radiochemsitry Stack | 5.30E-07 | 4.62E-08 |
| 50003701 Waste Management Stack 2.20E-07 5.62E-08 50006903 Waste Management Stack 1.65E-07 4.00E-08 53000303 LANSCE-Stack-Annual 3.51E-04 3.51E-04 53000303 LANSCE-Stack/non CAP88 radionuclides 2.76E-07 2.76E-07 530000sy LANSCE Fuguitive Emissions-Switch Yard 7.58E-03 7.58E-03 53000702 LANSCE-Stack-Annual 1.25E+00 1.25E+00 53000702 LANSCE-Stack/non CAP88 radionuclides 2.79E-02 2.79E-02 5300071L LANSCE Fuguitive Emissions-1L Service Area 7.49E-02 7.49E-02 55000415 Plutonium Facility Stack 1.98E-05 2.77E-06 55000416 Plutonium Facility Stack 4.64E-03 8.81E-04 99000000 Unmonited Stacks-gross 2.12E-01 2.12E-01 | 48000160 | Radiochemistry Stack/non CAP88 radionuclides | 6.17E-05 | 5.14E-06 |
| 50006903 Waste Management Stack 1.65E-07 4.00E-08 53000303 LANSCE-Stack-Annual 3.51E-04 3.51E-04 53000303 LANSCE-Stack/non CAP88 radionuclides 2.76E-07 2.76E-07 530000sy LANSCE Fuguitive Emissions-Switch Yard 7.58E-03 7.58E-03 53000702 LANSCE-Stack-Annual 1.25E+00 1.25E+00 53000702 LANSCE-Stack/non CAP88 radionuclides 2.79E-02 2.79E-02 5300071L LANSCE Fuguitive Emissions-1L Service Area 7.49E-02 7.49E-02 55000415 Plutonium Facility Stack 1.98E-05 2.77E-06 55000416 Plutonium Facility Stack 4.64E-03 8.81E-04 99000000 Unmonited Stacks-gross 2.12E-01 2.12E-01 | 50000102 | Waste Management Stack | 7.40E-06 | 2.03E-06 |
| 53000303 LANSCE-Stack-Annual 3.51E-04 3.51E-04 53000303 LANSCE-Stack/non CAP88 radionuclides 2.76E-07 2.76E-07 530000sy LANSCE Fuguitive Emissions-Switch Yard 7.58E-03 7.58E-03 53000702 LANSCE-Stack-Annual 1.25E+00 1.25E+00 53000702 LANSCE-Stack/non CAP88 radionuclides 2.79E-02 2.79E-02 5300071L LANSCE Fuguitive Emissions-1L Service Area 7.49E-02 7.49E-02 55000415 Plutonium Facility Stack 1.98E-05 2.77E-06 55000416 Plutonium Facility Stack 4.64E-03 8.81E-04 99000000 Unmonited Stacks-gross 2.12E-01 2.12E-01 | 50003701 | Waste Management Stack | 2.20E-07 | 5.62E-08 |
| 53000303 LANSCE-Stack/non CAP88 radionuclides 2.76E-07 2.76E-07 530000sy LANSCE Fuguitive Emissions-Switch Yard 7.58E-03 7.58E-03 53000702 LANSCE-Stack-Annual 1.25E+00 1.25E+00 53000702 LANSCE-Stack/non CAP88 radionuclides 2.79E-02 2.79E-02 5300071L LANSCE Fuguitive Emissions-1L Service Area 7.49E-02 7.49E-02 55000415 Plutonium Facility Stack 1.98E-05 2.77E-06 55000416 Plutonium Facility Stack 4.64E-03 8.81E-04 99000000 Unmonited Stacks-gross 2.12E-01 2.12E-01 | 50006903 | Waste Management Stack | 1.65E-07 | 4.00E-08 |
| 530000sy LANSCE Fuguitive Emissions-Switch Yard 7.58E-03 7.58E-03 53000702 LANSCE-Stack-Annual 1.25E+00 1.25E+00 53000702 LANSCE-Stack/non CAP88 radionuclides 2.79E-02 2.79E-02 5300071L LANSCE Fuguitive Emissions-1L Service Area 7.49E-02 7.49E-02 55000415 Plutonium Facility Stack 1.98E-05 2.77E-06 55000416 Plutonium Facility Stack 4.64E-03 8.81E-04 99000000 Unmonited Stacks-gross 2.12E-01 2.12E-01 | 53000303 | LANSCE-Stack-Annual | 3.51E-04 | 3.51E-04 |
| 53000702 LANSCE-Stack-Annual 1.25E+00 1.25E+00 53000702 LANSCE-Stack/non CAP88 radionuclides 2.79E-02 2.79E-02 5300071L LANSCE Fuguitive Emissions-1L Service Area 7.49E-02 7.49E-02 55000415 Plutonium Facility Stack 1.98E-05 2.77E-06 55000416 Plutonium Facility Stack 4.64E-03 8.81E-04 99000000 Unmonited Stacks-gross 2.12E-01 2.12E-01 | 53000303 | LANSCE-Stack/non CAP88 radionuclides | 2.76E-07 | 2.76E-07 |
| 53000702 LANSCE-Stack/non CAP88 radionuclides 2.79E-02 2.79E-02 5300071L LANSCE Fuguitive Emissions-1L Service Area 7.49E-02 7.49E-02 55000415 Plutonium Facility Stack 1.98E-05 2.77E-06 55000416 Plutonium Facility Stack 4.64E-03 8.81E-04 99000000 Unmonited Stacks-gross 2.12E-01 2.12E-01 | 530000sy | LANSCE Fuguitive Emissions-Switch Yard | 7.58E-03 | 7.58E-03 |
| 5300071L LANSCE Fuguitive Emissions-1L Service Area 7.49E-02 55000415 Plutonium Facility Stack 1.98E-05 55000416 Plutonium Facility Stack 4.64E-03 99000000 Unmonited Stacks-gross 2.12E-01 | 53000702 | LANSCE-Stack-Annual | 1.25E+00 | 1.25E+00 |
| 55000415 Plutonium Facility Stack 1.98E-05 2.77E-06 55000416 Plutonium Facility Stack 4.64E-03 8.81E-04 99000000 Unmonited Stacks-gross 2.12E-01 2.12E-01 | 53000702 | LANSCE-Stack/non CAP88 radionuclides | 2.79E-02 | 2.79E-02 |
| 55000416 Plutonium Facility Stack 4.64E-03 8.81E-04 99000000 Unmonited Stacks-gross 2.12E-01 2.12E-01 | 5300071L | LANSCE Fuguitive Emissions-1L Service Area | 7.49E-02 | 7.49E-02 |
| 99000000 Unmonited Stacks-gross 2.12E-01 2.12E-01 | 55000415 | Plutonium Facility Stack | 1.98E-05 | 2.77E-06 |
| | 55000416 | Plutonium Facility Stack | 4.64E-03 | 8.81E-04 |
| 00000010 A: 0 1 N / D 013E 03 | 99000000 | Unmonited Stacks-gross | 2.12E-01 | 2.12E-01 |
| 99000010 Air-Sampler Net Dose 8.13E-02 8.13E-02 | 99000010 | Air-Sampler Net Dose | 8.13E-02 | 8.13E-02 |

total **1.75E+00 1.69E+00**

61.94(b)(9) Certification

| I certify under penalty of law that I have personally exar | nined and am familiar with the information |
|--|--|
| submitted herein and based on my inquiry of those individuals | immediately responsible for obtaining the |
| information, I believe that the submitted information is true, accura | te, and complete. I am aware that there are |
| significant penalties for submitting false information including the p | ossibility of fine and imprisonment (See, 18 |
| USC., 1001). | |
| | |
| | |
| | |
| | |
| | |
| | |
| | |
| Signature: | Date: |
| Ralph E. Erickson, Owner | |
| Manager | |
| Los Alamos Site Operations U.S. Department of Energy | |
| 1 33 | |
| | |
| | |
| | |
| | |
| | |
| | |
| Signature: | Date: |

Beverly Ramsey, Operator Director, Risk Reduction and Environmental Stewardship Division Los Alamos National Laboratory

References for Text

- Los Alamos National Laboratory, "A Special Edition of the SWEIS Yearbook—Description of Technical Areas and Facilities at Los Alamos National Laboratory" Los Alamos National Laboratory report LA-CP-02-75 (2002).
- 2. U.S. Department of Energy, "Site-Wide Environmental Impact Statement for Continued Operation of the Los Alamos National Laboratory," Vol. Summary, DOE/EIS 0238, Albuquerque, New Mexico, (January 1999).
- 3. K. W. Jacobson, S. Duffy, and K. Kowalewsky, "Population and Agricultural Data Arrays for the Los Alamos National Laboratory," Los Alamos National Laboratory report LA-13469-MS, (1998).
- 4. S. D. Terp, "2001 Radioactive Materials Usage Survey for Point Sources," Los Alamos National Laboratory report LA-UR-02-254 (2002).
- 5. Los Alamos National Laboratory, "Performance Requirements for Air Quality," Air Quality Group Laboratory Implementation Requirement LPR 404-10-00.0 (1998).
- 6. U.S. Environmental Protection Agency, "Federal Register", Vol. 60, No. 107 (June 5, 1995).
- 7. U.S. Environmental Protection Agency, "The Clean Air Act Assessment Package–1988 (CAP-88): A Dose and Risk Assessment Methodology for Radionuclide Emissions to Air," Vol. 1: User's Manual, EPA/Washington D.C. (1990).
- 8. Radiation Shielding Information Center, "CAP-88 Clean Air Act Assessment Package," Oak Ridge National Laboratory, Tennessee (1990).
- 9. Frank Marcinowski, Acting Director, Radiation Protection Division, "Criteria to Determine Whether a Leased Facility at Department of Energy (DOE) is Subject to Subpart H," Office of Radiation and Indoor Air, U.S. Environmental Protection Agency (March 26, 2001).
- U.S. Department of Energy, "External Dose-Rate Conversion Factors for Calculation of Dose to the Public," DOE/ES-0070 (July 1988).
- U.S. Department of Energy, "Internal Dose Conversion Factors for Calculation of Dose to the Public," DOE/EH-0071 (July 1988).
- 12. Keith F. Eckerman, Anthony B. Wolbarst, and Allan C.B. Richardson, Federal Guidance Report No. 11, "Limiting Values of Radionuclide Intake and Air Concentration And Dose Conversion Factors for Inhalation, Submersion, and Ingestion," Office of Radiation Programs, U.S. Environmental Protection Agency, Washington D.C., (1988).
- 13. K.F. Eckerman and J.C. Ryman, Federal Guidance Report No. 12, "External Exposures to Radionuclides in Air, Water, and Soil Exposure-to-Dose Coefficients for General Application," U.S. Environmental Protection Agency, Washington, D.C., (1993).
- Keith W. Jacobson, "Non CAP88 Radionuclides Detected in 2002 LANL Air Effluents," letter to Mr. George Brozowski, Radiation Program Manager, Multimedia Planning and Permitting Division U.S Environmental Protection Agency, Region VI (May 20, 2003).
- 15. U.S. Environmental Protection Agency, "National Emission Standards for Emissions of Radionuclides other than Radon from Department of Energy Facilities," Code of Federal Regulations, Title 40, Part 61.90,

Subpart H (1989).

- 16. Bart Eklund, "Measurements of Emission Fluxes from Technical Area 54, Areas G and L," Radian Corporation report, Austin, Texas (1995).
- 17. Los Alamos National Laboratory, "Performance Assessment and Composite Analysis for Los Alamos National Laboratory Materials Disposal Area G," Los Alamos National Laboratory report LA-UR9785 (1997).

2001 LANL Radionuclide Emissions Report Errata as noted by K.W. Jacobson

The distance to the LANL Highest Dose location given on Table 5 for ESHIDNUM 48000154 should have read 4714 m versus the value given of 4694 m.