



IDAHO INFORMATION GUIDE:

LOCATING MINING CLAIMS



August 2008

Table of Contents

Section I (General Information)	
Mining Claim Fee Requirements	3
BLM Letter	4
Frequently Asked Questions (FAQ)	5-6
Land Description Diagram	7-8
Placer Mining Claim	9-11
Lode Mining Claim	12-14
8	
Section II (Regulations)	
US Code Title 30 Chapter 2	16-19
1	
Section III (Forms)	
Mining Claim Location Notice	21-22
Maintenance Fee Waiver Certification	23-24
Affidavit of Assessment	25-26
Claim Maintenance Fee	27-28
Notice of Intent to Hold	29-30
Relinquishment	31
remiquisiment	
Section IV (Checking Claims in LR 2000)	
Quick User guide	33-36
Section V (Miscellaneous)	
Filing Requirements	38
BLM Maps for Purchase	39
Price List	40-41
Idaho BLM Offices & Phone Numbers	42
Helpful Websites	
http://www.blm.gov/wo/st/en/res/Public_Room.html	
http://www.blm.gov/lr2000/index.htm	
https://www.blm.gov/FormsCentral/show-home.do	
http://www.geocommunicator.gov/GeoComm/index.shtm	
http://www.formsguru.com/	
http://www.formsguru.com/forms/legal-forms/quitdeed.html	(Example of Quitclaim Deed)

Mining Claim Fee Requirements

On November 10, 2003, Congress passed the Interior and Related Agencies Appropriations Act for Fiscal Year 2004, which extended the requirements for the annual mining claim maintenance fee, until September 30, 2008 (P.L. 108-108).

NEW CLAIM FILING

DOCUMENT NEEDED

Notice of Location and **County Recordation**

DATE DUE Within 90 days of location date

FEE

1) \$15/claim - Processing Fee 2) \$30/claim - Location Fee 3) \$125/claim - Maintenance Fee (current assessment year)

Claims located and filed with BLM on/before Aug. 31 Claims located on/before Aug. 31 & filed with BLM on/after Sept. 1

\$170.00 per claim (*See note* #1) \$295.00 per claim (*See note #2*)

Note #1: Also, maintenance fee or waiver is due by Sept. 1 (of the same calendar year) for the **next** assessment year. Note #2: Or pay \$170 and file a waiver for the **next** assessment year, if you qualify for a waiver.

WAIVER FROM PAYMENT OF MAINTENANCE FEE

(Must own no more than 10 claims and/or sites, nationwide)

DOCUMENT NEEDED Maintenance Fee Waiver Certification (Form 3830-2)	DATE DUE On or before Sept. 1	PROCESSING FEE None
Proof of Labor / Affidavit of Assessment Work	On or before Dec. 30	\$10/claim
Notice of Intent to Hold (mill or tunnel sites, and new locations when waiver was filed for second assessment year)	On or before Dec. 30	\$10/claim

ANNUAL MAINTENANCE FEE FOR NON-EXEMPT CLAIMS

(Owner(s) have interest in more than 10 claims and/or sites)

DOCUMENT NEEDED

DATE DUE

FEE

List of claim names and serial numbers

Transfer - Copy of conveyance document

On or before Sept. 1

\$125/claim

TRANSFERS AND AMENDMENTS

DOCUMENT NEEDED

DATE DUE Per State law **PROCESSING FEE** \$10/claim/transferee

Amended Notice of Location

Within 90 Days of County recordation

\$10/claim



United States Department of the Interior



BUREAU OF LAND MANAGEMENT

Idaho State Office 1387 South Vinnell Way Boise, Idaho 83709 http://www.id.blm.gov

In Reply Refer To: 3830 (933 NP)

Enclosed is information about locating mining claims in Idaho. We do not maintain a general map of existing claims or areas open to mineral entry. We have surface status maps that indicate BLM, Forest, State, and private lands. A map index is included at the back of this brochure to help you identify the map and BLM District Office that covers your area of interest.

BLM records of land status in Idaho, called Master Title Plats (MTPs), are available for inspection at the Idaho State Office or the BLM District Offices for their management area. These records indicate ownership of lands, and whether or not lands are open to mineral entry. You need to know the legal description (township, range, section) of the area in question in order to use these records. Paper copies of the MTPs may be purchased for \$1.10 each.

Mining claim files are kept at the Idaho State Office. These files contain location notice(s), map(s), and other filed documents. Copies from these files are available for a fee (see the enclosed fee list).

Active and closed unpatented mining claim data can be viewed on the Land and Mineral LR2000 web page at <u>www.blm.gov/lr2000</u> or the Land and Mineral Use Records Viewer at <u>www.geocommunicator.gov</u>. You may research by owner name, claim name, or legal description (meridian, township, range, section). The legal description is required when searching for claims in a particular area. To completely research what lands are open for mining claim location, a combination of these records, in addition to the applicable County's records, should be inspected.

We do not provide forms for mining claim location notices. These may be obtained at various mining supply, printing, or stationery businesses. Sample formats for Affidavit of Assessment Work, Notice of Intent to Hold, and Maintenance Fee List, and Maintenance Fee Waiver Certification forms <u>are</u> available from the Idaho State Office.

The Information Access Center is open Monday through Friday from 9:00 am to 4:00 pm, except Federal holidays. We can also be reached by phone at (208) 373-3889, or fax (208) 373-3899.

FREQUENTLY ASKED QUESTIONS

1. What are Locatable Minerals?

Locatable minerals can be obtained by locating a mining claim. Locatable minerals include both metallic minerals (gold, silver, lead, etc.) and nonmetallic minerals (fluorspar, asbestos, mica, gemstones, etc.) Originally, all minerals except for coal were obtained under the General Mining Laws, however, Congress has removed certain minerals from the operation of the General Mining Law.

<u>Leasable Minerals.</u> Leasable minerals today include oil and gas, oil shale, geothermal resources, potash, sodium, native asphalt, solid and semisolid bitumen, bituminous rock, phosphate, and coal. Sulfur is leasable on public lands in Louisiana and New Mexico.

<u>Mineral Materials.</u> Since 1947, the Federal Government has sold common varieties of sand, gravel, stone, pumice, pumicite, cinders, and ordinary clay. Use of salable minerals requires either a sales contract or a free use permit. The BLM may issue free use permits to a government agency or a non-profit organization. The Forest Service administers the disposal of salable minerals from the National Forest System lands.

2. What is a mining claim?

A mining claim is a particular parcel of Federal land, valuable for a specific mineral deposit or deposits. It is a parcel for which an individual has asserted a right of possession. The right is restricted to the extraction and development of a mineral deposit as regulated by the BLM or the Forest Service. The rights granted by a mining claim are valid against a challenge by the United States and other claimants only after the discovery of a valuable mineral deposit. Generally speaking, a mining claim is referred to as a Alode claim@ if mineralization occurs as a vein of ore in place or as a Aplacer claim@ if minerals are dispersed among particles of sand or gravel. A millsite claim is one used to process locatable minerals.

3. Can I file a mining claim on any Federal land?

No-not all Federal lands are open for mining claims. There are Federally administered lands in 19 States where you may file a mineral claim or site: Alaska, Arizona, Arkansas, California, Colorado, Florida, Idaho, Louisiana, Mississippi, Montana, Nebraska, Nevada, New Mexico, North Dakota, Oregon, South Dakota, Utah, Washington, and Wyoming. In these States, the BLM manages the surface public lands and the Forest Service manages the surface National Forest System lands. Excepting mineral materials, the BLM is responsible for the minerals on both public lands and National Forest System lands.

You may prospect and locate claims and sites on lands open to mineral entry. Claims may not be staked in areas closed to mineral entry by a special act of Congress, regulation, or public land order. These areas are withdrawn from the operation of the mining laws.

Areas withdrawn from location of mining claims include National Parks, National Monuments, Indian reservations, most reclamation projects, military reservations, scientific testing areas, most wildlife protection areas (such as Federal wildlife refuges), and lands withdrawn from mineral entry for other reasons. Lands withdrawn for power development may be subject to mining location and entry only under certain conditions. Mining claims may not be located on lands that have been:

- designated by Congress as part of the National Wilderness Preservation System,
- designated as wild portions of a Wild and Scenic River, or
- withdrawn by Congress for study as a Wild and Scenic River.

There is usually a 1/4 –mile buffer zone on either side of a river while the river is being studied for inclusion in the Wild and Scenic Rivers System.

Locatable (hard-rock) minerals on most lands acquired by the United States and on Indian reservations are leasable. The Bureau of Indian Affairs is responsible for leasing minerals on Tribal lands and lands held in trust for the benefit of individual American Indians.

4. Can I start mining after I file my mining claim?

No. You must get all necessary permits before you start mining, even if you have completed filing your mining claim. Most Federal agencies have regulations to protect the surface resources of the Federal lands during exploration and mining activities. You must submit a notice or a plan of operations before conducting any surface-disturbing activities, except for casual use activities. You also must reclaim disturbed sites after you complete your exploration and mining activities. Most State governments also have mining and reclamation requirements. To avoid duplication, several States have entered into cooperative agreements with Federal agencies. Operators should check with Federal and State agencies to determine the proper lead agency before submitting a plan of operation.

-BLM Lands: Exploration and mining activities on mining claims on BLM-administered land are subject to the regulations of the Secretary of the Interior in 43 CFR 3809 and for Wilderness Study Areas, 43 CFR 3802. These regulations require an operator to prevent unnecessary or undue degradation of the land. For activities other than casual use, they require the operator to submit either a notice or plan of operations and a reclamation plan.

-Forest Service Lands: Exploration and mining activities on lands administered by the Forest Service are subject to the regulations of the Secretary of Agriculture in 36 CFR 228(A). These regulations require that anyone whose proposed operation could likely cause significant disturbance of surface resources must submit a plan of operations. Miners wishing to prospect or locate claims or sites in National Forests should contact the local Forest Service District Ranger concerning questions about operating plans.

5. How can I get minerals commonly used for construction?

There is no specific application form for requesting removal of mineral materials from public lands. Persons interested in buying mineral materials on public land should contact the nearest BLM Field Office or the Forest Service for mineral materials located in National forests.

6. Can I get mineral materials for free?

The BLM may grant free use permits to governmental agencies, non-profit organizations, and corporations. The permittee is not allowed to barter or sell the mineral materials acquired under the permit. Federal, State and local governmental agencies may be granted free use permits for mineral materials, if they can show that a public need exists for the material. The BLM may allow non-profit organizations and corporations, such as churches and scouting organizations, to remove limited quantities of mineral materials.

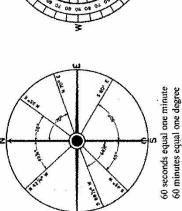
SQUARE MEASURE	144 sq. in. = 1 sq. foot 9 sq. feet = 1 sq. yard 9 sq. feet = 1 sq. yard 9 sq. feet = 1 sq. yard 16 sq. rods = 1 sq. rod 18 sq. rods = 1 sq. rod 19 sq. rods = 1 sq. rod 19 sq. rods = 1 sq. rod 19 sq. rods = 1 sq. rod 10 sq. chs. = 1 acre 10 sq. chs. = 1 acre 4356 sq. ft. = 1 acre 4356 sq. ft. = 1 acre 18 sq. miles = 1 sq. mile 1 sq. miles sq. = 1 Twp. 6 miles sq. = 1 sq. kilm		660 feet x 66 feet. 160 square rods. 208' 8'' scuare.
LINEAR MEASURE		An Acre is:	43,560 sq. feet. 165 feet x 264 feet. 198 feet x 220 feet.
LINEAR	1 inch = 7.92 inches = 12 inches = 1 vara = 3 fet = 3 fet = 25 links = 100 links = 16% feet = 5% yards = 66 feet = 80 chains = 320 rods = 8000 links = 1760 yards =	An J	43,560 165 fee 198 fee



,

LAND DESCRIPTION DIAGRAM

Z



60 seconds equal one minute 60 minutes equal one degree	one minute one degree		90 degr 360 degr	90 degrees in a right angle 360 degrees in a circle	nt angle cle
40 GHAIN 160 R03 2640 FEE	40 GHAINS 60 R003 2640 FEET	8	20 CHAINS	80 8005	sa
NW 1/4 160 AGRES	NW 1/4 0 AGRES	₩ 80,55	W V2 NE VA 60 ACRES	E 1/2 80 A	/2 NE 1/4 BO ACRES
	8				
1320 F.T.	20 CHAINS	MCTION 660 FT.	660 FT.	1320	320 FT.
NWI/A SWI/A	NE KA SW KA	W V2 NW 1/4	NW-KS	N V2 NE V4 SE V4 20 Acres	NE Va SE Va 20 Acres
40 AGRES	40 ACRES	SE VA 20 ACS	SE 14	S V2 NE V4 SE V4	VE VA SE VA
		N CHAMS	4 0 RODS	80.5	80 8005
		H M Hre M S M M BE M D AGRES	1.3 1.3 1.3 1.3 1.3 1.3 1.3 1.3 1.3 1.3	29.2 2 11 1	222 222
W IA SW VA	SE 14 SW 14	· · · · · · · · · · · · · · · · · · ·	330' 330'	5 Ø	NACRES 660 FT.
40 AGRES	40 ACRES	2 12 2 12 ACS ACS		8.8.8 8 8 8 8 8 8	***
440 YARDS	SO RODS	330 ⁶ 5CHS	ē	IO CHAINS	40 R005

1					856		
Ţ		NAK	11231	м эк	enir		
PARALLEI				LINE	836		
4		8			425		
154	T4N	13H	TRH	¥I)	R IE	Tes	135
9	Ň 	VICIES	111	IA9ID	* N99e	T	
DUNDINA IC				BASE	#2#		
٥Ľ		T	1	2	R3W		

tract	Ē	ŵ	~	18	2	8	ē	ø	
	36	-	앮	2	24	25	36	-	
bs nou	35	N	=	4	23	56	35	~	
showing division of into Townships	34	3	0	2	23	27.	34	m	
WINg	55	4	σ	12	5	82	33	4	
n sho inte	32	\$	- co	1	20	60	32	S	
Diagram	R	ω	~	80	ő	80	m	φ	
ä	8	-	와	2	**	25	36	-	



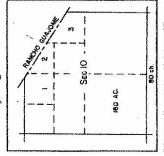
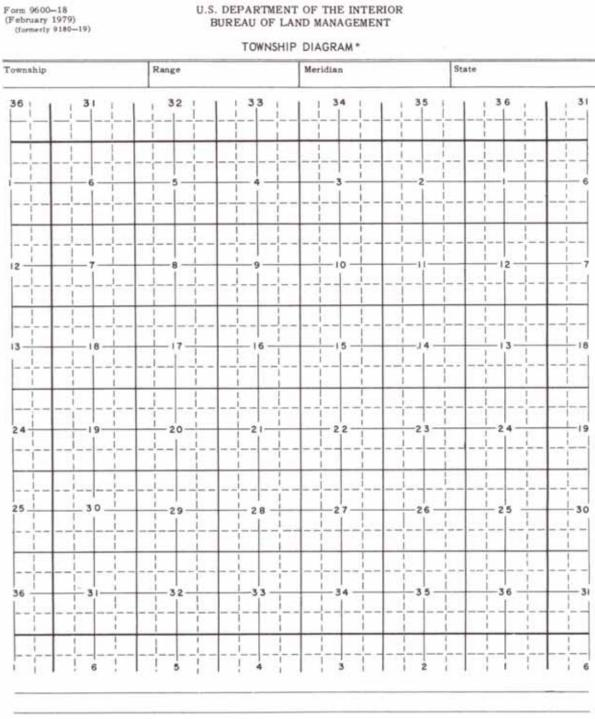


Diagram illustrating division of Fractional Section into Government Lots

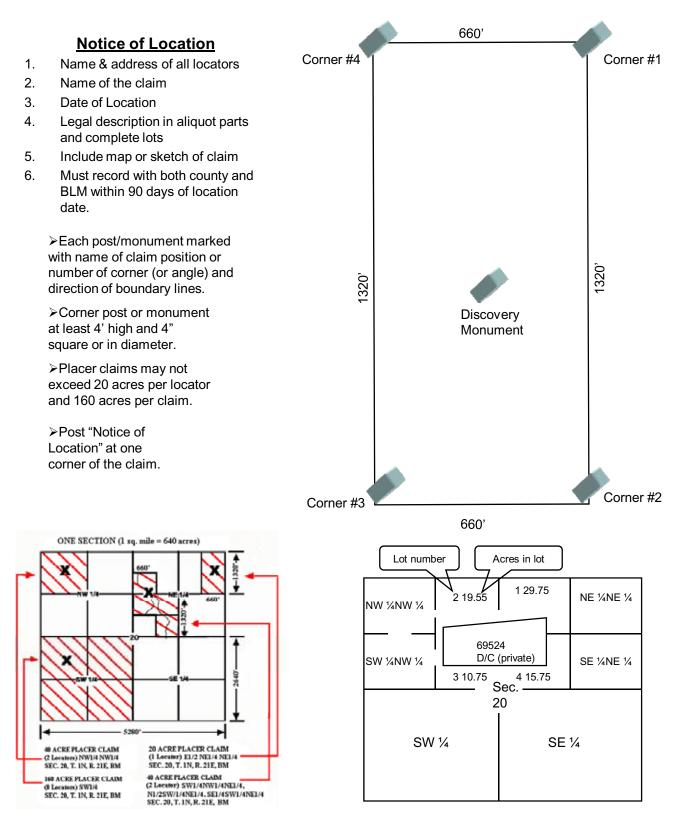


U.S. DEPARTMENT OF THE INTERIOR BUREAU OF LAND MANAGEMENT

8

PLACER MINING CLAIM

Boundaries and claim corners/angles clearly marked <u>before</u> recording in county courthouse.



PLACER EXAMPLE

MINING CLAIM LOCATION NOTICE

For Bureau of Land Management Use

For County Recorder's Use

 Name of Clair Date of Locati 			Type of Claim: () Lode (x) Placer () Millsite (in P.L. 359, Powersite	· · · · · · · · · · · · · · · · · · ·
4. This claim is l	ocated in <u>He</u>	ee Haw	County, State of <u>Texas</u>	, <u></u>	Meridian,
Township <u>9S</u>	, Range	<u>26E</u> , Section	n <u>33</u> , Quarter Section	N ¹ /2NESE	
Township	_, Range	, Section	, Quarter Section		
Township	_, Range	, Section	, Quarter Section		
Township	_, Range	, Section	, Quarter Section		

5. The boundaries are described as follows using distance & direction (metes & bound) beginning at corner monument where notice is posted which is Corner $\underline{\#1}$

Thence <u>S. 0° 660 ft</u>	To Corner or Angle#2					
Thence <u>W. 0° 1320 ft</u>	To Corner or Angle#3					•
Thence <u>N. 0° 660 ft</u> T	To Corner or Angle#4					
Thence <u>E. 0° 1320 ft</u>	To Corner or Angle#1			5	Sec.	N
TO THE POINT OF BEGINNIN	NG.	Rge 26E		<u>ŝ</u>	33	 1
		8				
IF MORE THAN 4 CORNERS	OR ANGLES					
Thence	To Corner or Angle					
Thence	To Corner or Angle		1	Twp.	98	

Posted location notice is further described as <u>660</u> feet, <u>S 0°</u> direction from <u>E¹/4</sub> corner, sections 33 & 34</u> (permanent survey monument or natural object, i.e., topographic feature).

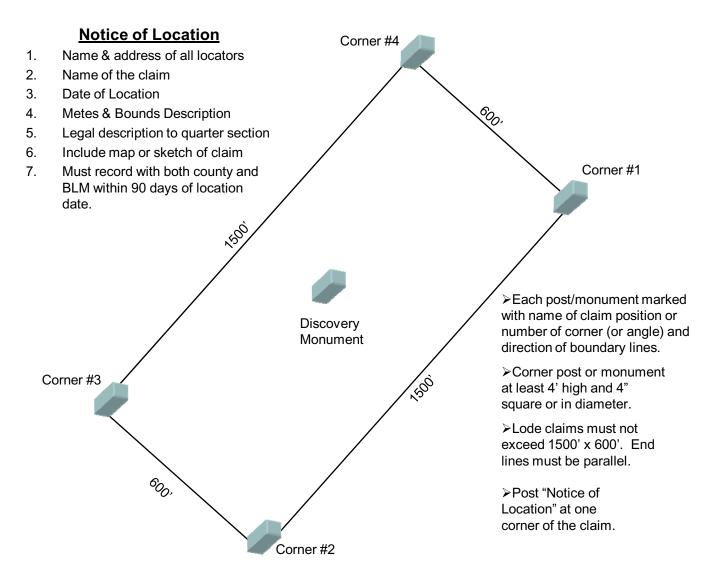
The adjoining claims/sites are: <u>Sample 1</u>	
6. Claimant(s)/Locator(s) Name and Address:	
NameJames West	
AddressP.O. Box 13	_ (Signature)
Train, Texas 83555	_ (2)
Name	
Address	_ (Signature)
Name	_
	(6 :
Address	(Signature)

Name				
Address	(Signature)			
Name Address	_ (Signature)			
NameAddress	(Signature)			
Name Address	(Signature)			
Name Address				
7. AFFIDAVIT OF CLAIMANT/LOCATOR I,, DO SOLEMNLY SWEAR TO DECLARED MY INTENTION TO BECOME SUCH), AND THAT I AM LOCATION CALLED THE2 WildLODE/PLAC NOT, TO THE BEST OF MY KNOWLEDGE AND BELIEF, BEEN PREV THIS STATE, OR IF SO LOCATED, THAT IT HAS BEEN ABANDONE TO COMPLY IN RESPECT WITH THE REQUIREMENTS OF SAID LAY SIGNATURE State of County of Hee Haw)	ACQUAINTED WITH THE M CER CLAIM OR SITE; THAT TOUSLY LOCATED ACCOR D OR FORFEITED BY REASC WS.	INING GROUND E THE GROUND AN DING TO THE LAN ON OF THE FAILU to (or affirmed) l	DESCRIBED IN THIS NOTICE D CLAIM/SITE DESCRIBED I WS OF THE UNITED STATES RE OF SUCH FORMER LOCA	HAS AND
(Seal)	Notary Public (my commission expire	25	or County Recorder)	

Pursuant to 43 U.S.C. 1212 and 18 U.S.C. Section 1001, the filing or recording of a false, fictitious, or fraudulent document with the Bureau of Land Management may result in a fine of up to \$250,000, a prison term not to exceed five years, or both. This information is being collected to enable BLM to determine which claims their owner(s) wish to continue to hold under applicable Federal statute. A response is required to obtain a benefit in accordance with Section 314 of the Federal Land and Policy Management Act of 1976, as amended, 43 U.S.C. 299, and 30 U.S.C. 28f-k, as amended. This authority to collect personal information may be found in DOI Privacy Act System Notice LLM-32. The name and address are required for filing and retrieval purposes. Additional authority: 43 U.S.C. 1601, 43 U.S.C. 1701, and 42 U.S.C. 4601.

LODE MINING CLAIM

Boundaries and claim corners/angles clearly marked <u>before</u> recording in county courthouse.

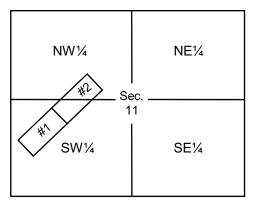


Metes & Bound Description

Corner #1 S. 41° W. 1500 ft to Corner #2 N. 49° W. 600 ft to Corner #3 N. 41° E. 1500 ft to Corner #4 S. 49° E. 600 ft to Corner #1

Posted location notice is 2600 ft, N. 30° W. direction from $\frac{1}{4}$ corner, sections 11 & 14

Claim #1 is in the SW ¼ of Sec. 11, T50N., R.5E. Claim #2 is in the SW ¼ and NW ¼ of Sec. 11



LODE EXAMPLE

MINING CLAIM LOCATION NOTICE

For Bureau of Land Management Use	For County Recorder's Use
1. Name of Claim <u>Sample</u> 3. Tr	ype of Claim: (x) Lode () Placer () Millsite () Tunnel site
2. Date of Location <u>Mar 3, 2005</u> (
	ate of <u>Whereever</u> , <u>Boise</u> Meridian,
Township <u>5N</u> , Range <u>6E</u> , Section <u>16</u>	, Quarter Section <u>NE</u>
Township, Range, Section, Quan	
Township, Range, Section, Quan	
Township, Range, Section, Quan	rter Section
5. The boundaries are described as follows using distance where notice is posted which is Corner $_{\#1}$	& direction (metes & bound) beginning at corner monument
Thence <u>S. 41° W. 1500 ft</u> To Corner or Angle	#2.
Thence <u>N. 41° W. 600 ft</u> To Corner or Angle	
Thence N. 41° E. 1500 ft To Corner or Angle	#4
$\begin{array}{cccccccccccccccccccccccccccccccccccc$	
TO THE POINT OF BEGINNING.	$Rge 6E \qquad 16 \qquad I$
IF MORE THAN 4 CORNERS OR ANGLES	
Thence To Corner or Angle	
Thence To Corner or Angle	Twp. <u>5N</u>
Posted location notice is further described as <u>2600</u> feet, (permanent survey monument or natural object, i.e., topogr	
The adjoining claims/sites are: <u>Sample 1</u>	
6. Claimant(s)/Locator(s) Name and Address: NameJohnny Rich	
Address P.O. Box 13	(Signature)
Boise, Idaho 83709	
Name	
Name	(Signature)
Address	(Signature)
Name	
Address	(Signature)

Name	
Address	(Signature)
Name Address	
NameAddress	(Signature)
NameAddress	(Signature)
Name Address	(Signature)
DECLARED MY INTENTION TO BECOME SUCH), AND THAT I A LOCATION CALLED THE <u>Sample</u> LODE/P NOT, TO THE BEST OF MY KNOWLEDGE AND BELIEF, BEEN P	
State of <u>Idaho</u> County of <u>Ada</u>)	Subscribed and sworn to (or affirmed) before me this <u>15th</u> day of <u>March</u> , 20 <u>05</u> .
(Seal)	
	Notary Public or County Recorder (my commission expires)

Pursuant to 43 U.S.C. 1212 and 18 U.S.C. Section 1001, the filing or recording of a false, fictitious, or fraudulent document with the Bureau of Land Management may result in a fine of up to \$250,000, a prison term not to exceed five years, or both. This information is being collected to enable BLM to determine which claims their owner(s) wish to continue to hold under applicable Federal statute. A response is required to obtain a benefit in accordance with Section 314 of the Federal Land and Policy Management Act of 1976, as amended, 43 U.S.C. 299, and 30 U.S.C. 28f-k, as amended. This authority to collect personal information may be found in DOI Privacy Act System Notice LLM-32. The name and address are required for filing and retrieval purposes. Additional authority: 43 U.S.C. 1601, 43 U.S.C. 1701, and 42 U.S.C. 4601.

SECTION II Regulations

Selections from U.S. CODE Title 30, Chapter 2 (1/19/2004)

Section 28. Mining district regulations by miners: location, recordation, and amount of work; marking of location on ground; records; annual labor or improvements on claims pending issue of patent; co-owner's succession in interest upon delinquency in contributing proportion of expenditures; tunnel as lode expenditure.

The miners of each mining district may make regulations not in conflict with the laws of the United States, or with the laws of the State or Territory in which the district is situated, governing the location, manner of recording, amount of work necessary to hold possession of a mining claim, subject to the following requirements: The location must be distinctly marked on the ground so that its boundaries can be readily traced. All records of mining claims made after May 10, 1872, shall contain the name or names of the locators, the date of the location, and such a description of the claim or claims located by reference to some natural object or permanent monument as will identify the claim. On each claim located after the 10th day of May 1872, that is granted a waiver under section 28f of this title, and until a patent has been issued therefor, not less than \$100 worth of labor shall be performed or improvements made during each year. On all claims located prior to the 10th day of May 1872, \$10 worth of labor shall be performed or improvements made each year, for each one hundred feet in length along the vein until a patent has been issued therefor; but where such claims are held in common, such expenditures may be made upon any one claim; and upon a failure to comply with these conditions, the claim or mine upon which such failure occurred shall be open to relocation in the same manner as if no location of the same had ever been made, provided that the original locators, their heirs, assigns, or legal representatives, have not resumed work upon the claim after failure and before such location. Upon the failure of any one of several co-owners to contribute his proportion of the expenditures required hereby, the co-owners who have performed the labor or made the improvements may, at the expiration of the year, give such delinguent co-owner personal notice in writing or notice by publication in the newspaper published nearest the claim, for at least once a week for 90 days, and if at the expiration of 90 days after such notice in writing or by publication such delinguent should fail or refuse to contribute his proportion of the expenditure required by this section. his interest in the claim shall become the property of his co-owners who have made the required expenditures. The period within which the work required to be done annually on all unpatented mineral claims located since May 10, 1872, including such claims in the Territory of Alaska, shall commence at 12 o'clock meridian on the 1st day of September succeeding the date of location of such claim.

Where a person or company has or may run a tunnel for the purposes of developing a lode or lodes, owned by said person or company, the money so expended in said tunnel shall be taken and considered as expended on said lode or lodes, whether located prior to or since May 10, 1872; and such person or company shall not be required to perform work on the surface of said lode or lodes in order to hold the same as required by this section. On all such valid claims the annual period ending December 31, 1921, shall continue to 12 o'clock meridian July 1, 1922.

Section 28b. Annual assessment work on mining claims; temporary deferment; conditions.

The performance of not less than \$100 worth of labor or the making of improvements aggregating such amount, which labor or improvements are required under the provisions of

section 28 of this title to be made during each year, may be deferred by the Secretary of the Interior as to any mining claim or group of claims in the United States upon the submission by the claimant of evidence satisfactory to the Secretary that such mining claim or group of claims is surrounded by lands over which a right-of-way for the performance of such assessment work has been denied or is in litigation or is in the process of acquisition under State law or that other legal impediments exist which affect the right of the claimant to enter upon the surface of such claim or group of claims or to gain access to the boundaries thereof.

Section 28c. Length and termination of deferment.

The period for which said deferment may be granted shall end when the conditions justifying deferment have been removed: Provided, that the initial period shall not exceed one year but may be renewed for a further period of one year if justifiable conditions exist: Provided further, that the relief available under sections 28b to 28e of this title is in addition to any relief available under any other Act of Congress with respect to mining claims.

Section 28d. Performance of deferred work.

All deferred assessment work shall be performed not later than the end of the assessment year next subsequent to the removal or cessation of the causes for deferment or the expiration of any deferments granted under sections 28b to 28e of this title and shall be in addition to the annual assessment work required by law in such year.

Section 28e. Recordation of deferment.

Claimant shall file or record or cause to be filed or recorded in the office where the notice or certificate of location of such claim or group of claims is filed or recorded, a notice to the public of claimant=s petition to the Secretary of the Interior for deferment under sections 28b to 28e of this title, and of the order or decision disposing of such petition.

Section 28f. Fee.

(a) Claim maintenance fee

The holder of each unpatented mining claim, mill, or tunnel site, located pursuant to the mining laws of the United States, whether located before or after August 10, 1993, shall pay to the Secretary of the Interior, on or before September 1 of each year for years 2004 through 2008, a claim maintenance fee of \$100 per claim or site*. Such claim maintenance fee shall be in lieu of the assessment work requirement contained in the Mining Law of 1872 (30 U.S.C. 28-28e) and the relating filing requirements contained in Section 1744(a) and (c) of title 43.

*Per 70 FR 38192, \$125 maintenance fee increase was restored effective June 30, 2005.

(b) Time of payment

The claim maintenance fee payable pursuant to subsection (a) of this section for any assessment year shall be paid before the commencement of the assessment year, except that for the initial assessment year in which the location is made, the locator shall pay the claim maintenance fee at the time the location notice is recorded with the Bureau of Land Management. The location fee imposed under section 28g of this title shall be payable not later than 90 days after the date of location.

(c) Oil shale claims subject to claim maintenance fees under Energy Policy Act of 1992

This section shall not apply to any oil shale claims for which a fee is required to be paid under section 2511(e)(2) of the Energy Policy Act of 1992 (Public Law 102-486; 106 Stat. 3111; 30 U.S.C. 242).

(d) Waiver

(1)The claim maintenance fee required under this section may be waived for a claimant who certifies in writing to the Secretary that on the date the payment was due, the claimant and all related parties:

(A) held not more than 10 mining claims, mill sites, or tunnel sites, or any combination thereof, on public lands; and

have performed assessment work required under the Mining Law of 1872 (B) (30 U.S.C. 28-28e) to maintain the mining claims held by the claimant and such related parties for the assessment year ending on noon of September 1 of the calendar year in which payment of the claim maintenance fee was due.

(2) For purposes of paragraph (1), with respect to any claimant, the term related party means:

the claimant: and

(A) the spouse and dependent children (as defined in section 152 of title 26) of

claimant.

a person who controls, is controlled by, or is under common control with the

(B)

For purposes of this section, the term control includes actual control, legal control, and the power to exercise control, through or by common directors, officers, stockholders, a voting trust, or a holding company or investment company, or any other means.

If a small miner waiver application is determined to be defective for any reason. (3) the claimant shall have a period of 60 days after receipt of written notification of the defect or defects by the Bureau of Land Management to:

- (A) cure such defect or defects, or
- pay the \$100 claim maintenance fee* due for such period. (B)

*Per 70 FR 38192, \$125 maintenance fee increase was restored effective June 30, 2005.

Section 28g. Location fee.

Notwithstanding any other provision of law, for every unpatented mining claim, mill or tunnel site located after August 10, 1993, and before September 30, 2008, pursuant to the Mining Laws of the United States, the locator shall, at the time the location notice is recorded with the Bureau of Land Management, pay to the Secretary of the Interior a location fee, in addition to the claim maintenance fee required by section 28f of this title, of \$25.00 per claim*.

*Per 70 FR 38192, \$30 location fee increase was restored effective June 30, 2005.

Section 28h. Co-ownership. The co-ownership provisions of the Mining Law of 1872 (30 U.S.C. 28) shall remain in effect, except that in applying such provisions, the annual claim maintenance fee required under this Act shall, where applicable, replace applicable assessment requirements and expenditures.

Section 28i. Failure to pay.

Failure to pay the claim maintenance fee or the location fee as required by sections 28f to 28k of this title shall conclusively constitute a forfeiture of the unpatented mining claim, mill or tunnel site by the claimant and the claim shall be deemed null and void by operation of law.

Section 28j. Other requirements.

(a) Federal Land Policy and Management Act requirements

Nothing in sections 28f to 28k of this title shall change or modify the requirements of Section 314(b) of the Federal Land Policy and Management Act of 1976 (43 U.S.C. 1744(b)), or the requirements of Section 314(c) of the Federal Land Policy and Management Act of 1976 (43 U.S.C. 1744(c)) related to filings required by section 314(b), and such requirements shall remain in effect with respect to claims, and mill or tunnel sites for which fees are required to be paid under this section.

- (b) Omitted
- (c) Fee adjustments

(1) The Secretary of the Interior shall adjust the fees required by sections 28f to 28K of this title to reflect changes in the Consumer Price Index published by the Bureau of Labor Statistics of the Department of Labor every 5 years after August 10, 1993, or more frequently if the Secretary determines an adjustment to be reasonable.

(2) The Secretary shall provide claimants notice of any adjustment made under this subsection not later than July 1 of any year in which the adjustment is made.

(3) A fee adjustment under this subsection shall begin to apply the first assessment year which begins after adjustment is made.

Section 28k. Regulations.

The Secretary of the Interior shall promulgate rules and regulations to carry out the terms and conditions of sections 28f to 28k of this title as soon as practicable after August 10, 1993.

(Per 70 FR 38192, the \$125 maintenance fee and \$30 location fee increases were restored effective June 30, 2005.)

SECTION III FORMS

SUGGESTED FORMAT MINING CLAIM LOCATION NOTICE

_

For Bureau of Land		For Coun	ty Reco	rder's Use	
 Name of Claim Date of Location 	3. Type	of Claim: () Lode (n is located in P.L. 359) Placer ()	Millsite	() Tunnel site
4. This claim is located in Township, Range Township, Range Township, Range	County, State c , Section, Quan , Section, Quan , Section, Quan , Section, Quan	of, rter Section rter Section rter Section rter Section	Me	eridian,	
5. The boundaries are descri where notice is posted which	ibed as follows using distance is Corner	& direction (metes & b	oound) begin	ining at c	orner monument
	To Corner or Angle To Corner or Angle				 ▲
Thence	To Corner or Angle				+
Thence	To Corner or Angle		NW	NE Sec.	
TO THE POINT OF BEGIN	÷	Rge	SW		
IF MORE THAN 4 CORNE	RS OR ANGLES		5.0	5L	
	To Corner or Angle	-			
	To Corner or Angle		l Twp)	I
	her described asfeet, _ object, i.e., topographic featur		on from		_ (permanent
The adjoining claims/sites ar	·e:				
6. Claimant(s)/Locator(s) Name					
Address		(Signature)			
Name					
Address		(Signature)			
Name					
Address		(Signature)			_
Name					
Address		(Signature)			

Name	
Address	(Signature)
Name Address	_ (Signature)
Name Address	
Name Address	
DECLARED MY INTENTION TO BECOME SUCH), AND THAT I AM A LOCATION CALLED THE LODE/PLACE NOT, TO THE BEST OF MY KNOWLEDGE AND BELIEF, BEEN PREV.	
State of County of)	Subscribed and sworn to (or affirmed) before me thisday of, 20
(Seal)	
	Notary Public or County Recorder (my commission expires)

Pursuant to 43 U.S.C. 1212 and 18 U.S.C. Section 1001, the filing or recording of a false, fictitious, or fraudulent document with the Bureau of Land Management may result in a fine of up to \$250,000, a prison term not to exceed five years, or both. This information is being collected to enable BLM to determine which claims their owner(s) wish to continue to hold under applicable Federal statute. A response is required to obtain a benefit in accordance with Section 314 of the Federal Land and Policy Management Act of 1976, as amended, 43 U.S.C. 299, and 30 U.S.C. 28f-k, as amended. This authority to collect personal information may be found in DOI Privacy Act System Notice LLM-32. The name and address are required for filing and retrieval purposes. Additional authority: 43 U.S.C. 1601, 43 U.S.C. 1701, and 42 U.S.C. 4601.

UNITED STATES
DEPARTMENT OF THE INTERIOR
BUREAU OF LAND MANAGEMENT

MAINTENANCE FEE WAIVER CERTIFICATION

FORM APPROVED OMB NO. 1004-0114 Expires: February 28, 2010

SEE INSTRUCTIONS ON PAGE 2

1. This small miner waiver is filed for the assessment year beginning at noon on September 1, _____ and ending at noon on September 1, _____

 The undersigned and all related parties owned ten or fewer mining claims, mill, or tunnel sites located and maintained on Federal lands in the United States of America on September 1,

3. The undersigned have performed the assessment work required by law for each mining claim listed prior to filing this waver and understand that by filing this form; an affidavit of assessment work must be recorded by the December 30th following the filing of this waiver.

4,	The undersigned understand that if the assessment work obligation has not yet come due under 30 U.S.C. 28 (for those claims in their first
	assessment year only); a notice of intent to hold reciting this condition must be recorded by the December 30th following the filing of this waiver.

5. The undersigned understand that mill and tunnel sites may also be listed upon this waiver and be waived from payment of the maintenance fee; and that a notice of intent to hold for these sites is required to be recorded by the December 30th immediately following the filing of this waiver.

6. The undersigned understand and acknowledge that pursuant to 43 U.S.C. 1212 and 18 U.S.C. 1001; the filing or recording of a false, fictitious, or fraudulent document with the Bureau of Land Management may result in a fine of up to \$250,000, a prison term not to exceed five years, or both.
7. The mining claims, mill or tunnel sites for which this waiver from payment of the maintenance fees is requested are:

	CLAIM OR SITE NAME	BLM RECORDATION SERIAL NUMBER
ι.		
	To download most current form go to	
	https://www.blm.gov/FormsCentral/show-	home.do
	Under title or keyword type in the word: V	Vaiver

The owner(s) (claimants) of the above mining claims and sites are:

(Owner's Name - Please Print)

(Street or P.O. Box)

(State) (Zip Code)

(Owner's Name - Please Print)

(Street or P.O. Box)

(City) (State)

(Owner's Name - Please Print)

(Owner's Signature)

(Owner's Signature)

(Owner's Signature)

(Street or P.O. Box)

(City) (State) (Zip Code)

(Continued on page 2)

(City)

Form 3830-2

10.

(November 2007)

(Zip Code)

(Owner's Name - Please Print)	(Owner's Signature)			
(Street or P.O. Box)	(City)	(State)	(Zip Code)	
(Owner's Name - Please Print)	(Own	er's Signature)		
(Street or P.O. Box)	(City)	(State)	(Zip Code)	
(Owner's Name - Please Print)	(Owner's Signature)			
(Street or P.O. Box)	(City)	(State)	(Zip Code)	
(Owner's Name - Please Print)	(Owner's Signature)			
(Street or P.O. Box)	(City)	(State)	(Zip Code)	

Title 18 U.S.C. Section 1001 and Title 43 U.S.C. Section 1212 makes it a crime for any person knowingly and willfully to make to any department or agency of the United States any false, fictitious or fraudulent statements or representations as to any matter within its jurisdiction.

INSTRUCTIONS

- This certification is made under the provisions of §1744 of Title 43 and § 28-28k of Title 30 of the United States Code; and the regulations thereunder (43 CFR Part 3830).
- 2. The claimant(s) must fill in the dates in paragraph 1 for the beginning and ending of the assessment year for which this waiver is sought.
- 3. The claimant(s) must fill in the date in paragraph 2 for the beginning of the assessment year for which this waiver is sought.
- All claim and site names and Bureau of Land Management (BLM) serial numbers must be listed for the mining claims, mill sites, and tunnel sites for which the waiver is sought.
- 5. All owners of the mining claims, mill sites, and tunnel sites and their addresses must be given.
- 6. This waiver form must be signed by all the claimants or their designated agent, in original form. If an agent is designated, a notarized designation of agent, signed by all of the claimants with proper address given, must be submitted with this waiver.
- 7. This form must be filed no later than September 1st for the upcoming assessment year in the BLM State Office where the mining claims or sites are recorded, or the waiver cannot be granted by the BLM. (Example: to obtain a waiver for the assessment year 2000, which begins at noon on September 1, 1999, you must qualify for and file for a waiver no later than September 1, 1999, in the proper BLM State Office).
- 8. For all mining claims which require assessment work, you must record an affidavit of labor on or before the December 30th immediately following the filing of this waiver. For all other mining claims or sites waived, you must record a notice of intent to hold on or before the December 30th immediately following the filing of this waiver.
- Mill and tunnel sites may also be listed upon this waiver and be waived from payment of the maintenance fee. A notice of intent to hold for these sites is required to be filed by the December 30th following the filing of this waiver.

FOR OFFICIAL USE ONLY

(Continued on page 3)

(Form 3830-2, page 2)

SUGGESTED FORMAT **AFFIDAVIT OF ASSESSMENT WORK**

For Bureau of Land Management Use

For County Recorder's Use

The undersigned certifies that at least one hundred (\$100) dollars per claim was expended for development, labor and improvements for each mining claim listed on the reverse of this document. The mining claims are situated in ______mining district, County of _____, State of _____. (optional)

OR

Attach report of geological, geochemical, and geophysical surveys, per 43 CFR 3836.

Such expenditure was made by, for, or at the expense of ______

_____, the owner(s) of said claims, for the purpose of developing the mineral potential of the claims and to maintain and hold said claims. All stakes, monuments or trees marking boundaries of said claims are in proper place and position.

This assessment work was performed for the assessment year ending at 12 o'clock noon on September 1, 20____.

Dated this	day of		, 20
		Signature:	
		Address:	
State of County of)	Subs this	scribed and sworn to (or affirmed) before me day of, 20
		(Seal)	
		Notory Dublic	on County Deserter
		Notary Public (My commission expir	or County Recorder

Pursuant to 43 U.S.C. 1212 and 18 U.S.C. Section 1001, the filing or recording of a false, fictitious, or fraudulent document with the Bureau of Land Management may result in a fine of up to \$250,000, a prison term not to exceed five years, or both. This information is being collected to enable BLM to determine which claims their owner(s) wish to continue to hold under applicable Federal statute. A response is required to obtain a benefit in accordance with Section 314 of the Federal Land and Policy Management Act of 1976, as amended, 43 U.S.C. 299, and 30 U.S.C. 28f-k, as amended. This authority to collect personal information may be found in DOI Privacy Act System Notice LLM-32. The name and address are required for filing and retrieval purposes. Additional authority: 43 U.S.C. 1601, 43 U.S.C. 1701, and 42 U.S.C. 4601.

IMPORTANT NOTICE:

The information may be submitted in this format or its local equivalent. Use of this format is suggested but not required. It is not copyrighted and may be reproduced without restriction.

Because applicable state laws determine certain requirements, check with your local State and Federal agencies to ensure that all requirements are met.

Name_____

1. IMC:	Claim Name:
2. IMC:	Claim Name:
3. IMC:	Claim Name:
4. IMC:	Claim Name:
5. IMC:	Claim Name:
6. IMC:	Claim Name:
7. IMC:	Claim Name:
8. IMC:	Claim Name:
9. IMC:	Claim Name:
10. IMC:	Claim Name:
11. IMC:	Claim Name:
12. IMC:	Claim Name:
13. IMC:	Claim Name:
14. IMC:	Claim Name:
15. IMC:	Claim Name:
16. IMC:	Claim Name:
17. IMC:	Claim Name:
18. IMC:	Claim Name:
19. IMC:	Claim Name:
20. IMC:	Claim Name:
21. IMC:	Claim Name:
22. IMC:	Claim Name:
23. IMC:	Claim Name:
24. IMC:	Claim Name:
25. IMC:	Claim Name:

Processing Fee (s) to be enclosed: ______ claim(s) x \$10.00 = \$_____

SUGGESTED FORMAT CLAIM MAINTENANCE FEES LIST UNITED STATES DEPARTMENT OF THE INTERIOR BUREAU OF LAND MANAGEMENT Idaho State Office 1387 S. Vinnell Way

Boise, ID 83709

Enclosed is the claim maintenance fee(s) for the claims listed below: (\$125.00 per Claim)

1. IMC:	Claim Name:
2. IMC:	Claim Name:
3. IMC:	Claim Name:
4. IMC:	Claim Name:
5. IMC:	Claim Name:
6. IMC:	Claim Name:
7. IMC:	Claim Name:
8. IMC:	Claim Name:
9. IMC:	Claim Name:
10. IMC:	Claim Name:
11. IMC:	Claim Name:
12. IMC:	Claim Name:
13. IMC:	Claim Name:
14. IMC:	Claim Name:
15. IMC:	Claim Name:
16. IMC:	Claim Name:
17. IMC:	Claim Name:
18. IMC:	Claim Name:
19. IMC:	Claim Name:
Name (please print):	
Signature:	Date:

Address:

Pursuant to 43 U.S.C. 1212 and 18 U.S.C. Section 1001, the filing or recording of a false, fictitious, or fraudulent document with the Bureau of Land Management may result in a fine of up to \$250,000, a prison term not to exceed five years, or both. This information is being collected to enable BLM to determine which claims their owner(s) wish to continue to hold under applicable Federal statute. A response is required to obtain a benefit in accordance with Section 314 of the Federal Land and Policy Management Act of 1976, as amended, 43 U.S.C. 299, and 30 U.S.C. 28f-k, as amended. This authority to collect personal information may be found in DOI Privacy Act System Notice LLM-32. The name and address are required for filing and retrieval purposes. Additional authority: 43 U.S.C. 1601, 43 U.S.C. 1701, and 42 U.S.C. 4601.

IMPORTANT NOTICE:

The information may be submitted in this format or its local equivalent. Use of this format is suggested but not required. It is not copyrighted and may be reproduced without restriction.

Name_____

1 (unite	
20. IMC:	Claim Name:
21. IMC:	Claim Name:
22. IMC:	Claim Name:
23. IMC:	Claim Name:
24. IMC:	Claim Name:
25. IMC:	Claim Name:
26. IMC:	Claim Name:
27. IMC:	Claim Name:
28. IMC:	Claim Name:
29. IMC:	Claim Name:
30. IMC:	Claim Name:
31. IMC:	Claim Name:
32. IMC:	Claim Name:
33. IMC:	Claim Name:
34. IMC:	Claim Name:
35. IMC:	Claim Name:
36. IMC:	Claim Name:
37. IMC:	Claim Name:
38. IMC:	Claim Name:
39. IMC:	Claim Name:
40. IMC:	Claim Name:
41. IMC:	Claim Name:
42. IMC:	Claim Name:
43. IMC:	Claim Name:
44. IMC:	Claim Name:
45. IMC:	Claim Name:
46. IMC:	Claim Name:
47. IMC:	Claim Name:
48. IMC:	Claim Name:
49. IMC:	Claim Name:
50. IMC:	Claim Name:

SUGGESTED FORMAT

NOTICE OF INTENT TO HOLD

For Bureau of Land Management Use

For County Recorder's Use

The undersigned certifies that they intend to hold all claims and/or sites listed on the reverse of this document for the calendar year in which the assessment year ends, and that they have filed or will file a Notice of Intent to Hold in the county where the claim(s) is located.

Filed for calendar year 20_____.

Reason for filing a Notice of Intent to Hold instead of an assessment work filing (check one):

- _____ Mill or tunnel sites.
- ____ Claim(s) were located during the current assessment year.
- <u>BLM</u> has deferred assessment work (attach copy of decision granting deferment, or pending petition for deferment including date petition was filed).
- _____ Maintenance fee was paid to maintain claim(s) during <u>this</u> assessment year.

Dated this	day of			_, 20	
			Signature:		
			Address:		
			_		
State of County of)				or affirmed) before me , 20
		(Seal)			
			Notary Public (my commission	n expires	or County Recorder

Pursuant to 43 U.S.C. 1212 and 18 U.S.C. Section 1001, the filing or recording of a false, fictitious, or fraudulent document with the Bureau of Land Management may result in a fine of up to \$250,000, a prison term not to exceed five years, or both. This information is being collected to enable BLM to determine which claims their owner(s) wish to continue to hold under applicable Federal statute. A response is required to obtain a benefit in accordance with Section 314 of the Federal Land and Policy Management Act of 1976, as amended, 43 U.S.C. 299, and 30 U.S.C. 28f-k, as amended. This authority to collect personal information may be found in DOI Privacy Act System Notice LLM-32. The name and address are required for filing and retrieval purposes. Additional authority: 43 U.S.C. 1601, 43 U.S.C. 1701, and 42 U.S.C. 4601.

IMPORTANT NOTICE:

The information may be submitted in this format or its local equivalent. Use of this format is suggested but not required. It is not copyrighted and may be reproduced without restriction.

Because applicable state laws determine certain requirements, check with your local State and Federal agencies to ensure that all requirements are met. 29

Name____

1. IMC:	Claim Name:
2. IMC:	Claim Name:
3. IMC:	Claim Name:
4. IMC:	Claim Name:
5. IMC:	Claim Name:
6. IMC:	Claim Name:
7. IMC:	Claim Name:
8. IMC:	Claim Name:
9. IMC:	Claim Name:
10. IMC:	Claim Name:
11. IMC:	Claim Name:
12. IMC:	Claim Name:
13. IMC:	Claim Name:
14. IMC:	Claim Name:
15. IMC:	Claim Name:
16. IMC:	Claim Name:
17. IMC:	Claim Name:
18. IMC:	Claim Name:
19. IMC:	Claim Name:
20. IMC:	Claim Name:
21. IMC:	Claim Name:
22. IMC:	Claim Name:
23. IMC:	Claim Name:
24. IMC:	Claim Name:
25. IMC:	Claim Name:

Processing Fee (s) to be enclosed: ______ claim(s) x \$10.00 = \$_____

If you are filing for more than 25 claims, please attach a separate document listing the other claims.

UNITED STATES DEPARTMENT OF THE INTERIOR

BUREAU OF LAND MANAGEMENT Idaho State Office 1387 S. Vinnell Way Boise, ID 83709

SUGGESTED FORMAT

RELINQUISHMENT

I hereby relinquish my interest in the following mining claims:

1. IMC:	Claim Name:
2. IMC:	Claim Name:
3. IMC:	Claim Name:
4. IMC:	Claim Name:
5. IMC:	Claim Name:
6. IMC:	Claim Name:
7. IMC:	Claim Name:
8. IMC:	Claim Name:
9. IMC:	Claim Name:
10. IMC:	Claim Name:
11. IMC:	Claim Name:
12. IMC:	Claim Name:
13. IMC:	Claim Name:
14. IMC:	Claim Name:
15. IMC:	Claim Name:
Name (please print):	
Signature:	Date:
Address:	

Pursuant to 43 U.S.C. 1212 and 18 U.S.C. Section 1001, the filing or recording of a false, fictitious, or fraudulent document with the Bureau of Land Management may result in a fine of up to \$250,000, a prison term not to exceed five years, or both. This information is being collected to enable BLM to determine which claims their owner(s) wish to continue to hold under applicable Federal statute. A response is required to obtain a benefit in accordance with Section 314 of the Federal Land and Policy Management Act of 1976, as amended, 43 U.S.C. 299, and 30 U.S.C. 28f-k, as amended. This authority to collect personal information may be found in DOI Privacy Act System Notice LLM-32. The name and address are required for filing and retrieval purposes. Additional authority: 43 U.S.C. 1601, 43 U.S.C. 1701, and 42 U.S.C. 4601.

IMPORTANT NOTICE:

The information may be submitted in this format or its local equivalent. Use of this format is suggested but not required. It is not copyrighted and may be reproduced without restriction.

Because applicable state laws determine certain requirements, check with your local State and Federal agencies to ensure that all requirements are met.

SECTION IV LR 2000 User Guide

GO TO THE FOLLOWING WEBSITE:

http://www.blm.gov/wo/st/en/res/Public_Room.html

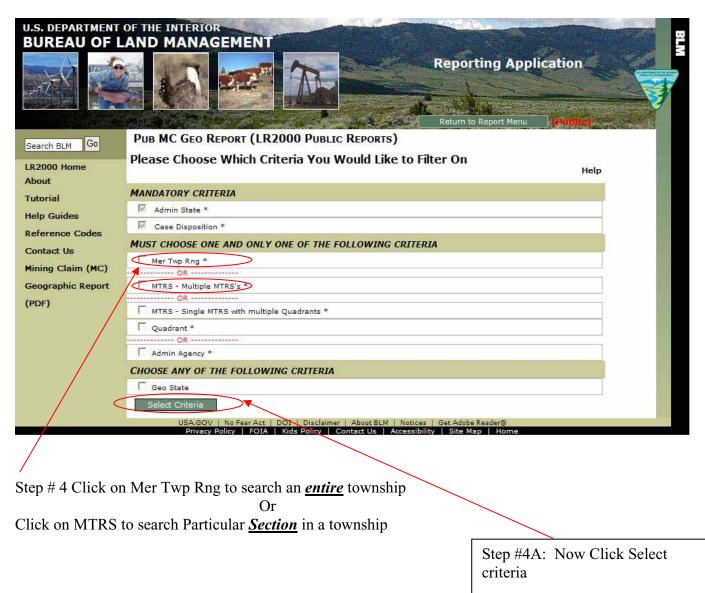




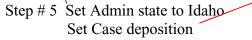
Step # 2 Click on

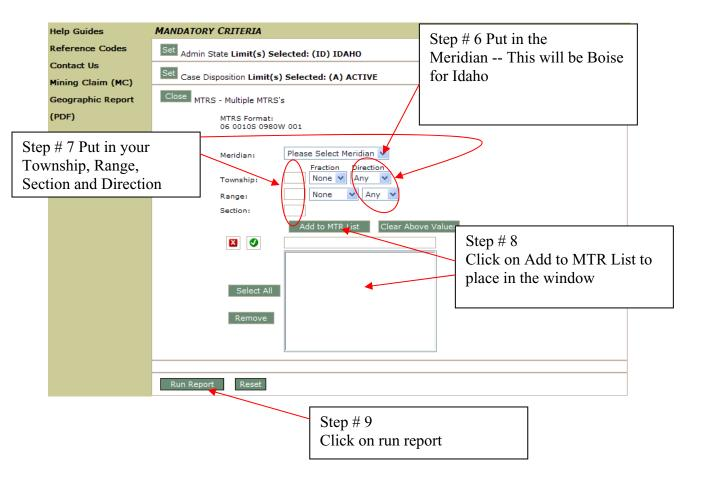
Pub CR Serial Register Page
PUBLIC LEGAL LAND DESCRIPTION REPORTS
Pub LLD Acreage Report
Pub LLD Summary Report
PUBLIC MINING CLAIMS REPORTS
Pub MC Action Code
Pub MC Claim Name/Number Index
Pub MC Customer Info Rpt
Pub MC Geo Index
Pub MC Geo Report
Pub MC Mass Action Code
Pub MC Serial Number Index
Pub MC Serial Register Page
PUBLIC STATUS REPORTS

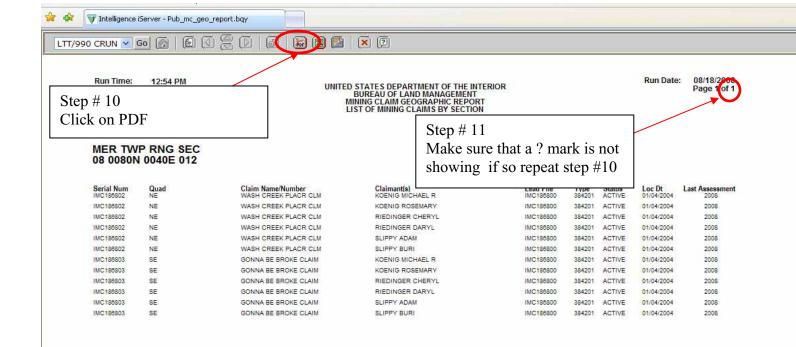
Step # 3 Click on



Search BLM Go	PUB MC GEO REPORT (LR2000 PUBLIC REPORTS)	
LR2000 Home	Please Set the Limits You Would Like to Filter On	
About	Help Reports will not be available from 10:00AM to 5:00PM MDT on Saturday, Aug. 16	
Tutorial		
Help Guides	MANDATORY CRITERIA	
Reference Codes	Set Admin State Limit(s) Selected: (ID) IDAHO	
Contact Us	Class	
Mining Claim (MC)	Close Case Disposition Enter Case Disposition	
Geographic Report	or Select Case Disposition	
(PDF)		
	Sort Code Sort Text	
	Select here to clear values	
	C - CLOSED P - PENDING	
	V - VOID	
	Set MTRS - Multiple MTRS's	
	Due Deset	
	Run Report Reset	
	USA.GOV No Fear Act DOI Disclaimer About BLM Notices Get Adobe Reader@ Privacy Policy FOIA Kids Policy Contact Us Accessibility Site Map Home	







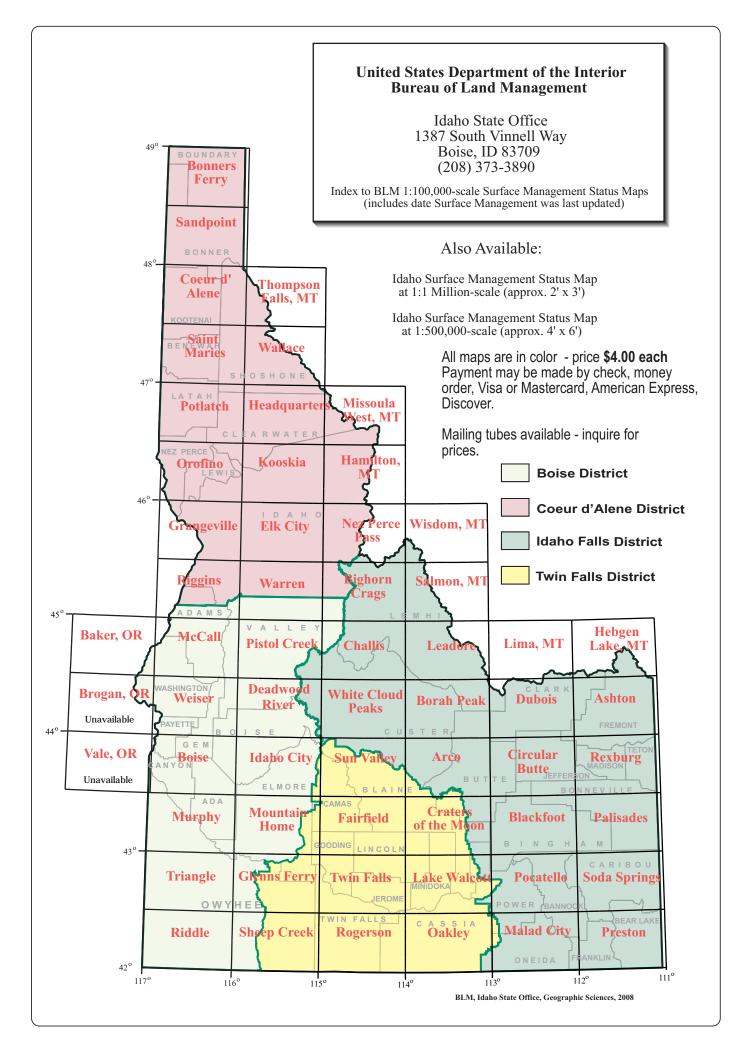
SECTION IV Miscellaneous

Assessment year end 9/1/xx	FLPMA filing due 12/30/xx	Assessment year end 9/1/xx+1	FLPMA filing due 12/30/xx+1	Assessment year end 9/1/xx+2	FLPMA filing due 12/30/xx+2	Assessment year end 9/1/xx+3	FLPMA filing due 12/30/xx+3
If you paid the maintenance fee.	No FLPMA filing necessary.	If you asserted small miner walver.	You must file Notice of it you asserted small Intent to Hold your miner waiver. ctaim or site.	If you asserted small miner walver.	You must file Proof of Labor for assessment year Sept. xx+1 to Sept. xx+2.	You must file Proof If you asserted small of Labor for assessment year Sept. xx+1 to Sept. xx+2.	You must file Proof of Labor for assessment year Sept. xx+2 to Sept. xx+3.
If you asserted small miner walver.	You must file Proof of Labor for assessment year Sept. xx-1 to Sept, xx.	If you paid the maintenance fee.	You must file Proof of If you paid the Labor for assessment maintenance fee. year Sept. xx to Sept. xx+1.	If you paid the maintenance fee.	No FLPMA filing necessary.	If you paid the maintenance fee.	No FLPMA filing necessary.
If you paid the maintenance fee.	No FLPMA filing necessary.	If you asserted small miner walver,	You must file Notice of if you paid the Intent to Hold your maintenance findation or site.	If you paid the maintenance fee.	You must file Proof of Labor for assessment year Sept. xx+1 to Sept. xx+2.	You must file Proof If you asserted small of Labor for miner waiver. Sept. xx+1 to Sept. xx+2.	You must file Notice of Intent to Hold your claim or site.
If you asserted small miner walver.	You must fae Proof of Labor for assessment year Sept. xx-1 to Sept. xx.	If you paid the maintenance fee.	You must file Proof of if you asserted small Labor for assessment miner waiver, year Sept. xx to Sept. xx+1.	If you asserted small miner waiver.	You must file Notice of Intent to Hold your claim or site.	If you paid the maintenance fee.	You must file Proof of Labor for assessment year Sept. xx+2 to Sept. xx+3.

FILING REQUIREMENTS

following the submission of a waiver request; (b) Perform your assessment work in the assessment year for which BLM waived the maintenance fee; and 8 43 CFR 3835.15 If I qualify as a small miner, how do I apply for a waiver if I paid the maintenance fee in the last assessment year? You must submit a waiver request complying with §3835.10 before the assessment year begins for which you wish to obtain a waiver. In addition, you must-(c) Make a FLPMA filing in the form of an affidavit of assessment work under §§ 3835.31 and 3835.33 of this part on or before the December 30th Make a FLPMA filing, in the form of a notice of intent to hold under §§ 3835.31 and 3835.33 of this part on or before December 30th immediately immediately following the close of the assessment year in which you performed assessment work.

maintenance fee for the following assessment year? (a) You must perform the required assessment work in the assessment year for which you following the payment of the maintenance fee; and (b) You must pay the maintenance fee by the proper deadline for the following assessment year. obtained a waiver from payment of the annual maintenance fee, and file the annual FLPMA document required by the December 30th immediately 43 CFR 3835.16 If I am a qualified small miner, and I obtained a waiver in one assessment year, what must I do if I want to pay the





BUREAU OF LAND MANAGEMENT Idaho State Office Public Room 1387 South Vinnell Way Boise, Idaho 83709 (208) 373-3889



TYPE OF RECORD	UNIT	FEE PER U	NIT
Computer Generated Reports	page		.13
Serial Register Page (printout)	page		.75
Standard Photocopies	8 ½ x 11		.13
Double sided	8 ½ X 11		.26
Color Copies	8 ½ X 11		.90
Color Copies	8 ½ X 14 to 11 X 17		1.50
PAPER COPIES: Microfiche (Field Notes & Mining Claims) Aperture Cards (MTPs, CDIs - patents, plats)	page		1.10
Duplicate Microfiche and/or Aperture Cards	sheet/card		.50
MAPS:			
Idaho State Land Status (1:1,000,000; 1:500,000; 1:100,000)	Map		4.00
Surface/Mineral Management Map (1:100,000)	50 and over		2.40
Wilderness Status Map	Мар		4.00
Salmon N 1/2Medicine LodgeSalmon S 1/2Pocatello N1/2Pocatello S 1/2ShoshoneSnake River (USRD W 1/2)Malad (USRD E1/2)			4.00
FS - Danskin Mountains OHV	map		5.00
BLM - Ridge to Rivers	*		
Ortho Photo Quad/Mylar (Special Order)	map	Ac	tual Cost
Certification	Document		.25
Search/Research	<15 min		N/C
Clerical - GS 7 & Below	>15 min	(per quarter hr)	5.35
Professional – GS 8 thru 12	>15 min >15 min	(per quarter hr) (per quarter hr)	9.30 13.50
Manager - GS-13 & above	per page	(per quarter m)	13.50
FAX Transmission			
Mailing Costs	standard non-standard	10	N/C tual Cost
PUBLICATIONS:	non-standard	At	tuai Cost
	guide		10.00
Owyhee & Bruneau River Guide South Fork of the Snake River Boater's Guide	guide		7.00
	guide		5.00
Lower Salmon Boater's Guide	book		22.95
Adventures on Americas Public Lands			9.00
Rocks & Potholes of The Big Wood River	book		
A History of the Rectangular Survey System	book		54.00
Opportunity and Challenge: The Story of BLM	book		12.00
Surveying & Land Info Systems (V 51 #4, 12/91)	book		20.00
Uncovering a Chinese Legacy: Centerville, Idaho	book		5.00
Restoration of Lost or Obliterated Corners & Subdivisions of Sections	pamphlet		1.75
Joined by a Journey: The Lives of the Lewis and Clark Corps of Discovery	book		15.00



VISITOR INFORMATION CENTER 1387 S VINNELL WAY BOISE, IDAHO 83709 (208) 373-4007



UNIT	PRICE	UNIT	PRICE
National Forest Maps (all forests in Idaho)	\$9.00- paper \$10.00- synthetic	BOOKS	
Recreation Maps		Adventures on America's Public Lands	\$22.95
Medicine Lodge Recreation Map	\$4.00	Emigrant Trails of Southern Idaho	\$8.00
Pocatello Recreation Map (North)	\$4.00	Idaho Wildlife Viewing Guide	\$11.95
Pocatello Recreation Map (South)	\$4.00	Opportunity and Challenge: The Story of BLM	\$12.00
Salmon Recreation Area Map (North & South)	\$4.00	Uncovering a Chinese Legacy: Centerville, Idaho	\$5.00
Shoshone District Recreation Map	\$4.00	River Guides	
Upper Snake River Recreation Map (East)	\$4.00	Lower Salmon Boater's Guide	\$5.00
Upper Snake River Recreation Map (West)	\$4.00	Middle Fork of the Salmon River Guide	\$10.00
Trail Maps		Owyhee/Bruneau Boater's Guide	\$10.00
National Trails System	\$1.25	The Salmon: a Wild and Scenic River	\$10.00
Danskin Mountains OHV Ridge to Rivers Trail Map (Boise Foothills)	\$5.00	South Fork of the Snake River	\$7.00
Idaho State Maps Land Status - BLM		Floating the Wild Selway	\$10.00
BLM (larger map) (smaller map)	\$4.00 1:500,000 \$4.00 1:1,000,000	Pamphlets	
BLM 1:100,000 Surface Management Maps	\$4.00	Guide to the Great Rift and Snake River Plain	\$2.00
Wilderness Area Maps	\$4.00 1:1,000,000	A Guide to the OR Trail in SW Idaho	\$1.50
		Lewis and Clark-Naturalist in Lemhi County	\$1.00

State Office 1387 S Vinnell Way Boise, ID 83709 (208) 373-4000 (208) 373-4899 fax					
Boise District	Twin Falls District 2536 Kimberly Road Twin Falls, ID 83301 (208) 735-2060 (208) 735-2076 fax	Idaho Falls District	Coeur d'Alene District		
3948 Development Avenue		1405 Hollipark Drive	3815 Schreiber Way		
Boise, ID 83705		Idaho Falls, ID 83401	Coeur d'Alene, ID 83815		
(208) 384-3300		(208) 524-7500	(208) 769-5030		
(208) 383-3493 fax		(208) 524-7505 fax	(208) 769-5050 fax		
Bruneau Field Office	Burley Field Office	Challis Field Office	Coeur d'Alene Field Office		
3948 Development Avenue	15 East 200 South	801 Blue Mountain Road	3815 Schreiber Way		
Boise, ID 83705	Burley, ID 83318	Challis, ID 83226	Coeur d'Alene, ID 83815		
(208) 384-3300	(208) 677-6641	(208) 879-6200	(208) 769-5030		
(208) 384-3493 fax	(208) 677-6699 fax	(208) 879-6219 fax	(208) 769-5050 fax		
Four Rivers Field Office	Jarbidge Field Office	Pocatello Field Office	Cottonwood Field Office		
3948 Development Avenue	2536 Kimberly Road	4350 Cliffs Drive	1 Butte Drive		
Boise, ID 83705	Twin Falls, ID 83301	Pocatello, ID 83204	Cottonwood, ID 83522		
(208) 384-3300	(208) 736-2350	(208) 478-6340	(208) 962-3245		
(208) 384-3493 fax	(208) 736-2375 fax	(208) 478-6376 fax	(208) 926-3275 fax		
Owyhee Field Office	Shoshone Field Office	Salmon Field Office			
20 First Avenue West	400 West F Street	1206 South Challis Street			
Marsing, ID 83639	Shoshone, ID 83352	Salmon, ID 83467			
(208) 896-5912	(208) 732-7200	(208) 756-5400			
(208) fax 896-5940	(208) 732-7317 fax	(208) 756-5436 fax			
		Upper Snake Field Office 1405 Hollipark Drive Idaho Falls, ID 83401 (208) 524-7500 (208) 524-7505 fax			