ICOADS Status and Perspectives: for Early European Ship Logs and CDMP

(Note: 20 August press release: www.noaa.gov)

<u>Scott Woodruff</u> (NOAA/CDC) Steve Worley (NCAR) Dick Reynolds (NOAA/NCDC)

23-24 August 2004, NCDC, Asheville



Topics

- 1. ICOADS status
- 2. US Maury Collection
- 3. Other + Complimentary Priorities
- 4. Data Access

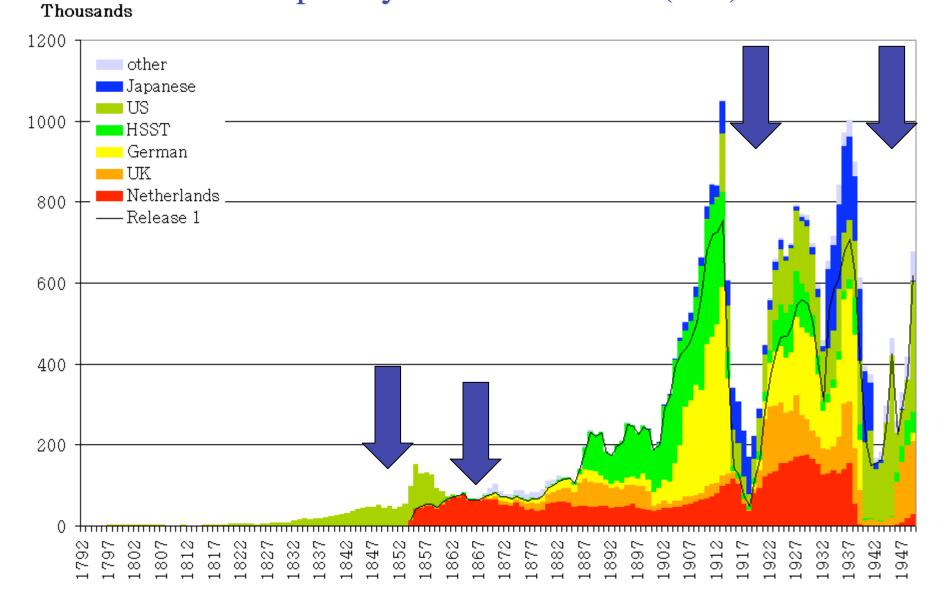
1. ICOADS

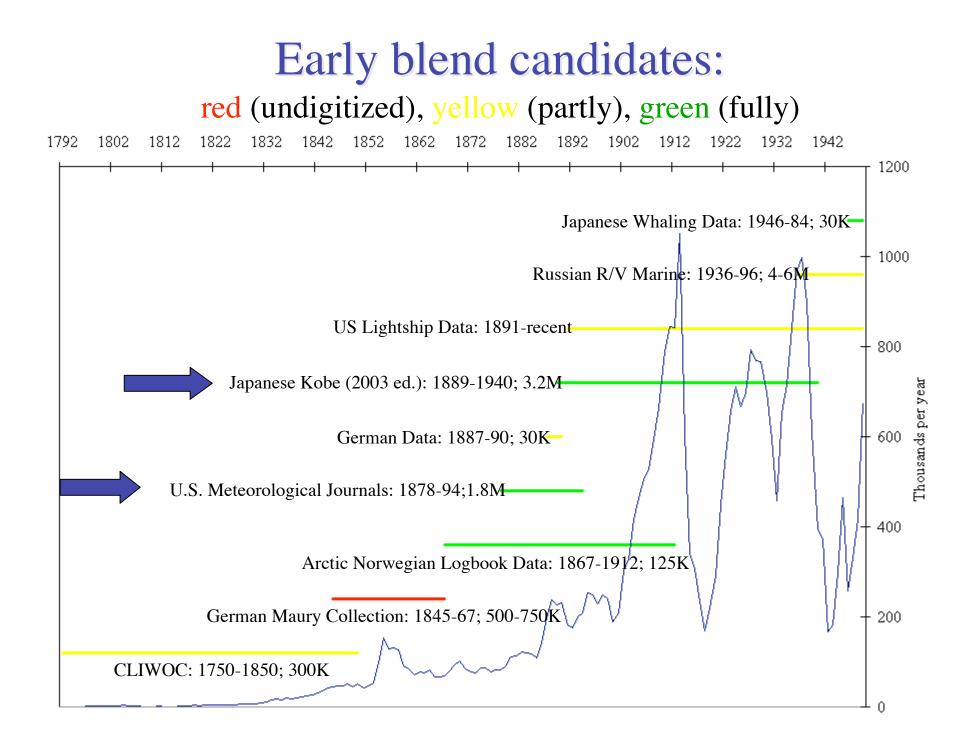
International Comprehensive Ocean-Atmosphere Data Set

- COADS: NOAA-NCAR cooperation: since 1981
 - Open and unrestricted data access
- Delayed-mode (DM) and real-time (RT) archives
 - 2001: Release 2.0: 1784-1997 (DM)
 - 2003: Release 2.1: 1784-1997 + 1998-2002 (RT)
- Workshop on Advances in the Use of Historical Marine Climate Data (Boulder, 2002)
 - International COADS



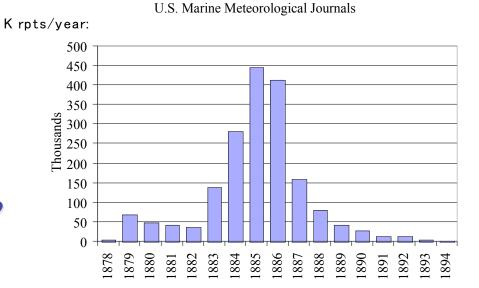
Early National Composition: K reports/year vs. Release 1 (line)



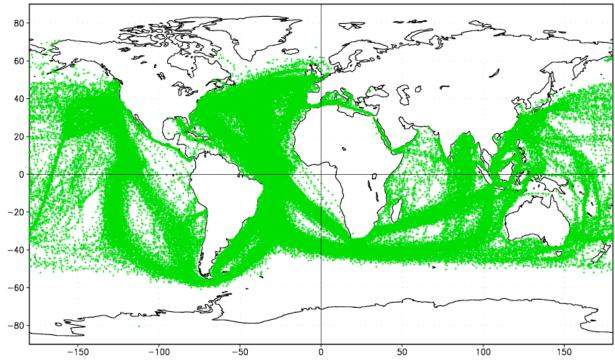


US Marine Met Journals:

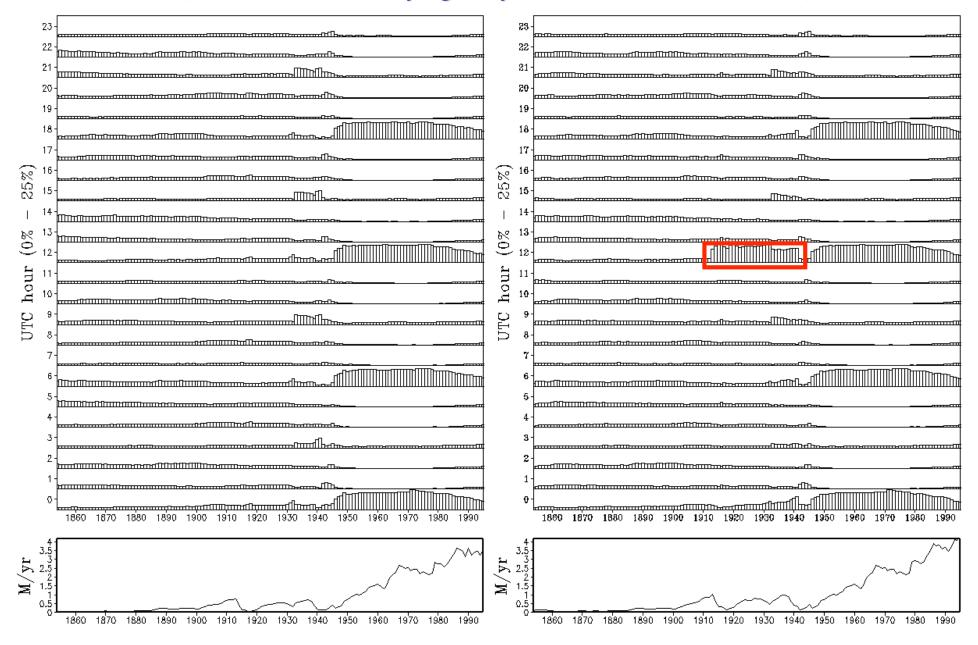
Significant conversion effort Magnetic wind directions, etc. Others issues similar to CLIWOC?



U.S. Marine Meteorological Journals 1878-1894



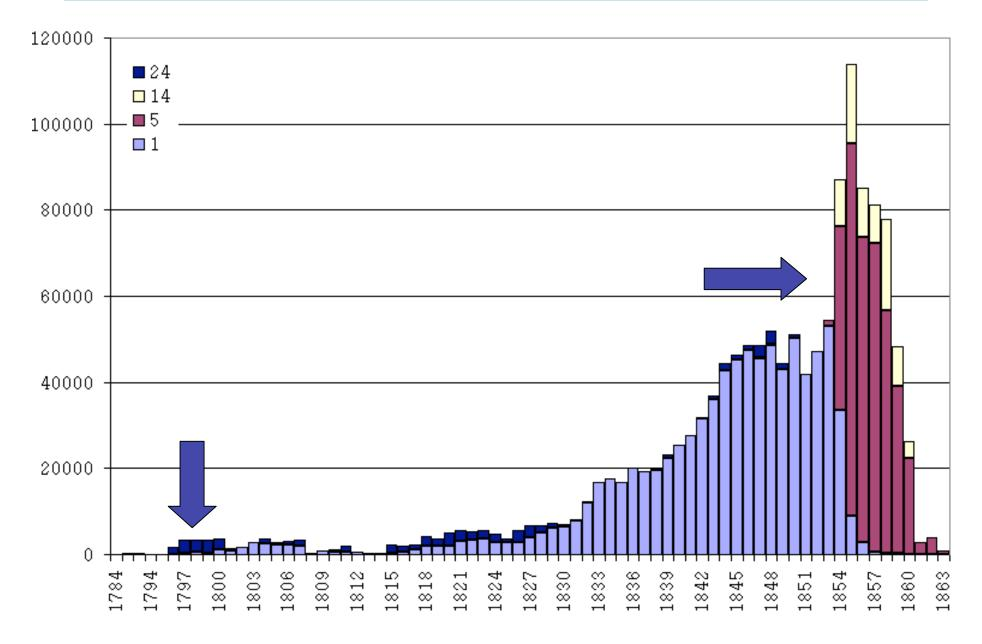
UTC Hour Comparison Release 1 (left) vs. 2.0 (right) (NOTE: Issue for keying early data: local noon vs. all obs)



2. US Maury Collection

- Earliest data in ICOADS
 similar to CLIWOC
- "Abstract Logs": possible duplication issue – versus other (e.g., Euro) logs?
- Data keyed for all hours (vs. CLIWOC)
- Untapped wind data -- data problems
- Note: NMFS project:
 - extract whaling info from microfilm
 - correct some scrambled voyages?

US Maury logbook types (reports/day) Transition after 1853 Brussels Conference

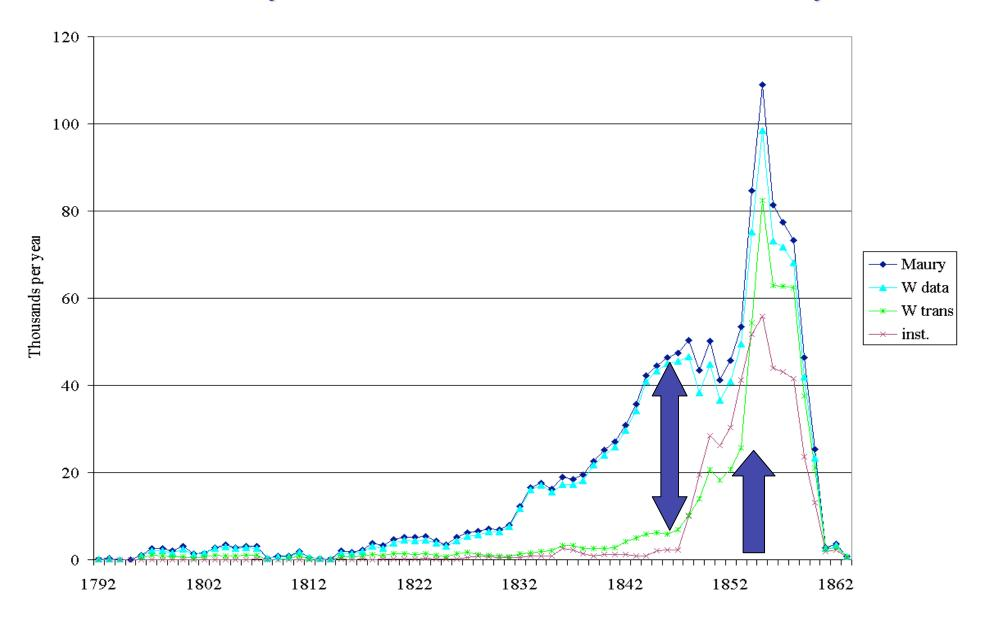


Form: $5 \times day$

Similar to 1853 Brussels Conference "Abstract Log" Note: Possibly more reasonable to key sub-local-noon obs > 1853

	Abe	tract Lo	g of	9/1	10		12	c/e	Ting	yah Captain	1	Jan	ų
Date.	Hour.	LATITUDE.	LONGITUDE.	CURREN	TS.	BAROME				FORM AND DIRECTION OF CLOUDS.	•PROP. OF SKY	BAIN B. OI	IAG AR BSI
VI				Direction.	Rate.	Height.	Att'd.	Air.	Wat'r	OF CLOUDS.	CLEAR.	SNOW C. OI	_
	4				1	29:95	10	19	11	2 12			
	19	43%	27.00	1282.8	42	29.95	51	79	21	sin			
	8					29.97	81	34	50				
	4					29.96	25	76	50		0	<u>B 8-</u>	
	19	4.19	26.43	1210.6	26	29 15	75	74	82	leir-			
	8					29.95	10	00	32				
	4	2 2 2 2				29.91	175	20	77				
12	19	2.21	28.10	220 C	N					bin	5		
	8					29.95	80	12	18	•	-		
	4		-			1	-	ſ					
18-	1.9	1.03'5	29.25'	24		29.98	50	175	18		1		
	8	Li la come				30-00		125	75	Strature an ma	Legs.	1	
	4						-	1		Patient Ling &	the	[]	
12	9	110.39	29:16	+-		2000			7.0	Sin offer	free	1	
KOOB.	8		~/.//	-		30-	20		78				
-	- 5			\bot			ſ		1		0		
	e 9	York	29:32			30-02	279	176	78		é	84-	
Nooli	8		27.02									•	-
-	- 4					20.0			I				
2/-	118	10:48	31.11	-		20:00		1 1	_	igin			
Noot	S	11 70		T		29.9	- 23	17	12	Guno	~		
	5			ł		20	- ->	77	175		1		

US Maury Collection: winds vs. instrumental Wind: many untranslated terms -- CLIWOC dictionary?



3. Other + Complementary Priorities

- Other unkeyed holdings (European/US)
- Post-1853: Other national *digital* archives (UK MDB and Russian already blended)
 - E.g., in 2002 Gil Compo (CDC) obtained ~800K obs from DWD archive: Pacific/60N globally: 1893-1914
 - estimated ~300K unique (not in ICOADS)
 - replacement of inferior HSST data?
- Observing instructions and other metadata
 - E.g., national observing instructions

Post-1853: Other European Holdings? Remarks about Brussels 1853 Recommendations Made for 1874 Maritime Conference (London)

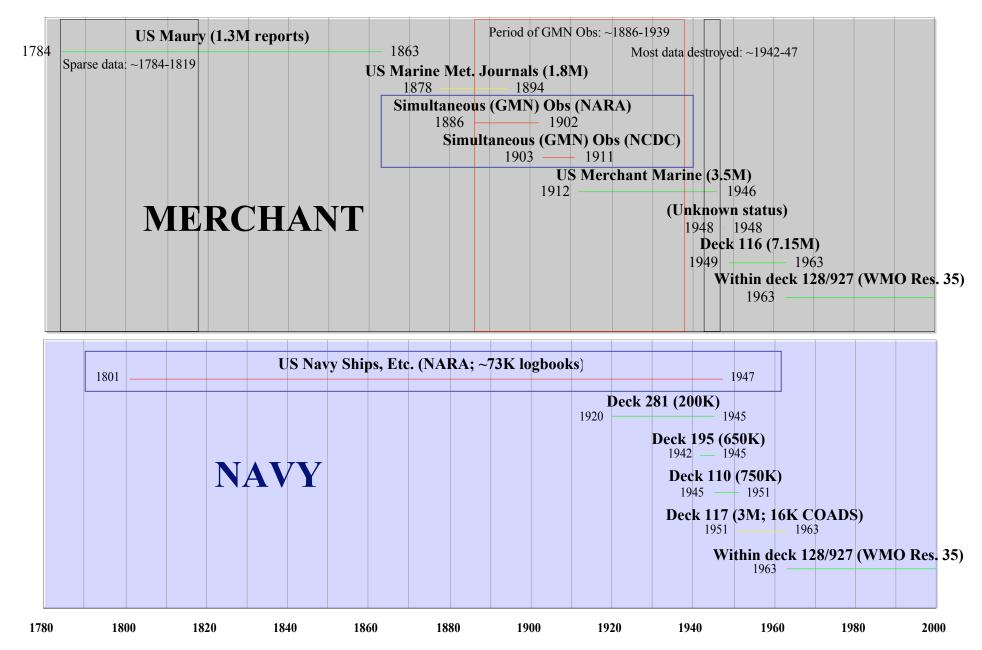
- Netherlands: "aimed at...too much"
- Portugal: mostly followed Brussels
 - Some Abstract Logs \Rightarrow Maury and UK?
- Denmark: similar to Portugal
- France: "too much was asked"
- Norway: own log/instructions fr 1867
- Russia: "too many obs requested--bad choice of hours"; some ⇒ Maury/UK
- Sweden: some abstract logs \Rightarrow Maury

German Maury Collection

- E.g., US Navy Frigate *Constitution* 1854-55
- proposed US-China project
 - on hold
 - CDMP project?

	Vol. 345.
	ABSTRACT LOG 7.1.3.4.5, RECOMMENDED BY THE
	MARITIME CONFERENCE OF BRUSSELS,
	Kept on board the U. S. Angula Constitutions.
P O TE	Indexed, GENERAL ORDER.
And and a	Navr Derainnesr, Normher 8, 1853. The form of the "Abstract Log" recommended by the late Maritime Conference at Brussels is hereby approved ited for use in the Navy of the United States. It is recommended to Navigators generally, an will be faithfully kept on board of all vessels in the Naval Service, ommanding flicers of vessels are especial, charged with the execution of this Order, and they will transmit the Abstract kept on board, of the Chief of the Burean. of Ordnance and Hydrography, at the end of the at such other times as he may direct. Signed, J. C. DOJBIN, Scoretary of the Navy,
8	VA 915
	VIL. 04 ch.

US Logbook Status



USN Submarine Devilfish, 1945

-								Aut	thority Λ		FIED	305	1.12	rora Visigni (
PAGE NAVPI	ERS 134 (REV	31	.0	-				Mi	DECK+LO	201	Line ar	Sat	IIII			CO	NFID	EN'	TIAL		
	OF THE UN					P	terre all a destable	DF	EVILFI (Name)	SH				• • •			292 atlos numb	er)			
	ASSACE/F		/	Sea -	1 -10	о С	· · · ·		_#4 8.sM	ANN	Jr			I	Frid	lay (Day) -Comdr	<u> </u> (Date)	. N.	June (Month)		19-4-5 NDING.
-	- 10	BY	S.	BY LO	G	COURSE (P. C.)	WIN (TRU	D E)	BAROM (CORREC		TEM	PERA	TURE	T			CLOUD				
R	"ALL SHAFT" AVERAGE REVOLUTIONS	MAUTICAL	TENTHS	NAUTICAL		gyro <u>X</u> mag	DIRECTION MOVING FROM (In depres)			READING AT. THER.	AIR, DRY BULB	AIR, WET BULB	WATER MAIN INJECTION	WEATHER BY SYMBOLS		FORM		U V V	9_ E	MOUNT CONTINUED	VISIBILITY
нои	AVEF AVEF REVC		+		TENTHS	(Indicate which)		FORCE (Knots)	HEIGHT IN INCHES						LÓW	MIDDLE	нісн	CENLING	MOVING FROM (In degree	TOTAL AMOUNT OF SKY COVENED IN TENTIS	·····
	1	2	3	4	5	6	7	8	9	10	11	12	. 13	14	15	16	17	18	19	20	- 21
<u>А.М.</u>	221.8			15	9	270	260	6	30.04	67			70	3	_St_	As		ļ		10	5
	223.5		-	16	8	270		6	30.02	67			70	3	St	As				10	5_
	223.5			$\frac{17}{16}$	0	270	260 260	6	30.01 30.01	67 67			70	3	St	As			260	10	5_
	223.2			18	1.	270	Subr			07		 	67		Sub	herged			200	1-0	-2-
	1/3.1		+	9	8	270	260	6	30.06	69			67	3	St	IOT BOU			260	10	5
	237.8		1	17	3	270	260	6	30.02	69			67	3	St		· .		260	10	6
8	237.3			17	8	270	220	6	30.03	69			73	3	St				220	10	6
	237.4			16	8	270	220	6	30.03	+-×-	·	<u> </u>	73	3	St		ļ			10	6
	235.0			18	Þ	270	220	6	30.04	69	<u> </u>		72	3	St_				220	10	5
	235.4			17	6 8	270 270	220 220	6	30.04	69 69			72 69	50	St Ns			-	220	10	4
P.M.	247.7		-	17	7	270	220	6	30.01	69			69	50	Ns				220	10	<u> </u>
	242.8	1	+	18	ĺ	270	220	6	30.00				69	50	St				220	10	5
	243.6			18	1	270	200	6	30.00				69	50	St		· · ·		200	10	5
	243.5			18	5	270	200	4	30.00				70	50	St_				200	10	5_
	242.4	I		18	3	270	200	4	30.00		 	- <u> </u>	70	50	St	ļ		<u> </u>	200	10	6
18	242.3	<u> </u>		18	2	270	200	4	29.96	67		- ·	70	50	St St	1	ļ	+	200	10	6

Devilfish (bottom of sheet)

					FUEL		GENERAL DRILLS	AND EXERCISES
	ATITUDE N		GITUD	EEL	RECE	VED	MORNING	AFTERNOON
	17.2	144			EXPE	IDED 5725		
1200 33-	19.3	142	-55.	3	ON H	ND 80466		
2000 33-	18	140	-17.	6	WATER			· · · · · · · · · · · · · · · · · · ·
URRENT	(HOUR)	(DAT			DISTI	LED		
TIME FROM		(041			RECE	VED		
то					EXPER	IDED		
SET				·	ON H	AND		
DRIFT					DRAFT	BEFORE LEAVING PORT		
YRO COMPASS	IN USE				FORW	ARD 1810"		
ERROR	0				AFT	18'0"		
TANDARD MAG	IETIC COMP	ASS			DRAFT	AFTER ENTERING PORT		
COMPASS NO.					FORW	ARD		
s. H.					AFT	-		
ERROR					MAGAZ	NE TEMPERATURES		
VARIATION					MAXI	^{4UM} 76		
DEVIATION					MININ	UM 71		
			BMER	GED F	NUN DAT	A-SUBMARINES		
	1		2		3	4 5		
UN NO. (SERIAL)	404							
ME TO SUBMERGE	495							
REATEST DEPTH	130Ft		· .					
			î	5	- <u>3</u> .5	HYDROGRAPHIC A	ND METEOROLOGICAL	REMARKS
SEA SURF SEA SEA AMOUNT	SWELL FROM (In Peints) SWELL AMOUNT 0-9	SEA	SEA FROM (In Points)	SEA AMOUNT 0-0 SWELL	FROM (In Points) SWELL AMOUNT 0-8			
► 0 F 0 ₹	AN B NA	. Fo	~ <u>-</u>		AS B.			
22 23 24	25 26	22	23	24	25 26	· ·		
		Р. м.						
.м.								
70 21 2		13 69	23	2 2	23 2			
	21 2	13 69 14 69	23		23 2			
	21 2 22 2	<u>D</u> ¥		2 2				
2 70 22 2	21 2 22 2 22 2	14 69	23 23	2 2	23 2 23 2			
² 70 22 2 ³ 70 22 2	21 2 22 2 22 2 22 2 22 2	14 69 15 69	23 23 23	2 2 2 2	23 2 23 2 23 2			
2 70 22 2 3 70 22 2 4 67 22 2	21 2 22 2 22 2 22 2 22 2 erged	14 69 15 69 16 70 17 70	23 23 23 23 23	2 2 2 2 2 2 2 2 2 2 2 2 2 2 2 2 2 2 2 2	23 2 23 2 23 2 23 2 23 2			
² 70 22 2 ³ 70 22 2 ⁴ 67 22 2 ⁵ 67 Subm	21 2 22 2 22 2 22 2 erged 22 2	14 69 15 69 16 70 17 70 18 70	23 23 23 23 23 23	2 2 2 2 2 2 2 2 2 2 2 2 2 2 2 2 2 2 2	23 2 23 2 23 2 23 2 23 2 23 3			
2 70 22 2 3 70 22 2 4 67 22 2 5 67 Subm 6 67 22 2	21 2 22 2 22 2 22 2 erged 22 2 22 2 20 2	14 69 15 69 16 70 17 70 18 70 19 70	23 23 23 23 23 23 23	2 2 2 2 2 2 2 2 2 2 2 2 2 2 2 2 2 2 2	23 2 23 2 23 2 23 2 23 2 23 2 23 3 23 2			
2 70 22 2 3 70 22 2 4 67 22 2 5 67 Subm 6 67 22 2 7 67 20 2 9 73 20 2	21 2 22 2 22 2 22 2 erged 2 20 2 20 2 20 2	14 69 15 69 16 70 17 70 18 70 19 70 20 70	23 23 23 23 23 23 23 23 23 23	2 2 2 2 2 2 2 2 2 2 2 2 2 2 2 2 2 2 2	23 2 23 2 23 2 23 2 23 2 23 2 23 2 23 2			
2 70 22 2 3 70 22 2 4 67 22 2 5 67 Subm 6 67 22 2 7 67 20 2 7 67 20 2 9 73 20 2 9 73 23 2	21 2 22 2 22 2 22 2 erged 2 20 2 20 2 20 2 23 2	14 69 15 69 16 70 17 70 18 70 19 70 20 70 21 70	23 23 23 23 23 23 23 23 23 23 23 23	N N N N N N N N N N N N N N N N N N N	23 2 23 2 23 2 23 2 23 2 23 2 23 2 23 2 23 2 23 2 23 2 23 2 23 2 23 2 23 2 23 2			
2 70 22 2 3 70 22 2 4 67 22 2 5 67 Subm 6 67 22 2 7 67 20 2 7 67 20 2 9 73 20 2 9 73 23 2 10 72 23 2	21 2 22 2 22 2 22 2 erged 22 2 20 2 20 2 20 2 20 2 20 2 20 2 23 2	14 69 15 69 16 70 17 70 18 70 19 70 20 70 21 70 22 70	23 23 23 23 23 23 23 23 23 23 23 23 23 2	N N N N N N N N N N N N N N N N N N N	23 2 23 2 23 2 23 2 23 2 23 2 23 2 23 2 23 2 23 2 23 2 23 2 23 2 23 2 23 2 23 2 23 2 23 2 23 2			
2 70 22 2 3 70 22 2 4 67 22 2 5 67 Subm 6 67 22 2 7 67 20 2 9 73 20 2 9 73 23 2 10 72 23 2 11 72 23 2	21 2 22 2 22 2 22 2 22 2 20 2 20 2 20 2	14 69 15 69 16 70 17 70 18 70 19 70 20 70 21 70 22 70 23 70	23 23 23 23 23 23 23 23 23 23 23 23 23 2		23 2 23 2 23 2 23 2 23 2 23 2 23 2 23 2 23 2 23 2 23 2 23 2 23 2 23 2 23 2 23 2 23 2 23 2 23 2 23 2		Bauer /-	
2 70 22 2 3 70 22 2 4 67 22 2 5 67 Subm 6 67 22 2 7 67 20 2 7 67 20 2 9 73 20 2 9 73 23 2 10 72 23 2 11 72 23 2	21 2 22 2 22 2 22 2 22 2 22 2 20 2 20 2 20 2 20 2 20 2 20 2 20 2 20 2 23 2 23 2 23 2	14 69 15 69 16 70 17 70 18 70 19 70 20 70 21 70 22 70 23 70	23 23 23 23 23 23 23 23 23 23 23 23 23 2		23 2 23 2 23 2 23 2 23 2 23 2 23 2 23 2 23 2 23 2 23 2 23 2 23 2 23 2 23 2 23 2 23 2 23 2 23 2			

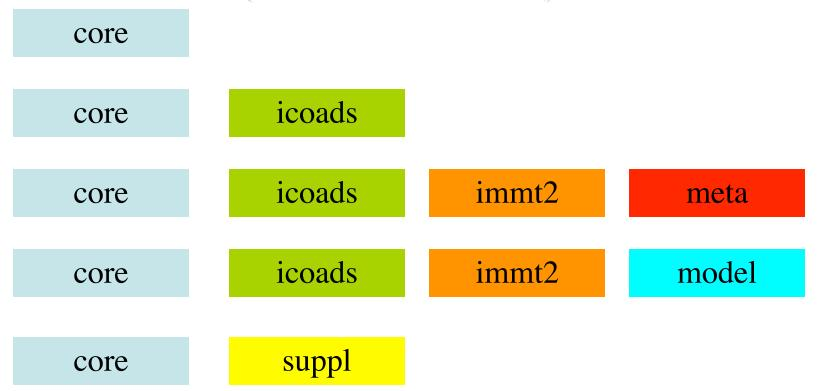
USN Frigate Constitution, 1812

The United Hales Inoute Constitution, William Buenbridge Eg = Commander Windy- IN 3 Temasthe on Wednesday, Actober 20th Couge formmency wet fresh bruges from the West " Justed all pail - at Still wey hed anchos ystood to be - at 5 to page Baston light - bel & P.M. Boston Light born W/2 & Sh forgens dist midwate briges & cloudy This Hernet in Company The Juli 1 6/2 5 Howed the Anchers, & un woor the bat & just fally - lit & fast so sat the town fourse _ Statisht light airs from This Hormet, on low 9. J. Jon Al 2 A. M. haulid up the fore & hear Courses Winds heading us off to Ely & Hind shifting to the Capt braced about on the starboard last - 61 / 2 he wore Thip, and stord for the Hornet S.M. Ut & to trove thip, and bracie on the Har "Jack - head & Ely E. - like to devote and cloudy Coundry during the watch in 35 to porty fathe benter. " Maryon -Anala -At 1/2 5 and Word Ship; and spoke the Hormet - Set the Courses & A EAEric Shan ker_ at the 6 discovered a Sail of the lee bow - to Jack of to the box G- the yeak for the starger - and moderate bruges from the S. C. with thick hagy Weather - B. S. M. SS# > housty four Min J.E 2 in the nick list purtice fore & song "type for theily - at 10 bell. Saw two sail to the South " I East at 11 Jacked to the South " & sat the for top gat sail _ at Aler further the typy att. sail, and tacking to the East - Ship Hornet in ba Frich long of from SE Voury - gibts Remarks on thursday, Oct 29 # 1812 . Winds. IW F. Goursed. K. - PAELE: J.C. Atrong Calie from the S.C. with soin, commence the day .. I I The stowed the Sed super the main Course & furthed it E. S.E. de so the flying fibboon - At for 2 to. Hore Ship to the

4. Data Access

- International Maritime Meteorological Archive format (ASCII):
 - Under development for WMO/JCOMM
 - In use for ICOADS and CLIWOC
- "Add-on" approach
 - converted into uniform ICOADS format
 - data that are largely unique
 - prior to formal archive blend

IMMA record types (core + attms)



Machine-transportable Fortran read software available: www.cdc.noaa.gov/coads/software/

Need definition of historical attm

- Widely reported elements
 - Beaufort force numbers
 - magnetic wind directions, different compasses
 - unadjusted barometer/attm thermometer
 - tenths of sky clear/cloudy
 - etc. (difficult to predict fields needed)
- Data access benefit:
 - make commonly used data uniformly available