Appendix A

Site Location Map, Aerial Photographs, Tax Parcel Map, Proposed Site Plan and Topographic Map

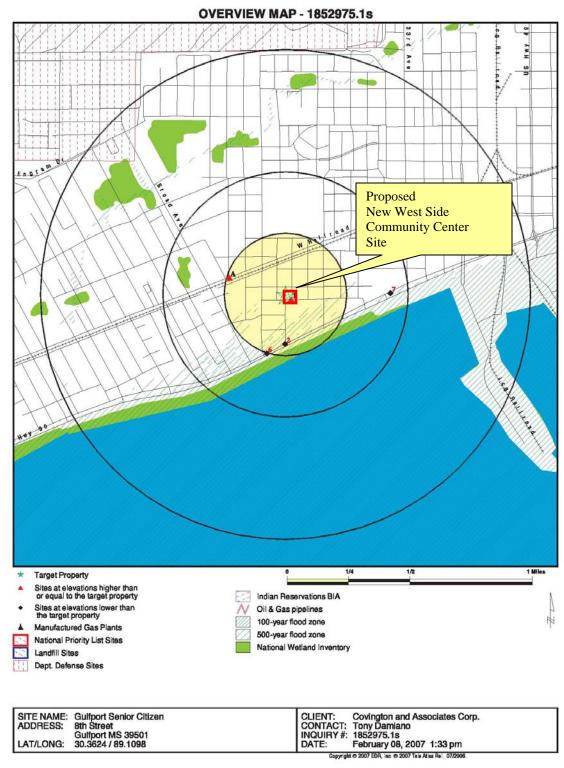


Figure 1: Site Location Map

West Side Community Center Environmental Assessment FEMA-1604-DR-MS

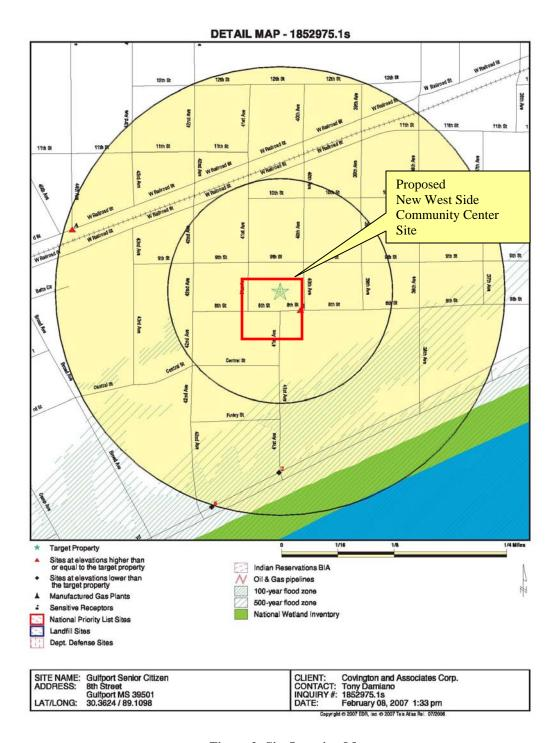


Figure 2: Site Location Map



Figure 3: Property Tax Parcel Map

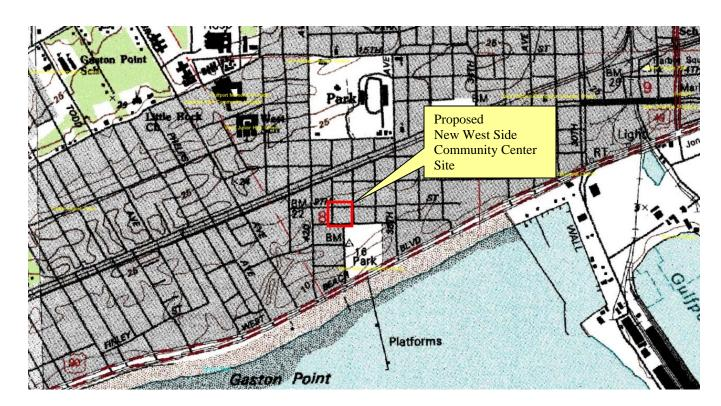


Figure 4- 1994 USGS Topographic Map (Gulfport North)

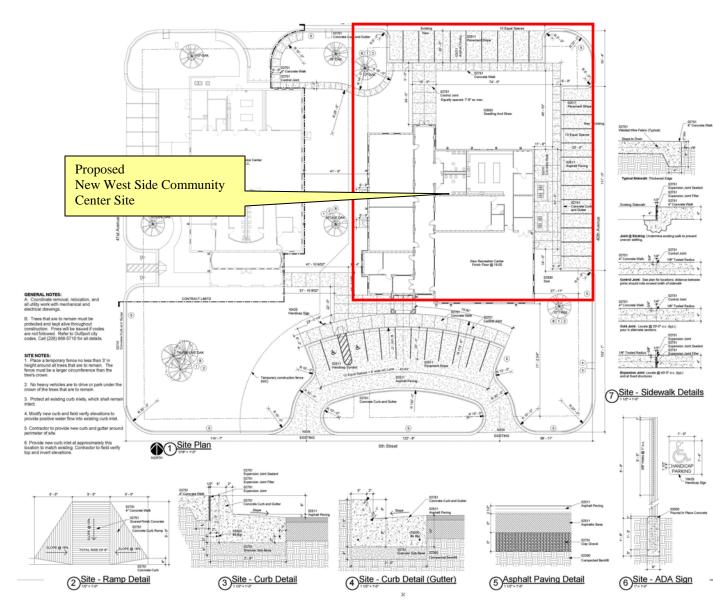


Figure 5: Proposed West Side Community Center Site Plan



Circa 2004-2005 Aerial Photograph

Appendix B

Site Photographs



Photograph of former Gaston Hewes Recreational Center. Photo taken from 26th Ave. towards the southwest.



Photograph of former Gaston Hewes Recreational Center. Photo taken from 26th Ave. towards the west.



Same as previous photographs.



Photograph of proposed new West Side Community Center project site taken from 9^{th} Street (north side) looking towards the south west towards the intersection of 8^{th} Street and 41st Avenue.



Photograph of new West Side Community Center proposed project site. Photo taken from 40th Avenue (east side) looking towards the west towards 41st Avenue.



Photograph of new West Side Community Center proposed project site. Photo taken from 40^{th} Avenue (east side) looking towards the south west towards 8^{th} Street and 41^{st} Avenue.

Appendix C

Wetland Determination & Threatened and Endangered Species Survey

Mississippi Natural Heritage Program Threatened and Endangered Species Response

Mississippi Department of Archives & History Cultural Resources Response

Appendix C.1

Wetland Determination &

Threatened and Endangered Species Survey

PAC SERVICES, LLC

11040 PIN OAK DRIVE BILOXI, MISSISSIPPI 39532 228.860.0554

February 8, 2007

Covington Associates Corporation 1636 Popps Ferry Road, M-5 Biloxi, Mississippi 39532

RE: Proposed Senior Citizen Center

Request for Jurisdictional Determination

Dear Mr. Damiano:

PAC SERVICES, LLC (PAC) has performed the necessary wetlands investigation in accordance with appropriate U.S. Army Corps of Engineers (COE) Section 404 wetlands delineation procedures. The following letterform report presents the findings of our investigation. This delineation represents the opinions of the Mr. Patrick Chubb (PAC) who recognizes that the US Army Corps has jurisdiction over wetland habitats as authorized in Section 404 of the Clean Water Act. It is understood that the Corps defines wetlands based on sufficient evidence of three parameters: hydric soil, hydric vegetation, and wetland hydrology.

This wetland delineation utilized research materials including local soil survey data, USGS topographic map, USGS aerial photo, and a site visits conducted on February 8, 2007. The site visit recorded the following information and observations.

GENERAL OBSERVATIONS: The 1.47 acre site located in Section 8, Township 8 South, Range 11 West, Harrison County, Mississippi. Specifically the property is situated along 8^{th} Street between 40^{th} and 41^{st} Avenues in the city of Gulfport. The property has an estimated elevation between 17' and 19' msl based on reference topographic maps. The previous structures were destroyed in the Hurricane Katrina tidal surge.

SOILS: The soil survey accurately depicts the site as containing Eustis sandy loam soils mixed with remaining fill materials and concrete slabs.

VEGETATION: The property has been significantly disturbed and no longer exhibits any natural vegetation. Few grasses and other invader species have grown since the Hurricane. The remaining species are indicative of more upland sites.

Proposed Senior Citizen Center Page 2

HYDROLOGY: The third feature in determining the presence or absence of wetland habitats is "evidence of hydrology". The most subjective of the three characteristics, hydrology can be difficult to identify. There is no apparent evidence of wetland hydrology on the site. Appropriate drainage is provided along the adjacent streets.

CONCLUSION: Based on the above information, it is my opinion that the US Army Corps of Engineers and other agencies would consider NONE of the referenced property as "jurisdictional" wetlands. During the site investigation, no evidence of any sensitive habitat suitable for federally listed protected species was observed. Therefore, no formal survey is warranted.

PERMITTING: Based on the above determination, no further permit coordination is required from the Army Corps of Engineers, Mobile District nor the Mississippi Department of Marine Resources.

I appreciate the opportunity to provide this service to you. If you have additional questions regarding this report, please do not hesitate to contact me.

Best regards,

Patrick Chubb Wildlife Biologist

Patrick a. Chulh

Appendix C.2

Mississippi Natural Heritage Program Threatened and Endangered Species Response March 5, 2008

Tony Damiano
Covington & Associates Corporation
1636 Poppis Ferry Road
Suite M-5
Biloxi, MS 39532



R# 6506

Re: Presence of Threatened or Endangered Species Determination
West Side Community Center

Percel # 07111-03-067.001

Gulfport, Mississippi

To Tony Damiano:

In response to your request for information dated February 28, 2008, we have searched our database for occurrences of state or federally listed species and species of special concern that occur within 2 miles of the site of the proposed project. Please find our comments and recommendations below.

We do not currently have any records of rare, threatened, or endangered species in the vicinity of the proposed site. Therefore, our comments of February 28, 2007 still stand with respect to this project.

Please feel free to contact us if we can provide any additional information, resources, or assistance that will help minimize negative impacts to the species and/or ecological communities identified in this review. We are happy to work with you to ensure that our state's precious natural heritage is conserved and preserved for future Mississippians.

Sincerely.

Matthew C. Smith, Data Manager Mississippi Natural Heritage Program

(601) 354-6367, ext. 178

The Mississippi Natural Heritage Program (MNHP) has compiled a dutabase that is the most complete source of information about Mississippi's rare, threatened, and endangered plants, animals, and coological communities. The quantity and quality of data collected by MNHP are dependent on the research and observations of many individuals and organizations. In many cases, this information is not the result of comprehensive or site-specific field surveys; most natural areas in Mississippi have not been thoroughly surveyed and new occurrences of plant and animal species are often discovered. Heritage rejorts summerize the existing information known to the MNHP at the time of the request and cannot always be considered a definitive statement on the presence, absence or condition of biological elements on a particular site.

Preserving Natural Miss. ssippi

Ha

2148 RIVERSIDE DRIVE # JACKSON, MS 39202-1353 # PNONE 601 354-7303 FAX 601 354-7227 # www.mdwfp state ms.us/museum DEPARTMENT OF MILIDITE, PIZHERIES, FIND PARKS

West Side Community Center Environmental Assessment FEMA-1604-DR-MS

Appendix C.3

Mississippi Department of Archives & History Cultural Resources Response



PO Box 571, Jackson, MS 39205-0571 601-576-6850 • Fax 601-576-6975 mdah.state.ms.us H. T. Holmes, Director

March 10, 2008

Mr. Anthony P. Damiano, Jr. Senior Consultant 1636 Popps Ferry Road, Suite M-5 Biloxi, Mississippi 39532

RE: Proposed recreational center at former site of Mississippi Highway Patrol office

in Gulfport (FEMA), MDAH Project Log #03-006-08, Harrison County

Dear Mr. Damiano:

We have reviewed your request for a cultural resources assessment, received on March 4, 2008, for the above referenced project in accordance with our responsibilities under Section 106 of the National Historic Preservation Act and 36 CFR Part 800. After reviewing the information provided, it is our determination that no cultural resources will be affected. Therefore, we have no reservations with the proposed undertaking.

Should there be additional work in connection with the project, or any changes in the scope of work, please let us know in order that we may provide you with appropriate comments in compliance with the above referenced regulations.

If we can be of further assistance, please do not hesitate to contact us at (601) 576-6940. For your information, I am also forwarding a copy of this correspondence to FEMA.

Sincerely,

Jim Woodrick

Review and Compliance Officer

FOR: H.T. Holmes

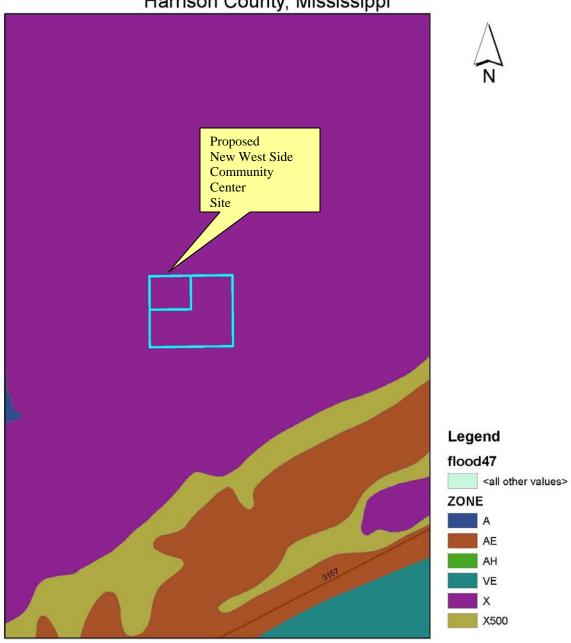
State Historic Preservation Officer

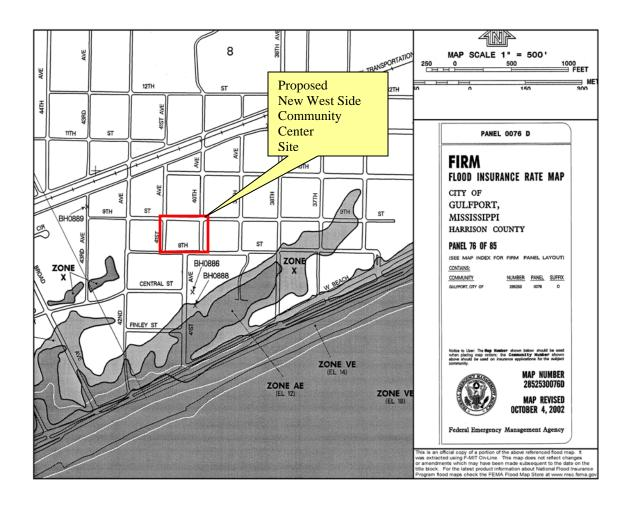
c: Clearinghouse for Federal Programs

Appendix D

FEMA & FIRM Flood Maps

Proposed Senior Citizen Center FEMA Flood Zone Map Community Panel 2852530007C Harrison County, Mississippi





Appendix E

EDR Regulatory Database

Appendix F

EDR NEPA Database

Appendix G

City of Gulfport Noise Ordinance



The EDR Radius Map^{TM} Report

Gulfport Senior Citizen 8th Street Gulfport, MS 39501

Inquiry Number: 1852975.1s

February 08, 2007

The Standard in Environmental Risk Management Information

440 Wheelers Farms Road Milford, Connecticut 06461

Nationwide Customer Service

Telephone: 1-800-352-0050 Fax: 1-800-231-6802 Internet: www.edrnet.com

TABLE OF CONTENTS

SECTION	PAGE
Executive Summary	_ ES1
Overview Map.	2
Detail Map.	. 3
Map Findings Summary.	_ 4
Map Findings.	_ 6
Orphan Summary	. 24
Government Records Searched/Data Currency Tracking	GR-1
GEOCHECK ADDENDUM	

Thank you for your business.
Please contact EDR at 1-800-352-0050

with any questions or comments.

GeoCheck - Not Requested

Disclaimer - Copyright and Trademark Notice

This Report contains certain information obtained from a variety of public and other sources reasonably available to Environmental Data Resources, Inc. It cannot be concluded from this Report that coverage information for the target and surrounding properties does not exist from other sources. NO WARRANTY EXPRESSED OR IMPLIED, IS MADE WHATSOEVER IN CONNECTION WITH THIS REPORT. ENVIRONMENTAL DATA RESOURCES, INC. SPECIFICALLY DISCLAIMS THE MAKING OF ANY SUCH WARRANTIES, INCLUDING WITHOUT LIMITATION, MERCHANTABILITY OR FITNESS FOR A PARTICULAR USE OR PURPOSE. ALL RISK IS ASSUMED BY THE USER. IN NO EVENT SHALL ENVIRONMENTAL DATA RESOURCES, INC. BE LIABLE TO ANYONE, WHETHER ARISING OUT OF ERRORS OR OMISSIONS, NEGLIGENCE, ACCIDENT OR ANY OTHER CAUSE, FOR ANY LOSS OF DAMAGE, INCLUDING, WITHOUT LIMITATION, SPECIAL, INCIDENTAL, CONSEQUENTIAL, OR EXEMPLARY DAMAGES. ANY LIABILITY ON THE PART OF ENVIRONMENTAL DATA RESOURCES, INC. IS STRICTLY LIMITED TO A REFUND OF THE AMOUNT PAID FOR THIS REPORT. Purchaser accepts this Report "AS IS". Any analyses, estimates, ratings, environmental risk levels or risk codes provided in this Report are provided for illustrative purposes only, and are not intended to provide, nor should they be interpreted as providing any facts regarding, or prediction or forecast of, any environmental risk for any property. Only a Phase I Environmental Site Assessment performed by an environmental professional can provide information regarding the environmental risk for any property. Additionally, the information provided in this Report is not to be construed as legal advice.

Copyright 2007 by Environmental Data Resources, Inc. All rights reserved. Reproduction in any media or format, in whole or in part, of any report or map of Environmental Data Resources, Inc., or its affiliates, is prohibited without prior written permission.

EDR and its logos (including Sanborn and Sanborn Map) are trademarks of Environmental Data Resources, Inc. or its affiliates. All other trademarks used herein are the property of their respective owners.

A search of available environmental records was conducted by Environmental Data Resources, Inc (EDR). The report was designed to assist parties seeking to meet the search requirements of EPA's Standards and Practices for All Appropriate Inquiries (40 CFR Part 312), the ASTM Standard Practice for Environmental Site Assessments (E 1527-05) or custom requirements developed for the evaluation of environmental risk associated with a parcel of real estate.

TARGET PROPERTY INFORMATION

ADDRESS

8TH STREET GULFPORT, MS 39501

COORDINATES

Latitude (North): 30.362400 - 30° 21' 44.6" Longitude (West): 89.109800 - 89° 6' 35.3"

Universal Tranverse Mercator: Zone 16 UTM X (Meters): 297231.4 UTM Y (Meters): 3360649.5

Elevation: 17 ft. above sea level

USGS TOPOGRAPHIC MAP ASSOCIATED WITH TARGET PROPERTY

Target Property Map: 30089-C1 GULFPORT SOUTH, MS

Most Recent Revision: 1994

North Map: 30089-D1 GULFPORT NORTH, MS

Most Recent Revision: 1994

West Map: 30089-C2 PASS CHRISTIAN, MS

Most Recent Revision: 1994

Northwest Map: 30089-D2 GULFPORT NW, MS

Most Recent Revision: 1994

TARGET PROPERTY SEARCH RESULTS

The target property was not listed in any of the databases searched by EDR.

DATABASES WITH NO MAPPED SITES

No mapped sites were found in EDR's search of available ("reasonably ascertainable ") government records either on the target property or within the search radius around the target property for the following databases:

FEDERAL RECORDS

NPL..... National Priority List

Proposed NPL Proposed National Priority List Sites

Delisted NPL National Priority List Deletions

NPL RECOVERY Federal Superfund Liens

System

CERC-NFRAP CERCLIS No Further Remedial Action Planned

CORRACTS...... Corrective Action Report

ERNS..... Emergency Response Notification System

HMIRS..... Hazardous Materials Information Reporting System

US ENG CONTROLS...... Engineering Controls Sites List
US INST CONTROL...... Sites with Institutional Controls
FUDS....... Formerly Used Defense Sites
US BROWNFIELDS....... A Listing of Brownfields Sites

CONSENT Superfund (CERCLA) Consent Decrees ROD Records Of Decision

TRIS...... Toxic Chemical Release Inventory System

TSCA..... Toxic Substances Control Act

FTTS......FIFRA/ TSCA Tracking System - FIFRA (Federal Insecticide, Fungicide, &

Rodenticide Act)/TSCA (Toxic Substances Control Act)

SSTS..... Section 7 Tracking Systems

ICIS..... Integrated Compliance Information System

RADINFO...... Radiation Information Database

US CDL..... Clandestine Drug Labs

 LUCIS
 Land Use Control Information System

 PADS
 PCB Activity Database System

 MLTS
 Material Licensing Tracking System

MINES..... Mines Master Index File

FINDS....... Facility Index System/Facility Registry System
RAATS....... RCRA Administrative Action Tracking System

STATE AND LOCAL RECORDS

SHWS...... CERCLA/Uncontrolled Sites File List

PERMITS..... Environmental Site Information System Listing

BROWNFIELDS....... Uncontrolled Sites List

MS NPDES...... Industrial & Municipal NPDES Facilities

TRIBAL RECORDS

INDIAN RESERV..... Indian Reservations

INDIAN LUST..... Leaking Underground Storage Tanks on Indian Land

INDIAN UST...... Underground Storage Tanks on Indian Land

EDR PROPRIETARY RECORDS

Manufactured Gas Plants ... EDR Proprietary Manufactured Gas Plants

SURROUNDING SITES: SEARCH RESULTS

Surrounding sites were identified in the following databases.

Elevations have been determined from the USGS Digital Elevation Model and should be evaluated on a relative (not an absolute) basis. Relative elevation information between sites of close proximity should be field verified. Sites with an elevation equal to or higher than the target property have been differentiated below from sites with an elevation lower than the target property.

Page numbers and map identification numbers refer to the EDR Radius Map report where detailed data on individual sites can be reviewed.

Sites listed in **bold italics** are in multiple databases.

Unmappable (orphan) sites are not considered in the foregoing analysis.

FEDERAL RECORDS

DOD: Consists of federally owned or administered lands, administered by the Department of Defense, that have any area equal to or greater than 640 acres of the United States, Puerto Rico, and the U.S. Virgin Islands.

A review of the DOD list, as provided by EDR, and dated 12/31/2005 has revealed that there is 1 DOD site within approximately 1 mile of the target property.

Equal/Higher Elevation	Address	Dist / Dir	Map ID	Page
NAVAL CONSTRUCTION BATALLION C		1/2 - 1 N	0	6

STATE AND LOCAL RECORDS

LUST: The Leaking Underground Storage Tank Incident Reports contain an inventory of reported leaking underground storage tank incidents. The data come from the Department of Environmental Quality's LUST Status Report.

A review of the LUST list, as provided by EDR, and dated 07/26/2006 has revealed that there are 3 LUST sites within approximately 0.5 miles of the target property.

Lower Elevation	Address	Dist / Dir	Map ID	Page
DIXIE OIL COMPANY #10 Status Code: NFA Status Code: NFA	4100 WEST BEACH STREET	1/8 - 1/4S	2	7
PARKSIDE EXXON Status Code: NFA	4220 WEST BEACH BLVD	1/4 - 1/2SSW	6	13
E-Z SERVE #4390 Status Code: NFA Status Code: NFA RBCA	3416 WEST HIGHWAY 90	1/4 - 1/2 E	7	17

UST: The Underground Storage Tank database contains registered USTs. USTs are regulated under Subtitle I of the Resource Conservation and Recovery Act (RCRA). The data come from the Department of Environmental Quality's Underground Storage Tanks list.

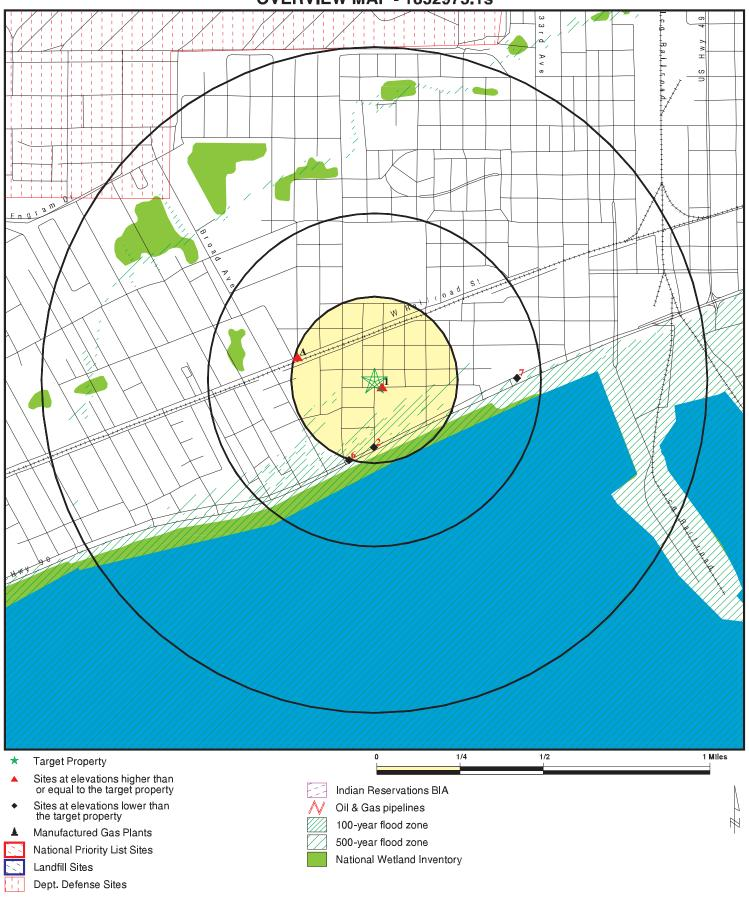
A review of the UST list, as provided by EDR, and dated 07/26/2006 has revealed that there are 5 UST sites within approximately 0.25 miles of the target property.

Equal/Higher Elevation	Address	Dist / Dir	Map ID	Page	
MS HIGHWAY SAFETY PATROL	4008 8TH STREET	0 - 1/8 SE	1	6	
M & M ENTERPRISES	4400 RAILROAD STREET	1/8 - 1/4WNW	/ A3	10	
STOP -N- SAVE	4408 WEST RAILROAD STRE	1/8 - 1/4WNW	/ A4	11	
EROS	4410 WEST RAILROAD STRE	1/8 - 1/4WNW	/ A5	12	
Lower Elevation	Address	Dist / Dir	Map ID	Page	
DIXIE OIL COMPANY #10	4100 WEST BEACH STREET	1/8 - 1/4S	2	7	

Due to poor or inadequate address information, the following sites were not mapped:

Site Name	Database(s)
GULFPORT, CITY OF, WATER SYSTEM IM CROWN ZELLERBACH CORP	PERMITS RCRA-SQG, FINDS, RCRA-TSDF, CORRACTS, CERC-NFRAP
CROWN ZELLERBACH NO 1	CERC-NFRAP
CROWN ZELLERBACH NO 2	RCRA-SQG, FINDS, CERC-NFRAP
NCBC - GULFPORT COMPOSTING FACILIT	SWF/LF
MUNRO 15TH STREET SHELL	UST
MARCO #10	UST
FORMER AUTO IMAGE/AMOCO STATION	UST
BST LYMAN SOC 77141	UST
HYDRAULICS SOUTH	RCRA-SQG, FINDS
COASTAL ENERGY WHOLESALE TIRES	RCRA-SQG, FINDS
ROAD HAWGS SCOOTER SHOP	RCRA-SQG, FINDS
WINN DIXIE #1511	RCRA-SQG, FINDS
EXXON CO. USA #51314	RCRA-SQG, FINDS
EXXON CO. USA #55948	RCRA-SQG, FINDS
EXXON CO. USA #56164	RCRA-SQG, FINDS
GULFPORT SHIP CHANNEL	ERNS
DEPT OF NAVY CONSTRUCTION BATTALIO	FINDS
RIEMANN FUNERAL HOME, GULFPORT FAC	FINDS
GULFPORT, CITY OF, WATER SYSTEM IM	FINDS

OVERVIEW MAP - 1852975.1s



SITE NAME: Gulfport Senior Citizen

ADDRESS: 8th Street

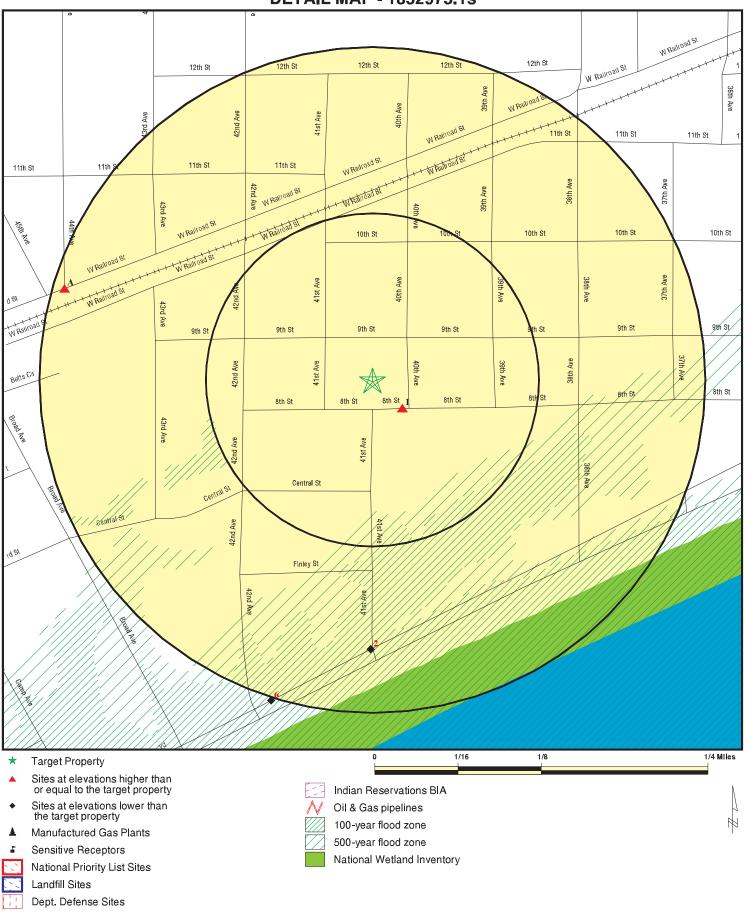
Gulfport MS 39501 LAT/LONG: 30.3624 / 89.1098

CLIENT: Covington and Associates Corp. CONTACT: Tony Damiano

INQUIRY#: 1852975.1s

February 08, 2007 1:33 pm DATE:

DETAIL MAP - 1852975.1s



SITE NAME: Gulfport Senior Citizen

ADDRESS: 8th Street

Gulfport MS 39501 LAT/LONG: 30.3624 / 89.1098

CLIENT: CONTACT: Covington and Associates Corp.

Tony Damiano INQUIRY #: 1852975.1s

DATE: February 08, 2007 1:33 pm

Copyright © 2007 EDR, Inc. © 2007 Tele Atlas Rel. 07/2006.

MAP FINDINGS SUMMARY

Database	Target Property	Search Distance (Miles)	< 1/8	1/8 - 1/4	1/4 - 1/2	1/2 - 1	> 1	Total Plotted
FEDERAL RECORDS								
NPL Proposed NPL Delisted NPL NPL RECOVERY CERCLIS CERC-NFRAP CORRACTS RCRA TSD RCRA Lg. Quan. Gen. RCRA Sm. Quan. Gen. ERNS HMIRS US ENG CONTROLS US INST CONTROL DOD FUDS US BROWNFIELDS CONSENT ROD UMTRA ODI TRIS TSCA FTTS SSTS ICIS RADINFO CDL LUCIS PADS MLTS MINES		1.000 1.000 1.000 TP 0.500 0.500 1.000 0.250 0.250 TP TP 0.500 0.500 1.000 1.000 1.000 0.500 1.000 0.500 TP	0 0 0 R N 0 0 0 0 0 0 R N N 0 0 0 0 0 0 0 0 0 0 0 0 0 0 0 0 0 0	0 0 0 R 0 0 0 0 0 0 0 0 R N 0 0 0 0 0 0 0 0 0 0 0 0 0 0 0 0 0 0 0	0 0 0 R 0 0 0 0 0 R NR NR 0 0 0 0 0 0 0 0 0 0 0 0 0 0 0 0 0	0 0 0 R R R R R R R R R R R O O O R R R R	NR N	0 0 0 0 0 0 0 0 0 0 0 0 0 0 0 0 0 0 0
FINDS RAATS		TP TP	NR NR	NR NR	NR NR	NR NR	NR NR	0 0
STATE AND LOCAL RECOR	RDS							
State Haz. Waste State Landfill DEBRIS SWRCY LUST UST AST PERMITS ENG CONTROLS INST CONTROL VCP		1.000 0.500 0.500 0.500 0.500 0.250 0.250 TP 0.500 0.500	0 0 0 0 1 0 NR 0 0	0 0 0 1 4 0 NR 0 0	0 0 0 2 NR NR NR 0 0	0 NR NR NR NR NR NR NR NR	NR NR NR NR NR NR NR NR	0 0 0 0 3 5 0 0 0

MAP FINDINGS SUMMARY

Database	Target Property	Search Distance (Miles)	< 1/8	1/8 - 1/4	1/4 - 1/2	1/2 - 1	> 1	Total Plotted
DRYCLEANERS BROWNFIELDS MS NPDES		0.250 0.500 TP	0 0 NR	0 0 NR	NR 0 NR	NR NR NR	NR NR NR	0 0 0
TRIBAL RECORDS								
INDIAN RESERV INDIAN LUST INDIAN UST		1.000 0.500 0.250	0 0 0	0 0 0	0 0 NR	0 NR NR	NR NR NR	0 0 0
EDR PROPRIETARY RECO	RDS							
Manufactured Gas Plants		1.000	0	0	0	0	NR	0

NOTES:

TP = Target Property

NR = Not Requested at this Search Distance

Sites may be listed in more than one database

Direction
Distance
Distance (ft.)

Distance (ft.)

Elevation Site

EDR ID Number

EPA ID Number

EPA ID Number

DOD NAVAL CONSTRUCTION BATALLION CENTER DOD CUSA147290
Region N/A

Region North

NAVAL CONSTRUCTION BATALL (County), MS

1/2-1 4338 ft.

4338 ft. Additional polygons located at: North 5275 ft.

DOD:

Feature 1: Navy DOD
Feature 2: Not reported
Feature 3: Not reported
URL: Not reported

Name 1: Naval Construction Batallion Center

Name 2: Not reported Name 3: Not reported

State: MS DOD Site: Yes

Tile name: MSHARRISON

1 MS HIGHWAY SAFETY PATROL UST U003774080 SE 4008 8TH STREET N/A

< 1/8 GULFPORT, MS 39501

163 ft.

Relative: UST:

Facility ID: 10661
Tank ID: 1

Actual: Tank Status: Permanently Out of Use

17 ft. Date Installed: 1/1/70 0:00:00 Tank Capacity: 1000

Substance: Gasoline
Close Type: Tank removed from ground

Date Removed: 12/1/89 0:00:00 Close Type: Not reported Tank Material: Not Listed 2nd Containmnt: None Unknown Pipe Material: Pipe Secnd Cont: None Pipe Type: Not reported Tank Lead Detection: Not reported Not Listed Pipe Lead Detection: Overfill Protection: No Spill Prevention: No

Owner ID: M/20
Owner Name: MISSISSIPPI HIGHWAY PATROL

Owner Contact: J W BENNETT
Owner Address: PO BOX 958
Owner City,St,Zip: Jackson, MS 39205
Owner Tele: (601) 987-1453
Facility Tel: Not reported
Lat/Long (dms): Not reported

MAP FINDINGS

Map ID Direction Distance Distance (ft.)

EDR ID Number Elevation Site Database(s) **EPA ID Number**

2 **DIXIE OIL COMPANY #10** LUST U001297401 South 4100 WEST BEACH STREET UST N/A 1/8-1/4 **GULFPORT, MS 39501**

1067 ft.

LUST: Relative:

Confirm Release: 2/17/93 0:00:00 Lower NFA

Status:

Actual: 10 ft.

Event ID: 937 Project Manager: Larry Flynt Facility Phone: Not reported Active/Closed: Active UST's: Inactive Inactive LUST Date: Not reported Gwater Detection: Not reported Tank Tightness: Not reported Imediate Respns: Not reported Phase 1 Rprt: Not reported Not reported Phase 2 Rprt: Phase 3 Rprt: Not reported NFA Date: Engineer Name: Engnr Contact: Not reported Not reported Engineer Tel: Not reported Priority Ranking: Not reported

Owner Name: Dixie Oil Company of Alabama

2918-22 5th Street Owner Address: Owner C,S,Z: Meridian, MS 39301 Owner Phone: 601-693-5042 State Trust Fund: Not Trust Fund Eligible

Confirm Release: 10/1/95 0:00:00 NFA

Status: Event ID: 3230 Project Manager: Lynn Chambers Active/Closed: Inactive LUST Date: 2/20/97 0:00:00 Tank Tightness: Not reported Phase 1 Rprt: Not reported Phase 3 Rprt: Not reported Engineer Name: Not reported Engineer Tel: Not reported

Owner Name: Dixie Oil Company of Alabama

Owner Address: 2918-22 5th Street Meridian, MS 39301 Owner C,S,Z: 601-693-5042 Owner Phone:

State Trust Fund: Eligibility Undetermined

Confirm Release: 4/12/00 0:00:00 Status: **Monitoring LD** Event ID: -1601384213 Project Manager: Robert Huckaby Active/Closed: Inactive LUST Date: 3/14/01 0:00:00 Tank Tightness: Not reported Phase 1 Rprt: Not reported

Phase 3 Rprt: Not reported Engineer Name: Not reported Engineer Tel: Not reported

Dixie Oil Company of Alabama Owner Name:

Owner Address: 2918-22 5th Street Owner C,S,Z: Meridian, MS 39301 Owner Phone: (601) 693-5042 State Trust Fund: Eligibility Undetermined

UST:

Facility ID: 9745 Facility ID: 9745 11/12/93 0:00:00 Owner Contact: Not reported

Facility ID: 9745 Facility Phone: Not reported Active UST's: Active Gwater Detection: Not reported Imediate Respns: Not reported Phase 2 Rprt: Not reported NFA Date: 6/3/97 0:00:00 Engnr Contact: Not reported Priority Ranking: Not reported Owner Contact: Billy Blaine

Facility ID: 9745 Facility Phone: Not reported Active UST's: Inactive Gwater Detection: Not reported Not reported Imediate Respns: Phase 2 Rprt: Not reported NFA Date: Not reported Engnr Contact: Not reported Priority Ranking: Not reported Owner Contact: Leroy Corley

Direction
Distance
Distance (ft.)

Distance (ft.)

Elevation Site

EDR ID Number

EPA ID Number

EPA ID Number

DIXIE OIL COMPANY #10 (Continued)

U001297401

Tank ID:

Tank Status: Permanently Out of Use Date Installed: 1/1/76 0:00:00

Tank Capacity: 8000
Substance: Gasoline

Close Type: Tank removed from ground

Date Removed: 8/28/05 0:00:00 Close Type: 10/12/05 0:00:00

Tank Material: Asphalt Coated or Bare Steel
2nd Containmnt: Cathodically Protected
Pipe Material: Fiberglass Reinforced Plastic

Pipe Secnd Cont: None
Pipe Type: Pressurized

Tank Lead Detection: Groundwater/Vapor Monitoring Pipe Lead Detection: Groundwater/Vapor Monitoring

Overfill Protection: Yes
Spill Prevention: Yes
Owner ID: D/83

Owner Name: DIXIE OIL COMPANY OF ALABAMA

Owner Contact: BILLY BLAINE
Owner Address: 2918 FIFTH STREET
Owner City,St,Zip: Meridian, MS 39301
Owner Tele: (601) 693-5042
Facility Tel: Not reported

Lat/Long (dms): 30 21 34.80 / 89 6 35.60

Facility ID: 9745 Tank ID: 2

Tank Status: Permanently Out of Use

Date Installed: 1/1/76 0:00:00
Tank Capacity: 8000
Substance: Gasoline

Close Type: Tank removed from ground

Date Removed: 8/28/05 0:00:00 Close Type: 10/12/05 0:00:00

Tank Material: Asphalt Coated or Bare Steel
2nd Containmnt: Cathodically Protected
Pipe Material: Fiberglass Reinforced Plastic

Pipe Secnd Cont: None
Pipe Type: Pressurized

Tank Lead Detection: Groundwater/Vapor Monitoring Pipe Lead Detection: Groundwater/Vapor Monitoring

Overfill Protection: Yes
Spill Prevention: Yes
Owner ID: D/83

Owner Name: DIXIE OIL COMPANY OF ALABAMA

Owner Contact: BILLY BLAINE
Owner Address: 2918 FIFTH STREET
Owner City,St,Zip: Meridian, MS 39301
Owner Tele: (601) 693-5042
Facility Tel: Not reported

Lat/Long (dms): 30 21 34.80 / 89 6 35.60

Facility ID: 9745 Tank ID: 3

Tank Status: Permanently Out of Use

Date Installed: 1/1/87 0:00:00

MAP FINDINGS Map ID Direction

Distance Distance (ft.)

EDR ID Number Elevation Site Database(s) **EPA ID Number**

DIXIE OIL COMPANY #10 (Continued)

Substance:

Tank Capacity: 4000 Gasoline

Tank removed from ground Close Type:

Date Removed: 8/28/05 0:00:00 Close Type: 10/12/05 0:00:00

Tank Material: Epoxy Coated Steel (sti-P3) 2nd Containmnt: Cathodically Protected Pipe Material: Fiberglass Reinforced Plastic

Pipe Secnd Cont: None Pipe Type: Pressurized

Tank Lead Detection: Groundwater/Vapor Monitoring Pipe Lead Detection: Groundwater/Vapor Monitoring

Overfill Protection: Yes Spill Prevention: Yes Owner ID: D/83

Owner Name: DIXIE OIL COMPANY OF ALABAMA

BILLY BLAINE Owner Contact: 2918 FIFTH STREET Owner Address: Owner City, St, Zip: Meridian, MS 39301 Owner Tele: (601) 693-5042 Facility Tel: Not reported

Lat/Long (dms): 30 21 34.80 / 89 6 35.60

Facility ID: 9745 Tank ID:

Tank Status: **Permanently Out of Use**

Date Installed: Not reported Tank Capacity: Not reported Used Oil Substance:

Tank closed in place Close Type: 12/1/88 0:00:00 Date Removed: Close Type: 12/1/88 0:00:00 Tank Material: Not Listed 2nd Containmnt: None Pipe Material: Unknown Pipe Secnd Cont: None Not reported Pipe Type: Tank Lead Detection: Not reported Pipe Lead Detection: Not Listed Overfill Protection: No Spill Prevention: Nο Owner ID: D/83

Owner Name: DIXIE OIL COMPANY OF ALABAMA

Owner Contact: **BILLY BLAINE** 2918 FIFTH STREET Owner Address: Owner City,St,Zip: Meridian, MS 39301 Owner Tele: (601) 693-5042 Facility Tel: Not reported

Lat/Long (dms): 30 21 34.80 / 89 6 35.60 U001297401

MAP FINDINGS

Map ID Direction Distance Distance (ft.)

Distance (ft.)

Elevation Site

EDR ID Number

EPA ID Number

EPA ID Number

A3 M & M ENTERPRISES UST U003774086
WNW 4400 RAILROAD STREET N/A

4400 RAILROAD STREE 1/8-1/4 GULFPORT, MS 39501 1273 ft.

Site 1 of 3 in cluster A

Relative: Higher

UST:

Facility ID: 10667 Tank ID: 1

Actual: Tank ID: 1
26 ft. Tank Status: Permanently Out of Use

Date Installed: 8/1/87 0:00:00
Tank Capacity: 10000
Substance: Gasoline

Close Type: Tank removed from ground

Date Removed: 8/1/95 0:00:00 Close Type: 11/17/98 0:00:00

Tank Material: Asphalt Coated or Bare Steel

2nd Containmnt: Lined Interior Unknown Pipe Material: Pipe Secnd Cont: None Pipe Type: Not reported Tank Lead Detection: Not reported Pipe Lead Detection: Not Listed Overfill Protection: No Spill Prevention: No Owner ID: G/4581

Owner Name: JOHN & MARY GARDNER

Owner Contact: Not reported
Owner Address: PO BOX 1196
Owner City,St,Zip: Gulfport, MS 39502
Owner Tele: Not reported
Facility Tel: (228) 864-2812
Lat/Long (dms): Not reported

Facility ID: 10667 Tank ID: 2

Tank Status: Permanently Out of Use

Date Installed: 1/1/87 0:00:00
Tank Capacity: 10000
Substance: Gasoline

Close Type: Tank removed from ground

Date Removed: 8/1/95 0:00:00 Close Type: 11/17/98 0:00:00

Tank Material: Asphalt Coated or Bare Steel

2nd Containmnt: Lined Interior Pipe Material: Unknown Pipe Secnd Cont: None Pipe Type: Not reported Tank Lead Detection: Not reported Pipe Lead Detection: Not Listed Overfill Protection: No Spill Prevention: No Owner ID: G/4581

Owner Name: JOHN & MARY GARDNER

Owner Contact: Not reported
Owner Address: PO BOX 1196
Owner City,St,Zip: Gulfport, MS 39502
Owner Tele: Not reported
Facility Tel: (228) 864-2812

Direction Distance Distance (ft.)

EDR ID Number Elevation Site Database(s) **EPA ID Number**

M & M ENTERPRISES (Continued)

U003774086

Lat/Long (dms): Not reported

U003115770 Α4 STOP -N- SAVE UST WNW 4408 WEST RAILROAD STREET N/A

1/8-1/4 **GULFPORT, MS 39501**

1279 ft.

Site 2 of 3 in cluster A

Relative: UST: Higher

Facility ID: 8588 Actual: Tank ID:

26 ft. Currently In Use **Tank Status:** Date Installed: 1/1/72 0:00:00 8000 Tank Capacity:

Substance: Gasoline Close Type: Not reported Date Removed: 9/12/02 0:00:00 Close Type: Not reported

Tank Material: Asphalt Coated or Bare Steel 2nd Containmnt: Cathodically Protected Pipe Material: Bare/Galvanized Steel Pipe Secnd Cont: Cathodically Protected

Pipe Type: Pressurized

Tank Lead Detection: Inventory Control/Precision Tightness Testing

Pipe Lead Detection: Line Tightness Testing

Overfill Protection: Yes Spill Prevention: Yes Owner ID: N/6061

THUAN NGUYEN Owner Name: Owner Contact: Not reported

Owner Address: 12612 CAMBRIDGE BLVD Owner City, St, Zip: Ocean Springs, MS 39564

Owner Tele: (228) 872-3549 Facility Tel: (601) 865-7245

Lat/Long (dms): 30 21 45.90 / 89 6 57.80

Facility ID: 8588 Tank ID: 2

Currently In Use Tank Status: 1/1/72 0:00:00 Date Installed:

Tank Capacity: 8000 Substance: Gasoline Close Type: Not reported Date Removed: 9/12/02 0:00:00 Close Type: Not reported

Tank Material: Asphalt Coated or Bare Steel 2nd Containmnt: Cathodically Protected Pipe Material: Bare/Galvanized Steel Pipe Secnd Cont: Cathodically Protected

Pipe Type: Pressurized

Tank Lead Detection: Inventory Control/Precision Tightness Testing

Pipe Lead Detection: Line Tightness Testing

Overfill Protection: Yes Spill Prevention: Yes Owner ID: N/6061

Owner Name: THUAN NGUYEN Owner Contact: Not reported

Owner Address: 12612 CAMBRIDGE BLVD

Direction
Distance
Distance (ft.)

Distance (ft.)

Elevation Site

EDR ID Number

EPA ID Number

EPA ID Number

Owner City,St,Zip: Ocean Springs, MS 39564

Owner Tele: (228) 872-3549 Facility Tel: (601) 865-7245

Lat/Long (dms): 30 21 45.90 / 89 6 57.80

Facility ID: 8588 Tank ID: 3

STOP -N- SAVE (Continued)

Tank Status: Currently In Use Date Installed: 1/1/72 0:00:00

Tank Capacity: 8000
Substance: Gasoline
Close Type: Not reported
Date Removed: 9/12/02 0:00:00
Close Type: Not reported

Tank Material: Asphalt Coated or Bare Steel
2nd Containmnt: Cathodically Protected
Pipe Material: Bare/Galvanized Steel
Pipe Secnd Cont: Cathodically Protected

Pipe Type: Pressurized

Tank Lead Detection: Inventory Control/Precision Tightness Testing

Pipe Lead Detection: Line Tightness Testing

Overfill Protection: Yes
Spill Prevention: Yes
Owner ID: Yes
N/6061

Owner Name: THUAN NGUYEN
Owner Contact: Not reported

Owner Address: 12612 CAMBRIDGE BLVD
Owner City, St, Zip: Ocean Springs, MS 39564

Owner Tele: (228) 872-3549 Facility Tel: (601) 865-7245

Lat/Long (dms): 30 21 45.90 / 89 6 57.80

A5 EROS UST U003774098 WNW 4410 WEST RAILROAD STREET N/A

1/8-1/4 GULFPORT, MS 39501 1281 ft.

Site 3 of 3 in cluster A

Relative: Higher

UST:

Facility ID: 10681 Tank ID: 1

Actual: Tank ID: 1
26 ft. Tank Status: Permanently Out of Use

Date Installed: 1/1/70 0:00:00
Tank Capacity: Not reported
Substance: Gasoline

Close Type: Tank removed from ground

Date Removed: 9/25/90 0:00:00
Close Type: Not reported

Tank Material: Asphalt Coated or Bare Steel

2nd Containmnt: None Pipe Material: Unknown Pipe Secnd Cont: None Pipe Type: Not reported Tank Lead Detection: Not reported Pipe Lead Detection: Not Listed Overfill Protection: No Spill Prevention: No Owner ID: H/838

U003115770

Direction
Distance
Distance (ft.)

Distance (ft.)

Elevation Site

EDR ID Number

EPA ID Number

EROS (Continued) U003774098

Owner Name: MRS E J HARDTNER

Owner Contact: Not reported
Owner Address: 821 CAMP AVENUE
Owner City,St,Zip: Gulfport, MS 39501
Owner Tele: (228) 863-0975
Facility Tel: Not reported
Lat/Long (dms): Not reported

Facility ID: 10681 Tank ID: 2

Tank Status: Permanently Out of Use

Date Installed: 1/1/70 0:00:00
Tank Capacity: Not reported
Substance: Gasoline

Close Type: Tank removed from ground

Date Removed: 9/25/90 0:00:00 Close Type: Not reported

Tank Material: Asphalt Coated or Bare Steel

2nd Containmnt: None
Pipe Material: Unknown
Pipe Secnd Cont: None

Pipe Type: Not reported
Tank Lead Detection: Not reported
Pipe Lead Detection: Not Listed
Overfill Protection: No

Spill Prevention: No
Owner ID: H/838

Owner Name: MRS E J HARDTNER

Owner Contact: Not reported
Owner Address: 821 CAMP AVENUE
Owner City,St,Zip: Gulfport, MS 39501
Owner Tele: (228) 863-0975
Facility Tel: Not reported

Lat/Long (dms): Not reported

6 PARKSIDE EXXON SSW 4220 WEST BEACH BLVD 1/4-1/2 GULFPORT, MS 39501 1332 ft.

Relative: LUST:

Lower Confirm Release: 9/11/89 0:00:00

Status: NFA
Actual: Event ID: 88
10 ft. Project Manager: Larry Flynt

Project Manager: Larry Flynt
Active/Closed: Inactive
LUST Date: Not reported
Tank Tightness: Not reported
Phase 1 Rprt: Not reported
Phase 3 Rprt: Not reported

Engineer Name: Applied Earth Science
Engineer Tel: 504-465-0667
Owner Name: Exxon Company USA
Owner Address: 6401 Poplar Avenue
Owner C,S,Z: Memphis, TN 38119
Owner Phone: 901/762-4221
State Trust Fund: State Trust Fund Site

Facility ID: 3634 Facility Phone: Not reported Active UST's: Active Gwater Detection: 10/2/93 0:00:00 Imediate Respns: Not reported Phase 2 Rprt: Not reported NFA Date: 8/29/95 0:00:00 Engnr Contact: Jeff Kersting Priority Ranking: Not reported

Owner Contact: Jewell Cox

U001295818

N/A

LUST

UST

Direction
Distance
Distance (ft.)

Distance (ft.)

Elevation Site

EDR ID Number

EPA ID Number

Facility ID:

Facility Phone:

Imediate Respns:

Active UST's:

Phase 2 Rprt:

Engnr Contact:

Priority Ranking:

Owner Contact:

NFA Date:

3634

Gwater Detection: 11/10/03 0:00:00

Inactive

Not reported

Not reported

Not reported

Not reported

Ben Dismukes

Mitchell Morris

4/27/01 0:00:00

PARKSIDE EXXON (Continued)

Confirm Release: 6/2/99 0:00:00 **Status: Not reported**

3947 Event ID: Project Manager: Heather Pitts Active/Closed: Inactive LUST Date: 6/2/03 0:00:00 Tank Tightness: 6/17/99 0:00:00 Phase 1 Rprt: 10/18/99 0:00:00 Phase 3 Rprt: Not reported Engineer Name: Not reported Engineer Tel: (251) 342-8714 Southern Oil Company Owner Name:

Owner Address: P.O. Box 431

Owner C,S,Z: Hattiesburg, MS 39403 Owner Phone: (601) 582-5455 State Trust Fund: State Trust Fund Site

UST:

Facility ID: 3634 Tank ID: 1

Tank Status: Permanently Out of Use

Date Installed: 1/1/70 0:00:00
Tank Capacity: 8000
Substance: Gasoline

Close Type: Tank removed from ground

Date Removed: 9/2/92 0:00:00 Close Type: Not reported

Tank Material: Epoxy Coated Steel (sti-P3)
2nd Containmnt: Cathodically Protected
Pipe Material: Bare/Galvanized Steel
Pipe Secnd Cont: Cathodically Protected

Pipe Type: Pressurized

Tank Lead Detection: Groundwater/Vapor Monitoring Pipe Lead Detection: Groundwater/Vapor Monitoring

Overfill Protection: No Spill Prevention: No Owner ID: B/179

Owner Name: SOUTHERN OIL COMPANY

Owner Contact: MITCHELL MORRIS

Owner Address: PO BOX 431

Owner City,St,Zip: Hattiesburg, MS 39403 Owner Tele: (601) 582-5455 Facility Tel: Not reported

Lat/Long (dms): 30 21 32.26 / 89 6 44.30

Facility ID: 3634 Tank ID: 2

Tank Status: Permanently Out of Use

Date Installed: 1/1/70 0:00:00

Tank Capacity: 8000 Substance: Gasoline

Close Type: Tank removed from ground

Date Removed: 9/2/92 0:00:00 Close Type: Not reported

Tank Material: Epoxy Coated Steel (sti-P3)
2nd Containmnt: Cathodically Protected
Pipe Material: Bare/Galvanized Steel

U001295818

Direction
Distance
Distance (ft.)

Distance (ft.)

Elevation Site

EDR ID Number

Database(s)

EPA ID Number

PARKSIDE EXXON (Continued)

U001295818

Pipe Secnd Cont: Cathodically Protected

Pipe Type: Pressurized

Tank Lead Detection: Groundwater/Vapor Monitoring Pipe Lead Detection: Groundwater/Vapor Monitoring

Overfill Protection: No Spill Prevention: No Owner ID: B/179

Owner Name: SOUTHERN OIL COMPANY

Owner Contact: MITCHELL MORRIS

Owner Address: PO BOX 431

Owner City,St,Zip: Hattiesburg, MS 39403
Owner Tele: (601) 582-5455
Facility Tel: Not reported

Lat/Long (dms): 30 21 32.26 / 89 6 44.30

Facility ID: 3634 Tank ID: 3

Tank Status: Permanently Out of Use

Date Installed: 1/1/70 0:00:00
Tank Capacity: 6000
Substance: Gasoline

Close Type: Tank removed from ground

Date Removed: 9/2/92 0:00:00 Close Type: Not reported

Tank Material: Epoxy Coated Steel (sti-P3)
2nd Containmnt: Cathodically Protected
Pipe Material: Bare/Galvanized Steel
Pipe Secnd Cont: Cathodically Protected

Pipe Type: Pressurized

Tank Lead Detection: Groundwater/Vapor Monitoring Pipe Lead Detection: Groundwater/Vapor Monitoring

Overfill Protection: No
Spill Prevention: No
Owner ID: B/179

Owner Name: SOUTHERN OIL COMPANY

Owner Contact: MITCHELL MORRIS

Owner Address: PO BOX 431

Owner City,St,Zip: Hattiesburg, MS 39403
Owner Tele: (601) 582-5455
Facility Tel: Not reported

Lat/Long (dms): 30 21 32.26 / 89 6 44.30

Facility ID: 3634 Tank ID: 4

Tank Status: Permanently Out of Use

Date Installed: 1/1/70 0:00:00
Tank Capacity: 1000
Substance: Used Oil

Close Type: Tank removed from ground

Date Removed: 9/3/92 0:00:00 Close Type: Not reported

Tank Material: Asphalt Coated or Bare Steel

2nd Containmnt: None

Pipe Material: Bare/Galvanized Steel

Pipe Secnd Cont: None
Pipe Type: Not reported
Tank Lead Detection: Not reported

Direction
Distance
Distance (ft.)

Distance (ft.)

Elevation Site

EDR ID Number

EPA ID Number

PARKSIDE EXXON (Continued)

U001295818

Pipe Lead Detection: Not Listed Overfill Protection: No Spill Prevention: No Owner ID: B/179

Owner Name: SOUTHERN OIL COMPANY

Owner Contact: MITCHELL MORRIS

Owner Address: PO BOX 431

Owner City,St,Zip: Hattiesburg, MS 39403
Owner Tele: (601) 582-5455
Facility Tel: Not reported

Lat/Long (dms): 30 21 32.26 / 89 6 44.30

Facility ID: 3634 Tank ID: 5

Tank Status: Temporarily Out of Use Indefin

Date Installed: 9/24/92 0:00:00

Tank Capacity: 10000
Substance: Gasoline
Close Type: Not reported
Date Removed: 8/28/05 0:00:00
Close Type: Not reported

Tank Material: Epoxy Coated Steel (sti-P3)
2nd Containmnt: Cathodically Protected
Pipe Material: Fiberglass Reinforced Plastic

Pipe Secnd Cont: None

Pipe Type: Pressurized

Tank Lead Detection: Groundwater/Vapor Monitoring Pipe Lead Detection: Groundwater/Vapor Monitoring

Overfill Protection: Yes
Spill Prevention: Yes
Owner ID: B/179

Owner Name: SOUTHERN OIL COMPANY

Owner Contact: MITCHELL MORRIS

Owner Address: PO BOX 431

Owner City,St,Zip: Hattiesburg, MS 39403 Owner Tele: (601) 582-5455 Facility Tel: Not reported

Lat/Long (dms): 30 21 32.26 / 89 6 44.30

Facility ID: 3634 Tank ID: 6

Tank Status: Temporarily Out of Use Indefin

Date Installed: 9/24/92 0:00:00

Tank Capacity: 8000
Substance: Gasoline
Close Type: Not reported
Date Removed: 8/28/05 0:00:00
Close Type: Not reported

Tank Material: Epoxy Coated Steel (sti-P3)
2nd Containmnt: Cathodically Protected
Pipe Material: Fiberglass Reinforced Plastic

Pipe Secnd Cont: None
Pipe Type: Pressurized

Tank Lead Detection: Groundwater/Vapor Monitoring Pipe Lead Detection: Groundwater/Vapor Monitoring

Overfill Protection: Yes
Spill Prevention: Yes

Distance
Distance (ft.)

Distance (ft.)

Elevation Site

EDR ID Number

EPA ID Number

EPA ID Number

PARKSIDE EXXON (Continued)

U001295818

Owner ID: B/179

Owner Name: SOUTHERN OIL COMPANY
Owner Contact: MITCHELL MORRIS

Owner Address: PO BOX 431

Owner City,St,Zip: Hattiesburg, MS 39403
Owner Tele: (601) 582-5455
Facility Tel: Not reported

Lat/Long (dms): 30 21 32.26 / 89 6 44.30

Facility ID: 3634 Tank ID: 7

Tank Status: Temporarily Out of Use Indefin

Date Installed: 9/24/92 0:00:00

Tank Capacity: 6000
Substance: Gasoline
Close Type: Not reported
Date Removed: 8/28/05 0:00:00
Close Type: Not reported

Tank Material: Epoxy Coated Steel (sti-P3)
2nd Containmnt: Cathodically Protected
Pipe Material: Fiberglass Reinforced Plastic

Pipe Secnd Cont: None

Pipe Type: Pressurized

Tank Lead Detection: Groundwater/Vapor Monitoring Pipe Lead Detection: Groundwater/Vapor Monitoring

Overfill Protection: Yes
Spill Prevention: Yes
Owner ID: B/179

Owner Name: SOUTHERN OIL COMPANY

Owner Contact: MITCHELL MORRIS

Owner Address: PO BOX 431

Owner City,St,Zip: Hattiesburg, MS 39403
Owner Tele: (601) 582-5455
Facility Tel: Not reported

Lat/Long (dms): 30 21 32.26 / 89 6 44.30

7 E-Z SERVE #4390 LUST U001302961 East 3416 WEST HIGHWAY 90 UST N/A

Facility ID:

Facility Phone:

Imediate Respns:

Active UST's:

Phase 2 Rprt:

Engnr Contact:

Priority Ranking:

Owner Contact:

NFA Date:

3057

Active

Gwater Detection: Not reported

(601) 863-7795

Not reported

Not reported

Not reported Not reported

2/7/94 0:00:00

Mr. Mike Weldon

1/4-1/2 2262 ft.

11 ft.

Relative: LUST:

Lower Cor

Confirm Release: 2/3/94 0:00:00

Status: NFA
Actual: Event ID: 1138

GULFPORT, MS 39501

Project Manager: Larry Flynt
Active/Closed: Inactive
LUST Date: Not reported
Tank Tightness: Not reported
Phase 1 Rprt: Not reported
Phase 3 Rprt: Not reported
Engineer Name: Not reported
Engineer Tel: Not reported

Owner Name: Sunshine Jr. Food Stores, Inc.

Owner Address: P.O. Box 2598

Owner C,S,Z: Panama City, FL 32402

Owner Phone: Not reported

State Trust Fund: Eligibility Undetermined

MAP FINDINGS Map ID

Direction Distance Distance (ft.)

EDR ID Number Elevation Site Database(s) **EPA ID Number**

E-Z SERVE #4390 (Continued)

U001302961

Confirm Release: 1/9/97 0:00:00 **NFA RBCA** Status:

3454 Facility ID: Event ID: 3057

Project Manager: Robert Huckaby Facility Phone: (601) 863-7795 Active/Closed: Inactive Active UST's: Inactive LUST Date: Not reported Gwater Detection: Not reported Tank Tightness: Not reported Imediate Respns: Not reported Phase 1 Rprt: Not reported Phase 2 Rprt: Not reported Phase 3 Rprt: NFA Date: 12/16/97 0:00:00 Not reported Engineer Name: Not reported Engnr Contact: Not reported Engineer Tel: Not reported Priority Ranking: Not reported Owner Contact: Brian Cobb

Owner Name: E-Z Serve Convenience Stores, Inc.

Owner Address: P O Box 922021 Owner C,S,Z: Houston, TX 77092 Owner Phone: (713) 684-4300 State Trust Fund: Eligibility Undetermined

UST:

Facility ID: 3057 Tank ID:

Tank Status: **Permanently Out of Use**

Date Installed: 1/1/81 0:00:00 Tank Capacity: 10027 Substance: Gasoline

Tank removed from ground Close Type:

Date Removed: 11/19/96 0:00:00 11/19/96 0:00:00 Close Type:

Tank Material: Asphalt Coated or Bare Steel

2nd Containmnt: None

Bare/Galvanized Steel Pipe Material:

Pipe Secnd Cont: None Pipe Type: Pressurized

Tank Lead Detection: Statistical Inventory Reconciliation(SIR) Statistical Inventory Reconciliation(SIR) Pipe Lead Detection:

Overfill Protection: No Spill Prevention: No Owner ID: E/7

E-Z SERVE CONVENIENCE STORES INC Owner Name:

Owner Contact: DUSTIN R. RUSCH 1824 HILLANDALE ROAD Owner Address: Durham, NC 27705 Owner City, St, Zip: Owner Tele: (706) 824-9990 Facility Tel: (601) 863-7795 Lat/Long (dms): Not reported

Facility ID: 3057 Tank ID:

Permanently Out of Use Tank Status:

1/1/81 0:00:00 Date Installed: Tank Capacity: 10027 Gasoline Substance:

Close Type: Tank removed from ground

Date Removed: 11/19/96 0:00:00 Close Type: 11/19/96 0:00:00

Tank Material: Asphalt Coated or Bare Steel

2nd Containmnt: None

Pipe Material: Bare/Galvanized Steel

Direction
Distance
Distance (ft.)

Distance (ft.)

Elevation Site

EDR ID Number

EPA ID Number

E-Z SERVE #4390 (Continued)

U001302961

Pipe Secnd Cont: None
Pipe Type: Pressurized

Tank Lead Detection: Statistical Inventory Reconciliation(SIR)
Pipe Lead Detection: Statistical Inventory Reconciliation(SIR)

Overfill Protection: No Spill Prevention: No Owner ID: E/7

Owner Name: E-Z SERVE CONVENIENCE STORES INC

Owner Contact:
Owner Address:
Owner City,St,Zip:
Owner Tele:
Facility Tel:
Lat/Long (dms):

DUSTIN R. RUSCH
1824 HILLANDALE ROAD
Durham, NC 27705
(706) 824-9990
(601) 863-7795
Not reported

Facility ID: 3057 Tank ID: 3

Tank Status: Permanently Out of Use

Date Installed: 1/1/81 0:00:00
Tank Capacity: 10027
Substance: Gasoline

Close Type: Tank removed from ground

Date Removed: 11/20/96 0:00:00 Close Type: 11/20/96 0:00:00

Tank Material: Asphalt Coated or Bare Steel

2nd Containmnt: None
Pipe Material: Bare/Galvanized Steel

Pipe Secnd Cont: None
Pipe Type: Pressurized

Tank Lead Detection: Statistical Inventory Reconciliation(SIR)
Pipe Lead Detection: Statistical Inventory Reconciliation(SIR)

Overfill Protection: No Spill Prevention: No Owner ID: E/7

Owner Name: E-Z SERVE CONVENIENCE STORES INC

Owner Contact: DUSTIN R. RUSCH
Owner Address: 1824 HILLANDALE ROAD
Owner City,St,Zip: Durham, NC 27705
Owner Tele: (706) 824-9990
Facility Tel: (601) 863-7795
Lat/Long (dms): Not reported

Facility ID: 3057 Tank ID: 4

Tank Status: Permanently Out of Use

Date Installed: Not reported
Tank Capacity: 500
Substance: Gasoline

Close Type: Tank removed from ground

1/1/88 0:00:00 Date Removed: Close Type: 11/20/96 0:00:00 Tank Material: Not Listed 2nd Containmnt: None Pipe Material: Not Listed Pipe Secnd Cont: None Pipe Type: Not Listed Tank Lead Detection: Not reported

Direction
Distance
Distance (ft.)

Distance (ft.)

Elevation Site

EDR ID Number

Database(s)

EPA ID Number

E-Z SERVE #4390 (Continued)

U001302961

Pipe Lead Detection: Not Listed Overfill Protection: No Spill Prevention: No Owner ID: E/7

Owner Name: E-Z SERVE CONVENIENCE STORES INC

Owner Contact:
Owner Address:
Owner City,St,Zip:
Owner Tele:
Facility Tel:
Lat/Long (dms):

DUSTIN R. RUSCH
1824 HILLANDALE ROAD
Durham, NC 27705
(706) 824-9990
(601) 863-7795
Not reported

Facility ID: 3057 Tank ID: 5

Tank Status: Permanently Out of Use

Date Installed: Not reported Tank Capacity: 4000 Substance: Gasoline

Close Type: Tank removed from ground

Date Removed: 1/1/88 0:00:00 Close Type: 11/20/96 0:00:00 Tank Material: Not Listed 2nd Containmnt: None Pipe Material: Not Listed Pipe Secnd Cont: None Pipe Type: Not Listed Tank Lead Detection: Not reported Pipe Lead Detection: Not Listed Overfill Protection: No Spill Prevention: No Owner ID: E/7

Owner Name: E-Z SERVE CONVENIENCE STORES INC

Owner Contact:
Owner Address:
Owner City,St,Zip:
Owner Tele:
Facility Tel:
Lat/Long (dms):

DUSTIN R. RUSCH
1824 HILLANDALE ROAD
Durham, NC 27705
(706) 824-9990
(601) 863-7795
Not reported

Facility ID: 3057 Tank ID: 6

Tank Status: Permanently Out of Use

Date Installed: Not reported Tank Capacity: 4000 Substance: Gasoline

Close Type: Tank removed from ground

Date Removed: 1/1/88 0:00:00 Close Type: 11/20/96 0:00:00 Tank Material: Not Listed 2nd Containmnt: None Pipe Material: Not Listed Pipe Secnd Cont: None Pipe Type: Not Listed Tank Lead Detection: Not reported Pipe Lead Detection: Not Listed Overfill Protection: No Spill Prevention: No

Direction
Distance
Distance (ft.)

Distance (ft.)

Elevation Site

EDR ID Number

EPA ID Number

E-Z SERVE #4390 (Continued)

U001302961

Owner ID: E/7

Owner Name: E-Z SERVE CONVENIENCE STORES INC

Owner Contact:
Owner Address:
Owner City,St,Zip:
Owner Tele:
Facility Tel:
Lat/Long (dms):

DUSTIN R. RUSCH
1824 HILLANDALE ROAD
Durham, NC 27705
(706) 824-9990
(601) 863-7795
Not reported

Facility ID: 3057 Tank ID: 7

Tank Status: Permanently Out of Use

Date Installed: Not reported Tank Capacity: 4000 Substance: Gasoline

Close Type: Tank removed from ground

Date Removed: 1/1/88 0:00:00 11/20/96 0:00:00 Close Type: Tank Material: Not Listed 2nd Containmnt: None Pipe Material: Not Listed Pipe Secnd Cont: None Pipe Type: Not Listed Tank Lead Detection: Not reported Pipe Lead Detection: Not Listed Overfill Protection: No Spill Prevention: No Owner ID:

Owner Name: E-Z SERVE CONVENIENCE STORES INC

Owner Contact:
Owner Address:
Owner City,St,Zip:
Owner Tele:
Facility Tel:
Lat/Long (dms):

DUSTIN R. RUSCH
1824 HILLANDALE ROAD
Durham, NC 27705
(706) 824-9990
(601) 863-7795
Not reported

Facility ID: 3057 Tank ID: 8

Tank Status: Permanently Out of Use

Date Installed: Not reported Tank Capacity: 4000 Substance: Gasoline

Close Type: Tank removed from ground

Date Removed: 1/1/88 0:00:00 Close Type: 11/20/96 0:00:00 Tank Material: Not Listed 2nd Containmnt: None Pipe Material: Not Listed Pipe Secnd Cont: None Not Listed Pipe Type: Tank Lead Detection: Not reported Pipe Lead Detection: Not Listed Overfill Protection: No Spill Prevention: No Owner ID: E/7

Owner Name: E-Z SERVE CONVENIENCE STORES INC

Owner Contact: DUSTIN R. RUSCH

Distance
Distance (ft.)

Distance (ft.)

Elevation Site

EDR ID Number

EPA ID Number

E-Z SERVE #4390 (Continued)

U001302961

Owner Address: 1824 HILLANDALE ROAD
Owner City,St,Zip: Durham, NC 27705
Owner Tele: (706) 824-9990
Facility Tel: (601) 863-7795
Lat/Long (dms): Not reported

Facility ID: 3057 Tank ID: 9

Tank Status: Permanently Out of Use

Date Installed: Not reported Tank Capacity: 500 Substance: Gasoline

Close Type: Tank removed from ground

Date Removed: 1/1/88 0:00:00 Close Type: 11/20/96 0:00:00 Tank Material: Not Listed 2nd Containmnt: None Pipe Material: Not Listed Pipe Secnd Cont: None Pipe Type: Not Listed Not reported Tank Lead Detection: Pipe Lead Detection: Not Listed Overfill Protection: No Spill Prevention: No Owner ID: E/7

Owner Name: E-Z SERVE CONVENIENCE STORES INC

Owner Contact:
Owner Address:
Owner City,St,Zip:
Owner Tele:
Facility Tel:
Lat/Long (dms):

DUSTIN R. RUSCH
1824 HILLANDALE ROAD
Durham, NC 27705
(706) 824-9990
(601) 863-7795
Not reported

Facility ID: 3057 Tank ID: 10

Tank Status: Permanently Out of Use

Date Installed: Not reported Tank Capacity: 4000 Substance: Gasoline

Close Type: Tank removed from ground

Date Removed: 1/1/88 0:00:00 11/20/96 0:00:00 Close Type: Tank Material: Not Listed 2nd Containmnt: None Pipe Material: Not Listed Pipe Secnd Cont: None Pipe Type: Not Listed Tank Lead Detection: Not reported Pipe Lead Detection: Not Listed Overfill Protection: No

Spill Prevention: No Owner ID: E/7

Owner Name: E-Z SERVE CONVENIENCE STORES INC

Owner Contact: DUSTIN R. RUSCH
Owner Address: 1824 HILLANDALE ROAD
Owner City,St,Zip: Durham, NC 27705
Owner Tele: (706) 824-9990

Map ID MAP FINDINGS Direction

Distance Distance (ft.)

EDR ID Number Elevation Site Database(s) **EPA ID Number**

E-Z SERVE #4390 (Continued)

(601) 863-7795 Facility Tel: Not reported Lat/Long (dms):

Facility ID: 3057 Tank ID: 11

Tank Status: **Permanently Out of Use**

Date Installed: Not reported Tank Capacity: 4000 Substance: Gasoline

Close Type: Tank removed from ground

1/1/88 0:00:00 Date Removed: Close Type: 11/20/96 0:00:00 Tank Material: Not Listed 2nd Containmnt: None Pipe Material: Not Listed Pipe Secnd Cont: None Pipe Type: Not Listed Tank Lead Detection: Not reported Pipe Lead Detection: Not Listed Overfill Protection: No Spill Prevention: No Owner ID:

Owner Name: E-Z SERVE CONVENIENCE STORES INC

Owner Contact: DUSTIN R. RUSCH 1824 HILLANDALE ROAD Owner Address: Owner City,St,Zip: Durham, NC 27705 Owner Tele: (706) 824-9990 Facility Tel: (601) 863-7795 Lat/Long (dms): Not reported

E/7

TC1852975.1s Page 23

U001302961

ORPHAN SUMMARY

City	EDR ID	Site Name	Site Address	Zip	Database(s)
GULFPORT	U001300385	MUNRO 15TH STREET SHELL	15TH STREET	39501	UST
GULFPORT	U001299661	MARCO #10	28TH STREET	39501	UST
GULFPORT	1004742491	HYDRAULICS SOUTH	HWY 49 & TENNESSEE AVENUE	39501	RCRA-SQG, FINDS
GULFPORT	1004742492	COASTAL ENERGY WHOLESALE TIRES	9210 HWY. 49 NORTH	39501	RCRA-SQG, FINDS
GULFPORT	1004743159	ROAD HAWGS SCOOTER SHOP	2715 HIGHWAY 49	39501	RCRA-SQG, FINDS
GULFPORT	1004743654	WINN DIXIE #1511	11312H HWY 49	39501	RCRA-SQG, FINDS
GULFPORT	U003775216	FORMER AUTO IMAGE/AMOCO STATION	HIGHWAY 49 & 90	39501	UST
GULFPORT	1003868206	CROWN ZELLERBACH NO 1	HWY 53 N	39501	CERC-NFRAP
GULFPORT	U003010019	BST LYMAN SOC 77141	HIGHWAY 53	39501	UST
GULFPORT	1004743202	EXXON CO. USA #51314	US HIGHWAY 90 & BROAD AVENUE	39501	RCRA-SQG, FINDS
GULFPORT	1004743203	EXXON CO. USA #55948	US HIGHWAY 49 & DEDEAUX ROAD	39501	RCRA-SQG, FINDS
GULFPORT	1004743205	EXXON CO. USA #56164	US HIGHWAY 90 & COWAN ROAD	39501	RCRA-SQG, FINDS
GULFPORT	1003868207	CROWN ZELLERBACH NO 2	JCT SHAW RD & HWY 53	39501	RCRA-SQG, FINDS, CERC-NFRAP
GULFPORT	S107037673	GULFPORT, CITY OF, WATER SYSTEM IM	7TH STREET AND 1ST STREET	39501	PERMITS
GULFPORT	1009411952	GULFPORT, CITY OF, WATER SYSTEM IM	7TH STREET AND 1ST STREET	39501	FINDS
GULFPORT	1005852840	DEPT OF NAVY CONSTRUCTION BATTALIO	BAINBRIDGE AVENUE	39501	FINDS
GULFPORT	1009417218	RIEMANN FUNERAL HOME, GULFPORT FAC	TO BE DETERMINED	39501	FINDS
GULFPORT	S103865806	NCBC - GULFPORT COMPOSTING FACILIT	CDE17,5200CBC2NDST	39501	SWF/LF
GULFPORT	1000437819	CROWN ZELLERBACH CORP	CREOSOTE RD	39501	RCRA-SQG, FINDS, RCRA-TSDF,
					CORRACTS, CERC-NFRAP
GULFPORT	90179576	GULFPORT SHIP CHANNEL	GULFPORT SHIP CHANNEL		ERNS

To maintain currency of the following federal and state databases, EDR contacts the appropriate governmental agency on a monthly or quarterly basis, as required.

Number of Days to Update: Provides confirmation that EDR is reporting records that have been updated within 90 days from the date the government agency made the information available to the public.

FEDERAL RECORDS

NPL: National Priority List

National Priorities List (Superfund). The NPL is a subset of CERCLIS and identifies over 1,200 sites for priority cleanup under the Superfund Program. NPL sites may encompass relatively large areas. As such, EDR provides polygon coverage for over 1,000 NPL site boundaries produced by EPA's Environmental Photographic Interpretation Center (EPIC) and regional EPA offices.

Date of Government Version: 09/27/2006 Source: EPA Date Data Arrived at EDR: 11/01/2006 Telephone: N/A

Last EDR Contact: 01/31/2007 Date Made Active in Reports: 11/22/2006

Next Scheduled EDR Contact: 04/30/2007 Number of Days to Update: 21 Data Release Frequency: Quarterly

NPL Site Boundaries

Sources:

EPA's Environmental Photographic Interpretation Center (EPIC)

Telephone: 202-564-7333

EPA Region 1 EPA Region 6

Telephone 617-918-1143 Telephone: 214-655-6659

EPA Region 3 EPA Region 7

Telephone 215-814-5418 Telephone: 913-551-7247

EPA Region 4 **EPA Region 8**

Telephone 404-562-8033 Telephone: 303-312-6774

EPA Region 9 EPA Region 5

Telephone 312-886-6686 Telephone: 415-947-4246

EPA Region 10

Telephone 206-553-8665

Proposed NPL: Proposed National Priority List Sites

Date of Government Version: 09/27/2006 Source: EPA Date Data Arrived at EDR: 11/01/2006 Telephone: N/A

Last EDR Contact: 11/01/2006 Date Made Active in Reports: 11/22/2006

Number of Days to Update: 21 Next Scheduled EDR Contact: 01/29/2007 Data Release Frequency: Quarterly

DELISTED NPL: National Priority List Deletions

The National Oil and Hazardous Substances Pollution Contingency Plan (NCP) establishes the criteria that the EPA uses to delete sites from the NPL. In accordance with 40 CFR 300.425.(e), sites may be deleted from the NPL where no further response is appropriate.

Date of Government Version: 09/27/2006 Source: EPA Date Data Arrived at EDR: 11/01/2006 Telephone: N/A Date Made Active in Reports: 11/22/2006

Last EDR Contact: 01/31/2007

Number of Days to Update: 21 Next Scheduled EDR Contact: 04/30/2007 Data Release Frequency: Quarterly

NPL RECOVERY: Federal Superfund Liens

Federal Superfund Liens. Under the authority granted the USEPA by CERCLA of 1980, the USEPA has the authority to file liens against real property in order to recover remedial action expenditures or when the property owner received notification of potential liability. USEPA compiles a listing of filed notices of Superfund Liens.

Source: EPA

Date of Government Version: 10/15/1991 Date Data Arrived at EDR: 02/02/1994 Date Made Active in Reports: 03/30/1994 Number of Days to Update: 56

Telephone: 202-564-4267 Last EDR Contact: 11/17/2006

Next Scheduled EDR Contact: 02/19/2007 Data Release Frequency: No Update Planned

CERCLIS: Comprehensive Environmental Response, Compensation, and Liability Information System

CERCLIS contains data on potentially hazardous waste sites that have been reported to the USEPA by states, municipalities, private companies and private persons, pursuant to Section 103 of the Comprehensive Environmental Response, Compensation, and Liability Act (CERCLA). CERCLIS contains sites which are either proposed to or on the National Priorities List (NPL) and sites which are in the screening and assessment phase for possible inclusion on the NPL.

Date of Government Version: 11/28/2006 Date Data Arrived at EDR: 12/19/2006 Date Made Active in Reports: 01/29/2007

Number of Days to Update: 41

Source: EPA Telephone: 703-603-8960 Last EDR Contact: 12/19/2006

Next Scheduled EDR Contact: 03/19/2007 Data Release Frequency: Quarterly

CERCLIS-NFRAP: CERCLIS No Further Remedial Action Planned

Archived sites are sites that have been removed and archived from the inventory of CERCLIS sites. Archived status indicates that, to the best of EPA's knowledge, assessment at a site has been completed and that EPA has determined no further steps will be taken to list this site on the National Priorities List (NPL), unless information indicates this decision was not appropriate or other considerations require a recommendation for listing at a later time. This decision does not necessarily mean that there is no hazard associated with a given site; it only means that, based upon available information, the location is not judged to be a potential NPL site.

Date of Government Version: 10/10/2006 Date Data Arrived at EDR: 10/25/2006 Date Made Active in Reports: 11/22/2006

Number of Days to Update: 28

Source: EPA

Telephone: 703-603-8960 Last EDR Contact: 12/18/2006

Next Scheduled EDR Contact: 03/19/2007 Data Release Frequency: Quarterly

CORRACTS: Corrective Action Report

CORRACTS identifies hazardous waste handlers with RCRA corrective action activity.

Date of Government Version: 09/27/2006 Date Data Arrived at EDR: 10/11/2006 Date Made Active in Reports: 12/13/2006

Number of Days to Update: 63

Source: EPA

Telephone: 800-424-9346 Last EDR Contact: 12/04/2006

Next Scheduled EDR Contact: 03/05/2007 Data Release Frequency: Quarterly

RCRA: Resource Conservation and Recovery Act Information

RCRAInfo is EPA's comprehensive information system, providing access to data supporting the Resource Conservation and Recovery Act (RCRA) of 1976 and the Hazardous and Solid Waste Amendments (HSWA) of 1984. RCRAInfo replaces the data recording and reporting abilities of the Resource Conservation and Recovery Information System (RCRIS). The database includes selective information on sites which generate, transport, store, treat and/or dispose of hazardous waste as defined by the Resource Conservation and Recovery Act (RCRA). Conditionally exempt small quantity generators (CESQGs) generate less than 100 kg of hazardous waste, or less than 1 kg of acutely hazardous waste per month. Small quantity generators (SQGs) generate between 100 kg and 1,000 kg of hazardous waste per month. Large quantity generators (LQGs) generate over 1,000 kilograms (kg) of hazardous waste, or over 1 kg of acutely hazardous waste per month. Transporters are individuals or entities that move hazardous waste from the generator off-site to a facility that can recycle, treat, store, or dispose of the waste. TSDFs treat, store, or dispose of the waste.

Date of Government Version: 06/13/2006 Date Data Arrived at EDR: 06/28/2006 Date Made Active in Reports: 08/23/2006

Number of Days to Update: 56

Source: EPA

Telephone: 800-424-9346 Last EDR Contact: 01/10/2007

Next Scheduled EDR Contact: 02/19/2007 Data Release Frequency: Quarterly

ERNS: Emergency Response Notification System

Emergency Response Notification System. ERNS records and stores information on reported releases of oil and hazardous substances.

Date of Government Version: 12/31/2005 Date Data Arrived at EDR: 01/12/2006 Date Made Active in Reports: 02/21/2006

Number of Days to Update: 40

Source: National Response Center, United States Coast Guard

Telephone: 202-260-2342 Last EDR Contact: 01/24/2007

Next Scheduled EDR Contact: 04/23/2007 Data Release Frequency: Annually

HMIRS: Hazardous Materials Information Reporting System

Hazardous Materials Incident Report System. HMIRS contains hazardous material spill incidents reported to DOT.

Date of Government Version: 08/01/2006 Date Data Arrived at EDR: 10/18/2006 Date Made Active in Reports: 11/22/2006

Number of Days to Update: 35

Source: U.S. Department of Transportation

Telephone: 202-366-4555 Last EDR Contact: 01/17/2007

Next Scheduled EDR Contact: 04/16/2007 Data Release Frequency: Annually

US ENG CONTROLS: Engineering Controls Sites List

A listing of sites with engineering controls in place. Engineering controls include various forms of caps, building foundations, liners, and treatment methods to create pathway elimination for regulated substances to enter environmental media or effect human health.

Date of Government Version: 10/18/2006 Date Data Arrived at EDR: 12/14/2006 Date Made Active in Reports: 01/11/2007

Number of Days to Update: 28

Source: Environmental Protection Agency

Telephone: 703-603-8905 Last EDR Contact: 01/02/2007

Next Scheduled EDR Contact: 04/02/2007 Data Release Frequency: Varies

US INST CONTROL: Sites with Institutional Controls

A listing of sites with institutional controls in place. Institutional controls include administrative measures, such as groundwater use restrictions, construction restrictions, property use restrictions, and post remediation care requirements intended to prevent exposure to contaminants remaining on site. Deed restrictions are generally required as part of the institutional controls.

Date of Government Version: 10/18/2006 Date Data Arrived at EDR: 12/14/2006 Date Made Active in Reports: 01/11/2007

Number of Days to Update: 28

Source: Environmental Protection Agency

Telephone: 703-603-8905 Last EDR Contact: 01/02/2007

Next Scheduled EDR Contact: 04/02/2007

Data Release Frequency: Varies

DOD: Department of Defense Sites

This data set consists of federally owned or administered lands, administered by the Department of Defense, that have any area equal to or greater than 640 acres of the United States, Puerto Rico, and the U.S. Virgin Islands.

Date of Government Version: 12/31/2005 Date Data Arrived at EDR: 11/10/2006 Date Made Active in Reports: 01/11/2007

Number of Days to Update: 62

Source: USGS Telephone: 703-692-8801 Last EDR Contact: 11/10/2006

Next Scheduled EDR Contact: 02/05/2007 Data Release Frequency: Semi-Annually

FUDS: Formerly Used Defense Sites

The listing includes locations of Formerly Used Defense Sites properties where the US Army Corps of Engineers is actively working or will take necessary cleanup actions.

Date of Government Version: 12/31/2005 Date Data Arrived at EDR: 09/20/2006 Date Made Active in Reports: 11/22/2006

Number of Days to Update: 63

Source: U.S. Army Corps of Engineers

Telephone: 202-528-4285 Last EDR Contact: 01/02/2007

Next Scheduled EDR Contact: 04/02/2007 Data Release Frequency: Varies

US BROWNFIELDS: A Listing of Brownfields Sites

Included in the listing are brownfields properties addresses by Cooperative Agreement Recipients and brownfields properties addressed by Targeted Brownfields Assessments. Targeted Brownfields Assessments-EPA's Targeted Brownfields Assessments (TBA) program is designed to help states, tribes, and municipalities--especially those without EPA Brownfields Assessment Demonstration Pilots--minimize the uncertainties of contamination often associated with brownfields. Under the TBA program, EPA provides funding and/or technical assistance for environmental assessments at brownfields sites throughout the country. Targeted Brownfields Assessments supplement and work with other efforts under EPA's Brownfields Initiative to promote cleanup and redevelopment of brownfields. Cooperative Agreement Recipients-States, political subdivisions, territories, and Indian tribes become Brownfields Cleanup Revolving Loan Fund (BCRLF) cooperative agreement recipients when they enter into BCRLF cooperative agreements with the U.S. EPA selects BCRLF cooperative agreement recipients based on a proposal and application process. BCRLF cooperative agreement recipients must use EPA funds provided through BCRLF cooperative agreement for specified brownfields-related cleanup activities.

Date of Government Version: 10/17/2006 Date Data Arrived at EDR: 10/20/2006 Date Made Active in Reports: 12/13/2006

Number of Days to Update: 54

Source: Environmental Protection Agency

Telephone: 202-566-2777 Last EDR Contact: 12/11/2006

Next Scheduled EDR Contact: 03/12/2007 Data Release Frequency: Semi-Annually

CONSENT: Superfund (CERCLA) Consent Decrees

Major legal settlements that establish responsibility and standards for cleanup at NPL (Superfund) sites. Released periodically by United States District Courts after settlement by parties to litigation matters.

Date of Government Version: 12/14/2004 Date Data Arrived at EDR: 02/15/2005 Date Made Active in Reports: 04/25/2005

Number of Days to Update: 69

Source: Department of Justice, Consent Decree Library

Telephone: Varies

Last EDR Contact: 02/06/2007

Next Scheduled EDR Contact: 04/23/2007 Data Release Frequency: Varies

ROD: Records Of Decision

Record of Decision. ROD documents mandate a permanent remedy at an NPL (Superfund) site containing technical and health information to aid in the cleanup.

Date of Government Version: 10/07/2006 Date Data Arrived at EDR: 10/13/2006 Date Made Active in Reports: 12/13/2006

Number of Days to Update: 61

Source: EPA

Telephone: 703-416-0223 Last EDR Contact: 01/22/2007

Next Scheduled EDR Contact: 04/02/2007 Data Release Frequency: Annually

UMTRA: Uranium Mill Tailings Sites

Uranium ore was mined by private companies for federal government use in national defense programs. When the mills shut down, large piles of the sand-like material (mill tailings) remain after uranium has been extracted from the ore. Levels of human exposure to radioactive materials from the piles are low; however, in some cases tailings were used as construction materials before the potential health hazards of the tailings were recognized.

Date of Government Version: 12/31/2005 Date Data Arrived at EDR: 11/08/2006 Date Made Active in Reports: 01/29/2007

Number of Days to Update: 82

Source: Department of Energy Telephone: 505-845-0011 Last EDR Contact: 12/18/2006

Next Scheduled EDR Contact: 03/19/2007 Data Release Frequency: Varies

ODI: Open Dump Inventory

An open dump is defined as a disposal facility that does not comply with one or more of the Part 257 or Part 258 Subtitle D Criteria.

Date of Government Version: 06/30/1985 Date Data Arrived at EDR: 08/09/2004 Date Made Active in Reports: 09/17/2004

Number of Days to Update: 39

Source: Environmental Protection Agency

Telephone: 800-424-9346 Last EDR Contact: 06/09/2004 Next Scheduled EDR Contact: N/A

Data Release Frequency: No Update Planned

TRIS: Toxic Chemical Release Inventory System

Toxic Release Inventory System. TRIS identifies facilities which release toxic chemicals to the air, water and land in reportable quantities under SARA Title III Section 313.

Date of Government Version: 12/31/2004 Date Data Arrived at EDR: 06/22/2006 Date Made Active in Reports: 08/23/2006

Number of Days to Update: 62

Source: EPA

Telephone: 202-566-0250 Last EDR Contact: 12/19/2006

Next Scheduled EDR Contact: 03/19/2007 Data Release Frequency: Annually

TSCA: Toxic Substances Control Act

Toxic Substances Control Act. TSCA identifies manufacturers and importers of chemical substances included on the TSCA Chemical Substance Inventory list. It includes data on the production volume of these substances by plant site

Date of Government Version: 12/31/2002 Date Data Arrived at EDR: 04/14/2006 Date Made Active in Reports: 05/30/2006

Number of Days to Update: 46

Source: EPA

Telephone: 202-260-5521 Last EDR Contact: 01/15/2007

Next Scheduled EDR Contact: 04/16/2007 Data Release Frequency: Every 4 Years

FTTS: FIFRA/ TSCA Tracking System - FIFRA (Federal Insecticide, Fungicide, & Rodenticide Act)/TSCA (Toxic Substances Control Act)

FTTS tracks administrative cases and pesticide enforcement actions and compliance activities related to FIFRA, TSCA and EPCRA (Emergency Planning and Community Right-to-Know Act). To maintain currency, EDR contacts the Agency on a quarterly basis.

Date of Government Version: 10/19/2006 Date Data Arrived at EDR: 10/27/2006 Date Made Active in Reports: 11/22/2006

Number of Days to Update: 26

Source: EPA/Office of Prevention, Pesticides and Toxic Substances

Telephone: 202-566-1667 Last EDR Contact: 12/18/2006

Next Scheduled EDR Contact: 03/19/2007 Data Release Frequency: Quarterly

FTTS INSP: FIFRA/ TSCA Tracking System - FIFRA (Federal Insecticide, Fungicide, & Rodenticide Act)/TSCA (Toxic Substances Control Act)

Date of Government Version: 10/19/2006 Date Data Arrived at EDR: 10/27/2006 Date Made Active in Reports: 11/22/2006

Number of Days to Update: 26

Source: EPA Telephone: 202-566-1667 Last EDR Contact: 12/18/2006

Next Scheduled EDR Contact: 03/19/2007 Data Release Frequency: Quarterly

SSTS: Section 7 Tracking Systems

Section 7 of the Federal Insecticide, Fungicide and Rodenticide Act, as amended (92 Stat. 829) requires all registered pesticide-producing establishments to submit a report to the Environmental Protection Agency by March 1st each year. Each establishment must report the types and amounts of pesticides, active ingredients and devices being produced, and those having been produced and sold or distributed in the past year.

Date of Government Version: 12/31/2004 Date Data Arrived at EDR: 05/11/2006 Date Made Active in Reports: 05/22/2006

Number of Days to Update: 11

Source: EPA

Telephone: 202-564-4203 Last EDR Contact: 01/29/2007

Next Scheduled EDR Contact: 04/16/2007 Data Release Frequency: Annually

ICIS: Integrated Compliance Information System

The Integrated Compliance Information System (ICIS) supports the information needs of the national enforcement and compliance program as well as the unique needs of the National Pollutant Discharge Elimination System (NPDES) program.

Date of Government Version: 02/13/2006 Date Data Arrived at EDR: 04/21/2006 Date Made Active in Reports: 05/11/2006

Number of Days to Update: 20

Source: Environmental Protection Agency

Telephone: 202-564-5088 Last EDR Contact: 01/15/2007

Next Scheduled EDR Contact: 04/16/2007 Data Release Frequency: Quarterly

RADINFO: Radiation Information Database

The Radiation Information Database (RADINFO) contains information about facilities that are regulated by U.S. Environmental Protection Agency (EPA) regulations for radiation and radioactivity.

Date of Government Version: 11/03/2006 Date Data Arrived at EDR: 11/03/2006 Date Made Active in Reports: 01/11/2007

Number of Days to Update: 69

Source: Environmental Protection Agency

Telephone: 202-343-9775 Last EDR Contact: 01/31/2007

Next Scheduled EDR Contact: 04/30/2007 Data Release Frequency: Quarterly

CDL: Clandestine Drug Labs

A listing of clandestine drug lab locations. The U.S. Department of Justice ("the Department") provides this web site as a public service. It contains addresses of some locations where law enforcement agencies reported they found chemicals or other items that indicated the presence of either clandestine drug laboratories or dumpsites. In most cases, the source of the entries is not the Department, and the Department has not verified the entry and does not guarantee its accuracy. Members of the public must verify the accuracy of all entries by, for example, contacting local law enforcement and local health departments.

Date of Government Version: 12/01/2006 Date Data Arrived at EDR: 01/08/2007 Date Made Active in Reports: 01/11/2007

Number of Days to Update: 3

Source: Drug Enforcement Administration

Telephone: 202-307-1000 Last EDR Contact: 01/08/2007

Next Scheduled EDR Contact: 03/26/2007 Data Release Frequency: Quarterly

LUCIS: Land Use Control Information System

LUCIS contains records of land use control information pertaining to the former Navy Base Realignment and Closure properties.

Date of Government Version: 12/09/2005
Date Data Arrived at EDR: 12/11/2006
Date Made Active in Reports: 01/11/2007

Number of Days to Update: 31

Source: Department of the Navy Telephone: 843-820-7326 Last EDR Contact: 12/11/2006

Next Scheduled EDR Contact: 03/12/2007 Data Release Frequency: Varies

PADS: PCB Activity Database System

PCB Activity Database. PADS Identifies generators, transporters, commercial storers and/or brokers and disposers of PCB's who are required to notify the EPA of such activities.

Date of Government Version: 10/17/2006 Date Data Arrived at EDR: 11/29/2006 Date Made Active in Reports: 01/11/2007

Number of Days to Update: 43

Source: EPA

Telephone: 202-566-0500 Last EDR Contact: 11/29/2006

Next Scheduled EDR Contact: 02/05/2007 Data Release Frequency: Annually

MLTS: Material Licensing Tracking System

MLTS is maintained by the Nuclear Regulatory Commission and contains a list of approximately 8,100 sites which possess or use radioactive materials and which are subject to NRC licensing requirements. To maintain currency, EDR contacts the Agency on a quarterly basis.

Date of Government Version: 10/19/2006 Date Data Arrived at EDR: 10/31/2006 Date Made Active in Reports: 12/13/2006

Number of Days to Update: 43

Source: Nuclear Regulatory Commission

Telephone: 301-415-7169 Last EDR Contact: 01/02/2007

Next Scheduled EDR Contact: 04/02/2007 Data Release Frequency: Quarterly

MINES: Mines Master Index File

Contains all mine identification numbers issued for mines active or opened since 1971. The data also includes violation information.

Date of Government Version: 11/15/2006 Date Data Arrived at EDR: 12/28/2006 Date Made Active in Reports: 01/29/2007

Number of Days to Update: 32

Source: Department of Labor, Mine Safety and Health Administration

Telephone: 303-231-5959 Last EDR Contact: 12/28/2006

Next Scheduled EDR Contact: 03/26/2007 Data Release Frequency: Semi-Annually

FINDS: Facility Index System/Facility Registry System

Facility Index System. FINDS contains both facility information and 'pointers' to other sources that contain more detail. EDR includes the following FINDS databases in this report: PCS (Permit Compliance System), AIRS (Aerometric Information Retrieval System), DOCKET (Enforcement Docket used to manage and track information on civil judicial enforcement cases for all environmental statutes), FURS (Federal Underground Injection Control), C-DOCKET (Criminal Docket System used to track criminal enforcement actions for all environmental statutes), FFIS (Federal Facilities Information System), STATE (State Environmental Laws and Statutes), and PADS (PCB Activity Data System).

Date of Government Version: 10/11/2006 Date Data Arrived at EDR: 10/18/2006 Date Made Active in Reports: 12/13/2006

Number of Days to Update: 56

Source: EPA Telephone: N/A

Last EDR Contact: 01/02/2007

Next Scheduled EDR Contact: 04/02/2007 Data Release Frequency: Quarterly

RAATS: RCRA Administrative Action Tracking System

RCRA Administration Action Tracking System. RAATS contains records based on enforcement actions issued under RCRA pertaining to major violators and includes administrative and civil actions brought by the EPA. For administration actions after September 30, 1995, data entry in the RAATS database was discontinued. EPA will retain a copy of the database for historical records. It was necessary to terminate RAATS because a decrease in agency resources made it impossible to continue to update the information contained in the database.

Date of Government Version: 04/17/1995 Date Data Arrived at EDR: 07/03/1995 Date Made Active in Reports: 08/07/1995

Number of Days to Update: 35

Source: EPA

Telephone: 202-564-4104 Last EDR Contact: 12/04/2006

Next Scheduled EDR Contact: 03/05/2007 Data Release Frequency: No Update Planned

BRS: Biennial Reporting System

The Biennial Reporting System is a national system administered by the EPA that collects data on the generation and management of hazardous waste. BRS captures detailed data from two groups: Large Quantity Generators (LQG) and Treatment, Storage, and Disposal Facilities.

Date of Government Version: 12/31/2003 Date Data Arrived at EDR: 06/17/2005 Date Made Active in Reports: 08/04/2005

Number of Days to Update: 48

Source: EPA/NTIS Telephone: 800-424-9346 Last EDR Contact: 01/19/2007

Next Scheduled EDR Contact: 03/12/2007 Data Release Frequency: Biennially

STATE AND LOCAL RECORDS

SHWS: CERCLA/Uncontrolled Sites File List

State Hazardous Waste Sites. State hazardous waste site records are the states' equivalent to CERCLIS. These sites may or may not already be listed on the federal CERCLIS list. Priority sites planned for cleanup using state funds (state equivalent of Superfund) are identified along with sites where cleanup will be paid for by potentially responsible parties. Available information varies by state.

Date of Government Version: 10/01/2006 Date Data Arrived at EDR: 10/25/2006 Date Made Active in Reports: 11/28/2006

Number of Days to Update: 34

Source: Department of Environmental Quality

Telephone: 601-961-5666 Last EDR Contact: 01/24/2007

Next Scheduled EDR Contact: 04/23/2007 Data Release Frequency: Annually

SWF/LF: Solid Waste Landfills

Solid Waste Facilities/Landfill Sites. SWF/LF type records typically contain an inventory of solid waste disposal facilities or landfills in a particular state. Depending on the state, these may be active or inactive facilities or open dumps that failed to meet RCRA Subtitle D Section 4004 criteria for solid waste landfills or disposal sites.

Date of Government Version: 06/21/2005 Date Data Arrived at EDR: 05/10/2006 Date Made Active in Reports: 06/12/2006

Number of Days to Update: 33

Source: Department of Environmental Quality

Telephone: 601-961-5082 Last EDR Contact: 12/19/2006

Next Scheduled EDR Contact: 03/19/2007 Data Release Frequency: Semi-Annually

DEBRIS: Debris Site Locations Listing

A listing of Hurricane Katrina debris disposal site locations. Not all of these sites were approved or utilized. Please note that the list includes a number of different types of sites including vegetative debris burn, chip, staging and disposal sites as well as structural debris staging and disposal sites.

Date of Government Version: 12/19/2006 Date Data Arrived at EDR: 12/19/2006 Date Made Active in Reports: 01/18/2007

Number of Days to Update: 30

Source: Department of Environmental Quality

Telephone: 601-961-5726 Last EDR Contact: 12/18/2006

Next Scheduled EDR Contact: 03/19/2007 Data Release Frequency: Varies

SWRCY: Mississippi Recycling Directory A listing of recycling facilities.

Date of Government Version: 07/01/2004 Date Data Arrived at EDR: 09/21/2004 Date Made Active in Reports: 11/01/2004

Number of Days to Update: 41

Source: Department of Environmental Quality

Telephone: 601-961-5005 Last EDR Contact: 01/03/2007

Next Scheduled EDR Contact: 03/19/2007 Data Release Frequency: Varies

LUST: Leaking Underground Storage Tank Database

Leaking Underground Storage Tank Incident Reports. LUST records contain an inventory of reported leaking underground storage tank incidents. Not all states maintain these records, and the information stored varies by state.

Date of Government Version: 07/26/2006 Date Data Arrived at EDR: 07/26/2006 Date Made Active in Reports: 08/07/2006

Number of Days to Update: 12

Source: Department of Environmental Quality

Telephone: 601-961-5058 Last EDR Contact: 01/26/2007

Next Scheduled EDR Contact: 04/23/2007 Data Release Frequency: Quarterly

UST: Underground Storage Tanks

Registered Underground Storage Tanks. UST's are regulated under Subtitle I of the Resource Conservation and Recovery Act (RCRA) and must be registered with the state department responsible for administering the UST program. Available information varies by state program.

Date of Government Version: 07/26/2006 Date Data Arrived at EDR: 07/26/2006 Date Made Active in Reports: 08/18/2006

Number of Days to Update: 23

Source: Department of Environmental Quality

Telephone: 601-961-5058 Last EDR Contact: 01/26/2007

Next Scheduled EDR Contact: 04/23/2007 Data Release Frequency: Quarterly

AST: Aboveground Storage Tanks

Aboveground storage tanks regulated by the Department of Agriculture & Commerce. The tanks contents will be gasoline, diesel, racing fuel or kerosene.

Date of Government Version: 10/24/2006 Date Data Arrived at EDR: 10/24/2006 Date Made Active in Reports: 11/22/2006

Number of Days to Update: 29

Source: Department of Agriculture & Commerce

Telephone: 601-359-1101 Last EDR Contact: 12/18/2006

Next Scheduled EDR Contact: 03/19/2007 Data Release Frequency: Semi-Annually

PERMITS: Environmental Site Information System Listing

The purpose of this system is to support the permitting and compliance activities of the Office of Pollution Control. Regulatory programs that are supported by this database are the Surface Water National Pollutant Discharge Elimination System (NPDES) Program; the Air Title V, Construction and Operating Programs; and the Solid and Hazardous Waste Programs.

Date of Government Version: 09/20/2006 Date Data Arrived at EDR: 09/21/2006 Date Made Active in Reports: 10/20/2006

Number of Days to Update: 29

Source: The Office of Pollution Control

Telephone: 601-961-5670 Last EDR Contact: 01/15/2007

Next Scheduled EDR Contact: 03/05/2007 Data Release Frequency: Quarterly

ENG CONTROLS: Sites with Engineering Controls

Sites included on the CERCLA/Uncontrolled Sites File List that have Engineering Controls. Engineering Controls encompass a variety of engineered remedies to contain and/or reduce contamination, and/or physical barriers intended to limit access to property. ECs include fences, signs, guards, landfill caps, provision of potable water, slurry walls, sheet pile (vertical caps), pumping and treatment of groundwater, monitoring wells, and vapor extraction systems

Date of Government Version: 10/01/2006 Date Data Arrived at EDR: 10/25/2006 Date Made Active in Reports: 11/28/2006

Number of Days to Update: 34

Source: Department of Environmental Quality

Telephone: 601-961-5666 Last EDR Contact: 01/24/2007

Next Scheduled EDR Contact: 04/23/2007 Data Release Frequency: Quarterly

INST CONTROL: Sites with Institutional Controls

Sites included on the CERCLA/Uncontrolled Sites File List that have Institutional Controls. Institutional Controls are non-engineered instruments, such as administrative and/or legal controls, that help minimize the potential for human exposure to contamination and/or protect the integrity of a remedy by limiting land or resource use

Date of Government Version: 10/01/2006 Date Data Arrived at EDR: 10/25/2006 Date Made Active in Reports: 11/28/2006

Number of Days to Update: 34

Source: Department of Environmental Quality

Telephone: 601-961-5666 Last EDR Contact: 01/24/2007

Next Scheduled EDR Contact: 04/23/2007 Data Release Frequency: Quarterly

VCP: Voluntary Evaluation Program Sites

The Voluntary Evaluation Program allows accepted parties the opportunity to participate in a program that will expedite the evaluation of the site information.

Telephone: 601-961-5063

Last EDR Contact: 01/24/2007

Data Release Frequency: Varies

Date of Government Version: 10/01/2006 Date Data Arrived at EDR: 10/25/2006 Date Made Active in Reports: 11/28/2006

Number of Days to Update: 34

DRYCLEANERS: Drycleaner Facilities Listing A listing of drycleaner facilities.

Date of Government Version: 09/20/2006 Date Data Arrived at EDR: 09/21/2006 Date Made Active in Reports: 10/20/2006

Number of Days to Update: 29

Source: Department of Environmental Quality

Source: Department of Environmental Quality

Next Scheduled EDR Contact: 04/23/2007

Telephone: 601-961-5670 Last EDR Contact: 01/15/2007

Next Scheduled EDR Contact: 03/05/2007 Data Release Frequency: Varies

BROWNFIELDS: Uncontrolled Sites List

A listing of sites from the Uncontrolled Sites List that are currently in the Mississippi Brownfields Program (which means that they are pursuing liability protection and paying for MDEQ oversight costs).

Date of Government Version: 10/01/2006 Date Data Arrived at EDR: 10/25/2006 Date Made Active in Reports: 11/28/2006

Number of Days to Update: 34

Source: Department of Environmental Quality

Telephone: 601-961-5666 Last EDR Contact: 01/24/2007

Next Scheduled EDR Contact: 04/23/2007

Data Release Frequency: Varies

NPDES: Industrial & Municipal NPDES Facilities

Water discharge permit data.

Date of Government Version: 09/20/2006 Date Data Arrived at EDR: 09/21/2006 Date Made Active in Reports: 10/20/2006

Number of Days to Update: 29

Source: Department of Environmental Quality

Telephone: 601-961-5666 Last EDR Contact: 01/15/2007

Next Scheduled EDR Contact: 03/05/2007 Data Release Frequency: Quarterly

TRIBAL RECORDS

INDIAN RESERV: Indian Reservations

This map layer portrays Indian administered lands of the United States that have any area equal to or greater than 640 acres.

Date of Government Version: 12/31/2005 Date Data Arrived at EDR: 02/06/2006 Date Made Active in Reports: 01/11/2007

Number of Days to Update: 339

Source: USGS

Telephone: 202-208-3710 Last EDR Contact: 11/10/2006

Next Scheduled EDR Contact: 02/05/2007 Data Release Frequency: Semi-Annually

INDIAN LUST R1: Leaking Underground Storage Tanks on Indian Land
A listing of leaking underground storage tank locations on Indian Land.

Date of Government Version: 12/01/2006 Date Data Arrived at EDR: 12/01/2006 Date Made Active in Reports: 01/29/2007

Number of Days to Update: 59

Source: EPA Region 1 Telephone: 617-918-1313 Last EDR Contact: 11/17/2006

Next Scheduled EDR Contact: 02/19/2007 Data Release Frequency: Varies

INDIAN LUST R6: Leaking Underground Storage Tanks on Indian Land

LUSTs on Indian land in New Mexico and Oklahoma.

Date of Government Version: 01/04/2005 Date Data Arrived at EDR: 01/21/2005 Date Made Active in Reports: 02/28/2005

Number of Days to Update: 38

Source: EPA Region 6 Telephone: 214-665-6597 Last EDR Contact: 11/17/2006

Next Scheduled EDR Contact: 02/19/2007 Data Release Frequency: Varies

INDIAN LUST R4: Leaking Underground Storage Tanks on Indian Land LUSTs on Indian land in Florida, Minnesota, Mississippi and North Carolina.

Date of Government Version: 08/24/2006 Date Data Arrived at EDR: 09/11/2006 Date Made Active in Reports: 11/08/2006

Number of Days to Update: 58

Source: EPA Region 4 Telephone: 404-562-8677 Last EDR Contact: 11/17/2006

Next Scheduled EDR Contact: 02/19/2007 Data Release Frequency: Semi-Annually

INDIAN LUST R8: Leaking Underground Storage Tanks on Indian Land

LUSTs on Indian land in Colorado, Montana, North Dakota, South Dakota, Utah and Wyoming.

Date of Government Version: 11/30/2006 Date Data Arrived at EDR: 12/08/2006 Date Made Active in Reports: 01/29/2007

Number of Days to Update: 52

Source: EPA Region 8 Telephone: 303-312-6271 Last EDR Contact: 11/17/2006

Next Scheduled EDR Contact: 02/19/2007 Data Release Frequency: Quarterly

INDIAN LUST R10: Leaking Underground Storage Tanks on Indian Land LUSTs on Indian land in Alaska, Idaho, Oregon and Washington.

Date of Government Version: 11/21/2006 Date Data Arrived at EDR: 12/08/2006 Date Made Active in Reports: 01/29/2007

Number of Days to Update: 52

Source: EPA Region 10 Telephone: 206-553-2857 Last EDR Contact: 11/17/2006

Next Scheduled EDR Contact: 02/19/2007 Data Release Frequency: Quarterly

INDIAN LUST R9: Leaking Underground Storage Tanks on Indian Land LUSTs on Indian land in Arizona, California, New Mexico and Nevada

Date of Government Version: 12/19/2006 Date Data Arrived at EDR: 12/19/2006 Date Made Active in Reports: 01/29/2007

Number of Days to Update: 41

Source: Environmental Protection Agency

Telephone: 415-972-3372 Last EDR Contact: 11/17/2006

Next Scheduled EDR Contact: 02/19/2007 Data Release Frequency: Quarterly

INDIAN LUST R7: Leaking Underground Storage Tanks on Indian Land LUSTs on Indian land in Iowa, Kansas, and Nebraska

Date of Government Version: 09/06/2006 Date Data Arrived at EDR: 10/04/2006 Date Made Active in Reports: 11/08/2006

Number of Days to Update: 35

Source: EPA Region 7 Telephone: 913-551-7003 Last EDR Contact: 11/17/2006

Next Scheduled EDR Contact: 02/19/2007 Data Release Frequency: Varies

INDIAN UST R4: Underground Storage Tanks on Indian Land

Date of Government Version: 08/24/2006 Date Data Arrived at EDR: 09/11/2006 Date Made Active in Reports: 11/08/2006

Number of Days to Update: 58

Source: EPA Region 4 Telephone: 404-562-9424 Last EDR Contact: 11/17/2006

Next Scheduled EDR Contact: 02/19/2007 Data Release Frequency: Semi-Annually

INDIAN UST R7: Underground Storage Tanks on Indian Land

Date of Government Version: 09/06/2006 Date Data Arrived at EDR: 10/04/2006 Date Made Active in Reports: 11/08/2006

Number of Days to Update: 35

Source: EPA Region 7 Telephone: 913-551-7003 Last EDR Contact: 11/17/2006

Next Scheduled EDR Contact: 02/19/2007 Data Release Frequency: Varies

INDIAN UST R8: Underground Storage Tanks on Indian Land

Date of Government Version: 11/30/2006 Date Data Arrived at EDR: 12/08/2006 Date Made Active in Reports: 01/29/2007

Number of Days to Update: 52

Source: EPA Region 8 Telephone: 303-312-6137 Last EDR Contact: 11/17/2006

Next Scheduled EDR Contact: 02/19/2007 Data Release Frequency: Quarterly

INDIAN UST R5: Underground Storage Tanks on Indian Land

Date of Government Version: 12/02/2004 Date Data Arrived at EDR: 12/29/2004 Date Made Active in Reports: 02/04/2005

Number of Days to Update: 37

Source: EPA Region 5 Telephone: 312-886-6136 Last EDR Contact: 11/17/2006

Next Scheduled EDR Contact: 02/19/2007 Data Release Frequency: Varies

INDIAN UST R10: Underground Storage Tanks on Indian Land

Date of Government Version: 11/21/2006 Date Data Arrived at EDR: 12/08/2006 Date Made Active in Reports: 01/29/2007

Number of Days to Update: 52

Source: EPA Region 10 Telephone: 206-553-2857 Last EDR Contact: 11/17/2006

Next Scheduled EDR Contact: 02/19/2007 Data Release Frequency: Quarterly

INDIAN UST R1: Underground Storage Tanks on Indian Land
A listing of underground storage tank locations on Indian Land.

Date of Government Version: 12/01/2006 Date Data Arrived at EDR: 12/01/2006 Date Made Active in Reports: 01/29/2007

Number of Days to Update: 59

Source: EPA, Region 1 Telephone: 617-918-1313 Last EDR Contact: 11/17/2006

Next Scheduled EDR Contact: 02/19/2007 Data Release Frequency: Varies

INDIAN UST R6: Underground Storage Tanks on Indian Land

Date of Government Version: 01/11/2007 Date Data Arrived at EDR: 01/12/2007 Date Made Active in Reports: 01/29/2007

Number of Days to Update: 17

Source: EPA Region 6 Telephone: 214-665-7591 Last EDR Contact: 11/17/2006

Next Scheduled EDR Contact: 02/19/2007 Data Release Frequency: Semi-Annually

INDIAN UST R9: Underground Storage Tanks on Indian Land

Date of Government Version: 12/19/2006 Date Data Arrived at EDR: 12/19/2006 Date Made Active in Reports: 01/29/2007

Number of Days to Update: 41

Source: EPA Region 9 Telephone: 415-972-3368 Last EDR Contact: 11/17/2006

Next Scheduled EDR Contact: 02/19/2007 Data Release Frequency: Quarterly

EDR PROPRIETARY RECORDS

Manufactured Gas Plants: EDR Proprietary Manufactured Gas Plants

The EDR Proprietary Manufactured Gas Plant Database includes records of coal gas plants (manufactured gas plants) compiled by EDR's researchers. Manufactured gas sites were used in the United States from the 1800's to 1950's to produce a gas that could be distributed and used as fuel. These plants used whale oil, rosin, coal, or a mixture of coal, oil, and water that also produced a significant amount of waste. Many of the byproducts of the gas production, such as coal tar (oily waste containing volatile and non-volatile chemicals), sludges, oils and other compounds are potentially hazardous to human health and the environment. The byproduct from this process was frequently disposed of directly at the plant site and can remain or spread slowly, serving as a continuous source of soil and groundwater contamination.

Source: EDR, Inc.

Date of Government Version: N/A Date Data Arrived at EDR: N/A Date Made Active in Reports: N/A Number of Days to Update: N/A

Telephone: N/A Last EDR Contact: N/A

Next Scheduled EDR Contact: N/A

Data Release Frequency: No Update Planned

OTHER DATABASE(S)

Depending on the geographic area covered by this report, the data provided in these specialty databases may or may not be complete. For example, the existence of wetlands information data in a specific report does not mean that all wetlands in the area covered by the report are included. Moreover, the absence of any reported wetlands information does not necessarily mean that wetlands do not exist in the area covered by the report.

NY MANIFEST: Facility and Manifest Data

Manifest is a document that lists and tracks hazardous waste from the generator through transporters to a TSD facility.

Date of Government Version: 10/26/2006 Date Data Arrived at EDR: 11/29/2006 Date Made Active in Reports: 01/05/2007

Number of Days to Update: 37

PA MANIFEST: Manifest Information Hazardous waste manifest information.

> Date of Government Version: 12/31/2005 Date Data Arrived at EDR: 03/17/2006 Date Made Active in Reports: 06/06/2006

Number of Days to Update: 81

Source: Department of Environmental Conservation

Telephone: 518-402-8651 Last EDR Contact: 11/29/2006

Next Scheduled EDR Contact: 02/26/2007 Data Release Frequency: Annually

Source: Department of Environmental Protection

Telephone: N/A

Last EDR Contact: 12/11/2006

Next Scheduled EDR Contact: 03/12/2007 Data Release Frequency: Annually

Oil/Gas Pipelines: This data was obtained by EDR from the USGS in 1994. It is referred to by USGS as GeoData Digital Line Graphs from 1:100,000-Scale Maps. It was extracted from the transportation category including some oil, but primarily gas pipelines.

Electric Power Transmission Line Data

Source: PennWell Corporation Telephone: (800) 823-6277

This map includes information copyrighted by PennWell Corporation. This information is provided on a best effort basis and PennWell Corporation does not guarantee its accuracy nor warrant its fitness for any particular purpose. Such information has been reprinted with the permission of PennWell.

Sensitive Receptors: There are individuals deemed sensitive receptors due to their fragile immune systems and special sensitivity to environmental discharges. These sensitive receptors typically include the elderly, the sick, and children. While the location of all sensitive receptors cannot be determined, EDR indicates those buildings and facilities - schools, daycares, hospitals, medical centers, and nursing homes - where individuals who are sensitive receptors are likely to be located.

AHA Hospitals:

Source: American Hospital Association, Inc.

Telephone: 312-280-5991

The database includes a listing of hospitals based on the American Hospital Association's annual survey of hospitals.

Medical Centers: Provider of Services Listing

Source: Centers for Medicare & Medicaid Services

Telephone: 410-786-3000

A listing of hospitals with Medicare provider number, produced by Centers of Medicare & Medicaid Services,

a federal agency within the U.S. Department of Health and Human Services.

Nursing Homes

Source: National Institutes of Health

Telephone: 301-594-6248

Information on Medicare and Medicaid certified nursing homes in the United States.

Public Schools

Source: National Center for Education Statistics

Telephone: 202-502-7300

The National Center for Education Statistics' primary database on elementary

and secondary public education in the United States. It is a comprehensive, annual, national statistical database of all public elementary and secondary schools and school districts, which contains data that are

comparable across all states.

Private Schools

Source: National Center for Education Statistics

Telephone: 202-502-7300

The National Center for Education Statistics' primary database on private school locations in the United States.

Daycare Centers: Child Care Listing Source: Department of Health Telephone: 601-576-7613

Flood Zone Data: This data, available in select counties across the country, was obtained by EDR in 1999 from the Federal Emergency Management Agency (FEMA). Data depicts 100-year and 500-year flood zones as defined by FEMA.

NWI: National Wetlands Inventory. This data, available in select counties across the country, was obtained by EDR in 2002 and 2005 from the U.S. Fish and Wildlife Service.

STREET AND ADDRESS INFORMATION

© 2007 Tele Atlas North America, Inc. All rights reserved. This material is proprietary and the subject of copyright protection and other intellectual property rights owned by or licensed to Tele Atlas North America, Inc. The use of this material is subject to the terms of a license agreement. You will be held liable for any unauthorized copying or disclosure of this material.



EDR NEPACheck®

Gulfport Senior Citizen 8th Street Gulfport, MS 39501

Inquiry Number: 1852975.2s

February 08, 2007

The Standard in Environmental Risk Management Information

440 Wheelers Farms Road Milford, Connecticut 06461

Nationwide Customer Service

Telephone: 1-800-352-0050 Fax: 1-800-231-6802 Internet: www.edrnet.com

TABLE OF CONTENTS

SECTION	<u>PAGE</u>
EDR NEPACheck® Description	1
Map Findings Summary	2
Natural Areas	3
Historic Sites	5
Flood Plain	11
Wetlands	13
Wetlands Classification System	16
FCC & FAA Sites	20
Key Contacts and Government Records Searched	29

Thank you for your business.

Please contact EDR at 1-800-352-0050 with any questions or comments.

Disclaimer - Copyright and Trademark Notice

This Report contains certain information obtained from a variety of public and other sources reasonably available to Environmental Data Resources, Inc. It cannot be concluded from this Report that coverage information for the target and surrounding properties does not exist from other sources. NO WARRANTY EXPRESSED OR IMPLIED, IS MADE WHATSOEVER IN CONNECTION WITH THIS REPORT. ENVIRONMENTAL DATA RESOURCES, INC. SPECIFICALLY DISCLAIMS THE MAKING OF ANY SUCH WARRANTIES, INCLUDING WITHOUT LIMITATION, MERCHANTABILITY OR FITNESS FOR A PARTICULAR USE OR PURPOSE. ALL RISK IS ASSUMED BY THE USER. IN NO EVENT SHALL ENVIRONMENTAL DATA RESOURCES, INC. BE LIABLE TO ANYONE, WHETHER ARISING OUT OF ERRORS OR OMISSIONS, NEGLIGENCE, ACCIDENT OR ANY OTHER CAUSE, FOR ANY LOSS OF DAMAGE, INCLUDING, WITHOUT LIMITATION, SPECIAL, INCIDENTAL, CONSEQUENTIAL, OR EXEMPLARY DAMAGES. ANY LIABILITY ON THE PART OF ENVIRONMENTAL DATA RESOURCES, INC. IS STRICTLY LIMITED TO A REFUND OF THE AMOUNT PAID FOR THIS REPORT. Purchaser accepts this Report "AS IS". Any analyses, estimates, ratings, environmental risk levels or risk codes provided in this Report are provided for illustrative purposes only, and are not intended to provide, nor should they be interpreted as providing any facts regarding, or prediction or forecast of, any environmental risk for any property. Only a Phase I Environmental Site Assessment performed by an environmental professional can provide information regarding the environmental risk for any property. Additionally, the information provided in this Report is not to be construed as legal advice.

Copyright 2007 by Environmental Data Resources, Inc. All rights reserved. Reproduction in any media or format, in whole or in part, of any report or map of Environmental Data Resources, Inc., or its affiliates, is prohibited without prior written permission.

EDR and its logos (including Sanborn and Sanborn Map) are trademarks of Environmental Data Resources, Inc. or its affiliates. All other trademarks used herein are the property of their respective owners.

EDR NEPACheck® DESCRIPTION

The National Environmental Policy Act of 1969 (NEPA) requires that Federal agencies include in their decision-making processes appropriate and careful consideration of all environmental effects and actions, analyze potential environmental effects of proposed actions and their alternatives for public understanding and scrutiny, avoid or minimize adverse effects of proposed actions, and restore and enhance environmental quality as much as possible.

The EDR NEPACheck provides information which may be used, in conjunction with additional research, to determine whether a proposed site or action will have significant environmental effect.

The report provides maps and data for the following items (where available). Search results are provided in the Map Findings Summary on page 2 of this report.

Section Natural Areas Map • Federal Lands Data:	Regulation
 Officially designated wilderness areas Officially designated wildlife preserves, sanctuaries and refuges 	47 CFR 1.1307(1) 47 CFR 1.1307(2)
 Wild and scenic rivers Fish and Wildlife Threatened or Endangered Species, Fish and Wildlife, Critical Habitat Data (where available) 	40 CFR 6.302(e) 40 CFR 6.302 47 CFR 1.1307(3); 40 CFR 6.302
Historic Sites Map • National Register of Historic Places • State Historic Places (where available) • Indian Reservations	47 CFR 1.1307(4); 40 CFR 6.302
Flood Plain Map • National Flood Plain Data (where available)	47 CFR 1.1307(6); 40 CFR 6.302
Wetlands Map • National Wetlands Inventory Data (where available)	47 CFR 1.1307(7); 40 CFR 6.302
 FCC & FAA Map FCC antenna/tower sites, AM Radio Towers, FAA Markings and Obstructions, AM Radio Interference Zones, Airports, Topographic gradient 	47 CFR 1.1307(8)

Key Contacts and Government Records Searched

MAP FINDINGS SUMMARY

The databases searched in this report are listed below. Database descriptions and other agency contact information is contained in the Key Contacts and Government Records Searched section on page 29 of this report.

TARGET PROPERTY ADDRESS

GULFPORT SENIOR CITIZEN
8TH STREET
Date: 2/8/7
GULFPORT, MS 39501

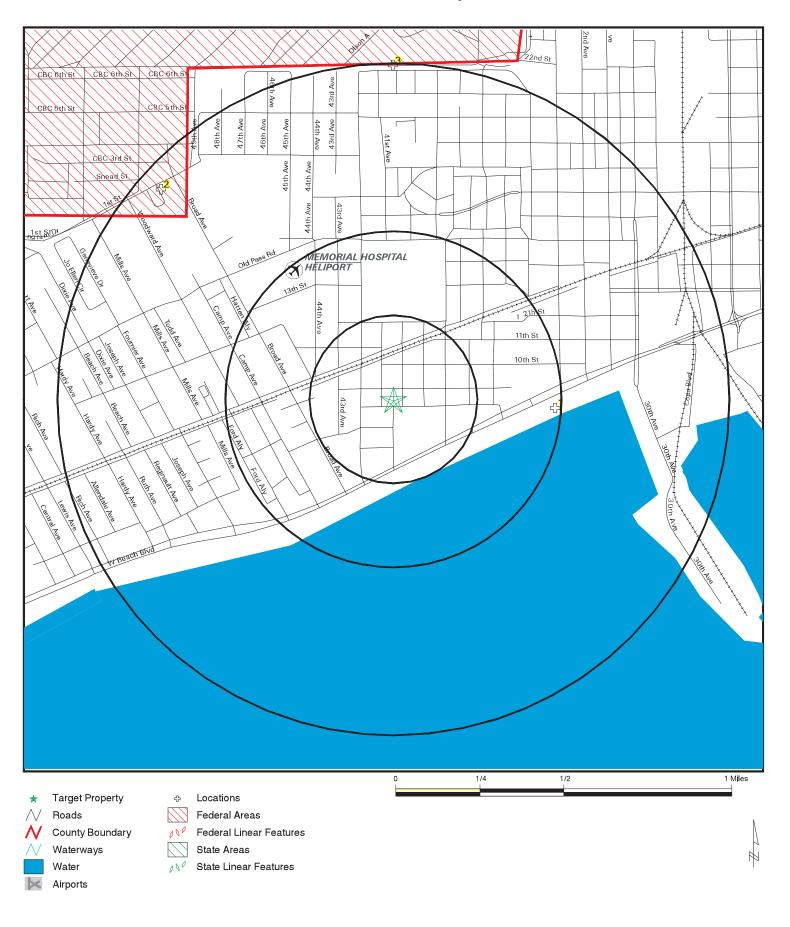
TARGET PROPERTY COORDINATES

Latitude (North): 30.362400 - 30° 21' 44.6" Longitude (West): 89.109802 - 89° 6' 35.3"

Universal Tranverse Mercator: Zone 16 UTM X (Meters): 297231.4 UTM Y (Meters): 3360649.5

		Search Distance	Within	Within
Applicable Regulation from 47 CFR/FCC Checklist	Database	(Miles)	Search	1/8 Mile
NATURAL AREAS MAP				
1.1307a (1) Officially Designated Wilderness Area	US Federal Lands	1.00	YES	NO
1.1307a (2) Officially Designated Wildlife Preserve	US Federal Lands	1.00	YES	NO
1.1307a (2) Officially Designated Wildlife Preserve	MS Wildlife Management Areas	1.00	NO	NO
1.1307a (3) Threatened or Endangered Species or	MS Environmental Sensitive Are	1.00	YES	NO
Critical Habitat				
1.1307a (3) Threatened or Endangered Species or	County Endangered Species	County	YES	N/A
Critical Habitat				
HISTORIC SITES MAP				
1.1307a (4) Listed or eligible for National Register	National Register Hist. Places	1.00	YES	NO
1.1307a (4) Listed or eligible for National Register	MS Historic Sites	1.00	NO	NO
ora (1) = olou or oligibio for rialional riogisto.	Indian Reservation	1.00	NO	NO
FLOODPLAIN MAP				
1.1307 (6) Located in a Flood Plain	FLOODPLAIN	1.00	YES	YES
WETLANDS MAP				
1.1307 (7) Change in surface features (wetland fill)	NWI	1.00	YES	NO
FCC & FAA SITES MAP				
	FCC Cellular	1.00	NO	NO
	FCC Antenna	1.00	YES	NO
	FCC Tower	1.00	YES	NO
	FCC AM Tower	1.00	NO	NO
	FAA DOF	1.00	YES	NO
	Airports	1.00	YES	YES
	Power Lines	1.00	NO	NO

Natural Areas Map



SITE NAME: Gulfport Senior Citizen

ADDRESS: 8th Street

Gulfport MS 39501 LAT/LONG: 30.3624 / 89.1098

Covington and Associates Corp.

CLIENT: Covington and a CONTACT: Tony Damiano

INQUIRY#: 1852975.2s February 8, 2007 DATE:

TC1852975.2s Page 3 of 34

NATURAL AREAS MAP FINDINGS

Endangered Species Listed for: HARRISON County, MS.

Source: EPA Endangered Species Protection Program Database FROG, DUSKY GOPHER (MISSISSIPPI DPS) AMPHIBIAN:

BIRD: EAGLE, BALD PELICAN, BROWN BIRD: PLOVER, PIPING BIRD:

BIRD: WOODPECKER, RED-COCKADED

FISH: STURGEON, GULF BEAR, LOUISIANA BLACK MAMMAL: REPTILE: SNAKE, EASTERN INDIGO REPTILE: TORTOISE, GOPHER

REPTILE: TURTLE, LOGGERHEAD SEA

Map ID Direction

EDR ID Distance Distance (ft.) **Database**

Environmental Code: PDAPI19010*003*MS

MS10004845 East TNC Ranking: G3 MS Environmental Sensitive Are

1/4-1/2 mi S2S3 TNC State Ranking: 2545

Navy DOD Feature1: NW CUSA147290 Feature2: Not Reported 1/2-1 mi **US Federal Lands**

Not Reported Feature3: 4338 Agbur:

Department of Defense. Url: Not Reported

Name1: Naval Construction Batallion Center

Name2: Not Reported Not Reported Name3:

MS State: State fips: 28

Navy DOD Feature1: North Feature2: Not Reported

1/2-1 mi Feature3: Not Reported 5275

Agbur: Department of Defense. Url:

Not Reported Name1: Naval Construction Batallion Center

Name2: Not Reported Name3: Not Reported

MS State: State fips: 28

CUSA147290

US Federal Lands

Historic Sites Map



SITE NAME: Gulfport Senior Citizen

ADDRESS: 8th Street

Gulfport MS 39501 LAT/LONG: 30.3624 / 89.1098

CLIENT: Covington and Associates Corp. CONTACT: Tony Damiano

INQUIRY#: 1852975.2s February 8, 2007 DATE:

TC1852975.2s Page 5 of 34

HISTORIC SITES MAP FINDINGS

Map ID Direction Distance Distance (ft.)

EDR ID Database

National Register Hist. Places

Harbor Square Historic District Resource Name:

ENE Alternate Name: Not Reported 85001788 1/2-1 mi Resource Address:

Roughly bounded by L & N Railroad, 23rd Ave., 13th St. and

27th Ave.

4680 Resource Type: District

> Location: Gulfport, MS County: Harrison, MS

Primary Certification: Listed in the national register

Certification Date: 19850813 Acreage: 260 Number of Objects: 0 Number of Buildings: 44 Number of Sites: 0 Num. of Structures: 0

Number of non-contributing Buildings: 19 Number of non-contributing Objects: 0 Number of non-contributing Sites: 0 Num. of non-contributing Structures: 0

Applicable Criteria: Event, Architecture/Engineering

Areas of Significance: Commerce, Architecture

Current Function: Commerce/trade

Building Material: Brick, Stone, Metal, Terra cotta, Ceramic tile

Due to poor or i	nadequate address information, the following sites were not mapped:	Status EDR ID Database	
Name: City: County: Date Listed:	Biloxi City Hall Not reported HARRISON COUNTY 1/5/1986	Unmappable MS20000079 MS Historic Sites	
Name: City: County: Note: Date Added:	BILOXI GARDEN CENTER (see OLD BRICK HOUSE) Not Reported HARRISON COUNTY Not Reported Not Reported	Unmappable MS30000436 MS Historic Sites	
Name: City: County: Date Listed:	Biloxi Lighthouse Not reported HARRISON COUNTY 6/10/1987	Unmappable MS2000080 MS Historic Sites	
Name: City: County: Date Listed:	Biloxi Public Library (Old) Not reported HARRISON COUNTY 3/28/1985	Unmappable MS20000081 MS Historic Sites	
Name: City: County: Date Listed:	Bridgeport Road (Old) Not reported HARRISON COUNTY 1/25/1986	Unmappable MS20000088 MS Historic Sites	
Name: City: County: Date Listed:	Byram Swinging Bridge Not reported HARRISON COUNTY 9/12/1985	Unmappable MS20000089 MS Historic Sites	
Name: City: County: Date Listed:	Carnegie Library (Old) Gulfport HARRISON COUNTY 2/5/1990	Unmappable MS20000084 MS Historic Sites	
Name: City: County: Date Listed:	Cates (John F.) House Not reported HARRISON COUNTY 12/6/1985	Unmappable MS20000091 MS Historic Sites	
Name: City: County: Date Listed:	Cates (John F.) House - additional acreage Not reported HARRISON COUNTY 4/24/1987	Unmappable MS20000092 MS Historic Sites	

Due to poor or in	Due to poor or inadequate address information, the following sites were not mapped:		
Name: City: County: Date Listed:	Circuit Clerks Office (Old) Gulfport HARRISON COUNTY 8/4/1987	Unmappable MS2000085 MS Historic Sites	
Name: City: County: Note: Date Added:	DANTZLER, G. B., HOUSE GULFPORT HARRISON COUNTY Not Reported 12/01/1989	Unmappable MS30000444 MS Historic Sites	
Name: City: County: Note: Date Added:	FORT MASSACHUSETTS (SHIP ISLAND) GULFPORT HARRISON COUNTY Federally Owned 06/21/1971	Unmappable MS30000446 MS Historic Sites	
Name: City: County: Date Listed:	Governor's Mansion Not reported HARRISON COUNTY 3/5/1986	Unmappable MS20000100 MS Historic Sites	
Name: City: County: Note: Date Added:	GRASS LAWN (see MILNER HOUSE) Not Reported HARRISON COUNTY Not Reported Not Reported	Unmappable MS30000449 MS Historic Sites	
Name: City: County: Note: Date Added:	HARBOR SQUARE HISTORIC DISTRICT GULFPORT HARRISON COUNTY Not Reported 08/13/1985	Unmappable MS30000451 MS Historic Sites	
Name: City: County: Note: Date Added:	HEWES BUILDING GULFPORT HARRISON COUNTY Not Reported 10/07/1982	Unmappable MS30000453 MS Historic Sites	
Name: City: County: Note: Date Added:	HOLY ANGELES NURSERY (see BAILEY HOUSE) Not Reported HARRISON COUNTY Not Reported Not Reported	Unmappable MS30000454 MS Historic Sites	

Due to poor or	Due to poor or inadequate address information, the following sites were not mapped:		
Name: City: County: Date Listed:	Manship House Not reported HARRISON COUNTY 1/15/1986	Unmappable MS20000104 MS Historic Sites	
Name: City: County: Note: Date Added:	MARY MAHONEY'S (see BRUNET-FOURCHY HOUSE) Not Reported HARRISON COUNTY Not Reported Not Reported	Unmappable MS30000459 MS Historic Sites	
Name: City: County: Date Listed:	Merchants Company Warehouse Not reported HARRISON COUNTY 7/15/1999	Unmappable MS20000106 MS Historic Sites	
Name: City: County: Note: Date Added:	MILNER HOUSE (GRASS LAWN) GULFPORT HARRISON COUNTY Not Reported 07/31/1972	Unmappable MS30000460 MS Historic Sites	
Name: City: County: Date Listed:	MS Federation of Women's Clubs Head - quarters, Ja Not reported HARRISON COUNTY 10/29/1986	Unmappable MS20000103 MS Historic Sites	
Name: City: County: Date Listed:	New Capitol Not reported HARRISON COUNTY 3/5/1986	Unmappable MS20000107 MS Historic Sites	
Name: City: County: Date Listed:	Old Capitol Not reported HARRISON COUNTY 7/14/1986	Unmappable MS20000108 MS Historic Sites	
Name: City: County: Date Listed:	Pocahontas Mound A Not reported HARRISON COUNTY 3/5/1986	Unmappable MS20000109 MS Historic Sites	

Due to poor or inadequate address information, the following sites were not mapped: **Status EDR ID Database** SPANISH HOUSE (see SCHERER HOUSE) Unmappable MS30000471 Name: City: Not Reported MS Historic Sites County: HARRISON COUNTY Note: Not Reported Date Added: Not Reported TRADE WINDS (see BILOXI'S TIVOLI HOTEL) Unmappable MS30000475 Name: City: Not Reported MS Historic Sites HARRISON COUNTY County: Not Reported Note: Date Added: Not Reported Unmappable MS30000476 Name: U.S. POST OFFICE & CUSTOMHOUSE **GULFPORT** City: MS Historic Sites HARRISON COUNTY County: Federally Owned Note: 03/19/1984 Date Added: WW-Jxn:Filt Bldg & Pump #1 Name: Unmappable MS20000116 City: Not reported

HARRISON COUNTY

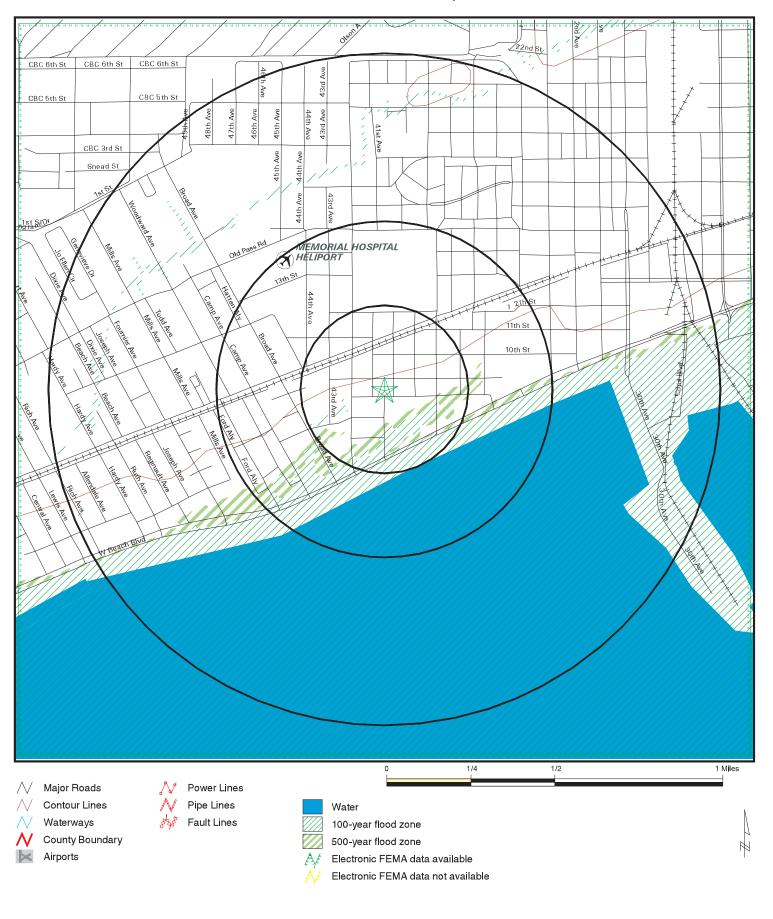
10/30/1991

County:

Date Listed:

MS Historic Sites

Flood Plain Map



SITE NAME: Gulfport Senior Citizen

ADDRESS: 8th Street

Gulfport MS 39501 LAT/LONG: 30.3624 / 89.1098

CLIENT: Covington and Associates Corp. CONTACT: Tony Damiano

INQUIRY#: 1852975.2s February 8, 2007 DATE:

TC1852975.2s Page 11 of 34

FLOOD PLAIN MAP FINDINGS

Source: FEMA Q3 Flood Data

County

FEMA flood data electronic coverage

HARRISON, MS

YES

Flood Plain panel at target property: Additional Flood Plain panel(s) in search area: 2852530003C

2852530007C

2852530003C 2852530004C 2852530008C

National Wetlands Inventory Map



SITE NAME: Gulfport Senior Citizen

ADDRESS: 8th Street

Gulfport MS 39501 LAT/LONG: 30.3624 / 89.1098

Covington and Associates Corp.

CLIENT: Covington and CONTACT: Tony Damiano

INQUIRY#: 1852975.2s DATE: February 8, 2007

TC1852975.2s Page 13 of 34

WETLANDS MAP FINDINGS

Source: Fish and Wildlife Service NWI data

NWI hardcopy map at target property: Gulfport South Additional NWI hardcopy map(s) in search area:
Gulfport North

Pass Christian

Map ID Direction Distance

Distance Distance (f	t.) Code and Description*	Database
1 SSE 1/8-1/4 mi 1109	E2US2P [E] Estuarine, [2] Intertidal, [US] Unconsolidated Shore, [2] Sand, [P] Irregularly Flooded	NWI
2 SSE 1/4-1/2 mi 1381	E1UBL [E] Estuarine, [1] Subtidal, [UB] Unconsolidated Bottom, [L] Subtidal	NWI
3 West 1/4-1/2 mi 2071	PFO4/SS3B [P] Palustrine, [FO] Forested, [4] Needle-Leaved Evergreen / , [SS] Scrub-Shrub, [3] Broad-Leaved Evergreen, [B] Saturated	NWI
4 NNW 1/2-1 mi 3147	PFO1/3Bd [P] Palustrine, [FO] Forested, [1] Broad-Leaved Deciduous / , [FO] Forested, [3] Broad-Leaved Evergreen, [B] Saturated, [d] Partially Drained/Ditched	NWI
5 NW 1/2-1 mi 3385	PFO4Bd [P] Palustrine, [FO] Forested, [4] Needle-Leaved Evergreen, [B] Saturated, [d] Partially Drained/Ditched	NWI
6 NW 1/2-1 mi 3549	PFO4Bd [P] Palustrine, [FO] Forested, [4] Needle-Leaved Evergreen, [B] Saturated, [d] Partially Drained/Ditched	NWI
7 West 1/2-1 mi 4230	PFO4Bd [P] Palustrine, [FO] Forested, [4] Needle-Leaved Evergreen, [B] Saturated, [d] Partially Drained/Ditched	NWI
8 North 1/2-1 mi 4440	PFO1/4B [P] Palustrine, [FO] Forested, [1] Broad-Leaved Deciduous / , [FO] Forested, [4] Needle-Leaved Evergreen, [B] Saturated	NWI
9 ESE 1/2-1 mi 4729	E1UBL [E] Estuarine, [1] Subtidal, [UB] Unconsolidated Bottom, [L] Subtidal	NWI

^{*}See Wetland Classification System for additional information.

WETLANDS MAP FINDINGS

Map ID Direction Distance Distance (ft.) Code and Description*	Database
10 NNE 1/2-1 mi 4805	PFO1Bd [P] Palustrine, [FO] Forested, [1] Broad-Leaved Deciduous, [B] Saturated, [d] Partially Drained/Ditched	NWI
11 West 1/2-1 mi 5129	PFO4Bd [P] Palustrine, [FO] Forested, [4] Needle-Leaved Evergreen, [B] Saturated, [d] Partially Drained/Ditched	NWI

WETLANDS CLASSIFICATION SYSTEM

National Wetland Inventory Maps are produced by the U.S. Fish and Wildlife Service, a sub-department of the U.S. Department of the Interior. In 1974, the U.S. Fish and Wildlife Service developed a criteria for wetland classification with four long range objectives:

- · to describe ecological units that have certain homogeneous natural attributes,
- · to arrange these units in a system that will aid decisions about resource management,
- · to furnish units for inventory and mapping, and
- · to provide uniformity in concepts and terminology throughout the U.S.

High altitude infrared photographs, soil maps, topographic maps and site visits are the methods used to gather data for the productions of these maps. In the infrared photos, wetlands appear as different colors and these wetlands are then classified by type. Using a hierarchical classification, the maps identify wetland and deepwater habitats according to:

- system
- subsystem
- · class
- subclass
- modifiers

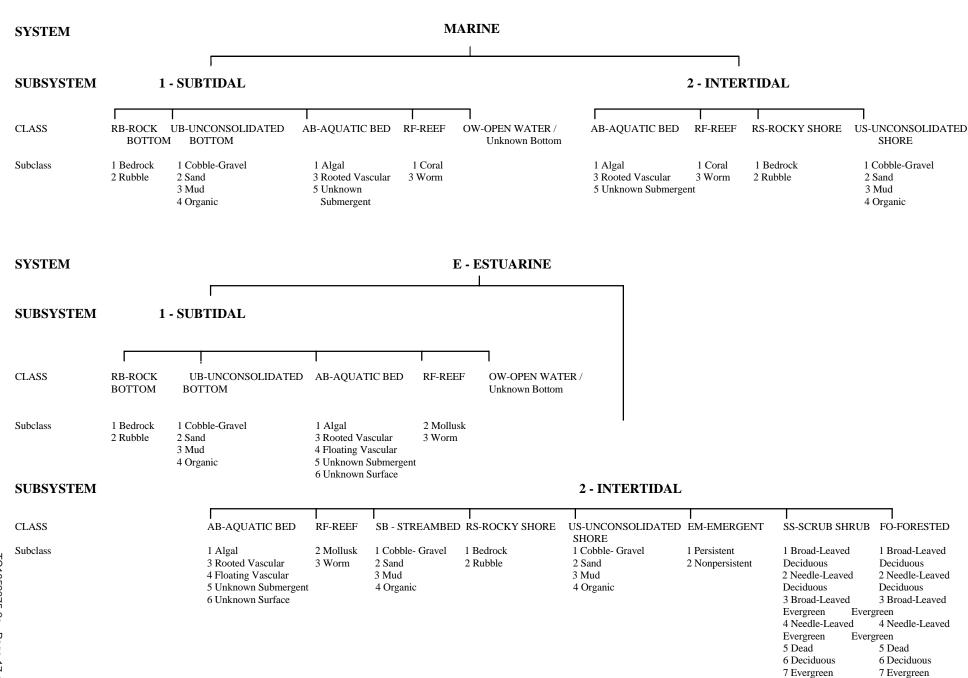
(as defined by Cowardin, et al. U.S. Fish and Wildlife Service FWS/OBS 79/31. 1979.)

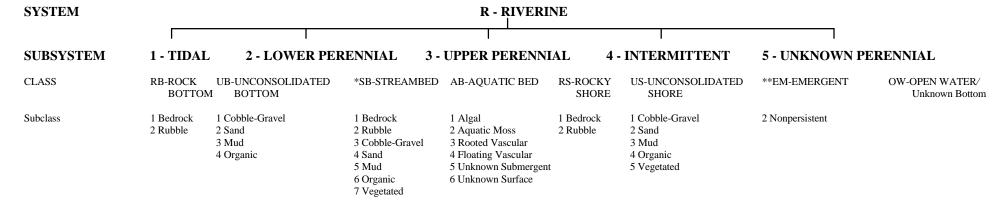
The classification system consists of five systems:

- 1. marine
- 2. estuarine
- 3. riverine
- 4. lacustrine
- 5. palustrine

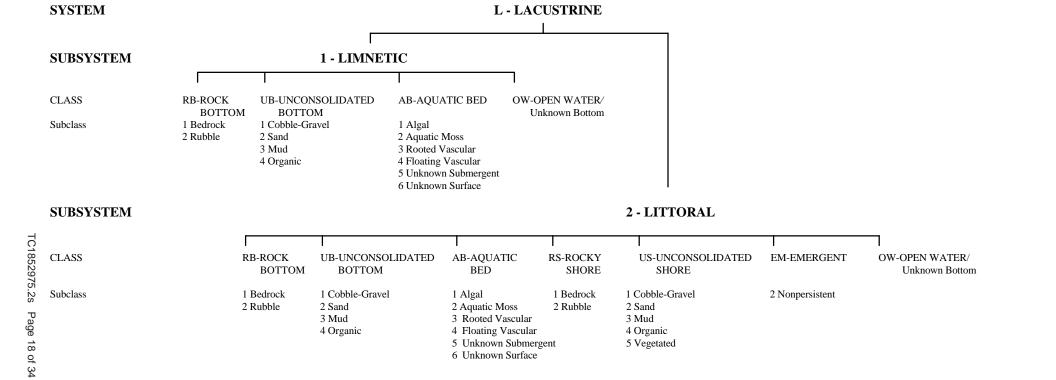
The marine system consists of deep water tidal habitats and adjacent tidal wetlands. The riverine system consists of all wetlands contained within a channel. The lacustrine systems includes all nontidal wetlands related to swamps, bogs & marshes. The estuarine system consists of deepwater tidal habitats and where ocean water is diluted by fresh water. The palustrine system includes nontidal wetlands dominated by trees and shrubs and where salinity is below .5% in tidal areas. All of these systems are divided in subsystems and then further divided into class.

National Wetland Inventory Maps are produced by transferring gathered data on a standard 7.5 minute U.S.G.S. topographic map. Approximately 52 square miles are covered on a National Wetland Inventory map at a scale of 1:24,000. Electronic data is compiled by digitizing these National Wetland Inventory Maps.





^{*} STREAMBED is limited to TIDAL and INTERMITTENT SUBSYSTEMS, and comprises the only CLASS in the INTERMITTENT SUBSYSTEM.



^{**}EMERGENT is limited to TIDAL and LOWER PERENNIAL SUBSYSTEMS.

MODIFIERS

7 Evergreen

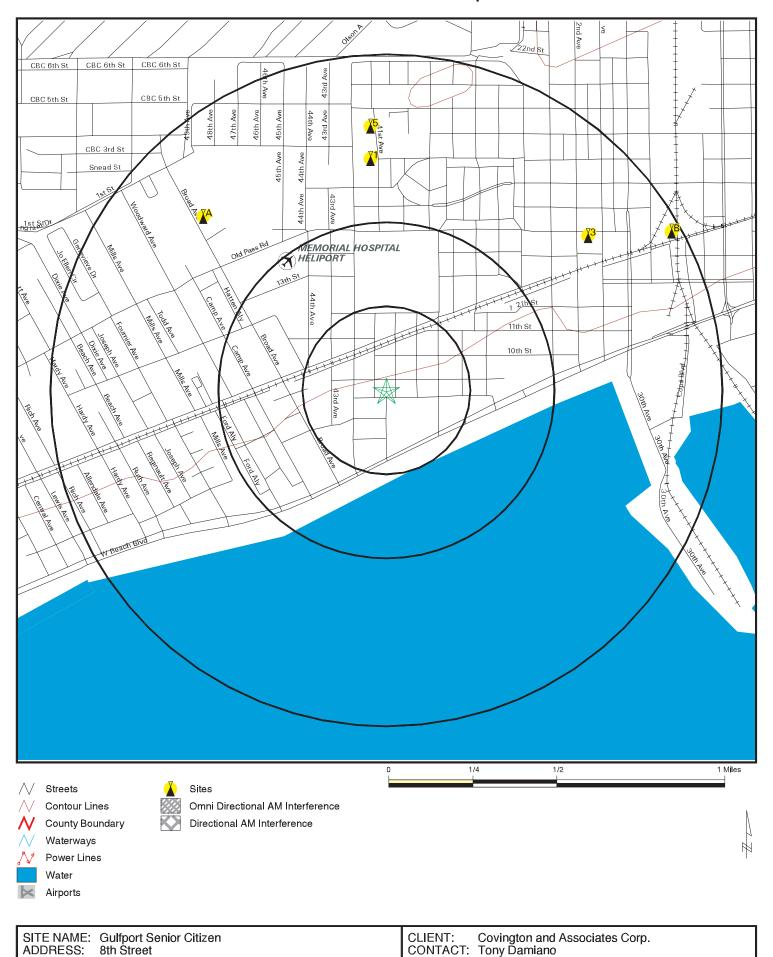
7 Evergreen

In order to more adequately describe wetland and deepwater habitats one or more of the water regime, water chemistry, soil, or special modifiers may be applied at the class or lower level in the hierarchy. The farmed modifier may also be applied to the ecological system.

WATER REGIME		WATER CHEMISTRY		SOIL	SPECIAL MODIFIERS			
Non-Tidal A Temporarily Flooded B Saturated C Seasonally Flooded D Seasonally Flooded/ Well Drained E Seasonally Flooded/		linityInlandSalinitypHMod K Artificially Flooded L Subtidal M Irregularly Exposed N Regularly Flooded P Irregularly Flooded		1 Hyperhaline 2 Euhaline 3 Mixohaline (Brackish) 4 Polyhaline 5 Mesohaline 6 Oligohaline	7 Hypersaline 8 Eusaline	all Fresh Water a Acid t Circumneutral i Alkaline	g Organic n Mineral	b Beaver d Partially Drained/Ditched f Farmed h Diked/Impounded r Artificial Substrate s Spoil
Saturated F Semipermanently Flooded G Intermittently Exposed	Seasonal Z Intermittently Exposed/Permanent U Unknown	- C	imes are only used in bd, freshwater systems.	0 Fresh				x Excavated

Source: U.S. Department of the Interior Fish and Wildlife Service National Wetlands Inventory

FCC & FAA Sites Map



ADDRESS:

LAT/LONG:

8th Street

Gulfport MS 39501

30.3624 / 89.1098

February 8, 2007 TC1852975.2s Page 20 of 34 Copyright © 2007 EDR, Inc. © 2007 Tele Atlas Rel. 07/2006.

1852975.2s

INQUIRY#:

DATE:

Map ID Direction Distance Distance (ft.)

EDR ID Database

1 North 1/2-1 mi DOF000000039648

FAA DOF

3653

Unique ID: 250112 City: **GULFPORT** Verification Status: verified Latitude: 30 22 20N Frequency: Not Reported

Obstruction Type: Longitude: Type of Lighting: Not Reported

Obstruction #:

FAA Study #:

State:

00339

Mississippi **TOWER** 089 06 38W

0112

Above Ground Level Height (Ft.):

Above Mean Sea Level Height (Ft.):

Horizontal Accuracy: Not Reported Painted/Marked: Yes

0314

Vertical Accuracy: Not Reported Not Reported

A2 NW DOF000000039662

FAA DOF

1/2-1 mi 3846

Unique ID: 250127 City: GULFPORT Verification Status: verified Latitude: 30 22 11N Frequency: Not Reported Above Ground Level Height (Ft.):

Above Mean Sea Level Height (Ft.): Horizontal Accuracy: Not Reported Painted/Marked: Not Reported Obstruction #: 0127 State: Mississippi Obstruction Type: TOWER Longitude: 089 07 06W

Type of Lighting: Not Reported

0177 00205

Vertical Accuracy: Not Reported FAA Study #: Not Reported

Map ID
Direction
Distance
Distance (ft.)
EDR ID
Database

3 TOW100000069480 NE TOWER

1/2-1 mi 3993

Tower ID: 58819

Tower Owner Name: CHIQUITA BRANDS, INC. HWY 90 & 30TH AVENUE, GULFPORT, MS

Latitude: 30 22' 109328" Latitude (in seconds): 109328 89 5' 59" Longitude (in seconds): Longitude: 320759 Transmitter Latitude: 302208 Transmitter Longitude 0890559 Construction Date: 99/99/1999 Activation Date: Aug 22 1984 FCC Date: FAA Date: May 31 1984 Jul 30 1984 File Number: 345701-IS-074 FAA ID: 84-ASO-1219-OE

Antenna Height: 0.0000 Antenna Height (M): 0.0000 Beacon Height (M): Beacon Height: 0.0000 0.0000 190.0000 Elevation FAA: 190.0000 Elevation: Elevation (M): Elevation FAA (M): 57.9000 57.9000 180.0000 Structure Height: Structure Height (M): 54.9000 Structure Height FAA: 180.0000 Structure Height FAA (M): 54.9000 Supporting Struct Hgt: Supporting Struct Hgt (M): 0.0000 0.0000 Tower Height: 0.0000 Tower Height (M): 0.0000 Structure Type: Tower Type: TOW Ε

Key Remarks: Date:

 Key Site:
 9055
 Record Action:
 ADD

 ID Exam:
 ID_ASB_ACC:
 C

Paint and Lighting Specs: Special Conditions/Remarks:

This record is for a license, and it may or may not indicate a site which has been built.

Map ID
Direction
Distance
Distance (ft.)

EDR ID
Database

A4 TOW10000082051 NW TOWER

1/2-1 mi 4098

> Tower ID: 8062 Tower Owner Name:

BROAD AVE, GULFPORT, MS

Latitude: 30 22' 109331" Longitude: 89 7' 10" Transmitter Latitude: 302211

Construction Date:

FAA Date: May 29 1967
File Number: BPCT-3981
Antenna Height: 0.0000

Beacon Height: 0.0000 480.0000 Elevation: Elevation FAA (M): 146.3000 Structure Height: 455.0000 Structure Height FAA: 455.0000 Supporting Struct Hgt: 0.0000 Tower Height: 0.0000 Structure Type: TOW

Key Remarks:

Key Site: 9057 ID Exam:

Paint and Lighting Specs: 1 13 21 3 4

Special Conditions/Remarks:

Latitude (in seconds): 109331

Longitude (in seconds): 320830
Transmitter Longitude 0890710
Activation Date: Jul 17 1967
FCC Date: May 24 1967
FAA ID: MEM-OE-67-116

Antenna Height (M): 0.0000 Beacon Height (M): 0.0000 Elevation FAA: 480.0000 Elevation (M): 146.3000 Structure Height (M): 138.7000 Structure Height FAA (M): 138.7000 Supporting Struct Hgt (M): 0.0000 Tower Height (M): 0.0000 Tower Type: Ε

Date:

Record Action: OLD ID_ASB_ACC: Y

This record is for a license, and it may or may not indicate a site which has been built.

Map ID
Direction
Distance
Distance (ft.)
Database

5 TOW10000084834 North TOWER

1/2-1 mi 4157

Tower ID: 87710

Tower Owner Name: BEACH BROADCASTING LIMITED PARTNERSHIP

0.1ML SE JCDT 42 AV, LONG BEACH, MS

30 22' 109345" 109345 Latitude: Latitude (in seconds): 89 6' 38" Longitude (in seconds): 320798 Longitude: Transmitter Latitude: 302225 Transmitter Longitude 0890638 Construction Date: Activation Date: Sep 29 1988 FCC Date: FAA Date: Feb 25 1988 Jul 30 1988 File Number: BPH-870730ML FAA ID: 87-ASO-1485-OE

Antenna Height: 0.0000 Antenna Height (M): 0.0000 Beacon Height (M): Beacon Height: 0.0000 0.0000 Elevation FAA: 351.0000 Elevation: 351.0000 Elevation FAA (M): 107.0000 Elevation (M): 107.0000 100.0000 Structure Height: 328.0000 Structure Height (M): Structure Height FAA: 328.0000 Structure Height FAA (M): 100.0000 Supporting Struct Hgt: 0.0000 Supporting Struct Hgt (M): 0.0000 Tower Height: 0.0000 Tower Height (M): 0.0000

Structure Type: TOW Tower Type: Key Remarks: Date:

Key Site: 9073 Record Action: ADD ID Exam: ASB6 ID ASB ACC: Y

Paint and Lighting Specs: A H I Special Conditions/Remarks:

This record is for a license, and it may or may not indicate a site which has been built.

Ε

Map ID
Direction
Distance
Distance (ft.)

EDR ID
Database

B6 ANT100000012465 ENE ANTREG

1/2-1 mi 5098

Tower ID: 1012920

 Address:
 GULFPORT CELL SITE, GULFPORT, MS

 Lat (NAD 27):
 302208
 Lon (NAD 27):
 0890544

 Lat (NAD 83):
 302209
 Lon (NAD 83):
 0890544

Construction Date: Apr 6 1995 Dismantled Date:

Nepa Flag: N FAA ID: 94-ASO-2590-OE

Structure Type: **TOWER** Elevation (M): 7.60 Structure Hgt (M): Hgt Above Ground: 61.00 70.70 Hgt Above Ground (M): 70.7144546 Hgt Above Mean Sea Level (M): 78.3345489 Mar 24 1997 Date Activated: Feb 2 1999 License Issue Date: Date Keyed: Feb 4 1997 Date Printed: Mar 25 1997 Date Processed: Feb 4 1997 Date Received: Feb 4 1997

Licensee Signature MICHAEL L. ELFORD

Nature of Modification: Purpose: R

Company (DBA) Name:
Owner Name:
Attention:

CENTURY CELLUNET
CELLUTEL OF BILOXI INC
NETWORK SERVICES

Owner Address: 100 CENTURY PARK DR, MONROE, LA 71203

Owner PO Box: Phone Number: 3183889500

E-Mail Address: CELLENG@IAMERICA.NET

Internet Domain: IAMERICA.NET

Painting & Lighting Specs: Date of Last Remarks:

Special Conditions #1: Special Conditions #2: Key Remarks:

This record is for a license, and it may or may not indicate a site which has been built.

Map ID Direction Distance

Distance (ft.)

EDR ID Database

B7 ENE 1/2-1 mi

5148

TOW100000024151

TOWER

109329

320744

Tower ID: 128491

Tower Owner Name: CENTURY CELLUNET INC

, GULFPORT, MS

Latitude: 30 22' 109329"
Longitude: 89 5' 44"
Transmitter Latitude: 302209
Construction Date:
FAA Date: Dec 30 1994

Transmitter Longitude 0890544
Activation Date: May 22 1995
FCC Date: Apr 24 1995
FAA ID: 94-ASO-2590-OE

File Number: 854-461 0.0000 Antenna Height: Beacon Height: 0.0000 Elevation: 257.0000 Elevation FAA (M): 78.3000 Structure Height: 232,0000 Structure Height FAA: 232.0000 Supporting Struct Hat: 0.0000 Tower Height: 0.0000 Structure Type: TOW Key Remarks:

Antenna Height (M): 0.0000 Beacon Height (M): 0.0000 Elevation FAA: 257.0000 Elevation (M): 78.3000 Structure Height (M): 70.7000 Structure Height FAA (M): 70.7000 Supporting Struct Hgt (M): 0.0000 Tower Height (M): 0.0000 Tower Type: Ε

Date:

Latitude (in seconds): Longitude (in seconds):

Key Site: 79330 ID Exam: PRB4 Record Action: ADD ID ASB ACC:

Paint and Lighting Specs: 11 21 22 3 A H

Special Conditions/Remarks:

FCC FORM 715A (DAY) AND FCC FORM 715 (NIGHT), DUAL LIGHTING. PARAGRAPH A MODIFIED TO REQUIRE USE OF L-865 MEDIUM

INTENSITY LIGHTS IN LIEU OF L-856.

This record is for a license, and it may or may not indicate a site which has been built.

B8 DOF000000040761 ENE FAA DOF

1/2-1 mi 5147

> Obstruction #: 1349 Unique ID: 251349 **GULFPORT** City: State: Mississippi Obstruction Type: Verification Status: verified **TOWER** 30 22 09N 089 05 44W Latitude: Longitude:

Frequency: Not Reported Type of Lighting: Dual, Red with MEDIUM Intensity White Strobe

Above Ground Level Height (Ft.): 0232 Above Mean Sea Level Height (Ft.): 00257

Horizontal Accuracy: +-50° Vertical Accuracy: +-50° Painted/Marked: No FAA Study #: 94SO2590

FCC & FAA SITES MAP FINDINGS **AIRPORTS**

EDR ID Database

AIR09900 **AIRPORTS**

Site Number: 11253.03*H **HELIPORT** Airport Type: County: **HARRISON**

Facility Name: MEMORIAL HOSPITAL

Use: PR

Owner Address 4500 13TH ST 601-863-1441 Phone: P O BOX 1810 Mgmt Address: Mgmt Phone: 601-865-3057 089-06-53.138W

Longitude:

Elev (ft):

Aero chart: **NEW ORLEANS**

Dir from Business: W

Certified Date: Not Reported Is Int'l Airport?: Not Reported

Inspection Method: 2

Last inspected: Not Reported PHONE REQ Lighting: Beacon Color: Not Reported

Not Reported Single engine: Jet engines: Not Reported Gliders: Not Reported Ultralights: Not Reported Air taxis: Not Reported

Runway id: H1

Recip End Lgts:

70 Width: Lights Intensity: Not Reported Not Reported Markings: Longitude: Not Reported Not Reported Approach lights: Centerline Lights: Not Reported Not Reported Recip End ID: Recip Lat: Not Reported Recip Elev: Not Reported

Not Reported

State: **MISSISSIPPI** City: **GULFPORT**

Owner type: PU

MEMORIAL HOSPITAL AT GULFPORT Owner:

City/State: GULFPORT, MS 39501 Mgmt Name: W.H.DEITENBECK

Mgmt City/St: GULFPORT, MS 39502-1810

Latitude: 30-22-04.710N

Lat Method: Ε Elev method: Ε Dist from Business: 01 08/1988 Date Active:

Not Reported Fed agreements: Is Customs Airport?: Not Reported

Inspected by:

Attendance: ALL/ALL/ALL

Has ATC Tower:

Landing fee: Not Reported Not Reported Multi engine: Helicopters: Not Reported Military: Not Reported Commercial: Not Reported Not Reported Local ops:

Length:

CONC-ASPH Surface:

Base End Id: H1

Latitude: Not Reported Not Reported Elevation: End Lights: Not Reported Not Reported Touchdown Lights: Not Reported Recip markings: Recip Long: Not Reported Recip App Lgts: Not Reported Recip Ctr Lgts: Not Reported

EDR ID Database

No Sites Reported.

Various Federal laws and executive orders address specific environmental concerns. NEPA requires the responsible offices to integrate to the greatest practical extent the applicable procedures required by these laws and executive orders. EDR provides key contacts at agencies charged with implementing these laws and executive orders to supplement the information contained in this report.

NATURAL AREAS

Officially designated wilderness areas

Government Records Searched in This Report

FED LAND: Federal Lands

Source: USGS

Telephone: 703-648-5094

Federal data from Bureau of Land Management, National Park Service, Forest Service, and Fish and Wildlife

Service.

- National Parks

- Forests

- Monuments

- Wildlife Sanctuaries, Preserves, Refuges

- Federal Wilderness Areas.

Date of Government Version: 12/31/2005

Federal Contacts for Additional Information

National Park Service, Southeast Region 100 Alabama Street SW, 1924 Building Atlanta, GA 30303 404-562-3100

USDA Forest Service, Southern 1720 Peachtree Road, N.W. Atlanta, GA 30367 404-347-2384

BLM - Eastern States Office 7450 Boston Blvd. Springfield, VA 22153 703-440-1713

Fish & Wildlife Service, Region 4 Budget and Finance 1875 Century Boulevard Atlanta, GA 30345 404-679-4096

Officially designated wildlife preserves, sanctuaries and refuges

Government Records Searched in This Report

FED_LAND: Federal Lands

Source: USGS

Telephone: 703-648-5094

Federal data from Bureau of Land Management, National Park Service, Forest Service, and Fish and Wildlife

Service.

- National Parks

- Forests

- Monuments

- Wildlife Sanctuaries, Preserves, Refuges

- Federal Wilderness Areas.

Date of Government Version: 12/31/2005

MS Wildlife Management Areas: Wildlife Management Areas

Wildlife Management Area boundaries

Source: Dept. of Wildlife, Fisheries, and Parks.

Telephone: 601-354-7303

Federal Contacts for Additional Information

Fish & Wildlife Service, Region 4
Budget and Finance 1875 Century Boulevard
Atlanta, GA 30345
404-679-4096

State Contacts for Additional Information

Dept. of Wildlife, Fisheries & Parks 601-362-9212

Wild and scenic rivers

Government Records Searched in This Report

FED_LAND: Federal Lands

Source: USGS

Telephone: 703-648-5094

Federal data from Bureau of Land Management, National Park Service, Forest Service, and Fish and Wildlife

Service.

- National Parks

- Forests
- Monuments
- Wildlife Sanctuaries, Preserves, Refuges
- Federal Wilderness Areas.

Date of Government Version: 12/31/2005

Federal Contacts for Additional Information

Fish & Wildlife Service, Region 4
Budget and Finance 1875 Century Boulevard
Atlanta, GA 30345
404-679-4096

Endangered Species

Government Records Searched in This Report

Endangered Species Protection Program Database A listing of endangered species by county.

Source: Environmental Protection Agency

Telephone: 703-305-5239

MS Environmental Sensitive Are: Environmentally Sensitive Areas

Approximate locations of rare and endangered species and unique ecological areas

Source: Dept. of Wildlife, Fisheries, and Parks.

Telephone: 601-354-7303

Federal Contacts for Additional Information

Fish & Wildlife Service, Region 4
Budget and Finance 1875 Century Boulevard
Atlanta, GA 30345
404-679-4096

State Contacts for Additional Information

Natural Heritage Program, Museum of Natural Science 601-354-7303

LANDMARKS, HISTORICAL, AND ARCHEOLOGICAL SITES Historic Places

Government Records Searched in This Report

National Register of Historic Places:

The National Register of Historic Places is the official federal list of districts, sites, buildings, structures, and objects significant in American history, architecture, archeology, engineering, and culture. These contribute to an understanding of the historical and cultural foundations of the nation. The National Register includes:

- All prehistoric and historic units of the National Park System;

- National Historic Landmarks, which are properties recognized by the Secretary of the Interior as possessing national significance; and
- Properties significant in American, state, or local prehistory and history that have been nominated by State Historic Preservation Officers, federal agencies, and others, and have been approved for listing by the National Park Service.

Date of Government Version: 03/23/2006

MS Historic Sites: National Historic Registry Sites Locas of Mississippis Historic Registry Sites Source: MARIS. Institutions for Higher Learning Telephone: 601-432-6149

MS Historic Sites: Mississippi Landmarks Inventory Listing of historic sites included on the State Register.

Source: Department of Archives and History.

Telephone: 601-359-6850

MS Historic Sites: National Register of Historic Places

Listing of historic sites included on the National Register for Mississippi.

Source: Department of Archives and History.

Telephone: 601-359-6850

Federal Contacts for Additional Information

Park Service; Advisory Council on Historic Preservation 1849 C Street NW

Washington, DC 20240 Phone: (202) 208-6843

State Contacts for Additional Information

Mississippi Dept. of Archives & History 601-359-6850

Indian Religious Sites

Government Records Searched in This Report

Indian Reservations:

This map layer portrays Indian administrated lands of the United States that have any area equal to or greater than 640 acres.

Source: USGS Phone: 888-275-8747

Date of Government Version: 12/31/2005

Federal Contacts for Additional Information

Department of the Interior- Bureau of Indian Affairs Office of Public Affairs 1849 C Street, NW Washington, DC 20240-0001 Office: 202-208-3711

National Association of Tribal Historic Preservation Officers 1411 K Street NW, Suite 700 Washington, DC 20005

Phone: 202-628-8476 Fax: 202-628-2241

Fax: 202-501-1516

State Contacts for Additional Information

A listing of local Tribal Leaders and Bureau of Indian Affairs Representatives can be found at: http://www.doi.gov/bia/areas/agency.html

Eastern Area Office, Bureau of Indian Affairs 3701 N. Fairfax Drive Mail Stop 260-VASQ Arlington, VA 22203 703-235-2571

Scenic Trails

State Contacts for Additional Information
Natchez Trace National Scenic Trail
American Hiking Society 1422 Fenwick Lane
Silver Spring, Maryland 20910
301-565-6704

FLOOD PLAIN, WETLANDS AND COASTAL ZONE

Flood Plain Management

Government Records Searched in This Report

Flood Zone Data: This data, available in select counties across the country, was obtained by EDR in 1999 from the Federal Emergency Management Agency (FEMA). Data depicts 100-year and 500-year flood zones as defined by FEMA.

Federal Contacts for Additional Information

Federal Emergency Management Agency 877-3362-627

State Contacts for Additional Information

Emergency Management Agency 601-352-9100

Wetlands Protection

Government Records Searched in This Report

NWI: National Wetlands Inventory. This data, available in select counties across the country, was obtained by EDR in 2004 from the U.S. Fish and Wildlife Service.

Federal Contacts for Additional Information

Fish & Wildlife Service 813-570-5412

State Contacts for Additional Information

Dept. of Fisheries, Wildlife & Parks 601-362-9212

Coastal Zone Management

Government Records Searched in This Report

CAMA Management Areas Dept. of Env., Health & Natural Resources 919-733-2293

Federal Contacts for Additional Information

Office of Ocean and Coastal Resource Management N/ORM, SSMC4
1305 East-West Highway
Silver Spring, Maryland 20910
301-713-3102

State Contacts for Additional Information

Department of Marine Resources 228-374-5000

FCC & FAA SITES MAP

For NEPA actions that come under the authority of the FCC, the FCC requires evaluation of Antenna towers and/or supporting structures that are to be equipped with high intensity white lights which are to be located in residential neighborhoods, as defined by the applicable zoning law.

Government Records Searched in This Report

Cellular

Federal Communications Commission

Mass Media Bureau

2nd Floor - 445 12th Street SW

Washington DC 20554 USA

Telephone (202) 418-2700

Portions copyright (C) 1999 Percon Corporation. All rights reserved.

Tower

Federal Communications Commission

Mass Media Bureau

2nd Floor - 445 12th Street SW

Washington DC 20554 USA

Telephone (202) 418-2700

Portions copyright (C) 1999 Percon Corporation. All rights reserved.

Antenna Registration

Federal Communications Commission

Mass Media Bureau

2nd Floor - 445 12th Street SW

Washington DC 20554 USA

Telephone (202) 418-2700

Portions copyright (C) 1999 Percon Corporation. All rights reserved.

AM Tower

Federal Communications Commission Mass Media Bureau 2nd Floor - 445 12th Street SW Washington DC 20554 USA Telephone (202) 418-2700

FAA Digital Obstacle File

National Oceanic and Atmospheric Administration

Telephone: 301-436-8301

Describes known obstacles of interest to aviation users in the US. Used by the Federal Aviation Administration (FAA) and the National Oceanic and Atmospheric Administration to manage the National Airspace System.

Airport Landing Facilities

Federal Aviation Administration Telephone (800) 457-6656 Private and public use landing facilities.

Electric Power Transmission Line Data

PennWell Corporation

Telephone: (800) 823-6277

This map includes information copyrighted by PennWell Corporation. This information is provided on a best effort basis and PennWell Corporation does not guarantee its accuracy nor warrant its fitness for any particular purpose. Such information has been reprinted with the permission of PennWell.

Excessive Radio Frequency Emission

For NEPA actions that come under the authority of the FCC, Commission actions granting construction permits, licenses to transmit or renewals thereof, equipment authorizations or modifications in existing facilities, require the determination of whether the particular facility, operation or transmitter would cause human exposure to levels of radio frequency in excess of certain limits.

Federal Contacts for Additional Information

Office of Engineering and Technology Federal Communications Commission 445 12th Street SW Washington, DC 20554

Phone: 202-418-2470

OTHER CONTACT SOURCES

NEPA Single Point of Contact

State Contacts for Additional Information Clearinghouse Department of Finance & Administration 550 High Street 303 Walters Sillers Building Jackson, MS 39201-3087 601-359-6762

STREET AND ADDRESS INFORMATION

(c) 2006 Tele Atlas North America, Inc. All rights reserved. This material is proprietary and the subject of copyright protection and other intellectual property rights owned by or licensed to Tele Atlas North America, Inc. The use of this material is subject to the terms of a license agreement. You will be held liable for any unauthorized copying or disclosure of this material.

- Sec. 7-10. Noise generally.
- (a) *Definitions*. For purposes of this section, the following words, terms, and phrases shall have the following meanings:
- (1) *Construction* means any site preparation, assembly, erection, substantial repairs, alterations, or similar action, for or on public or private rights-of-way, structures, utilities, or similar property.
- (2) *Emergency* means any occurrence or set of circumstances involving actual or eminent physical trauma or property damage which demands immediate action.
- (3) *Emergency vehicle* means authorized publicly or privately owned ambulances, or motor vehicles belonging to a fire or police department, or to any federal, state, county, or municipal agency provided said vehicles are in use as emergency vehicles by one authorized to use said vehicles for that purpose.
- (4) *Emergency work* means the use of any machinery, equipment, vehicle, manpower, or other activity in an effort to protect, maintain, provide, or restore safe conditions in the community or for the citizenry, or work by private or public utilities when restoring utility service.
- (5) Hospital means a place devoted primarily to the maintenance and operation of facilities for the diagnosis, treatment and care of individuals suffering from physical or mental infirmity, illness, disease, injury or deformity, whether or not any such place be organized or operated for profit and whether any such place be publicly or privately owned. Without limitation, "hospital" does not include convalescent or boarding homes, homes for the aged or other like establishments where room and board only are provided, nor does it include offices or clinics where patients are not regularly kept as bed patients or where out-patient care is primarily only provided.
- (6) *Motor vehicle* means any vehicle which is propelled or drawn on land by a motor, such as, but not limited to, passenger cars, buses, street cars, trucks, truck-trailers, semitrailers, campers, go-carts, amphibious craft on land, dune buggies, or racing vehicles, but not including motorcycles.
- (7) *Motorboat* means any vessel which operates on water and which is propelled by a motor, including, but not limited to, boats, barges, amphibious craft, water skis, towing devices, jet skis, bumper boats, and hover craft, but not including racing boats.
- (8) *Motorcycle* means an unenclosed motored-vehicle having a saddle for the use of the operator and two (2) or more wheels in contact with the ground, including, but not limited to, motor scooters and minibikes.
- (9) *Nursing home* has the same definition and meaning as defined in Miss. Code Ann. 73-17-5(6) (1972), as amended.
- (10) *Person* means any individual, firm, association, partnership, corporation, joint venture, or any entity, public or private in nature.
- (11) *Property boundary* or *property line* means an imaginary line at the ground surface and its vertical extension which separates the real property owned or inhabited by one person from that owned or inhabited by another person, but not including intrabuilding real property divisions.
- (12) *Public right-of-way* means any street, avenue, boulevard, highway, sidewalk, alley, or similar place normally accessible to the public which is owned or controlled by a governmental entity.

- (13) *Racing boats* has the same definition and meaning as defined in subsection 2-116(a) of section 2-116 of this Code of Ordinances.
- (14) *Residence* or *residential area* means a single-family, duplex, or multifamily dwelling or an area having such dwellings.
- (15) *Sound equipment* means any equipment, machine, or device used for the production, reproduction or amplification of the human voice, music, or any other sound, including, but not limited to, radios, television sets, phonographs, drums, boom boxes, compact disc (or CD) players, musical instruments, phonographs, cassette tape players or similar devices.
- (b) Noises interfering with enjoyment of property or public peace and comfort prohibited. No person shall make or cause to be made any loud and raucous noise in the city which is offensive to the ordinary sensibilities of the inhabitants of the city, which noise renders the enjoyment of life or property uncomfortable or interferes with public peace and comfort.
- (c) Specific noises interfering with enjoyment of property or public peace and comfort enumerated. The following acts, among others, are declared to create loud and raucous noises, and shall be deemed a violation of this section, but such enumeration shall not be deemed to be exclusive:
- (1) The sounding of any horn or signal device on any motor vehicle, motorcycle, or motor boat, except as a danger signal, as required by state law.
- (2) The playing or operation of any sound equipment in such a manner, or with such volume as to disturb the peace, quiet, comfort, or repose of persons in any dwelling, apartment, hotel, or other type of residence.
- (3) The keeping of any fowl or animal which emits or makes unreasonably loud and raucous noise.
- (4) The use of any motor vehicle, motorcycle, or motorboat so out of repair which emits or creates loud, raucous, or rattling noises.
- (5) The blowing of any steam whistle attached to any stationary boiler, except to give notice of the time to begin or stop work or as a warning of danger.
- (6) The discharge into the open air of the exhaust of any stationary steam engine, stationary internal combustion engine, or motor boat engine, except through a muffler, or other device which will effectively and efficiently prevent loud and raucous noises.
- (7) The discharge into the open air of the exhaust from any motor vehicle, motorcycle, or motorboat, except through a muffler, or other device, which will effectively and efficiently prevent loud and raucous noises.
- (8) The construction, including excavation, demolition, alteration, or repair of any structure or building in or adjacent to a residential area other than between the hours of 7:00 a.m. and 9:00 p.m. on weekdays, except in the case of urgent necessity in the interest of public safety, for which a permit must be obtained from the chief of police in accordance with subsection (h) herein.
- (9) The creation of loud and raucous noise on any street or property adjacent to any school, church, public library, or court which is in session or adjacent to any hospital; provided, that a conspicuous sign is located in or near such street or property indicating or designating that whatever the establishment or building at issue, be it a school, church, public library, court, or hospital, is adjacent thereto.

- (10) The shouting and crying of peddlers, hawkers, and vendors which disturbs the quiet and peace of the neighborhood.
- (11) The use of any drum or other instrument or sound equipment for the purpose of attracting attention by the creation of noise, to any performance, show, sale, or display of merchandise as to attract customers to any place of business.
- (12) The use of mechanical loudspeakers or sound equipment on or in motor vehicles or motorcycles for the purpose of advertising any show sale, or display of merchandise.
- (13) The use of any mechanically powered saw, drill, sander, grinder, lawn or garden tool, leaf blower, or similar device used outdoors in residential areas or areas immediately adjacent thereto between 9:00 p.m. and 7:00 a.m.
- (d) *Presumption*. Whenever a violation of subsection (e)(12) of this section occurs, it is presumed that the registered owner of the motor vehicle or motorcycle for which the citation is issued is the person who committed the violation, either personally or through an agent or employee. Proof of ownership may be made by a computer generated record of the registration of the vehicle with the Mississippi Department of Motor Vehicles showing the name of the person to whom the state license plates were issued. This proof is prima facie evidence of the ownership of the motor vehicle or motorcycle by the person to whom the certificate of registration was issued.
- (e) Use of bell, siren, compression, or exhaust whistle on motor vehicles, motorcycles, and motorboats. Except as specifically authorized or permitted elsewhere in this section, no person shall use upon a motor vehicle, motorcycle, or motorboat any bell, siren, compression or exhaust whistle, except that motor vehicles, motorcycles, and motorboats operated in the performance of any emergency work or in the performance of any duty by law enforcement officers, fire department, and ambulances may attach and use a bell, siren, compression or exhaust whistle.
- (f) Sound equipment.
- (1) A person commits an offense of this chapter if he or she operates or causes to be operated any sound equipment in a public place upon any public right-of-way, sidewalk, street, alley, or highway of the city in violation of any of the following limitations and requirements:
- a. No sound equipment may be operated within one hundred fifty (150) feet of the property line of the premises of a residence, except between the hours of 7:00 a.m. and 9:00 p.m.
- b. Sound equipment may not emit loud and raucous noises so as to interfere with the enjoyment of life or property or to interfere with public peace and comfort.
- c. Sound equipment must be operated so as not to cause traffic congestion or congregation of crowds that obstructs any public sidewalk, street, alley, or highway.
- d. The sounds or noise produced, reproduced, or amplified by sound equipment shall not be obscene or use obscene, indecent, or profane language.
- e. Sound equipment may not be operated within one hundred fifty (150) feet of any:
- 1. Hospital;
- 2. School that is in session;
- 3. Church that is in use or session;
- 4. Nursing home; or
- 5. Public library, during its hours of operation.

- (2) If conduct that would otherwise violate this section consists of speech or other communication, of gathering with others to hear or observe such speech or communication, or of gathering with others to picket or otherwise express in nonviolent manner a position on social, economic, political, or religious questions, the person must be ordered to move, disperse, or otherwise remedy the violation prior to arrest or citation.
- (3) The order required by subsection (2) of this subsection may be given by a peace or police officer, a firefighter, a person with authority to control the use of the premises, or any person directly affected by the violation.
- (4) It is a defense to prosecution under subsection (1) that:
- a. In circumstances in which this section requires an order, no order was given;
- b. An order, if given, was manifestly unreasonable in scope;
- c. An order, if given, was promptly obeyed;
- d. The sound equipment was operated in a public place within an enclosed structure and was not audible beyond the property line of the premises on which it was located;
- e. The person operating the sound equipment was a law enforcement officer or member of the fire department in the performance of official duties;
- f. The sound equipment was operated for the purpose of alerting persons to the existence of an emergency or danger; or
- g. The sound equipment was operated in the performance of emergency work necessary to restore public utilities, to restore property to a safe condition, or to protect persons or property from imminent danger, following a fire, accident, or natural disaster.
- (g) Exemptions. The following are exempt from the provisions of this section:
- (1) Domestic power tools, lawn mowers, and agricultural equipment between the hours of 7:00 a.m. and 9:00 p.m.
- (2) Noises or sounds resulting from any authorized emergency vehicles when responding to an emergency.
- (3) Safety signals and alarm devices, storm warning sirens or horns, and the authorized testing of such equipment.
- (4) Noises or sounds made during a parade or concert sponsored by the city, or for which a permit has been granted by the city.
- (5) Noises or sounds resulting from activities of a temporary duration, for which a special permit or variance has been granted pursuant to this section, and which conforms to the conditions and limits stated thereon.
- (6) Noises or sounds from church bells and chimes.
- (7) Noises from construction and demolition activities for which a building permit has been issued by the city are exempt from this section between the hours of 7:00 a.m. and 9:00 p.m., provided that mufflers on construction equipment shall be maintained.
- (8) Interstate railway locomotives and motor vehicles, aircraft, trucks, or other motor vehicles in interstate commerce, or those which are in all respects operated in accordance with or pursuant to applicable federal laws or regulations.
- (9) Installation and maintenance of public and private utilities.
- (10) Mosquito control operations.
- (11) Public or private school functions which occur on the property of the school.
- (12) Federal, state, or local governmental event, festival, fun run, race, fiesta, or concert sponsored, co-sponsored, or permitted by a governmental agency or any agent of the

same in the fulfillment of any official duty or activity sanctioned by or on behalf of the governmental agency or entity.

- (13) Any burglar alarm or security device, provided, however, no burglar alarm or security device shall sound for more than a reasonable amount of time after being activated.
- (14) The emission of any sound which was created or produced for the purpose of alerting a person to the existence of an emergency, danger, or attempted crime, which was produced by an authorized emergency vehicle or by emergency work necessary to restore public utilities, or to restore property to a safe condition, or to protect person or property from imminent danger following a fire, accident, or natural disaster.
- (15) Any aircraft operated in conformity with, or pursuant to, a federal law, federal air regulations, and air traffic control instructions and pursuant to and within the duly adopted federal air regulations. Any aircraft operating under technical difficulties in any kind of distress, under emergency orders of air traffic control or being operated pursuant to and subsequent to the declaration of any emergency under federal air regulations is also exempt.
- (16) Noises or sounds resulting from lawful fireworks or noisemakers used for celebration of an official holiday or in accordance with subsection 10-55(c) of this Code of Ordinances.
- (17) Noises or sounds resulting from the lawful operation of racing boats as set out in or in accordance with section 2-116 of this Code of Ordinances.
- (h) Variances and permits.
- (1) Any person desiring relief from any provision of this article shall apply for a special variance or permit to be made in writing to the chief of police. Payment of a fee of ten dollars (\$10.00) shall accompany the application. The said chief of police shall have the authority, consistent with this subsection, to grant special variances and permits upon written application only upon a good and sufficient showing that:
- a. The activity, operation, noise source, or offending noise will be of short duration and can not be done in a manner that would comply with this section; or
- b. The applicant needs additional time to modify equipment or take other action in order to comply with the provisions of this section.
- (2) An application for a variance or permit shall be approved or denied within five (5) days after receipt by the chief of police. If approved, the variance or permit shall contain a specific time limit on the permitted activity or noise and said variance or permit shall immediately terminate at the expiration of that time limit, which is not to exceed fifteen (15) consecutive days. If an application is denied, the chief of police must state with specificity the reasons why the proposed variance or permit doesnot meet the criteria outlined in this section. The applicant may appeal the decision to the city council. Any such appeal shall be taken by submitting a written notice of request of appeal with the city clerk no more than ten (10) days from denial of a permit or variance. Such notice of request of appeal must contain the full name and address of the person making the appeal and an account of the reasons for the appeal and the decision being appealed from.
- (3) The following factors shall be considered, in the initial investigation, in order to determine whether granting the variance or permit will result in a condition injurious to health or safety of the general public of the City of Gulfport:
- a. Distance of proposed activities from a residential area or zone;

- b. Number of sound amplification equipment or devices;
- c. Anticipated direction of sound amplification equipment or devices;
- d. Anticipated duration of proposed activities;
- e. Whether the activity will be held within or outside of a structure;
- f. The time of day or night the noise or sound will occur; and
- g. Any other consideration deemed necessary by the chief of police.
- (4) Any permit or variance granted pursuant to this section shall contain thereon, in addition to any other requirements set out herein, all conditions upon which such permit or variance has been granted, including, but not limited to, the effective date, time of day, location, including, but not limited to, the proximity of the activity or noise to residential areas, schools, churches, hospitals, nursing homes, or public libraries, sound level limit, if any, or equipment limitation.
- (5) Variances and permits that are granted by the police chief under this subsection must be displayed and available for review by police officers or other designated governmental officials upon request.
- (6) Issued variances and permits will be surrendered to any city police officer or other designated official upon request when the variance/permit has expired or the restrictions thereon have been violated.
- (7) The chief of police shall have the authority to revoke any permit or variance issued on the finding of any of the following:
- a. That the activity is being conducted in a manner inconsistent with the variance or permit, including the description of the activity as set out in the application.
- b. That there is any misrepresentation of the activity on the application for the variance or permit.
- c. That the activity is causing an unreasonable disturbance of the peace of families or persons within the area into which the noise or sound carries.
- (i) Violations and penalties. Any person found guilty of violating the provisions of this section shall be guilty of a misdemeanor and shall be punished by a fine not to exceed one thousand dollars (\$1,000.00), or by imprisonment not to exceed ninety (90) days, or both such fine and imprisonment. Each day any violation of this section occurs shall continue shall constitute a separate offense. As an additional remedy, violations of subsections (b) through (g) of this section are deemed and declared to be a nuisance, and the operation ormaintenance of any business, device, instrument, vehicle, or machinery in violation of any provision of this section, or which operation or maintenance exceeds the limitations of this section, may be subject to abatement summarily by a restraining order or injunction issued by a court of competent jurisdiction.

(Code 1963, § 17-19; Ord. No. 2133, §§ IV--XII, 3-17-98)