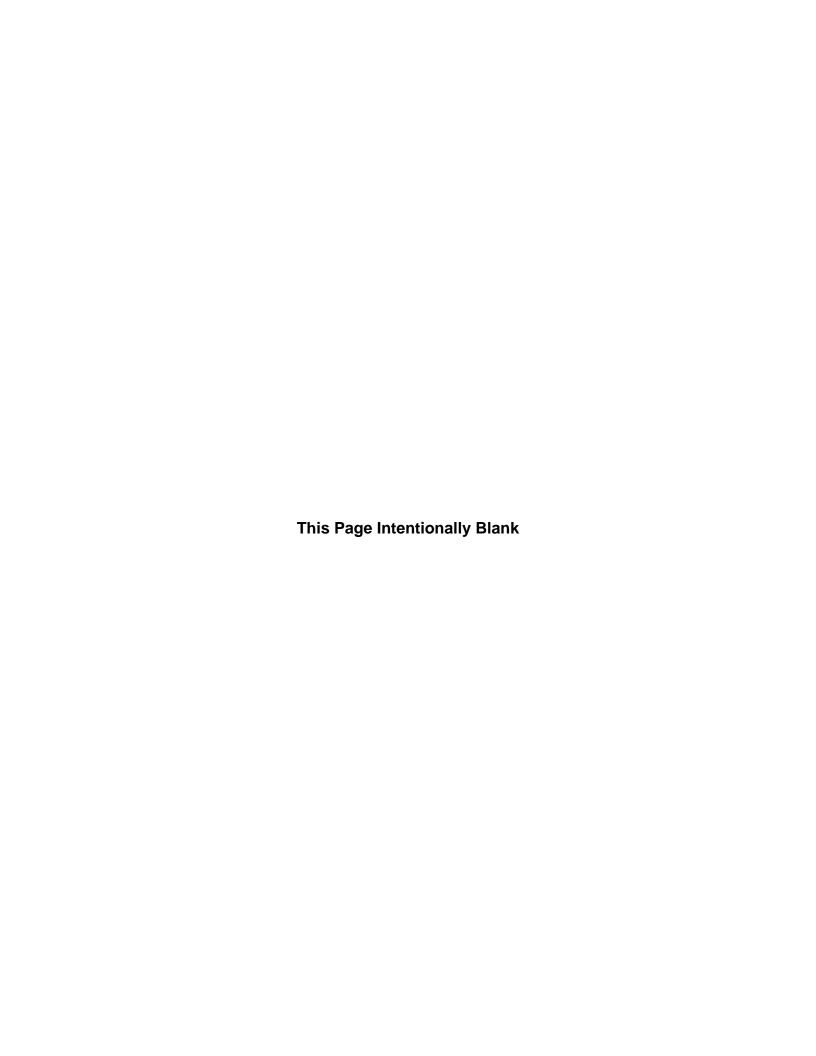
BIOLOGICAL ASSESSMENT APPENDIX II QUARRY SITE PHOTOS AND DATA FORMS



Lower Colorado River Quarries Site Investigation Report

An Environmental Assessment and a Biological Assessment are being prepared to support the operation of Reclamation rock quarries on the Lower Colorado River. Field investigations were conducted at each quarry site to document the current environmental conditions at each quarry or proposed quarry. These quarries are located in Arizona and California. The quarries are located in the Yuma, Cibola, Palo Verde, Parker, Topock, and Mohave Valley Divisions of the Lower Colorado River Region. The quarries investigated include: Laguna East, Hart Mine #1 (Cibola) and #2, Trigo Wash, La Paz, Ehrenberg, and Times Gulch in Arizona and Palo Verde, Ripley, Palo Verde Dam, Quien Sabe, Vidal Junction, Bat Cave #'s 1, 2, & 3, Pipeline, Park Moabi, Eagle Pass, Section 7, Manchester, and Agnes-Wilson quarries in California.

Field investigations were conducted over 3 time periods. The first site investigation was conducted on 08/18/05, at Laguna East Quarry. Between 08/23/05 and 08/25/05, 18 investigations were conducted. On 09/13/05, 3 more quarries were investigated. One quarry investigation (Paymaster) was not completed due to difficulties in reaching the proposed quarry site. This proposed quarry site has no access road and is located where cross country travel could not be accomplished. No quarry currently exists at the proposed site, therefore the urgency to investigate this site did not exist.

The field investigations were performed by Nicholas Heatwole, who has a BS in Wildlife Ecology and is employed as a Biologist for Jason Associates Corporation. Ms. Kim Garvey and Mr. Rex Wahl accompanied Mr. Heatwole during the Laguna East site investigation on 08/18/05. Harvey Croutch, from Reclamation Yuma, accompanied Mr. Heatwole on the trips conducted from 08/23/05 to 08/25/05 and 09/13/05, however he did not actually conduct the site investigations. Mr. Croutch did provide a considerable amount of operational, historical, and other knowledge about the sites and quarrying in general. On 09/13/05, Carol Brown, a Geologist from Reclamation Yuma accompanied Mr. Heatwole and Mr. Croutch, to gain insight on the geology at the quarries and the quarry regions in general.

Information gathered during the site investigations include the following: Quarry name, ownership, and state and GPS location; Right of Way (ROW) ownership; the surveyor; date; time (start and end); weather; vegetation in the disturbed areas, vegetation surrounding the quarry, vegetation along the ROW, habitat associations, and invasive species present; 404 needed for the ROW or quarry (yes or no); wildlife to include Desert tortoise habitat potential and any other wildlife observed; photograph descriptions; adjoining land use; cultural resources; debris/vehicles/hazmat dumping indicators; access road conditions; and any notes.

Surveyor(s): Nick Heatwole + Harvey (routch Quarry Name: Agnes Wilson 8/23/05 Quarry Ownership: **ROW Ownership:** Time (Start and End): 13:55 PM Weather/Temp: 100'F Clear Windfrom 5 410-15mph State: CA Vegetation In disturbed area: None-Ool, (over Surrounding quarry: Creosote (Palo Verde/ Britlebush Along ROW: (reosote/Pato Varde/Brittle bush Habitat Associations: Describs Palo Verde (creosote Invasives present: None 404 Needed (Y/N) Major wash Beginning @ guarry flowing away towards East Quarry (Y)N): ROW (PIN): 1 large wash (rossing +1 smaller crossing (approx 3Hdeep 15 yards across) Wildlife DT habitat (PIN): low likely hood Animals Seen: 7V Photograph Descriptions: Abuarry w AST towards South "Adjucent hillide lacking North Dwarry to work headwaters towards S Shooking Stowards Koad Swash looking North (draining away from Owarry) Shooking Stowards Koad from Nowwest Crossing (from downstream IN week) Cultural Resources: none Seln Debris/Vehicles/Hazmat dumping indicators: Some dumping along road in + large

Access Road condition (paved/gravel/dirt/4WD and quality):

grave zwd good quality - gate at quarry entrane w/no lock

x: 731610 Y: 3769852

Notes:

AST @ quarry site

C:\Documents and Settings\nheatwol\Local Settings\Temporary Internet Files\Content.IE5\GXMXOD6B\QuarrySiteVisitDataForm[2].doc Kim Garvey

AGNES WILSON QUARRY



Agnes Wilson Quarry looking south towards quarry site (Abandoned water tank in foreground)



Agnes Wilson Quarry looking south at wash headwaters and quarry edge





Agnes Wilson Quarry looking north at adjacent hillside



Agnes Wilson Quarry looking south towards road from wash

Surveyor(s): Nick Heatwole + Harvey Croutch Quarry Name: Bat (ave No. 1, 2, 3 Date: Quarry Ownership: Time (Start and End): /400 ROW Ownership: Weather/Temp: State: CA \$105°F, Partly Cloudy Skies, Wind 5+0mg Vegetation In disturbed area: Creosote, grass \$25% cover Surrounding quarry: (1805ote, brithlebush, catclaw acacia, mesquite, burroweed Along ROW: Along ROW: Habitat Associations: desert scrub Invasives present: Salt cedar (very Lew) 404 Needed (YIN) Wash drainage along bottom of face of hill along & edge Quarry (9/N): ROW (Y/N): 7 Wildlife DT habitat (low likely hood Animals Seen: burro droppings present; observed a photos of Bighorn tracks & coyote tracks Photograph Descriptions: Iview of main quarry from W(up on ridge) bohing East

2) view of #1 3) view of #2 4) view of #3 5) view from #3

Adjoining Land Use: 7 from W + E from N + S S tourneds wush drawing b) view of #3 from E looking W into Quarry Cultural Resources: none Seen Debris/Vehicles/Hazmat dumping indicators: none Access Road condition (paved/gravel/dirt/4WD and quality): gravel, Zwd, good Notes: X:729261 E # 72729289 E #3 X-729370 E
Y:3843521 N # 74-3843409 #3 Y 3843119 N

C:\Documents and Settings\nheatwol\Local Settings\Temporary Internet
Files\Content.IE5\GXMXOD6B\QuarrySiteVisitDataForm[2].doc
Kim Garvey
Page 1

BAT CAVE No. 1 QUARRY



Bat Cave Quarries looking E from hillside above



Bat Cave #1 looking east

Kim Garvey

Quarry Name: (ibola (Hart Mine #1) Surveyor(s): Nick Heatrole Attacky Coutch Quarry Ownership: Date: 9/13/05 ROW Ownership: Time (Start and End): 1022 State: AZ Weather/Temp: 290°F, Clear, Calm
Negetation In disturbed area: Crossole Brittle bush, Atriplex 220% cover Surrounding quarry: Creosole, Palo Verde, Ironwood, Smoketree, Saguaro, Ocotillo Along ROW: sange as above Habitat Associations: Palo Verde/ (reosote/ Iron wood Dosort Scrub Invasives present: salt cedar tree
Quarry (Y/N): small wash draining in from SE ROW (Y/N):
Wildlife DT habitat (YN): Yes, unlikely Animals Seen:
Photograph Descriptions: 1) From SW to NE across disturbed area towards quarry 2) small which on SE side draining into flot disturbed area in the quarry Adjoining Land Use: YPG, BLM 3) plant?? - 4) wash on Werd chaining toward W- onto Row
Cultural Resources: none
Debris/Vehicles/Hazmat dumping indicators: none
Access Road condition (paved/gravel/dirt/4WD and quality): access not restricted 4Wd, rough gravel, washed out in a rewspots Y: 3686 883 N
C:\Documents and Settings\nheatwol\Local Settings\Temporary Internet Files\Content.IE5\GXMXOD6B\QuarrySiteVisitDataForm[2].doc

Page 1

CIBOLA (Hart Mine No. 1) QUARRY



Cibola (Hart Mine No. 1) looking across quarry floor towards northeast



Cibola (Hart Mine No. 1) small wash on southeast side draining into quarry floor



Cibola (Hart Mine No. 1) wash on west end draining towards west and ROwest



Unusual flora at Cibola Quarry (Hart Mine No. 1)

Quarry Name: ¿agle Pass	Surveyor(s): Nick Heatwole + Harvey Croutch
Quarry Ownership:	Date: 8/24/05
ROW Ownership:	Time (Start and End): 12//
State: CA	Weather/Temp: Mostly Clear Skies, Wind from 5 5-10 mpl
Vegetation	A. F.
In disturbed area: Creasate, Atriplex	Thekeweed
Surrounding quarry: (reosote, atrip	lex, snake used, brittle bush, catclaw acasia
Along ROW: Creosote	burro such exect, brittle bush, catalaw acasia
Habitat Associations: Pose/+	
Invasives present: none	
Quarry (VIN): - another wash ROW (VIN): in Wash	adjacent to Quarry to South draining & coming out of canyon to NW of Quarry
Wildlife	
DT habitat (VN): low likely hood	
Animals Seen: 78	
Photograph Descriptions: Niev of Quan	y from hill & South (looking North) 3) view : f hilkide to South Caring South ry - wash draining into guarry 4) : ooking NNU @ wash adjacent to Quarry to NW
Adjoining Land Use:	o to powerty to w
Cultural Resources: none seem	
•	
Debris/Vehicles/Hazmat dumping indic	cators: ETTE SMe wildowt dunping along ROW beginning
Access Road condition (paved/gravel/	dirt/4WD and quality):
	gravel, 4wd or 2nd w/ high clearance, poor
Notes.	,
X:708381 E	
Y: 3850972	
C:\Documents and Settings\nheatwol\Local Se	ettings\Temporary Internet
	D . F . 101 1

Files\Content.IE5\GXMXOD6B\QuarrySiteVisitDataForm[2].doc Kim Garvey Page 1 8/22/2005


EAGLE PASS QUARRY



Eagle Pass Quarry looking north at quarry



Eagle Pass Quarry looking at quarry and wash draining into quarry





Quarry Name: Ehrenburg

Surveyor(s): Nick Heatwole + Harvey (routch

Quarry Ownership:

ROW Ownership:

Time (Start and End): 1/25 -1/48

State: A2

Weather/Temp: NIDOOF, Clear, Wind 5-10 mph SE

Vegetation

In disturbed area: none

Surrounding quarry: Palo Verde, Iron wood, Creosote, Saguoro, Brithebush, Ocotillo

Along ROW:

Palo Verde Creoste pesert

Invasives present:

Habitat Associations:

No washes in Quarry; major wash on thest sidedraining west; ROW crosses wash going into Quarry 404 Needed (Y/N) Quarry (Y/N)

ROW (Y)N):

Wildlife

DT habitat (BIN): low likely hood

Animals Seen: # MoDo, cambels Quail (ever

Photograph Descriptions: 1) view of E Half of Quarry looking South 2) view of Whalf of Gaarry looking 5.

2) view of Wash on Worth Side looking Cast 4) View of wash looking West

Adjoining Land Use:

BLM (Off Road Trails)

Wiside (entrance) to Quarry (from gate)

Cultural Resources: nme 522h

Debris/Vehicles/Hazmat dumping indicators: none @ quarry; fires in wash outside quarry

Access Road condition (paved/gravel/dirt/4WD and quality):

gravel, Zwd, good - locked cable across road

Notes:

X- 740 463 Y- 3724803

C:\Documents and Settings\nheatwol\Local Settings\Temporary Internet Files\Content.IE5\GXMXOD6B\QuarrySiteVisitDataForm[2].doc Kim Garvey Page 1

EHRENBERG QUARRY



Ehrenberg Quarry looking south at east half of quarry



Ehrenberg Quarry looking south at west half of quarry



Ehrenberg Quarry looking east at wash to north of quarry



Ehrenberg Quarry looking west at wash



Ehrenberg Quarry looking east at wash crossing at Right of Way

Quarry Name: Hait Mine # 1(1)	Surveyor(s): Nicle Heatwole + Harvey Crautel. Date: 9/13/05	
ROW Ownership:	Time (Start and End): 0915 0955	
State:	Weather/Temp: ~ & F, Calm, Clear	
Vegetation In disturbed area: - 19% Lover Cree Surrounding quarry: Creosote, Palo Ver Along ROW: Same as a Habitat Associations: Palo Verde/Cr Invasives present:	rote Brithebush, Atriplex milk weeds, de, Iron wood, Brithebush, Atriplex sore	
Quarry (YN) ROW (Y/N): y - large wash crossing	ng along main road	
Wildlife DT habitat (Y/N): yes, unlikely Animals Seen: TV, LT Hawk		
Photograph Descriptions: i) From & toward 3) Small wash bel Adjoining Land Use: BLM, YPG	SW looking @ Lover Durry Drom W towards & looking Dupper ow quarry From E looking to 4) Arch granny	
Cultural Resources: Indian Buri	al Earn? Location unknown (Mikehlulker) rumoved Stove Dunn	
Debris/Vehicles/Hazmat dumping indicators: Nove		
Access Road condition (paved/gravel/d	TWO REQUITED, SOLL	
	enfrance to ristrict washed out in a complespots red (5-66)	
X: 722649 E Y: 3685267 N		
C:\Documents and Settings\nheatwol\Local Set Files\Content.IE5\GXMXOD6B\QuarrySiteVis	sitDataForm[2].doc	
Kim Garvey Page	0/22/2003	

HART MINE No. 2 QUARRY



Hart Mine #2 looking west at lower quarry



Hart Mine #2 looking east at upper quarry



Hart Mine #2 looking at small wash to the west and below quarry



Hart Mine #2 Arch near quarry site

Quarry Name: La Paz East	Surveyor(s): Nick Heatwole + Herry Date: 8/25/05
Quarry Ownership:	
ROW Ownership:	Time (Start and End): 1040 - 1054
State: AZ	Weather/Temp:
	100°F Clear Skies, Wind 5+Omph from
Vegetation	
In disturbed area: Crosote 410%	cover (a few plants, 45)
Surrounding quarry: Cressote Palo Va	de Ironwood, Britlebush, Ocotillo, Saguoro
Along ROVV.	
Habitat Associations: Desert Scrub	(Cox 4. 1
Invasives present:	((resole, from wood, rate Verde)
Middles processing None	
104 Needed (VN)	
Overs Dans Wash runs along	South Edge of Quarry (approx 40'wide, variable depth 1-
DOWN STATE OF THE	depth 1-
ROW (MN): road in crosses multiple	small washes.
Wildlife	×
DT habitat (N): (ow likely hood	
Animals Seen: none	
1: 1	in the angle of the trush
Photograph Descriptions: Weston S	looking N' Quarry 2) view from 5 look W towards wayne
¥ View of was	h looking t
Adjoining Land Use: BUM Coff road to	
Cultural Resources: none seen	
18 14 CONTROL OF THE	g .
Debris/Vehicles/Hazmat dumping indic	ators: 1,55 gallon drum in wash adjacent to Ruarrics)
quarry (between E+W O	Ruarcies)
Access Road condition (paved/gravel/g	ti-t/AMD and quality):
Access Noda condition (pareargiarene	locked gate into Quarry
Notes	Tocked gate into Quarry
Notes:	7
×- 738805	
1- 3727859	*
C:\Documents and Settings\nheatwol\Local Set	ttings\Temporary Internet
Files\Content.IE5\GXMXOD6B\QuarrySiteVis	
Kim Garvey Page	1 8/22/2005

LA PAZ EAST QUARRY



La Paz East Quarry looking north at quarry



La Paz East Quarry looking west towards wash with rusted 55 gallon drum



La Paz East Quarry looking east towards wash and Right of Way

Quarry Name: 1 a Paz West

Quarry Ownership:

ROW Ownership:

State: AZ

Surveyor(s): Nick Heatwole & Harvey Croutch

Date: 8/25/05

Time (Start and End): 1055 - 1115

Weather/Temp:

Weather/Temp:

Wegetation

In disturbed area: nore (limited area of disturbance)

Surrounding quarry: (reosote, Palo Verde, Ironwood, Brittlebush, Ocotillo, Saguoro

Along ROW:

Habitat Associations: Desert Sorub (Creosote, Palo Verde, Ironwood)

Invasives present: none

404 Needed (VIN) Quarry lies adjacent to a wash that runs E>V (wood tos)
Quarry (VIN): 7

Mildlife
DT habitat (PN): Low likely hood
Animals Seen: Desert I guara

Photograph Descriptions: Wiew of quarry from 5 looking N 2) view of wash trend looking West

Driew of wash looking E towards E Quarry

Adianing Land Use:

Adjoining Land Use: BLM (of road traik)
Cultural Resources: none evident

Debris/Vehicles/Hazmat dumping indicators: I tire on a rim, otherwise nane

Access Road condition (paved/gravel/dirt/4WD and quality):

dirt, Zwd, good

Notes: X-738534 & Y-3727904 N

 $\label{local-content} C: \Documents and Settings\neatwol\Local Settings\Temporary Internet Files\Content.IE5\GXMXOD6B\QuarrySiteVisitDataForm[2].doc Kim Garvey Page 1$

LA PAZ WEST QUARRY



La Paz West Quarry looking north at quarry



La Paz West Quarry looking west at wash and Right of Wayt



La Paz West Quarry looking east towards wash and La Paz East Quarry site

Surveyor(s): Nick Heatwole Quarry Name: Laguna East Date: 08/18/05 Quarry Ownership: Time (Start and End): 0845 -**ROW Ownership:** Weather/Temp: \$90°F Clear Skies, Slight Breeze & 5 mph High Temp Expected: 107°F State: Arizona Vegetation In disturbed area: None / Isolated Comerging Salt Cedar
Surrounding quarry: Destillo, Cressete / Riparion Along ROW: Along S. None / To N Habitat Associations: Desert scrub Crossote Ocotillo, / Liparian Salt Ledar / Arrow weed Invasives present: 404 Needed (Y/N) √ Quarry (Y/N): N ROW (Y/N): N Wildlife DT habitat (P/N): Isu likely hood Animals Seen: Molo, WWD ... **Photograph Descriptions:** Adjoining Land Use: Bettyskitchen, Mittrylake Cultural Resources: None Apparent Debris/Vehicles/Hazmat dumping indicators: None Access Road condition (paved/gravel/dirt/4WD and quality): Gravel, 2 nd Accessible Notes:

8/17/2005

F:\User\7200\PROJECTS_04\Quarries\Site_Visits\Quarry Site Visit Data Form.doc

Kim Garvey

LAGUNA DAM QUARRY

NO PHOTOS AVAILABLE

Quarry Name: Palo Verde Quarry Ownership: ROW Ownership: State: CA Surveyor(s): Niele Heatwole Affarveyliaetch Date: 8/25/05 Time (Start and End): 1422 - 14-49 Weather/Temp:
Vegetation In disturbed area: (reasote, atriplex 4/0% cover Surrounding quarry: Salt Ceolar, know weld, ktriplex, Brittlebuch, (reasote Habitat Associations: Riparian upland Invasives present: Salt Cedar 404 Needed (YIN) Quarry (YIN): No vashes on mountain ROW (YIN):
Wildlife DT habitat (PN): low likely hood Animals Seen: none
Photograph Descriptions: i) panoramic of Quarry from E edge Starting NW moving dangulest forwards South side 5) view looking E@ river valley Adjoining Land Use: River Argently to East, Agriculture Cultural Resources: none evident
Debris/Vehicles/Hazmat dumping indicators: NTML
Access Road condition (paved/gravel/dirt/4WD and quality):
Notes: Start 2wd; good; gate @entrance (un lacked) Y= 3691097 N
C:\Documents and Settings\nheatwol\Local Settings\Temporary Internet Files\Content.IE5\GXMXOD6B\QuarrySiteVisitDataForm[2].doc Kim Garvey Page 1 8/22/2005

PALO VERDE QUARRY



Palo Verde Quarry looking northwest



Palo Verde Quarry looking north



Palo Verde Quarry looking west



Palo Verde Quarry looking south



Palo Verde Quarry looking east towards Colorado River

PAYMASTER QUARRY (PROPOSED)

NO ACCESS TO SITE FOUND AND NO PHOTOS AVAILABLE

Quarry Name: Quien Sabe	Surveyor(s): Nich Heatwole & Haney Crouke	
Quarry Ownership:	Date: 8/25/05	
ROW Ownership:	Time (Start and End): 0901- 2923	
State: CA	Weather/Temp:	
	2 95°F, Mostly Clear Skies, Wind from NE	
Vegetation	5-10mpl	
In disturbed area: no disturban	(2	
Surrounding quarry: (reosate brittle	hud annual answer forts	
Along ROW: as RDW (in 1996)	but, annual grassest forbs h Palo Verde, Iron wood, Smokedree, Britlebash, creosole)	
Habitat Associations: Desert Scrub	of 140 verde, "on butter, smake tree, bringing (recore)	
Invasives present: none		
404 Needed (YN) Duarry has Si	d ·	
Questi (VIN):	nall runs+ washes	
Quarry (1714).	to come through a major wash-	
ROVV (TIN). LOW WITH NAVE I	o come tritoge a region wash	
Milalies 1		
DT habitat (8/N): low likely hood		
Di habitat (1)/N): 1000 11100 9	P. Glad to N	
Animals Seene T, Mollo, Barn Out in	big was a 10 to	
-12410 Photo D	f Potential Quarry Area from N looking SSE	
3754870 N	f Area to N of potential site looking NNW	
Adjoining Land Use: 1, 3) There is	Livea to IV of potential site looking 10 1000	
10.1		
Cultural Resources: none wident		
	t hm0 d	
Debris/Vehicles/Hazmat dumping indi	cators: /w/ (e	
	did AND and mulitaly	
Access Road condition (paved/gravel/	dirutivo and quanty).	
	twd, cross country	
Notes:		
- No Buarry Proseno	t @ site of given coordinates so to estimate location of potential guar,	
- used back augs	c + actimate pration of potential guarr	
wed pest gras	3 % estimate totalist of	
C:\Documents and Settings\nheatwol\Local Settings\Temporary Internet		
Files\Content.IE5\GXMXOD6B\QuarrySiteV	isitDataForm[2].doc	
Kim Garvey Page		

QUIEN SABE QUARRY SITE (PROPOSED)



Quien Sabe Quarry (proposed site) looking south southeast



Quien Sabe Quarry (proposed site) looking south



Quien Sabe Quarry (proposed site) looking north northwest

Surveyor(s): Nick Heatwole + Harrey Croutch Quarry Name: Ripley 8/25/05 Date: Quarry Ownership: Time (Start and End): 1317 - 1343 **ROW Ownership:** Weather/Temp: ~105°, Most Clear Skies, Wind 5-10 mph State: (A Vegetation In disturbed area: Cressote 40% cover Surrounding quarry: Crecsote, PaloVarde, Ironwood, Britle bush Along ROW: Habitat Associations: 1 reasota Palo Verde/ Ironwood Invasives present: nove 404 Needed (YIN) - 5 mall wash running & W > E along Southern edge of Quarry Quarry (YIN): Small wash running N-) along & side of Quarry ROW (GIN): rowtiple wash outs from rains along ROW. E side of award Wildlife DT habitat (IN): low likely hood Animals Seen: none Photograph Descriptions: i-3 Panoramic of Quarry from Slooking NNW starting from W>E

4) East Edge wash looking south 5) Sedge wash looking E from start/wedge Adjoining Land Use: 7 Cultural Resources: none seen Debris/Vehicles/Hazmat dumping indicators: fires dumped/left equarry site Access Road condition (paved/gravel/dirt/4WD and quality): washed out grave road; 4md; X-706079 & -vosh along 5 approx 4'duep, 15-20'across X-3709640 N -wash along & approx 2-3'deep, 10-15'across

C:\Documents and Settings\nheatwol\Local Settings\Temporary Internet Files\Content.IE5\GXMXOD6B\QuarrySiteVisitDataForm[2].doc Kim Garvey Page 1

RIPLEY QUARRY



Ripley Quarry west side



Ripley Quarry north side



Ripley Quarry east side with debris





Ripley Quarry wash on south edge of quarry site, looking east from start of west edge

Surveyor(s): Nich Heatwole + Harrey Crontch Quarry Name: Section 7 Date: 8/24/05 Quarry Ownership: BOR Time (Start and End): 1025 1050 **ROW Ownership:** Weather/Temp: State: ~ 95°F, Sunny, Winds from 5 5+0 pp Vegetation In disturbed area: crosste, brittlebush, small annuals & 30% cover Surrounding quarry: creosote, brittlebush, cholla Along ROW: ressote, brittle bush, choller Habitat Associations: Desert Scrub Invasives present: 404 Needed (Y/N) Quarry (YIN): run off from hillsides turning "life major wight to SE - small wash running N+5 (see photo 3) Wildlife DT habitat (YN): Animals Seen: 1974 Photograph Descriptions: 1) Looking West Quarry
2) looking Set into wash towards Row
100king north
Sivey @ Sec. 7
4 Row (looking SE) Cultural Resources: none EEEM Debris/Vehicles/Hazmat dumping indicators: none aguarry; abondoned vehicle in wash Access Road condition (paved/gravel/dirt/4WD and quality): Yourd or High (learance rough road (through wash)

C:\Documents and Settings\nheatwol\Local Settings\Temporary Internet Files\Content.IE5\GXMXOD6B\QuarrySiteVisitDataForm[2].doc Kim Garvey Page 1

Notes:

SECTION 7 QUARRY



Section 7 looking west at quarry





Section 7 looking north at small wash E of quarry



Section 7 looking southeast at wash and ROwest



Section 7 Quarry Burro bush and others

Quarry Name: Times Gulch

Quarry Ownership:

ROW Ownership:

State: 42

Surveyor(s): Nick Heatwole + Harrey Croutch

Date: 8/24/05 0807 - 0836

Time (Start and End):

Weather/Temp: NTF Mostbyclear, Wind 310 MPH

Vegetation

In disturbed area: hone 8% cover

Surrounding quarry: creasote 1 Britle bush yucce locatillo / (at class

Along ROW: cresset flats

Habitat Associations: Descrt Sumb/High Descrt

Invasives present: none

404 Needed (PIN) Silver Creek Wosh & Times Gulch

Quarry (Y/N):

ROW (DIN): Load in wash downstream from quarry

Wildlife

DT habitat (DN): low likelyhood

Animals Seen: none

Photograph Descriptions: 1 Luarry looking N :) small wash in quarry along read 2) warry + road (Row) w/wash

Adjoining Land Use: BLM7

Cultural Resources: none seen

Debris/Vehicles/Hazmat dumping indicators: Some debris present, history of dumping (been cleaned up)

Access Road condition (paved/gravel/dirt/4WD and quality): gravel zwd god

Notes:

shooters showed up while surveying.

GPS X: T32837 Y: 3819959

C:\Documents and Settings\nheatwol\Local Settings\Temporary Internet Files\Content.IE5\GXMXOD6B\QuarrySiteVisitDataForm[2].doc Page 1 Kim Garvey

TIMES GULCH QUARRY



Times Gulch Quarry looking north towards quarry face



Times Gulch Quarry and wash




Times Gulch wash along Right of Way

	Surveyorist Alick Has	tilal landonth
Quarry Name: Trigo	Surveyor(s): Nick Hea. Date: 9/13/05	THORE + HONGOOMS
Quarry Ownership: OROW Ownership:	Time (Start and End):	12:07-12:35
State: AZ	Weather/Temp: ~90° F,	Char Shuc
Vegetation		
In disturbed area: Creosote, brit	tebush, annuals,	≈ 30% cover
In disturbed area: Creosote, britt Surrounding quarry: Ironwood, Marchalong ROW:	Cresste Palo Vento	Saguaro Ocotilo,
Along ROW:	11	maketra
Habitat Associations: Creosote/Palo	Virde/Iron wood	Diseit Scrub
Invasives present: None	7 11710	2
		3
Quarry (N): Sime Mashes ruining ROW (N): In which work to most small Wildlife	inc into + out of que	arn (see photo 4)
Quarry (Y)N): Sime hagees will		A dicer
ROW (IN): Inuch work to	and illeas tixing,	(A) Wash (1333) rg,
most small	wishes, not dilinesit	id
DT habitat (YN): low likely hood		
DT habitat(YM): low likely hard Animals Seen: none-burro tr	acks present	
		Lade 6 .
Photograph Descriptions:	Quarry from road entrance	+ 1000 (CLS & 1/5
3	· · · · · · · · · · · · · · · · · · ·	W
Adjoining Land Use: RLM/TPL	4) wash running E to W	along N side of Quarry
	15-200	vide 3-5 deep
Cultural Resources: NONE SCENT	s) same as above in	along N side of Quarry wide 3-5 deep sking East) oking West
		8
Debris/Vehicles/Hazmat dumping indica	ators: No 100	S. 1 . 1
Access Road condition (paved/gravel/d need fine Notes: Χ: 734950 ε	i+/4MD and quality): //	faul road
Access Road condition (paved/grave/d	The grant quality. Three	nburg than revers
Notes:	hing t wash crass,	rgs; held 4x4+
X: 734950 ε	n examine jne	gates or fences
Y: 3709113 N		
1. 2101113 IV		
	.' VT	

 $\label{local-content} C:\Documents\ and\ Settings\nheatwol\Local\ Settings\Temporary\ Internet\ Files\Content.IE5\GXMXOD6B\QuarrySiteVisitDataForm[2].doc\ Kim\ Garvey Page\ l$

TRIGO WASH QUARRY



Trigo Wash Quarry looking east towards quarry



Trigo Wash Quarry looking northeast at quarry site



Trigo Wash Quarry looking west towards quarry site



Trigo Wash Quarry looking east at wash running along north side of quarry site



Trigo Wash Quarry looking west at wash running along north side of quarry site

