CDDIS 2001 Global Data Center Report

Carey E. Noll

Terrestrial Information Systems Branch NASA Goddard Space Flight Center, Code 922 Greenbelt, MD 20771

Introduction

The Crustal Dynamics Data Information System (CDDIS) has supported the International GPS Service (IGS) as a global data center since 1992. The CDDIS activities within the IGS during 2001 are summarized below; this report also includes any changes or enhancements made to the CDDIS during the past year. General CDDIS background and system information can be found in the CDDIS data center summary included in the *IGS 1994 Annual Report* (Noll, 1995) as well as the subsequent updates (Noll, 1996, Noll, 1997, Noll, 1998, Noll, 1999, and Noll, 2001).

System Description

The CDDIS archive of IGS data and products are accessible worldwide through anonymous ftp. The CDDIS is located at NASA's Goddard Space Flight Center (GSFC) and is accessible to users 24 hours per day, seven days per week.

Computer Architecture

The CDDIS is operational on a dedicated UNIX server. All GPS data and product files are archived in a single filesystem, accessible through anonymous ftp, and are stored in UNIX compressed format. At present, nearly 100 Gbytes of on-line magnetic disk space is devoted to the storage of daily GPS tracking data and products. GPS data since 1997 and IGS products since 1992 are available on-line.

Archive Content

As a global data center for the IGS, the CDDIS is responsible for archiving and providing access to both GPS data from the global IGS network as well as the products derived from the analyses of these data.

GPS Tracking Data

The GPS user community has access to the on-line and near-line archive of GPS data available through the global archives of the IGS. Operational and regional data centers provide the interface to the network of GPS receivers for the IGS global data centers. Over twenty of these IGS data centers, shown in Table 1 make data available to the CDDIS from selected receivers on a daily (and sometimes hourly) basis. The CDDIS also accesses the archives of the other two IGS global data centers, Scripps Institution of Oceanography (SIO) in La Jolla California and the Institut Géographique National (IGN) in Paris France, to retrieve (or receive) data holdings not

routinely transmitted to the CDDIS by an operational or regional data center. Table 2 lists the data sources and their respective sites that were transferred daily to the CDDIS in 2001. Over 70K station days from 232 distinct GPS receivers were archived at the CDDIS during the past year; a complete list of these sites can be found at URL ftp://cddisa.gsfc.nasa.gov/pub/reports/gpsdata/cddis_summary.2001.

Daily GPS Data Files

Once the daily RINEX data files arrive at the CDDIS, these data are quality-checked, summarized, and archived to public disk areas in daily subdirectories; the summary and inventory information are also loaded into an on-line data base.

The CDDIS daily GPS tracking archive consists of observation (in both "compact" and compressed RINEX format), navigation, and meteorological data, all in compressed (UNIX compression) RINEX format. Furthermore, summaries of the observation files are generated by the UNAVCO quality-checking program TEQC (Estey 1999) and are used for data inventory and quality reporting purposes. During 2001, the CDDIS archived data on a daily basis from an average of 200 stations. In 2001, the CDDIS GPS data archive totaled over 50 Gbytes in volume; this figure represents data from nearly 62K observation days. Of the 170 or more sites archived each day at the CDDIS, not all are of "global" interest; some, such as those in Southern California, are regionally oriented. The CDDIS receives data from these sites as part of its NASA archiving responsibilities.

At this time, the CDDIS on-line archive of daily GPS data contains data from January 1997 through the present. Prior to mid-2001, these data are available in compact RINEX only; later data are archived in both compact RINEX and uncompacted RINEX formats. As the disks supporting this archive fill up, older uncompact RINEX observation data are deleted.

The majority of the data delivered to and archived in the CDDIS during 2001 was available to the user community within six hours after the observation day. Nearly sixty percent of the data from the global sites delivered to the CDDIS were available within three hours of the end of the observation day.

Hourly GPS Data Files

Since 2000, many IGS operational/regional data centers transmit hourly data files to the global data centers. Within minutes of receipt, the files are archived to separate subdirectories (/gps/nrtdata) by day and hour on the CDDIS. These data are retained on-line for three days. After that time, the hourly data files are deleted; the daily file, transmitted through normal channels with a typical delay of one to two hours, will have been received and archived already and thus the hourly data are of little use. Furthermore, to ensure the most rapid delivery of these data to the user community, no validation or checks on data quality are performed. In 2001, approximately sixty percent of these hourly data files were available to the user community within 15 minutes of the end of the hour. GPS sites supplying hourly data to the CDDIS in 2001 are denoted by an * in Table 2; over 100 sites transmitted hourly data files to the global data centers in 2001.

The site-specific ephemeris data files for each hour are decompressed and then appended to a single file that contains the orbit information for all GPS satellites for the day up through that hour. This merged ephemeris data file, named *hourddd0.yyn.Z* (where *ddd* is the day of year and *yy* is the year), is then copied to the daily subdirectory in the hourly filesystem (/gps/nrtdata/yyddd). At the end of the day, this file is copied to the corresponding subdirectory under the daily filesystem (/gps/gpsdata/yyddd/yyn) and renamed to *brdcdd0yyn.Z*. Users can thus download this single daily file instead of all broadcast ephemeris files from the individual stations.

High-Rate GPS Data Files

In May of 2001, the CDDIS began the archive of high-rate (typically one-second) GPS data in support of the IGS Pilot Project for Low Earth Orbiting (LEO) Missions. The data are made available to the CDDIS from four sources, JPL, GFZ, ASI, and GOPE. The RINEX data are archived in files containing fifteen minutes of data using the filenaming convention *ssssdddhmi.yyt.Z* where ssss is the monument name, ddd is the day of year, *h* is the hour (a-z), *mi* is the minute (00, 15, 30, 45), yy is the year, and *t* is the file type (d, m, n). On average during 2001, the CDDIS archived high-rate data from 35 sites totaling approximately 250 Mbytes per day. Table 3 lists the high-rate sites archived at the CDDIS in 2001.

Meteorological Data

The CDDIS currently receives meteorological data from over fifty sites, as noted in Table 2. The meteorological data provided are dry temperature, relative humidity, and barometric pressure at thirty minute sampling intervals. These data are stored on CDDIS with the daily GPS observation and navigation data files in parallel subdirectories.

IGS Products

The seven IGS data analysis centers (ACs) retrieve the GPS tracking data on a daily basis from the global data centers to produce daily orbit and clock products as well as weekly Earth rotation parameters (ERPs) and station position solutions; the seven IGS associate analysis centers (AACs) also retrieve IGS data and products to produce station position solutions. The CDDIS archives the products generated by both types of IGS analysis centers. These files are delivered to the CDDIS by the IGS analysis centers to individual user accounts, copied to the central disk archive, and made available in compressed format on the CDDIS by automated routines that execute several times per day. The IGS Analysis Coordinator then accesses the CDDIS (or one of the other global analysis centers) on a regular basis to retrieve these products and derive the combined IGS orbits, clock corrections, and Earth rotation parameters as well as to generate reports on data quality and statistics on product comparisons. The CDDIS currently provides on-line access through anonymous ftp or the web to all IGS products generated since the start of the IGS Test Campaign in June 1992.

Regional Network Associate Analysis Centers (RNAACs) routinely generate station position solutions for regional networks in Software INdependent EXchange (SINEX) format. The three

Global Network AACs (GNAACs) perform a comparison of these files and submit the resulting SINEX files to the CDDIS. The GNAACs also access the SINEX files from the IGS ACs and RNAACs and produced comparison and combined, polyhedron station position solutions. The CDDIS provides "short-SINEX" files, designated with an .ssc extension, for all AC and AAC SINEX files. These files contain the site information from the SINEX file but no matrices. All RNAAC solution files are also stored in the weekly IGS product subdirectories. The official IGS combined weekly SINEX solutions and cumulative combined SINEX solutions generated by the IGS Reference Frame Coordinator are also available in the weekly IGS product subdirectories.

Both the rapid (designated IGR) and the predicted orbit, clock and ERP (designated IGP) combined products generated by the IGS Analysis Coordinator continued to be available through 2001. Furthermore, a new product, the IGS ultra-rapid combination (designated IGU) were made available twice daily. The IGS global data centers, including the CDDIS, download the rapid, predicted, and ultra-rapid products from the Analysis Coordinator and made them available in a timely fashion to ensure their usefulness to the user community.

The CDDIS also continued to archive combined troposphere estimates in directories by GPS week (i.e., /gps/products/wwww/trop, where wwww is the GPS week number). Global ionosphere maps of total electron content (TEC) from the IONEX AACs were also archived in subdirectories by day of year (i.e., /gps/products/ionex/yyyy where yyyy is the four-digit year). The CDDIS archived products generated by the individual analysis centers contributing to the IGS LEO Pilot Project (LEO-PP). Thirteen AACs have thus far submitted products for review by the LEO-PP analysis coordinator; these files are archived in subdirectories by AAC within filesystem /gps/products/leopp.

Supporting Information

Daily status files of GPS data holdings, reflecting timeliness of the data delivered as well as statistics on number of data points, cycle slips, and multipath continue to be generated by the CDDIS. By accessing these files, the user community can receive a quick look at a day's data availability and quality by viewing a single file. The daily status files are available through the web at URL ftp://cddisa.gsfc.nasa.gov/pub/reports/gpsstatus/. The daily status files are also archived in the daily GPS data directories.

Ancillary information to aid in the use of GPS data and products are also accessible through the CDDIS. Weekly and yearly summaries of IGS tracking data archived at the CDDIS are generated on a routine basis and distributed to the IGS user community through IGS Report mailings. These summaries are accessible through the web at URL ftp://cddisa.gsfc.nasa.gov/pub/reports/gpsdata. The CDDIS also maintains an archive of and indices to IGS Mail, Report, and Network messages.

GLONASS Data and Products

During 2001, the CDDIS continued as a global data center for GLONASS data and products in support of the IGLOS-PP Call for Participation issued in 2000. The CDDIS archived GLONASS data from over fifty sites totaling nearly 12K station days of data; the data centers and sites active during 2001 are shown in Table 4. GLONASS products from four analysis

centers (BKG, CODE, ESA, and MCC) as well as the Analysis Coordinator (at the Technical University of Vienna) were also made available to the public. GLONASS data and products are accessible via anonymous ftp in the filesystem /igex. Through 2001, the CDDIS continued to archive both GLONASS data and products in a filesystem separate from IGS data and products.

System Usage

Figures 1 through 3 summarize the monthly usage of the CDDIS for the retrieval of GPS and GLONASS data and products for 2001. Figure 1 illustrates the amount of GPS and GLONASS data retrieved by the user community during 2001, categorized by satellite (GPS or GLONASS) and type (daily, hourly, high-rate). Nearly 25 million files were transferred in 2001, with an average of over two million files per month. Furthermore, nearly 16K GPS product files were retrieved each month from the CDDIS; less than 100 GLONASS product files were retrieved each month. Figures 2 and 3 illustrate the profile of users accessing the CDDIS IGS archive during 2001. Most accesses were through network gateways, which did not yield sufficient information about the user. Figure 3 displays the usage information by geographic region; the majority of CDDIS users are from hosts in North America.

Publications

The CDDIS staff attended several conferences during 2001 and presented papers on or conducted demos of their activities within the IGS, including:

- "2000 IGS Data Center Reports" (Carey Noll) for 2000 IGS Annual Report (submitted in 2001, to be published in 2002)
- "CDDIS 2000 Global Data Center Report" (Carey Noll) for 2000 IGS Technical Report (submitted in 2001, to be published in 2002)
- "The Crustal Dynamics Data Information System CDDIS -- NASA's Space Geodesy Data Archive at Science Data Centers Symposium, Pasadena, CA, March 2001
- CDDIS Support of the LEO Pilot Project at IGS LEO Pilot Project Planning Meeting, Potsdam, Germany, February 2001

Electronic versions of these and other publications can be accessed through the CDDIS on-line documentation page on the web at URL http://cddisa.gsfc.nasa.gov/reports.html.

Future Plans

Computer System Enhancements

The AlphaServer 4000 computer supporting the CDDIS has been operational for over four years. Additional RAID disk space may be procured in 2002, as well as a dedicated tape backup system. Purchase of a LINUX-based server will also be investigated.

Changes in the Data Archive

In late 2000, the International GLONASS Pilot Project (IGLOS-PP) steering committee recommended the incorporation of GLONASS data into the IGS data stream. Plans are to complete this transition in mid-2002.

The CDDIS proposed to serve as a data center supporting the IGS Pilot Project for Low Earth Orbiting (LEO) Missions in 2000. The CDDIS has already begun archiving high-rate data in support of the pilot project; in 2002, the CDDIS will archive space-borne GPS receiver data from selected missions (e.g., SAC-C and CHAMP).

Contact Information

To obtain more information about the CDDIS IGS archive of data and products, contact:

Ms. Carey E. Noll Phone: (301) 614-6542 Manager, CDDIS Fax: (301) 614-5970

Code 920.1 E-mail: Carey.Noll@gsfc.nasa.gov

NASA GSFC WWW: http://cddisa.gsfc.nasa.gov/cddis welcome.html

Greenbelt, MD 20771 http://cddis.nasa.gov

Acknowledgments

The author would once again like to thank members of the CDDIS staff, Dr. Maurice Dube, Ms. Ruth Kennard, and Ms. Laurie Batchelor (from Raytheon Information Technology and Scientific Services, RITSS). The successful participation of the CDDIS in many international programs can be directly attributed to their continued consistent, professional and timely support of its daily operations.

References

Estey, L. "TEQC Summary" in IGS Network Systems Workshop Proceedings. March 1999.

Noll, C. E. "CDDIS Global Data Center Report" in IGS 1994 Annual Report. September 1995.

Noll, C. E. "CDDIS Global Data Center Report" in IGS 1995 Annual Report. September 1996.

Noll, C. E. "CDDIS Global Data Center Report" in IGS 1996 Annual Report. November 1997.

Noll, C. E. "CDDIS Global Data Center Report" in IGS 1997 Technical Report. October 1998.

Noll, C. E. "CDDIS Global Data Center Report" in *IGS 1998 Technical Report*. November 1999.

Noll, C. E. "CDDIS Global Data Center Report" in *IGS 1999 Technical Report*. November, 2000.

Noll, C. E. "CDDIS Global Data Center Report" in IGS 2000 Technical Report. 2002.

Table 1: Data centers delivering data to the CDDIS in 2001

ASI	Italian Space Agency in Matera, Italy
AUSLIG	Australian Survey and Land Information Group in Belconnen, Australia
AWI	Alfred Wegener Institute for Polar and Marine Research in Bremerhaven, Germany
BKG	Bundesamt für Kartographie und Geodäsie in Frankfurt, Germany
CASM	Chinese Academy of Surveying and Mapping in Beijing, China
CNES	Centre National d'Etudes Spatiales in Toulouse, France
CRL	Communications Research Laboratory in Tokyo, Japan
CSIR	Council for Scientific and Industrial Research in Pretoria, South Africa
DGFI	Deutsches Geodätisches ForschungsInstitut in Munich, Germany
DLR	Deutsches Zentrum fuer Luft und Raumfahrt in Neustrelitz, Germany
DNR	Department of Natural Resources in Queensland, Australia
ENRI	Electronic Navigation Research Institute in Tokyo, Japan
ESOC	European Space Operations Centre in Darmstadt, Germany
GFZ	GeoforschungsZentrum in Potsdam, Germany
GOP	Geodetic Observatory Pecny in Ondrejov, Czech Republic
GSI	Geographical Survey Institute in Tsukuba, Japan
IMVP	Institute of Metrology for Time and Space in Mendeleevo, Russia
JPL	Jet Propulsion Laboratory in Pasadena, California
KAO	Korean Astronomy Observatory in Taejeon, Korea
NGI	National Geography Institute in Suwon
NIMA	National Imagery and Mapping Agencyin St. Louis, Missouri
NOAA/GL	NOAA's Geosciences Laboratory Operational Data Center (GODC) in Rockville, Maryland
NPL	National Physical Laboratory in Teddington, United Kingdom
NRCan	Natural Resources of Canada in Ottawa, Canada
NSTFL	National Standard Time and Frequency Laboratory in Taoyuan, Taiwan
PGC	Pacific Geoscience Centre, NRCan in Sidney, Canada
PGF	Pacific GPS Facility in Honolulu, Hawaii
RDAAC	Regional GPS Data Acquisition and Analysis Center on Northern Eurasia in Moscow, Russia
UNAVCO	University NAVSTAR Consortium in Boulder, Colorado
UNB	University of New Brunswick in Fredericton, Canada
USGS	United States Geological Survey in Reston, Virginia

Table 2: Sources of GPS data transferred to the CDDIS in 2001

Source				Sit	tes				No. Sites
AUSLIG	ALIC	CAS1	CEDU MAC1*	COCO*	DARW STR 1 *	DAV1*	HOB2*	JAB1	16
AWI	KARR* GOUG	LAE1* VESL	MAC1*	MAW1	STR1*	TID1	TOW2*	YAR2*	2
		HOFN*m	NDI D	NIVOL	ODID	DOL II	SULP ^m	TUDI	
BKG	EBRE UZHL	WTZT	NPLD YEBE*	NVSK	ORID	POLV	SULP	TUBI	11
CASM	BJFS ^m								1
CNES	GRAS	HARB*	KERG*	NKLG*	THTI*	TLSE			6
CRL	KGN0 ^m	KGNI	KSMV						3
DGFI	BRAZ								1
ESA	KIRU*	KOUR*	MALI*	MAS1*	PERT*	VILL*			6
GFZ	KIT3 ^m URUM ^m	KSTU* ZWEN* ^m	LPGS	OBER/2*	POTS*m	RIOG*	ULAB	UNSA*	10
GSI	SYOG	TSKB							2
IGN	ANKR	BOR1*	BRUS*m	(EBRE)	GLSV	(GRAS)	GRAZ***	(HARB)	27
	HERS*m	(HOFN*m)	IRKT	JOZE	(KERG)	(KIRU)	(KIT3)	KOSG	(40)
	(KSTU)	LHASm	(LPGS)	(MAS1)	MATE*m	MDVÓ	METS ^m	NICO	()
	NOUM	NTUS	NYA1	NYAL	OHIG	ONSA*	(POTS)	REYK*m	
	(THTI)	TRO1	TROM	WSRT	WTZR*m	ZECK	ZIMM*m	(ZWEN ^m)	
JPL	AOA1*	AREQ*	ASC1	AUCK*m	BREW*	CASA	CHAT* m	CIC1*	52
	CORD*	CRO1*	DGAR	EISL*	FAIR*m	GALA*	GODE*	GOL2*	
	GOLD*	GUAM*	HARV*	HRAO∗ ^m	IISC*	JPLM∗ ^m	KELY*	KOKB∗ ^m	
	KRAK	KWJ1*	MAD2*	MADR*	MBAR*™	MCM4*	MDO1*m	MKEA*	
	MSKU*	NLIB*	NSSP*	PIE1*	PIMO*	POL2	QUIN*	RBAY*	
	SANT*	SELE	SEY1	SHAO	SIMO*	SUTH*	THU1*	TID2*	
	TIDB*	USUD*	XIAN	YAR1					
KAO	DAEJ								1
NGI	SUWN					,,	,,		1
NIMA	BAHR ^m								1
NOAA/GL	AMC2	$AOML^{m}$	ASPA*	BARB	BARH* ^m	BRMU	EPRT*	ESTI*	23
	FORT	FREE	GUAT*	HNPT	JAMA	(KELY)	MANA*	SLOR*	(24)
	SOL1 ^m	SSIA*	TEG1*	TEGU*	USNA	USNOm	WES2 ^m	WUHN ^m	
NRCan	(ALBH ^m)	ALGO∗ ^m	CAGS	CHUR∗ ^m	(CHWK)	(DRAO*)	(DUBO)	(FLIN)	12
	(HOLB)	HOLM	INVK	(NANO)	NRC1*m	NRC2*	PRDS*m	RESO	(23)
	SCH2*m	STJO***	(UCLU)	(WHIT ^m)	(WILL)	(WSLR)	YELL***		
NSTFL	TWTF**								1
PGC	ALBH* ^m WHIT* ^m	CHWK WILL	DRAO*** WSLR	DUBO	FLIN	HOLB	NANO	UCLU*	11
PGF	CFAG	FALE	HILO	HNLC	KOUC	LHUE	MALD	MANZ	12
TGF	MAUI*	PARC	SUVA	VALP			WIALD		12
RDAAC	ARTU	BILI	MAG0 ^m	MOBN	NRIL"	PETP ^m	TIXI	YAKT ^m	10
GT C	YAKZ	YSSK ^m		D.E.cm		1.60.77	DE 74	DI	
SIO	AMMN <i>RABT</i>	BAKO RAMO	DRAG SIO3 ^m	INEG ^m VNDP ^m	KODK	MONP	PIN1	PVE3	12
UNAVCO	CHUM	KAYT	KAZA	KUNM	(NSSP)	PODG	(POL2)	RIOP	9
UNAVCO	(SELE)	SUMK	TALA	TVST	(TAPPE)	1 ODG	(1 OL2)	KIOF	(12)
USGS	AMUN	PALM	11 ML/A	1 4 9 1					2
Totals:	7 11VIOIN	I / ILIVI			A 1 11 CT	G 14 6	24.1.	nters during	

Totals:

232 daily GPS sites from 24 data centers during 2001 108 hourly GPS sites during 20011

Sites in () indicate backup delivery route Notes:

Sites in *italics* indicate sites new to the CDDIS in 2001

^{*} Indicates site also providing hourly data to the CDDIS in 2001

m Indicates site providing meteorological data to the CDDIS in 2001

Hourly GPS data also available from: CAGL, HFLK, MEDI, PENC, SFER, SCUB, UPAD

Table 3: Sources of GPS high-rate data transferred to the CDDIS in 2001

Source	Sites								No. Sites
ASI	MATE								1
GOP	GOPE								1
GFZ	BAN2	JOGJ	KSTU	LPGM	MIZU	NYA2	OBEM	OUS2	13
	POTM	SUTM	TASH	ULAB	ZWEN				
JPL	BREW	CORD	CRO1	FAIR	GALA	GODF	GOLD	GUAM	25
	HRAO	IISC	KELY	KOKB	MADR	MBAR	MCMZ	MKEA	
	MOBN	MSKU	NRIL	OKC2	PIMO	SANT	TIDB	USUD	
	YAKT								
Totals:	50 high-rate sites from 4 data centers during 20								g 2001

Table 4: Sources of GLONASS data transferred to the CDDIS in 2001

Source	Sites								No. Sites
AUSLIG	DARR	DAVR	LINR	STR2	YARR				5
BKG	BOGI*	BORG	BRUG	DLFT	DREJ*	GJOV*	GOPE*	GRAB	33
	HELJ*	HERP	HUEG	KR0G	$LEIJ^*$	LHAZ	MAT1	METZ	
	MR6G	MTBG	OHIZ	OS0G	REYZ	SP0G/T0*	THU2	TIGZ	
	TITZ*	UNFE*	VS0G	VSLD	WROC*	$WTZJ^*$	WTZZ*	ZIMJ	
	ZIMZ								
CSIR	CSIR								1
DLR	NTZ1*								1
DNR	SUNM								1
ENRI	MTKA								1
GSFC	GODZ								1
D. Hogarth	DWH1 m								1
IGN	BIPD	REUN							2
IMVP	IRKJ	KHAJ	MDVJ	NOVJ					4
NPL	NPLF								1
UNB	UNB1*								1
USGS	CRAR								1
Totals:	53 daily GPS+GLONASS sites from 15 data centers during 2001 15 hourly GPS+GLONASS sites during 2001								

Notes:

Sites in *italics* indicate sites new to the CDDIS in 2001 ^m Indicates site providing meteorological data to the CDDIS in 2001 * Indicates site also providing hourly data to the CDDIS in 2001

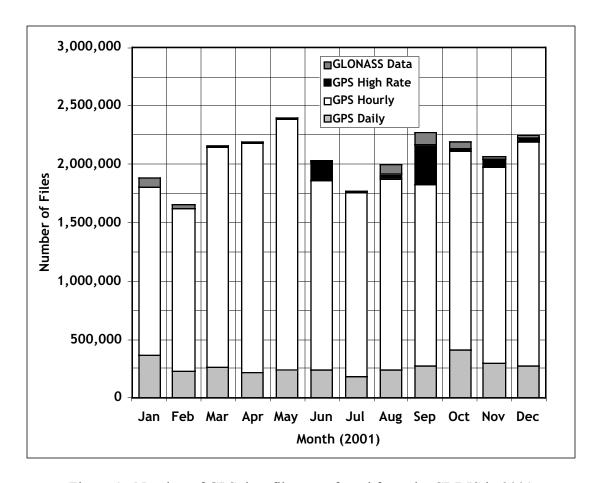


Figure 1: Number of GPS data files transferred from the CDDIS in 2001

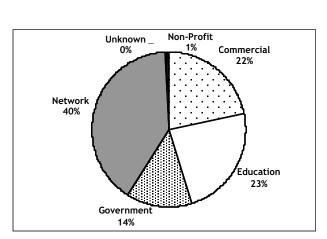


Figure 2: Distribution of IGS users of the CDDIS in 2001

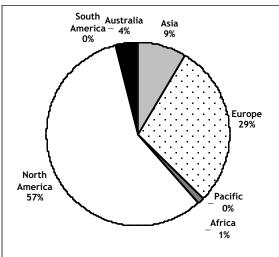


Figure 3: Geographic distribution of IGS users of the CDDIS in 2001