
Weather-(Climate?) Data Assimilation ...can we get there from here?



"Sky and Water I", M.C. Escher

Ron Gelaro et al.

NASA Global Modeling and Assimilation Office

MAP Meeting 7-9 March 2007

Data Assimilation Systems at the GMAO ...not quite seamless

□ Atmosphere:

Variational (3D-, 4D-VAR); GEOS-5/GSI, 0.5^o resolution; 6-hr assimilation window

Ocean:

Ensemble Kalman Filter (EnKF); Poseidon, 0.67^ox0.33^o resol; 5-day assimilation window

Atmos-Ocean Coupled:

Optimal Interpolation (OI); GEOS-5/Poseidon, 2.0°/0.67°x0.33° 5-day assimilation window

Land Surface:


EnKF; Catchment Model, O(10¹) members, 0.5^o resolution; 3-hr assimilation window



WCRP-123

The World Climate Research Programme Strategic Framework 2005-2015

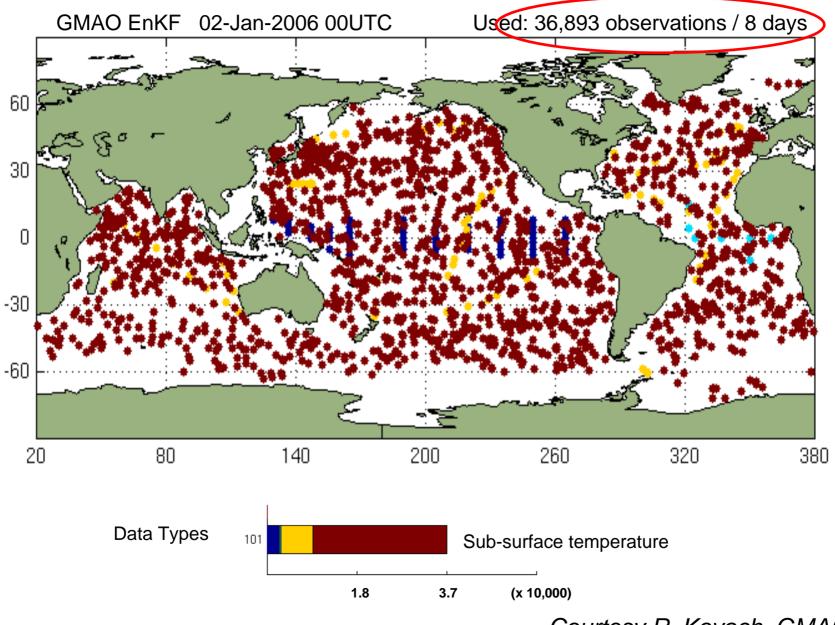
Coordinated Observation and Prediction of the Earth System (COPES)



WCRP "Seamless prediction"

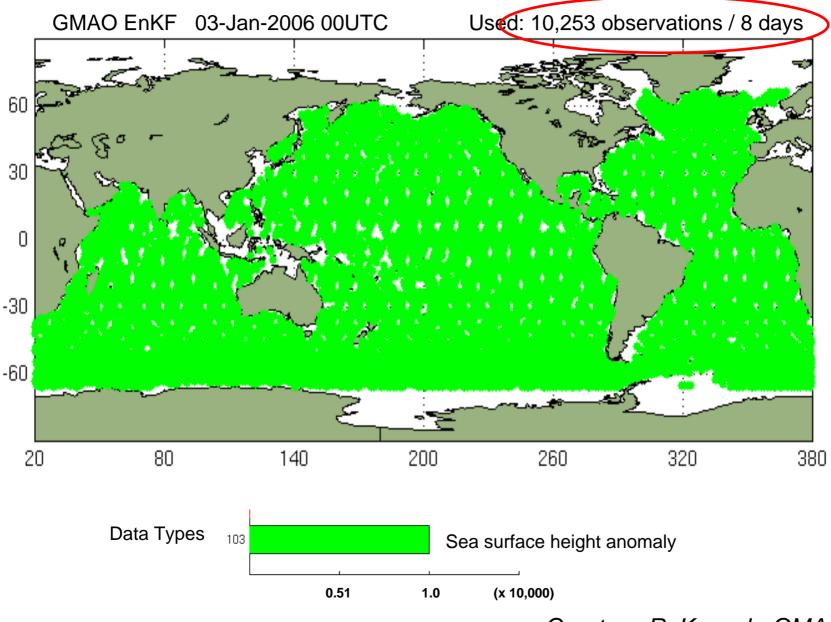
...climate models are being run with the highest possible resolutions, resolutions that were employed in the best weather forecast models only a few years ago. There is also increasing emphasis on traceability, the ability to relate the structure, parameterizations and performance of models used on different timescales. Even though the prediction problem itself is seamless, the best practical approach to it may be described as unified: models aimed at different time-scales and phenomena may have large commonality but place emphasis on different aspects of the system.

The oceanic observing system...temp



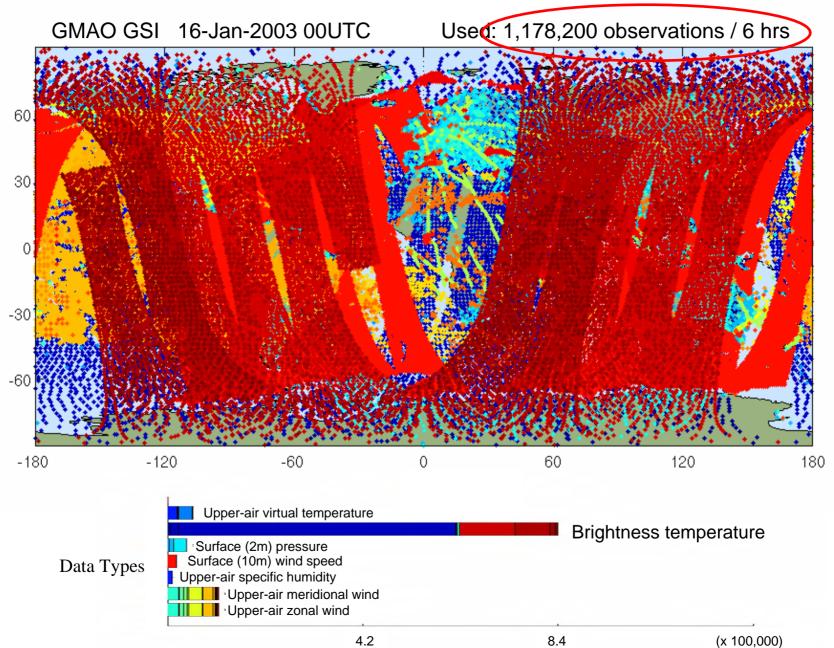
Courtesy R. Kovach, GMAO

The oceanic observing system...sea surface height



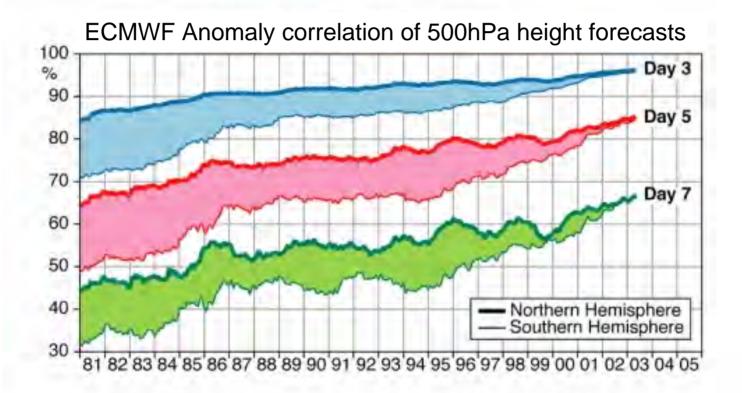
Courtesy R. Kovach, GMAO

The atmospheric observing system



Data Assimilation for Weather

Forecasts have improved substantially over the last decade due to better models, analysis techniques and observations \Rightarrow satellite data



Graphic courtesy ECMWF

Data Assimilation for Weather

Involves life-cycles of well-characterized waves in the initial conditions

Quasi-linearity exploited with great success: incremental variational formulations, adjoint tools, EnKF (some flavors)

Clouds, other moist processes accounted for crudely or ignored

Assume that errors are random and normally distributed, even though not necessarily true (largest biases removed/reduced, but others ignored)

Model error largely ignored up to now: this is slowly changing, but cost is high and knowledge of required error covariance lacking

Consistency/balance between physical quantities...not so much

□ Forecast viewed as an "amplifier" of analysis error (quality)

Data Assimilation Beyond Weather

Interaction between waves and mean flow becomes important, consistency between small and large, fast and slow scales of motion required \Rightarrow e.g., residual circulation

□ Improved estimates of waves in terms of prognostic variables does not necessarily lead to improved physical consistency:

Link to general circulation is through dissipation of waves

Link includes gravity waves (mostly filtered in NWP)

□ Insertion of information from observations may introduce inconsistencies that are a significant part of the budget

Clouds-precipitation, other physical processes become critical part of balance at longer time scales

□ Breakdown of usual assumptions re: Gaussian, uncorrelated errors may become problematic ... affect means?

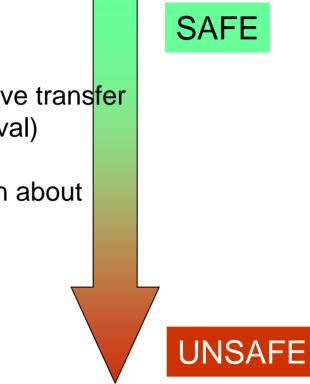
Accounting for model error likely to be critical

Adapted from Rood 2006, EGU Vienna

What are the applications we seek to address?

...and what is the level of confidence in our analyses?

- Short-term forecasting
- Observing system monitoring
- Mapping
- Better information for calculation of radiative transfer
- Better information for data use (and retrieval)
- Benefits from multivariate analysis
 - One observed variable has information about another observed variable
- Model and observation evaluation
- Estimates of unobserved quantities
- Unified data sets
- Estimates of budgets terms / transport
- Trends

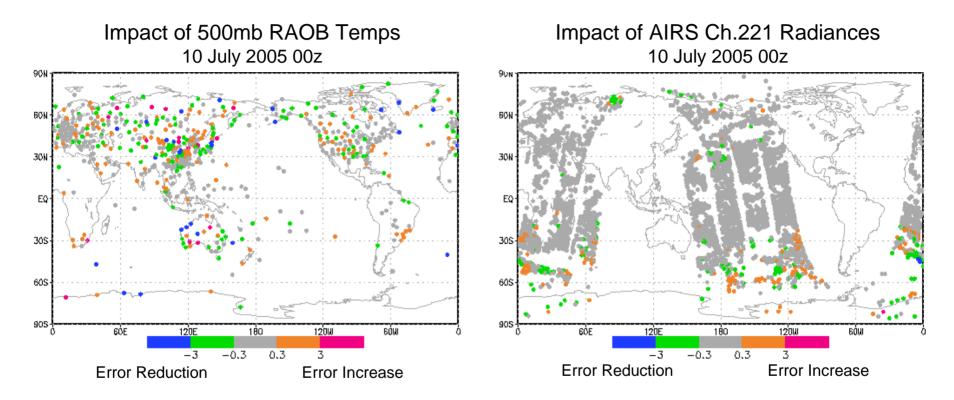


Some things we have learned from the use of observations in GEOS-5...

...does any of it help us with weather↔climate?

Observation Impact on GEOS-5 24h Forecast Error

GEOS-5 Adjoint Data Assimilation System



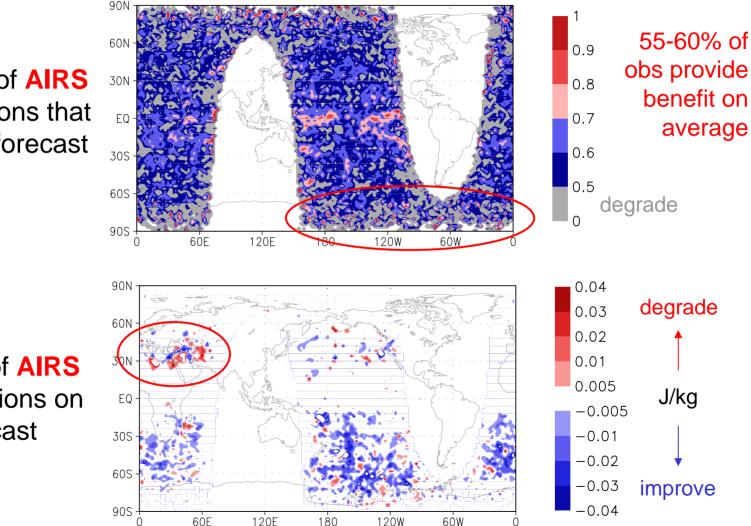
- Observations that reduced the 24h forecast error
- Observations that increased the 24h forecast error
- Observations that had small impact on 24h forecast error

...a lot of the observations degrade the forecast (analysis)

Gelaro and Zhu, GMAO

Larger samples show regional patterns...processes?

July 2005 00z Totals



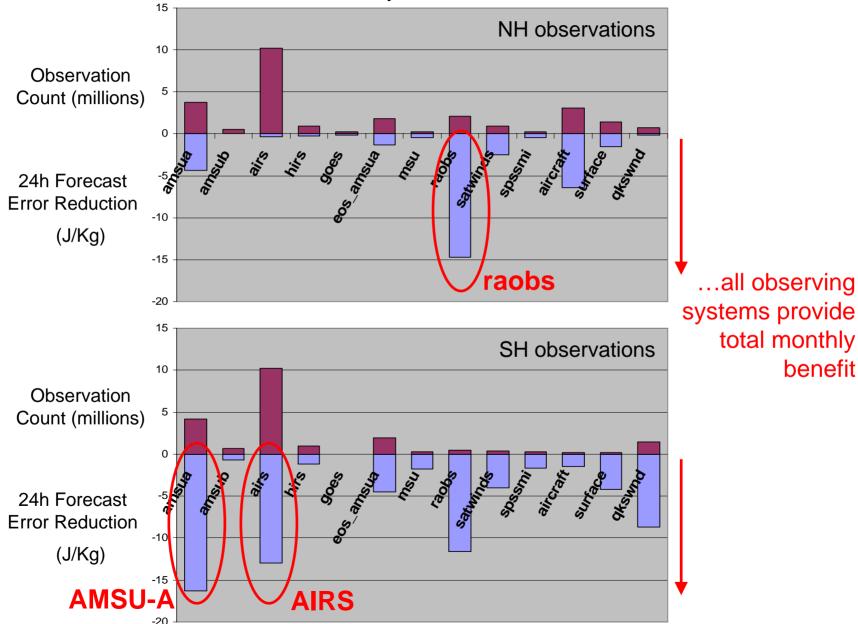
GEOS-5 Adjoint Data Assimilation System

Fraction of **AIRS** observations that improve forecast

Impact of AIRS observations on forecast

Impacts of various observing systems

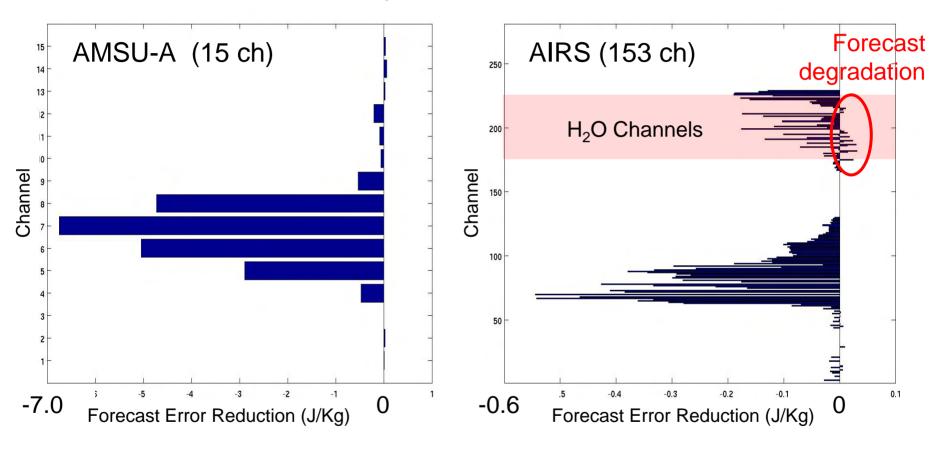
July 2005 Totals



Impacts of hyper-spectral observing systems

GEOS-5 Adjoint Data Assimilation System

July 2005 00z Totals

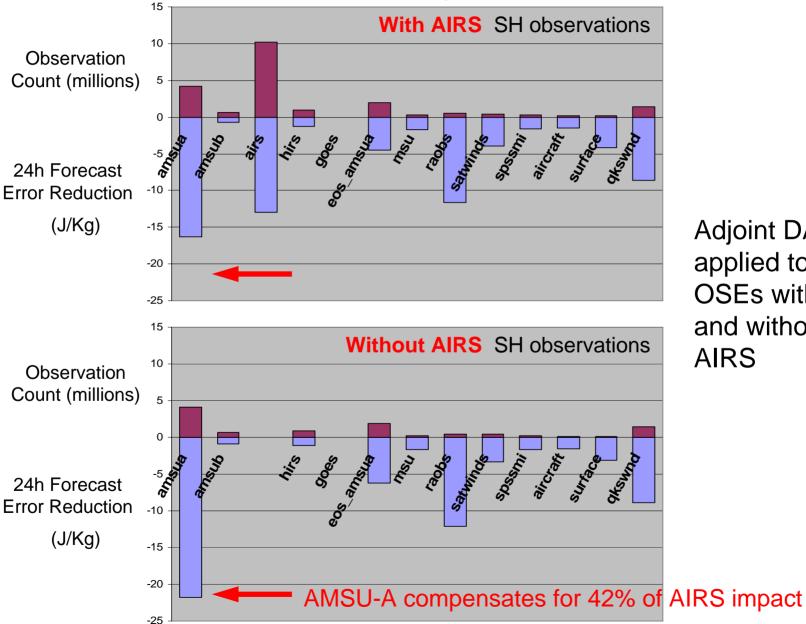


...a significant fraction of AIRS water vapor channels currently degrade the 24h forecast in GEOS-5...

Gelaro and Zhu, GMAO

Data Redundancy...how much is too much?

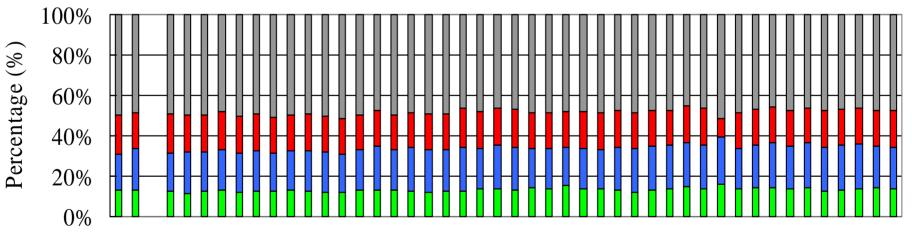
GEOS-5 July 2005



Adjoint DAS applied to **OSEs** with and without AIRS

Limited use of AIRS radiances due to clouds

- Currently, only clear AIRS channels are used in most data assimilation systems.
- Direct use of cloudy data is currently prohibited by immense computational expense of infrared cloudy radiative transfer calculation
- Roughly13% of AIRS FOVs are clear, and another 21% can be cloud-cleared successfully,....and the rest?



Global AIRS FOV Statistics

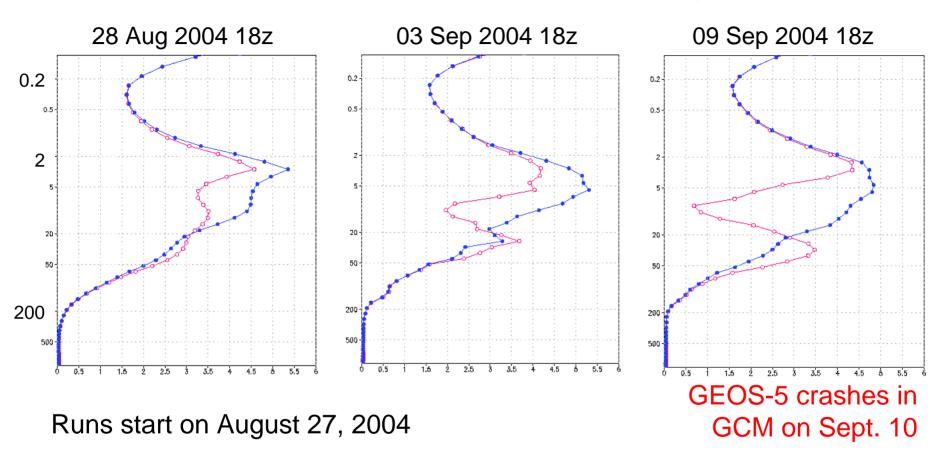
01-01-2004 to 02-15-2004

□ Clear □ Cloud-Cleared □ CC Failed □ Overcast

Assimilation of clouds and precipitation: Evolution and challenges

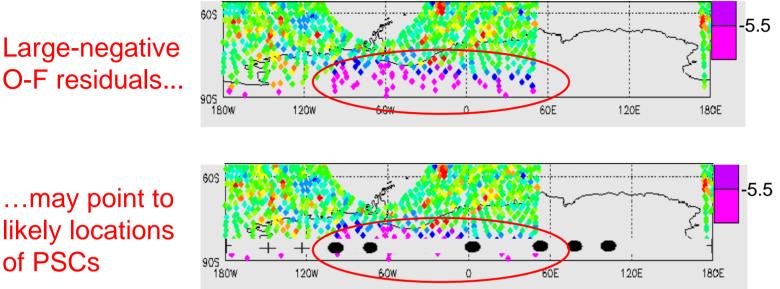
- Currently, the assimilation of satellite information involves approximately only 20% of the globe (ECMWF, 2003)
- The ability of atmospheric models to describe clouds and precipitation is slowly improving
- Several satellite observing systems already launched, with other(s) to follow (GPM)
- Issues:
 - Non-smooth processes
 - Representativeness errors
 - Predictability of cloudy-rainy systems
 - Radiative transfer and background error modeling

AIRS and Polar Ozone (Polar Night)



- Ozone profiles at South Pole
- 152 AIRS channels used: No ozone channels (1003-1285)
- Red other AIRS channels impact ozone
- Blue impact of AIRS on ozone turned off

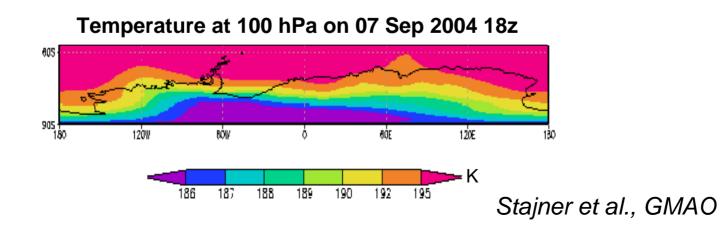
AIRS O-F residuals in channel 191 (6.79µm, Water Vapor) 08 Sep 2004 00z



Large-negative O-F residuals...

of PSCs

POAM observations: + no thick PSCs, • thick PSCs



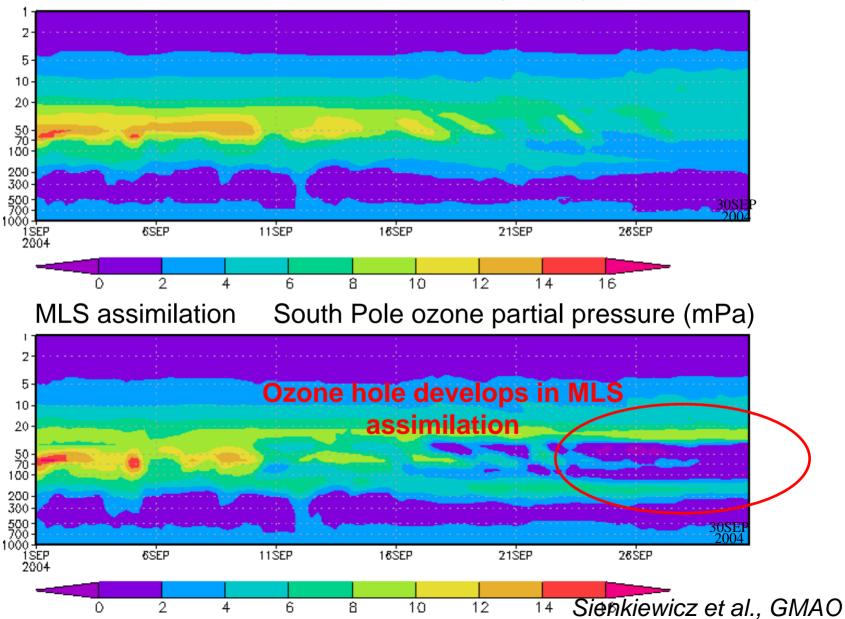
General satellite data assimilation: Evolution and challenges

- Active technologies (lidars, radars) will provide detailed vertical information on hydrometeors (CloudSat, GPM), aerosols (Calipso), wind (ADM-AEOLUS) that data assimilation schemes should exploit
- Limb sounding techniques (MLS) raise new challenges for data assimilation. These should also contribute to improved vertical resolution of temperature, moisture, ozone
- Satellite data will become increasingly important for:
 - Land data assimilation
 - surface type, soil moisture...MODIS, AMSR, MSG, SMOS
 - Ocean data assimilation

SST, sea state, salinity, gravity, ocean color...TOPEX, JASON(2), ERS, SMOS...

Assimilation of MLS Retrieved Ozone in GEOS-5

SBUV assimilation South Pole ozone partial pressure (mPa)



Some Weather↔Climate Data Assimilation Research Topics?

- Improved representation of moist physics and gravity waves
- □ Assimilation of cloud information (cloudy radiances)
- Inclusion of physical balances and constraints more appropriate for "climate" applications
- □ Improved radiative transfer/parameterizations over land and ice
- □ Need for stochastic physics / ensembles of analyses
- Inclusion of model error: weak constraint formulations, possibly over "long-windows"...20-30 days or longer?
- □ Assimilation system design modifications to mitigate shocks and improve/preserve propagation of information through the system
- □ Application/extension of NWP-derived diagnostic tools to other temporal and spatial scales. ...slow components?