# **Grand Bay National Wildlife Refuge**

# Comprehensive Conservation Plan





## U.S. Department of the Interior Fish and Wildlife Service Southeast Region

September 2008

Submitted by:	VACANT	Date:	
	Refuge Manager Grand Bay NWR		
Concur:	Lloyd Culp, Project Leader Gulf Coast NWR Complex	Daie:	4/19/08
Concur:	Elizabeth Souheaver, Refuge Supervisor Southeast Region	Date:	8/21/08
Concur;	Jan Andrew, Regional Chief Southeast Region	Date:	8-26-04
Approved by:	SIGNA  Sam Hamilton, Regional Director Southeast Region	Date:	8-22-08

# COMPREHENSIVE CONSERVATION PLAN GRAND BAY NATIONAL WILDLIFE REFUGE

Jackson County, Mississippi and Mobile County, Alabama

U.S. Department of the Interior Fish and Wildlife Service

Southeast Region Atlanta, Georgia

September 2008

## **TABLE OF CONTENTS**

## **COMPREHENSIVE CONSERVATION PLAN**

I. E	BACKGROUND	1
	Introduction	1
	Purpose and Need for the Plan	1
	Fish and Wildlife Service	
	National Wildlife Refuge System	
	Legal and Policy Context	
	Legal Mandates, Administrative and Policy Guidelines, and Other Considerations	
	Biological Integrity, Diversity, and Environmental Health Policy	
	National and International Conservation Plans and Initiatives	
	Relationship to State Wildlife Agencies	
II F	REFUGE OVERVIEW	q
••••		
	Introduction	
	Refuge History and Purpose	
	Special Designations	
	Grand Bay National Estuarine Research ReserveGrand Bay Bioreserve	
	Coastal Reserves Program	
	Ecosystem Context	
	Central Gulf Coast Ecosystem Plan	
	Regional Conservation Plans and Initiatives	
	Ecological Threats and Problems	
	Habitat Loss and Fragmentation	
	Alterations to Hydrology	
	Proliferation of Invasive Aquatic Plants and Animals	19
	Hurricane Katrina	
	Physical Resources	20
	Climate	20
	Geology and Topography	
	Soils	
	Hydrology	
	Air Quality	
	Water Quality and Quantity	
	Biological Resources	
	Habitat	
	Wildlife	
	Cultural Resources	
	Socioeconomic Environment	
	Refuge Administration and Management	
	Land Protection and Conservation	
	Visitor Services	
	Personnel, Operations and Maintenance	39

III. PLAN DEVELOPMENT	41
Public Involvement and the Planning Process	
Summary of Issues, Concerns, and Opportunities	
Fish and Wildlife Populations and Habitat Management	
Resource Protection	
Visitor Services	
Refuge Administration	
Wilderness Review	44
IV. MANAGEMENT DIRECTION	45
Introduction	
Vision	
Goals, Objectives, and Strategies	
Fish and Wildlife Populations and Habitat Management	
Resource Protection Visitor Services	
Refuge Administration	
Reluge Administration	00
V. PLAN IMPLEMENTATION	67
Introduction	67
Proposed Projects	
Fish And Wildlife Populations and Habitat Management	
Resource Protection	69
Visitor Services	
Funding and Personnel	
Partnership and Volunteer Opportunities	
Step-down Management Plans	
Monitoring and Adaptive Management	
Plan Review and Revision	75
APPENDICES	
APPENDIX I. GLOSSARY	77
APPENDIX II. REFERENCES AND LITERATURE CITED	87
APPENDIX III. RELEVANT LEGAL MANDATES	91
APPENDIX IV. PUBLIC INVOLVEMENT	105
Summary Of Public Scoping Comments	105
draft plan comments and service response	
APPENDIX V. COMPATIBILITY DETERMINATIONS	
Grand Bay National Wildlife Refuge Compatibility Determinations	107
APPENDIX VI. INTRA-SERVICE SECTION 7 BIOLOGICAL EVALUATION	129

APPENDIX VII. WILDERNESS REVIEW	133
APPENDIX VIII. REFUGE BIOTA	135
APPENDIX IX. BUDGET REQUESTS	145
Refuge Operating Needs System (RONS)	145
APPENDIX X. LIST OF PREPARERS	147
APPEND XI. FINDING OF NO SIGNIFICANT IMPACT	149
Alternative A: Current Management (No Action)	
Alternative C: Optimize Wildlife and Habitat Management (Preferred Action)	151
Alternative D: Optimize Visitor Services	152

Table of Contents iii

## **LIST OF FIGURES**

Figure 1.	Vicinity map of Grand Bay NWR	10
	Acquisition boundary of Grand Bay NWR	
•	Grand Bay National Estuarine Research Reserve	
Figure 4.	Fish and Wildlife Service-designated ecosystems in the conterminous U.S.	
	The Central Gulf Coast Ecosystem is #29	15
Figure 5.	Vegetation communities at Grand Bay NWR (based on National Wetlands Inventory)	25
Figure 6.	Current staffing chart, Grand Bay NWR	73
Figure 7.	Proposed staffing chart, Grand Bay NWR	73

## **LIST OF TABLES**

Table 1.	Amphibians and reptiles at Grand Bay NWR	30
	Summary of projects with their associated costs and staffing needs	
	Additional personnel identified to implement the CCP for Grand Bay NWR	
	Refuge step-down management plans related to the goals and objectives of the CCP	

#### **COMPREHENSIVE CONSERVATION PLAN**

# I. Background

#### INTRODUCTION

The U.S. Fish and Wildlife Service (Service) has developed this Comprehensive Conservation Plan (CCP) for Grand Bay National Wildlife Refuge (Grand Bay NWR) to guide management actions and direction over the next 15 years. Fish and wildlife conservation will receive first priority in refuge management; wildlife-dependent recreation will be allowed and encouraged as long as it is compatible with, and does not detract from, the mission of the refuge or the purposes for which it was established.

A planning team developed a range of alternatives that best met the goals and objectives of the refuge and that could be implemented within the 15-year planning period. This CCP describes the Service's plan of action. The CCP was made available to state and federal government agencies, conservation partners, and the general public for review and comment. Comments from each entity were considered in the development of this CCP.

#### PURPOSE AND NEED FOR THE PLAN

The purpose of the CCP is to develop a plan of action that best achieves the refuge purpose; attains the vision and goals developed; contributes to the National Wildlife Refuge System mission; addresses key problems, issues, and relevant mandates; and is consistent with sound principles of fish and wildlife management.

Specifically, the CCP is needed to:

- Provide a clear statement of the refuge's management direction;
- Provide refuge neighbors, visitors, and government officials with an understanding of the Service's management actions on and around the refuge;
- Ensure that the Service's management actions, including land protection and recreation/education programs, are consistent with the mandates of the National Wildlife Refuge System; and
- Provide a basis for development of the refuge's budget requests for operations, maintenance, and capital improvement needs.

#### FISH AND WILDLIFE SERVICE

The Service traces its roots to 1871 and the establishment of the Commission of Fisheries involved with research and fish culture. The once-independent commission was renamed the Bureau of Fisheries and placed in the Department of Commerce and Labor in 1903.

The Service also traces its roots to 1886 with the establishment of a Division of Economic Ornithology and Mammalogy in the Department of Agriculture. Research on the relationship of birds and animals to agriculture shifted to delineation of the range of plants and animals, thus, the name was changed to the Division of the Biological Survey in 1896.

The Department of Commerce, Bureau of Fisheries, was combined with the Department of Agriculture, Bureau of Biological Survey, on June 30, 1940, and transferred to the Department of the Interior as the Fish and Wildlife Service. The name was changed to the Bureau of Sport Fisheries and Wildlife in 1956, and finally to the Fish and Wildlife Service in 1974.

The Service is responsible for conserving, enhancing, and protecting fish and wildlife and their habitats for the continuing benefit of people through federal programs relating to wild birds, endangered species, certain marine mammals, inland sport fisheries, and specific fishery and wildlife research activities (142 DM 1.1).

As part of its mission, the Service manages more than 540 national wildlife refuges covering over 95 million acres. These areas comprise the National Wildlife Refuge System, the world's largest collection of lands set aside specifically for fish and wildlife. The majority of these lands, 77 million acres, is in Alaska. The remaining acres are spread across the other 49 states and several United States territories. In addition to refuges, the Service manages thousands of small wetlands, national fish hatcheries, 64 fishery resource offices, and 78 ecological services field stations. The Service enforces federal wildlife laws, administers the Endangered Species Act, manages migratory bird populations, restores nationally significant fisheries, conserves and restores wildlife habitat, and helps foreign governments with their conservation efforts. It also oversees the Federal Aid program that distributes hundreds of millions of dollars in excise taxes on fishing and hunting equipment to state fish and wildlife agencies.

#### NATIONAL WILDLIFE REFUGE SYSTEM

The mission of the National Wildlife Refuge System, as defined by the National Wildlife Refuge System Improvement Act of 1997, is:

"... to administer a national network of lands and waters for the conservation, management, and where appropriate, restoration of the fish, wildlife and plant resources and their habitats within the United States for the benefit of present and future generations of Americans."

The National Wildlife Refuge System Improvement Act of 1997 (Improvement Act) established, for the first time, a clear legislative mission of wildlife conservation for the National Wildlife Refuge System (Refuge System). Actions were initiated in 1997 to comply with the direction of this new legislation, including an effort to complete CCPs for all refuges. These CCPs, which are completed with full public involvement, help guide the management of refuges by establishing natural resources and recreation/education programs. Consistent with the Improvement Act, approved CCPs will serve as the guidelines for refuge management for the next 15 years. The Improvement Act states that each refuge shall be managed to:

- Fulfill the mission of the Refuge System;
- Fulfill the individual purposes of each refuge;
- Consider the needs of fish and wildlife first;
- Fulfill the requirement of developing a CCP for each unit of the Refuge System, and fully involve the public in the preparation of these plans;
- Maintain the biological integrity, diversity, and environmental health of the Refuge System;
- Recognize that wildlife-dependent recreation activities including hunting, fishing, wildlife observation, wildlife photography, and environmental education and interpretation are legitimate and priority public uses; and
- Retain the authority of refuge managers to determine compatible public uses.

The following describes a few examples of the Service's national network of conservation lands. Pelican Island National Wildlife Refuge, the first refuge, was established in 1903 for the protection of colonial nesting birds in Florida, such as the snowy egret and the brown pelican. Western refuges were established for American bison (1906), elk (1912), prong-horned antelope (1931), and desert bighorn sheep (1936) after overhunting, competition with cattle, and natural disasters decimated the once-abundant herds. The drought conditions of the Dust Bowl during the 1930s severely depleted breeding populations of ducks and geese. Refuges established during the Great Depression focused on waterfowl production areas, i.e., protection of prairie wetlands in America's heartland. The emphasis on waterfowl continues today but also includes protection of wintering habitat in response to a dramatic loss of bottomland hardwoods. By 1973, the Service began to focus on establishing refuges for endangered species.

Approximately 38 million people visited national wildlife refuges in 2002, most to observe wildlife in their natural habitats. As the number of visitors grows, there are significant economic benefits to local communities. In 2001, 82 million people 16 years and older either fished, hunted, or observed wildlife, generating \$108 billion. In a study completed in 2002 on 15 refuges, visitation had grown 36 percent in 7 years. At the same time, the number of jobs generated in surrounding communities grew to 120 per refuge, up from 87 jobs in 1995, pouring more than \$2.2 million into local economies. The 15 refuges in the study were Chincoteague (Virginia); National Elk (Wyoming); Crab Orchard (Illinois); Eufaula (Alabama); Charles M. Russell (Montana); Umatilla (Oregon); Quivira (Kansas); Mattamuskeet (North Carolina); Upper Souris (North Dakota); San Francisco Bay (California); Laguna Atacosa (Texas); Horicon (Wisconsin); Las Vegas (Nevada); Tule Lake (California); and Tensas River (Louisiana), the same refuges that were identified for the 1995 study. Other findings also validate the belief that communities near refuges benefit economically. Expenditures on food, lodging, and transportation grew to \$6.8 million per refuge, up 31 percent from \$5.2 million in 1995. For each federal dollar spent on the Refuge System, the surrounding communities benefited with \$4.43 in recreation expenditures and \$1.42 in job-related income (Caudill and Laughland 2003).

Volunteers continue to be a major contributor to the success of the Refuge System. In 2002, volunteers contributed more than 1.5 million hours on refuges nationwide, a service valued at more than \$22 million.

The wildlife and habitat vision for national wildlife refuges stresses that wildlife comes first; that ecosystems, biodiversity, and wilderness are vital concepts in refuge management; that refuges must be healthy and growth must be strategic; and that the Refuge System serves as a model for habitat management with broad participation from others.

The Improvement Act stipulates that CCPs be prepared in consultation with adjoining federal, state, and private landowners and that the Service develop and implement a process to ensure an opportunity for active public involvement in their preparation and revision (every 15 years).

All lands of the Refuge System will be managed in accordance with an approved CCP that will guide management decisions and set forth strategies for achieving refuge unit purposes. The CCP will be consistent with sound resource management principles, practices, and legal mandates, including Service compatibility standards, policies, guidelines, and planning documents (602 FW 1.1).

#### **LEGAL AND POLICY CONTEXT**

LEGAL MANDATES, ADMINISTRATIVE AND POLICY GUIDELINES, AND OTHER CONSIDERATIONS

Administration of national wildlife refuges is guided by the mission and goals of the Refuge System, congressional legislation, presidential executive orders, and international treaties. Policies for

management options of refuges are further refined by administrative guidelines established by the Secretary of the Interior and by policy guidelines established by the Director of the Fish and Wildlife Service. Please refer to Appendix III for a complete list of the relevant legal mandates.

Treaties, laws, administrative guidelines, and policy guidelines assist the refuge manager in making decisions pertaining to soil, water, air, flora, fauna, and other natural resources; historical and cultural resources; research and recreation on refuge lands; and provide a framework for cooperation between Grand Bay NWR and other partners, such as the Grand Bay National Estuarine Research Reserve; the Mississippi Department of Wildlife, Fisheries, and Parks; the Mississippi Department of Marine Resources; Mississippi State University; the Alabama Department of Conservation and Natural Resources; and private landowners.

Lands within the Refuge System are closed to public use unless specifically and legally opened. No refuge use may be allowed unless it is determined to be compatible. A compatible use is a use that, in the sound professional judgment of the refuge manager, will not materially interfere with or detract from the fulfillment of the mission of the Refuge System or the purposes of the refuge. All programs and uses must be evaluated based on mandates set forth in the Improvement Act. These mandates are as follows:

- Contribute to ecosystem goals, as well as refuge purposes and goals;
- Conserve, manage, and restore fish, wildlife, and plant resources and their habitats;
- Monitor the trends of fish, wildlife, and plants;
- Manage and ensure appropriate visitor uses as those uses benefit the conservation of fish and wildlife resources and contribute to the enjoyment of the public; and
- Ensure that visitor activities are compatible with refuge purposes.

The Improvement Act further identifies six priority wildlife-dependent recreational uses: hunting, fishing, wildlife observation, wildlife photography, and environmental education and interpretation. As priority public uses of the Refuge System, they receive priority consideration over other public uses in planning and management.

#### BIOLOGICAL INTEGRITY. DIVERSITY, AND ENVIRONMENTAL HEALTH POLICY

The Improvement Act directs the Service to ensure that the biological integrity, diversity, and environmental health of refuges are maintained for the benefit of present and future generations of Americans. This policy is an additional directive for refuge managers to follow while achieving the purposes of the refuge and the mission of the Refuge System. It provides for the consideration and protection of the broad spectrum of fish, wildlife, and habitat resources found on the refuges and their associated ecosystems. When evaluating the appropriate management direction for refuges, refuge managers are required to use sound professional judgment to determine the refuges' contribution to biological integrity, diversity, and environmental health at multiple landscape scales. Sound professional judgment incorporates field experience, knowledge of refuge resources, the refuge's role within an ecosystem, applicable laws, and best available science, including consultation with others both inside and outside the Service.

#### NATIONAL AND INTERNATIONAL CONSERVATION PLANS AND INITIATIVES

Multiple partnerships have been developed among government and private entities to address the environmental problems affecting regions. There is a large amount of conservation and protection information that defines the role of the refuge at the local, national, international, and ecosystem

levels. Conservation initiatives include broad-scale planning and cooperation between affected parties to address declining trends of natural, physical, social, and economic environments. The conservation guidance described below, along with issues, problems and trends, was reviewed and integrated where appropriate into this CCP.

This CCP supports, among others, the Partners in Flight Plan; the North American Waterfowl Management Plan; the Western Hemisphere Shorebird Reserve Network; and the National Wetlands Priority Conservation Plan.

#### **North American Bird Conservation Initiative**

Started in 1999, the North American Bird Conservation Initiative (NABCI) is a coalition of government agencies, private organizations, academic institutions, and private industry leaders in the United States, Canada, and Mexico working to ensure the long-term health of North America's native bird populations by fostering an integrated approach to bird conservation to benefit all birds in all habitats. The four international and national bird initiatives include the North American Waterfowl Management Plan, Partners in Flight, Waterbird Conservation for the Americas, and the U.S. Shorebird Conservation Plan.

#### **North American Waterfowl Management Plan**

The North American Waterfowl Management Plan (NAWMP) is an international action plan to conserve migratory birds throughout the continent. The plan's goal is to return waterfowl populations to their 1970s levels by conserving wetland and upland habitats. Canada and the United States signed the plan in 1986 in reaction to critically low numbers of waterfowl. Mexico joined in 1994, making it a truly continental effort. The plan is a partnership of federal, provincial, state, and municipal governments, nongovernmental organizations, private companies, and many individuals, all working towards achieving better wetland habitat for the benefit of migratory birds, other wetland-associated species and people. Plan projects are international in scope, but implemented at regional levels. These projects contribute to the protection of habitat and wildlife species across the North American landscape.

#### Partners in Flight Bird Conservation Plan

Managed as part of the Partners in Flight Plan, the East Gulf Coastal Plain physiographic area represents a scientifically based land bird conservation planning effort that ensures long-term maintenance of healthy populations of native land birds, primarily nongame land birds. Nongame land birds have been vastly under-represented in conservation efforts, and many are exhibiting significant declines. This plan is voluntary and nonregulatory, and focuses on relatively common species in areas where conservation actions can be most effective, rather than the frequent local emphasis on rare and peripheral populations.

#### U.S. Shorebird Conservation Plan

The U.S. Shorebird Conservation Plan is a partnership effort throughout the United States to ensure that stable and self-sustaining populations of shorebird species are restored and protected. The plan was developed by a wide range of agencies, organizations, and shorebird experts for separate regions of the country, and identifies conservation goals, critical habitat conservation needs, key research needs, and proposed education and outreach programs to increase the awareness of shorebirds and the threats they face.

#### **North American Waterbird Conservation Plan**

The North American Waterbird Conservation Plan provides a framework for the conservation and management of 210 species of waterbirds in 29 nations. Threats to waterbird populations include destruction of inland and coastal wetlands, introduced predators and invasive species, pollutants, mortality from fisheries and industries, disturbance, and conflicts arising from abundant species. Particularly important habitats of the southeast region include pelagic areas, marshes, forested wetlands, and barrier and sea island complexes. Fifteen species of waterbirds are federally listed, including breeding populations of wood storks, Mississippi sandhill cranes, whooping cranes, interior least terns, and Gulf Coast populations of brown pelicans. A key objective of this plan is the standardization of data collection efforts to better recommend effective conservation measures.

#### RELATIONSHIP TO STATE WILDLIFE AGENCIES

A provision of the Improvement Act, and subsequent agency policy, is that the Service shall ensure timely and effective cooperation and collaboration with other state fish and game agencies and tribal governments during the course of acquiring and managing refuges. State wildlife management areas and national wildlife refuges provide the foundation for the protection of species, and contribute to the overall health and sustainment of fish and wildlife species in the states of Mississippi and Alabama.

In Mississippi, two state conservation agencies—the Department of Marine Resources (MDMR) and the Department of Wildlife, Fisheries, and Parks (MDWFP)—regularly partner with the Service in mutual efforts to conserve the state's habitats and wildlife populations.

The Mississippi Legislature created the MDMR (<a href="www.dmr.state.ms.us">www.dmr.state.ms.us</a>) in 1994 as a separate governing agency to enhance, protect, and conserve the state's marine interests. Under the authority of the Commission on Marine Resources, the MDMR manages all marine life, public trust wetlands, adjacent uplands and waterfront areas in Mississippi. It also provides for the balanced commercial, recreational, educational, and economic uses of marine-related resources, consistent with environmental concerns and social changes (MDMR n.d.a). The MDMR and the Commission on Marine Resources play an important role in implementing and administering Mississippi Seafood Laws, the Mississippi Coastal Wetlands Protection Act, the Public Trust Tidelands Act, the Boat and Water Safety Act, the Derelict Vessel Act, the Non-point Source Pollution Act, the Magnuson Act, the Wallop-Breaux Sportfish Restoration Act, and Marine Litter Act, as well as other state and federal mandates (MDMR n.d.b). Among its various responsibilities, the MDMR operates Mississippi's Coastal Preserves Program.

The MDWFP (http://www.mdwfp.com) is charged with enforcement responsibilities for migratory birds and endangered species, as well as managing the state's natural resources. The total area owned or managed by the State of Mississippi in support of wildlife, recreation, and fisheries is 828,408 acres, including 42 wildlife management areas and 29 state parks encompassing 823,297 acres, and 21 lakes totaling 5,111 acres. The MDWFP directs the state's wildlife conservation program and provides public recreation opportunities, including an extensive hunting and fishing program, on several WMAs and parks located near the refuge. Overall, a combined total of nearly 100 wildlife management areas and national wildlife refuge areas provide the foundation for the protection of wildlife species throughout Mississippi, and contribute to the overall health and sustainability of the state's fish and wildlife (Southeastern Outdoors 2004).

The Alabama Department of Conservation and Natural Resources (ADCNR) (<a href="www.dnr.state.al.us">www.dnr.state.al.us</a>) provides management and protection for the state's fish and wildlife resources through conservation enforcement officers in each county statewide and through fisheries and wildlife biologists. The

ADCNR's major goal is to promote stewardship and enjoyment of Alabama's natural resources, both for present and future generations. It is responsible for freshwater fish, wildlife, marine resources, waterway safety, state lands, state parks, and other natural resources. The ADCNR manages 24 state parks, 23 fishing lakes, 3 fish hatcheries, 2 waterfowl refuges, 2 wildlife sanctuaries, 34 wildlife management areas, and a mariculture center. It has responsibility for more than 645,000 acres of trust lands set aside in Alabama for wildlife purposes.

ADCNR's participation and contribution throughout the CCP process provided for ongoing opportunities and open dialogue to improve the ecological sustainment of fish and wildlife in the states of Mississippi and Alabama. An essential part of comprehensive conservation planning is the integration of common mission objectives where appropriate.

# II. Refuge Overview

#### INTRODUCTION

Grand Bay NWR is located in the coastal zone of Jackson County, Mississippi, and Mobile County, Alabama, approximately 10 miles east of Pascagoula, Mississippi, and about 20 miles west of Mobile, Alabama (Figures 1 and 2). It forms part of the Gulf Coast National Wildlife Refuge Complex, which also includes Mississippi Sandhill Crane NWR to the west and Bon Secour NWR to the east.

Habitats encompassed by the refuge include a riverine area on the west side containing a section of the Escatawpa River and a tributary, Black Creek; an area of coastal savanna in the central part of the refuge; and a large gopher tortoise colony at the northeast corner of the refuge.

Grand Bay NWR's cypress-tupelo swamps provide ideal habitat for wood ducks, other migratory birds, and many resident wildlife species, including white-tailed deer and wild turkey. The refuge's salt flats, tidal creeks, and brackish marshes are used extensively by wading birds, shorebirds, and waterfowl, including the mottled duck, a species of concern in both Alabama and Mississippi. About 20 percent of the coastal waterfowl in Alabama and Mississippi winter in this area, the most prevalent species being lesser scaup, redhead, ring-necked duck, mallard, and American wigeon.

Other species that use the refuge's estuarine habitats include bald eagles, peregrine falcons, clapper rails, black rails, Gulf salt marsh water snakes, and Mississippi diamondback terrapins.

The fishery of the Escatawpa River system and its associated sloughs and lakes contain populations of species such as largemouth bass, bream, crappie, and catfish. Public fishing is popular along the river. More than 80 species of fish have been reported from the estuarine habitats of Grand Bay, including species such as Atlantic croaker, spot, menhaden, spotted sea trout, flounder, red drum, oysters, and several species of shrimp (USFWS 2005).

Grand Bay NWR provides a wide variety of habitats for migratory species. The northern portion of the refuge is composed of palustrine forested habitat, with mixed hardwoods and slash/loblolly pine as the most prevalent species types. This habitat supports a broad variety of neotropical migratory birds, as well as several species of waterfowl.

Further south within the refuge, a palustrine emergent ecosystem becomes more common, with increasing shrubs and bottomland hardwood stands. At the true coastal interface, the habitat transitions into a broad floodplain swamp ecosystem. The southernmost portions open to marine intertidal, estuarine subtidal, and estuarine intertidal emergents, and finally to palustrine unconsolidated shore. This portion supports various species of sandpipers, terns, and kites.

Threatened and endangered species that are occur at or may visit this refuge include the threatened gopher tortoise, the endangered red-cockaded woodpecker, and the endangered brown pelican.

Figure 1. Vicinity map of Grand Bay NWR Mobile Co. Mississippi Map Detail National Wildlife Refuge Alabama State Highway - U.S. Highway Mississippi ==== Interstate Wississippi Sound 614 Moss Point 613 • Pascagoula National Wildlife Refuge 63 County Boundary Pascagoula River Gautier City Legend (S) 57 Mississippi Sandhill Crane National Wildlife Refuges Ocean Springs Grand Bay and George Co. Jackson Co. Δ D 15 Harrison Co. Stone Co.

67

0

Grand Bay NWR Acquisition Boundary and NERR Boundary 2 Miles Legend Grand Bay NWR Acquisition Boundary State Line NERR Boundary Overlap

Figure 2. Acquisition boundary of Grand Bay NWR

#### **REFUGE HISTORY AND PURPOSE**

Grand Bay NWR was established in 1992 with an acquisition boundary of 12,100 acres. The main function of the refuge is to protect one of the largest expanses of Gulf Coast savanna remaining in a relatively undisturbed state. In 1997, a 2,700-acre expansion was approved to bring under management a section of the scenic Escatawpa River. In 2003, another expansion was approved to include a string of nearshore barrier islands just to the south of the refuge (660 acres) and a 5-acre tract on the north side of Independence Road, which forms part of the refuge's northern boundary. To date, the Service has acquired approximately 10,188 acres within the acquisition boundary. The refuge was established under the authority of the Emergency Wetlands Resources Act of 1986, which calls for:

"... the conservation of the wetlands of the Nation in order to maintain the public benefits they provide and to help fulfill international obligations contained in various migratory bird treaties and conventions ..." (16 USC 3901 (b), 100 Stat. 3583).

#### SPECIAL DESIGNATIONS

#### GRAND BAY NATIONAL ESTUARINE RESEARCH RESERVE

The Mississippi portion of Grand Bay NWR is part of the 18,400-acre Grand Bay National Estuarine Research Reserve (NERR), which was designated in 1999 (Figure 3). This reserve contains a variety of wetland habitats, both tidal and nontidal, such as pine savannas, salt marshes, salt pannes, bays and bayous, as well as terrestrial habitats that are unique to the coastal zone such as maritime forests.

These habitats support many important species of fish and wildlife. Commercially and recreationally important species of finfish and shellfish such as brown shrimp, speckled trout and oysters are abundant. Sea turtles, bottlenose dolphin and, on occasion, manatees can be found in the deeper waters of the reserve. Many species of carnivorous plants and orchids grow in the higher savanna habitats (GNDNERR 2006).

The Grand Bay NERR is one of 27 designated areas within the National Estuarine Research Reserve System, a network representing different biogeographic regions of the United States that are protected for long-term research, water quality monitoring, education, and coastal stewardship. Established by the Coastal Zone Management Act of 1972, as amended, the National Estuarine Research Reserve System is a partnership program between the National Oceanic and Atmospheric Administration (NOAA) and the coastal states. NOAA provides funding, national guidance and technical assistance. Each reserve is managed on daily basis by a lead state agency or university, with input from local partners (National Estuarine Research Reserve System 2006). The lead state agency for the Grand Bay NERR is the Mississippi Department of Marine Resources.

Other major partners of the Grand Bay NERR include NOAA; the Mississippi Secretary of State's Office; Mississippi State University; The Nature Conservancy; U.S. Fish and Wildlife Service; and the University of Southern Mississippi. Additionally, a Citizens Advisory Committee has been formed to assure that the concerns of local citizens are adequately addressed by the Grand Bay NERR's Management Board.

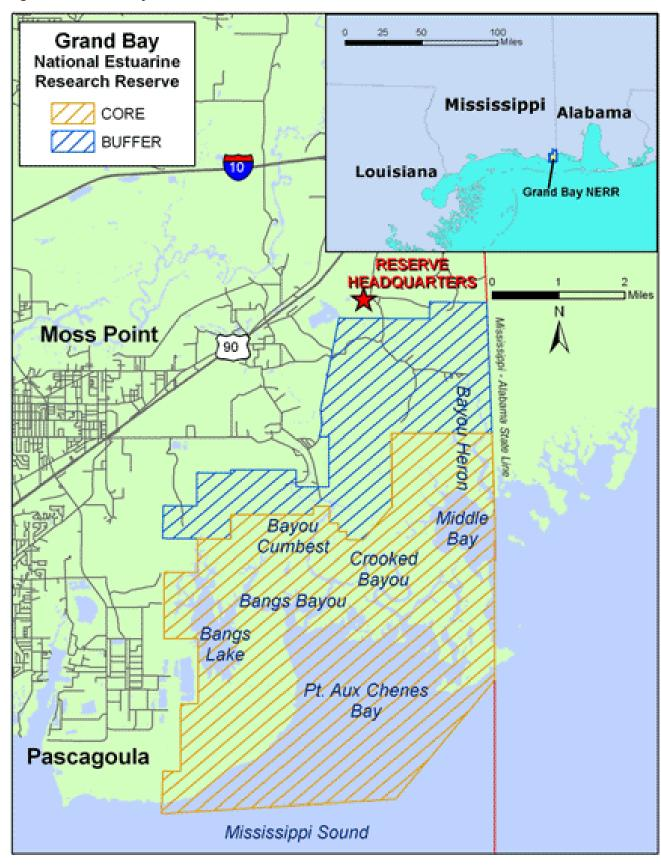


Figure 3. Grand Bay National Estuarine Research Reserve

The Grand Bay NERR carries out a range of research, educational, and stewardship activities, in addition to allowing for recreation. Its research program is conducted by the reserve's research staff and consists of two major components: (1) the System-wide Monitoring Program (SWMP; pronounced "swamp") and (2) the Graduate Research Fellowship Program (GRF). The objective of the SWMP is to track the short-term variability and long-term trends of environmental conditions in coastal ecosystems throughout the United States. The GRF program provides funding for graduate students to conduct targeted research projects of local and national significance to coastal zone management.

The Grand Bay NERR's education program is an integrated program of life-long learning designed to educate a variety of audiences on the importance of wisely caring for estuarine and coastal resources. It includes Coastal Training, Community Education, K-12 and Collegiate programs. The NERR staff passes on information gathered by its scientists and other researchers to audiences through the use of hands-on learning methods, both inside classrooms and out in the field. Whenever possible, the staff uses the reserve's many habitats as "living laboratories" so that audiences can experience the unique biological, geological, historical, and cultural wonders on a first-hand basis.

The stewardship program at Grand Bay NERR includes monitoring, management, and restoration activities. These activities are designed to demonstrate best management practices that other resource professionals, local decision-makers, and the general public can apply in their own communities.

Recreation is permitted year-round on the Grand Bay NERR and includes hunting, fishing, paddling and boating, oystering, birding, wildlife and plant observation, hiking, and nature photography (Grand Bay NEER 2006).

Grand Bay NWR and Grand Bay NERR share office facilities and cooperate on many management activities on the refuge and reserve.

#### GRAND BAY BIORESERVE

The Nature Conservancy (TNC) has designated the Grand Bay Bioreserve in southeastern Mississippi and southern Alabama. This is a spectacular landscape that includes an area of uplands, wetlands, and nearshore coastal waters comprising more than 300 square miles. Within this area, TNC has helped the State of Alabama establish the Forever Wild Grand Bay Nature Preserve (2,800 acres).

#### COASTAL RESERVES PROGRAM

The Mississippi Department of Marine Resources (MDMR) administers the Coastal Preserves Program, which seeks intergovernmental and private cooperation to manage selected high priority sites along the coast. The Grand Bay Savanna is one of these sites.

#### **ECOSYSTEM CONTEXT**

In approaching its mission to conserve wildlife and their habitats throughout the country, the Service has found it useful to divide the country into 53 distinct ecosystems, drawn primarily along watershed boundaries (Figure 4). Grand Bay NWR lies within, and is an active participant of, conservation efforts within the Central Gulf Coast Ecosystem, which spans portions of Mississippi, Alabama, and Georgia. As such, the refuge collaborates in pursuing goals and objectives of the ecosystem as a whole, in addition to working toward achieving goals specific to itself.

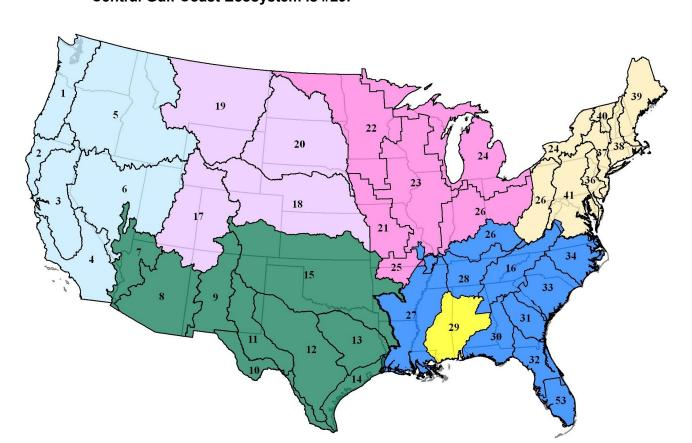


Figure 4. Fish and Wildlife Service-designated ecosystems in the conterminous U.S. The Central Gulf Coast Ecosystem is #29.

Much of the Central Gulf Ecosystem is characterized by flat to rolling topography broken up by numerous streams and river bottoms. Uplands are dominated by pine (longleaf and slash pines in the south, originally) and shortleaf pine mixed with hardwoods in the north. These are fire-maintained systems that give way to loblolly pine and hardwoods in damper areas and to bottomland hardwood forest in extensive lowland drainages. Within its southernmost reaches, the ecosystem encompasses estuaries and coastal waters and includes saline, brackish (mixed saline and fresh) and fresh waters, as well as coastlines and adjacent lands. Coastal dunes, strands, offshore barrier islands, and tidal marsh, in addition to the freshwater wetlands, pine woodlands, and live oak forests, are all interrelated parts of the functioning whole. As such, they each figure as crucial habitat for coastal fish and wildlife. Today, the ecological health of the Central Gulf Coast Ecosystem is significantly degraded in comparison to historical baselines. The refuge is located in the southern portion of the ecosystem.

Sustainable communities and species conservation and recovery require the joint efforts of private landowners and local communities as well as state and federal governments. This synergy of federal, state, tribal, and private organizations working together will ensure that the Service not only protects the more important areas, but also reduces redundancy of effort, allowing precious resources to be directed where they are most needed.

#### CENTRAL GULF COAST ECOSYSTEM PLAN

The restoration, recovery, and protection of pine habitats and associated plant and animal communities are the goals for the Central Gulf Coast Ecosystem Plan. Historically, the longleaf pine community was the predominant vegetative community of the southeastern coastal plain, with roughly 60 percent coverage in upland areas. Currently, most of the remaining longleaf pine and pine savanna habitat is in private ownership. It is highly fragmented and degraded by logging, grazing, intensive site preparation, and fire suppression (USFWS 2003a).

The regional ecosystem priorities for 2003 were extracted from the ecosystem team activity guidances (TAGs), and those that involved the Central Gulf Ecosystem included:

- Waterfowl management and resident and neotropical migratory bird monitoring.
- Control of Invasive/exotic species.
- Outreach and environmental education.
- Significant decline in longleaf pine ecosystem.
- Fish passage.
- Fisheries program support.

Restoring the functions and values of wetlands in the Southeast Region is a top priority. The goal is to prioritize and manage wetlands to most effectively maintain and possibly restore the ecosystem's biological diversity. Some areas are prioritized as focus areas for reforestation.

It is widely recognized, however, that most of the acreage of forested wetlands that have been cleared and converted to other uses in the Central Gulf Coast Ecosystem will not be reforested. Some areas would have lower value for reforestation and so are targeted for intensive management for nonforest-dependent species, such as waterfowl and shorebirds. Through combining efforts, apportioning resources, and focusing available programs, the ecosystem's biological diversity can be improved.

#### **REGIONAL CONSERVATION PLANS AND INITIATIVES**

The State Wildlife Grants (SWG) program began in fiscal year 2002. Under this program, Congress provided an historic opportunity for state fish and wildlife agencies and their partners to design and implement a more comprehensive approach to the conservation of America's wildlife. A requirement of SWG was that each state complete a Comprehensive Wildlife Conservation Strategy (CWCS) by October 1, 2005. Development of the CWCS is intended to identify and focus management on "species in greatest need of conservation." Congress expects SWG funds to be used to manage and conserve declining species and avoid their potential listing under the Endangered Species Act.

In Mississippi, the Mississippi Department of Wildlife, Fisheries and Parks has prepared a CWCS that identifies the state's Species of Greatest Conservation Need (SGCN), classifies and ranks Mississippi wildlife habitats, and identifies threats and conservation actions for species and their habitats (MDWFP 2005). The major habitats identified are dry/mesic upland forests/woodlands; agriculture fields, hay and pasture lands, old fields, prairies, cedar glades and pine plantations; mesic upland forests; bottomland hardwood forests; riverfront forests/herblands/sandbars; wet pine savannas; spring seeps; bogs; inland freshwater marshes; swamp forests; and lacustrine (lentic) communities. Wet pine savannas are one of the major habitat types present at Grand Bay NWR. With regard to this habitat, the Mississippi CWCS indicates that less than five percent of the original acreage of wet pine savanna habitat remains in the Atlantic/Gulf Coastal Plain, making it one of the most endangered ecosystems in the country. Decades of fire suppression coupled with the lack of

prescribed fire have had a dramatic negative impact on the size and distribution of wet pine savannas. Fire suppression allowed pines and shrubs to invade and out-compete the native savanna plants. Then, in the 1960s and 1970s, much of the remaining open savanna was converted to pine plantation by planting and ditching (bedding), the latter of which disrupted the natural water regime. Moreover, accelerating urbanization of Mississippi's three coastal counties in recent decades caused further losses of this habitat. The savannas of the Mississippi Sandhill Crane and Grand Bay NWRs are considered the last remaining large patches of this species-rich community (MDWFP 2005).

In Alabama, the CWCS effort began when the Division of Wildlife and Freshwater Fisheries sponsored the 2002 Nongame Conference that assembled scientists and stakeholders to compile the best available information on Alabama's wildlife. This two-year effort resulted in a comprehensive four-volume publication entitled *Alabama Wildlife*, and it serves as the foundation for the Alabama CWCS. The Alabama CWCS was approved by the Service in November 2005 (Alabama Department of Conservation and Natural Resources n.d.). This CWCS defines those wildlife species in greatest need of conservation in Alabama and describes the actions necessary for their restoration. The Grand Bay Savanna is recognized as a Priority Area for Conservation in the CWCS.

#### **ECOLOGICAL THREATS AND PROBLEMS**

#### HABITAT LOSS AND FRAGMENTATION

Over the past two centuries, as civilization has spread throughout the region, ever-increasing needs for transportation, housing, water supply, electricity, food, and waste disposal have led to dramatic alterations of the landscape. The greatest alteration has been from land clearing for agriculture and flood control projects.

Although these changes have allowed people to settle and earn a living, they have had a tremendous negative impact on the biological diversity, biological integrity, and environmental health of the Central Gulf Coast Ecosystem. National wildlife refuges in the Central Gulf Coast have come to serve as part of the final safety net to support biological diversity—the greatest challenge, in fact, facing the Service.

For coastal habitats located along the Gulf, underlying threats to biological diversity include:

- Loss, alteration, and fragmentation of high-quality coastal habitat due to development;
- Loss of natural shoreline as a result of development, hydrologic modifications, natural erosion, bulkheading, shoreline armoring, and inadequate coastal engineering;
- Lack of monitoring and regulation to protect fish and wildlife resource; and
- Increased demand for beach access and use, resulting in increased disturbance to wildlife.

More generally, threats to biodiversity across the variety of habitat types represented in this ecosystem are posed by invasive species; overuse of resources; pollution; global climate change; improper practices of fire suppression; and most of all, habitat loss and fragmentation.

As a consequence of these threats, all manner of habitats in this ecosystem have seen their acreages reduced. Forested wetlands, marshes, oyster reefs, and seagrass beds are disappearing rapidly. Immense areas of bottomland hardwood forests have been reduced to forest fragments. These range from a few large areas of more than 10,000 acres that have maintained many of the original functions and values of bottomland hardwood forest, to very small tracts just a few acres in size possessing limited functional value.

Elimination and fragmentation of coastal habitats have decimated wildlife species throughout the Gulf Coast, and are recognized by the Service as serious threats to wildlife in Mississippi. The species most adversely affected by fragmentation are those that are area-sensitive or require special habitat, such as protected, undisturbed beach dunes that offer secure breeding habitat and a particular food source. Fragmentation affects migratory songbirds, sea turtles, beach mice, and many other species, primarily through high rates of nesting failure and predation. While more than 370 species of breeding migratory songbirds, shorebirds, waterfowl, and raptors are found in this region, some of these species or sub-species have declined significantly, such as the red-cockaded woodpecker, Bachman's warbler, and Mississippi sandhill crane. These species therefore need the benefits of large, managed forest blocks to recover and sustain their existence.

As a result of habitat loss and degradation, the Central Gulf Coast Ecosystem is experiencing biotic extinctions at a rate unparalleled elsewhere in the United States; within the last century, nearly 50 percent of U.S. biotic extinctions have occurred in the region (USFWS n.d.). Species once abundant in the Central Gulf Coast include the endangered wood stork and the bald eagle. The most highly endangered of all is the ivory-billed woodpecker, dependent on once-extensive old-growth swamp forests dominated by ancient cypresses and thought by many to be extinct. Until credible, but still disputed, sightings beginning in early 2004 of at least one individual at Cache River NWR in the Big Woods of eastern Arkansas, the last confirmed sighting of an ivory-bill was in the 1940s.

The avian species most adversely affected by fragmentation include those that are area-sensitive (dependent on large continuous blocks of hardwood forest); those that depend on forest interiors; those that depend on special habitat requirements like mature forests or a particular food source; and those that depend on good water quality. Species such as the prothonotary warbler, cerulean warbler, and, in particular, Bachman's warbler, have declined significantly, and will require the benefits of large, managed forest blocks to recover and sustain their existence.

Fragmentation of bottomland hardwood forests has left many of the remaining forested tracts as biological oases surrounded by inhospitable agricultural lands. Intensive agriculture has removed most of the forested corridors along sloughs that formerly connected forest patches. The loss of connectivity between the remaining forested tracts hinders the movement of a large range of wildlife between tracts, and reduces the functional value of many remaining smaller forest tracts. The severed connections also result in a loss of gene flow needed to maintain genetic viability and diversity within wildlife populations. Thus, remaining populations are rendered even more vulnerable to habitat modification and degradation. Particularly for wide-ranging species, reestablishing travel corridors to allow movement is of critical importance.

The MDWFP reports that the state's biodiversity has diminished due to a variety of threats, including habitat loss, proliferation of nonnative invasive species, disruption of ecological processes, and ecosystem degradation (MDWFP n.d.a). According to the MDWFP, the threats to one of the most important habitats at Grand Bay NWR—wet pine savannas—include:

- Altered fire regime
- Forestry conversion
- Groundwater withdrawal
- Incompatible forestry practices
- Industrial development
- Invasive species
- Recreation activities

- Urban/suburban development
- Road construction/management

Mississippi's wet pine savannas are not associated with riverine floodplains, but are found on broad coastal flats and sloping plains with more than 60 inches of rainfall annually. They remain saturated for long periods during the growing season. The coastal region receives ample growing season rainfall from frequent convective thunderstorms, which results in the surface horizon remaining saturated for extended periods because of the slow permeability of the area's subsoils. Stands of wet savanna in good condition have a herbaceous ground cover that is exceptionally diverse. While plentiful rainfall and sunlight create ideal growing conditions, a lack of soil nutrients prevents any one species or suite of species from dominating. Of more than 200 understory plant species, two-thirds are graminoids (grasses) and one-third consist of forbs and ferns. Prominent groups of herbs include grasses, asters, sedges, pipeworts, pitcherplants, and lilies. Common grasses include beaksedge, toothache grass, switchgrass, and three-awn. Forbs include rayless goldenrod, one flowered honeycombhead, sunflowers, pitcherplants, meadowbeauties, sundews, and orchids (MDWFP 2005).

#### ALTERATIONS TO HYDROLOGY

The natural hydrology of a region is directly responsible for the connectedness of forested wetlands and indirectly responsible for the complexity and diversity of habitats through its effects on topography and soils. Natural resource managers recognize the importance of dynamic hydrology to forested wetlands and waterfowl-habitat relationships.

In addition to the loss of vast acreage of bottomland-forested wetlands and other habitat types, there have been significant alterations in the region's hydrology due to development, river channel modification, flood control levees, reservoirs, and deforestation, as well as degradation to aquatic systems from excessive sedimentation and contaminants.

Large-scale, man-made hydrological alterations have changed the spatial and temporal patterns of flooding throughout the entire watershed, in terms of both extent and duration of flooding, in comparison with the natural hydrology regime. This curtailment of the flooding regime has had an enormous impact on the forested wetlands and their associated wetland-dependent species.

In coastal estuaries, the saline stratification and location of the saltwater wedge can be impacted due to atypical levels of freshwater influxes. Factors affecting the level of freshwater inflow include erosion, sediment load changes, river runoff and pollution, dredging, and severe weather disturbances.

Southeastern states have the greatest numbers of imperiled and vulnerable freshwater fish species in the country. Channel modifications and pollution have gradually eliminated large populations of native aquatic species, including fish, mussels, snails, insects, and crustaceans. Barriers to movement prevent anadromous fish, including striped bass, gulf sturgeon, and Alabama shad, from reaching spawning grounds and key habitat areas. Many other aquatic species have similarly become isolated. Without avenues for migration, impacts from land surface pollution runoff are exacerbated. Restoration of the structure and functions of a natural wetland is complicated by the fact that wetlands depend on a dynamic interface of hydrologic regimes to maintain water, vegetation, and animal complexes and processes.

#### PROLIFERATION OF INVASIVE AQUATIC PLANTS AND ANIMALS

Compounding the problems faced by aquatic systems is the growing threat from invasive aquatic vegetation like alligator weed and willows. Static water levels caused by the lack of annual flooding

and reduced water depths resulting from excessive sedimentation have created conditions favorable for the establishment and proliferation of several species of invasive aquatic plants. Additionally, the introduction of exotic (nonnative) vegetation capable of aggressive growth is further threatening viability of aquatic systems. These invasive aquatic species threaten the natural aquatic vegetation important to aquatic systems, and choke waterways to a degree that often prevents recreational use.

Various species of nonnative wildlife and fish also flourish in this temperate climate. Animals like the nutria compete with native wildlife for limited resources and many, like feral hogs, have caused extensive habitat damage and alterations.

#### HURRICANE KATRINA

After cutting across Florida and churning through the Gulf of Mexico, on August 29, 2005, Hurricane Katrina made landfall on the Gulf Coast near Buras, Louisiana, as a Category 4 hurricane with sustained winds of 145 mph and higher gusts. Katrina made her way up the eastern Louisiana coastline with the eye wall passing just east of New Orleans. A few hours later, Katrina made landfall for a third time near the Mississippi-Louisiana border with 125 mph Category 3 sustained winds. However, because the storm was so large, extreme damaging eye wall winds and the strong northeastern quadrant of the storm pushed record storm surges onshore and smashed the entire Mississippi Gulf Coast, including towns such as Waveland, Bay St. Louis, Pass Christian, Long Beach, Gulfport, Biloxi, Ocean Springs, Gautier, and Pascagoula. As Katrina moved inland diagonally over Mississippi, high winds cut a swath of damage that affected almost the entire state.

At Grand Bay NWR, Katrina damaged the joint refuge-NERR office on Bayou Heron Road so badly that it had to be vacated and replaced with temporary office trailers. High winds and the nearly 20-foot storm surge engulfed the boat ramp and pier and significantly damaged the adjacent education pavilion. Refuge roads (Goat Farm Road, Bayou Heron Road, and South Pollack Ferry Road) were also inundated with storm surge and littered with debris. In addition, a house raised on stilts that provided lodging for visiting researchers, interns, and short-term employees was damaged and had to be condemned. With regard to habitat, the main impacts (trees down) and significant storm surge debris have been assessed post-hurricane. However, the socioeconomic impacts to the local community from the hurricane have been severe. The neighboring communities of Pecan and Orange Grove have suffered major flood damage to their residences. The Federal Emergency Management Agency (FEMA) and Jackson County are proceeding with purchasing numerous damaged homes in these communities and assisting qualified participate with relocation outside of the floodplain.

#### PHYSICAL RESOURCES

#### CLIMATE

As a general rule, the State of Mississippi has hot, humid summers and relatively mild winters (U.S. Almanac 2004), and Jackson County, where a majority of the refuge is located, is no exception. Located on the Gulf of Mexico, the county has mild winters and long spring and summer seasons. Freezing temperatures are rare and snowfall is even rarer. January's average temperature is 50 degrees Fahrenheit (F), while summers reach into the 90s (Jackson County Economic Development Foundation 2003).

Weather records for nearby Pascagoula, Mississippi, indicate average maximum temperatures of 61 degrees F in January, the coldest month of the year, and average minimum temperatures of 42 degrees F for the same month (Southeast Regional Climate Center 2005). July and August are the hottest months, with an average maximum temperature of 90 degrees F. Like most of

Mississippi and the southeast, the area receives substantial rainfall, averaging more than 64 inches a year; of this, a mere one-tenth of an inch on average falls as snow. Summer is the wettest season and July the wettest single month.

#### GEOLOGY AND TOPOGRAPHY

Located in the Gulf Coastal plain close to the ocean, the refuge is characterized by flat topography and a low elevation just a few feet above mean sea level. The Mississippi-Alabama-Florida panhandle coasts result from a history of low-to-moderate sediment supply, with the primary sediment sources being the Mobile, Pascagoula, Pearl and Mississippi rivers (Kindinger et al., 2004). Flat, weakly dissected alluvial plains and active coastlines predominate in this region. Quaternary geology and soils are typically Pliocene-Pleistocene sandy clay residuum.

The geologic units comprising the surface of Mississippi's coastal counties range in age from the late Pliocene Epoch (3.4 million years ago) to the present (Schmid and Otvos 2005). The oldest exposed unit in the area is the Citronelle Formation. This unit, which consists mostly of sand and silt, with some gravel, was deposited in coalescing river floodplains on the broad coastal plain from southern Louisiana to Florida. Following the Pliocene, coastal sediments during the Pleistocene Epoch (1.6 million to 10,000 years ago) were related to warm interglacial and cooler glacial periods. Sea level during the Sangamon interglaciation rose as high as 20–25 feet above the present. The Pleistocene surface formations of this period include the fluvial Prairie deposits that formed level floodplains and the ridge-forming Gulfport coastal barrier formations. They are preceded and underlain by the muddy-sandy, fossil-rich Biloxi Formation, deposited in nearshore Gulf, bay, and lagoonal settings. The Gulfport Formation formed a wide belt of beach ridges representing a Sangamon-age Gulf shoreline; it includes fine- to mediumgrained sand and is often stained with humate, a dark brown to black organic-rich amorphous matter that formed after deposition and impregnated the lower Gulfport sand intervals.

In the Holocene Epoch of the last ten thousand years the sea level has continued to rise from its very low late-glacial stand about twenty thousand years ago. This rise gradually drowned coastal river valleys and prevented coarse stream sediments from directly reaching the coast. Holocene sediments fill coastal estuaries and have built up locally wide marshlands, rich in organic matter. These deposits consist mostly of sandy fine-grained silts and clays with significant organic material (Schmid and Otvos 2005).

#### SOILS

Soils are Ultisols of wet areas that have clayey horizons frequently impervious to groundwater percolation (Clewell and Raymond 1995). These soils tend to be strongly acidic and infertile. The dominant soil types and series (with recent soil classification) on the refuge are the following:

- Loamy sands: Scranton, Klej, Plummer
- Very fine sandy loams: Lynchburg (Harleston)
- Loams: Rains (Atmore), Goldsboro (Harleston)
- Silt-loams: Bayboro (Hyde)
- Undefined series supporting swamps and tidal marshes: (Croatan)

Slightly elevated ridges on the refuge are characterized by nonhydric (non-saturated, well-oxygenated) soils that support mesic pine savanna habitat. On the other hand, hydric soils—more poorly drained than the mesic savannas, with long periods (days or weeks) of soil saturation, and generally wet at surface—support wet pine savanna.

#### **HYDROLOGY**

As mentioned under the *Climate* heading above, Grand Bay NWR is located in a region with abundant annual rainfall, receiving more than 64 inches per year. Three groundwater hydrologic sources for the savannas and flatwoods are found on the refuge:

- 1. Hydrology driven by an apparent water table, where water arises from below. This occurs on the Plummer series of soils (loamy sands).
- 2. Hydrology driven by a perched water table, whereby water in saturated soil is lying above an impermeable and unsaturated subsurface horizon. This occurs on the Atmore series of soils (loams).
- 3. Hydrology driven by episodic rainfall events, causing temporary perching and ponding but without the benefit of an impermeable subsoil. Nonetheless, flat topography and copious precipitation combine to allow periods of saturation long enough for redoximorphic features to develop (those associated with low oxygen levels), even though the soil is not considered as being hydric. This occurs on the Harleston series of soils (very fine sandy loams) (Teaford et al., 1995).

As noted earlier, the refuge encompasses a variety of habitats that reflect different hydrologic conditions, ranging from the freshwater flows of the Escatawpa River to the brackish water and tidal influence of Bayou Heron and Middle Bay. The Escatawpa River rises in southwest Alabama less than one mile from the Alabama/Mississippi border in Washington County, Alabama. From there it flows south into Mississippi through a watershed that is long and narrow, with a total length of about 100 miles and a width of approximately 15 miles. The river eventually empties into a series of water bodies that form the mouth of Mississippi's Pascagoula River. Although portions of the Escatawpa River flow through somewhat remote locales, the watershed sits less than an hour's drive from the city of Mobile, and equally as close to Pascagoula, Mississippi (WKRG News 5, 2006).

A portion of the lower Escatawpa River has been affected by a combination of apparent saltwater intrusion associated with channel deepening and marsh impoundment caused by a rail crossing over the river and associated marshes. A needle rush (*Juncus roemerianus*) marsh was constructed here about 10 years ago as mitigation for bridge and highway construction. Needle rush appears to be replacing sawgrass (*Cladium jamaicense*) in this area, which is oligohaline. Sawgrass is still present in areas adjacent to the uplands and on islands along the river. Dead cypress trunks are scattered about in the marsh near the center of the river (MDMR 1998a).

#### AIR QUALITY

Under the Clean Air Act, the U.S. Environmental Protection Agency (EPA) has established primary air quality standards to protect public health. EPA has also set secondary standards to protect public welfare. Secondary standards relate to protecting ecosystems, including plants and animals, from harm, as well as protecting against decreased visibility and damage to crops, vegetation, and buildings.

The EPA has developed National Ambient Air Quality Standards (NAAQS) for six principal air pollutants (also called "criteria pollutants"). They are ground-level ozone  $(O_3)$ , particulate matter (PM), nitrogen dioxide  $(NO_2)$ , sulfur dioxide  $(SO_2)$ , carbon monoxide (CO), and lead (Pb). The Mississippi Department of Environmental Quality (MDEQ) monitors all of these pollutants except lead. (Because the past lead concentrations reported were so much lower than the air quality standard and

because lead is no longer used in automobile fuels, it was determined by the EPA and MDEQ that lead no longer needed to be monitored in Mississippi.)

In general, Mississippi is meeting all of the NAAQS and has recently been designated in attainment with the new 8-hour ground-level ozone and fine particulate matter (PM2.5) standards. Mississippi is one of only three states east of the Mississippi River (Florida and Vermont) that is meeting all of the standards (MDEQ 2004).

Jackson County, in which the refuge is located, has two air quality monitoring stations, Vancleave and Pascagoula. Data from 2004 from both of these two stations indicate that Jackson County is also in attainment with all of the NAAQS.

While not quite as good as the air quality in Jackson County, Mobile County, Alabama's air quality is judged to be "good" about 70 percent of the time and "moderate" almost all the rest of the time. Mobile County's air quality is considered to be "unhealthful" only a very small fraction of the time (Scorecard 2005).

#### WATER QUALITY AND QUANTITY

Like most waterways in the United States, the Escatawpa River faces two major types of water pollution: point source and nonpoint source pollution. Point sources may be traced to a particular point of entry, such as a waste water pipe emptying into a stream from a factory or sewage treatment plant discharge. State and federal agencies manage point source pollution using various permit systems. Nonpoint source pollution is dispersed, and occurs mainly from urban and rural runoff, whether from rain, car washing or the irrigation of crops or lawns; moving water picks up various contaminants, including dog feces, oil, dirt, and asbestos (worn off from brake linings) from roadways, agricultural chemicals (e.g. herbicides, insecticides, fertilizers) from farmland, and nutrients and toxic materials from urban and suburban areas. This runoff finds its way into streams, rivers, lakes, bays and estuaries, either directly or through storm drain collection systems. Nonpoint source pollution seldom shows up overnight and often goes unnoticed for years; it reflects both land use patterns and the use and disposal of the myriad chemicals produced by our industrialized society. These characteristics make it all the more difficult to control and is currently the most significant source of water pollution in our waterways (WKRG News 5, 2006).

#### **BIOLOGICAL RESOURCES**

#### **HABITAT**

Grand Bay NWR and the Escatawpa River drainage lie in the East Gulf Coastal Plain physiographic area. When viewed at a broad scale, this is part of the Southeast Conifer Forest ecoregion, which is a swath covering the coastal areas of the northern Gulf of Mexico from eastern Louisiana to coastal Georgia. In coastal Mississippi, some of the distinct terrestrial communities are: pitcher plant bogs, longleaf pine savannas, and bayhead swamps, all of which are found on the refuge. The ecoregions present within this system are critical because of the variety of habitats they provide to many migratory bird species (USFWS 2005).

Within the East Gulf Coastal Plain, Grand Bay NWR includes the following regions: the Southern Pine Hills predominantly north of Interstate 10; the Gulf Coast Flatwoods just south of Interstate 10; and the Marsh regions in the southern portions of Jackson County. Flatwoods are characterized by various species of pine, including slash, loblolly, and longleaf. Commonly encountered hardwoods and shrubs include *Quercus nigra* (water oak), *Quercus virginiana* (live oak), *Magnolia* spp.

(magnolias and bay trees), *Myrica cerifera* (wax myrtle), *Ilex* spp. (hollies), and *Cyrilla racemiflora* (titi). The flatwoods ecosystems provide important habitat for neotropical birds and wood ducks.

A gradient effect occurs from the flatwoods to the marsh. As this occurs, the coastal area widens into floodplain swamps dominated by *Taxodium distichum* (southern bald cypress), *Nysssa aquatica* (black gum), *Carya* spp. (hickories), and *Acer rubrum*, (red maple). These bottomland hardwood swamps provide feeding and resting habitat for a variety of waterfowl, including mallards, greenwinged teal, and blue-winged teal, along with other species.

In the northernmost marshes, there are isolated pockets and fringes of freshwater marsh dominated by freshwater herbaceous plant species such as *Pontederia* spp. (pickerel weed), *Typha* spp. (cattail), and *Sagittaria* spp. (arrowhead). Further south, intermediate or brackish marshes exist where tidal influence is constant. Saline marsh vegetation found along the coastal area includes *Juncus roemerianus* (black needlerush), and *Spartina* spp. (cordgrasses). This area supports a number of open water ducks, including canvasback, American wigeon, gadwalls, and shovelers.

Figure 5 depicts the major vegetation communities and habitats of Grand Bay NWR.

#### Pine Savannas

Pine savannas are open, nearly treeless fire-dependent plant communities dominated by a well-developed ground cover, some low-growing shrubs with only scattered trees (*Pinus palustris* and *P. elliotii*) trees with pond cypress (*Taxodium*) in wet areas. More specifically, ground cover is 95–100 percent, shrub cover is 0–20 percent (10 percent desired max), and overstory cover is under 10 percent. Frequent surface fires that are carried principally by graminoids inhibit woody plant growth and maintain the characteristic openness of the savannas. The fire return interval is about 2–3 years on average.

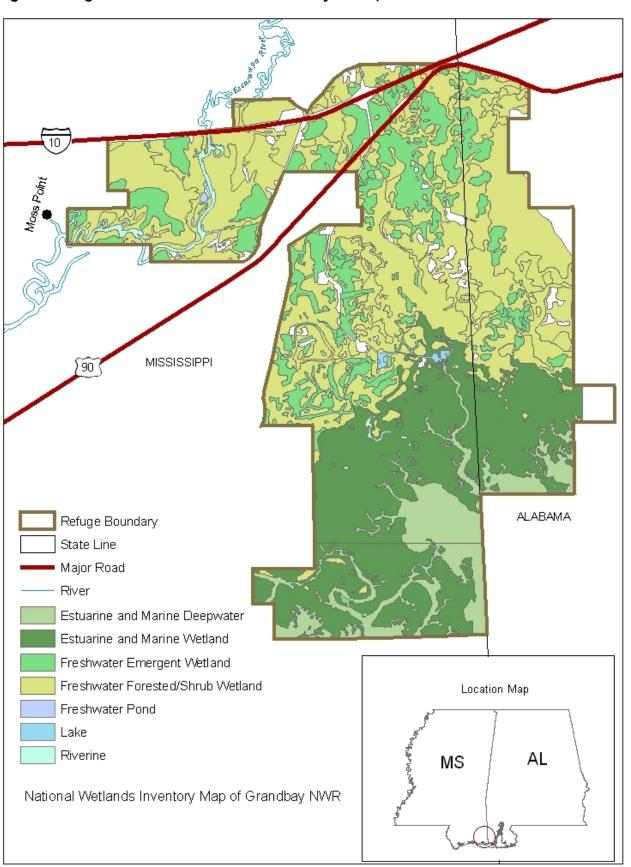
The ground-level plant community is highly species-rich and consists of grasses (*Aristida, Ctenium, Muhlenbergia, Dicanthelium, Schiazachyrium*), sedges (*Dichromena, Rhynchospora, Scleria, Fuirena*), and rushes (*Juncus* spp.), interspersed with a highly diverse number of forbs, including *Aletris, Aster, Balduina, Bigelowia, Calopogon, Carphephorus, Coreopsis, Eriocaulon, Eryngium, Eupatorium, Helianthus, Hypoxis, Lachnanthes, Ludwigia, Lobelia, Lophiola, Phlox, Polygala, Rhexia, Sabatia, Solidago, Tofieldia, Viola, Xyris, and Zigadenus. The ground level also features several insectivorous plants such as pitcher plants (<i>Sarracenia* spp.), sundews (*Drosera* spp.), bladderworts (*Utricularia* spp.), and butterworts (*Pinguicula* spp.). There are low-growing shrubs including *Gaylussacia, Hypericum*, and *Vaccinium* as well as taller-growing species like *Ilex, Cyrilla, Lyonia, Clethra, Myrica* that are kept low by regular fire.

Wet pine savannas are one of the most endangered ecosystems in North America; only 3–5 percent of the original area remains. They also contain the highest ground cover species packing rates (i.e., species diversity) yet described. The differences between mesic and wet savannas are mainly a matter of wetness.

#### **Mesic Pine Savanna**

Mesic pine savanna is found on generally nonhydric soils on slightly elevated ridges and flats with convex surfaces. There is a greater number of nonhydric indicators than in wet savannas.

Figure 5. Vegetation communities at Grand Bay NWR (based on National Wetlands Inventory)



#### **Wet Pine Savanna**

Wet pine savanna is found generally on hydric soils, more poorly drained than the mesic savannas, with long periods (days or weeks) of soil saturation; soils are generally wet at the surface. They contain widely spaced pond cypresses (*Taxodium distichum*) and sometimes swamp tupelos, slash pines, and other hydric trees. Sedges are generally much more abundant than grasses. They experience surface fires with the same frequency as mesic savannas.

#### **Pine Flatwoods**

Pine flatwoods are open park-like pine woodlands dominated by a low and species-rich turf of grasses, forbs, and small shrubs. Clewell and Raymond (1995) assert that the term "flatwoods" has little ecological significance, since the only difference between flatwoods and savannas are that once the former is clear-cut, it becomes the latter de-facto. In other words, flatwoods are savannas with a higher overstory cover. Thus, flatwoods and savannas are "merely different expressions of the same ecosystem." This may be true, but refuge managers still find it useful to maintain flatwoods as a habitat category in order to track habitat restoration efforts. It is a major management goal to convert flatwoods to savannas through a combination of thinning and fire.

Scattered longleaf pine (*Pinus palustris*) and clumps of saw palmetto (*Serenoa repens*) are considered conspicuous but not abundant. Mid-story hardwoods such as bluejack oak may occur as scattered individuals on better-drained soils. Soils are well oxygenated relative to other communities. More specifically, overstory cover is 50–75 percent, mid-understory 25–50 percent, and ground cover 60–100 percent. Surface fires with a return interval of about two years maintain the open character. Grasses are the principal fuel, along with pine straw. Surface fires inhibit the establishment of trees, shrubs, and woody vines that would otherwise replace grasses and forbs. The differences between mesic and wet flatwoods are mainly a matter of wetness.

#### **Mesic Pine Flatwoods**

Mesic pine flatwoods are found on nonhydric soils and have a greater number of mesic herbaceous species than wet flatwoods. They are similar to wet pine savannas in physical aspects but have a greater abundance of woody plants cover and less herbaceous cover.

#### Mixed (pine-hardwood) Forests

Mixed pine-hardwood forests became established in small colonies in fire-protected areas on better drained soils. Hardwood tree species include several species of oaks (*Quercus* spp.).

#### Wet Pine Flatwoods

Wet pine flatwoods are found on wetter soils than mesic flatwoods and have a greater number of hydric herbaceous species. Although similar to wet pine savannas in species composition and wetter sites, they differ in having a greater number of pines and woody plants and fewer herbaceous species.

#### Pine Scrub

Pine scrub habitats are former "flatwoods" or savannas or even planted pine plantations that have degraded and become overgrown with woody vegetation due to silviculture and/or fire suppression. Clewell and Raymond (1995) labeled this hodgepodge "Pinelands and Brush." Brush 1–3 meters or taller has overtopped the herbaceous component and become dominant. The herbaceous ground cover decreases at the expense of the increase in woody vegetation growth. The shrub component includes the gallberry species inkberry (*Ilex glabra*), large gallberry (*Ilex coriacea*), and youpan (*Ilex* 

*vomitoria*), as well as titi, fetterbrush, wax myrtle, blackberry (*Rubus argutus*), and sweet pepperbush. Overstory and mid-understory cover both exceed 15 percent and ground cover 0–20 percent.

#### Short Scrub

Short scrub is characterized by a shrub layer below two meters in height.

#### Tall Scrub

Tall scrub has not experienced recent fire and is characterized by a shrub midstory and understory.

#### **Hydric Drains or Swamps**

Hydric drains or swamps are forested wetlands that occupy low gradient drains through the savannas. Gradients are slight and stream flow is diffuse. Soils are hydric and contain much organic matter. Vegetation is dominated by midstory and overstory trees above a shrub layer and a sparse herbaceous ground layer dominated by sedges and even peat moss mats. Overstory cover is 75–100 percent, mid/understory 40–100 percent, and ground cover 10–60 percent. Common trees include cypress (*Taxodium* spp), sweetbay (*Magnolia virginiana*), swamp bay (*Perseus palustris*), titi (*Cyrilla racemiflora*, *Cliftonia monophylla*), slash pine, swamp tupelo (*Nyssa biflora*), red maple (*Acer rubrum*), sweetgum (*Liquidambar styraciflua*) and bottomland oaks. Important shrubs include several *Ilex* spp., wax myrtle (*Myrica* spp.), titi, fetterbush (*Lyonia lucida*), sweet pepperbrush (*Clethra alnifolia*) and poison sumac (*Toxicodendron vernix*) Characteristic herbs include *Carex* spp, beakrushes (*Rhynchospora* spp.) and ferns. Although surface fires are frequent, they are less destructive to hydric trees owing to wetter site conditions.

#### **Cypress-Tupelo Drains**

Cypress-tupelo drains occupy broad flat depressional areas lacking clearly defined drainage ways. Fires are not uncommon. Pond cypress, swamp tupelo, red maple, and sweet bay are common trees in the overstory. The midstory consists of hollies and overstory saplings. The ground cover consists of sedges and ferns.

#### **Forested Bayheads**

Forested bayheads occupy flat topography upstream from cypress-tupelo drains with narrow 5–10m), well defined drainage ways. Fires are rarer here. The vegetation is like cypress-tupelo drains but sweet bay is more abundant and the midstory is far denser and contains titi, swamp bay, fetterbush, and large gallberry. There may be several grasses in the ground cover (USFWS 2005).

#### **Estuarine or Tidal Marshes**

Estuarine or tidal marshes comprise 40 percent of the refuge. The water is fresh or slightly brackish. The most common tidal marsh species include sawgrass (*Cladium jamaicensis*) which dominates the vegetation. Sawgrass and a few other species occupy perennially saturated soils that sustain only hydrophilic trees like pond cypress (USFWS 2005).

#### **Bald Cypress/Black Gum Swamp and Bog**

Bald cypress/black gum swamp and bog are found in the mid-reaches of the Escatawpa River. This area appears to be tidal. The swamp portion lies adjacent to the river, with generally bare substrate between the trees. With distance from the river and a concomitant increase in elevation (10–15 cm), the ground grades into a *Sphagnum* moss covered bog that includes pitcher plants (*Sarracenia*),

sundews (*Drosera*), yellowed eyed grass (*Xyris*), and pipewort (*Eriocaulon*). This habitat type appears to be typical of the broader ecosystem along this stretch of the river. Downstream, the cypress swamp intermixes with sawgrass-dominated marsh habitat.

The Escatawpa River Swamp is composed of a mixture of cypress, sawgrass (*Cladium*) marsh, and water-lily pond habitat. The cypress swamp grades gradually into the sawgrass, with scattered cypress trees in the marsh. The marsh is dominated almost entirely of sawgrass (*Cladium jamaicense*) (MDMR 1998a).

#### **Invasive Plants**

Invasive plants infest the refuge, particularly along roadsides and ditches where disturbances occur most frequently. The most common invasive species are torpedo grass (*Panicum repens*), Japanese climbing fern (*Lygodium japonica*), cogongrass (*Imperata cylindrica*), and the Chinese tallow tree (*Triadica sebrifera*). Cogongrass and the Chinese tallow tree are of the most immediate concern. Both species are very aggressive with expanding populations. Steps are being taken to determine the extent of infestation. The cogongrass is of particular concern because it reproduces both sexually and asexually. It is also fire-tolerant and shows a favorable growth response when soil is disturbed. These characteristics of cogongrass make it difficult to manage and control.

#### WILDLIFE

#### Waterfowl

The refuge represents an important wintering ground for migratory waterfowl. There have been 28 species of waterfowl observed using the refuge's diverse habitats. These species include American black duck, American wigeon, blue-winged teal, bufflehead, Canada goose, canvasback, common goldeneye, common merganser, gadwall, greater scaup, greater white-fronted goose, green-winged teal, hooded merganser, lesser scaup, mallard, mottled duck, northern pintail, northern shoveler, old squaw, red-breasted merganser, redhead, ring-necked duck, Ross's goose, ruddy duck, snow goose, surf scoter, and wood duck.

The most common waterfowl species at Grand Bay NWR are northern shoveler, blue-winged teal, green-winged teal, ruddy duck, and lesser scaup.

Wood ducks and mottled ducks are the only resident waterfowl at Grand Bay NWR. Wood ducks nest in the bottomland hardwood/bay gum swamps found on the Escatawpa River system and in the interior portions of the refuge. Mottled ducks nest in the tidal marshes on the southern most-areas of the refuge (USFWS 2005).

#### Landbirds

Many species of songbirds are experiencing long-term declines as a result of widespread habitat loss, particularly bottomland forests and riparian woodlands, as well as early successional habitats such as grasslands and scrub habitats that exist on Grand Bay NWR. A large variety of neotropical migratory songbirds are common in the refuge. Some common year-round residents include the Carolina chickadee, tufted titmouse, northern mockingbird, and red-winged blackbird. Yellow-belled sapsuckers, white-eyed vireo, hermit thrush, yellow-rumped warbler and white-throated sparrow are some birds common in the winter.

## **Raptors**

Sixteen species of diurnal raptors and four owl species are believed to be found using the refuge's savanna habitats. Ospreys, red-shouldered hawks, red-tailed hawks, eastern screech owls, and great horned owls nest on the refuge. Bald and golden eagles have been observed in fall and winter around refuge ponds and shallow water areas.

#### **Shorebirds**

Shorebirds migrate through the Central Gulf Ecosystem (CGE) from the southernmost parts of South America to the northernmost part of North America. They typically probe in soft mud (mudflats) and shallow water for worms and small crustaceans. In the CGE these birds generally move through during spring and fall, foraging as they migrate. They may only spend 10 days in the CGE. Few shorebirds overwinter or nest in the summer in the CGE. Habitat is generally more limited during their fall migration in the CGE than the spring. Shorebirds observed on the refuge during recent surveys include killdeer, willets, least sandpipers, lesser yellowlegs, black-necked stilts, pectoral sandpipers, solitary sandpipers, peeps, and common snipes.

Woodcocks are showing significant long-term declines in the eastern United States. Habitat loss, including the loss of nocturnal wintering habitat is likely a factor. Since mature bottomland hardwoods are lacking on the refuge, birds may use old fields as nighttime foraging habitat.

# Wading and Marsh Birds

Many species of wading and marsh birds use the savanna and marsh habitats at Grand Bay. These include species such as American bittern, American coot, American white pelican, anhinga, black rail, black-crowned night heron, cattle egret, common loon, common moorhen, double-crested cormorant, eared grebe, glossy ibis, great blue heron, great egret, green heron, horned grebe, king rail, least bittern, little blue heron, pied-billed grebe, purple gallinule, snowy egret, sora, tri-colored heron, Virginia rail, white ibis, white-faced ibis, yellow rail, and yellow-crowned night heron.

## **Grassland Birds**

Given the precipitous drop in fire-maintained savanna and grassland habitats in the southeastern coastal plain, it is not surprising that several species of disturbance-dependent birds are declining. Most of these species are benefiting from current refuge management activities such as frequent prescribed fire.

Declining grassland (and associated habitat) bird species found on Grand Bay NWR of conservation importance are as follows: Bachman's sparrow, Henslow's sparrow, brown-headed nuthatch, American swallow-tailed kite, southeastern American kestrel, prairie warbler, chuck-will's widow, northern bobwhite, red-headed woodpecker, American woodcock, sedge wren, loggerhead shrike and the northern harrier.

The Henslow's sparrow may be one of the most vulnerable species (Hunter et al., 2001) due to its area sensitivity and selection of frequently burned areas (Chandler and Woodrey 1995). Henslow's sparrows favor recently burned refuge savannas (Thatcher 1994).

Other non-grassland conservation priority birds using the refuge include chuck-will's widow and swallow-tailed kites; the latter are observed over the savannas in March.

#### **Mammals**

Although no white-tailed deer population survey has been conducted to date, general observations and available habitat indicate a stable population on the refuge (USFWS 2005).

Swamp and cottontail rabbits appear to be abundant. Fox and gray squirrels are limited due to the lack of mature bottomland hardwood forests.

A number of fur-bearers, including nutria, raccoon, mink, opossum, coyote, bobcat, beaver, muskrat and river otter are found on the refuge. Beaver, muskrat, river otter, nutria and mink are associated with the more permanently inundated wetlands and bayous. The raccoon is well-adapted to all existing habitats. Opossums, coyotes, and bobcats are mostly associated with the drier areas of the refuge. At this time, there are not enough survey data available to provide population estimates for these species.

## **Reptiles and Amphibians**

Amphibian management and conservation are of great interest due to apparent global amphibian declines. Habitat loss, fragmentation, and degradation appear to be the primary factors in the declines. This group of animals requires quality wetland habitat for their survival and they also serve as important indicators of environmental health. A number of species of reptiles and amphibians occur on the refuge, including those listed in Table 1.

Table 1. Amphibians and reptiles at Grand Bay NWR

Amphibians	Reptiles-Turtles and Crocodilians	Reptiles-Lizards and Snakes
Southern cricket frog	American alligator#	Eastern slender Glass Lizard#
Oak toad	Graptemys unidentified #	Eastern Glass lizard*
Southern toad*	Common snapping turtle#	Southern fence lizard#
Gulf Coast toad*	Alligator snapping turtle#	Green anole#
Eastern narrowmouth toad*	Eastern mud turtle#	Southern coal skink#
Bird-voiced treefrog*	River cooter#	Five-lined skink#
Cope's Gray treefrog#	Mississippi redbelly turtle#	Southeastern five-lined skink#
Green treefrog	Gulf Coast box turtle#	Ground skink#
Pinewoods treefrog	Three-toed box turtle#	Six-lined racerunner#

Amphibians	Reptiles-Turtles and Crocodilians	Reptiles-Lizards and Snakes
Barking treefrog	Red-eared slider#	Northern scarlet snake#
Squirrel treefrog		Southern black racer#
Gray treefrog		Corn snake#
Spring peeper*		Gray rat snake#
Southern chorus frog*		Rainbow snake
Crawfish frog		Western mud snake#
Pickerel frog		Eastern hognose snake#
Southern Leopard frog*		Speckled kingsnake#
Bullfrog		Scarlet kingsnake
Bronze frog		Eastern coachwhip
Pig frog		Green water snake#
One-toed amphiuma#		Broad-banded water snake#
Two-toed amphiuma#		Banded water snake#
Dwarf salamander#		Rough green snake#
Eastern Lesser siren#		Black pine snake*
		Gulf crayfish snake#
		Pinewoods snake*
		Eastern ribbon snake#
		Western earth snake#

Amphibians	Reptiles-Turtles and Crocodilians	Reptiles-Lizards and Snakes
		Southern copperhead*
		Western cottonmouth#
		Eastern diamondback rattle snake*
		Dusky pygmy rattle snake*

Italics on survey, \*incidental, #TNC survey, rest: expected

# **Threatened and Endangered Species**

Gopher tortoises occur on the Alabama portions of the refuge. Alligators are common on the refuge. Brown pelicans are found in southern estuarine areas of the refuge near the coast. Manatees, an endangered species, are an occasional visitor to the refuge. The endangered red-cockaded woodpecker is not found on the refuge (USFWS 2005).

#### **Invasive Animals**

The major invasive wildlife species on the refuge is the nutria (*Myocastor coypus*), a large, semi-aquatic rodent originally introduced from South America in the 1930s for its fur. When the market for nutria fur collapsed in the 1940s, thousands of the animals were released into the wild by ranchers who could no longer afford to raise them. Also, entrepreneurs began selling them to control noxious weeds. Even wildlife agencies became involved in their introduction and naturalization in the United States, by introducing the species into new areas. Belatedly, it was learned that while nutria did devour weeds and overabundant vegetation, they also destroyed aquatic vegetation, crops, and wetland areas (Animal and Plant Health Inspection Service 2005; National Invasive Species Information Center 2006).

Nutria are most common in the Gulf Coast states, but they also pose a problem in other southeastern states and along the Atlantic seaboard. In addition to damaging vegetation and crops, nutria can destroy the banks of ditches, lakes, and other water bodies. However, their worst potential impact is the permanent damage they can cause to marshes and other wetlands by feeding on native vegetation that binds the wetland soils together. The destruction of this vegetation may exacerbate the ongoing loss of coastal marshes set into motion by rising sea levels (Animal and Plant Health Inspection Service 2005).

# **CULTURAL RESOURCES**

Cultural resources include historic properties as defined in the National Historic Preservation Act (NHPA), cultural items as defined in the Native American Graves Protection and Repatriation Act (NAGPRA), archaeological resources as defined in the Archaeological Resources Protection Act (ARPA), sacred sites as defined in Executive Order 13007, *Protection and Accommodation of* 

Access to "Indian Sacred Sites" to which access is provided under the American Indian Religious Freedom Act (AIRFA), and collections. As defined by the NHPA, a historic property or historic resource is any prehistoric or historic district, site, building, structure, or object included in, or eligible for inclusion in, the National Register of Historic Places (NRHP), including any artifacts, records, and remains that are related to and located in such properties. The term also includes properties of traditional religious and cultural importance (traditional cultural properties), which are eligible for inclusion in the NRHP as a result of their association with the cultural practices or beliefs of an American Indian tribe. Archaeological resources include any material of human life or activities that is at least 100 years old, and that is of archaeological interest.

Between 25,000 and 30,000 Indians are believed to have inhabited the area now encompassed by the State of Mississippi when the Spanish explorer Hernando De Soto first discovered the Mississippi River in 1541. The principal tribes were the Chickasaw, Choctaw, and Natchez. Much later, in 1682, French explorers descended the Mississippi, claiming the entire Mississippi Valley for France, including the future State of Mississippi. French settlers first arrived in 1699, followed in 1716 by another near present-day Natchez. African slaves were first brought to Mississippi in 1719 to work in rice and tobacco fields. All French possessions east of the Mississippi River were ceded to the British in 1763, and a few years later, after the Revolutionary War, to the United States. Spain retained control of the area below the 31st parallel as West Florida until 1810 (U-S-History.com n.d.).

In 1817, Congress divided the Mississippi Territory into two parts: the Territory of Alabama to the east and the State of Mississippi to the west. The state capital was located in various cities until Jackson was selected permanently in 1822. Most of Mississippi's Indian tribes were gradually forced off their land and onto reservations in Indian Territory, now Oklahoma. The land they left was often ideally suited for cotton farming, which had grown greatly since Eli Whitney's invention of the cotton gin in 1793. Mississippi became one of the wealthiest states in the nation, with an agricultural economy based on slavery and the export of cotton (U-S-History.com n.d.).

Southeastern coastal Mississippi had long been settled and used by humans, in good part because of its mild winters and abundant fish and wildlife resources. Prior to European settlement, a number of Indian tribes inhabited the area in the vicinity of the refuge. In the Mobile Bay-Delta Region, the so-named Pensacola Culture flourished prior to European contact. This culture, which was marked by elaborate ceramics, was practiced by two of many resident tribes of the area, the Mobile and the Tahome. These tribes, along with the Choctaw and the Naniabas, were the tribes met by De Soto between 1540 and 1541. Indigenous interests in the region were officially terminated with the ceding of Choctaw lands in 1830, relegating them to "squatters" after centuries of at times productive, but most often uneasy or explosive coexistence with Europeans and their descendants. Nearly all indigenous people had disappeared from Alabama by the time of the Choctaw cession as a result of disease, warfare, and migration.

Another local tribe, the Biloxi, is known from its earliest historical location on the lower reaches of the Pascagoula River. Individuals belonging to the tribe were met by Iberville on his first expedition to Louisiana in 1699, and in June of the same year his brother Bienville visited them. In 1700 Iberville found their town abandoned and does not mention encountering the people themselves, though they may have been sharing the Pascagoula village at which he made a short stop. A few years later, the Biloxi were said to have abandoned their village and settled on a small bayou near New Orleans. By 1722 they had returned a considerable distance toward their old home and were established on the former terrain of the Acolapissa Indians on the Pearl River (Access Genealogy 2005).

Later in the eighteenth century, the Biloxi moved to Louisiana and settled not far from Marksville. They soon moved farther up Red River and still later to Bayou Boeuf. Early in the nineteenth century

they sold their lands, and, while part of them remained on the river, a large number migrated to Texas and settled on Biloxi Bayou, in Angelina County. All eventually left, either to return to Louisiana or to settle in Oklahoma. A few Biloxi are still living in Rapides Parish, LA., and there are said to be some in the Choctaw Nation, but the tribe is now virtually extinct. Their name survives in the coastal town of Biloxi. The Siouan origin of the Biloxi language, unusual in this area, was established in 1886 by Dr. Gatschet of the Bureau of American Ethnology, and a considerable record of it was obtained by James O. Dorsey of the same institution in 1892–93.

Yet another small tribe that inhabited the general area in the vicinity of the refuge was the Pascagoula, who lived along the river that still bears its name. They were closely associated with the Biloxi Indians, and are believed to have eventually been absorbed by the Biloxi and/or the Choctaw (Access Genealogy 2005). A colorful legend has it that members of the Pascagoula nation linked hands and walked into the Pascagoula River, drowning rather than be taken captive by hostile Indian tribes; their mournful death chant earned the Pascagoula the nickname "Singing River" (MDWFP n.d.b). Today the name Singing River graces schools, credit unions, hospitals, and even yacht clubs and kennels in the area, commemorating the legend.

Many aboriginal earth and shell middens are located in the vicinity of Grand Bay NWR. The majority are multi-component earth and shell accumulations, products of hundreds of years of use as seasonal encampments and food processing sites. They are found principally along the remnant river levees of the historical Escatawpa River channel, now known as the Bayou Cumbest, Crooked Bayou, and Heron Bayou systems (MDMR 1998b).

By the late 1990s, at least six archaeological or cultural resource surveys had been conducted in the Grand Bay area, though most of these surveys did not contribute new knowledge about the region's past (MDMR 1998b). To date, the refuge has not been systematically surveyed for cultural and archaeological resources, but the presence of additional prehistoric and/or historic resources would be expected.

# SOCIOECONOMIC ENVIRONMENT

Grand Bay NWR is located mostly within Jackson County, Mississippi, a coastal county in the extreme southeastern corner of the state, bordering Alabama. A portion of the refuge lies in Mobile County, Alabama; the city of Mobile itself lies 20 miles to the east. A rapidly developing string of coastal towns and small cities (at least until Hurricane Katrina struck in August 2005) are just to the west of the refuge, including Gulfport, Biloxi, Ocean Springs, Gautier, and Pascagoula.

Jackson County is three times more densely populated than the state (181 persons per square mile vs. 61 persons per square mile) and growing faster. In 2003, the county's estimated population was 133,928, about five percent of Mississippi's population of 2,881,281 (U.S. Census Bureau 2005). The county population grew by 1.9 percent from 2000 to 2003, compared to Mississippi's 1.3 percent growth in the same three years. From 1990 to 2000, Jackson County grew 14 percent compared to Mississippi's 10.5 percent in the same decade.

In terms of race and ethnicity, whites and blacks dominate both the county and the state populations. Jackson County is 75 percent white and 21 percent black (96 percent white and black combined) while Mississippi is 61 percent white and 36 percent black (97 percent white and black combined). Other minorities make up much smaller percentages of the county and state populations: Asians 1.6 percent of the county and 0.7 percent of the state; American Indians 0.3 percent county and 0.4 percent state; and Latinos or Hispanics 2.1 percent of the county and 1.4 percent of the state (all

figures from 2000 Census). Foreign-born persons accounted for 2.7 percent of the county population in 2000 and a language other than English was spoken in five percent of homes that same year.

Educational attainment in the county is similar to that of the state: 81 percent of the county population 25 years and older holds a high school diploma and 17 percent a Bachelor's degree, compared to 73 percent and 17 percent, respectively, for the state (U.S. Census Bureau 2005). The median household income in 1999 was \$39,118 for the county and \$31,330 for the state, while 13 percent of the county population and 20 percent of the state population lived below the poverty line.

Over the last decade, residential and commercial development has been proceeding rapidly in the coastal portion of Jackson County, Mississippi, converting forest plantations and farm fields into developed lots with houses, businesses, and institutions. Open space and habitat are becoming more and more fragmented. This development is expected to continue over the foreseeable future, in part because of the desirability of living in a coastal county with beach and ocean access. However, recent recommendations by the Pentagon, if acted upon by the Base Realignment and Closure Commission (BRAC), could temporarily reverse this trend. BRAC is charged with streamlining U.S. military bases and operations around the country. The Pentagon has recommended the closure of the Pascagoula Naval Station with a loss of 844 military personnel, 112 civilian workers, and 7 contractors. In addition, the 81st Medical Group at Keesler Air Force Base in Biloxi (in neighboring Harrison County) is recommended for restructuring, with an associated reduction of 181 military, 31 civilian, and 190 contractor positions (Anon. 2005a). These recommendations were scheduled for delivery to the President in September 2005, and to be sent to Congress shortly thereafter. The Pentagon would then have six years to close, relocate, or downsize bases on the final list.

There is growing awareness of the economic potential of ecotourism on the part of governments and business interests in the area (Anon. 2005b). Jackson County conducted the Pascagoula River Ecotourism Study in 2002–2003. The Gautier Economic Development Council formed an Ecotourism Planning Committee which published an "Ecotourism Master Plan" in 2004 (Gautier Economic Development Council 2004). This plan acknowledges Mississippi Sandhill Crane NWR as one of the premier local nature destinations that can attract tourists to the area for outdoor activities. Other local attractions are Shepard State Park (MDWFP), Pascagoula River Marsh (MDMR), Indian Point Campground and Recreational Vehicle Resort (privately owned), and Alf Dantzler Wildlife Preserve (MDMR). The plan also presented a marketing strategy.

In late August 2005, Category 3 Hurricane Katrina slammed into Jackson County and coastal Mississippi, wreaking catastrophic destruction on human life and property. As of December 11, 2005, the confirmed death toll in Jackson County, alone, stood at 12, at 230 for Mississippi as a whole, and at least 1,383 altogether (most of which were in Louisiana). Hurricane Katrina was the most costly natural disaster in U.S. history. Its economic impact extends not just to the destruction of homes, businesses, and infrastructure, but to widespread and long-lasting adverse impacts on unemployment, oil production, the Mississippi gambling industry, agriculture and forestry, fisheries and aquaculture, tax revenues, and bankruptcies (Congressional Budget Office 2005). Reconstruction and recovery will take years or decades.

#### REFUGE ADMINISTRATION AND MANAGEMENT

As a relatively new refuge with only one full-time staff person (the refuge manager), active management of wildlife and habitats as well as visitor services has been somewhat constrained to date. Refuge management cooperates extensively with the Grand Bay NERR staff in a number of ways.

## LAND PROTECTION AND CONSERVATION

A major focus for Grand Bay NWR management has been acquiring lands from willing sellers within the authorized acquisition boundary. The refuge was established in 1992 with an original acquisition boundary of 12,100 acres. In 1997, a 2,700-acre expansion was approved to bring under management a section of the scenic Escatawpa River. In 2003, a 665-acre expansion was approved to conserve valuable nearshore barrier islands habitat and enable the Service to acquire a small tract with a metal storage building, which could be utilized as a refuge maintenance facility. This brought the total acreage within the acquisition boundary to 15,465 acres. To date, the Service has acquired a total of 10,188 acres (66 percent of the lands available) within this boundary.

There is no active waterfowl or other migratory bird management at present. Observations of threatened and endangered species on the refuge are documented; however, no active efforts to inventory or survey other wildlife are being made.

Wet pine savanna, one of the key habitats present at Grand Bay NWR, is actively managed. The refuge maintains approximately 1,000 acres of wet pine savanna, primarily through an active prescribed fire program using fire management staff stationed at the nearby Mississippi Sandhill Crane NWR. Prescribed fire is utilized both to manage habitat and to reduce hazardous fuels. The refuge aims to set prescribed fires on a 2–3 year rotation. All wildfires are actively suppressed. The average fire size at Grand Bay NWR is 79 acres, compared to 59 acres at Mississippi Sandhill Crane NWR; 20 percent of the Grand Bay NWR fires reach 100 acres or more, compared to 13 percent at Mississippi Sandhill Crane NWR (USFWS 2005).

Some effort is being made to contain the spread of invasive plants on the refuge. In partnership with the Grand Bay NERR, the staff annually controls 20–30 acres of cogongrass and Chinese tallow. The refuge also cooperates with NERR to protect Grand Bay's most significant known cultural resource—the shell middens mentioned earlier. Law enforcement functions are accomplished with the assistance of one law enforcement officer shared with Mississippi Sandhill Crane NWR and Bon Secour NWR, the other refuges in the complex.

#### VISITOR SERVICES

The refuge receives about 700 visitors annually. Wildlife observation and photography, hunting (waterfowl, mourning doves, white-tailed deer, and feral hogs), and boating in tidal marshes are the managed recreational uses of Grand Bay NWR. The refuge boundary is marked with boundary signs, although many are fading and need to be replaced. No directional signs are posted off of Interstate 10 leading to the refuge, but signs are planned after the opening of new visitor facilities. No directional signs are posted on any of the trails. All refuge roads open to the public are either paved or gravel. Bayou Heron Road and Pecan Road together are about 3 miles in length. Jackson County maintains the 3-mile entrance road into the existing headquarters area, which has a gravel parking area that can accommodate 10–15 vehicles. The refuge office is open from 9 a.m. to 4 p.m. and is shared with the Grand Bay NERR staff (USFWS 2004).

At present, Grand Bay NWR provides visitor services without the guidance of a Visitor Services Plan. This plan will be developed as a step-down management plan to the CCP. The refuge lacks full-time staff dedicated to managing visitor services, volunteers, and outreach services. Until this expertise is provided on the refuge, staff will have to provide these services as a collateral duty.

In partnership with Grand Bay NERR, the refuge is in the process of developing a new joint research, office, and education facility/visitor center to provide benefits to refuge visitors. This center will be located near the existing office complex alongside Bayou Heron Road. Building plans had already been prepared when Hurricane Katrina struck in August 2005, resulting in a delay because the plans had to be revised to raise the proposed building by several additional feet to provide greater security and safety in the event of future hurricanes and flooding.

# Hunting

A hunt plan was approved for Grand Bay NWR in 1999 and the hunting program actually began in 2001. The refuge currently offers hunting for white-tailed deer, feral hogs, squirrel, geese, ducks, coots, and mourning doves on designated areas, subject to state regulations and conditions outlined in the refuge's Hunting Regulations brochure. These hunts are non-quota and require a signed refuge hunt regulations brochure and permit, which is available at the Grand Bay NWR office.

This is currently a small hunting program. Commercial guides are not allowed. Law enforcement on the refuge has been minimal; the Gulf Coast NWR Complex (three refuges) shares a single law enforcement officer. The MDMR enforces marine laws and regulations in the coastal navigable waters of the refuge. There are no hunter check stations on the refuge. Hunters are currently allowed access to the Oak Grove birding trail, which may create potential user conflicts and safety issues with nonconsumptive trail users. The following hunting programs are available at Grand Bay NWR:

*Waterfowl Season.* The refuge is open to waterfowl hunting in Alabama and Mississippi in designated areas and in accordance with each state's season. Hunting is allowed from sunrise to noon on Saturday, Sunday, Wednesday, and Thursday; the refuge is closed to waterfowl hunting on Monday, Tuesday, and Friday. All decoys must be retrieved by 1 p.m. and no permanent blinds are allowed. Federally approved nontoxic shot is required for all waterfowl hunts. Dogs are allowed to retrieve downed birds.

*Big Game Season.* The refuge is open to deer hunting with bow and arrow only during the state hunting seasons for both Alabama and Mississippi. No crossbows are permitted and no permanent stands are allowed. Also, hunting with the aid of bait, dogs, or poisonous arrows is prohibited, as are organized deer drives.

Small Game Season. The refuge is open for squirrel hunting in Alabama and Mississippi in accordance with each state's season. Shotguns using number two or smaller shot size are allowed and all shells must be federally approved nontoxic shot. The use of .22-caliber rimfire is allowed for squirrel hunting only. The use of dogs is prohibited (USFWS 2004).

## **Fishing**

The refuge provides diverse habitats of salt marshes, bayous, grass beds, etc., for the region's important commercial and recreational species of fish. These habitats serve as nursery areas as well as breeding and feeding grounds for shrimp, red drum, speckled trout, blue crab, oysters, and crabs, among other marine and aquatic organisms.

Excellent fishing opportunities are available on off-refuge lands and along the coastline, but it is unclear from reading the refuge brochures and the web site, what opportunities exist and what agencies are involved. A public boat launch facility and bank fishing area is located at the end of Bayou Heron Road (USFWS 2004). A universally accessible fishing pier that is compliant with the

Americans with Disabilities Act (ADA) is adjacent to the boat launch, along with a resurfaced ADA-compliant gravel parking area. The Service is cooperating with the MDMR to provide additional safety and enforcement of fishing opportunities within the waters of Grand Bay NWR.

## Wildlife Observation and Photography

Grand Bay NWR provides limited opportunities for wildlife observation. Birding is one of the most popular forms of wildlife observation on the refuge, with viewing opportunities changing seasonally. Viewing opportunities include wintering flocks of wading birds and waterfowl in the bayou and bay, songbirds in the trees and shrubs, and harriers and hawks hunting over the savanna. Visitors may also see other common wildlife such as white-tailed deer, raccoon, snakes, and frogs.

The refuge is working closely with the Grand Bay NERR to provide opportunities for wildlife observation. There is currently an educational pavilion at the Bayou Heron boat launch that loosely provides some wildlife observation and photography opportunities. The refuge also has the ½-mile Oak Grove birding trail that provides some wildlife observation and photography opportunities. A kiosk has been developed but not yet placed at the trailhead.

Currently, the Escatawpa Trail is being developed in partnership with the Mississippi Interstate Welcome Center and a contractor to build the trail. A two-mile part boardwalk and part gravel trail is under development at the Mississippi Interstate Welcome Center. Plans are underway to make this a universally accessible trail and provide several benches for resting and wildlife viewing opportunities. There are also plans to provide and construct parking areas near the trailhead. Once completed and open to the public, the trail will provide wildlife observation and photography opportunities, particularly at the Escatawpa River overlook. The Mississippi Department of Transportation is also constructing a picnic pavilion near the trail entrance on land adjacent to the refuge. The trail surface will include an ADA-compliant porous pavement and gravel boardwalk. Seven benches will be strategically placed to increase wildlife observation opportunities for the visiting public.

The Grand Bay NERR has created a visitor's field journal with mammal, bird, amphibian, butterfly, reptile, and plant checklists for use by visitors to the Grand Bay NERR and the Grand Bay NWR.

Visitors with boats can use the Bayou Heron boat launch and pursue wildlife observation opportunities in Gautier Bayou, Bayou Heron, and Grand Bay. Currently, there is no fee to use the boat launch.

A "Bio Blitz" event was held in 2004 in partnership with the Grand Bay NERR. Researchers and educators worked with over 100 volunteers and the general public viewing and inventorying wildlife. Boat rides, canoe and kayak tours, sunrise birding cruises, night time owl banding and calling, and birding were some of the main events.

The Grand Bay NERR is currently providing specialized group on-demand boat tours leaving from the Bayou Heron boat launch. These tours promote education, wildlife observation and photography on Grand Bay NWR and Grand Bay NERR. Currently, the refuge has no auto tour routes.

#### **Environmental Education**

The refuge has an environmental education program that is managed by the MDMR and the Grand Bay NERR. The refuge manager provides offsite environmental education presentations to schools, garden clubs, and organizations, as well as pre- and post-field trip briefings and participation in

National Wildlife Refuge Week. A primary goal of the Grand Bay NERR is to implement education and resource management components.

About six million dollars were recently appropriated to provide facilities to support the Grand Bay NERR. As noted above, an architectural firm was retained to design and build the new office and visitor center, including a small exhibit area and library.

The refuge staff's outreach endeavors include distribution of a general brochure. The refuge website provides some information regarding refuge facts and management, vicinity maps, and directions. Offsite participation in National Wildlife Refuge Week is the main event in which the refuge staff participates. Grand Bay NERR mentions the partnership with Grand Bay NWR in its publications, provides a link to the refuge's website, and works extensively with the public, providing tours and participating in special events such as festivals.

In terms of the local community, the refuge rarely communicates information relating to the purpose of the refuge and its management activities, education, and research. The refuge does not publish information relating to refuge habitats and management in local papers.

# Interpretation

The Grand Bay NWR staff relies on the Grand Bay NERR staff to provide interpretation for the refuge. The refuge manager participates in National Wildlife Refuge Week annually in October.

## PERSONNEL. OPERATIONS AND MAINTENANCE

At present, Grand Bay NWR has a staff of two: the refuge manager and one law enforcement officer shared with two other refuges in the Gulf Coast NWR Complex.

As stated earlier in this CCP, the Grand Bay NERR partially overlays the refuge. This overlay and its management are addressed in a memorandum of understanding with the Service. The Grand Bay NERR staff is an important partner and full-time contributor to providing environmental education for the refuge. The NERR's core staff includes the reserve manager and education, research, and stewardship coordinators. Refuge and NERR staff currently share temporary post-Katrina office space and will also share the new headquarters, office, and visitor center building that is slated for construction in 2007.

The refuge has a newly acquired maintenance building and storage yard north of Interstate 10 on a recently purchased tract. This site also serves as the office of the Law Enforcement Officer.

The Gulf Coast NWR Complex is headquartered at Mississippi Sandhill Crane NWR 20 miles to the west. The Complex project leader and biologist provide expertise and assistance in Grand Bay NWR management. The fire staff is also located at Mississippi Sandhill Crane NWR, and assists Grand Bay NWR with wildfire suppression and prescribed burns.

# III. Plan Development

#### PUBLIC INVOLVEMENT AND THE PLANNING PROCESS

In accordance with Service guidelines and NEPA recommendations, public involvement has been a crucial factor throughout the development of the CCP for Grand Bay NWR. This CCP has been written with input and assistance from interested citizens, conservation organizations, and employees of local and state agencies. The participation of these stakeholders and their ideas has been of great value in setting the management direction for Grand Bay NWR. The Service as a whole, and the refuge staff, in particular, are very grateful to each one who has contributed time, expertise, and ideas to the planning process. The staff remains impressed by the passion and commitment of so many individuals for the lands and waters administered by the refuge.

Scoping is the gathering of input from a variety of internal and external sources on the identification of key issues, concerns and opportunities that are likely to be associated with the conservation and management of the refuge. Sources of internal scoping include the refuge staff and other Service biologists and professionals. External scoping sources include concerned private citizens; research and educational institutions; members of conservation, sportsmen, and civic groups; refuge neighbors; citizens of the local community; and state, tribal, and local agencies. These various interests are referred to collectively as "stakeholders," that is, those individuals and groups that have a stake in how the refuge is managed. In developing this CCP for Grand Bay NWR, the planning team conducted both internal and external scoping.

The first step in developing the CCP was a biological review that took place during the week of February 23–27, 2004. The biological review team included 17 Service biologists, managers, foresters, and non-Service managers and biologists. The team members came from a variety of agencies in addition to the Service, including Mississippi State University; the Grand Bay National Estuarine Research Reserve; Mississippi Department of Marine Resources; Mississippi Department of Wildlife, Fisheries and Parks; Museum of Natural Science; and the Alabama Department of Conservation and Natural Resources.

The biological review involved onsite evaluations to assist the refuge in meeting its purpose and determining the role(s) the refuge could play regarding its wildlife needs and objectives at various geographical scales (local, ecosystem, regional, and national). The approach was to take a holistic look at achieving refuge and landscape-level conservation needs, while still giving priority to accomplishing the refuge's originally established purpose. The team presented its recommendations in a Biological Review Report (USFWS 2005). In keeping with the planning process, these recommendations were made in the form of goals, objectives, and strategies for the management of the refuge's biological resources. These preliminary goals, objectives, and strategies were studied by the planning team and modified and adapted for use in this CCP.

A visitor services review was also conducted in October 2004. The four-member visitor services review team consisted of personnel from the Service's Visitor Services and Outreach Division in the Southeast Regional Office in Atlanta; Tensas NWR; and the Grand Bay National Estuarine Research Reserve. The review team was provided with copies of the 2001 Hunt Plan and 2003–2004 Hunting Regulations brochure. In addition, the Grand Bay NERR provided a slide presentation and briefing materials outlining its current programs and future planned programs and facilities. The team also met with the refuge manager and an education specialist from the Mississippi Department of Marine Resources to tour the refuge and discuss its visitor services program. After touring the refuge and

reviewing its public use areas, the team presented its recommendations to the staff and held an open discussion of the pros and cons of the various recommendations. The team then submitted a report with recommendations for improving and expanding the refuge's visitor use program (USFWS 2004).

The comprehensive planning team, comprised of the refuge manager; a natural resources planner and two biologists from the Service's Jackson, Mississippi, field office; the project leader of the Gulf Coast NWR Complex; a biologist from Mississippi Sandhill Crane NWR; two officials from the Grand Bay NERR; a biologist from the Mississippi Department of Wildlife, Fisheries, and Parks; and an outside professional consultant (see Appendix X, List of Preparers) met for the first time in February 2006. The planning team toured the refuge and received an overview of its habitat, wildlife resources, and public use programs, facilities, and opportunities. It also conducted additional internal scoping and prepared a preliminary schedule, a mailing list, and plans for public involvement. A notice of intent to prepare a CCP for the refuge was published in the *Federal Register* on December 29, 2005.

The planning team held an open house and public scoping meeting on March 22, 2006, at the Orange Lake Elementary School cafeteria in Moss Point, Mississippi, several miles from the refuge. The meeting was coordinated with officials of other governmental agencies, the Grand Bay NERR, various organizations, and the surrounding communities. The meeting was publicized in advance in several ways. Letters and flyers were sent to those on the mailing list, which included refuge users, government and civic leaders, congressional staff, private organizations, and other interested parties. Information announcing the public scoping meeting was also sent to local newspapers, and a public service announcement was sent to local radio stations. Approximately 10 citizens attended the open house and scoping meeting. The attendees were able to meet and interact with the refuge staff, ask questions, view the exhibits and maps on hand, and provide comments.

The meeting began with brief overviews of the refuge, the comprehensive planning process, and the Service's policy of land acquisition from willing sellers, followed by a facilitated open-floor question and comment period. The attendees were given the opportunity to ask questions and voice their thoughts and concerns about the refuge and how it should be managed in the future. In addition, a comment form was distributed for the attendees and other interested parties to submit written comments. The written comments could be submitted either at the meeting or subsequently by mail or e-mail. The issues, concerns, and suggestions received at this meeting were considered and evaluated in the preparation of the Draft CCP/EA. A total of 28 comments were received. Appendix IV, Public Involvement, provides a summary of the public scoping comments.

Earlier on the same day in which the public scoping meeting and open house was held, the planning team met at the office shared jointly with the Grand Bay NERR. Discussions focused on the issues facing the management of the refuge, the refuge's ongoing partnership with the Grand Bay NERR, and the bearing of this partnership on the CCP.

# **SUMMARY OF ISSUES, CONCERNS, AND OPPORTUNITIES**

The planning team identified a number of issues, concerns, and opportunities related to fish and wildlife conservation, habitat management, recreation, and protection of threatened and endangered species. Additionally, the planning team considered federal and state mandates as well as applicable local ordinances, regulations, and plans. The team also directed the process of obtaining public input through a public scoping meeting, open planning team meetings, comment forms, and personal contacts. All public and advisory team comments were considered; however, some issues important to the public are beyond the Service's authority and fall outside the scope of the planning process. Nevertheless, the team did consider all issues that were raised through this planning process, and has developed a plan that attempts to balance the competing opinions regarding important issues.

The team identified those issues that, in its best professional judgment, are the most significant to the refuge. They are summarized below.

## FISH AND WILDLIFE POPULATIONS AND HABITAT MANAGEMENT

- Grassland birds: providing pine savanna habitat for the benefit of these species
- Other migratory birds: improving knowledge base for management by increasing baseline knowledge of the distribution, abundance and use of the refuge by a variety of birds, including waterfowl, marsh birds, and landbirds
- Amphibians and reptiles: continuing monitoring their presence through surveys and considering projects that might benefit their populations while pursuing primary Mississippi sandhill crane-oriented goals and objectives of refuge
- Wet pine savanna habitat: maintaining and increasing the area of this rare and vanishing, firemaintained, sub-climax vegetation community on the refuge
- Other habitats: maintaining flatwood forests, forested wetlands, ponds, and salt pannes on the refuge
- Fire management: proactively using prescribed fire for habitat management and fuel reduction objectives in a rapidly developing area with ever more constraints that must be observed by fire managers
- Manage and protect migratory birds
- Achieve goals (savanna restoration, fire, roll chopping, etc.) to meet refuge purpose of establishing breeding pairs of Mississippi sandhill cranes
- · After fire, conduct migratory bird surveys in savanna

#### RESOURCE PROTECTION

- Invasive species: cogongrass is the principal invasive on the refuge with tallow trees in second place; should aim to sharply reduce the former and even eliminate the latter
- Control invasive plant species
- Law enforcement: dumping of refuse, rubbish, and old furniture has been a particular problem on the refuge
- Cultural resources: not much is known about the refuge's cultural resources and the refuge lacks a Cultural Resources Management Plan, as well as a comprehensive survey of cultural resources
- Increase law enforcement
- Pursuit of willing sellers in the acquisition boundary
- Partner with The Nature Conservancy to speed up the process of land acquisition for the Service
- NERR mentioned a possibility to follow through with its land acquisition
- Houses within the Pecan community may be acquired by FEMA and given to Jackson County.
   Service should consider a refuge boundary expansion to incorporate these lands.
- Bayou Heron Road (major dump site, gate road to keep folks out)
- Two landowners of small tracts were interested in selling their property to the refuge

## **VISITOR SERVICES**

- Overall public use and visitor services: the refuge lacks a Visitor Services Plan and a park
  ranger to implement it; overall, the refuge should be doing more to attract and appeal to the
  public to increase appreciation and support as threats and pressures intensify from rapid local
  development
- Signage and brochure: need to make and place standard refuge signs along roads and trails; refuge also needs a general refuge brochure that complies with Service graphics and format standards
- Wildlife observation and photography: there are limited opportunities and facilities, but these could be expanded
- Environmental education and interpretation: while staff participates in both, efforts are limited by the lack of a park ranger who would focus on these and other visitor services
- Hunting and fishing: explore opportunities to expand/enhance current hunting and fishing programs
- Volunteers: volunteers participate in a variety of activities but the establishment of a Friends Group would expand their potential
- Develop and strengthen partnerships related to environmental education and visitor use programs
- Hire interpretive specialist
- Partner with NERR to get message out
- Develop Friends group to advocate for both refuge and reserve
- Pool volunteers to maximize output
- Coordinate with MDWFP on hunting and fishing programs on the refuge and expand the state's participation in refuge planning activities
- Add a primitive weapons hunt (muzzleloader)
- Hunters believe that deer populations are on the rise and that muzzleloaders are needed
- Hunters are also aware that the hurricane reduced wildlife numbers; but they will rebound

## REFUGE ADMINISTRATION

- Establish/update refuge/reserve memorandum of understanding with NERR (new building/daily operations)
- NERR requested some form of housing to continue to bring researchers/students to the refuge/reserve
- Increased security at Bayou Heron Boat Launch
- Increased law enforcement presence at high public use areas
- Light at boat ramp (added security for residents, their belongings, and deter illegal activity)
- Boat tickets (management areas) to track how many boats are launched and who has launched

#### **WILDERNESS REVIEW**

Refuge planning policy requires a wilderness review as part of the CCP process. The lands within Grand Bay NWR were inventoried to identify whether any areas met the criteria for wilderness designation, as set forth in the Wilderness Act of 1964. The results of that determination are provided in Appendix VII.

# IV. Management Direction

## INTRODUCTION

The Service manages fish and wildlife habitats considering the needs of all resources in decision-making. But first and foremost, fish and wildlife conservation assumes priority in refuge management. A requirement of the Improvement Act is for the Service to maintain the ecological health, diversity, and integrity of refuges. Public uses are allowed if they are appropriate and compatible with wildlife and habitat conservation. The Service has identified six priority wildlife-dependent public uses. Hunting, fishing, wildlife observation, wildlife photography, and environmental education and interpretation are therefore emphasized in this CCP.

Described below is the CCP for managing Grand Bay NWR over the next 15 years. This CCP contains the goals, objectives, and strategies that will be used to achieve the refuge vision.

Four alternatives for managing the refuge were considered and analyzed: Alternative A, Current Management (No Action); Alternative B, Custodial or Passive Management; Alternative C, Optimize Wildlife and Habitat Management; and Alternative D, Optimize Visitor Services. The Service chose Alternative C (Optimize Wildlife and Habitat Management) as the preferred management direction.

Implementing the preferred alternative will result in restoring additional wet pine savanna habitat, enhancing favorable conditions for gopher tortoises, and possibly reintroducing endangered Mississippi sandhill cranes and gopher frogs. The refuge will acquire 100 percent of the lands within the approved acquisition boundary within 15 years. It will also restore forest structure to promote super-emergent trees, cavities, and understory structure on approximately 2,000 acres to benefit migratory land birds. In addition, use of prescribed fire as a habitat management tool will be increased, with 50 percent of prescribed burns conducted during the growing season. The refuge will continue to partner closely with the Grand Bay NERR in promoting public uses, which will be facilitated by the planned construction of a new visitor center.

## **VISION**

Grand Bay NWR was established under the authority of the Emergency Wetlands Resources Act of 1986 to protect one of the largest expanses of Gulf Coast savanna remaining in a relatively undisturbed state. It has forested wetland habitat important for several high priority migratory land birds. The refuge also contains coastal marsh and estuarine habitats, including seagrass beds and salt pannes, considered vital for resident and migratory waterfowl, shorebirds, and marsh birds, as well as for marine organisms and fisheries. The savanna is a fire-maintained, sub-climax community and refuge management will continue to be a leader in effectively using prescribed fire to manage rare habitats and species in the expanding wildland urban interface. The refuge was conceived as and continues to represent a possible site for reintroduction of an experimental, nonessential population of the endangered Mississippi sandhill crane. The refuge also protects cultural resources including shell middens that were established thousands of years ago by the area's indigenous human residents.

While managing a healthy refuge, in cooperation with the Grand Bay NERR, Grand Bay NWR will expand opportunities for environmental education, interpretation, and other wildlife-dependent recreation such as fishing and hunting. The refuge, in partnership with the NERR, aspires to become a nationwide leader in conducting ecological research on coastal ecosystems. The refuge's vision is

one of expanded partnerships working on behalf of habitat conservation and restoration, land acquisition and protection, and public enjoyment of its rare assets and recreational opportunities.

# **GOALS, OBJECTIVES, AND STRATEGIES**

The goals, objectives, and strategies presented are the Service's responses to the issues, concerns, and needs expressed by the planning team, the refuge staff and partners, and the public and are presented in hierarchical format. Chapter V, Plan Implementation, identifies the projects associated with the various strategies.

These goals, objectives, and strategies reflect the Service's commitment to achieve the mandates of the Improvement Act; the mission of the Refuge System; and the purposes and vision of Grand Bay NWR. With adequate staffing and funding as outlined in Chapter V, the Service intends to accomplish these goals, objectives, and strategies within the next 15 years.

## FISH AND WILDLIFE POPULATIONS AND HABITAT MANAGEMENT

Goal 1: In support of national and regional plans, promote management actions that will provide for viable populations of native fish and wildlife species and habitats, with special emphasis on wet pine savanna.

<u>Discussion</u>: Grand Bay NWR lies in the East Gulf Coastal Plain physiographic area, part of the Southeast Conifer Forest ecoregion extending from eastern Louisiana to coastal Georgia. In coastal Mississippi, distinct terrestrial communities include pitcher plant bogs, longleaf pine savannas, and bayhead swamps, all of which are found in the refuge. The ecoregions present within this system are critical because of the variety of habitats they provide to many migratory bird species. The refuge includes the following regions: Southern Pine Hills predominantly north of Interstate 10, Gulf Coast Flatwoods just south of the Interstate, and Marsh regions in the southern portions of the county. Chapter I of this CCP discusses the national and regional plans toward which implementing these goals, objectives, and strategies will contribute, including the North American Bird Conservation Initiative, North American Waterfowl Management Plan, Partners in Flight Bird Conservation Plan, U.S. Shorebird Conservation Plan, and North American Waterbird Conservation Plan.

**Objective 1-1:** <u>Migratory Waterfowl</u> – Within 15 years of CCP implementation, support the annual population objective of the North American Waterfowl Management Plan (NAWMP) by contributing 20 percent (3,600 ducks) of a midwinter population of approximately 18,000 ducks in the Coastal Mississippi Wetlands Initiative Area.

<u>Discussion</u>: The NAWMP is an international (Canada, Mexico, and United States) agreement undertaking an intensive and extensive effort to protect and restore North America's waterfowl populations and their habitats. The implementing mechanisms for the NAWMP are partnerships known as joint ventures, which are composed of federal, state, and local agencies and organizations concerned with conserving migratory birds and their habitats in a particular physiographic region. The Gulf Coast Joint Venture (GCJV) is one of the original focus areas and extends along the western Gulf of Mexico from the Alabama-Florida boundary across Texas.

The GCJV is the terminus of the Central and Mississippi flyways and, therefore, one of the most important waterfowl wintering areas in North America. The GCJV also provides year-round habitat for over 90 percent of the continental population of mottled ducks. The GCJV is divided geographically into six initiative areas, each with a different mix of habitats, management opportunities, and species

priorities. Grand Bay NWR lies within the Coastal Mississippi Wetlands Initiative Area. The midwinter population objectives for this initiative area are:

Population Goal
619
268
191
413
1,738
84
397
174
13,836

Habitat conservation is imperative to the success of the NAWMP and the GCJV. Critical to meeting the goals and objectives of the Coastal Mississippi Wetlands Initiative is the maintenance and restoration of wetland habitat.

Although waterfowl are not common in many habitats of the savanna complex of Grand Bay NWR, wetland habitats used by waterfowl include cypress-tupelo swamps and coastal marsh and bays. About 20 percent of the wintering waterfowl in coastal Mississippi are found in this area. The most prevalent wintering species are lesser scaup, redhead, ring-necked duck, bufflehead, mallard, and American wigeon. The MDWFP does not survey the coastal areas when conducting fall and winter surveys, leaving a significant data need for the refuge. As a minimum, the refuge should survey waterfowl during the mid-winter period, usually the first full week of January and, if possible, every two weeks on Monday or Tuesday of the first and third full weeks of each month during the October through February period.

Wood ducks and mottled ducks are year-round refuge residents and nest around shallow ponds and swamps. The GCJV is sponsoring a multi-agency effort to monitor mottled duck populations through a significant pre-season banding program, particularly in Texas and Louisiana. All indications are that mottled duck populations in Texas have declined significantly, presumably as a result of changes in rice culture and land use. In Louisiana, the mottled duck population appears to be holding steady or slightly increasing. Little information is available for Mississippi and Alabama populations. In both Louisiana and Texas, the states have taken the lead in the banding effort and are provided significant support by Service personnel and equipment.

#### Strategies:

- Work with the GCJV and the Grand Bay NERR to monitor and archive habitat conditions, including grassbeds and marsh ponds. Relate waterfowl use to habitat type/conditions.
- Initiate a waterfowl monitoring program to survey waterfowl during the mid-winter period, usually the first full week of January, or preferably on Monday or Tuesday of the first and third full weeks of each month from October through February. Aerial surveys are the most effective in coastal situations, but data gathered from ground surveys would be an improvement over existing data sources.
- The preferred survey technique would be conducted along line transects that are surveyed from an airplane or helicopter, are replicable, and can be expanded to estimate total numbers

of waterfowl. Refuge personnel should work with the Service's Migratory Bird Office in Jackson, Mississippi; the MDWFP; the U.S. Geological Survey; and the Mississippi Department of Marine Resources (MDMR) to establish the refuge survey and, hopefully, coordinate it with a coastal survey south of Interstate 10.

- Waterfowl survey data should be entered and archived on the database administered by the South Atlantic Migratory Bird Initiative (SAMBI). That database can be queried to provide charts and tables useful in refuge reports.
- Support mottled duck population monitoring efforts if the geographic scope increases to include Mississippi, and the MDWFP becomes significantly involved in the effort.
- Provide wood duck nesting structures on suitable habitat exceeding 2–5 acres in size and
  other suitable habitats on the refuge. The number of wood duck nest boxes should not
  exceed the refuge staff's ability to routinely clean and repair the boxes at least once per year
  prior to nesting (January, if possible). Initially, perhaps only 10 or 20 boxes could be erected
  and the number could expand as box usage increases.
- The publication "Increasing Wood Duck Productivity: Guidelines for Management and Banding, USFWS Lands (Southeast Region) 2003 (Update)" by the Division of Migratory Birds, Atlanta, Georgia, should be used to guide the wood duck nest box program. However, if staff or volunteer time does not allow for annual maintenance, the boxes should be boarded up or removed from the refuge.

**Objective 1-2:** Other Migratory Birds — Within 15 years of CCP implementation, provide habitats sufficient to meet population goals of regional and national bird conservation plans.

<u>Discussion</u>: Wet pine savanna and forested wetland habitats are each covered below by their own objectives, respectively, so this objective encompasses a variety of other habitats, including longleaf/slash pine flatwoods, all hardwood forest types for transient landbirds and scrub/shrub nesting species, waterbird habitats, freshwater marshes, grasslands, coastal marshes (including tidal flats and unvegetated salt panes), and islands in Grand Bay.

Longleaf/slash pine flatwoods – Priority species of longleaf/slash pine flatwoods include Extremely High Priority red-cockaded woodpecker (pine cavity-nester, but not expected to occur on refuge anytime into the near future), Bachman's sparrow (ground-nester), Henslow's sparrow (ground, wintering); High Priority brown-headed nuthatch (pine cavity-nester), field sparrow (ground, wintering), Le Conte's sparrow (ground, wintering); Moderate Priority grasshopper sparrow (ground, wintering), palm warbler (shrubs/ground, wintering), Carolina chickadee (cavity-nester), chuck-will's-widows (ground-nester), pine warbler (pine canopy), summer tanager (open canopy); Local and Regional Interest red-headed woodpecker (pine cavity-nester), eastern wood-pewee (open canopy); also include northern bobwhite (ground-nester) as part of this community.

Hardwood forest types – Priority species include <u>High Priority</u> black-throated blue warbler, cerulean warbler, wood thrush, worm-eating warbler, veery, bay-breasted warbler, Louisiana waterthrush; <u>Moderate Priority</u> black-throated green warbler, common ground dove (ground-nester), eastern towhee (shrub-nester), white-eyed vireo (shrub-nester), and orchard oriole (shrub-nester).

*Waterbird habitats* – These are forested habitats supporting colonial nesting waterbirds. Priority species include <u>High Priority</u> brown pelican, white ibis; <u>Local and Regional Interest</u> anhinga, great blue heron, great egret, snowy egret, little blue heron, tricolored heron, black-crowned night-heron, yellow-crowned night heron.

Freshwater marshes and grasslands – Priority species include <u>High Priority</u> black rail, Henslow's sparrow, yellow rail, king rail, short-eared owl, sedge wren; <u>Moderate Priority</u> American bittern, least bittern, northern harrier, barn owl; Local and Regional Interest eastern meadowlark.

Coastal marshes – Coastal marshes include unvegetated salt panes and tidal flats. Priority species include Extremely High Priority American oystercatcher, red knot; High Priority black rail, brown pelican, white ibis, whimbrel, marbled godwit, semipalmated sandpiper, short-billed dowitcher, Wilson's plover, Nelson's sharp-tailed sparrow, yellow rail, seaside sparrow, king rail, clapper rail, short-eared owl, black tern, sedge wren; Moderate Priority gull-billed tern, least tern, black skimmer, royal tern, bald eagle, sandwich tern, least bittern, northern harrier, barn owl, black-bellied plover, willet, ruddy turnstone, western sandpiper, American avocet, least sandpiper, dunlin, greater yellowlegs; Local and Regional Interest common tern, Forster's tern, semipalmated plover, spotted sandpiper, lesser yellowlegs, anhinga, great blue heron, great egret, snowy egret, little blue heron, tricolored heron, black-crowned night-heron, and yellow-crowned night-heron.

*Islands in Grand Bay* – Priority species include <u>Extremely High Priority</u> American oystercatcher (nesting); <u>High Priority</u> Wilson's plover (nesting); <u>Moderate Priority</u> least tern (nesting).

# Strategies:

## Longleaf/slash pine flat woods

- Reduce stocking of slash pine plantations so that remaining pines are open enough to allow natural regeneration of longleaf in drier sites and slash on wetter sites.
- Reduce saw palmetto, gallberry, and ferns and promote grassy-herbaceous ground cover through appropriate chopping and use of prescribed fire.
- Monitor bird population responses to habitat restoration using direct counts, point counts, transects (project prairie bird), or area search protocols.

## Hardwood forest types

- Promote fleshy-fruit producing shrubby conditions through appropriate use of prescribed fire.
- Monitor bird population responses to habitat restoration using transects (migration monitoring; www.gcbo.org) and protocols for tracking timing and extent of transient landbird use of the refuge.
- Establish at least one transect of 2 km in an appropriate area known to support many transient landbirds. Consider one other transect along a more inland forested area. Attempt to survey each transect weekly (or at least bi-weekly) during both spring and fall migrations.

## Waterbird habitats

- Survey once during April to determine most likely rookeries and determine potential disturbance factors and minimize sources of disturbance as much as possible.
- Annually, determine locations of nesting colonies and as best as possible estimate number of pairs for each species present at each colony. Additional monitoring may not be necessary unless a specific need is identified to address other management activities.
- Annual survey to follow existing refuge protocol.
- Establish more specific protocol as necessary to achieve other management objectives.

## Freshwater marshes and grasslands

- Determine marshbird use of impoundment habitats and responses to various water management and prescribed burning regimes, with special emphasis on black and yellow rails.
- Promote grassy-herbaceous ground cover or diverse marsh habitats through appropriate use of prescribed fire and water management.
- Monitor bird population responses to habitat maintenance using secretive marshbird surveys (see <a href="www.nacwcp.org/waterbirds/">www.nacwcp.org/waterbirds/</a> and search for North American Marshbird Survey Protocols), a point count type approach along levee roads adjacent to marsh and grassy habitats.
- Establish a route along areas most likely to support marsh and grassy habitats where a minimum of 50 points may be established, with summer counts providing a focus on black rail, king rail, and least bittern.
- Establish the same route for winter secretive marshbird counts with same species focus plus yellow rail.

#### Coastal marshes

- Determine marshbird, shorebird, and other waterbird use of coastal marshes, with special emphasis on black and yellow rails and seaside and Nelson's sharp-tailed sparrows, roosting shorebirds, and foraging wading birds.
- Establish Secretive Marshbird Survey throughout the extensive brackish and salt marshes
  of the Grand Bay NWR/NERR.
- Establish a route along the areas most likely to support marsh and grassy habitats where a minimum of 50 points may be established, with summer counts providing a focus on black rail, king rail, seaside sparrow, and least bittern.
- Establish the same route for winter secretive marshbird counts with same species plus yellow rail and Nelson's sharp-tailed sparrow.

 Monitor shorebirds (and all other waterbirds) along coastal marshes using International Shorebird Survey.

## Islands in Grand Bay

- Support a minimum of five pairs of American oystercatchers and 15 pairs of Wilson plovers with average reproductive rates recommended in Southeastern Coastal Plain Shorebird Conservation Plan.
- Maintain law enforcement presence to ensure integrity of nesting islands during summer months.
- Monitor bird populations on islands.
- Maintain data as best as possible on total numbers of pairs of oystercatcher, plovers, and least terns from boat surveys using the Florida Fish and Wildlife Conservation Commission's "Beach Bird Survey."
- If more data are needed on reproduction, then onsite inspections may be warranted, but these would need to be balanced with the likely level of disturbance that may be involved.

**Objective 1-3:** Threatened and Endangered Species – Document all sightings of listed species, and within 15 years of CCP approval, create and enhance favorable conditions for gopher tortoises (200 acres) and possible reintroduction of 12-15 Mississippi sandhill cranes (5-7 nesting pairs) and gopher frog (creating 2 ponds).

<u>Discussion</u>: The only existing wild population of the endangered Mississippi sandhill crane (*Grus canadensis pulla*) in the world occurs in and around the Mississippi Sandhill Crane NWR, about 20 miles to the west of Grand Bay NWR and also in Jackson County, MS. The Mississippi sandhill crane is a genetically distinct, nonmigratory subspecies of the sandhill crane (*G. canadensis*) that depends on wet pine savanna habitat. One of the purposes in the establishment of Grand Bay NWR was the potential for developing a distinct population of Mississippi sandhill cranes as an insurance policy and to expand the range and numbers of this highly endangered creature.

The threatened gopher tortoise (*Gopherus polyphemus*) is also known to occur on Grand Bay NWR. The gopher tortoise has a long life expectancy, does not reach sexual maturity until over ten years of age, produces relatively small clutches and has low recruitment; it also suffers from an upper respiratory tract disease, high levels of predation, and most importantly, loss of habitat. Serious habitat and population declines in the western half of its range have resulted in the gopher tortoise being federally listed in Louisiana, Mississippi, and western Alabama. Gopher tortoises are medium-sized, averaging 10 inches long and about nine pounds as adults. They are solitary and inhabit small home ranges. They frequently dig burrows several feet deep into the ground, where they spend the majority of their time. The burrows, which can be up to 10 feet deep and 40 feet in length, are generally found in dry places such as sandhills, flatwoods, prairies, and coastal dunes. Gopher tortoises feed on grasses, berries, other fruit, and even carrion.

Another rare species, the endangered Mississippi gopher frog, was known historically from nearby areas. The Mississippi gopher frog is a distinct population segment of the wider-ranging dusky gopher frog. Its genetic characteristics are different from all other gopher frogs and it is isolated from them by 125 miles of unoccupied habitat and the Mobile River delta. This frog once existed in the longleaf pine forests of the lower coastal plain from east of the Mississippi River in Louisiana to the Mobile River delta in Alabama. It has not been seen in Louisiana since 1962 or in Alabama since 1922. Today, only 100 adult Mississippi gopher frogs remain, all located in one pond at the edge of DeSoto National Forest in Harrison County, Mississippi. Biologists believe loss and degradation of habitat is the primary reason the species has declined. As a part of the recovery strategy for this species, ponds on the refuge could be used as translocation sites to establish new gopher frog populations.

## Strategies:

#### Mississippi sandhill crane

- Follow strategies below under wet pine savanna objective, with the aim of restoring and maintaining 2,500 acres of wet pine savanna habitat on the refuge.
- Cooperate closely with crane biologists at Mississippi Sandhill Crane NWR to determine
  the appropriate time for an attempt at reintroducing the Mississippi sandhill crane to Grand
  Bay NWR. Timing would have to fit circumstances at both Mississippi Sandhill Crane and
  Grand Bay NWRs. Establishment of a self-sustaining, breeding population at Grand Bay
  NWR would necessitate a certain commitment of staffing and funding resources for some
  years.
- Create two ponds for breeding pairs and chicks.

#### Gopher tortoise

- Conduct a gopher tortoise habitat assessment by ground-truthing soils and determining the potential for establishment of a viable tortoise population on the refuge.
- Maintain pine flatwood stands on the refuge.
- Suitable habitat for gopher tortoises must have well-drained sandy soils for digging burrows, herbaceous food plants, and open sunny areas for nesting and basking.
- Use prescribed fire to maintain tortoise habitat. Fires help maintain tortoise habitat by opening up the canopy and promoting growth of herbaceous food plants.

## Mississippi gopher frog

- Create shallow ponds for Mississippi gopher frogs (same ponds for cranes and ducks).
- Create two release sites for Mississippi gopher frogs.
- Work with the Jackson Ecological Services Field Office to monitor the use of ponds by gopher frogs and the possible occurrence of amphibian diseases

**Objective 1-4:** Other Wildlife Inventories — Within 15 years of CCP implementation, develop and maintain inventories for small mammals, butterflies, reptiles, amphibians, and possibly other taxa.

<u>Discussion</u>: Grand Bay NWR has a mix of terrestrial and wetland communities that provides a wide array of habitats for amphibians, reptiles, mammals, and insects such as butterflies. Unfortunately, not much is known about the diversity of species that occurs on the refuge or how abundant any particular species might be. Systematic surveys of the available habitats on the refuge are needed for these diverse taxa.

Grand Bay NWR is in partnership with Grand Bay NERR, whose primary mission is to conduct scientific research in an estuarine environment. A formal memorandum of understanding (MOU) between the refuge and NERR will allow scientists and graduate students to conduct scientific research and surveys on the refuge. Data collected from these studies will provide the refuge with valuable information that will allow for optimum management of refuge resources.

Habitat changes and the encroachment of development have impacted the natural balance of species in the area of the refuge. Some species have been essentially extirpated from the area and others have likely benefited from the changes. A number of mammalian, amphibian, and reptilian species is known to occur on the refuge through observation. A formal survey of all species on the refuge is needed to document species diversity and to provide the information needed for management.

# Strategies:

- Conduct a systematic amphibian and reptile survey of available habitats on the refuge.
- Conduct a survey of mammalian species on the refuge and adjust management as appropriate to provide habitat for endemic species, particularly species of concern.
- Cooperate closely with the NERR, nongovernmental organizations such as the Nature Conservancy and Audubon Society, universities, and volunteers in coordinating and conducting systematic surveys for the various taxa.

**Objective 1-5:** <u>Wet Pine Savanna</u> – Within 15 years of CCP implementation, restore 2,500 acres of wet pine savanna habitat, supporting primarily grassy-herbaceous dominated conditions to benefit grassland birds.

<u>Discussion</u>: As discussed in Chapter II, five percent or less of the original acreage of wet pine savanna habitat remains in the Atlantic/Gulf Coastal Plain; it is one of the most endangered ecosystems in the country. Decades of fire suppression coupled with the lack of prescribed fire have had a dramatic adverse effect on the size and distribution of wet pine savannas.

Priority species of wet pine savanna include <a href="Extremely High Priority"><u>Extremely High Priority</u></a> yellow rail (ground wintering), Bachman's sparrow (ground-nester), Henslow's sparrow (ground, wintering), southeastern American kestrel (pine cavity-nester, forages on ground); <a href="High Priority"><u>High Priority</u></a> brown-headed nuthatch, field sparrow (ground, wintering), Le Conte's sparrow (ground, wintering); <a href="Moderate Priority"><u>Moderate Priority</u></a> sedge wren (ground, wintering), grasshopper sparrow (ground, wintering), palm warbler (shrubs/ground, wintering); <a href="Local and Regional Interest"><u>Local and Regional Interest</u></a> loggerhead shrike (tree- or shrub-nesting, forages on ground); also includes northern bobwhite (ground-nester) as part of this community.

# Strategies:

- Restore hydrology.
- Reduce stocking so that remaining pines are widely spaced (meeting definitions of being "non-stocked," or those describing crane habitat)
- Promote grassy-herbaceous ground cover through appropriate use of prescribed fire
- Monitor bird population responses to habitat restoration using direct count, point count, and transect (project prairie bird) protocols focusing on breeding Bachman's and wintering Henslow's sparrows.
- Determine whether breeding southeastern American kestrel occur on refuge lands and whether placing nest boxes would attract more of them.
- In combination with Mississippi Sandhill Crane NWR, establish at least three replicate sites of similar conditions so as to assess both within and between variations in savanna conditions in supporting breeding bird populations.
- Use point counts in each of six discrete savannas; survey a total of 60 point counts once
  per nesting season to monitor breeding bird populations to measure whether increases in
  priority species populations occur, focusing on breeding Bachman's sparrows.
- In combination with Mississippi Sandhill Crane NWR, establish at least three replicate sites of similar conditions so as to assess both within and between variations in savanna conditions in supporting winter bird communities. Establish at least three transects 100 meters long (at least 200 meters apart) in each of six discrete savannas (three presently existing and three savannas to be restored; total of 18 transects) use project prairie bird protocol (<a href="www.tpwd.state.tx.us/nature/birding/prairie birds">www.tpwd.state.tx.us/nature/birding/prairie birds</a>) to count wintering bird populations (as other areas are restored, add new transects), focusing on wintering Henslow's sparrows.

**Objective 1-6:** <u>Forested Wetlands</u> – Within 15 years of CCP implementation, restore forest structure to promote super-emergent trees, cavities, and understory structure on approximately 2,000 acres to benefit migratory land birds.

<u>Discussion</u>: The forested wetlands at Grand Bay NWR include mesic hardwood-pine, bottomland hardwoods, hydric drains, cypress-tupelo domes, and forested bayheads. The general emphasis for forested wetlands should be on passive management, principally hammocks, bottomland hardwoods, and cypress domes. Remnant cypress domes should be allowed to mature with little need for active management, though some thinning may be prudent to encourage release of the larger trees to become larger, faster.

Overall, if future active management is to be considered, then the future desired condition of hardwood forests would be to emphasize (1) increasing stand structural diversity by favoring retention of the largest trees (removing surrounding potentially competing trees); (2) opening up stands allowing light to reach the ground in support of better understory structure; and (3) group selection-sized openings to further structural complexity and support regeneration of shade-intolerant tree species (oaks) where needed.

Priority species associated with forested wetlands include <a href="Extremely High Priority">Extremely High Priority</a> swallow-tailed kite; <a href="High Priority">High Priority</a> Swainson's warbler (nests dense understory, forages open moist-ground), American woodcock (winter [breed?]) dense understory, but forages open moist-ground), northern parula (breeding canopy, Spanish moss), hooded warbler (dense understory), yellow-throated warbler (breeding canopy, spanish moss), wood thrush (breeding midstory, forage moist-ground); <a href="Moderate Priority">Moderate Priority</a> Kentucky warbler (nest patches of dense ground cover), yellow-billed cuckoo (breeding midstory and canopy), prothonotary warbler (cavity-nesting, usually in trees over open water), acadian flycatcher (breeding open midstory), yellow-throated vireo (breeding open canopy), summer tanager (breeding open canopy); <a href="Local and Regional Interest">Local and Regional Interest</a> wood duck (cavity-nesting over or near open water), whip-poor-will (wintering ground, roost in trees), eastern wood-pewee (breeding open canopy), and black-and-white warbler (winter).

# Strategies:

- Establish at least 10 control plots, emphasizing passive management where only monitoring of bird populations and vegetation will occur.
- Establish at least 10 experimental plots emphasizing management without use of heavy equipment (i.e., noncommercial thinning, timber stand improvement through chemical injection, chainsaws), to reduce stocking while achieving other desired stand characteristics and monitoring bird population and vegetative responses.
- Establish at least 10 experimental plots emphasizing more active management with minimal use of heavy equipment (thinning to shelterwood, retention of largest trees, culls for cavities, and group selection for regeneration), to reduce stocking while achieving other desired stand characteristics and monitoring bird population and vegetative responses.
- Monitor bird population responses to habitat restoration using at minimum point counts
  which will include data for both canopy and understory species, but also considering more
  involved protocols such as those used in Bbird or MAPS focusing on breeding Swainson's,
  hooded, prothonotary, and Kentucky warblers and acadian flycatcher.
- At a minimum, establish 10 or more point counts at each of the 30+ plots (total of 300 point counts) and collect pre-treatment data for at least two years to establish baseline and continue through post-treatment. These data will include some information on canopy species, but may not provide the best data to assess treatment effects.
- Consider employing more involved protocols to address not only species occurrences, but also their relative rates of reproductive success and/or post-fledging survival in response to management protocols, with focus on all understory and ground nesting species.

**Objective 1-7:** <u>Fire Management</u> – Utilize prescribed fire to manage habitat and reduce hazardous fuels on approximately 5,000 acres; attempt to set prescribed fires on a 2-3 year rotation with 50 percent of burns during the growing season, and suppress wildfires.

<u>Discussion</u>: Since the 1950s, suppression of wildfires in Jackson County has led to the decline and disappearance of Mississippi sandhill crane habitat and wet pine savannas, as well as an unnatural buildup of hazardous natural fuels in the form of flammable shrubs, vines, and planted pine on and around the refuge. The 2001 National Fire Plan directs the federal fire fighting agencies to manage fuels

and reduce the threat to life, private and public property, and natural resources posed by this condition. Management ignited prescribed fire will be one of the tools used to both reduce the threat of wildfire and restore and maintain the wet pine savannas.

There have been 275 wildfires from 1980 to 2003. Sixty-two percent of these fires have been caused by arson and 21 percent caused by debris pile burns. Areas where fuel loadings are high with fine dead fuels and thick loads of brush, common on the refuge, allow fires with rapid rates of spread and higher fire intensities. Since 1980, about half of the wildfires that have burned on or around the refuge have exceeded 10 acres; 84 percent of all fires have been contained at less than one acre. There have been 44 fires or approximately two per year that exceed 100 acres, which are considered large fires. It is noteworthy that the average fire size at Grand Bay NWR is 79 acres, compared to 59 acres at Mississippi Sandhill Crane NWR; and 20 percent of Grand Bay fires reach 100 acres or more, compared to 13 percent at Mississippi Sandhill Crane NWR.

The hazardous fuels of the refuge are made up of both dead and living plant matter. Accumulations of fine dead fuels include pine litter and cured grasses which provide the tinder to ignite fast moving fires that spread through the crowns of woody shrubs and pines which are the live fuels that then burn with long flame lengths. Invasive cogongrass is increasing the fire hazard where it is replacing the native grasses in abundance and increasing the intensity and severity of the fires.

The increase in the quantity of hazardous fuels over time has also had a negative impact on the wintering habitat for migratory birds like the Henslow's sparrow. Native savanna plant species, such as wiregrass, longleaf pine, pitcher plants and other unique carnivorous plant species, are also significantly impacted by accumulating fuels as shrubs increase and spread into the wet savannas.

One of the primary purposes of the refuge is to restore native savanna habitat (See Savanna Goals) for the Mississippi sandhill crane to use as nesting and rearing habitat. A large part of the restoration of the savanna lies in the ability to use fire to initially reduce the amount of unwanted trees and shrubs on the refuge, then to use fire to maintain growing season burns to promote the growth of native plant species.

Many plant species that occur in the pine savannas are fire dependent, that is, they require growing season burns for reproduction or have adapted characteristics that enable them to survive fire better than other species. Wiregrass (*Aristida berychiana*) is one good example of this; it requires growing season fires for flowering, thus it cannot reproduce sufficiently without a growing season burn. The longleaf pine (*Pinus palustris*) is able to survive fires as a seedling stage, the only tree species in Mississippi with this ability. In addition, there are many species that can only survive in areas that are open and provide full to mostly full sunlight. Species such as the carnivorous sundews, pitcher plants, and butterworts require sunny open habitats with little shrub or tree encroachment. Fire is a key management tool to keep areas open and maintained as grass dominated habitats.

Both seasonality and frequency play a role in effectively managing wet pine savannas as open, grass dominated, species rich plant habitats. While dormant season burns may be required for the initial treatment of fuels and reduction of woody growth in a savanna, frequent growing season burns are required for maintaining open savanna habitat. It is believed that the natural fire frequency in the wet pine savannas was every 2–5 years with fire naturally occurring most often during the growing season. Fires in this habitat type were thought to be in high frequency, but of lower intensity and severity.

In addition to reducing the competition of woody vegetation into the savannas, fire is also used as a tool to reduce unwanted and/or invasive species. Fire has helped to reduce unwanted species such as Chinese tallow tree (*Sabium sebiferum*) and others from encroaching into the refuge.

# Strategies:

#### Fuel reduction

- Estimate fuel loads using established standardized protocols.
- Prioritize areas with hazardous fuel build up that pose a threat to life, property, and natural resources.
- Use high severity fires to initially reduce heavy fuel accumulations of shrubs and unwanted timber species.
- Use low to moderate severity fires on a 2–5 year return interval to maintain acceptable fuel loads
- Use dormant or growing season burns to reduce and maintain fuel loads.
- Coordinate all fire activities with resource specialist or biologist as needed on an individual event basis.
- Monitor results of burns using monitoring protocols, photo-points, and plots established throughout refuge.

## Maintenance of pine savanna habitat

- Use 2–3 year fire return intervals in areas of acceptable fuel loads.
- Use growing season fires every two years in wiregrass/savanna compartments and every three years on other non-wiregrass compartments. If growing season burns are not possible in a given compartment, burn in the dormant season within the following year.
- Use low to moderate severity fires to maintain plant species.
- Monitor response of species with established monitoring protocols.

**Objective 1-8:** <u>Controlling Invasive Species</u> – In partnership with NERR, annually control 50 acres of cogongrass and Chinese tallow, while controlling other invasives opportunistically.

<u>Discussion</u>: Cogongrass (*Imperata cylindrica*), an exotic grass that has invaded many disturbed sites along the Gulf Coast, can cause an increase in rate of spread and intensity of fire behavior that makes fires difficult to control. Cogongrass has no wildlife value and displaces native vegetation, forming monoculture stands. It has also lowered the diversity of native plants within disturbed savannas and is threatening the pristine savannas on Gulf Coast refuges. To reduce the threat to firefighter safety, private property, and natural resources, a combination of mechanical, chemical, and prescribed fire treatments will be required to control cogongrass.

Cogongrass is native to southeast Asia and infests nearly 500 million acres of plantation and agricultural land worldwide. It has become naturalized in the southeastern United States within the last fifty years, with Alabama, Mississippi, and Florida having extensive acreages of roadway and pasture infested with cogongrass. Cogongrass first appeared in the area around Grand Bay,

Alabama, as an escape from Satsuma orange crate packing in 1912. In 1921, it was intentionally introduced from the Philippines into Mississippi as possible forage. Cogongrass was also introduced intentionally into Florida in the 1930s and 1940s as potential forage and for soil stabilization purposes.

Extensive research into the control of cogongrass has been conducted on three continents. Burning, cultivation, cover crops, and herbicides have been tried, meeting with varying degrees of success. To eliminate cogongrass, its rhizomes must be destroyed to avoid regrowth. Cultivation and herbicides have been the two control strategies used most often. One of the oldest and most successful methods is to deep plow or disk several times during the dry season to desiccate the rhizomes and exhaust the food reserves. It is essential to cut to a depth of at least six inches to ensure that most, if not all, of the rhizomes have been cut. Results from these practices are evident when observing cogongrass growing up to the edge of a cultivated field with no evidence of spread into the field itself.

The Chinese tallow tree (*Sapium sebiferum*), a fast-growing, nonnative, small to medium-sized tree, was first introduced into the United States from China in the late1700s (reportedly by Benjamin Franklin) as an ornamental. It is in the process of transforming the Southeastern Coastal Plain. It typically grows on elevated and undisturbed ground along fencerows and levees, where it crowds out native species. Chinese tallow establishes itself in endangered coastal prairies and transforms them into biotically depauperate forests, lacking in both native plant and animal species.

Chinese tallow can reach reproductive age in as few as three years and can remain productive for at least 60 years. It does not appear to have a preference for disturbed over undisturbed areas and can grow in a variety of places, in both full sunlight and shade. It is more tolerant of salinity and flooding than many native species.

Once established, Chinese tallow is very hard to eradicate. Trees can be chopped down, roots dug up and removed, and herbicides used, but aggressive seedlings continue to sprout for years. Fire can keep Chinese tallow in check when the tree density is low, but since tallow can suppress fuel species, fire can go up to a stand and then go out from lack of fuel, leaving the tallow relatively unharmed. Tallow can resprout if top-killed as well as root at some distance from the original stem.

Herbicidal methods appear to be the most effective option for control of Chinese tallow at this time. Simply cutting tallow trees down results in extensive root and stump sprouting. Biological control is being pursued as a long-term option, but requires lengthy field research in the native range of Chinese tallow to find insects, or pathogens, that are host-specific. The best control methods for this species on Gulf Coast refuges have been herbicides on levees and manipulation of fields in which it grows. However, the tallow tree is a very resilient species, and tends to re-sprout shortly after the herbicide is no longer available.

#### Strategies:

# Cogongrass

- Utilize herbicides such as glyphosate and imazapyr (Arsenal or Chopper), which have provided excellent control of cogongrass in trials and practice.
- Use an integrated approach to cogongrass control that combines burning, tillage, (mechanical disturbance), and chemical applications.

- Initially, burn or mow cogongrass to remove excess thatch and older leaves, which initiate
  regrowth from the rhizomes, thereby reducing rhizome biomass. This also allows
  herbicides to be applied to only actively growing leaves, maximizing herbicide absorption
  into the plant. Ideally, burning should occur in the summer.
- Arrange for a one- to four-month regrowth period, which has been shown to provide a sufficient level of leaf biomass for herbicide treatment.
- If tillage can be incorporated, then a discing treatment directly following a burn is the best approach. This further depletes the rhizome reserve through dessication (drying out) and increases the density of shoots.
- Once good control of cogongrass has been achieved, it is critical to introduce desirable plant cover as swiftly as possible to prevent cogongrass from re-infesting the area.

#### Chinese tallow tree

- Stay abreast of advances in control methods for Chinese tallow.
- While plants are actively growing, excellent control is being achieved with triclopyr (Garlon 4) and a mineral or vegetable oil adjuvant, designed for basal applications.
- Make basal bark applications by applying herbicide directly to the bark around the circumference of the tree up to 15 inches above the ground. Using hand-held equipment (paintbrush) or backpack sprayers, thoroughly wet the area to obtain good control.
- To control resprouting of freshly cut stumps, use a 20 percent solution of Triclopyr. Spray the root collar area, sides of the stump, and the outer portion of the cut surface including the cambium until thoroughly wet. Apply herbicide within 30 minutes of cutting.
- The best time to initiate herbicidal control of Chinese tallow is during the spring months; the trees are breaking dormancy and the sap is rising. Also, there are no seeds being produced. During this time, either the cut stump or basal bark treatment is effective.

## RESOURCE PROTECTION

Goal 2: Identify, conserve, and protect natural and cultural resources through partnerships, land protection programs, and law enforcement.

<u>Discussion</u>: As described above, the refuge partners closely with Grand Bay NERR in all aspects of refuge management, including resource protection. The refuge has programs in land acquisition, cultural resources, and law enforcement, all related to natural and cultural resources protection on the refuge.

**Objective 2-1:** <u>Land Acquisition</u> – Acquire 100 percent of lands within the approved acquisition boundary within 15 years of CCP implementation.

<u>Discussion</u>: Grand Bay NWR was established in 1992 with an acquisition boundary of 12,100 acres. In 1997, a 2,700-acre expansion was approved to bring under management a section of the scenic

Escatawpa River. In 2003, a 665-acre expansion was approved to conserve valuable near-shore barrier islands habitat and enable the Service to acquire a small tract with a metal storage building which could be utilized as a refuge maintenance facility. The Service has acquired a total of 10,188 acres at Grand Bay NWR.

# Strategies:

- Identify all inholders, update address and contact lists, and inquire as to willingness to sell.
- Work closely with partnering organizations such as The Nature Conservancy, The Conservation Fund, NERR, and others to acquire land.
- Pursue the potential exchange of isolated refuge tracts (former Farmers Home Administration [FmHA] properties) for inholdings within the refuge acquisition boundary.
- Continue to update the Land Acquisition Priority System (LAPS) submissions for the refuge in order to receive project funding.
- By 2008, develop an outreach program that provides information on land acquisition and non-traditional land protection programs such as management agreements, leases, and conservation easements for the benefit of landowners within the acquisition boundary.
- Focus land acquisition efforts on properties adjacent to existing refuge lands in order to consolidate the refuge land base and provide more opportunities for prescribed burning.

**Objective 2-2:** <u>Cultural Resources</u> – Within 15 years of CCP implementation, develop and begin to implement a Cultural Resources Management Plan (CRMP).

<u>Discussion</u>: A number of aboriginal earth and shell middens are located beside rivers and bayous in and around the refuge. Most consist of earth and shell accumulations, remainders of centuries of use as seasonal encampments and food processing sites. The middens are found mainly along the remnant river levees of the historic Escatawpa River channel, now known as the Bayou Cumbest, Crooked Bayou, and Heron Bayou systems. At least six archaeological or cultural resource surveys have been conducted in the Grand Bay area, though most of these surveys have not contributed new knowledge about the region's past. To date, the refuge has not been systematically surveyed for cultural and archaeological resources, but the presence of additional prehistoric and/or historic resources would be expected.

## Strategies:

- Within 10 years of CCP implementation, conduct a Phase I archaeological survey of the non-flooded areas of the refuge by qualified personnel, as a necessary first step in cultural resources management.
- Conduct a Phase II investigation if archaeological resources are identified during the Phase I survey. In this, the eligibility of identified resources for listing on the National Register of Historic Places (NRHP) is evaluated prior to any disturbance.
- Conduct a Phase III data recovery if resources identified in Phases I and II are determined to be eligible. This will recover data and mitigate adverse effects of any undertaking.

- Follow procedures outlined in CRMP for consultation with RHPO, SHPO, and potentially interested American Indian tribes.
- Follow procedures detailed in CRMP for inadvertent discoveries of human remains.
- Ensure archaeological and cultural values are described, identified, and taken into consideration prior to implementing undertakings.
- Develop a step-down plan for surveying lands to identify archaeological resources and for developing a preservation program.

## Objective 2-3: Law Enforcement – Provide 2.0 FTE law enforcement officers.

<u>Discussion</u>: One full-time law enforcement officer is stationed at Grand Bay NWR but his services are shared with the two other refuges (Mississippi Sandhill Crane and Bon Secour) in the three-refuge complex. The officer does not have a boat and other necessary equipment to conduct water patrols. Law enforcement on the refuge cooperates closely with state and local law enforcement agencies. Overall, law enforcement on the refuge has been minimal; typical violations are of hunting and dumping regulations.

## Strategies:

- Continue to cooperate closely with Mississippi and Alabama game and fish wardens, county sheriffs, and local police departments on and off the refuge.
- Maintain boat (Boston Whaler) and related equipment to use in water patrols.
- Continue to work closely with local citizens on crime solving and prevention.
- Expand educational efforts with surrounding communities with regard to hunting and fishing regulations on the refuge and proper disposal of litter, refuse, garbage, and debris.

## **VISITOR SERVICES**

Goal 3: Provide opportunities for quality wildlife-dependent public uses, leading to greater understanding and enjoyment of fish, wildlife, and the Gulf Coast ecosystems contained within the refuge.

<u>Discussion</u>: Grand Bay NWR receives about 700 visitors annually, which is low compared to other refuges. This relatively low visitation is due to several factors: the newness of the refuge, its small staff (one full-time employee), its limited visitor use facilities and programs, and its focus to date on acquisition of valuable habitats within the acquisition boundary, rather than on building up its visitor services program. The refuge has also tended to rely on the Grand Bay NERR to offer recreational and educational opportunities to the public. Fishing, hunting (waterfowl, mourning doves, white-tailed deer, and feral hogs), wildlife observation and photography, and boating in tidal marshes are the managed recreation uses on the refuge.

**Objective 3-1:** <u>Visitor Services Plan</u> – Within three years of CCP implementation, develop a Visitor Services Plan to be used in managing public use facilities and opportunities on the refuge.

<u>Discussion</u>: The refuge does not have a Visitor Services Plan. After the CCP is implemented, the refuge will develop a step-down Visitor Services Plan. Issues related to refuge management will be addressed in this step-down plan. Current and future staffing needs to implement the recommendations within the CCP and step-down plan will also be addressed. The plan will include budgetary needs and current databases such as RONS and MMS and will explore opportunities for funding and partnerships to help the refuge accomplish the recommendations within the plan. The plan will include a system for monitoring and evaluating the effectiveness of the visitor services program annually.

#### Strategies:

- Following the CCP, develop a Visitor Services Plan that reflects current legislation,
  Director's orders, initiatives, policy, the purpose of Grand Bay NWR, and the mission of
  the Refuge System and the Service. The plan should also address the current and future
  visitor services and recreation needs of refuge visitors.
- Work closely with NERR when developing the refuge Visitor Services Plan.
- Work closely with NERR to include refuge public use in NERR visitor/education planning (Public Access Policy p. 80 of RMP).
- Work with NERR to develop visitor impacts research (hunting, boat impacts, etc.).

**Objective 3-2:** <u>Visitor Center</u> – In partnership with NERR, operate new joint research, office, and education facility/visitor center to provide benefits to refuge visitors.

<u>Discussion</u>: In partnership with NERR, the refuge is in the process of developing a joint visitor center to welcome refuge visitors and provide educational and interpretive opportunities. This center will be located near the existing office complex alongside Bayou Heron Road. Building plans and specifications had already been prepared when Hurricane Katrina smashed into Mississippi in August 2005; existing facilities were badly damaged. Katrina also delayed ground-breaking on the new building, which was to have occurred in 2006, because the plans had to be revised to raise the floor of the joint office-visitor center facility by several additional feet to provide greater protection from storm surges.

#### Strategies:

- Provide visitors to the visitor center with a basic level of understanding that a consortium
  of agencies are involved with the management of Grand Bay, without getting bogged
  down in multiagency missions and messages.
- Work with NERR to develop a joint theme of managing and protecting coastal biodiversity; natural and cultural history messages are linked to the importance of stewardship to maintain biodiversity.
- Work with NERR, the Service's Regional Office, and professional contractor(s) to provide interesting, interactive exhibits that will appeal to a cross-section of the visiting public.
- Provide annual orientation/appreciation day at the Escatawpa Trail head and the I-10
  Welcome Center to show support of the Service partnership with Mississippi Department
  of Transportation and encourage trail use to the traveling public.

- Use visitor center as a focal point of volunteer activities.
- Provide effective directional signage for the visitor center along Bayou Heron Road, I-10, and U.S. 90.
- Ensure adequate parking facilities at visitor center.
- Partner with NERR to develop a short ½- or ½-mile interpretive loop trail starting from and returning to the visitor center parking lot. Engage volunteers or other partners in the preparation of interpretive stations or posts and the preparation of a brochure to accompany the trail.

**Objective 3-3:** <u>Fishing and Hunting</u> – Continue to allow fishing and provide hunting for deer, squirrel, and waterfowl consistent with state regulations and seasons.

<u>Discussion</u>: Fishing is perhaps the most popular recreational activity undertaken at Grand Bay NWR. The refuge's diverse array of salt marshes, bayous, and grass beds serves as nursery areas and breeding and feeding grounds for shrimp, red drum, speckled trout, blue crab, and oysters, among other species. Outstanding fishing opportunities are available locally, though it is unclear from reading the refuge brochure and website precisely what these opportunities are and which agencies are involved. A public boat launch facility is located on Bayou Heron Road.

The refuge currently has a small hunting program, which began in 2001, after approval of a hunt plan in 1999. Hunting is permitted for white-tailed deer, feral hogs, squirrel, geese, ducks, coots, and mourning doves on designated areas of the refuge, subject to state regulations and conditions outlined in the Grand Bay NWR Hunting Regulations brochure. These hunts are non-quota and require a signed refuge hunt regulations brochure and permit, which is available at the Grand Bay NWR office. Commercial guides are prohibited. There are no hunter check stations on the refuge. Hunters are currently allowed access to the Oak Grove birding trail, which may create potential user conflicts and safety issues with non-consumptive trail users.

# Strategies:

# Fishing

- Law enforcement should work to eliminate any illegal commercial fishing occurring on the refuge.
- Revise the fishing brochure and refuge web site to adequately address sport fishing opportunities and the role the two agencies play in offering fishing opportunities.
- Place a regulatory kiosk (do/don't) at all boat launch areas that access the refuge.

## Hunting

• Revise the hunt brochures and provide a better map and better organization of the information (better layout that is more easily read and understood; work with Regional Office Visitor Services to improve).

- Investigate where hunters obtain the brochure and determine if there are outlets where they can get state and refuge permits at the same time.
- As other uses increase, limit hunting (time, zone) around new visitor center and Oak Grove Birding Trail.
- Include hunting as a public use opportunity on websites and future general brochure.
- Consider the need for a hunter check station at a central point on the refuge to collect hunter use information needed for better game management.

**Objective 3-4:** Environmental Education and Interpretation – With limited refuge support, NERR continues EE and interpretation at current levels, including participation in community events, offsite and onsite environmental education, guided tours, and interpretive trails.

<u>Discussion</u>: The EE program at Grand Bay NWR is managed by the Grand Bay NERR. Offsite environmental education conducted by the refuge manager includes presentations to schools, garden clubs, and organizations, pre- and post-field trip briefings, and participation in National Wildlife Refuge Week. The refuge also relies upon the Grand Bay NERR staff to provide most interpretation at the refuge. The refuge manager participates in National Wildlife Refuge Week every October.

# Strategies:

- Work with NERR to develop an Environmental Education Step-down Management Plan.
- Work with NERR to develop environmental education programs that include refuge messages.
- Request assistance from Service's environmental education specialist.
- Use Service interns to assist with environmental education program.
- Work with NERR to develop interpretive information (brochures, panels, exhibits) that include refuge messages.
- Develop interpretive panels for trailhead kiosk at Oak Grove trail, pitcher plant area, boat ramp, I-10 Mississippi Welcome Center, and possible other areas such as the visitor center.
- Design kiosks so panels can be easily replaced and updated as information changes.
- Develop interpretation panels for the complex (Grand Bay, Mississippi Sandhill Crane, and Bon Secour NWRs on the trail at the Welcome Center).

**Objective 3-5:** <u>Wildlife Observation and Photography</u> – In partnership with NERR, maintain current programs and facilities.

<u>Discussion</u>: At the present time, Grand Bay NWR has limited opportunities for wildlife observation. The refuge is cooperating with the NERR to expand these. The educational pavilion at the Bayou

Heron Boat Launch offers some staff-guided wildlife observation and photography opportunities. Visitors with boats can access the Bayou Heron Boat Launch and have wildlife observation opportunities in Gautier Bayou, Bayou Heron, and Grand Bay.

Birding is one of the most popular forms of wildlife observation on the refuge. Viewing opportunities include wintering flocks of ducks and wading birds in the bayou, songbirds in the trees and shrubs, and harriers and hawks hunting over the savanna. The Oak Grove birding trail is off Bayou Heron Road; a kiosk has been developed but not yet placed at the trailhead.

The two-mile Escatawpa Trail, part boardwalk and part gravel, is being developed in partnership with the Mississippi Interstate Welcome Center. This is intended to be a handicapped-accessible trail and would provide several benches for resting and wildlife viewing opportunities.

Grand Bay NERR has created a visitor's field journal with mammal, bird, amphibian, butterfly, reptile, and plant checklists for use by visitors to the Grand Bay NERR and the Grand Bay NWR. The NERR also provides specialized group on-demand boat tours leaving from the Bayou Heron Boat Launch. These tours promote wildlife observation and photography on Grand Bay NWR and Grand Bay NERR. Currently, there are no auto tour routes on the refuge.

#### Strategies:

- Coordinate with NERR to develop wildlife observation opportunities, such as observation opportunities at the Pitcher Plant Bog, an elevated observation platform at "Goat Farm" to look out over the marsh, or a canoe-kayak trail through the bay and bayous.
- Coordinate with NERR to develop either permanent or portable photo blinds.
- Work with NERR to develop a wildlife photography workshop.
- Develop computer-based brochures (especially checklists) that can be printed by visitors as needed (or downloaded off web).

### REFUGE ADMINISTRATION

Goal 4: In cooperation with Grand Bay NERR, provide for sufficient staffing, facilities, and infrastructure to implement a comprehensive refuge management program to protect and manage the natural and cultural values of the refuge's habitats and fulfill the refuge's purposes, goals, and objectives.

<u>Discussion</u>: A small staff—one full-time employee, the refuge manager—has forced Grand Bay NWR to focus its efforts on acquisition and protection of additional lands within the authorized acquisition boundary. There has been limited capability to carry out active habitat and wildlife management, visitor services, or expansion of visitor facilities and opportunities on the refuge. An active support of and partnership with the NERR has enabled the refuge to implement certain programs typically undertaken on national wildlife refuges.

**Objective 4-1:** <u>Staffing</u> – Maintain current staff of two, including refuge manager and law enforcement officer. Add park ranger, biologist, biological technician, equipment operator, and law enforcement officer for a total of seven FTEs.

<u>Discussion</u>: The positions listed above are those the planning team believes are necessary to fully implement this CCP.

# Strategies:

- The biologist and biological technician will be charged with managing and restoring Grand Bay's forests and related habitats, in particular wet pine savanna, but also flatwoods and forested wetlands. They will develop a forest management plan and fire management plan for the refuge. They will also be responsible for developing and implementing a prescribed fire program and a fire suppression program as key parts of the fire management plan. In addition, they will plan and direct timber harvests on the refuge.
- The biologist and biological technician will be responsible for wildlife and fisheries management on the refuge. Primary responsibilities include planning and implementing refuge hunts, participating in fisheries management in partnership with the state, surveys and inventories of wildlife taxa, and protection of threatened and endangered species, including the Mississippi sandhill crane, if the decision is taken to reintroduce the crane at Grand Bay NWR.
- The equipment operator will utilize a variety of light and heavy equipment in the management and manipulation of habitat and the maintenance and repair of refuge equipment and facilities and infrastructure.
- A law enforcement officer will serve the refuge, staff, and visitors in the areas of public safety, resource protection, and crime solving and prevention.
- The park ranger will coordinate with NERR to develop environmental education, interpretation, wildlife observation, and wildlife photography opportunities.

# V. Plan Implementation

### INTRODUCTION

Refuge lands are managed as defined under the Improvement Act. Congress has distinguished a clear legislative mission of wildlife conservation for all national wildlife refuges. National wildlife refuges, unlike other public lands, are dedicated to the conservation of the Nation's fish and wildlife resources and wildlife-dependent recreational uses. Priority projects emphasize the protection and enhancement of fish and wildlife species first and foremost, but considerable emphasis is placed on balancing the needs and demands for wildlife-dependent recreation and environmental education.

To accomplish the purpose, vision, goals, and objectives contained in this CCP for Grand Bay NWR, this section identifies the projects, funding and personnel needs, volunteers, partnership opportunities, step-down management plans, monitoring and adaptive management plan, and plan review and revision.

### **PROPOSED PROJECTS**

Listed below are the proposed project summaries and their associated costs for fish and wildlife population management, habitat management, resource protection, visitor services, and refuge administration over the next 15 years. The proposed projects reflect the priority needs identified by the public, the planning team, and the refuge staff based upon available information. These projects were generated for the purpose of achieving the refuge's objectives and strategies. The primary linkages of these projects to those planning elements are identified in each summary.

FISH AND WILDLIFE POPULATIONS AND HABITAT MANAGEMENT

**Control Invasive Plants (Cogon grass, Chinese Tallow, and Japanese Climbing Fern)** First-year cost - \$200,000

Invasive plant species are one of the greatest threats to habitat loss. On the lands within the acquisition boundary of Grand Bay NWR, there are significant concentrations of cogongrass, Chinese tallow, and Japanese climbing fern. Each of these species spreads rapidly without providing any wildlife benefit. Collectively, these nuisance plants displace native vegetation, forming monoculture stands; negatively alter fire behavior during prescribed burns; and reduce wildlife foods via replacing lush forbs and grasses with unpalatable dense stands of invasive plants. Preferred measures to eliminate each of these nonnative species require costly herbicide applications, and remain difficult to accomplish with present staffing levels, partner participation, and existing volunteer pools. Presently about 20 acres of invasive plant species are treated annually but prescribed burning and mechanical treatments are needed to maximize attempts to control infested stands and restore preferred habitat. This project meets Objective 1-8.

# Gain More Knowledge and Improve Management of Rare Plant Communities (Wildlife Biologist)

First-year cost - \$256,000 (combined)

This project will facilitate optimal prescribed fire activities, improve the knowledge of the varied communities of the refuge, and will facilitate scientific research. The aforementioned wet pine savanna and pine flatwoods habitats, which are fire-dependent ecosystems, have high levels of plant

species diversity in their understory. This project will assist in the drafting of fire plans, providing biological input to fire management officials which could aid in prioritizing prescribed fire activity to critical areas (i.e., utilizing fire in conjunction with invasive species management and identifying areas in jeopardy of habitat loss due to fire suppression). This project will also assist in monitoring habitat response as prescribed fires are conducted on the refuge. Due to the diverse habitats found on Grand Bay NWR (wet pine savanna, mesic pine savanna, wet pine flatwoods, mesic pine flatwoods, pine scrub, hydric drains, cypress-tupelo drains, forested bayheads, and estuarine marsh), more knowledge of the floral and faunal communities found on the refuge will improve all management decisions, which is consistent with the Refuge System's mission statement. Furthermore, this position will be critical to fulfill the refuge purpose of establishing a second breeding pair of the endangered Mississippi sandhill cranes on Grand Bay NWR. This project will also spearhead the Service's lead research interests and coordinate the research activities of students and partners (NERR). This project meets Objectives 1-4, 1-5, 1-6, and 1-7.

# **Restore and Enhance Rare Wetland Habitats (Equipment Operator)** First-year cost - \$60,000

Wet pine savanna habitat is a rare and vanishing, fire-maintained, sub-climax vegetation community along the Gulf Coast. Indeed, it is one of the most endangered ecosystems in the country. Decades of fire suppression, coupled with the lack of prescribed fire, have had a dramatic adverse effect on the size and distribution of wet pine savannas. This project—related to Objective 1-5—will fund an equipment operator to maintain and increase the area of this rare habitat on the refuge. It will also fund the restoration and enhancement of up to 2,000 acres of forested wetlands. Objective 1-6.

# **Demolish Unwanted Acquired Structures**

First-year cost - \$125,000

Grand Bay NWR was established in 1992 and has an active land acquisition program. Due to land use history in the southern Alabama/southern Mississippi area, residential, agricultural, commercial, and municipal structures remain on tracts after they are incorporated into the refuge. The most common type of demolition needed is the removal of old home sites (houses, barns, fencing, septic tanks, etc.). A majority of the residents of Pecan and Orange Grove Mississippi are relocating to less flood-prone areas following the devastating landfall of Hurricane Katrina. Demolishing these unwanted structures may involve disposing of potentially hazardous materials such as asbestos, lead paint, storage tanks, and securing wells and septic systems. Removing these unwanted structures will improve habitat and wildlife management and enhance public health and safety on the entire refuge. Objective 1-5, 1-6, 1-7.

# Restore Escatawpa River Bank Adjacent to South Pollock Ferry Road First-year cost - \$125,000

This project involves site cleanup and restoration of the illegal boat houses located at the Pollock Ferry boat launch and restoration of the river bank. After acquiring this particular tract of land from International Paper Company, the refuge has been tasked with addressing illegal residences set up along the banks of the Escatawpa River. These illegal residents have accumulated significant debris piles ranging from household trash to abandoned vehicles. Anticipated cleanup of this site will most likely include abandoned house boats and various types of debris. Following the removal of all of the debris, minimal measures may need to be taken at this location to minimize bank erosion.

# Mississippi Sandhill Crane Reintroduction, Monitoring, and Threat Assessment (Biological Technician)

First-year cost - \$225,000

One of the purposes for the Grand Bay NWR is to establish an experimental, nonessential population of the federally endangered Mississippi sandhill crane. Presently, the only location of these endangered species is found at the Mississippi Sandhill Crane NWR some 20 miles away. Mississippi Sandhill Crane NWR is largely closed to the public. Establishing a second population of Mississippi sandhill cranes at Grand Bay NWR would require monitoring crane behavior, mapping nests, telemetry, construction of release pens, and threat assessment. If an experimental flock is established at Grand Bay NWR, regular threat assessments of public use activities must be reviewed to determine if fishing, hunting, and wildlife observation would negatively affect the cranes. Also nest and bird predation must be monitored and, if applicable, measures taken to facilitate establishment of these federally endangered birds through predator management.

#### RESOURCE PROTECTION

# **Survey Refuge Lands**

First-year cost - \$270,000

This project will contract with surveyors to survey and mark the boundaries of Grand Bay NWR on the ground. In addition, using GPS technology, it will obtain coordinates at boundaries to accurately portray the refuge boundaries on ArcView and GIS maps. This information is crucial to protecting and managing the refuge's land and resources. This project relates to Objective 2-1 on land acquisition. As new lands are acquired, they need to be surveyed and boundaries marked on the ground.

# **Conduct Archaeological Survey**

First-year cost - \$105,000

A number of aboriginal earth and shell middens are located beside rivers and bayous in and around the refuge. At least six archaeological or cultural resource surveys have been conducted in the Grand Bay area, though most of these surveys have not contributed more knowledge about the region's past. To date, the refuge has not been systematically surveyed for cultural and archaeological resources, but the presence of additional prehistoric and/or historic resources would be expected. This project relates to Objective 2-2 on cultural resources.

# Airboat with Trailer and Jon Boat with Motor and Trailer

First-year cost - \$80,000

Much of the refuge is difficult for staff—including law enforcement personnel—to reach, because it is inaccessible except by water. This project will provide an airboat with a trailer and a jon boat with a motor and trailer. Airboats can travel in very shallow water, and indeed, can cross short distances of marsh that are pretty dry. This project will enable refuge management to exert a greater presence on the refuge and exercise more control over what happens; it relates to Objective 2-3 on law enforcement.

### **VISITOR SERVICES**

#### **Cost Share for Joint Office Facilities**

First-year cost - \$314,000

In partnership with NERR, the refuge is in the process of developing a joint visitor center to welcome refuge visitors and provide educational and interpretive opportunities. This center will be located near the existing office complex alongside Bayou Heron Road. Building plans and specifications had already been prepared when Hurricane Katrina smashed into Mississippi in August 2005; existing facilities were badly damaged. Katrina also delayed ground-breaking on the new building, which was to have occurred in 2006, because the plans had to be revised to raise the floor of the joint office-visitor center facility by several additional feet to provide greater protection from storm surges.

# Maintain and Improve Interagency Coordination, Outreach and Partnership Programs (Park Ranger)

Recurring annual cost - \$128,000

This new position will be responsible for maintaining and improving coordination between the refuge and other federal, state, and local agencies. It will also collaborate closely with NERR staff to build on existing outreach programs. In particular, this position will focus on projects and programs related to the environmental education, interpretive, wildlife observation and photography objectives. (Objectives 3-4 and 3-5)

# **Develop and Print Educational Brochures**

First-year cost - \$50,000

This project involves the preparation and printing of educational brochures about Grand Bay NWR, including the refuge's general brochure, birds, wetlands, habitats, and recreational opportunities. It is related to all of the objectives under the Visitor Services goal.

Table 2 summarizes the proposed projects and their associated costs and staffing needs.

### **FUNDING AND PERSONNEL**

The preceding chapters have set forth a vision for the refuge and outlined the management goals, objectives, and strategies needed to realize that vision. The extent to which the refuge can pursue its purposes and achieve its goals depends on the resources made available to the refuge.

Implementing the vision set forth in this CCP will require additions to the organizational structure of the refuge. The existing staff of two—the refuge manager and a law enforcement officer—will intensify their efforts and five new staff members will enable the refuge to expand its wildlife and habitat conservation, resource protection, enforcement, and public education and outreach endeavors. The staffing objective of the CCP recommends providing one biologist, one park ranger, one biological technician, one equipment operator, and one law enforcement officer for a total of five FTEs at Grand Bay NWR (Table 3). Figure 6 shows the refuge's current staffing chart, and Figure 7 shows the proposed staffing chart.

Table 2. Summary of projects with their associated costs and staffing needs

PROJECT TITLE	FIRST YEAR COST	RECURRING ANNUAL COST	STAFF (FTE'S)
Control Invasive Plants (Cogon grass, Chinese Tallow, and Japanese Climbing Fern)	\$200,000		
Improve Knowledge and Management of Rare Plant Communities (Wildlife Biologist)	\$256,000	\$256,000	1
Restore and Enhance Rare Wetland Habitats (Equipment Operator)	\$60,000	\$60,000	1
Demolish Unwanted Acquired Structures	\$125,000		
Restore Escatawpa River Bank Adjacent to South Pollack's Ferry Road	\$125,000		
Mississippi sandhill crane Reintroduction, Monitoring and threat assessment (Bio Tech)	\$225,000	\$225,000	1
Survey Refuge Lands	\$270,000	ł	
Conduct Archeological Survey	\$105,000		
Airboat with trailer and Jon Boat with motor and trailer	\$80,000		
Cost Share for Joint Office Facilities	\$314,000		

PROJECT TITLE	FIRST YEAR COST	RECURRING ANNUAL COST	STAFF (FTE'S)
Maintain and Improve Interagency Coordination, Outreach and Partnership Programs (Park Ranger)	\$128,000	\$128,000	1
Complete CCP and Enhance Public Outreach Opportunities	\$140,000	+	
Develop and Print Educational Brochures	\$50,000		

Table 3. Additional personnel identified to implement the CCP for Grand Bay NWR

Position Title	Grade	Funding Required
Wildlife Biologist	GS-11	\$128,000
Park Ranger	GS-11	\$128,000
Biological Technician	GS-7/9	\$125,000
Law Enforcement Officer	GS-7/9	\$125,000
Equipment Operator	WG-10	\$60,000

Figure 6. Current staffing chart, Grand Bay NWR

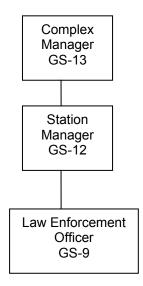
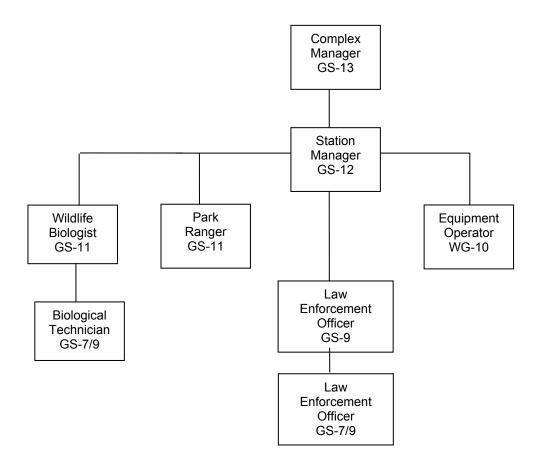


Figure 7. Proposed staffing chart, Grand Bay NWR



### PARTNERSHIP AND VOLUNTEER OPPORTUNITIES

A key element of this CCP is to establish and enhance partnerships with local volunteers, landowners, private organizations, and state and federal natural resource agencies. During the 15-year planning horizon of this CCP, the refuge will cooperate and collaborate even more closely with the Grand Bay NERR, sharing office space and a visitor center as well as resource management and educational programs. In the immediate vicinity of the refuge, opportunities exist to establish and enhance partnerships with Jackson County and Mobile County agencies, including planning agencies and county sheriffs (for law enforcement); local businesses, especially those focused on sport fishing and ecotourism; local landowners; local chambers of commerce; and non-governmental conservation organizations. At regional and state levels, partnerships may be established or enhanced with organizations such as the Mississippi Department of Wildlife, Fisheries, and Parks; Mississippi Department of Marine Resources; Mississippi State University; and the Alabama Department of Conservation and Natural Resources.

#### STEP-DOWN MANAGEMENT PLANS

A comprehensive conservation plan is a strategic plan that guides the future direction of the refuge. A step-down management plan provides specific guidance on activities, such as habitat, fire, and visitor services management. These step-down management plans (Table 4) are also developed in accordance with the National Environmental Policy Act, which requires the identification and evaluation of alternatives and public review and involvement prior to their implementation.

Table 4. Refuge step-down management plans related to the goals and objectives of the CCP

Step-down Plan	Completion Date
Visitor Services Plan	2011
Environmental Education Plan	2013
Hunt Plan Revision	2014
Forest Management Plan	2015
Fire Management Plan	2015
Cultural Resources Management Plan	2023

### MONITORING AND ADAPTIVE MANAGEMENT

Adaptive management is a flexible approach to long-term management of biotic resources that is directed over time by the results of ongoing monitoring activities and other information. More specifically, adaptive management is a process by which projects are implemented within a framework of scientifically driven experiments to test the predictions and assumptions outlined within a plan.

To apply adaptive management, specific survey, inventory, and monitoring protocols will be adopted for the refuge. The habitat management strategies will be systematically evaluated to determine management effects on wildlife populations. This information will be used to refine approaches and determine how effectively the objectives are being accomplished. Evaluations will include ecosystem team and other appropriate partner participation. If monitoring and evaluation indicate undesirable effects for target and non-target species and/or communities, then alterations to the management projects will be made. Subsequently, the refuge's CCP will be revised. Specific monitoring and evaluation activities will be described in the step-down management plans.

#### **PLAN REVIEW AND REVISION**

This CCP will be reviewed annually in development of the refuge's annual work plans and budget. It will also be reviewed to determine the need for revision. A revision will occur if and when conditions change or significant information becomes available, such as a change in ecological conditions or a major refuge expansion. The CCP will be augmented by detailed step-down management plans to address the completion of specific strategies in support of the refuge's goals and objectives. Revisions to the CCP and the step-down management plans will be subject to public review and NEPA compliance.

### **APPENDICES**

# Appendix I. Glossary

Adaptive Management: Refers to a process in which policy decisions are implemented within a

framework of scientifically driven experiments to test predictions and assumptions inherent in management plan. Analysis of results help managers determine whether current management should continue as is or whether it should be modified to achieve desired conditions.

Alluvial: Sediment transported and deposited in a delta or riverbed by flowing

water.

**Alternative:** 1. A reasonable way to fix the identified problem or satisfy the stated

need (40 CFR 1500.2). 2. Alternatives are different sets of objectives and strategies or means of achieving refuge purposes and goals, helping fulfill the Refuge System mission, and resolving issues (Service

Manual 602 FW 1.6B).

**Anadromous:** Migratory fishes that spend most of their lives in the sea and migrate to

fresh water to breed.

**Biological Diversity:** The variety of life and its processes, including the variety of living

organisms, the genetic differences among them, and the communities and ecosystems in which they occur (USFWS Manual 052 FW 1. 12B). The system's focus is on indigenous species, biotic communities, and

ecological processes. Also referred to as Biodiversity.

**Carrying Capacity:** The maximum population of a species able to be supported by a habitat

or area.

Categorical Exclusion

(CE,CX, CATEX,

CATX):

A category of actions that do not individually or cumulatively have a significant effect on the human environment and have been found to have no such effect in procedures adopted by a federal agency

pursuant to the National Environmental Policy Act (40 CFR 1508.4).

**CFR:** Code of Federal Regulations.

**Compatible Use:** A proposed or existing wildlife-dependent recreational use or any other

use of a national wildlife refuge that, based on sound professional judgment, will not materially interfere with or detract from the fulfillment of the National Wildlife Refuge System mission or the purpose(s) of the

national wildlife refuge (50 CFR 25.12 (a)). A compatibility

determination supports the selection of compatible uses and identifies

stipulations or limits necessary to ensure compatibility.

Comprehensive Conservation Plan (CCP):

A document that describes the desired future conditions of a refuge or planning unit and provides long-range guidance and management direction to achieve the purposes of the refuge; helps fulfill the mission of the Refuge System; maintains and, where appropriate, restores the ecological integrity of each refuge and the Refuge System; helps achieve the goals of the National Wilderness Preservation System; and meets other mandates (Service Manual 602 FW 1.6 E).

Concern: See Issue

**Cover Type:** The present vegetation of an area.

Cultural Resource Inventory:

A professionally conducted study designed to locate and evaluate evidence of cultural resources present within a defined geographic area. Inventories may involve various levels, including background literature search, comprehensive field examination to identify all exposed physical manifestations of cultural resources, or sample inventory to project site distribution and density over a larger area. Evaluation of identified cultural resources to determine eligibility for the National Register follows the criteria found in 36 CFR 60.4 (Service Manual 614 FW 1.7).

Cultural Resource Overview:

A comprehensive document prepared for a field office that discusses, among other things, its prehistory and cultural history, the nature and extent of known cultural resources, previous research, management objectives, resource management conflicts or issues, and a general statement on how program objectives should be met and conflicts resolved. An overview should reference or incorporate information from a field offices background or literature search described in Section VIII of the Cultural Resource Management Handbook (Service Manual 614 FW 1.7).

**Cultural Resources:** The remains of sites, structures, or objects used by people in the past.

Designated Wilderness Area:

An area designated by the United States Congress to be managed as part of the National Wilderness Preservation System (Draft Service Manual 610 FW 1.5).

**Disturbance:** Significant alteration of habitat structure or composition. May be natural (e.g., fire) or human-caused events (e.g., aircraft overflight).

**Ecosystem:** A dynamic and interrelating complex of plant and animal communities

and their associated non-living environment.

Ecosystem Management:

Management of natural resources using system-wide concepts to ensure that all plants and animals in ecosystems are maintained at viable levels in native habitats and basic ecosystem processes are perpetuated indefinitely. Endangered Species (Federal):

A plant or animal species listed under the Endangered Species Act that is in danger of extinction throughout all or a significant portion of its range.

Endangered Species (State):

A plant or animal species in danger of becoming extinct or extirpated in the state within the near future if factors contributing to its decline continue. Populations of these species are at critically low levels or their habitats have been degraded or depleted to a significant degree.

Environmental Assessment (EA):

A concise public document, prepared in compliance with the National Environmental Policy Act, that briefly discusses the purpose and need for an action, alternatives to such action, and provides sufficient evidence and analysis of impacts to determine whether to prepare an environmental impact statement or finding of no significant impact (40 CFR 1508.9).

**Environmental Impact Statement (EIS):** 

A detailed written statement required by section 102(2)(C) of the National Environmental Policy Act, analyzing the environmental impacts of a proposed action, adverse effects of the project that cannot be avoided, alternative courses of action, short-term uses of the environment versus the maintenance and enhancement of long-term productivity, and any irreversible and irretrievable commitment of resources (40 CFR 1508.11).

**Estuary:** 

The wide lower course of a river into which the tides flow. The area where the tide meets a river current.

Finding of No Significant Impact (FONSI): A document prepared in compliance with the National Environmental Policy Act, supported by an environmental assessment, that briefly presents why a federal action will have no significant effect on the human environment and for which an environmental impact statement, therefore, will not be prepared (40 CFR 1508.13).

Goal:

Descriptive, open-ended, and often broad statement of desired future conditions that conveys a purpose but does not define measurable units (Service Manual 620 FW 1.6J).

**Habitat:** 

Suite of existing environmental conditions required by an organism for survival and reproduction. The place where an organism typically lives.

**Habitat Restoration:** 

Management emphasis designed to move ecosystems to desired conditions and processes, and/or to healthy ecosystems.

**Habitat Type:** See Vegetation Type.

**Improvement Act.:** The National Wildlife Refuge System Improvement Act of 1997.

**Informed Consent:** The grudging willingness of opponents to "to along" with a course of

action that they actually oppose (Bleiker).

**Issue:** Any unsettled matter that requires a management decision, e.g., an

initiative, opportunity, resource management problem, threat to the resources of the unit, conflict in uses, public concern, or other presence of an undesirable resource condition (Service Manual 602 FW 1.6K).

Management Alternative:

See Alternative

Management Concern: See Issue

Management See Issue

**Opportunity:** 

**Migration:** The seasonal movement from one area to another and back.

**Mission Statement:** Succinct statement of the unit's purpose and reason for being.

**Monitoring:** The process of collecting information to track changes of selected

parameters over time.

(40 CFR 1500).

National Environmental Policy Act of 1969 (NEPA):

Requires all agencies, including the Service, to examine the environmental impacts of their actions, incorporate environmental information, and use public participation in the planning and implementation of all actions. Federal agencies must integrate NEPA with other planning requirements, and prepare appropriate NEPA documents to facilitate better environmental decision making

National Wildlife Refuge System Improvement Act of 1997 (Public Law 105-57): Under the Refuge Improvement Act, the Fish and Wildlife Service is required to develop 15-year comprehensive conservation plans for all national wildlife refuges outside Alaska. The Act also describes the six public uses given priority status within the NWRS (i.e., hunting, fishing, wildlife observation, wildlife photography, and environmental education and interpretation).

National Wildlife Refuge System Mission:

The mission is to administer a national network of lands and waters for the conservation, management, and where appropriate, restoration of the fish, wildlife, and plant resources and their habitats within the United States for the benefit of present and future generations of Americans.

National Wildlife Refuge System:

Various categories of areas administered by the Secretary of the Interior for the conservation of fish and wildlife, including species threatened with extinction; all lands, waters, and interests therein administered by the Secretary as wildlife refuges; areas for the protection and conservation of fish and wildlife that are threatened with extinction; wildlife ranges; games ranges; wildlife management areas; or waterfowl production areas.

**National Wildlife** 

Refuge:

A designated area of land, water, or an interest in land or water within

the Refuge System.

**Native Species:** Species that normally live and thrive in a particular ecosystem.

Notice of Intent (NOI): A notice that an environmental impact statement will be prepared and

considered (40 CFR 1508.22). Published in the Federal Register.

**Noxious Weed:** A plant species designated by federal or state law as generally

possessing one or more of the following characteristics: aggressive or difficult to manage; parasitic; a carrier or host of serious insect or disease; or nonnative, new, or not common to the United States, according to the Federal Noxious Weed Act (PL 93-639), a noxious weed is one that causes disease or had adverse effects on man or his

environment and therefore is detrimental to the agriculture and commerce of the Untied States and to the public health.

**Objective:** A concise statement of what we want to achieve, how much we want to

achieve, when and where we want to achieve it, and who is responsible for the work. Objectives derive from goals and provide the basis for determining strategies, monitoring refuge accomplishments, and evaluating the success of strategies. Making objectives attainable, time-specific, and measurable (Service Manual 602 FW 1.6N).

Plant Association: A classification of plant communities based on the similarity in

dominants of all layers of vascular species in a climax community.

**Plant Community:** An assemblage of plant species unique in its composition; occurs in

particular locations under particular influences; a reflection or integration of the environmental influences on the site such as soils, temperature, elevation, solar radiation, slope, aspect, and rainfall;

denotes a general kind of climax plant community.

**Preferred Alternative:** This is the alternative determined [by the decision-maker] to best

achieve the refuge purpose, vision, and goals; contributes to the Refuge System mission, addresses the significant issues; and is consistent with principles of sound fish and wildlife management.

**Prescribed Fire:** The application of fire to wildland fuels to achieve identified land use

objectives (Service Manual 621 FW 1.7). May be from natural ignition

or intentional ignition.

**Priority Species:** Fish and wildlife species the Service believes require protective

measures and/or management guidelines to ensure their perpetuation. Priority species include the following: (1) State-listed and candidate species; (2) species or groups of animals susceptible to significant population declines within a specific area or statewide by virtue of their inclination to aggregate (e.g., seabird colonies); and (3) species of

recreation, commercial, and/or tribal importance.

**Public Involvement** 

Plan:

Broad long-term guidance for involving the public in the comprehensive  $\dot{\cdot}$ 

planning process.

**Public Involvement:** A process that offers impacted and interested individuals and

organizations an opportunity to become informed about, and to express their opinions on Service actions and policies. In the process, these views are studied thoroughly and thoughtful consideration of public views is given in shaping decisions for refuge management.

**Public:** Individuals, organizations, and groups; officials of federal, state, and

local government agencies; Indian tribes; and foreign nations. It may include anyone outside the core planning team. It includes those who may or may not have indicated an interest in service issues and those who do or do not realize that Service decisions may affect them.

Purposes of the Refuge:

The purposes specified in or derived from the law, proclamation, executive order, agreement, public land order, donation document, or administrative memorandum establishing, authorizing, or expanding a refuge, refuge unit, or refuge sub-unit. For refuges that encompass congressionally designated wilderness, the purposes of the Wilderness Act are additional purposes of the refuge (Service Manual

602 FW 106 S).

Recommended Wilderness:

Areas studied and found suitable for wilderness designation by both the Director and Secretary, and recommended for designation by the President to Congress. These areas await only legislative action by Congress in order to become part of the Wilderness System. Such areas are also referred to as "pending in Congress" (Draft Service Manual 610 FW 1.5).

Record of Decision (ROD):

A concise public record of decision prepared by the federal agency, pursuant to NEPA, that contains a statement of the decision, identification of all alternatives considered, identification of the environmentally preferable alternative, a statement as to whether all practical means to avoid or minimize environmental harm from the alternative selected have been adopted (and if not, why they were not), and a summary of monitoring and enforcement where applicable for any

mitigation (40 CFR 1505.2).

Refuge Goal: See Goal.

**Refuge Purposes:** See Purposes of the Refuge

Songbirds:

(Also Passerines)

A category of birds that is medium to small, perching landbirds. Most are territorial singers and migratory.

Step-down

**Management Plan:** 

A plan that provides specific guidance on management subjects (e.g., habitat, public use, fire, safety) or groups of related subjects. It describes strategies and implementation schedules for meeting CCP

goals and objectives (Service Manual 602 FW 1.6 U).

**Strategy:** A specific action, tool, technique, or combination of actions, tools, and

techniques used to meet unit objectives (Service Manual

602 FW 1.6 U).

**Study Area:** The area reviewed in detail for wildlife, habitat, and public use potential.

Threatened Species

(Federal):

Species listed under the Endangered Species Act that are likely to become endangered within the foreseeable future throughout all or a significant portion of their range.

Threatened Species (State):

A plant or animal species likely to become endangered in the state within the near future if factors contributing to population decline or habitat degradation or loss continue.

Tiering:

The coverage of general matters in broader environmental impact statements with subsequent narrower statements of environmental analysis, incorporating by reference the general discussions and concentrating on specific issues (40 CFR 1508.28).

U.S. Fish and Wildlife Service Mission:

The mission of the Fish and Wildlife Service is working with others to conserve, protect, and enhance fish and wildlife and their habitats for the continuing benefit of the American people.

**Unit Objective:** See Objective.

Vegetation Type, Habitat Type, Forest Cover Type: A land classification system based upon the concept of distinct plant associations.

**Vision Statement:** 

A concise statement of what the planning unit should be, or what we hope to do, based primarily upon the Refuge System mission and specific refuge purposes, and other mandates. We will tie the vision statement for the refuge to the mission of the Refuge System; the purpose(s) of the refuge; the maintenance or restoration of the ecological integrity of each refuge and the Refuge System; and other mandates (Service Manual 602 FW 1.6 Z).

# Wilderness Study Areas:

Lands and waters identified through inventory as meeting the definition of wilderness and undergoing evaluation for recommendation for inclusion in the Wilderness System. A study area must meet the following criteria:

- Generally appears to have been affected primarily by the forces of nature, with the imprint of man's work substantially unnoticeable
- Has outstanding opportunities for solitude or a primitive and unconfined type of recreation
- Has at least 5,000 contiguous roadless acres or is sufficient in size as to make practicable its preservation and use in an unimpaired condition (Draft Service Manual 610 FW 1.5)

Wilderness: See Designated Wilderness.

Wildfire: A free-burning fire requiring a suppression response; all fire other than prescribed fire that occurs on wildlands (Service Manual 621 FW 1.7).

**Wildland Fire:** Every wildland fire is either a wildfire or a prescribed fire (Service Manual 621 FW 1.3).

### **ACRONYMS AND ABBREVIATIONS**

BCC Birds of Conservation Concern

BRT Biological Review Team

CCP Comprehensive Conservation Plan

CFR Code of Federal Regulations

cfs cubic feet per second

DCNR Department of Conservation and Natural Resources (Alabama)

DMR Department of Marine Resources (Mississippi)

DOI Department of the Interior

DU Ducks Unlimited

DWFP Department of Wildlife, Fisheries, and Parks (Mississippi)

EA Environmental Assessment EE environmental education

EIS Environmental Impact Statement
EPA U.S. Environmental Protection Agency

ESA Endangered Species Act

FR Federal Register FTE full-time equivalent

FY Fiscal Year

GIS Global Information System

NERR National Estuarine Research Reserve
NEPA National Environmental Policy Act
NRHP National Register of Historic Places

NWR National Wildlife Refuge

NWRS National Wildlife Refuge System

PFT Permanent Full Time
PUNA Public Use Natural Area

RM Refuge Manual

RNA Research Natural Area
ROD Record of Decision

RONS Refuge Operating Needs System

RRP Refuge Roads Program

Service U.S. Fish and Wildlife Service (also, FWS)

TFT Temporary Full Time USC United States Code

USFWS U.S. Fish and Wildlife Service

# Appendix II. References and Literature Cited

- Access Genealogy. 2005. *Mississippi Indian Tribes*. http://www.accessgenealogy.com/native/mississippi/.
- Alabama Department of Conservation and Natural Resources. n.d. *Alabama Comprehensive Wildlife Conservation Strategy.* <a href="http://www.outdooralabama.com/research-mgmt/cwcs/">http://www.outdooralabama.com/research-mgmt/cwcs/</a> (accessed April 7, 2006).
- Animal and Plant Health Inspection Service. 2005. Nutria fact sheet, October 2005. <a href="http://www.aphis.usda.gov/lpa/pubs/fsheet\_faq\_notice/fs\_wsnutria.pdf">http://www.aphis.usda.gov/lpa/pubs/fsheet\_faq\_notice/fs\_wsnutria.pdf</a> (accessed August 27, 2006).
- Anon. 2005a. Mississippi officials plead case to avert base closings. *Jackson Clarion Ledger* (Mississippi). July 22, 2005. http://www.clarionledger.com/apps/pbcs.dll/article?AID=/20050722/NEWS01/50722006.
- Anon. 2005b. Casinos struggling, but ecotourism is flourishing. *Jackson Clarion Ledger* (Mississippi). October 17.
- Anon. 2005c. Hurricane Katrina. http://en.wikipedia.org/wiki/Hurricane Katrina.
- Caudill, James and Andrew Laughland. 2003. *Banking on Nature 2002*. Division of Economics, U.S. Fish and Wildlife Service, Washington, D.C. 118 pp.
- Congressional Budget Office. 2005. Letter and attachment ("Macroeconomic and Budgetary Effects of Hurricane Katrina Sept. 6. 2005") from CBO Director Douglas Holtz-Eakin to U.S. Senate Majority Leader William H. Frist. September 6, 2005.
- Chandler, C.R. and M.S. Woodrey. 1995. Status of Henslow's sparrow during winter in coastal Mississippi. *Mississippi Kite* 25:20-24.
- Clewell, A.F. and C. A. Raymond. 1995. *Preliminary Characterization of Vegetation at Mississippi Sandhill Crane National Wildlife Refuge.* U.S. Fish and Wildlife Service, Jackson, Mississippi.
- Dupree, A. Hunter. 1957. Science in the Federal Government: A History of Policies and Activities to 1940. Harvard University Press, Cambridge, Massachusetts. 460 pp.
- Gautier Economic Development Council. 2004. *Gautier, Mississippi Ecotourism Master Plan.* Ecotourism Planning Committee, March, 2004.
- Gabrielson, Ira N. 1943. *Wildlife Conservation*. The Macmillan Company, New York, New York. 250 pp.
- Grand Bay National Estuarine Research Reserve. 2006. <a href="http://grandbaynerr.org/">http://grandbaynerr.org/</a> (accessed August 25, 2006).
- Hunter, W.C., D.A. Buehler, R.A. Canterbury, J.L. Confer and P.B. Hamel. 2001. Conservation of disturbance-dependent birds in eastern North America. *Wildlife Society Bulletin* 29:440-455.

- Jackson County Economic Development Foundation. 2003. *Jackson County, Mississippi: Climate.* http://www.jcedf.org/climate.html .
- Kindinger, Jack L., J.G. Flocks and N.F. Ferina. 2004. Late Pleistocene-Holocene geologic history and framework of the Mississippi-Alabama coasts and shelf, northern Gulf of Mexico. Abstract presented at the annual meeting of the Geological Society of America, Denver, Colorado, November 7–10, 2004.
- Laycock, George. 1965. *The Sign of the Flying Goose: A Guide to the National Wildlife Refuges.*The Natural History Press, Garden City, New York. 299 pp.
- Mississippi Department of Environmental Quality. 2004. 2004 Air Quality Data Summary. http://www.deq.state.ms.us/MDEQ.nsf/pdf/Air\_Air\_2004AirQualityData/\$File/2004%20Air%20 Quality%20Data%20Summary.pdf?OpenElement.
- Mississippi Department of Marine Resources. 1998a. *GEMS Escatawpa River Marsh: Coastal Preserves*. <a href="http://www.dmr.state.ms.us/Coastal-Ecology/GEMS/Escatawpa-River.htm">http://www.dmr.state.ms.us/Coastal-Ecology/GEMS/Escatawpa-River.htm</a>
- Mississippi Department of Marine Resources. 1998b. *Grand Bay National Estuarine Research Reserve: Final Environmental Impact Statement, Reserve Management Plan.*November, 1998.
- Mississippi Department of Marine Resources. n.d.a. Mission. http://www.mississippiwebsite.com/deptmarinerec.htm (accessed January 15, 2005).
- Mississippi Department of Marine Resources. n.d.b. About Us. http://www.dmr.state.ms.us/DMR/about\_the\_mississippi\_\_departmen.htm (accessed January 15, 2005).
- Mississippi Department of Wildlife, Fisheries, and Parks. 2005. *Mississippi's Approved Comprehensive Wildlife Conservation Strategy*. <a href="http://www.mdwfp.com/Level2/cwcs/Final.asp">http://www.mdwfp.com/Level2/cwcs/Final.asp</a> (accessed August 25, 2006).
- Mississippi Department of Wildlife, Fisheries, and Parks. n.d. *Shepard State Park, Gautier, Mississippi*. http://www.mdwfp.com/parkView/parks.asp?ID=6849 (accessed August 14, 2005).
- National Invasive Species Information Center, USDA National Agricultural Library. 2006. *Species Profiles: Nutria*. <a href="http://www.invasivespeciesinfo.gov/aquatics/nutria.shtml">http://www.invasivespeciesinfo.gov/aquatics/nutria.shtml</a> (accessed August 27, 2006).
- National Estuarine Research Reserve System. 2006. *Applying Science and Education to Improve the Management of Estuaries*. <a href="http://nerrs.noaa.gov/Background\_Overview.html">http://nerrs.noaa.gov/Background\_Overview.html</a> (accessed August 25, 2006).
- Schmid, K. and E. Otvos. 2005. *Geology and Geomorphology of the Coastal Counties in Mississippi-Alabama*. http://geology.deq.state.ms.us/coastal/NOAA\_DATA/Publications/Publications/Coastwide/Geology%20and%20Geomorphology%20of%20the%20Coastal%20Counties.pdf

- Scorecard. 2005. *The Pollution Information Site: Mobile County, Alabama.* http://www.scorecard.org/env-releases/cap/county.tcl?fips\_county\_code=01097#maps\_.
- Southeast Regional Climate Center. 2005. Pascagoula 3 NE, Mississippi (226718): Period of Record Monthly Climate Summary. Period of Record: 1/1/1948 to 3/31/2004. http://cirrus.dnr.state.sc.us/cgi-bin/sercc/cliMAIN.pl?ms6718.
- Southeastern Outdoors. 2004. *Mississippi Wildlife Management Areas*. http://www.southeasternoutdoors.com/outdoors/hunting/mississippi-wildlife-management-areas.html (accessed January 15, 2005).
- Teaford, J.W., P.L. Lewis and D.B. Johnson. 1995. *Mississippi Pine Savannas, Pine Flatwoods, and Forested Bayheads: Wetland Delineation, Evaluation, and Mitigation Considerations.* J.W. Teaford and Company, Vicksburg, Mississippi. 53 pp.
- Thatcher, B.S. 2003. *Impacts of Prescribed Burns on Henslow's Sparrow Winter Home Range and Survival in Coastal Pine Savanna Habitats*. M.S. Thesis, University of Arkansas, Fayetteville, Arkansas. 110 pp.
- U.S. Almanac. 2004. *Mississippi Almanac: Facts and Figures.* http://www.e-referencedesk.com/resources/almanac/mississippi.html .
- U.S. Census Bureau. 2005. *Mississippi Quick Facts*. http://quickfacts.census.gov/qfd/states/28/28059.html.
- U.S. Department of Energy. 1999. *Carbon Sequestration and Development*. U.S. Department of Energy, Washington, D.C.
- U.S. Fish and Wildlife Service. 2005. *Grand Bay National Wildlife Refuge Biological Review Report.*Grand Bay National Wildlife Refuge, Moss Point, Mississippi.
- U.S. Fish and Wildlife Service. 2004. *Visitor Services Review Report, Grand Bay National Wildlife Refuge*. July 2004. Grand Bay National Wildlife Refuge, Moss Point, Mississippi.
- U.S. Fish and Wildlife Service. 2003a. Bon Secour National Wildlife Refuge: Comprehensive Conservation Plan and Environmental Assessment. Southeast Region.
- U.S. Fish and Wildlife Service. n.d.a. *The Mobile River Basin*. <a href="http://www.fws.gov/southeast/pubs/esmobile.pdf">http://www.fws.gov/southeast/pubs/esmobile.pdf</a>.
- U.S. Fish and Wildlife Service. n.d.b. *New Employee Handbook*. U.S. Fish and Wildlife Service, Washington, D.C.
- U-S-History.com. n.d. Glimpses of Mississippi History. http://www.u-s-history.com/states/ms.htm
- WKRG News 5. 2006. Watersheds, the Coastal Connection: About the Escatawpa River Watershed. <a href="http://wkrg.iewatershed.com/index.php?pagename=ow\_watershed\_escatawpa">http://wkrg.iewatershed.com/index.php?pagename=ow\_watershed\_escatawpa</a> (accessed August 8, 2006).

# Appendix III. Relevant Legal Mandates

STATUE	DESCRIPTION
Administrative Procedures Act (1946)	Outlines administrative procedures to be followed by federal agencies with respect to identification of information to be made public; publication of material in the Federal Register; maintenance of records; attendance and notification requirements for specific meetings and hearings; issuance of licenses; and review of agency actions.
American Antiquities Act of 1906	Provides penalties for unauthorized collection, excavation, or destruction of historic or prehistoric ruins, monuments or objects of antiquity on lands owned or controlled by the United States. The Act authorizes the President to designate as national monuments objects or areas of historic or scientific interest on lands owned or controlled by the Unites States.
American Indian Religious Freedom Act of 1978	Protects the inherent right of Native Americans to believe, express, and exercise their traditional religions, including access to important sites, use and possession of sacred objects, and the freedom to worship through ceremonial and traditional rites.
Americans With Disabilities Act of 1990	Intended to prevent discrimination of and make American Society more accessible to people with disabilities. The Act requires reasonable accommodations to be made in employment, public services, public accommodations, and telecommunications for persons with disabilities.
Anadromous Fish Conservation Act of 1965, as amended	Authorizes the Secretary of the Interior and Commerce to enter into cooperative agreements with states and other non-federal interest for conservation, development, and enhancement of anadromous fish and contribute up to 50 percent as the federal share of the cost of carrying out such agreements. Reclamation construction programs for water resource projects needed solely for such fish are also authorized.
Archaeological Resources Protection Act of 1979, as amended.	This act strengthens and expands the protective provisions of the Antiquities Act of 1906 regarding archaeological resources. It also revised the permitting process for archaeological research.
Architectural Barriers Act of 1968	Requires that buildings and facilities designed, constructed, or altered with federal funds, or leased by a federal agency, must comply with standards for physical accessibility.
Bald and Golden Eagle Protection Act of 1940, as amended	Prohibits the possession, sale, or transport of any bald or golden eagle, alive or dead, or part, nest, or egg except as permitted by the Secretary of the Interior for scientific or exhibition purposes, or for the religious purposes of Indians.

STATUE	DESCRIPTION
Bankhead-Jones Farm Tenant Act of 1937	Directs the Secretary of Agriculture to develop a program of land conservation and utilization in order to correct maladjustments in land use and thus assist in such things as control of soil erosion, reforestation, preservation of natural resources and protection of fish and wildlife. Some early refuges and hatcheries were established under authority of this Act.
Cave Resources Protection Act of 1988	Established requirements for the management and protection of caves and their resources on federal lands, including allowing the land managing agencies to withhold the location of caves from the public, and requiring permits for any removal or collecting activities in caves on federal lands.
Clean Air Act of 1970	Regulates air emissions from area, stationary, and mobile sources. This Act and its amendments charge federal land managers with direct responsibility to protect the "air quality and related values" of land under their control. These values include fish, wildlife, and their habitats.
Clean Water Act of 1974, as amended	This Act and its amendments have as its objective the restoration and maintenance of the chemical, physical, and biological integrity of the Nation's waters. Section 401 of the Act requires that federally permitted activities comply with the Clean Water Act standards, state water quality laws, and any other appropriate state laws. Section 404 charges the U.S. Army Corps of Engineers with regulating discharge of dredge or fill materials into waters of the United States, including wetlands.
Coastal Barrier Resources Act of 1982 (CBRA)	Identifies undeveloped coastal barriers along the Atlantic and Gulf Coasts and included them in the John H. Chafee Coastal Barrier Resources System (CBRS). The objectives of the Act are to minimize loss of human life, reduce wasteful federal expenditures, and minimize the damage to natural resources by restricting most federal expenditures that encourage development within the CBRS.
Coastal Barrier Improvement Act of 1990	Reauthorized the CBRA, expanded the CBRS to include undeveloped coastal barriers along the Great Lakes and in the Caribbean, and established "Otherwise Protected Areas" (OPAs). The Service is responsible for maintaining official maps, consulting with federal agencies that propose spending federal funds within the CBRS and OPAs, and making recommendations to Congress about proposed boundary revisions.
Coastal Wetlands Planning, Protection, and Restoration (1990)	Authorizes the Director of the Fish and Wildlife Service to participate in the development of a Louisiana coastal wetlands restoration program, participate in the development and oversight of a coastal wetlands conservation program, and lead in the implementation and administration of a national coastal wetlands grant program.

STATUE	DESCRIPTION
Coastal Zone Management Act of 1972, as amended	Established a voluntary national program within the Department of Commerce to encourage coastal states to develop and implement coastal zone management plans and requires that "any federal activity within or outside of the coastal zone that affects any land or water use or natural resource of the coastal zone" shall be "consistent to the maximum extent practicable with the enforceable policies" of a state's coastal zone management plan. The law includes an Enhancement Grants Program for protecting, restoring, or enhancing existing coastal wetlands or creating new coastal wetlands. It also established the National Estuarine Reserve Research System, guidelines for estuarine research, and financial assistance for land acquisition.
Emergency Wetlands Resources Act of 1986	This Act authorized the purchase of wetlands from Land and Water Conservation Fund moneys, removing a prior prohibition on such acquisitions. The Act requires the Secretary to establish a National Wetlands Priority Conservation Plan, required the states to include wetlands in their Comprehensive Outdoor Recreation Plans, and transfers to the Migratory Bird Conservation Fund amounts equal to import duties on arms and ammunition. It also established entrance fees at national wildlife refuges.
Endangered Species Act of 1973, as amended	Provides for the conservation of threatened and endangered species of fish, wildlife, and plants by federal action and by encouraging the establishment of state programs. It provides for the determination and listing of endangered and threatened species and the designation of critical habitats. Section 7 requires refuge managers to perform internal consultation before initiating projects that affect or may affect endangered species.
Environmental Education Act of 1990	This Act established the Office of Environmental Education within the Environmental Protection Agency to develop and administer a federal environmental education program in consultation with other federal natural resource management agencies, including the Fish and Wildlife Service.
Estuary Protection Act of 1968	Authorized the Secretary of the Interior, in cooperation with other federal agencies and the states, to study and inventory estuaries of the United States, including land and water of the Great Lakes, and to determine whether such areas should be acquired for protection. The Secretary is also required to encourage state and local governments to consider the importance of estuaries in their planning activities relates to federal natural resource grants. In approving any state grants for acquisition of estuaries, the Secretary was required to establish conditions to ensure the permanent protection of estuaries.

STATUE	DESCRIPTION
Estuaries and Clean Waters Act of 2000	This law creates a federal interagency council that includes the Director of the Fish and Wildlife Service, the Secretary of the Army for Civil Works, the Secretary of Agriculture, the Administrator of the Environmental Protection Agency, and the Administrator for the National Oceanic and Atmospheric Administration. The Council is charged with developing a national estuary habitat restoration strategy and providing grants to entities to restore and protect estuary habitat to promote the strategy.
Food Security Act of 1985, as amended (Farm Bill)	The Act contains several provisions that contribute to wetland conservation. The Swampbuster provisions state that farmers who convert wetlands for the purpose of planting after enactment of the law are ineligible for most farmer program subsidies. It also established the Wetland Reserve Program to restore and protect wetlands through easements and restoration of the functions and values of wetlands on such easement areas.
Farmland Protection Policy Act of 1981, as amended	The purpose of this law is to minimize the extent to which federal programs contribute to the unnecessary conversion of farmland to nonagricultural uses. Federal programs include construction projects and the management of federal lands.
Federal Advisory Committee Act (1972), as amended	Governs the establishment of and procedures for committees that provide advice to the federal government. Advisory committees may be established only if they will serve a necessary, nonduplicative function. Committees must be strictly advisory unless otherwise specified and meetings must be open to the public.
Federal Coal Leasing Amendment Act of 1976	Provided that nothing in the Mining Act, the Mineral Leasing Act, or the Mineral Leasing Act for Acquired Lands authorized mining coal on refuges.
Federal-Aid Highways Act of 1968	Established requirements for approval of federal highways through wildlife refuges and other designated areas to preserve the natural beauty of such areas. The Secretary of Transportation is directed to consult with the Secretary of the Interior and other federal agencies before approving any program or project requiring the use of land under their jurisdiction.
Federal Noxious Weed Act of 1990, as amended	The Secretary of Agriculture was given the authority to designate plants as noxious weeds and to cooperate with other federal, state and local agencies, farmers associations, and private individuals in measures to control, eradicate, prevent, or retard the spread of such weeds. The Act requires each federal land-managing agency including the Fish and Wildlife Service to designate an office or person to coordinate a program to control such plants on the agency's land and implement cooperative agreements with the states including integrated management systems to control undesirable plants.

STATUE	DESCRIPTION
Fish and Wildlife Act of 1956	Establishes a comprehensive national fish, shellfish, and wildlife resources policy with emphasis on the commercial fishing industry but also includes the inherent right of every citizen and resident to fish for pleasure, enjoyment, and betterment and to maintain and increase public opportunities for recreational use of fish and wildlife resources. Among other things, it authorizes the Secretary of the Interior to take such steps as may be required for the development, advancement, management, conservation and protection of fish and wildlife resources including, but not limited to, research, development of existing facilities, and acquisition by purchase or exchange of land and water or interests therein.
Fish and Wildlife Conservation Act of 1980, as amended	Requires the Service to monitor nongame bird species, identify species of management concern, and implement conservation measures to preclude the need for listing under the Endangered Species Act.
Fish and Wildlife Coordination Act of 1958	Promotes equal consideration and coordination of wildlife conservation with other water resource development programs by requiring consultation with the Fish and Wildlife Service and the state fish and wildlife agencies where the "waters of a stream or other body of water are proposed or authorized, permitted or licensed to be impounded, divertedor otherwise controlled or modified" by any agency under federal permit or license.
Improvement Act of 1978	This Act was passed to improve the administration of fish and wildlife programs and amends several earlier laws, including the Refuge Recreation Act, the National Wildlife Refuge Administration Act, and the Fish and Wildlife Act of 1956. It authorizes the Secretary to accept gifts and bequests of real and personal property on behalf of the United States. It also authorizes the use of volunteers on Service projects and appropriations to carry out volunteer programs.
Fishery (Magnuson) Conservation and Management Act of 1976	Established Regional Fishery Management Councils comprised of federal and state officials including the Fish and Wildlife Service. It provides for regulation of foreign fishing and vessel fishing permits.
Freedom of Information Act, 1966	Requires all federal agencies to make available to the public for inspection and copying administrative staff manuals and staff instructions, official, published and unpublished policy statements, final orders deciding case adjudication, and other documents. Special exemptions have been reserved for nine categories of privileged material. The Act requires the party seeking the information to pay reasonable search and duplication costs.
Geothermal Steam Act of 1970, as amended	Authorizes and governs the lease of geothermal steam and related resources on public lands. Section 15 c of the Act prohibits issuing geothermal leases on virtually all Service-administrative lands.

STATUE	DESCRIPTION
Lacey Act of 1900, as amended	Originally designed to help states protect their native game animals and to safeguard U.S. crop production from harmful foreign species. This Act prohibits interstate and international transport and commerce of fish, wildlife or plant taken in violation of domestic or foreign laws. It regulates the introduction to America of foreign species into new locations.
Land and Water Conservation Fund Act of 1948	This act provides funding through receipts from the sale of surplus federal land, appropriations from oil and gas receipts from the outer continental shelf, and other sources for land acquisition under several authorities. Appropriations from the fund may be used for matching grants to states for outdoor recreation projects and for land acquisition by various federal agencies including the Fish and Wildlife Service.
Marine Mammal Protection Act of 1972, as amended	The 1972 Marine Mammal Protection Act established a federal responsibility to conserve marine mammals with management vested in the Department of Interior for sea otter, walrus, polar bear, dugong, and manatee. The Department of Commerce is responsible for cetaceans and pinnipeds, other than the walrus. With certain specified exceptions, the Act established a moratorium on the taking and importation of marine mammals as well as products taken from them.
Migratory Bird Conservation Act of 1929	Established a Migratory Bird Conservation Commission to approve areas recommended by the Secretary of the Interior for acquisition with Migratory Bird Conservation Funds. The role of the commission was expanded by the North American Wetland Conservation Act to include approving wetlands acquisition, restoration, and enhancement proposals recommended by the North American Wetlands Conservation Council.
Migratory Bird Hunting and Conservation Stamp Act of 1934	Also commonly referred to as the "Duck Stamp Act." Requires waterfowl hunters 16 years of age or older to possess a valid federal hunting stamp. Receipts from the sale of the stamp are deposited into the Migratory Bird Conservation Fund for the acquisition of migratory bird refuges.
Migratory Bird Treaty Act of 1918, as amended	This Act implements various treaties and conventions between the U.S. and Canada, Japan, Mexico, and the former Soviet Union for the protection of migratory birds. Except as allowed by special regulations, this Act makes it unlawful to pursue, hunt, kill, capture, possess, buy, sell, purchase, barter, export or import any migratory bird, part, nest, egg, or product.
Mineral Leasing Act for Acquired Lands (1947), as amended	Authorizes and governs mineral leasing on acquired public lands.

STATUE	DESCRIPTION
Minerals Leasing Act of 1920, as amended	Authorizes and governs leasing of public lands for development of deposits of coal, oil, gas and other hydrocarbons, sulphur, phosphate, potassium and sodium. Section 185 of this title contains provisions relating to granting rights-of-way over federal lands for pipelines.
Mining Act of 1872, as amended	Authorizes and governs prospecting and mining for the so-called "hardrock" minerals (such as gold and silver) on public lands.
National and Community Service Act of 1990	Authorizes several programs to engage citizens of the U.S. in full-and/or part-time projects designed to combat illiteracy and poverty, provide job skills, enhance educational skills, and fulfill environmental needs. Among other things, this law establishes the American Conservation and Youth Service Corps to engage young adults in approved human and natural resource projects, which will benefit the public or are carried out on federal or Indian lands.
National Environmental Policy Act of 1969	Requires analysis, public comment, and reporting for environmental impacts of federal actions. It stipulates the factors to be considered in environmental impact statements, and requires that federal agencies employ an interdisciplinary approach in related decision-making and develop means to ensure that unqualified environmental values are given appropriate consideration, along with economic and technical considerations.
National Historic Preservation Act of 1966, as amended	It establishes a National Register of Historic Places and a program of matching grants for preservation of significant historical features. Federal agencies are directed to take into account the effects of their actions on items or sites listed or eligible for listing in the National Register.
National Trails System Act (1968), as amended	Established the National Trails System to protect the recreational, scenic and historic values of some important trails. National Recreation Trails may be established by the Secretaries of Interior or Agriculture on land wholly or partly within their jurisdiction, with the consent of the involved state(s), and other land managing agencies, if any. National Scenic and National Historic Trails may only be designated by an Act of Congress. Several National Trails cross units of the National Wildlife Refuge System.
National Wildlife Refuge System Administration Act of 1966	Prior to 1966, there was no single federal law that governed the administration of the various wildlife refuges that had been established. This Act defines the National Wildlife Refuge System and authorizes the Secretary of the Interior to permit any use of an area provided such use is compatible with the major purposes(s) for which the area was established.

STATUE	DESCRIPTION
National Wildlife Refuge System Improvement Act of 1997	This Act amends the National Wildlife Refuge System Administration Act of 1966. This Act defines the mission of the National Wildlife Refuge System, establishes the legitimacy and appropriateness of six priority 'wildlife-dependent' public uses, establishes a formal process for determining 'compatible uses' of Refuge System lands, identifies the Secretary of the Interior as responsible for managing and protecting the Refuge System, and requires the development of a comprehensive conservation plan for all refuges outside of Alaska.
Native American Graves Protection and Repatriation Act of 1990	Requires federal agencies and museums to inventory, determine ownership of, and repatriate certain cultural items and human remains under their control or possession. The Act also addresses the repatriation of cultural items inadvertently discovered by construction activities on lands managed by the agency.
Neotropical Migratory Bird Conservation Act of 2000	Establishes a matching grants program to fund projects that promote the conservation of neotropical migratory birds in the United States, Latin America, and the Caribbean.
North American Wetlands Conservation Act of 1989	Provides funding and administrative direction for implementation of the North American Waterfowl Management Plan and the Tripartite Agreement on wetlands between Canada, U.S. and Mexico. North American Wetlands Conservation Council is created to recommend projects to be funded under the Act to the Migratory Bird Conservation Commission. Available funds may be expended for up to 50 percent of the United States share cost of wetlands conservation projects in Canada, Mexico, or the United States (or 100 percent of the cost of projects on federal lands).
Refuge Recreation Act of 1962, as amended	This Act authorizes the Secretary of the Interior to administer refuges, hatcheries, and other conservation areas for recreational use, when such uses do not interfere with the area's primary purposes. It authorizes construction and maintenance of recreational facilities and the acquisition of land for incidental fish and wildlife-dependent recreational development or protection of natural resources. It also authorizes the charging fees for public uses.
Partnerships for Wildlife Act of 1992	Establishes a Wildlife Conservation and Appreciation Fund, to receive appropriated funds and donations from the National Fish and Wildlife Foundation and other private sources to assist the State fish and game agencies in carrying out their responsibilities for conservation of nongame species. The funding formula is no more that 1/3 federal funds, at least 1/3 foundation funds, and at least 1/3 state funds.

STATUE	DESCRIPTION
Refuge Revenue Sharing Act of 1935, as amended	Provided for payments to counties in lieu of taxes from areas administered by the Fish and Wildlife Service. Counties are required to pass payments along to other units of local government within the county, which suffer losses in tax revenues due to the establishment of Service areas.
Rehabilitation Act of 1973	Requires nondiscrimination in the employment practices of federal agencies of the executive branch and contractors. It also requires all federally assisted programs, services, and activities to be available to people with disabilities.
Rivers and Harbors Appropriations Act of 1899, as amended	Requires the authorization by the U.S. Army Corps of Engineers prior to any work in, on, over, or under a navigable water of the United States. The Fish and Wildlife Coordination Act provides authority for the Service to review and comment on the effects on fish and wildlife activities proposed to be undertaken or permitted by the Corps of Engineers. Service concerns include contaminated sediments associated with dredge or fill projects in navigable waters.
Sikes Act (1960), as amended	Provides for the cooperation by the Department of the Interior and Department of Defense with state agencies in planning, development, and maintenance of fish and wildlife resources and outdoor recreation facilities on military reservations throughout the U.S. It requires the Secretary of each military department to use trained professionals to manage the wildlife and fishery resource under his jurisdiction, and requires federal and state fish and wildlife agencies be given priority in management of fish and wildlife activities on military reservations.
Transfer of Certain Real Property for Wildlife Conservation Purposes Act of 1948	This Act provides that upon determination by the Administrator of the General Services Administration, real property no longer needed by a federal agency can be transferred, without reimbursement, to the Secretary of the Interior if the land has particular value for migratory birds, or to a state agency for other wildlife conservation purposes.
Transportation Equity Act for the 21 Century (1998)	Established the Refuge Roads Program, requires transportation planning that includes public involvement, and provides funding for approved public use roads and trails and associated parking lots, comfort stations and bicycle/pedestrian facilities.
Uniform Relocation and Assistance and Real Property Acquisition Policies Act (1970), as amended	Provides for uniform and equitable treatment of persons who sell their homes, businesses, or farms to the Service. The Act requires that any purchase offer be no less than the fair market value of the property.

STATUE	DESCRIPTION
Water Resources Planning Act of 1965	Established Water Resources Council to be composed of Cabinet representatives including the Secretary of the Interior. The Council reviews river basin plans with respect to agricultural, urban, energy, industrial, recreational and fish and wildlife needs. The Act also established a grant program to assist states in participating in the development of related comprehensive water and land use plans.
Wild and Scenic Rivers Act of 1968, as amended	This Act selects certain rivers of the nation possessing remarkable scenic, recreational, geologic, fish and wildlife, historic, cultural, or other similar values; preserves them in a free-flowing condition; and protects their local environments.
Wilderness Act of 1964, as amended	The Wilderness Act of 1964 directs the Secretary of the Interior to review every roadless area of 5,000 acres or more and every roadless island regardless of size within the National Wildlife Refuge System and to recommend suitability of each such area. The Act permits certain activities within designated Wilderness Areas that do not alter natural processes. Wilderness values are preserved through a "minimum tool" management approach, which requires refuge managers to use the least intrusive methods, equipment and facilities necessary for administering the areas.
Youth Conservation Corps Act of 1970	Established a permanent Youth Conservation Corps (YCC) programs within the Departments of Interior and Agriculture. Within the Service, YCC participants perform many tasks on refuges, fish hatcheries, and research stations.

EXECUTIVE ORDERS	DESCRIPTIONS
EO 11593, Protection and Enhancement of the Cultural Environment (1971)	States that if the Service proposes any development activities that may affect the archaeological or historic sites, the Service will consult with Federal and State Historic Preservation Officers to comply with Section 106 of the National Historic Preservation Act of 1966, as amended.
EO 11644, Use of Off-road Vehicles on Public Land (1972)	Established policies and procedures to ensure that the use of off-road vehicles on public lands will be controlled and directed so as to protect the resources of those lands, to promote the safety of all users of those lands, and to minimize conflicts among the various uses of those lands.
EO 11988, Floodplain Management (1977)	The purpose of this Executive Order is to prevent Federal agencies from contributing to the "adverse impacts associated with occupancy and modification of floodplains" and the "direct or indirect support of floodplain development." In the course of fulfilling their respective authorities, federal agencies "shall take action to reduce the risk of flood loss, to minimize the impact of floods on human safety, health and welfare, and to restore and preserve the natural and beneficial values served by floodplains."
EO 11989 (1977), Amends Section 2 of EO 11644	Directs agencies to close areas negatively impacted by off-road vehicles.
EO 11990, Protection of Wetlands (1977)	Federal agencies are directed to provide leadership and take action to minimize the destruction, loss of degradation of wetlands, and to conserve and enhance the natural and beneficial values of wetlands.
EO 12372, Intergovernmental Review of Federal Programs (1982)	Seeks to foster intergovernmental partnerships by requiring federal agencies to use the state process to determine and address concerns of State and local elected officials with proposed federal assistance and development programs.
EO 12898, Environmental Justice (1994)	Requires federal agencies to identify and address disproportionately high and adverse effects of its programs, policies, and activities on minority and lowincome populations.

EXECUTIVE ORDERS	DESCRIPTIONS
EO 12906, Coordinating Geographical Data Acquisition and Access (1994), Amended by EO 13286 (2003). Amendment of EO's and other actions in connection w/ transfer of certain functions to Secretary of DHS.	Recommended that the executive branch develop, in cooperation with state, local, and tribal governments, and the private sector, a coordinated National Spatial Data Infrastructure to support public and private sector applications of geospatial data. Of particular importance to CCP planning is the National Vegetation Classification System (NVCS), which is adopted, standard for vegetation mapping. Using NVCT facilitates the compilation of regional and national summaries, which in turn, can provide an ecosystem context for individual refuges.
EO 12962, Recreational Fisheries (1995)	Federal agencies are directed to improve the quantity, function, sustainable productivity, and distribution of U.S. aquatic resources for increased recreational fishing opportunities in cooperation with states and tribes.
EO 13007, Native American Religious Practices (1996)	Provides for access to, and ceremonial use of, Indian sacred sites on federal lands used by Indian religious practitioners and direction to avoid adversely affecting the physical integrity of such sites.
EO 13061, Federal Support of Community Efforts Along American Heritage Rivers (1997)	Established the American Heritage Rivers initiative for the purpose of natural resource and environmental protection, economic revitalization, and historic and cultural preservation. The Act directs federal agencies to preserve, protect, and restore rivers and their associated resources important to our history, culture, and natural heritage.
EO 13084, Consultation and Coordination With Indian Tribal Governments (2000)	Provides a mechanism for establishing regular and meaningful consultation and collaboration with tribal officials in the development of federal policies that have tribal implications.
EO 13112, Invasive Species (1999)	Federal agencies are directed to prevent the introduction of invasive species, detect and respond rapidly to and control populations of such species in a cost effective and environmentally sound manner, accurately monitor invasive species, provide for restoration of native species and habitat conditions, conduct research to prevent introductions and to control invasive species, and promote public education on invasive species and the means to address them. This EO replaces and rescinds EO 11987, Exotic Organisms (1977).

EXECUTIVE ORDERS	DESCRIPTIONS
EO 13186, Responsibilities of Federal Agencies to Protect Migratory Birds. (2001)	Instructs federal agencies to conserve migratory birds by several means, including the incorporation of strategies and recommendations found in Partners in Flight Bird Conservation plans, the North American Waterfowl Plan, the North American Waterbird Conservation Plan, and the United States Shorebird Conservation Plan, into agency management plans and guidance documents.

## Appendix IV. Public Involvement

#### SUMMARY OF PUBLIC SCOPING COMMENTS

Public involvement in the development of the CCP for Grand Bay NWR in Jackson County, Mississippi, was sought throughout the planning process. A planning team (refer to Appendix IX) composed of a contractor and representatives from various Service divisions and State agencies was formed to prepare the CCP. Initially, the team focused on identifying the issues and concerns pertinent to refuge management. The team met on several occasions from February 2006 to May 2007.

The first step in developing a CCP was a Biological Review that took place from February 23-27, 2004. A diverse team of federal, state, and conservation organization personnel undertook a holistic examination of habitat and wildlife management programs at Grand Bay NWR. The team then considered how the refuge might fit into accomplishing a number of relevant system-wide and landscape conservation needs. The Biological Review team included staff from the refuge as well as Fish and Wildlife Service biologists from the Division of Ecological Services, Division of Migratory Birds, Division of Refuges, Fire Management Program, and Grand Bay NERR. In addition, wildlife and fisheries biologists from the MDWFP and MDMR participated. The team's recommendations set forth in its final report, entitled Wildlife and Habitat (Biological) Review for Grand Bay Refuge, were instrumental in developing the preferred alternative and the goals, objectives, and strategies found in this CCP.

The next step in the CCP process was a Visitor Services Review held in October 2004, carried out by three Service public use and outreach specialists. The review team visited Grand Bay, toured the refuge, identified and discussed the current status of public use programs, and debated the pros and cons of various recommendations for enhancing and improving these programs over the 15-year-life of the CCP.

The nucleus of the CCP planning team — consisting of the refuge manager, a Service natural resources planner from the Regional Office, and a contractor with experience in preparing CCPs — met for the first time in late February 2006 for a tour of the refuge and an overview of its habitat and wildlife resources and public use programs, facilities and opportunities. The planning team also conducted additional internal scoping and prepared a preliminary schedule and plans for public involvement.

Scoping continued with an open house and scoping meeting on March 22, 2006. Since the refuge itself has no large meeting facilities, the scoping meeting was held at the Orange Lake Elementary School. Six members of the public attended this meeting. Mr. Durwin Carter, Refuge Manager, gave a brief overview of the refuge, followed by a slide (PowerPoint) presentation on the CCP process by Mr. Mike Dawson, Natural Resources Planner. Contractor Leon Kolankiewicz, a consultant with the Mangi Environmental Group, tasked to assist the Service on the Grand Bay CCP, then facilitated a question and comment period. During this, meeting participants had the opportunity to publicly voice their concerns about the refuge and suggestions for how it should be managed in the future. In addition, a comment form was distributed for attendees and other interested parties to submit their written comments on. Written comments could either be submitted right at the meeting, mailed subsequently, or sent via email.

The issues generated from this public scoping, coupled with the input of the planning team, are summarized in Chapter III. Over a 2-year period, a plan was developed for the refuge, which will serve as a management guide over the next 15 years.

Approximately 100 copies of the Draft Comprehensive Conservation Plan and Environmental Assessment (Draft CCP/EA) were made available for public review, beginning April 14, 2008, and ending May 16, 2006. Individuals reviewing this document represented landowners, conservation organizations, and state and local government agencies.

#### DRAFT PLAN COMMENTS AND SERVICE RESPONSE

The Mississippi Department of Wildlife, Fisheries, and Parks and the Alabama Division of Wildlife and Freshwater Fisheries reviewed the Draft CCP/EA and they supported the selection of Alternative C. The Sevice believes that the selection of Alternative C as the preferred action best meets the purpose and goals of the refuge.

Only one public comment was received on the Draft CCP/EA.

Comment: This respondent is opposed to hunting, trapping, and prescibed burning on the refuge.

Response: The refuge staff utilizes all these in wildlife and habitat management. In addition, hunting is recognized as a priority public use on the refuge.

Comment: This respondent is also opposed to lobbists in Washington who like to destroy the environment.

Response: Comment noted.

## Appendix V. Compatibility Determinations

#### GRAND BAY NATIONAL WILDLIFE REFUGE COMPATIBILITY DETERMINATIONS

**Introduction:** The Fish and Wildlife Service reviewed several uses for compatibility during the comprehensive conservation planning process for Grand Bay National Wildlife Refuge. The descriptions and anticipated impacts of each of these uses are addressed separately. However, the Uses through Other Applicable Laws, Regulations, and Policies sections, and the Approval of Compatibility Determinations section, apply to each use. If one of these uses is considered outside of the Comprehensive Conservation Plan for Grand Bay National Wildlife Refuge, then those sections become part of that compatibility determination.

**Uses:** Several uses were evaluated to determine their compatibility with the Refuge System and the mission and purposes of the refuge: (1) big game hunting; (2) dove hunting; (3) environmental education; (4) environmental interpretation; (5) recreational fishing; (6) small game hunting; (7) waterfowl hunting; (8) wildlife observation; and (9) wildlife photography.

Refuge Name: Grand Bay National Wildlife Refuge.

Date Established: 1992.

#### **Establishing and Acquisition Authorities:**

Emergency Wetlands Resources Act of 1986; Endangered Species Act of 1973; Fish and Wildlife Act of 1956.

#### **Refuge Purposes:**

- "... the conservation of the wetlands of the Nation in order to maintain the public benefits they provide and to help fulfill international obligations contained in various migratory bird treaties and conventions ..." 16 U.S.C. § 3901(b) (Emergency Wetlands Resources Act of 1986)
- "... to conserve (A) fish or wildlife which are listed as endangered species or threatened species .... or (B) plants ..." 16 U.S.C. § 1534 (Endangered Species Act of 1973)
- "... for the development, advancement, management, conservation, and protection of fish and wildlife resources ..." 16 U.S.C. § 742f(a)(4) "... for the benefit of the United States Fish and Wildlife Service, in performing its activities and services. Such acceptance may be subject to the terms of any restrictive or affirmative covenant, or condition of servitude ..." 16 U.S.C. § 742f(b)(1) (Fish and Wildlife Act of 1956)

**National Wildlife Refuge System Mission:** The mission of the Refuge System, as defined by the National Wildlife Refuge System Improvement Act of 1997, is:

... to administer a national network of lands and waters for the conservation, management, and where appropriate, restoration of the fish, wildlife and plant resources and their habitats within the United States for the benefit of present and future generations of Americans.

#### Other Applicable Laws, Regulations, and Policies:

Antiquities Act of 1906 (34 Stat. 225)

Migratory Bird Treaty Act of 1918 (15 U.S.C. 703-711; 40 Stat. 755)

Migratory Bird Conservation Act of 1929 (16 U.S.C. 715r; 45 Stat. 1222)

Migratory Bird Hunting Stamp Act of 1934 (16 U.S.C. 718-178h; 48 Stat. 451)

Criminal Code Provisions of 1940 (18 U.S.C. 41)

Bald and Golden Eagle Protection Act (16 U.S.C. 668-668d; 54 Stat. 250)

Refuge Trespass Act of June 25, 1948 (18 U.S.C. 41; 62 Stat. 686)

Fish and Wildlife Act of 1956 (16 U.S.C. 742a-742j; 70 Stat.1119)

Refuge Recreation Act of 1962 (16 U.S.C. 460k-460k-4; 76 Stat. 653)

Wilderness Act (16 U.S.C. 1131; 78 Stat. 890)

Land and Water Conservation Fund Act of 1965

National Historic Preservation Act of 1966, as amended (16 U.S.C. 470, et seq.; 80 Stat. 915)

National Wildlife Refuge System Administration Act of 1966 (16 U.S.C. 668dd, 668ee; 80 Stat. 927)

National Environmental Policy Act of 1969, NEPA (42 U.S.C. 4321, et. seq; 83 Stat. 852)

Use of Off-Road Vehicles on Public Lands (Executive Order 11644, as amended by

Executive Order 10989)

Endangered Species Act of 1973 (16 U.S.C. 1531 et. seq; 87 Stat. 884)

Refuge Revenue Sharing Act of 1935, as amended in 1978 (16 U.S.C. 715s; 92 Stat. 1319)

National Wildlife Refuge Regulations for the Most Recent Fiscal Year (50 CFR

Subchapter C; 43 CFR 3101.3-3)

Emergency Wetlands Resources Act of 1986 (S.B. 740)

North American Wetlands Conservation Act of 1990

Food Security Act (Farm Bill) of 1990 as amended (HR 2100)

The Property Clause of the U.S. Constitution Article IV 3, Clause 2

The Commerce Clause of the U.S. Constitution Article 1, Section 8

The National Wildlife Refuge System Improvement Act of 1997 (Public Law 105-57, USC668dd)

Executive Order 12996, Management and General Public Use of the National Wildlife Refuge

System, March 25, 1996

Title 50, Code of Federal Regulations, Parts 25-33

Archaeological Resources Protection Act of 1979

Native American Graves Protection and Repatriation Act of 1990

**Description of Use:** Big Game Hunting

Hunting is one of the six priority public uses as identified in the National Wildlife Refuge System Improvement Act of 1997. Big game hunting (archery only) for white-tailed deer and feral hog would enable the general public to participate in recreational hunting on Grand Bay National Wildlife Refuge (NWR).

Hunters must possess a refuge hunting permit and may only hunt desired species within the outlined hunting season of the State of Alabama or the State of Mississippi and any specific refuge regulations.

Hunting will be limited to areas within the refuge boundaries which are open to hunting. Hunting will not be allowed in areas which are closed due to potential harm to other refuge visitors or endangered species. Maps will be distributed to all hunters with their hunting permits, identifying areas designated as closed.

All hunting activities follow applicable state and federal laws and seasons. The refuge may administer further restrictions to ensure compliance with refuge-specific laws and compatibility issues. Since the refuge is a daylight use only area, night hunts may not occur within the boundaries of the Grand Bay NWR. Refuge management reserves the right to alter season length if public safety, resources, or endangered/threatened species are in jeopardy.

The general public would park vehicles in designated parking areas and proceed on foot to desired hunting locations. Due to severe impacts to the habitat (wet pine savanna), all-terrain vehicles (ATVs) are prohibited. Tree stands and blinds should be removed daily (no permanent structures). A signed copy of the Grand Bay NWR Hunting Permit is required and must be in the possession of all hunters at all times. Facilities such as boat ramps, designated parking areas and foot trails, which are not posted closed to hunting, may be used. Camping, campsites, and campfires are prohibited on Grand Bay NWR.

This use is proposed by the refuge to provide a form of wildlife-dependent recreation (big game hunting) to the general public that is in compliance with the National Wildlife Refuge System Improvement Act of 1997. This use would also assist in the management of the game species, in particular white-tailed deer and feral hogs, found within the boundaries of Grand Bay NWR. If negative impacts to other public uses, resources, public safety, threatened or endangered species, or significant declines in game populations emerge, the hunting program would be adjusted accordingly during the annual review.

#### **Availability of Resources:**

Resources involved in the administration and management of the use: Travel to attend annual hunt coordination meetings with state and federal partners. Nominal cost to print hunt brochures and permits, which would be disseminated to the general public.

Special equipment, facilities, or improvements necessary to support the use: None

Maintenance costs: None

Monitoring costs: No additional costs. Law enforcement officers throughout the Gulf Coast NWR Complex would routinely field-check hunter compliance to state, federal, and refuge-specific regulations.

Offsetting revenues: None

#### **Anticipated Impacts of the Use:**

Short-term impacts: Disturbance to wildlife during the hunting season as people participate in the unit is an anticipated affect. Disturbance by vehicles would be limited, as off-road travel or use of all-terrain vehicles (ATVs) would not be permitted.

Long-term impacts: If long-term impacts are realized to game populations, resources, threatened or endangered species, public health and safety, or other public uses on the refuge, adjustments to the hunting program would be made during an annual review process. Because these ecological systems are dynamic, adaptive management techniques will be applied if warranted.

Cumulative impacts: Health of game populations resulting in quality hunting program within the boundaries of the Grand Bay NWR.

**Public Review and Comment:** This compatibility determination was part of the Draft Comprehensive Conservation Plan and Environmental Assessment for Grand Bay National Wildlife Refuge, which was announced in the *Federal Register* on April 16, 2008 (73 FR 20704) and made available for public comment for a 30-day period. The methods used to solicit public review and comment included posted notices at the complex headquarters; news releases to area newspapers; public service announcements to local radio stations; and copies of the Draft CCP/EA distributed to adjacent landowners, the general public, and local, state, and federal agencies.

#### **Determination:**

Big Game Hunting (white-tailed deer and feral hog)

Use is compatible with the following stipulations.

**Stipulations Necessary to Ensure Compatibility:** The hunt program for big game will be conducted in accordance with state (both Mississippi and Alabama) hunt regulations, as well as refuge-specific regulations. Annually, refuge management will review impacts to habitat, nonhunted species, and hunted species and make adjustments to the hunting program if negative impacts are realized. Hunt season dates and bag limits will be adjusted as needed to achieve reduction of the resident breeding population of white-tailed deer. Coordination with the Mississippi Department of Wildlife, Fisheries, and Parks and Alabama Department of Conservation and Natural Resources will also provide valuable input related to bag limits, hunter distribution, and state wildlife trends.

Big game hunting (archery only) for white-tailed deer and feral hogs on Grand Bay NWR is subject to the following refuge-specific regulations:

- 1. The use or construction of any permanent tree stand is prohibited.
- 2. Portable and climbing stands are allowed but must be removed from the tree when not in use or they will be subject to confiscation.
- 3. Safety belts are required at all times with the use of tree stands.
- 4. The refuge is a day-use area only with the exception of legal hunting activities.
- 5. The use of all-terrain vehicles (ATVs) is prohibited on all refuge hunts.
- 6. The use of mules and horses is prohibited on all refuge hunts.
- 7. The use of organized deer drives by two or more hunters is prohibited. The definition of a drive is: the act of chasing, pursuing, disturbing, or otherwise directing deer so as to make the animals more susceptible to harvest.

- 8. Target practice on refuge property is prohibited.
- 9. All hunters must have in their possession a current, signed copy of the Grand Bay NWR Hunting Permit while participating in refuge hunts.

If conflicts with other refuge uses arise, time/space zoning will be employed and actions will be taken to minimize future conflicts.

**Justification:** Hunting is a historical and current tradition of the residents of Alabama and Mississippi. The Grand Bay NWR Hunting Plan provides the management needed to ensure compatibility with the goals of the refuge and to maintain compliance with the National Wildlife Refuge System Improvement Act of 1997. Annual wildlife surveys or observations conducted by either the Fish and Wildlife Service or comparable state agencies have provided data to ensure that hunting of these species does not jeopardize long-range population goals. Additional surveys/observations on Grand Bay NWR would provide the necessary data for managing the hunting program into the future.

Mandatory 15-year Re-evaluation Date:	<u>8/26/2023</u>
---------------------------------------	------------------

**Description of Use:** Dove Hunting

Hunting is one of the six priority public uses as identified in the National Wildlife Refuge System Improvement Act of 1997. Dove hunting would enable the general public to participate in one form of recreational hunting on Grand Bay National Wildlife Refuge (NWR).

Hunters must possess a refuge hunting permit and may only hunt desired species within the outlined hunting season of the State of Alabama or the State of Mississippi and any specific-refuge regulations.

Hunting will be limited to areas within the refuge boundaries which are open to hunting. Hunting will not be allowed in areas that are closed due to potential harm to other refuge visitors or endangered species. Maps will be distributed to all hunters with their hunting permits, identifying areas designated as closed.

All hunting activities follow applicable state and federal laws and seasons; the refuge may administer further restrictions to ensure compliance with refuge-specific laws and compatibility issues. Since the refuge is a daylight use only area, night hunts may not occur within the boundaries of Grand Bay NWR. Refuge management reserves the right to alter season length if public safety, resources, or threatened/endangered species are in jeopardy.

The general public would park vehicles in designated parking areas and proceed on foot to desired hunting locations. Due to severe impacts to the habitat (wet pine savanna), all-terrain vehicles (ATVs) are prohibited. All hunting blinds should be removed daily (no permanent structures). A signed copy of the Grand Bay NWR Hunting Permit is required and must be in the possession of all hunters at all times. Facilities, such as boat ramps, designated parking areas, and foot trails, which are not posted closed to hunting, may be used. Camping, campsites, and campfires are prohibited on Grand Bay NWR.

This use is proposed by the refuge to provide a form of wildlife-dependent recreation (migratory bird hunting) to the general public, which is in compliance with the National Wildlife Refuge System Improvement Act of 1997. This use would also assist in the management of the game

species, in particular mourning doves, found within the boundaries of Grand Bay NWR. If negative impacts to other public uses, resources, public safety, and threatened or endangered species occur, or significant declines in game populations emerge, the hunting program would be adjusted accordingly during the annual review.

#### Availability of Resources:

Resources involved in the administration and management of the use: Travel to attend annual hunt coordination meetings with state and federal partners. Nominal cost to print hunt brochures and permits, which would be disseminated to the general public.

Special equipment, facilities, or improvements necessary to support the use: None

Maintenance costs: None

Monitoring costs: No additional costs. Law enforcement officers throughout the Gulf Coast National Wildlife Refuge Complex would routinely field check hunter compliance to state, federal, and refuge-specific regulations.

Offsetting revenues: None

#### **Anticipated Impacts of the Use:**

Short-term impacts: There may be some disturbance to wildlife during the hunting season as people participate in the hunt program. Disturbance by vehicles would be limited as off-road travel or use of all-terrain vehicles would not be permitted.

Long-term impacts: If long-term impacts are realized to game populations, resources, threatened or endangered species, public health and safety, or other public uses on the refuge, adjustments to the hunting program would be made during an annual review process. Because these ecological systems are dynamic, adaptive management techniques will be applied if warranted.

*Cumulative impacts:* Health of game populations resulting in quality hunting program within the boundaries of the Grand Bay NWR.

**Public Review and Comment:** This compatibility determination was part of the Draft Comprehensive Conservation Plan and Environmental Assessment for Grand Bay National Wildlife Refuge, which was announced in the *Federal Register* on April 16, 2008 (73 FR 20704) and made available for public comment for a 30-day period. The methods used to solicit public review and comment included posted notices at the complex headquarters; news releases to area newspapers; public service announcements to local radio stations; and copies of the Draft CCP/EA distributed to adjacent landowners, the general public, and local, state, and federal agencies.

#### **Determination:**

Hunting of Migratory Birds (mourning doves)

Use is compatible with the following stipulations.

Stipulations Necessary to Ensure Compatibility: The dove hunting program will be conducted in accordance with state (both Mississippi and Alabama) hunt regulations, as well as refuge-specific regulations. Annually, refuge management will review impacts to habitat, nonhunted species, and hunted species and make adjustments to the hunting program if negative imapcts are realized. Hunt season dates and bag limits will be adjusted as needed to ensure that dove populations are not negatively impacted. Coordination with the Mississippi Department of Wildlife, Fisheries, and Parks and the Alabama Department of Conservation and Natural Resources will also provide valuable input related to bag limits, hunter distribution, and state wildlife trends.

Hunting of mourning doves will be subject to the following refuge-specific regulations:

- 1. Only portable or temporary blinds may be used.
- 2. All portable or temporary blinds and decoys must be removed from the refuge following each day's hunt.
- 3. Each hunter must possess only approved nontoxic shot while hunting dove in the field.
- 4. The refuge is a day-use area only with the exception of legal hunting activities.
- 5. The use of all-terrain vehicles is prohibited on all refuge hunts.
- 6. Target practice on refuge property is prohibited.
- 7. Mules and horses are prohibited on refuge hunts.
- 8. All firearms must be unloaded and encased or dismantled before transporting them in a vehicle or boat within the boundaries of the refuge or along rights-of-way for public or private land within the refuge.
- 9. Each hunter must have in his/her possession a current, signed copy of the Grand Bay NWR Hunting Permit while participating in refuge hunts.

If conflicts with other refuge uses arise, time/space zoning will be employed and actions will be taken to minimize future conflicts.

**Justification**: Hunting is a historical and current tradition of the residents of Alabama and Mississippi. The Grand Bay NWR Hunting Plan provides the management needed to ensure compatibility with the goals of the refuge and to maintain compliance with the National Wildlife Refuge System Improvement Act of 1997. Annual wildlife surveys or observations conducted by either the Fish and Wildlife Service or comparable state agencies have provided data to ensure that hunting of these species does not jeopardize long-range population goals. Additional surveys and observations on Grand Bay NWR would provide the necessary data for managing the hunting program into the future.

Mandator	, 15	voar Po-ovaluation Date:	8/26/2023
Manuator	y 15-	year Re-evaluation Date:	0/20/2023

**Description of Use:** Environmental Education

Environmental education is identified in the National Wildlife Refuge System Improvement Act of 1997 as a priority wildlife-dependent use provided it is compatible with the purpose for which the refuge was established.

All areas of the refuge will be open to environmental education unless the area is posted closed to the public or closed to all entry. Primary areas for this public use will be the Escatawpa River Trail and the Oak Grove Trail. Both trails have wheelchair-accessible surfacing material (porous pavement and boardwalk). The wheelchair-accessible portion of the Escatawpa Trail ends at an overlook of the

Escatawpa River. These trails would give visitors the opportunity to visit a wide array of the habitats and inhabitants of the refuge. Gated roads may be traveled by foot traffic only to reach the refuge interior unless they are posted closed to all entry. Also, an Education Pavilion at the terminus of Bayou Heron Road will serve as a locale for environmental education events that feature the marsh, estuary, and bayou. The refuge headquarters and trail head kiosks will also provide educational information.

All uses will be conducted within regular refuge hours. Refuge hours are a half-hour before sunrise to a half-hour after sunset, seven days a week. Special events must be scheduled with the refuge staff.

Refuge visitors are welcome to come to the refuge and participate in environmental education events along the trails, roads, waterways, or any areas identified during a special event. The refuge headquarters, the education pavilion, and field tours may serve as a gathering place to educate visitors during staff-led special events. For nonstaff-led visitors, educational kiosks and brochures would be available for public viewing at trail heads or refuge headquarters.

#### Availability of Resources:

Resources involved in the administration and management of the use: No additional funding will be required since there will not be an expansion of environmental educational opportunities on the refuge.

Special equipment, facilities, or improvements necessary to support the use: None

Maintenance costs: None

Monitoring costs: No additional costs. Law enforcement officers throughout the Gulf Coast National Wildlife Refuge Complex would routinely provide safety to refuge visitors participating in environmental education.

Offsetting revenues: None

#### **Anticipated Impacts of the Use:**

Short-term impacts: Vehicle disturbance would be minimal since off-road travel and ATVs are prohibited. Minimal impacts would be realized since visitors would generally traverse the refuge on the graveled, boardwalked, and gravel paved trails. A minority of wildlife observers may travel by foot into the refuge interior in areas that are not posted closed to all entry, but their impact on the resources would be minimal.

Long-term impacts: If long-term impacts are realized to resources, threatened or endangered species, public health and safety, or other public uses on the refuge, adjustments to all envirionmental education opportunities would be addressed. Because off road-vehicle use is not permitted and ATVs are prohibited, it is anticipated that vegetation would be minimally trampled by a minority of the environmental education participants. Most environmental education would take place on nature trails, observation decks, piers, or staff/volunteer-led events. Because these ecological systems are dynamic, adaptive management techniques will be applied if warranted.

Cumulative impacts: Public activity along trails or other heavily used areas may displace birds that are close to said area. Also, vegetation may become trampled if the same entry/exit to refuge interior is used frequently.

**Public Review and Comment:** This compatibility determination was part of the Draft Comprehensive Conservation Plan and Environmental Assessment for Grand Bay National Wildlife Refuge, which was announced in the *Federal Register* on April 16, 2008 (73 FR 20704) and made available for public comment for a 30-day period. The methods used to solicit public review and comment included posted notices at the complex headquarters; news releases to area newspapers; public service announcements to local radio stations; and copies of the Draft CCP/EA distributed to adjacent landowners, the general public, and local, state, and federal agencies.

#### **Determination:**

Environmental Education

Use is compatible with the following stipulations.

**Stipulations Necessary to Ensure Compatibility:** ATV use is prohibited on Grand Bay NWR. Grand Bay NWR is a daylight use only refuge. Refuge visitors are limited to participate in environmental education in areas that are not posted closed to all entry. Refuge management would reserve the right to close areas of the refuge that may be considered hazarodus to the general public, which interferes with refuge management operations, or if the proposed use (environmental education) negatively impacts the resources of the refuge.

**Justification:** One of the secondary goals of the National Wildlife Refuge System is to assist the general public in developing or reestablishing a connection with wildlife on refuges if it is deemed compatible. Environmental education is identified in the National Wildlife Refuge System Improvement Act of 1997 as one of the six priority public uses. This public activity will not interfere with the Refuge System mission or the purposes of Grand Bay NWR.

	Mandatory 15-	year Re-evaluation Date:	8/26/2023	
--	---------------	--------------------------	-----------	--

**Description of Use:** Environmental Interpretation

Environmental interpretation is identified in the National Wildlife Refuge System Improvement Act of 1997 as a priority wildlife-dependent use, provided it is compatible with the purpose for which the refuge was established.

All areas of the refuge will be open to environmental interpretation unless the area is posted closed to the public or closed to all entry. Primary areas for this public use will be the Escatawpa River Trail and the Oak Grove Trail. Both trails have wheelchair-accessible sufacing material (porous pavement and boardwalk). The wheelchair-accessible portion of the Escatawpa Trail ends at an overlook of the Escatawpa River. These trails give visitors the opportuinity to visit a wide array of the habitats and inhabitants of the refuge. Gated roads may be travelled by foot traffic only to reach the refuge interior unless they are posted closed to all entry. Also, an Education Pavilion at the terminus of Bayou Heron Road will serve as a locale for environmental interpretation events which feature the marsh, estauary, and bayou. The refuge headquarters and trail head kiosks will also provide interpretive information.

All uses will be conducted within regular refuge hours. Refuge hours are a half-hour before sunrise to a half-hour after sunset, seven days a week. Special events must be scheduled with the refuge staff.

Refuge visitors are welcome to come to the refuge and participate in environmental education events along the trails, roads, waterways, or any areas identified during a special event. The refuge headquarters, the education pavilion, and field tours may serve as a gathering place to educate visitors during staff-led special events. For nonstaff-led visitors, educational kiosks and brochures would be available for public viewing at trail heads or refuge headquarters.

#### Availability of Resources:

Resources involved in the administration and management of the use: No additional funding will be required since there will not be an expansion of environmental interpretation opportunities on the refuge.

Special equipment, facilities, or improvements necessary to support the use: None

Maintenance costs: None

Monitoring costs: No additional costs. Law enforcement officers throughout the Gulf Coast National Wildlife Refuge Complex would routinely provide safety to refuge visitors participating in environmental interpretation.

Offsetting revenues: None

#### **Anticipated Impacts of the Use:**

Short-term impacts: Vehicle disturbance would be minimal since off-road travel and ATVs are prohibited. Minimal impacts would be realized since visitors would generally traverse the refuge on the graveled, boardwalked, and gravel paved trails. A minority of wildlife observers may travel by foot into the refuge interior in areas that are not posted closed to all entry, but their impact on the resources would be minimal.

Long-term impacts: If long-term impacts are realized to resources, threatened or endangered species, public health and safety, or other public uses on the refuge, adjustments to all envirionmental interpretation programs would be addressed. Because off-road vehicle use is not permitted and ATVs are prohibited, it is anticipated that vegetation would be minimally trampled by a minority of the environmental interpretation participants. Most environmental interpretation would take place on nature trails, observation decks, piers, or staff/volunteer-led events. Because these ecological systems are dynamic, adaptive management techniques will be applied if warranted.

Cumulative impacts: Public activity along trails or other heavily used areas may displace birds that are close to said area. Also, vegetation may become trampled if the same entry/exit to the refuge interior is used frequently.

**Public Review and Comment:** This compatibility determination was part of the Draft Comprehensive Conservation Plan and Environmental Assessment for Grand Bay National Wildlife Refuge, which was announced in the *Federal Register* on April 16, 2008 (73 FR 20704) and made available for public comment for a 30-day period. The methods used to solicit public review and comment included posted notices at the complex headquarters; news releases to area newspapers; public service announcements to local radio stations; and copies of the Draft CCP/EA distributed to adjacent landowners, the general public, and local, state, and federal agencies.

#### **Determination:**

Environmental Interpretation

Use is compatible with the following stipulations.

#### **Stipulations Necessary to Ensure Compatibility:**

ATV use is prohibited on Grand Bay NWR. Grand Bay NWR is a daylight use only refuge. Refuge visitors are limited to participate in environmental interpretation in areas that are not posted closed to all entry. Refuge management would reserve the right to close areas of the refuge that may be considered hazarodus to the general public, which interferes with refuge management operations, or if the proposed use negatively impacts the resources of the refuge.

#### Justification:

One of the secondary goals of the National Wildlife Refuge System is to assist the general public in developing a connection or re-establishing a connection with wildlife on refuges. Environmental interpretation is identified in the National Wildlife Refuge System Improvement Act of 1997 as one of the six priority public uses. This public activity will not interfere with the Refuge System mission or the purposes of the Grand Bay NWR.

Mandatory 15-year Re-evaluation Date: _	8/26/2023
---	-----------

**Description of Use:** Recreational Fishing

Recreational fishing is identified in the National Wildlife Refuge System Improvement Act of 1997 as a priority wildlife-dependent recreational use.

Before the refuge was established, local residents regularly participated in recreational fishing of the bayous, estuaries, bays, and rivers of the area. Residents from both Mississippi and Alabama participated in recreational fishing for redfish, flounder, speckled trout, red drum, Atlantic croaker, largemouth bass, and mullet in the waters adjacent to Grand Bay NWR. Fishermen would need to have in their possession a valid fishing license and they would need to adhere to the established creel limits (Mississippi regulations in Mississippi waters; Alabama regulations in Alabama waters).

Fishing would be limited to areas within the refuge boundaries that are open to the general public. A majority of refuge fishing would take place near the Bayou Heron boat launch and pier. Bank fishermen would use the pier while boaters would launch at this location or at a privately owned boat launch at Bayou Cumbest to reach the bayous, estuaries, and bays of the Grand Bay NWR. Other inland boaters would launch their boats on privately owned ramps, such as Shingle Mill or Pollack's Ferry, to fish in the waters of the Escatawpa River or Black Creek on Grand Bay NWR. Also, there are a few freshwater ponds that would be accessed if the adjacent lands are not posted closed to all entry.

All uses will be conducted within regular refuge hours. Refuge hours are a half-hour before sunrise to a half-hour after sunset, seven days a week.

Visitors would park their vehicles in designated areas and participate in recreational fishing on the Bayou Heron fishing pier. Boaters would launch their boats at the Bayou Heron boat launch or the privately owned Bayou Cumbest boat launch to access the refuge's bayous, estuaries, or bays. Public inland boat launch facilities, such as the Shingle Mill or Pollack's Ferry, would be used by recreational fishermen to access the Escatawpa River or Black Creek. Freshwater ponds located within the boundaries of the refuge would be included for recreational bank fishermen as long as the surrounding lands are not posted closed to all entry. The use of ATVs are prohibited on Grand Bay NWR.

#### **Availability of Resources:**

Resources involved in the administration and management of the use: No additional costs will be associated with this use.

Special equipment, facilities, or improvements necessary to support the use: None

Maintenance costs: None

Monitoring costs: No additional costs. Law enforcement officers throughout the Gulf Coast National Wildlife Refuge Complex would routinely provide safety and to ensure that recreational fishermen on the refuge are in compliance with all fishing regulations.

Offsetting revenues: None

#### **Anticipated Impacts of the Use:**

Short-term impacts: Refuge visitors who participate in recreational fishing would park their vehicles on designated parking areas. Vehicle disturbance would be minimal since off road travel and ATV's are prohibited. Fishing debris left on the pier, such as unwanted tackle and discarded fishing line or beverage containers, would be the biggest impact from recreational fishermen.

Long-term impacts: If long-term impacts are realized to resources, threatened or endangered species, public health and safety, or other public uses on the refuge, adjustments to the recreational fishing program would be addressed. Because off-road vehicle use is not permitted and ATVs are prohibited, we anticipate that vegetation would be minimally trampled by a minority of recreational fishermen accessing refuge freshwater ponds. Most recreational fishing would take place in the bayous, estuaries, bays, rivers, creeks, and fishing pier of the refuge. The main long-term impact would be litter left behind by recreational fishermen. Because these ecological systems are dynamic, adaptive management techniques will be applied if warranted.

*Cumulative impacts:* Health of fish populations resulting in quality recreational fishing program within the boundaries of the Grand Bay NWR.

**Public Review and Comment:** This compatibility determination was part of the Draft Comprehensive Conservation Plan and Environmental Assessment for Grand Bay National Wildlife Refuge, which was announced in the *Federal Register* on April 16, 2008 (73 FR 20704) and made available for public comment for a 30-day period. The methods used to solicit public review and comment included posted notices at the complex headquarters; news releases to area newspapers; public service announcements to local radio stations; and copies of the Draft CCP/EA distributed to adjacent landowners, the general public, and local, state, and federal agencies.

#### **Determination:**

Recreational Fishing

Use is compatible with the following stipulations.

#### **Stipulations Necessary to Ensure Compatibility:**

All recreational fishermen must have a valid fishing license in their possession (Mississippi license in Mississippi waters and Alabama license in Alabama waters). Recreational fishermen must be in compliance with state (Mississippi and Alabama) regulations and creel limits. ATV use is prohibited on Grand Bay NWR. Grand Bay NWR is a daylight use only refuge. Refuge visitors are limited to recreational fishing in areas that are not posted closed to all entry. Refuge management would reserve the right to close areas of the refuge that may be considered hazardous to the general public, which interferes with refuge management operations, or if the proposed use negatively impacts the resources of the refuge.

#### Justification:

One of the secondary goals of the National Wildlife Refuge System is to assist the general public in developing or reestablishing a connection with wildlife on refuges if it is deemed compatible. Recreational fishing is identified in the National Wildlife Refuge System Improvement Act of 1997 as one of the six priority public uses. This public activity will not interfere with the mission of the National Wildlife Refuge System or the purposes of Grand Bay NWR.

Mandatory 15-	year Re-evaluation Date:	8/26/2023
	_	

**Description of Use:** Small Game Hunting

Hunting is one of the six priority public uses as identified in the National Wildlife Refuge System Improvement Act of 1997. Hunting for upland small game (squirrel) would enable the general public to participate in one form of recreational hunting on Grand Bay NWR.

Hunters must possess a refuge hunting permit and may only hunt desired species within the outlined hunting season of the State of Alabama or the State of Mississippi and any specific refuge regulations.

Hunting will be limited to areas within the refuge boundaries which are open to hunting. Hunting will not be allowed in areas which are closed due to potential harm to other refuge visitors or endangered species. Maps will be distributed to all hunters with their hunting permits, identifying areas designated as closed.

All hunting activities follow applicable state and federal laws and seasons. The refuge may administer further restrictions to ensure compliance with refuge specific laws and compatibility issues. Since the refuge is a daylight use only area, night hunts may not occur within the boundaries of Grand Bay NWR. Refuge management reserves the right to alter season length if public safety, resources, or threatened/endangered/ species are in jeopardy.

The general public would park vehicles in designated parking areas and proceed on foot to desired hunting locations. Due to severe impacts to the habitat (wet pine savanna), ATVs are prohibited. All hunting blinds should be removed daily (i.e., no permanent structures). A signed copy of the Grand Bay NWR Hunting Permit is required and must be in the possession of all hunters at all times. Facilities such as boat ramps, designated parking areas, and foot trails, which are not posted closed to hunting, may be used. Camping, campsites, and campfires are prohibited on Grand Bay NWR.

This use would also assist in the management of game species, in particular squirrels, found within the boundaries of Grand Bay NWR. If negative impacts to other public uses, resources, public safety, threatened or endangered species, or significant declines in game populations emerge, the hunting program would be adjusted accordingly during the annual review.

#### **Availability of Resources:**

Resources involved in the administration and management of the use: Travel to attend annual hunt coordination meetings with state and federal partners. Nominal cost to print hunt brochures/permits which would be disseminated to the general public.

Special equipment, facilities, or improvements necessary to support the use: None

Maintenance costs: None

Monitoring costs: No additional costs. Law enforcement officers throughout the Gulf Coast National Wildlife Refuge Complex would routinely field check hunter compliance to state, federal, and refuge-specific regulations.

Offsetting revenues: None

#### **Anticipated Impacts of the Use:**

Short-term impacts: Disturbance to wildlife during the hunting season as people participate in the unit is an anticipated affect. Disturbance by vehicles would be limited as off-road travel or use of ATVs would not be permitted.

Long-term impacts: If long-term impacts are realized to game populations, resources, threatened or endangered species, public health and safety, or other public uses on the refuge, adjustments to the hunting program would be made during an annual review process. Because these ecological systems are dynamic, adaptive management techniques will be applied if warranted.

Cumulative impacts: Health of game populations resulting in quality hunting program within the boundaries of the Grand Bay NWR.

**Public Review and Comment:** This compatibility determination was part of the Draft Comprehensive Conservation Plan and Environmental Assessment for Grand Bay National Wildlife Refuge, which was announced in the *Federal Register* on April 16, 2008 (73 FR 20704) and made available for public comment for a 30-day period. The methods used to solicit public review and comment included posted notices at the complex headquarters; news releases to area newspapers; public service announcements to local radio stations; and copies of the Draft CCP/EA distributed to adjacent landowners, the general public, and local, state, and federal agencies.

#### **Determination:**

Upland Small Game Hunting (squirrel)

Use is compatible with the following stipulations.

#### **Stipulations Necessary to Ensure Compatibility:**

The hunt program for small upland game (squirrel only) will be conducted in accordance with both state (Mississippi and Alabama) hunt regulations as well as refuge specific regulations. Annually, refuge management will review impacts to habitat, nonhunted species, and hunted species and make adjustments to the hunting program if negative imapets are realized. Hunt season dates and bag limits will be adjusted as needed to ensure populations are not negatively impacted. Coordination with the State of Mississippi's Department of Wildlife, Fisheries, and Parks and the State of Alabama's Department of Conservation and Natural Resources will also provide valuable input related to bag limits, hunter distribution, and state wildlife trends.

Upland game hunting of squirrel is allowed on designated areas of the refuge subject to state regulations and the following conditions:

- 1. The use of mules and horses are prohibited on refuge hunts.
- 2. The use of (ATVs is prohibited on all refuge hunts.
- 3. The refuge is a day-use area only with the exception of legal hunting activities.
- 4. Target practice on refuge property is prohibited.
- 5. Shotguns are limited to no larger than 10 gauge. All shotgun ammunition must meet legal shot-size requirements.
- 6. Firearms must be unloaded and encased or dismantled before transporting them in a vehicle or boat within the boundaries of the refuge or along rights-of-way for public or private land within the refuge.
- 7. Each hunter must have in his/her possession a current, signed copy of the Grand Bay NWR Hunting Permit while participating in refuge hunts.

If conflicts with other refuge uses arise, time/space zoning will be employed and actions will be taken to minimize future conflicts.

**Justification:** Hunting is a historical and current tradition of the residents of both southern Alabama and Mississippi. The Grand Bay NWR Hunting Plan provides the management needed to ensure compatibility with the goals of the refuge and to maintain compliance with the National Wildlife Refuge System Improvement Act of 1997. Annual wildlife surveys or observations conducted by either the Fish and Wildlife Service or comparable state agencies have provided data to ensure that hunting of this species does not jeopardize long-range population goals. Additional surveys and observations on Grand Bay NWR would provide the necessary data for managing the hunting program into the future.

Mandatory 15-year	Re-evaluation Date:	<u>8/26/2023</u>

#### Description of Use: Waterfowl Hunting

This use is proposed by the refuge to provide a form of wildlife-dependent recreation (migratory bird hunting for waterfowl) to the general public, which is in compliance with the National Wildlife Refuge System Improvement Act of 1997. This use would also assist in the management of the game species, in particular ducks, geese, and coots, found within the boundaries of Grand Bay NWR. If negative impacts to other public uses, resources, public safety, threatened or endangered species, or significant declines in game populations emerge, the hunting program would be adjusted accordingly during the annual review.

Hunters must possess a refuge hunting permit and may only hunt desired species within the outlined hunting season of the State of Alabama or the State of Mississippi and any specific refuge regulations.

Hunting will be limited to areas within the refuge boundaries that are open to hunting. Hunting will not be allowed in areas that are closed due to potential harm to other refuge visitors or endangered species. Maps will be distributed to all hunters with their hunting permits, identifying areas designated as closed.

All hunting activities follow applicable state and federal laws and seasons. The refuge may administer further restrictions to ensure compliance with refuge-specific laws and compatibility issues. Since the refuge is a daylight use only area, night hunts may not occur within the boundaries of the Grand Bay NWR. Refuge management reserves the right to alter season length if public safety, resources, or threatened/endangered species are in jeopardy.

The general public would park vehicles in designated parking areas and proceed on foot to desired hunting locations. Due to severe impacts to the habitat (wet pine savanna), ATVs are prohibited. All hunting blinds should be removed daily (no permanent structures). A signed copy of the Grand Bay NWR Hunting Permit is required and must be in the possession of all hunters at all times. Facilities such as boat ramps, designated parking areas, and foot trails that are not posted closed to hunting may be used. Camping, campsites, and campfires are prohibited on Grand Bay NWR.

#### Availability of Resources:

Resources involved in the administration and management of the use: Travel to attend annual hunt coordination meetings with state and federal partners. Nominal cost to print hunt brochures and permits, which would be disseminated to the general public.

Special equipment, facilities, or improvements necessary to support the use: None

Maintenance costs: None

Monitoring costs: No additional costs. Law enforcement officers throughout the Gulf Coast National Wildlife Refuge Complex would routinely field check hunter compliance to state, federal, and refuge-specific regulations.

Offsetting revenues: None

#### **Anticipated Impacts of the Use:**

Short-term impacts: Disturbance to wildlife during the hunting season as people participate in the unit is an anticipated effect. Disturbance by vehicles would be limited as off-road travel or use of ATVs would not be permitted.

Long-term impacts: If long-term impacts are realized to game populations, resources, threatened or endangered species, public health and safety, or other public uses on the refuge, adjustments to the hunting program would be made during an annual review process. Because these ecological systems are dynamic, adaptive management techniques will be applied if warranted.

*Cumulative impacts:* Health of game populations resulting in quality hunting program within the boundaries of Grand Bay NWR.

**Public Review and Comment:** This compatibility determination was part of the Draft Comprehensive Conservation Plan and Environmental Assessment for Grand Bay National Wildlife Refuge, which was announced in the *Federal Register* on April 16, 2008 (73 FR 20704) and made available for public comment for a 30-day period. The methods used to solicit public review and comment included posted notices at the complex headquarters; news releases to area newspapers; public service announcements to local radio stations; and copies of the Draft CCP/EA distributed to adjacent landowners, the general public, and local, state, and federal agencies.

#### **Determination:**

Waterfowl Hunting

Use is compatible with the following stipulations.

#### **Stipulations Necessary to Ensure Compatibility:**

The hunt program for waterfowl will be conducted in accordance with state (Mississippi and Alabama) hunt regulations as well as refuge-specific regulations. Annually refuge management will review impacts to habitat, nonhunted species, and hunted species and make adjustments to the hunting program if negative imapcts are realized. Hunt season dates and bag limits will be adjusted as needed to ensure flyway populations are not negatively impacted. Coordination with the State of Mississippi's Department of Wildlife, Fisheries, and Parks and the State of Alabama's Department of Conservation and Natural Resources will also provide valuable input related to bag limits, hunter distribution, and state wildlife trends.

Hunting of geese, ducks, and coots on designated areas of the refuge will be subject to state regulations and the following conditions:

- 1. Hunting of waterfowl will cease at 2 p.m. each day during the open season.
- 2. Only portable or temporary blinds may be used.
- 3. All portable or temporary blinds and decoys must be removed from the refuge following each day's hunt.
- 4. Hunters must possess only approved nontoxic shot while hunting waterfowl in the field.
- 5. The refuge is a day-use area only with the exception of legal hunting activities.
- 6. The use of ATVs is prohibited on all refuge hunts.
- 7. Target practice is prohibited on refuge property.
- 8. The use of mules and horses is prohibited on refuge hunts.

- 9. All firearms must be unloaded and encased or dismantled before transporting them in a vehicle or boat within the boundaries of the refuge or along rights-of-way for public or private land within the refuge.
- 10. Each hunter must have in his/her possession a current, signed copy of the Grand Bay NWR Hunting Permit while participating in refuge hunts.

If conflicts with other refuge uses arise, time/space zoning will be employed and actions will be taken to minimize future conflicts.

**Justification:** Hunting is a historical and current tradition of the residents of both Alabama and Mississippi. The Grand Bay NWR Hunting Plan provides the management needed to ensure compatibility with the goals of the refuge and to maintain compliance with the National Wildlife Refuge System Improvement Act of 1997. Annual wildlife surveys or observations conducted by either the Fish and Wildlife Service or comparable state agencies have provided data to ensure that hunting of these species does not jeopardize long-range population goals. Additional surveys and observations on Grand Bay NWR would provide the necessary data for managing the hunting program into the future.

Mandatory 15-year Re-evaluation Date:	8/26/2023
---------------------------------------	-----------

**Description of Use:** Wildlife Observation

Wildlife observation is identified in the National Wildlife Refuge System Improvement Act of 1997 as a priority wildlife-dependent recreational use, provided it is compatible with the purpose for which the refuge was established.

All areas of the refuge will be open to wildlife observation unless the area is posted closed to the public or closed to all entry. Primary areas for this public use will be the Escatawpa River Trail and the Oak Grove Trail. Both trails have wheelchair-accessible surfacing material (porous pavement and boardwalk). The wheelchair-accessible portion of the Escatwapa Trail ends at an overlook of the Escatawpa River. These trails would give visitors the opportuinity to visit a wide array of the habitats and inhabitants of the refuge. Gated roads may be travelled by foot traffic only to observe wildlife in the refuge interior unless they are posted closed to all entry.

All uses will be conducted within regular refuge hours. Refuge hours are a half-hour before sunrise to a half-hour after sunset, seven days a week.

Refuge visitors are welcome to come to the refuge and participate in wildlife observation along the trail system, entry road, or waterways. The Escatawpa River Trail will be open to the public in the near future. The trailhead is adjacent to the Mississippi Department of Transportation's Welcome Center along Interstate 10. This Welcome Center is one of the busiest in the State of Mississippi and it is anticipated that the general public will pursue a high level of wildlife observation at this location. The Oak Grove Trail has experienced major renovations (wheelchair-accessible substrate) and public awareness of this trail remains low. There are no directional signs from any of the major intersections (Interstate 10 and Highway 90). Following the placement of supporting signage for these trails, the general public will be encouraged to traverse these trails during regular refuge hours. Gated roads may also be used for wildlife observation, by foot traffic only, if they are not posted closed to all entry.

#### **Availability of Resources:**

Resources involved in the administration and management of the use: No additional funding will be required since there will no expansion of wildlife observational opportunities on the refuge.

Special equipment, facilities, or improvements necessary to support the use: None

Maintenance costs: None

*Monitoring costs:* No additional costs. Law enforcement officers throughout the Gulf Coast National Wildlife Refuge Complex would routinely provide safety to refuge visitors participating in wildlife observation.

Offsetting revenues: None

#### **Anticipated Impacts of the Use:**

Short-term impacts: Vehicle disturbance would be minimal since off-road travel and all-terrain vehicles (ATVs) are prohibited. Minimal impacts would be realized since visitors would generally traverse the refuge on the graveled, boardwalked, and gravel-paved trails. A minority of wildlife observers may travel by foot into the refuge interior in areas that are not posted closed to all entry, but their impact on the resources would be minimal.

Long-term impacts: If long-term impacts are realized to resources, threatened or endangered species, public health and safety, or other public uses on the refuge, adjustments to the wildlife observation opportunities would be addressed. Because off-road vehicle use is not permitted and ATVs are prohibited, it is anticipated that vegetation would be minimally trampled by a minority of wildlife observers. Most wildlife observation would take place on nature trails, observation decks, or piers. Because these ecological systems are dynamic, adaptive management techniques will be applied if warranted.

Cumulative impacts: Public activity along trails or other heavily used areas may displace birds that are close to these areas. Also, vegetation may become trampled if the same entry/exit to the refuge interior is used frequently.

**Public Review and Comment:** This compatibility determination was part of the Draft Comprehensive Conservation Plan and Environmental Assessment for Grand Bay National Wildlife Refuge, which was announced in the *Federal Register* on April 16, 2008 (73 FR 20704) and made available for public comment for a 30-day period. The methods used to solicit public review and comment included posted notices at the complex headquarters; news releases to area newspapers; public service announcements to local radio stations; and copies of the Draft CCP/EA distributed to adjacent landowners, the general public, and local, state, and federal agencies.

#### **Determination:**

Wildlife Observation

Use is compatible with the following stipulations.

**Stipulations Necessary to Ensure Compatibility:** ATV use is prohibited on Grand Bay NWR. Grand Bay NWR is a daylight use only refuge. Refuge visitors are limited to wildlife observation in areas that are not posted closed to all entry. Refuge management would reserve the right to close areas of the refuge that may be considered hazarodus to the general public, which interferes with refuge management operations, or if the proposed use (wildlife observation) negatively impacts the resources of the refuge.

**Justification:** One of the secondary goals of the Refuge System is to assist the general public in developing or reestablishing a connection with wildlife on refuges. Wildlife observation is identified in the National Wildlife Refuge System Improvement Act of 1997 as one of the six priority public uses. This public activity will not interfere with the mission of the Refuge System or the purposes of Grand Bay NWR.

Mandatory 15-year Re-evaluation Date:	8/26/2023
---------------------------------------	-----------

**Description of Use:** Wildlife Photography

Wildlife photography is identified in the National Wildlife Refuge System Improvement Act of 1997as a priority wildlife-dependent recreational use, provided it is compatible with the purposes for which the refuge was established.

All areas of the refuge will be open to wildlife photography unless the area is posted closed to the public or closed to all entry. Primary areas for this public use will be the Escatawpa River Trail and the Oak Grove Trail. Both trails have wheelchair-accessible surfacing material (porous pavement and boardwalk). The wheelchair-accessible portion of the Escatwapa Trail ends at an overlook of the Escatawpa River. These trails would give visitors the opportuinity to visit a wide array of the habitats and inhabitants of the refuge. Gated roads may be traveled by foot traffic only to photgraph wildlife in the refuge interior, unless they are posted closed to all entry.

All uses will be conducted within regular refuge hours. Refuge hours are a half-hour before sunrise to a half-hour after sunset, seven days a week.

Refuge visitors are welcome to come to the refuge and participate in wildlife photography along the trail system, entry road, or waterways. The Escatawpa River Trail will be open to the public in the near future. The trailhead is adjacent to the Mississippi Department of Transportation's Welcome Center along Interstate 10. This Welcome Center is one of the busiest in the State of Mississippi and a high level of wildlife photography is anticipated from the general public at this location. The Oak Grove Trail has experienced major renovations (wheelchair-accessible substrate) and public awareness of this trail remains low. There are no directional signs from any of the major intersections (Interstate 10 and Highway 90). Following the placement of supporting signage for these trails, the general public will be encouraged to traverse these trails during regular refuge hours. Gated roads may also be used for wildlife photography by foot traffic only, if they are not posted closed to all entry.

#### Availability of Resources:

Resources involved in the administration and management of the use: No additional funding will be required since there will no expansion of wildlife photography opportunities on the refuge.

Special equipment, facilities, or improvements necessary to support the use: None

Maintenance costs: None

*Monitoring costs:* No additional costs. Law enforcement officers throughout the Gulf Coast National Wildlife Refuge Complex would routinely provide safety to refuge visitors participating in wildlife photgraphy.

Offsetting revenues: None

#### **Anticipated Impacts of the Use:**

Short-term impacts: Vehicle disturbance would be minimal since off-road travel and ATVs are prohibited. Minimal impacts would be realized since visitors would generally traverse the refuge on the graveled, boardwalked, and gravel-paved trails. A minority of wildlife observers may travel by foot into the refuge interior in areas that are not posted closed to all entry, but their impact on the resources would be minimal.

Long-term impacts: If long-term impacts are realized to resources, threatened or endangered species, public health and safety, or other public uses on the refuge, adjustments to the wildlife photography opportunities would be addressed. Because off-road vehicle use is not permitted and ATVs are prohibited, it is anticipated that vegetation would be minimally trampled by a minority of wildlife observers. Most wildlife photography would take place on nature trails, observation decks, or piers. Because these ecological systems are dynamic, adaptive management techniques will be applied if warranted.

Cumulative impacts: Public activity along trails or other heavily used areas may displace birds that are close to these areas. Also, vegetation may become trampled if the same entry/exit to the refuge interior is used frequently.

**Public Review and Comment:** This compatibility determination was part of the Draft Comprehensive Conservation Plan and Environmental Assessment for Grand Bay National Wildlife Refuge, which was announced in the *Federal Register* on April 16, 2008 (73 FR 20704) and made available for public comment for a 30-day period. The methods used to solicit public review and comment included posted notices at the complex headquarters; news releases to area newspapers; public service announcements to local radio stations; and copies of the Draft CCP/EA distributed to adjacent landowners, the general public, and local, state, and federal agencies.

#### **Determination:**

Wildlife Photography

Use is compatible with the following stipulations.

**Stipulations Necessary to Ensure Compatibility:** ATV use is prohibited on Grand Bay NWR. Grand Bay NWR is a daylight use only refuge. Refuge visitors are limited to wildlife photography in areas that are not posted closed to all entry. Refuge management would reserve the right to close areas of the refuge that may be considered hazarodus to the general public, which interferes with refuge management operations, or if the use negatively impacts the resources of the refuge.

**Justification:** Wildlife photography is identified in the National Wildlife Refuge System Improvement Act of 1997 as one of the six priority public uses. This public activity will not interfere with the mission of the National Wildlife Refuge System or the purposes of Grand Bay NWR.

<b>Mandatory 15-year Re-evaluation Date:</b>	8/26/2023

#### Approval of Compatibility Determination

The signature of approval is for all compatibility determinations considered within the Comprehensive Conservation Plan for Grand Bay National Wildlife Refuge. If one of the descriptive uses is considered for compatibility outside of the comprehensive conservation plan, the approval signature becomes part of that determination.

Refuge Manager:

S/1000 C//9/6 (Signature/Date)

Regional Compatibility
Coordinator:

(Signature/Date)

Refuge Supervisor:

(Signature/Date)

Regional Chief, National Wildlife Refuge System, Southeast Region:

S/1-07/2-0 8-/3-9F (Signature/Date)

# Appendix VI. Intra-Service Section 7 Biological Evaluation

## INTRA-SERVICE SECTION 7 BIOLOGICAL EVALUATION FORM

Division/Office: Grand Bay NWR

Refuge Manager/Phone #: Durwin Carter (228)218-3561

Date: January 8, 2007 Conservation Conservation Plan

Proposed Action: Implementation of the Comprehensive Conservation Plan.

The U.S. Fish and Wildlife Service (Service) has developed a Draft Comprehensive Conservation Plan (CCP) to provide a foundation for the rnanagement and use of Grand Bay NWR. The plan is intended to serve as a working guide for the Complex's management programs and actions over the next 15 years.

II. Location (County and State/attach project area map):

Grand Bay NWR is located in the coastal zone of Jackson County, Mississippi and Mobile County, Alabama, approximately 10 miles east of Pascagoula, Mississippi.

III. Description of proposed action (describe in enough detail to allow proper evaluation of project impacts, attach additional pages as needed):

The plan's overriding consideration is to carry out the purposes for which the refuge was established. Fish and wildlife are the first priority in refuge management, and public use (wildlife-dependent recreation) is allowed and encouraged as long as it is compatible with, or does not detract from, the refuge's mission and purposes.

Individual consultations will occur under Section 7 for projects related to endangered species and are not intended to be covered in this document. This CCP prioritizes wildlife and habitat management, and proposes wildlife-dependent, compatible recreational opportunities. Chapter 4 of the CCP outlines specific goals, objectives and strategies to achieve an expanded wildlife and habitat management approach, while optimizing (making the best use of) public use and environmental education opportunities. While seeking concurrences on the general management direction of the refuge, as stated previously, individual consultations will occur for projects specifically related to endangered species and critical habitat.

A. List all federally endangered, threatened, proposed, and candidate species, and describe any associated critical or proposed critical habitat that may be affected by the proposed action. Make a determination of how the proposed action may affect each:

SPECIES/CRITICAL HABITAT	STATUS <sup>1</sup>	DETERMINATION <sup>2</sup>			RESPONSE REQUESTED <sup>3</sup>	
		NE	NA_	AA		
Bald eagle	τ		х			

STATUS: E = endangered, T = threatened, PE = proposed endangered, PT = proposed threatened, CH = critical habitat, PCH = proposed critical habitat, C = candidate species

#### DETERMINATION:

NE = no effect. This determination is appropriate when the proposed action will not directly, indirectly or cumulatively impact, either positively or negatively, any listed, proposed, candidate species or designated/proposed critical habitat.

NA = not likely to adversely affect. This determination is appropriate when the proposed action is not likely to adversely impact any listed, proposed, candidate species or designated/proposed critical hat; itst or there may be beneficial effects to these resources.

AA = likely to adversely affect. This determination is appropriate when the proposed action is likely to adversely impact any listed, proposed, candidate species or designated/proposed critical habitat.

<sup>3</sup>RESPONSE REQUESTED: conference, concurrence, formal consultation

## A. Explanation of effects of the action: include direct, indirect, interrelated, interdependent, and cumulative effects (attach additional pages as needed):

Definitions for Effects of the Action:

Direct Effects = are those that are an immediate result of the action.

Indirect Effects = are those that are caused by the action and are later in time but are still reasonably certain to occur. They include the effects of future activities that are induced by the action and that occur after the action is completed.

Interrelated = are those that are part of a larger action and depend on the targer action for their justification.

Interdependent = are those that have no significant independent utility apart from the action that is under consideration.

Cumulative Effects = are those effects of future State or private activities, not involving Federal activities, that are reasonably certain to occur within the action area.

The proposed CCP should benefit the listed species.

B. Explanation of actions to be implemented to reduce adverse effects:

n/a

VI.	
	Project Leader: 9/8/07 Signature Date
	Is not likely to adversely affect:
	Is likely to adversely affect:
VII.	Reviewing Ecological Services Office(ESO) Evaluation:
	A. Concurrence Nonconcurrence
	B. Formal Consultation Required
	C. Conference Required
	D. Remarks (attach additional pages if needed):
VIII.	Signatory Approval:
	ES Supervisor: Date: 9/8/07
	Note: The process ends here if the proposed action is "not likely to adversely affect".

### Appendix VII. Wilderness Review

The Wilderness Act of 1964 defines a wilderness area as an area of federal land that retains its primeval character and influence, without permanent improvements or human inhabitation, and is managed so as to preserve its natural conditions and which:

- generally appears to have been influenced primarily by the forces of nature, with the imprint of man's work substantially unnoticeable;
- has outstanding opportunities for solitude or primitive and unconfined types of recreation;
- has at least 5,000 contiguous roadless acres or is of sufficient size to make practicable its preservation and use in an unimpeded condition; or is a roadless island, regardless of size;
- does not substantially exhibit the effects of logging, farming, grazing, or other extensive development or alteration of the landscape, or its wilderness character could be restored through appropriate management at the time of review; and
- may contain ecological, geological, or other features of scientific, educational, scenic, or historic value.

The lands within Grand Bay NWR were reviewed for their suitability in meeting the criteria for wilderness, as defined by the Wilderness Act of 1964. No lands on the refuge were found to meet these criteria. While the fifth criterion (features of ecological, scientific, educational, and historic value) is met, none of the others are. There are no "outstanding opportunities for solitude or primitive and unconfined types of recreation" present on the refuge, nor are there 5,000 contiguous roadless acres. Therefore, the suitability of refuge lands for wilderness designation is not further analyzed in this CCP.

### Appendix VIII. Refuge Biota

Lists have been prepared for amphibians and reptiles at Grand Bay NWR, but not for birds, mammals, and fish. The list for birds below includes those species whose presence is documented at nearby Mississippi Sandhill Crane NWR, while the list for amphibians and reptiles in Chapter II of the CCP and below includes both documented and expected occurrences.

#### **BIRDS**

Grand Bay NWR does not currently maintain its own bird checklist. Due to the proximity of Mississippi Sandhill Crane NWR and the similarity of its habitats, the following bird species documented at this neighboring refuge would also be expected to occur at Grand Bay NWR.

#### **Seasonal Appearance**

W – Winter: Dec. - Feb. s – Spring: March - May S – Summer: June - August F – Fall: Sept. - Nov.

#### **Seasonal Abundance**

- a abundant -- a common species which is very abundant
- c common -- certain to be seen or heard in suitable habitat
- u uncommon -- present, but not certain to be seen
- o occasional -- seen only a few times during a season
- r rare -- seen at intervals of 2-5 years
- x accidental -- has been seen once or twice
- \* Nests on refuge

This checklist includes species of birds and is based on observations by refuge personnel, ornithologists, and members of the Mississippi Coast Audubon Society. Observations of birds at the West Jackson County Land Treatment Facility, which includes some refuge property, are not included on this checklist.

revised 8/00

GREBES	w	s	S	F
Pied-billed Grebe	0	-	-	0
PELICANS	W	s	S	F
American White Pelican Brown Pelican	- r	0 -	- -	0 -
CORMORANTS	w	s	S	F
D.C. Cormorant	0	0	-	-
FRIGATEBIRDS	W	s	S	F
Magnificent Frigatebird	-	-	-	r
BITTERNS and HERONS	W	s	S	F
American Bittern Least Bittern Great Blue Heron* Great Egret Snowy Egret Little Blue Heron Tricolored Heron Cattle Egret Green Heron* B.C. Night-Heron Y.C. Night-Heron	- C C - u u O u C	o u u u u o u u o	- u u u o c u	0 u u u 0 u u
IBISES	W	S	S	F
White Ibis	-	0	-	0
AMERICAN VULTURES	W	s	S	F
Black Vulture Turkey Vulture	a c	a c	a c	a c

WATERFOWL	W	s	s	F
Snow Goose	r	-	-	_
Canada Goose*	С	u	u	u
Wood Duck*	u	С	С	u
Gadwall	u	-	-	-
Mallard	r	-	-	r
Mottled Duck*	u	u	u	u
Blue-winged Teal	u	0	-	0
Northern Shoveler	u	-	-	-
Redhead	0	-	-	-
Green-winged Teal	u	-	-	-
Hooded Merganser	u	-	-	u
KITES, HAWKS and EAGLES	W	s	S	F
Osprey*	0	С	С	0
Swallow-tailed Kite	-	0	-	0
Mississippi Kite	-	0	0	-
Bald Eagle	0	-	-	0
Northern Harrier	С	u	-	u
Sharp-shinned Hawk	u	u	-	u
Cooper's Hawk	u	u	0	u
Red-shouldered Hawk*	С	С	С	С
Broad-winged Hawk	-	u	u	-
Red-tailed Hawk*	С	С	С	С
Golden Eagle	r	-	-	-
FALCONS	W	s	S	F
American Kestrel	а	С	u	С
Merlin	0	-	-	-
Peregrine Falcon	0	-	-	-
PTARMIGANS	W	s	s	F
Wild Turkey*	u	u	u	u
Northern Bobwhite*	С	С	С	С
RAILS, GALLINULES, & COOTS	W	s	s	F
Yellow Rail	r	r	-	r
Clapper Rail	С	С	С	С
King Rail	u	u	u	u
Virginia Rail	0	0	-	0
Sora	-	u	-	u
Purple Gallinule	-	0	0	-
Common Moorhen	u	u	u	u
American Coot	С	С	0	С

CRANES Sandhill Crane*	<b>W</b> u	<b>s</b> u	<b>S</b> u	<b>F</b> u
PLOVERS	W	s	S	F
Black-bellied Plover Semipalmated Plover Killdeer*	u u a	0 - C	- - u	0 0 u
SANDPIPERS & PHALAROPES	w	s	s	F
Greater Yellowlegs Lesser Yellowlegs Solitary Sandpiper Spotted Sandpiper Semipalmated Sandpiper Western Sandpiper Least Sandpiper Pectoral Sandpiper Long-billed Dowitcher Common Snipe American Woodcock	u u u u u u	u u u u u u u u	- - - - - - 0 u	u u u u u u u u
<b>GULLS and TERNS</b>	W	s	S	F
Laughing Gull Least Tern	0 -	0 -	o u	0
DOVES	W	s	s	F
Rock Dove Eurasian Collared-Dove Mourning Dove* Common Ground Dove	o - a u	o - a u	o r a u	o - a u
CUCKOOS	W	s	S	F
Black-billed Cuckoo Yellow-billed Cuckoo	-	o u	0 0	u u
BARN OWLS	W	s	S	F
Barn Owl	0	0	0	0
OWLS	W	s	S	F
Eastern Screech Owl* Great Horned Owl* Barred Owl	u c u	u c u	u c u	u c u

NIGHTJARS	w	s	s	F
Common Nighthawk* Chuck-will's widow* Whip-poor-will	u u r	c c r	C C -	c c r
SWIFTS	W	s	s	F
Chimney Swift	-	С	С	С
HUMMINGBIRDS	W	s	s	F
Ruby-throated Hummingbird	-	С	u	u
KINGFISHERS	W	s	s	F
Belted Kingfisher*	а	а	u	а
WOODPECKERS	W	s	s	F
Red-headed Woodpecker* Red-bellied Woodpecker* Yellow-bellied Sapsucker Downy Woodpecker* Hairy Woodpecker Northern Flicker* Pileated Woodpecker*	c c u c o c c	C U C O C	C C C C	C U C O C
TYRANT FLYCATCHERS	W	s	S	F
Eastern Wood-Pewee Least Flycatcher Eastern Phoebe Great Crested Flycatcher Eastern Kingbird*	- u c	C O U C C	u - - u C	C O U - C
SHRIKES	W	s	s	F
Loggerhead Shrike*	С	С	С	С
VIREOS	W	s	s	F
White-eyed Vireo* Blue-headed Vireo Yellow-throated Vireo Red-eyed Vireo	c u -	c - u u	c u u	C - -

JAYS and CROWS	w	s	s	F
Blue Jay*	С	С	С	С
American Crow*	а	а	а	а
Fish Crow	С	С	С	С
SWALLOWS	W	s	s	F
Purple Martin*	0	u	u	u
Tree Swallow*	-	u	u	u
N. Rough-winged Swallow	-	u	u	u
Bank Swallow	-	u	u	u
Cliff Swallow	-	u	u	u
Barn Swallow	-	u	u	u
CHICKADEES and TITMICE	W	s	S	F
Carolina Chickadee*	С	С	С	С
Tufted Titmouse*	u	u	u	u
NUTHATCHES	W	s	S	F
Red-breasted Nuthatch	r	r	-	_
Brown-headed Nuthatch*	С	С	С	С
WRENS	W	s	s	F
Carolina Wren*	u	u	u	u
House Wren*	C	u	- -	u
Winter Wren	u	u	_	u
Sedge Wren	C	C	_	C
Marsh Wren	u	u	-	u
THRUSHES	w	s	s	F
Golden-crowned Kinglet	u	u	_	u
Ruby-crowned Kinglet	C	u	_	u
Blue-gray Gnatcatcher	C	C	0	u
Eastern Bluebird*	a	C	C	C
Veery	u	_	_	u
Gray-cheeked Thrush	u	_	_	u
Swainson's Thrush	u	_	_	u
Hermit Thrush	C	u	_	u
Wood Thrush	-	u	u	-
American Robin*	а	C	u	С

MIMIC THRUSHES	W	s	s	F
Gray Catbird* Northern Mockingbird* Brown Thrasher*	u c a	u c a	u c a	u c a
STARLINGS	w	s	S	F
European Starling*	u	u	u	u
PIPITS	W	s	S	F
American Pipit	u	u	-	u
WAXWINGS	W	s	S	F
Cedar Waxwing	а	С	0	С
WARBLERS	W	s	S	F
Tennessee Warbler Orange-crowned Warbler Northern Parula* Yellow Warbler Magnolia Warbler Yellow-rumped Warbler Black-throated Green Warbler Yellow-throated Warbler Pine Warbler* Prairie Warbler* Palm Warbler Black-and-white Warbler American Redstart Prothonotary Warbler* Worm-eating Warbler Ovenbird Northern Waterthrush Kentucky Warbler Common Yellowthroat* Hooded Warbler* Yellow-breasted Chat*	- u - a - o c - u - o o -	u - u u - c c c o u u o u o o u c u o	- u u u c c u	u u o c o - c u o u u o u c u o
TANAGERS	W	s	S	F
Summer Tanager Scarlet Tanager	-	u u	- -	u u

SPARROWS	W	s	S	F
Eastern Towhee*	а	а	а	а
Bachman's Sparrow*	С	С	С	С
Chipping Sparrow	С	u	0	u
Field Sparrow	u	u	u	u
Vesper Sparrow	u	-	-	u
Savannah Sparrow	С	С	0	С
Henslow's Sparrow	С	0	-	0
Le Conte's Sparrow	u	0	-	0
Fox Sparrow	u	u	-	u
Song Sparrow	С	u	-	u
Swamp Sparrow	u	u	-	u
White-throated Sparrow	u	-	u	u
JUNCOS	W	s	S	F
Dark-eyed Junco	С	u	-	u
GROSBEAKS and ALLIES	W	s	S	F
Northern Cardinal*	а	а	а	а
Rose-breasted Grosbeak	-	r	-	r
Blue Grosbeak*	0	С	С	С
Indigo Bunting*	-	С	С	u
Painted Bunting	-	r	-	-
Dickcissel	X	-	-	-
Bobolink	-	0	-	0
Red-winged Blackbird	а	С	С	С
Eastern Meadowlark*	С	С	u	С
Common Grackle	С	С	С	С
Boat-tailed Grackle*	С	С	С	С
Brown-headed Cowbird*	C	С	С	С
Orchard Oriole*	X	C	С	C
Baltimore Oriole	Х	u	-	u
FINCHES	W	s	S	F
Purple Finch	u	u	-	r
House Finch	0	0	0	0
American Goldfinch	u	u	-	u
WEAVERS	W	s	S	F
House Sparrow	0	0	0	0

## **REPTILES AND AMPHIBIANS**

Amphibians	Reptiles-Turtles and Crocodilians	Reptiles-Lizards and Snakes
Southern cricket frog	American alligator#	Eastern slender Glass Lizard#
Oak toad	Graptemys unidentified #	Eastern Glass lizard*
Southern toad*	Common snapping turtle#	Southern fence lizard#
Gulf Coast toad*	Alligator snapping turtle#	Green anole#
Eastern narrowmouth toad*	Eastern mud turtle#	Southern coal skink#
Bird-voiced treefrog*	River cooter#	Five-lined skink#
Cope's Gray treefrog#	Mississippi redbelly turtle#	Southeastern five-lined skink#
Green treefrog	Gulf Coast box turtle#	Ground skink#
Pinewoods treefrog	Three-toed box turtle#	Six-lined racerunner#
Barking treefrog	Red-eared slider#	Northern scarlet snake#
Squirrel treefrog		Southern black racer#
Gray treefrog		Corn snake#
Spring peeper*		Gray rat snake#
Southern chorus frog*		Rainbow snake
Crawfish frog		Western mud snake#
Pickerel frog		Eastern hognose snake#

Amphibians	Reptiles-Turtles and Crocodilians	Reptiles-Lizards and Snakes
Southern Leopard frog*		Speckled kingsnake#
Bullfrog		Scarlet kingsnake
Bronze frog		Eastern coachwhip
Pig frog		Green water snake#
One-toed amphiuma#		Broad-banded water snake#
Two-toed amphiuma#		Banded water snake#
Dwarf salamander#		Rough green snake#
Eastern Lesser siren#		Black pine snake*
		Gulf crayfish snake#
		Pinewoods snake*
		Eastern ribbon snake#
		Western earth snake#
		Southern copperhead*
		Western cottonmouth#
		Eastern diamondback rattle snake*
		Dusky pygmy rattle snake*

italics= Calling Frog survey, \* incidental, # TNC Fort Bayou tract survey, rest: expected

# Appendix IX. Budget Requests

## **REFUGE OPERATING NEEDS SYSTEM (RONS)**

Please see next page for RONS list.

# Refuge Operating Needs System

Project Number	Record OK?	Org Code	Station	Project Title	Cost Estimate (Thousands)	Station Rank	Region Rank	Reg FY Group	Mark for Deletion
00004		43617	Grand Bay NWR	Restore and Enhance Rare Wetland Habitats (Equipment Operator)	\$129K	2			
00002		43617	Grand Bay NWR	Improve Knowledge and Management of Rare Plant Communities (Biologist)	\$140K	3			
99001		43617	Grand Bay NWR	Maintain and Improve Interagency Coordination, Outreach and Partnership Programs (Park Ranger)	\$128K	1			
99002		43617	Grand Bay NWR	Control Of Invasive Cogon Grass	\$105K	4			
99003		43617	Grand Bay NWR	Develop and Print Educational Brochures	\$20.5K	7			
00001		43617	Grand Bay NWR	Survey Refuge Lands	\$270K	3			
00005		43617	Grand Bay NWR	Heavy Equipment for Wetland Restoration	\$180K	8			
00007	9	43617	Grand Bay NWR	Complete CCP and Enhance Public Outreach Opportunities	\$140K	2			
98004		43617	Grand Bay NWR	Conduct Archeological Survey	\$105K	5			
01002		43617	Grand Bay NWR	Airboat with trailer and Jon Boat with motor and trailer	\$65K	6			
04001		43617	Grand Bay NWR	Cost Share for Joint Office Facilities	\$314K	1			No

# Appendix X. List of Preparers

Durwin Carter, Fish and Wildlife Service, Grand Bay NWR

Sabrina Clark, Fish and Wildlife Service, Jackson, Mississippi Office

Lloyd Culp, Fish and Wildlife Service, Gulf Coast National Wildlife Refuge Complex

Mike Dawson, Fish and Wildlife Service, Jackson, Mississippi Office

Scott Hereford, Fish and Wildlife Service, Mississippi Sandhill Crane NWR

Leon Kolankiewicz, Mangi Environmental Group

Chris May, Mississippi Department of Marine Resources, Grand Bay National Estuarine Research Reserve

Lynn McCoy, Mississippi Department of Wildlife, Fisheries, and Parks

Paul Necaise, Fish and Wildlife Service, Jackson, Mississippi Office

Dave Ruple, Mississippi Department of Marine Resources, Grand Bay National Estuarine Research Reserve

# Append XI. Finding of No Significant Impact

#### INTRODUCTION

The Fish and Wildlife Service (Service) has developed a Comprehensive Conservation Plan (CCP) to provide a foundation for the management and use of Grand Bay National Wildlife Refuge (NWR) over the next 15 years. An Environmental Assessment (Section B of the Draft Comprehensive Conservation Plan) was prepared to inform the public of the possible environmental consequences of implementing the CCP for Grand Bay NWR. A description of the alternatives, the rationale for selecting the preferred alternative, the environmental effects of the preferred alternative, the potential adverse effects of the action, and a declaration concerning the factors determining the significance of effects, in compliance with the National Environmental Policy Act of 1969, are outlined below. The supporting information can be found in the Environmental Assessment.

#### **ALTERNATIVES**

In developing the CCP for the complex, the Service evaluated four alternatives: Alternatives A, B, C, and D.

The Service adopted Alternative C, the "Preferred Alternative," as the CCP for guiding the direction of the refuge for the next 15 years. The overriding concern reflected in this CCP is that wildlife conservation assumes first priority in refuge management; wildlife-dependent recreational uses are allowed if they are compatible with wildlife conservation. Wildlife-dependent recreation uses (hunting, fishing, wildlife observation, wildlife photography, and environmental education and interpretation) will be emphasized and encouraged.

## ALTERNATIVE A: CURRENT MANAGEMENT (NO ACTION)

In general, Alternative A would maintain current management direction. In other words, the refuge's habitats and wildlife populations would continue to be managed as they have in recent years. Public use patterns would remain relatively unchanged from those that exist at present. This alternative would pursue the same four broad refuge goals as each of the other alternatives.

Under Alternative A, the refuge would work toward achieving a number of objectives in pursuit of the fish, wildlife, and habitat management goal. There would be no active, direct management of waterfowl or other migratory bird populations. All sightings and the presence of threatened and endangered species would be documented on the refuge. However, no active efforts would be undertaken to inventory other wildlife.

The refuge would maintain approximately 1,000 acres of pine savanna, which is the existing acreage. No active management would be undertaken to improve the habitat condition of forested wetlands. Staff would continue to utilize prescribed fire to manage habitat and reduce hazardous fuels on approximately 1,000 acres; furthermore, staff would attempt to set prescribed fires on a 2–3 year rotation and to suppress wildfires. In partnership with the Grand Bay National Estuarine Research Reserve (NERR), Grand Bay NWR would annually control 20–30 acres of cogongrass and Chinese tallow.

Under Alternative A, the refuge would work toward achieving several objectives in pursuit of the resource protection goal. The refuge would acquire 90 percent of all lands within the approved acquisition boundary within 15 years of CCP approval. Through a partnership with the Grand Bay NERR, the Service would protect the shell middens on the refuge. In order to pursue these and other objectives, Grand Bay NWR would provide one full-time equivalent (FTE) law enforcement officer.

The refuge would continue to serve the public without a visitor services plan. In partnership with the Grand Bay NERR, the refuge would operate a new joint research, office, and education facility/visitor center to provide benefits to refuge visitors. Staff would continue to allow fishing and provide hunting for deer, squirrel, and waterfowl consistent with state regulations and seasons.

With limited refuge support, under Alternative A, the Grand Bay NERR would continue environmental education and interpretation at current levels. This would include participation in community events, on- and off-site environmental education, guided tours, and interpretive trails. Also in partnership with NERR, the refuge would maintain current wildlife observation and photography programs and facilities.

Under this goal, Alternative A would maintain the refuge's current staff of two—the refuge manager and the law enforcement officer.

#### ALTERNATIVE B: CUSTODIAL OR PASSIVE MANAGEMENT

Alternative B's emphasis would be on custodial, also called passive, management, which in general means that the refuge staff would not actively intervene in the process of natural succession. Under this alternative, no active habitat management would be implemented, and no prescribed fires or selective logging activities would be used to open up dense forest understories.

Under Alternative B, there would be no active, direct management of waterfowl or other migratory bird populations. Sightings and presence of threatened and endangered species would be documented on the refuge; however, this would be a more constrained effort than in Alternative A. Moreover, no active efforts would be undertaken to inventory other wildlife.

Alternative B does not have a wet pine savanna objective. This habitat type would neither be encouraged or discouraged at Grand Bay NWR under this alternative. Likewise, no active management would be undertaken to improve the habitat condition of forested wetlands. In addition, the refuge would not utilize prescribed fire to set back succession or manipulate habitats and plant communities. However, in keeping with Service policy, the refuge would suppress all wildfires with the assistance of fire personnel from the Gulf Coast National Wildlife Refuge Complex.

Control of invasive plant species would continue on a limited basis under this alternative. The Grand Bay NERR would annually control 5–10 acres of cogongrass and Chinese tallow on the refuge.

Land acquisition would be the same under Alternative B as Alternative A: the refuge would aim to acquire 90 percent of all lands within the approved acquisition boundary within 15 years of CCP approval.

Concerning cultural resources that occur or may occur on the refuge, the Grand Bay NERR would continue to protect shell middens. Refuge staff would not undertake any additional efforts on behalf of discovering, protecting, and interpreting cultural resources, such as preparation and implementation of a cultural resources management plan.

Under Alternative B, no Service law enforcement would be provided on refuge lands. As a result, no public hunting would be permitted, because the presence of hunters on the refuge necessitates a law enforcement presence to ensure public safety and enforce compliance with state hunting regulations and refuge rules.

With regard to visitor services and public use of the refuge as a whole, Alternative B would be the same as Alternative A. The refuge staff would continue to serve the public without the overall guidance and direction of a visitor services plan. The Grand Bay NERR would operate the joint research, office, and education facility/visitor center. Fishing would continue to be allowed in state waters on the refuge.

The Grand Bay NERR would continue environmental education and interpretation at current levels, including participation in community events, offsite and onsite environmental education, guided tours, and interpretive trails. The NERR would also maintain current wildlife observation and photography programs and facilities.

Due to scaled-back direct management responsibilities for habitat, wildlife populations, and visitor services, under Alternative B there would be no staff present on Grand Bay NWR. The nearest Service personnel would be located at Mississippi Sandhill Crane NWR.

ALTERNATIVE C: OPTIMIZE WILDLIFE AND HABITAT MANAGEMENT (PREFERRED ACTION)

Under Alternative C, the preferred action alternative, the Service would aim to optimize wildlife and habitat management on Grand Bay NWR.

Within 15 years of CCP implementation, the Grand Bay NWR would support the annual population objective of the North American Waterfowl Management Plan, by contributing 20 percent (3,600 ducks) of a midwinter population of approximately 18,000 ducks in the Coastal Mississippi Wetlands Initiative Area. For all other migratory birds, within 15 years of CCP implementation, the refuge would provide habitats sufficient to meet the population goals of regional and national bird conservation plans.

Within 15 years of CCP implementation, the refuge would create and enhance favorable conditions for gopher tortoises (200 acres) and for the possible reintroduction of 12–15 Mississippi sandhill cranes (5–7 nesting pairs) and the gopher frog (creating two ponds). Over the same timeframe, Grand Bay NWR would develop and maintain inventories for small mammals, butterflies, reptiles, amphibians, and possibly other taxa.

With regard to habitat management, within 15 years of CCP implementation, the refuge would restore 2,500 acres of wet pine savanna habitat, supporting primarily grassy-herbaceous dominated conditions to benefit grassland birds. Grand Bay NWR would also aim to restore forest structure to promote super-emergent trees, cavities, and understory structure on approximately 2,000 acres to benefit migratory land birds. The staff would utilize prescribed fire to manage habitat and reduce hazardous fuels on approximately 5,000 acres; with a goal to set prescribed fires on a 2–3 year rotation with 50 percent of burns during the growing season, and to suppress wildfires.

In partnership with the Grand Bay NERR, the refuge would annually control 50 acres of cogongrass and Chinese tallow, while controlling other invasive flora opportunistically.

Under Alternative C, Grand Bay NWR would pursue several objectives related to Goal 2. It would aim to acquire 100 percent of all lands within the approved acquisition boundary within 15 years of CCP implementation. The refuge would develop and begin to implement a cultural resources management plan that would be used to provide overall management direction for cultural resources on Grand Bay NWR. In order to protect the resources at Grand Bay, the refuge would provide two full-time law enforcement officers.

In partnership with the Grand Bay NERR, the refuge would operate a new joint research, office, and education facility/visitor center to provide benefits to refuge visitors. The refuge would also continue to allow fishing and provide hunting for deer, squirrel, and waterfowl consistent with state regulations and seasons. With limited refuge support, the Grand Bay NERR would continue environmental education and interpretation at current levels, including participation in community events, on- and off-site environmental education, guided tours, and interpretive trails. In partnership with NERR, Grand Bay NWR would maintain current wildlife observation and photography programs and facilities.

Under Alternative C, in terms of staffing, Grand Bay NWR would have all staff under Alternative A, plus one biologist, one park ranger, one biological technician, one equipment operator, and one law enforcement officer, for a total of five FTEs.

#### ALTERNATIVE D: OPTIMIZE VISITOR SERVICES

Under Alternative D, the Service would aim to optimize services for visitors on Grand Bay NWR. This alternative would attempt to substantially expand opportunities for public use on the refuge.

Under Alternative D, there would be no active, direct management of waterfowl or other migratory bird populations. All sightings and the presence of threatened and endangered species would be documented on the refuge. Also, within 15 years of CCP implementation, the refuge would develop and maintain inventories for small mammals, butterflies, reptiles, amphibians, and possibly other taxa, as under Alternative C; this knowledge would benefit visitors by informing them of what they might expect to see on a visit to the refuge.

Under Alternative D—like Alternative A—the refuge would maintain approximately 1,000 acres of pine savanna, which is the existing acreage. No active management would be undertaken to improve the habitat condition of forested wetlands. Staff would continue to utilize prescribed fire to manage habitat and reduce hazardous fuels on approximately 1,000 acres; furthermore, staff would attempt to set prescribed fires on a 2–3 year rotation and to suppress wildfires. In partnership with the Grand Bay NERR, the refuge staff would annually control 20–30 acres of cogongrass and Chinese tallow.

Under Alternative D, the refuge would work toward achieving several objectives in pursuit of the resource protection goal. It would aim to acquire 100 percent of all lands within the approved acquisition boundary within 15 years of CCP approval. Through an ongoing partnership with NERR, the refuge's shell middens would be protected. In order to protect resources and the public at Grand Bay, the refuge would provide two full-time law enforcement officers.

Within three years of CCP implementation, the refuge would develop a visitor services plan to be used in expanding public use facilities and opportunities on the refuge. As in Alternative A, under Alternative D, in partnership with NERR, the refuge would operate a new joint research, office, and education facility/visitor center to provide benefits to refuge visitors. In addition, the refuge would develop a new welcome center along Interstate 10 near the interchange with Franklin Creek Road (Exit 75).

Under Alternative D, within five years of CCP implementation, the refuge would develop a hunt plan that coordinates hunting with other increased public uses such as wildlife observation and photography.

The refuge would also implement its own program of expanded environmental education and interpretation to complement NERR's efforts, in keeping with the recommendations of the new visitor services plan. In partnership with NERR, the staff would implement expanded opportunities for wildlife observation and photography, such as a canoe/kayak trail, photo blind(s), and elevated marsh observation platform at the "Goat Farm."

In order to provide for expanded visitor services under Alternative D, the refuge would increase the size of its staff from the current two employees. The new positions Alternative D calls for include: one assistant manager, one park ranger, one equipment operator, and two law enforcement officers for a total of five full-time positions.

#### Selection Rationale

Alternative C is selected for implementation because it directs the development of programs to best achieve the refuge purpose and goals; emphasizes the restoration of pine savanna habitat; collects habitat and wildlife data; and ensures long-term achievement of fefuge and Service objectives. At the same time, these management actions provide balanced levels of compatible public use opportunities consistent with existing laws, Service policies, and sound biological principles. It provides the best mix of program elements to achieve desired long-term conditions.

Under this alternative, all lands under the management and direction of the refuge will be protected, maintained, and enhanced to best achieve national, ecosystem, and refuge-specific goals and objectives within anticipated funding and staffing levels. In addition, the action positively addresses significant issues and concerns expressed by the public.

#### **Environmental Effects**

Implementation of the Service's management action is expected to result in environmental, social, and economic effects as outlined in the CCP. Habitat management, population management, land conservation, and visitor service management activities on Grand Bay NWR would result in increased protection for threatened and endangered species; enhanced wildlife populations; habitat restoration; and enhanced opportunities for wildlife-dependent recreation and environmental education. These effects are detailed as follows:

- Additional staff and resources will create and properly manage the diversity of habitats found on the refuge, including pine savanna, scrub/shrub, moist-soil areas, and other wetlands. Active management of these communities will likely result in a greater species diversity and abundance of migratory birds. Baseline data will be collected on populations and habitats and monitoring protocols established. Invasive species will be controlled, which will have a positive effect on the biotic community.
- 2. Quality wildlife-dependent recreational activities (hunting, fishing, and wildlife observation and interpretation) will continue and environmental education programs will be developed. Improved interpretive and informational programs will increase awareness of the refuge and wildlife and of the mission of the Refuge System.
- 3. Cultural resources will be surveyed, documented, and protected on the refuge.

- 4. Habitat restoration and management, along with a focus on accessibility and facility developments, will result in improved wildlife-dependent recreational opportunities. While public use will result in some minimal, short-term adverse effects on wildlife, and user conflicts may occur at certain times of the year, these effects are minimized by site design, time zoning, and implementing refuge regulations. Anticipated long-term impacts to wildlife and wildlife habitats of implementing the management action are positive. In the long run, wildlife habitat and increased opportunities for wildlife-dependent recreation opportunities could result in an increase in economic benefits to the local community.
- 5. Implementing the CCP is not expected to have any significant adverse effects on wetlands and floodplains, pursuant to Executive Orders 11990 and 11988, as actions will not result in development of buildings and/or structures within floodplain areas, nor will they result in irrevocable, long-term adverse impacts.

## Potential Adverse Effects and Mitigation Measures Wildlife Disturbance

Disturbance to wildlife at some level is an unavoidable consequence of any public use program, regardless of the activity involved. Obviously, some activities innately have the potential to be more disturbing than others. The management actions to be implemented have been carefully planned to avoid unacceptable levels of impact.

As currently proposed, the known and anticipated levels of disturbance of the management action are considered minimal and well within the tolerance level of known wildlife species and populations present in the area. Implementation of the public use program would take place through carefully controlled time and space zoning, establishment of protection zones around key sites, closures of all-terrain vehicle trails, and routing of roads and trails to avoid direct contact with sensitive areas, such as nesting bird habitat, etc. All hunting activities (season lengths, bag limits, number of hunters) would be conducted within the constraints of sound biological principles and refuge-specific regulations established to restrict illegal or non-conforming activities. Monitoring activities through wildlife inventories and assessments of public use levels and activities would be utilized, and public use programs would be adjusted as needed to limit disturbance.

#### **User Group Conflicts**

As public use levels expand across time, some conflicts between user groups may occur. Programs would be adjusted, as needed, to eliminate or minimize these problems and provide quality wildlife-dependent recreational opportunities. Experience has proven that time and space zonings, such as establishment of separate use areas, use periods, and restricting numbers of users, are effective tools in eliminating conflicts between user groups.

### Effects on Adjacent Landowners

Implementation of the management action would not impact adjacent or in-holding landowners. Essential access to private property would be allowed through issuance of special use permits. Future land acquisition would occur on a willing-seller basis only, at fair market values within the approved acquisition boundary. Lands are acquired through a combination of fee title purchases and/or donations and less-than-fee title interests (e.g., conservation easements, cooperative agreements) from willing sellers. Funds for the acquisition of lands within the approved acquisition boundary would likely come from the Land and Water Conservation Fund or the Migratory Bird Conservation Act. The management action contains neither provisions nor proposals to pursue off-refuge stream bank riparian zone protection measures (e.g., fencing) other than on a volunteer/partnership basis.

## Land Ownership and Site Development

Proposed acquisition efforts by the Service would result in changes in land and recreational use patterns, since all uses on national wildlife refuges must meet compatibility standards. Land ownership by the Service also precludes any future economic development by the private sector. Potential development of access roads, dikes, control structures, and visitor parking areas could lead to minor short-term negative impacts on plants, soil, and some wildlife species. When site development activities are proposed, each activity will be given the appropriate National Environmental Policy Act consideration during pre-construction planning. At that time, any required mitigation activities will be incorporated into the specific project to reduce the level of impacts to the human environment and to protect fish and wildlife and their habitats.

As indicated earlier, one of the direct effects of site development is increased public use; this increased use may lead to littering, noise, and vehicle traffic. While funding and personnel resources will be allocated to minimize these effects, such allocations make these resources unavailable for other programs.

The management action is not expected to have significant adverse effects on wetlands and floodplains, pursuant to Executive Orders 11990 and 11988.

#### Coordination

The management action has been thoroughly coordinated with all interested and/or affected parties. Parties contacted include:

All affected landowners
Congressional representatives
Governors of Mississippi and Alabama
Mississippi Department of Wildlife, Fisheries, and Parks
Alabama Division of Wildlife and Freshwater Fisheries
Mississippi and Alabama State Historic Preservation Officers
Local community officials
Interested citizens
Conservation organizations

#### **Findings**

It is my determination that the management action does not constitute a major federal action significantly affecting the quality of the human environment under the meaning of Section 102(2)(c) of the National Environmental Policy Act of 1969 (as amended). As such, an environmental impact statement is not required. This determination is based on the following factors (40 C.F.R. 1508.27), as addressed in the Environmental Assessment for the Grand Bay National Wildlife Refuge:

- 1. Both beneficial and adverse effects have been considered and this action will not have a significant effect on the human environment. (Environmental Assessment, page 99)
- 2. The actions will not have a significant effect on public health and safety. (Environmental Assessment, page 117)
- 3. The project will not significantly affect any unique characteristics of the geographic area such as proximity to historical or cultural resources, wild and scenic rivers, or ecologically critical areas. (Environmental Assessment, page 117)

- 4. The effects on the quality of the human environment are not likely to be highly controversial. (Environmental Assessment, page 111)
- 5. The actions do not involve highly uncertain, unique, or unknown environmental risks to the human environment. (Environmental Assessment, page 112)
- 6. The actions will not establish a precedent for future actions with significant effects nor do they represent a decision in principle about a future consideration. (Environmental Assessment, page 112)
- 7. There will be no cumulatively significant impacts on the environment. Cumulative impacts have been analyzed with consideration of other similar activities on adjacent lands, in past action, and in foreseeable future actions. (Environmental Assessment, page 112)
- 8. The actions will not significantly affect any site listed in, or eligible for listing in, the National Register of Historic Places, nor will they cause loss or destruction of significant scientific, cultural, or historic resources. (Environmental Assessment, page 117)
- 9. The actions are not likely to adversely affect threatened or endangered species, or their habitats. (Environmental Assessment, page 116)
- 10. The actions will not lead to a violation of federal, state, or local laws imposed for the protection of the environment. (Environmental Assessment, page 118)

## Supporting References

Fish and Wildlife Service. 2008. Draft Comprehensive Conservation Plan and Environmental Assessment for Grand Bay National Wildlife Refuge, Jackson County, MS and Mobile County, AL U.S. Department of the Interior, Fish and Wildlife Service, Southeast Region.

### **Document Availability**

The Environmental Assessment was Section B of the Draft Comprehensive Conservation Plan for Grand Bay National Wildlife Refuge and was made available in April 2008. Additional copies are available by writing: Grand Bay NWR, 6005 Bayou Heron Road, Moss Point, MS 39562.

Sam D. Hamilton

Date