NASA Contractor Report CR-207904

## WSR-88D Cell Trends Final Report

Prepared By: Applied Meteorology Unit

Prepared for: NASA, Kennedy Space Center Under Contract NAS10-96108

NASA National Aeronautics and Space Administration

Office of Management

Scientific and Technical Information Program

1998

## Attributes and Acknowledgments:

NASA/KSC POC: Dr. Frank Merceret

## **Applied Meteorology Unit (AMU)**

Mark M. Wheeler, author

## **Table of Contents**

List	of Illustr	ationsiv
List	of Tables	sv
Exe	cutive Su	mmary1
1.0	Introduc	tion3
	1.1 App	lied Meteorology Unit Tasking
	1.2 Purp	bose and Organization of the Report
2.0	WSR-88	3D Cell Trends Background
	2.1 Cell	Trends Display
	2.2 Cell	-based VIL Display4
	2.3 Cell	Trends Request
	2.4 Cell	Trends Limitations
3.0	Data Co	llection and Analysis Procedures6
4.0	Individu	al Case Study Analysis7
	4.1 11 J	uly 19957
	4.1.1	Weather Discussion7
	4.1.2	Analysis of Data
	4.2 13 A	August 199610
	4.2.1	Weather Discussion
	4.2.2	Analysis of Data10
	4.3 29 N	March 1997
	4.3.1	Weather Discussion
	4.3.2	Analysis of Data
	4.4 23 A	April 1997
	4.4.1	Weather Discussion
	4.4.2	Analysis of Data

# Table of Contents

## (continued)

	4.5 Case Study Summary	18
5.0	Summary and Recommendations	.20
6.0	References	.21

## List of Illustrations

Figure 1.	Example of the four-panel WSR-88D PUP Cell Trends Display
Figure 2.	Comparison of cell-based VIL (left) to gridded - based VIL (right)5
Figure 3.	Map of central Florida with counties and essential cities identified7
Figure 4.	Cell trend information on the height of the maximum reflectivity and cell-based VIL for a storm cell that produced a microburst at 1905 UTC on 11 July 1995. Highlighted are the rapid changes in the cell attributes between 1845 - 1850 UTC
Figure 5.	Cell trend information on the height of the maximum reflectivity and cell-based VIL for a storm observed in Osceola County (Deer Park) on 11 July 1995. Hail was reported at 1835 UTC. Highlighted are the rapid changes in the cell attributes between 1822 - 1827 UTC
Figure 6.	Height of the maximum reflectivity and cell-based VIL trend information on a typical non- significant cell on 11 July 1995
Figure 7.	Cell trend information on the height of the maximum reflectivity and cell-based VIL for a storm cell that produced a microburst at 2050 UTC on 13 August 1996. Highlighted are the rapid changes in the cell attributes between 2030 - 2035 UTC
Figure 8.	Cell trend information for the storm cell that produced a microburst over the Banana River west of CCAS at 2200 UTC on 13 August 1996. Cell-based VIL decreased by 7 kg/m <sup>2</sup> between 2135 - 2140 UTC. Highlighted are the rapid changes in the cell attributes between 2135 - 2140 UTC
Figure 9.	Trend analysis of a cell that produced a microburst and F0 tornado at PAFB between 2135 - 2145 UTC on 13 August 1996. Highlighted are the rapid changes in the cell attributes between 2115 - 2120 and 2140 - 2145 UTC
Figure 11.	Cell attributes of height of the maximum reflectivity and cell-based VIL for a cell that produced a microburst near Oviedo at 1815 UTC on 29 March 1997. Highlighted are the rapid changes in the cell attributes between 1805 - 1810 UTC
Figure 12.	Time series of cell attributes of height of maximum reflectivity and cell-based VIL for a storm cell that produced a microburst at Titusville and KSC on 29 March 1997. Highlighted are the rapid changes in the cell attributes between 1935 - 1940 UTC
Figure 13.	Cell attributes of height of maximum reflectivity and cell-based VIL for a non-significant storm cell on 29 March 1997
Figure 14.	Time series of cell attributes of height of maximum reflectivity and cell-based VIL for a storm cell that moved through the New Smyrna Beach area between 1445 - 1500 UTC on 23 April 1997. Highlighted are the rapid changes in the cell attributes
Figure 15.	Time series of cell attributes of height of maximum reflectivity and cell-based VIL for a storm cell that produced a microburst in Winter Park at 1530 UTC on 23 April 1997. Highlighted are the rapid changes in the cell attributes between 1510 - 1515 UTC
Figure 16.	Time series of cell attributes of height of maximum reflectivity and cell-based VIL for a storm cell that produced hail in Forrest City at 1450 UTC on 23 April 1997. Highlighted are the rapid changes in the cell attributes between 1430 - 1435 and 1440 - 1445 UTC
Figure 17.	Time series of cell attributes of height of the maximum reflectivity and cell-based VIL for a non-severe storm on 23 April 1997

## List of Tables

Table 1.	Severe Weather Events	19
Table 2.	Example of four-cell contingency table used for verification and definitions of verification scores.	
Table 3.	Cell Trends Attributes Statistics	20
Table 4.	Cell Attribute Data for 11 July 1995 (H - hail W - wind)	22
Table 5.	Cell Attribute Data for 13 August 1996 (H - hail W - wind)	28
Table 6.	Cell Attribute Data for 29 March 1997 (H - hail W - wind)	30
Table 7.	Cell Attribute Data for 23 April 1997 (H – hail W - wind)	32

## **Executive Summary**

The purpose of this report is to document the Applied Meteorology Unit's (AMU) evaluation of the Cell Trends display as a tool for radar operators to use in their evaluation of storm cell strength. The objective of the evaluation is to assess the utility of the WSR-88D graphical Cell Trends display for local radar cell interpretation in support of the 45<sup>th</sup> Weather Squadron (45 WS), Spaceflight Meteorology Group (SMG), and National Weather Service (NWS) Melbourne (MLB) operational requirements.

The evaluation guidelines, along with the selected case days, were determined by consensus among the 45 WS, SMG, NWS MLB, and AMU. Four case days for a total of 52 cells were selected for evaluation: 29 March and 23 April 1997 (cold season cases) and 11 July 1995 and 13 August 1996 (warm season cases). The WSR-88D (Level II) base data from the NWS MLB was used along with WATADS (WSR-88D Algorithm Testing and Display) Build 9.0 from the National Severe Storm Laboratory (NSSL) as the analysis tool. WATADS allows for the replay of historical data and has all the algorithms used in the WSR-88D Build 9.0 operational system so it closely matches the WSR-88D Principal User Processor (PUP) product output.

The analysis procedure was to identify each cell and track the maximum reflectivity, height of maximum reflectivity, storm top, storm base, hail and severe hail probability, cell-based Vertically Integrated Liquid (VIL) and core aspect ratio using WATADS cell trends information. One problem noted in the analysis phase was that the Storm Cell Identification and Tracking (SCIT) algorithm had a difficult time tracking the small cells associated with the Florida weather regimes. The analysis indicated numerous occasions when a cell track would end or an existing cell would be given a new ID in the middle of its life cycle.

Analysis of the four case days has shown that most cells associated with significant weather do show a trend in certain cell attributes (a signature). Hail was classified as an event if there was observed or reported .50 inch or greater in the vicinity of a cell. Wind cases were classified as an event if there was reported wind damage or if a microburst signature (gust GT 35 kt) was observed on CCAS wind tower network. Cells that exhibit a rapid increase or decrease in their height of maximum reflectivity and cell-based VIL over the same time period can be associated with significant weather. Those cells that do not show these changes are typically not associated with significant weather events. Other Cell Trends attributes did not show any useful signatures. As an example, the Hail Probability 100% threshold was indicated on 90% (47/52) of all storms.

This investigation has found that most cells, which produce large hail or damaging microburst events, have discernable Cell Trends signatures. Forecasters should monitor the PUP's Cell Trends display for cells that show rapid (1 scan) changes in both the height of maximum reflectivity and cell-based VIL. For microburst development, there is generally

- A 8000 ft or greater decrease in the height of maximum reflectivity (initially at 18000 ft or greater) **and**
- A decrease in cell-based VIL by 10 kg/m<sup>2</sup> or greater prior to the wind event.

For the hail events there is generally a rapid (1 volume scan)

- Increase in the height of maximum reflectivity by 8000 ft or greater to 18000 ft or greater **and**
- The cell-based VIL increased by  $10 \text{ kg/m}^2$  or greater prior to the hail events.

It is important to note that this is a very limited data set (four case days). Fifty-two (52) storm cells were analyzed during those four days. The above mentioned trends increase in the two cell attributes for hail events (reported <sup>1</sup>/<sub>2</sub> inch or greater) and decrease in the two cell attributes for wind events (observed or

reported wind damage) were noted in most of the cells. Lead times ranged from 5 to 20 minutes. The probability of detection was 88% for both event types. The False Alarm Rate (FAR) was 36% for hail events and a respectable 25% for microburst events. In addition the Heidke Skill Score (HSS) is 0.65 for hail events and 0.67 for microburst events. For a random forecast, the HSS is 0 and for a perfect forecast, the score is 1.

Radar operators need to monitor storm cells and watch for trends that change quickly. Any quick change in a cell's structure is usually a precursor that a cell characteristic has changed or is changing. These changes can be associated with the development or decay of a severe storm. Using the WSR-88D PUP Cell Trends display can help the forecaster in highlighting trends in a cell's attributes of: maximum reflectivity, height of maximum reflectivity, storm top, storm base, hail and severe hail probability, and cell-based VIL. The AMU found that two of the important attributes to monitor are height of the maximum reflectivity and cell-based VIL. By monitoring these two attributes a forecaster can have a better advantage for determining if a storm cell is becoming severe and may produce a microburst or large hail.

## **1.0 Introduction**

## 1.1 Applied Meteorology Unit Tasking

Under the Instrumentation and Measurement Systems Evaluation Task (003), Subtask 4, the Applied Meteorology Unit (AMU) evaluated the use of Cell Trends as a tool for operators to use in their evaluation of storm cell strength. The goal of the AMU's analysis was to determine if there were any thresholds or signatures in the Weather Surveillance Radar 1988 Doppler (WSR-88D) NEXRAD Cell Trends display that would help forecast storm intensity. Consensus between the 45<sup>th</sup> Weather Squadron (45 WS), Spaceflight Meteorology Group (SMG), and the National Weather Service Melbourne (NWS MLB) determined the evaluation methodology and the case day selections. Four cases were selected for evaluation, two (29 March 1997 and 23 April 1997) cold season cases and two (11 July 1995 and 13 August 1996) warm season cases.

### **1.2 Purpose and Organization of the Report**

This report documents the results of the AMU's evaluation of the WSR-88D Cell Trend attributes. Section 2 describes the WSR-88D Build 9.0 Cell Trends display, Section 3 details the data collection and analysis process, Section 4 describes the results of the analysis, and a summary and list of recommendations are included in Section 5.

## 2.0 WSR-88D Cell Trends Background

WSR-88D Build 9.0 added several new capabilities, products, and algorithms to the WSR-88D Principal User Processor (PUP) display. The AMU was tasked to analyze one of the new displays, the Cell Trends display. Cell Trends is a user selectable product that the radar operator is able to choose from the graphics tablet. It uses the new Storm Cell Identification and Tracking (SCIT) algorithm which is used to identify, track, and forecast the movement of storm cells.

## 2.1 Cell Trends Display

Cell Trends is a PUP graphical display that provides users with a volume scan history (up to 10 previous scans) of important parameters for any user-selected algorithm-identified storm cell. Cell Trends is not a product, but is a display which is derived "in real-time" from information that is stored in the Storm Structure (SS) alphanumeric product. As a display an operator must wait for the SS product to arrive in their PUP database prior to displaying Cell Trends on a selected cell. The SS data is derived from the Build 9.0 SCIT algorithm. The Cell Trends display can assist forecasters by illustrating a history of important radar-derived parameters. In particular, the display can help in the assessment of a particular storm's potential severity. A large amount of information about an individual cell is displayed in a single easy-to-interpret display (OSF 1996).

The PUP Cell Trends display consists of four graphical illustrations of the history of the following parameters:

- Upper Left: Cell Top, Cell Base, Height of Centroid, and Height of Maximum Reflectivity
- Upper Right: Probability of Hail (POH), Probability of Severe Hail (POSH)
- Lower Left: Cell-based VIL
- Lower Right: Maximum Reflectivity

The right side of the display (the Status and Annotations area) provides the Cell ID; the AZRAN (AZmiuth and RANge), a small graphical plot of cell location in relation to the Radar Data Acquisition (RDA), and a list of volume scan times included in the trend data. Times listed in gray mean the cell did not exist at that time (Figure 1).

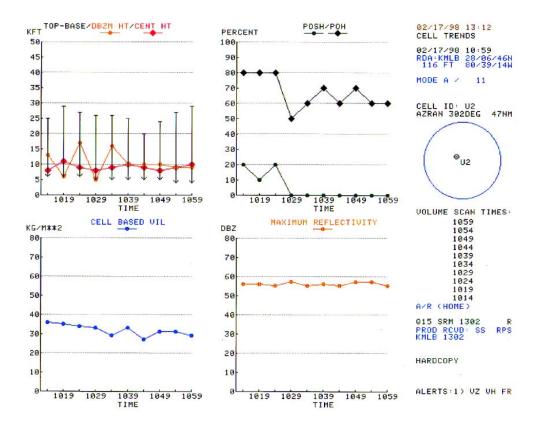


Figure 1. Example of the four-panel WSR-88D PUP Cell Trends Display.

Cell Top/Base are used in reference to the height (in 1000s feet, Kft) of the highest/lowest cell components detected. Cell bases or tops which are found on the lowest or highest elevation slices are indicated on the height line with a "v" or "^", respectively. Centroid Height is the height in Kft of the 3-dimensionial center of mass of the cell. Height of Maximum Reflectivity is the height of the beam centerpoint in Kft of the component which has the highest reflectivity for the cell. Cell-based VIL is the integrated water computed from the maximum reflectivity of all cell components. Probability of Hail is defined as the probability of hail of any size, and Probability of Severe Hail is defined as the probability of hail of any size, maximum reflectivity is measured from zero to 80 dBZ.

### 2.2 Cell-based VIL Display

One of the essential components of the Cell Trends display is the Cell-based VIL. It is calculated for each cell by vertically integrating the maximum reflectivity values of the storm cell centroids at each elevation angle (Figure 2). This is a different calculation than the gridded VIL product, which integrates the values above a fixed surface point.

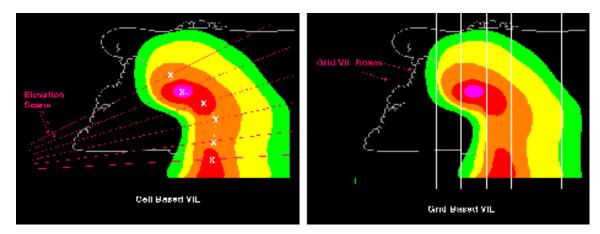


Figure 2. Comparison of cell-based VIL (left) to gridded - based VIL (right).

Although the new SCIT algorithm has demonstrated improvement in the identification of cells in close proximity to the radar, errors may still occur in the cell attributes if a cell is too close to the radar and/or if its reflectivity core is not in the lowest elevation angle. The Storm Cell Centroids subfunction compares the proximity of the center of each cell with those in adjacent elevation scans and vertically correlates each component. If at least two components are vertically correlated, a cell is identified and the cell-based VIL attributes are calculated (Johnson 1998).

Prior to the release of Build 9.0, a single-reflectivity threshold of 30 dBZ was used to identify storms. Therefore, large areas of reflectivity greater than 30 dBZ (i.e., squall lines, Mesoscale Convective Complexes, tropical storms rain bands) were identified as one storm. This resulted in poor storm tracking and forecast performance. The new SCIT algorithm in Build 9.0 uses seven thresholds (30, 35, 40, 45, 50, 55, and 60 dBZ) and shows an improvement in the identification, tracking, and forecast movement of individual cells in lines or clusters.

The accuracy of cell-based VIL, Cell Top and Base, Height of Maximum Reflectivity, etc. can be adversely affected depending on the scan strategy. Large errors can occur in attributes of cells close to the RDA, especially in Volume Coverage Pattern (VCP) 21, where there are large gaps between the beams at higher elevation angles, and in cells within the cone of silence. These gaps are significant between the radar and the CCAS area (Taylor 1994). The limitations on these attributes should be considered anytime the operator uses the PUP Cell Trends display.

## 2.3 Cell Trends Request

The Cell Trends display is generated at the PUP and it uses data from the SS product stored in the PUP database. Since Cell Trends is not a product, the alphanumeric keyboard cannot be used to display Cell Trends. Radar operators who anticipate frequently using the Cell Trends display should add the SS alphanumeric product to the current Routine Product Set (RPS). One-time requests can also be made for the SS. Once the SS product is received at the PUP (toward the end of the scan as it is a derived product), the Cell Trends display can be used. However, for remote users this may not be very timely. The SS product can be archived. Cell Trends information can be displayed later by retrieving the SS product from the archive.

Cell Trends can only be displayed using the CELL TRENDS box on the Graphic Tablet, which is located in the OVERLAYS section, colored blue. The operator must first click the puck button within four km (2.2 nm) of an algorithm identified storm in any geographic product, then select the CELL TRENDS box for the Cell Trends to be displayed on either PUP monitor. If two cells are very close, it will display the Cell Trends of the closest cell to where the operator places the cross hairs of the puck.

## 2.4 Cell Trends Limitations

Cell Trends information is dependent on the scanning strategy used to sample the environment. The VCP selected by the operator can have a noticeable impact on the Cell Trends display, especially on trends which use the altitude of a parameter. It is even possible that the display will indicate an increasing or decreasing trend in cell intensity when the cell's intensity is not changing. These false trends may be due to data gaps between beams of different elevation angles. VCP 11, which has fewer gaps between beams, should be used whenever Cell Trends will be used. If the Cell Trends display is needed on particular day, users should coordinate with the RDA operator to reconfigure the radar to use VCP 11. NWS MLB has a local policy to use VCP 11 during convective weather.

Radar users will notice more variability of the Maximum dBZ Height, Centroid Height, and Altitude of Cell Top and Base using VCP 21 as compared to VCP 11, especially for cells within 60 nm. Inaccuracies in cell attributes often occur when cells are in close proximity to the radar. Trends of cell attributes may be misleading anytime cells are within 20 nm of the RDA.

## 3.0 Data Collection and Analysis Procedures

The goal of the AMU's analysis was to determine if there were any thresholds or signatures in the WSR-88D Cell Trends display that would help indicate storm intensity. Each cell's attributes of Maximum Reflectivity, Height of Maximum Reflectivity, Storm Top, Storm Base, Hail Probability, Severe Hail Probability, and Cell-based VIL were recorded during the cell's life cycle. This was accomplished by analyzing each cell's attributes during its life cycle during the four pre-selected case days. The WSR-88D (Level II) base data from the NWS in Melbourne, Florida was used. WATADS (WSR-88D Algorithm Testing and Display) from the National Severe Storm Laboratory (NSSL) was utilized as an analysis tool in this evaluation because of its post-processing capability of Level II data and its superior data analysis and display capabilities and products. In addition, all of the WSR-88D Build 9.0 algorithms are integrated into the software so it closely matches the WSR-88D PUP product output.

The four selected case days were chosen by consensus from the SMG, 45 WS and the NWS MLB organizations. The study days were 11 July 1995, 13 August 1996, 29 March 1997, and 23 April 1997.

The analysis procedure was to identify all cells and track the maximum reflectivity, height of maximum reflectivity, storm top, storm base, hail and severe hail probability, cell-based VIL and core aspect ratio in the Central Florida area (Figure 3) using WATADS Build 9.0 cell trends information. Early in the analysis period (April - May 1997) there were some problems noted in the WATADS software but NSSL issued an updated release. Therefore, all of the previously analyzed data had to be re-analyzed. This was done to make sure the same algorithms were used for each case day. The SCIT algorithm had a difficult time tracking the small cells associated with the Florida weather regimes. The analysis indicated numerous occasions when a cell track would end or an existing cell would be given a new ID in the middle of its life cycle. This created problems tracking cell attributes and analyzing trends of particular cells.

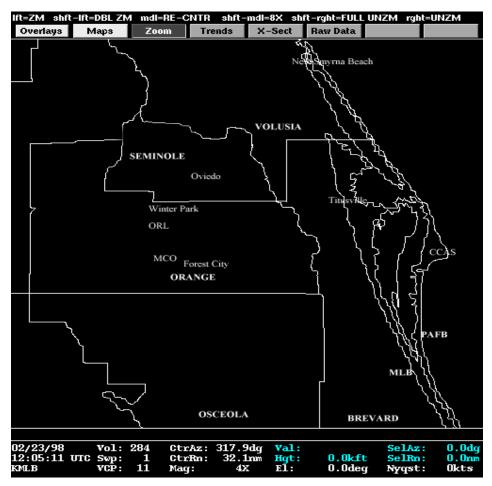


Figure 3. Map of central Florida with counties and essential cities identified.

## 4.0 Individual Case Study Analysis

Four case study days with a total of 52 cells were chosen for analysis. These case study days included two warm season case study days, 11 July 1995 and 13 August 1996, and two cool season case study days, 29 March 1997 and 23 April 1997.

## 4.1 11 July 1995

#### 4.1.1 Weather Discussion

The weather pattern on 11 July 1995 was typical for an east-central Florida summer day. High pressure dominated with weak southwesterly flow over the region. This flow pattern is favorable for the development of thunderstorms over the region. Interactions between the east coast sea breeze boundary and horizontal convective rolls (HCRs) would also play a role in the development of thunderstorms. An interesting feature developed by late morning when a wild fire developed in east Orange County. This fire would partially contribute to storm development over the Cape Canaveral Air Station (CCAS) in the afternoon.

By afternoon, the wild fire in east Orange County had produced a smoke plume that drifted to the eastnortheast. An outflow boundary from some cells to the southwest collided with this smoke plume and rapid storm development occurred. As the cells developed, their movement was to the east toward CCAS. Another set of cells developed to the north in Volusia County and started propagating to the south along the sea breeze boundary. Eventually the two sets of cells would converge over the northern portion of CCAS. As this occurred a short-lived F0 tornado was reported near Complex 40 and a microburst was reported over CCAS. Other significant weather reports included .75" hail in Osceola County, Rockledge, and Palm Bay (Brevard County).

## 4.1.2 Analysis of Data

Nineteen cells were tracked from 1700 to 2000 UTC on 11 July 1995. Cell trends were monitored for each of the 19 cells. Of those 19 cells, eight could be associated with significant weather events. Hail was classified as an event if there was observed or reported .50 inch or greater in the vicinity of a cell. Wind cases were classified as an event if there was reported wind damage or if a microburst signature (gust GT 35 kt) was observed on CCAS wind tower network. There were three reported hail events and five reported wind events. There was no apparent velocity signature (i.e. tornado or MESO) for the F0 tornado over Complex 40. This is typical of short-lived waterspout/landspout 'tornadoes' during Florida's wet season. However, the Cell Trends display for this cell did feature a trend indicative of a possible microburst. During the time period from 1845 - 1850 UTC, Cell 76 (Figure 4) was characterized by

- A 8000 ft or greater decrease in the height of the maximum reflectivity (initially at 18000 ft or greater) and
- A decrease in the cell-based VIL by 10 kg/m<sup>2</sup> or greater.

A 53 kt microburst was reported over CCAS at 1900 UTC, 10 minutes after the signature was noted on the Cell Trends display. The same trends were noted in four other cells on 11 July 1995. Microburst wind events (rapid increase/change of 35 kt or greater, noted by a tower or 2 within 4 miles of each other) were noted in the CCAS wind tower network 5 to 20 minutes after the Cell Trend signatures. Though this lead-time is less than 45 WS requirements, it is substantial for warning on convective cells.

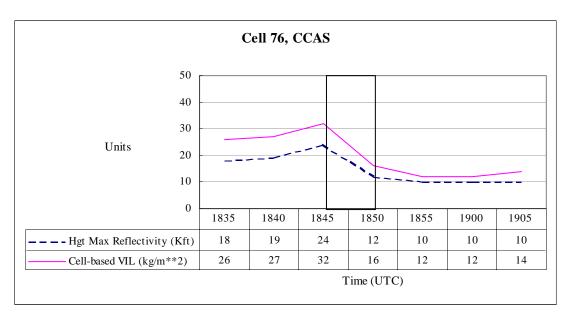


Figure 4. Cell trend information on the height of the maximum reflectivity and cell-based VIL for a storm cell that produced a microburst at 1905 UTC on 11 July 1995. Highlighted are the rapid changes in the cell attributes between 1845 - 1850 UTC.

For the hail events, a Cell Trends signature was observed on two variables: height of the maximum reflectivity and cell-based VIL. The observed signature is characterized by

- The height of the maximum reflectivity increased by 8000 ft or greater to 18000 ft or greater and
- The cell-based VIL increased by  $10 \text{ kg/m}^2$  or greater prior to the hail events.

Figure 5 depicts the trends for a cell observed in Osceola County on 11 July 1995. A rapid change in both the height of the maximum reflectivity and cell-based VIL can be observed between 1822 and 1827 UTC. Hail was reported near this cell at 1835 UTC.

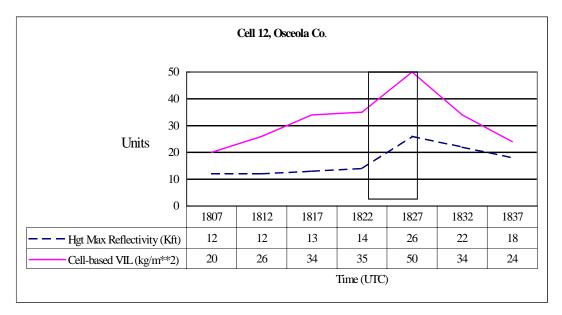


Figure 5. Cell trend information on the height of the maximum reflectivity and cell-based VIL for a storm observed in Osceola County (Deer Park) on 11 July 1995. Hail was reported at 1835 UTC. Highlighted are the rapid changes in the cell attributes between 1822 - 1827 UTC.

Hail was also reported from storm cells in Rockledge and Palm Bay. The aforementioned signature was noted from both cells except the Palm Bay cell. This cell may have been too close to the WSR-88D to detect the hail signature.

Figure 5 displays the trend analysis for a typical non-severe (no observed or reported damage due to wind or hail) storm cell observed on 11 July 1995 in SW Volusia County. None of the above mentioned trends are observed in the height of the maximum reflectivity and cell-based VIL. The cell-based VIL does show some fluctuation but the height of the maximum reflectivity remains fairly flat. This type of pattern (i.e. one cell attribute displayed trend but the other did not) was observed on many of the cells on 11 July 1995.

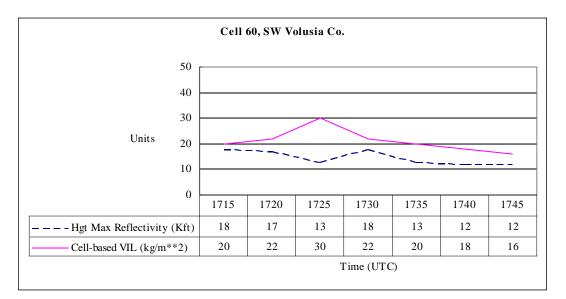


Figure 6. Height of the maximum reflectivity and cell-based VIL trend information on a typical nonsignificant cell on 11 July 1995.

On 11 July 1995, 19 storm cells were tracked. Of the 19 cases, four were classified as hail events and five as wind events. Eight of the nine cells showed a detectable trend (See Attachment 1 for all cell attributes). One hail event in Palm Bay did not show this trend. The Palm Bay storm was probably too close to the WSR-88D radar to get a good vertical analyses of the cell. In addition, five storm cells could not be tracked for analysis because their tracks were too short (5 - 10 minutes) or they were not assigned a cell ID by the SCIT algorithm. The Cell Trends hail probability showed very poor results as an indicator with 15 out of 19 storm cells indicating a 100% chance of hail.

#### 4.2 13 August 1996

#### 4.2.1 Weather Discussion

A weak frontal boundary was located well to the north of central Florida in the south Georgia - north Florida panhandle area during the day. A surface ridge was located in south Florida producing a southwest surface wind flow between 5 - 10 kt over most of south and central Florida. An upper level trough was draped across the southeastern United States with numerical models predicting several shortwaves to move through the mean trough. This resulted in a deep westerly flow through the lower half of the troposphere over the Florida peninsula. With a steady southwest to west low-level flow, the east coast sea breeze (ECSB) developed late in the day and remained near the coast. With the southwesterly mean steering flow (1000 - 700 mb), an increased threat of afternoon thunderstorms was expected near CCAS. Convection would likely increase as the west coast sea breeze (WCSB) moved across the state and as HCRs interacted with the ECSB.

#### 4.2.2 Analysis of Data

Throughout the afternoon, 13 storm cells could be tracked and trend information gathered. Of those 13 cells, five were associated with significant weather. There were two F0 tornadoes and the other three produced high wind events. No velocity signatures (MESO or tornado) of the F0 tornadoes were observed in the analysis of the data.

Two microburst events affected the KSC/CCAS area between 2030 - 2115 UTC. Of the two events, one displayed the microburst signature (rapid decrease in the height of the maximum reflectivity and cell-based VIL) prior to the microburst (Figure 7).

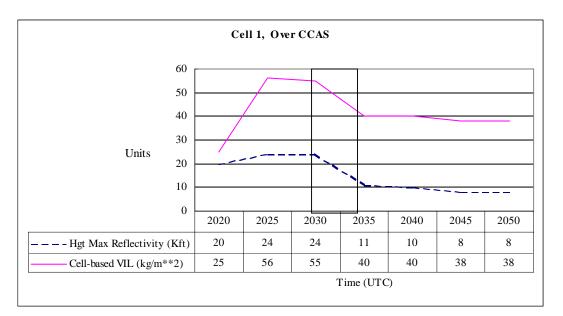


Figure 7. Cell trend information on the height of the maximum reflectivity and cell-based VIL for a storm cell that produced a microburst at 2050 UTC on 13 August 1996. Highlighted are the rapid changes in the cell attributes between 2030 - 2035 UTC.

The cell trend information from the other microburst-producing cell (produced a microburst near the Banana River) was characterized by a decrease in height of the maximum reflectivity of 8000 ft or greater but the cell-based VIL only decreased by 7 kg/m<sup>2</sup> prior to the wind event (Figure 7). The wind gust observed with this event was 37 kt where the other event (Cell 1) produced a 46 kt gust.

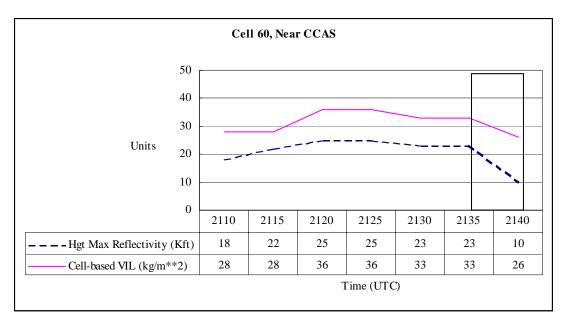


Figure 8. Cell trend information for the storm cell that produced a microburst over the Banana River west of CCAS at 2200 UTC on 13 August 1996. Cell-based VIL decreased by 7 kg/m<sup>2</sup> between 2135 - 2140 UTC. Highlighted are the rapid changes in the cell attributes between 2135 - 2140 UTC.

Another storm cell developed northwest of Patrick Air Force Base (AFB) and propagated southeast along the ECSB. An F0 tornado and a microburst occurred at Patrick AFB between 2130 - 2150 UTC from this cell. The cell associated with this weather event was approximately 19 miles from the MLB WSR-88D. Consequently, the radar did not capture the complete vertical extent of the storm. When this cell first developed northwest of Patrick AFB, it displayed a decrease in the height of maximum reflectivity and cell-based VIL but at a lower magnitude than observed in other detected microburst cells. This may be related to its proximity to the radar (less than 30 miles) and the associated loss of vertical storm coverage. The top of the radar volume scan was at 15 Kft over Patrick AFB and at 20 Kft where the cell first developed. Even with approximately half the storm cell above the top of the radar volume scan, the cell-based VIL increased rapidly between 2115 - 2120 UTC. This was approximately 15 minutes prior to the first reported microburst and the observed F0 tornado. The rapid decrease between 2140 - 2145 UTC is related to another microburst observed at Patrick AFB as the storm cell passed overhead (Figure 9). However, the time series of the height of the maximum reflectivity did not show the same pattern (i.e. rapid decrease in height). It never reached above 17 Kft due to the radar coverage limitation.

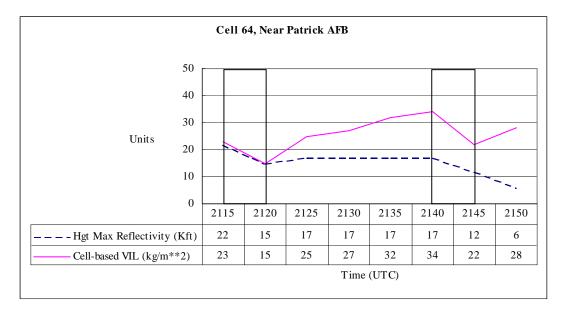


Figure 9. Trend analysis of a cell that produced a microburst and F0 tornado at PAFB between 2135 - 2145 UTC on 13 August 1996. Highlighted are the rapid changes in the cell attributes between 2115 - 2120 and 2140 - 2145 UTC.

Figure 10 depicts the WSR-88D VCP 11 scan strategy. From the radar out to 10 nm (19 km) very little of an echo structure can be displayed (cone of silence). If a cell forms within this area very little storm structure can be analyzed and an forecaster must rely on other radars, satellite images and/or other data sets to get an understanding of a cells environment. The CCAS/KSC area is outside the cone of silence and most of a cell structure can be analyzed. The top of the scan at Port Canaveral is approximately 41000 ft and extends higher as you go further away from the WSR-88D (Melbourne, FL).

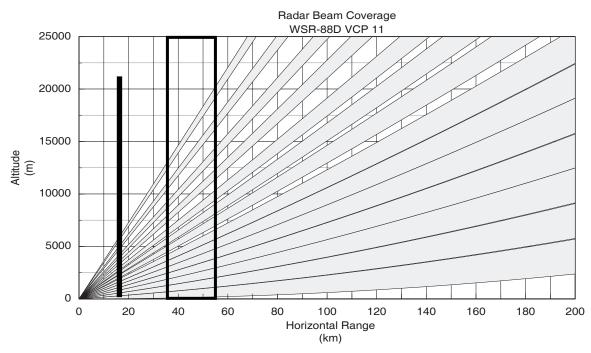


Figure 10. WSR-88D VCP 11 scan strategy showing vertical resolution (The vertical solid bar indicates the location of PAFB and the rectangle highlights the CCAS/KSC area).

A total of eight storm cells were tracked on this day. Of the eight storms, three produced high wind events. Of the three high wind events, one displayed a rapid decrease in the height of maximum reflectivity and cell-based VIL. Another cell that produced a weaker microburst (35 kt) showed the same trends but the magnitude of the decrease in cell-based VIL was only 7 kg/m<sup>2</sup>. The third cell that affected Patrick AFB was within 30 miles of the radar and consequently, trend data was not available because of limited radar data. Trend information for five cells was not available because of their short life cycles or not being identified by the SCIT algorithm as storm cells. The Cell Trends hail probability showed very poor results as an indicator with six out of seven storm cells indicating a 100% chance of hail.

## 4.3 29 March 1997

#### 4.3.1 Weather Discussion

The 1200 UTC XMR (CCAS) rawinsonde showed that the atmosphere was conditionally unstable. Tampa's rawinsonde was moist up to 700 mb with a westerly steering flow. The CAPE (Convective Available Potential Energy) was just under 2000 J/kg, the LI (Lifted Index) was -6, and there was a weak disturbance (in the mid-levels) over the Gulf of Mexico that would be over central Florida by afternoon. Afternoon heating and ECSB development would likely trigger thunderstorms just north of central Florida.

#### 4.3.2 Analysis of Data

Of the storms that developed on 29 March 1997, eight storm cells were analyzed using WATADS. Microbursts were the main weather event and three microburst events were identified using the Cell Trends information and reported wind damage or an observed wind gust. One microburst event occurred near Orlando and the other two events occurred in Titusville and over the Kennedy Space Center (KSC).

The first microburst event of the day occurred near Oviedo (Orange County), at approximately 1815 UTC. The radar imagery showed two cells merging just west of the town. Wind damage was reported shortly after these cells merged. The cell attributes of height of maximum reflectivity and cell-based VIL decreased rapidly (1805 - 1810 UTC, Figure 11) prior to the wind event.

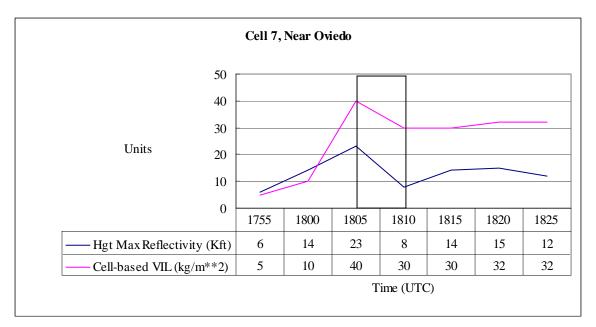


Figure 11. Cell attributes of height of the maximum reflectivity and cell-based VIL for a cell that produced a microburst near Oviedo at 1815 UTC on 29 March 1997. Highlighted are the rapid changes in the cell attributes between 1805 - 1810 UTC.

As this line of cells continued to develop and move to the east, a new cell developed to the west of Titusville and moved over KSC by 1900 UTC. Both Titusville and KSC reported strong winds with KSC observing winds greater than 58 kt. As it approached Titusville, the storm cell displayed a rapid change in its cell-based VIL and the height of maximum reflectivity. The height of maximum reflectivity decreased rapidly, as did the cell-based VIL, 10 minutes prior to the Titusville event and 20 minutes prior to the KSC event (Figure 12).

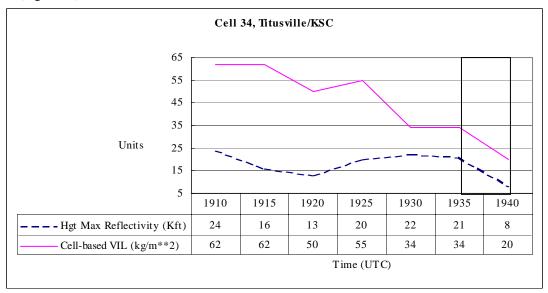


Figure 12. Time series of cell attributes of height of maximum reflectivity and cell-based VIL for a storm cell that produced a microburst at Titusville and KSC on 29 March 1997. Highlighted are the rapid changes in the cell attributes between 1935 - 1940 UTC.

Many storm cells did not produce any significant weather on this day. An analysis of the five nonsignificant cells that were identified by WATADS indicated no dual pattern as noted earlier. In Figure 13 the trends of cell-based VIL and height of maximum reflectivity are displayed for a cell that developed northwest of Melbourne. Though there are significant changes in the cell attributes, no dual pattern of a rapid decrease or increase are noted. The changes in the two cell attributes are slightly offset in time.

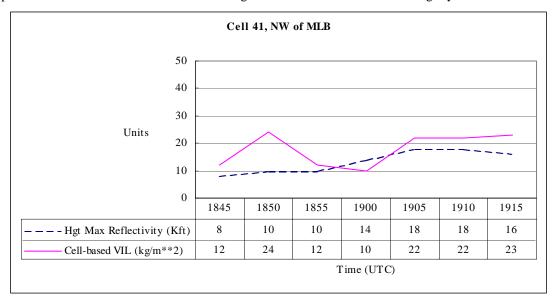


Figure 13. Cell attributes of height of maximum reflectivity and cell-based VIL for a non-significant storm cell on 29 March 1997.

On this day, there were seven cells that WATADS was not able to identify because of lost cell identification (i.e. no trend information or no cell ID) or too short of a track, limited to one or two scans. The Cell Trends hail probability showed poor results as an indicator with four out of nine storm cells indicating a 100% chance of hail.

#### 4.4 23 April 1997

#### 4.4.1 Weather Discussion

On 23 April 1997, a slow moving cold front was located over the western Florida panhandle. There was a diverging dual jet structure aloft, with one branch going to the northeast and the other branch going to the east. This diverging jet pattern caused divergence aloft. Dewpoint temperatures in central Florida were in the upper 60's to lower 70's. Severe weather had already been reported with this cold front as it moved through Alabama and Georgia.

### 4.4.2 Analysis of Data

A total of 26 cells were tracked and analyzed on this day. Of those cells, seven were associated with significant weather; four microburst and three hail events were observed with WATADS. Several cells in the Cocoa to Melbourne Beach area that produced significant weather events were not accompanied by cell trend information since the WSR-88D SCIT algorithm did not identify these storm cells.

The first storm cell for the day occurred in Seminole County and the last cells occurred in both Osceola and Brevard Counties. All cells were associated with a line of developing storms that was moving to the southeast while the individual cells moved along the line to the northeast. Of the four case days, this day had the most trackable and greatest variety of storms.

The trends associated with these cells had the same variation of cell attributes that was discussed earlier. Three of the four wind events met the change in height of the maximum reflectivity and change in cell-based VIL signature requirements.

Figure 14 displays the trends of a cell that moved through the New Smyrna Beach (Volusia County) area between 1415 and 1500 UTC. Between 1425 - 1435 UTC the cell displayed a trend where there is a signature for a possible microburst (1425 - 1430 UTC) and hail (1430 - 1435 UTC), and another microburst (1450 - 1455 UTC). The cell was west of New Smyrna Beach at 1430 UTC and there were no reported weather events. As the storm cell moved over the city at 1450 UTC an F0 tornado was reported. No identifiable velocity signature (i.e. MESO or tornado) was noted in the radar data for the F0 tornado.

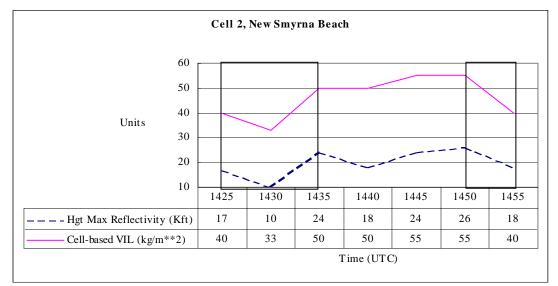


Figure 14. Time series of cell attributes of height of maximum reflectivity and cell-based VIL for a storm cell that moved through the New Smyrna Beach area between 1445 - 1500 UTC on 23 April 1997. Highlighted are the rapid changes in the cell attributes.

Another storm cell developed and moved through Winter Park (Orange County) between 1515 - 1530 UTC. Wind damage was reported in the area at 1530 UTC. Figure 15 shows the rapid decrease in the height of maximum reflectivity and cell-based VIL between 1510 - 1515 UTC when the storm cell was west of the city.

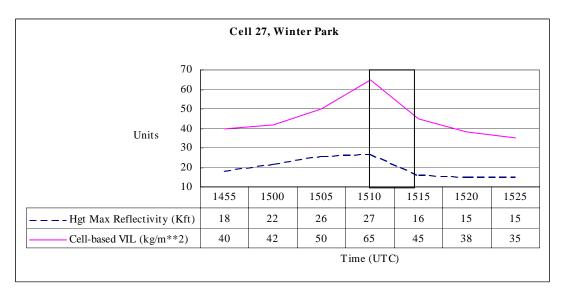


Figure 15. Time series of cell attributes of height of maximum reflectivity and cell-based VIL for a storm cell that produced a microburst in Winter Park at 1530 UTC on 23 April 1997. Highlighted are the rapid changes in the cell attributes between 1510 - 1515 UTC.

Figure 16 displays the cell attribute trends for a cell that moved through Forrest City (Orange Co.) between 1430 - 1450 UTC. Hail was reported near this cell at 1450 UTC. This cell displayed several impulses as it gained strength prior to 1450 UTC. Between 1430 and 1435 UTC, a rapid increase in both attributes is noted. Though there was no reported hail at this time, the storm cell may have been over an unpopulated area. Another rapid increase can be observed between 1440 - 1445 UTC, five minutes before the reported hail event occurred.

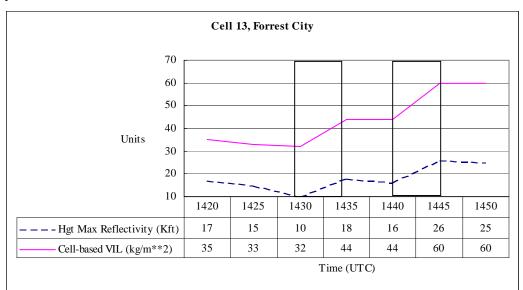


Figure 16. Time series of cell attributes of height of maximum reflectivity and cell-based VIL for a storm cell that produced hail in Forrest City at 1450 UTC on 23 April 1997. Highlighted are the rapid changes in the cell attributes between 1430 - 1435 and 1440 - 1445 UTC.

Figure 17 displays the cell attribute trends for one of the non-significant storm cells. Though there are some rapid changes in both cell trend attributes, neither shows the concurrent increase or decrease pattern as noted in the earlier cells.

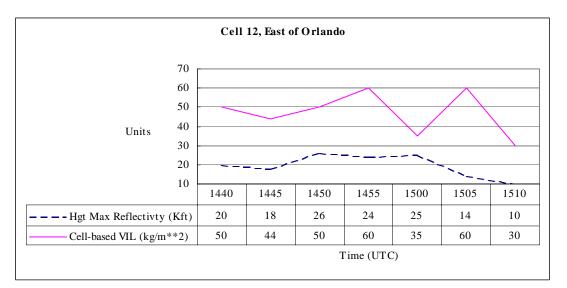


Figure 17. Time series of cell attributes of height of the maximum reflectivity and cell-based VIL for a non-severe storm on 23 April 1997.

There were nine cells that WATADS did not identify as storm cells due to the SCIT algorithm deficiencies or their proximity to the WSR-88D radar. Several of these cells in Brevard County had hail or high wind events reported in their vicinity.

#### 4.5 Case Study Summary

Analysis of the Cell Trends attributes of individual storm cells on these four case study days shows that the PUP's Cell Trends display of cell-based VIL **and** Height of Maximum Reflectivity can be used jointly to identify cells that may produce hail and microbursts. For microburst realization, there is a rapid (1 volume scan)

- 8000 ft or greater decrease in the height of maximum reflectivity (initially at 18000 ft or greater) **and**
- A decrease in cell-based VIL by 10 kg/m<sup>2</sup> or greater prior to the wind event.

For the hail events there is a rapid (1 volume scan)

- 8000 ft or greater increase in the height of maximum reflectivity (to 18000 ft or greater) **and**
- A increase in cell-based VIL by  $10 \text{ kg/m}^2$  or greater prior to the hail events.

This investigation has noted that most cells which produce hail or microburst events have discernable Cell Trends signatures. Forecasters should monitor the PUP's Cell Trends display for cells that show changes in the height of maximum reflectivity and cell-based VIL. Other Cell Trends attributes did not show any useful signatures. As an example, the Hail Probability 100% threshold was monitored on 90% (47/52) of all storms. Another important attribute that has a discernable signature but is not available on the cell trend product at this time is the core aspect ratio (CAR). This storm cell attribute has been identified in earlier reports as a precursor of microbursts (decrease of 200 units or greater in one volume scan). CAR =  $\frac{\text{Storm Depth}}{\text{Storm Width}}$ , where the storm depth is the distance between the storm top and base and the storm width is the width of the storm component containing the maximum reflectivity the storm (Lambert and Wheeler 1997).

Table 1 lists the total number of storm cells investigated along with the total number of severe weather events on each case day. Several cells which had severe wind or hail events associated with them could not be classified because the SCIT algorithm in WATADS did not identify and track the storm or the lifecycle of the storm was too short (i.e. 5 minutes, one volume scan).

To be verified as an event there had to be a report (i.e. NWS Storm Data or observation) of hail (.50 inch or greater) or wind damage. In addition, the KSC/CCAS wind tower network data was used for the verification of microburst events in the CCAS/KSC area (gust GT 35 kt).

Date	Wind Events	Hail Events	Cells with No ID	Total Cells Analyzed						
7/11/95	5/0	3/1	5	19						
8/13/96	2/2	0/0	5	7						
3/29/97	3/0	0/0	7	8						
4/23/97	5/0	4/0	9	18						
Note:	Note: Ratio - cases that met criteria / cases that did not									

Table 1. Severe Weather Events

Results for the verification of the Cell Trends hail and microburst signatures are listed in Table 3. Table 2 is an example of the four-cell contingency table used. It is important to note that this a very limited data set (four case days). Fifty-two storm cells were analyzed during those four days. The statistics show a better trend in forecasting wind events than hail. However, only 12 hail events were noted versus 22 microburst events. In addition, all of the non-verified hail and microburst cell signatures were over low-populated areas of central Florida. The probability of detection was 88% for both severe weather categories. The False Alarm Rate (FAR) was 36% for hail events and a respectable 25% for microburst events. In addition the Heidke Skill Score (HSS) is 0.65 for hail events and 0.67 for microburst events. The HSS ranges from 0 to 1. A score of 0 indicates no forecast skill (a random forecast) and a score of 1.0 corresponds to a perfect forecast skill

 Table 2. Example of four-cell contingency table used for verification and definitions of verification scores.

		Observed I	Event				
		Yes	No				
Forecast Event	Yes	a	b				
	No	с	d				
	N = a + b + c + c	d					
	False Alarm Ra	False Alarm Rate (FAR) = $b / (a + b)$					
	Probability Of I	Detection (POD)	= a / (a + c)				
	Critical Success	Critical Success Index (CSI) = $a / (a + b + c)$					
	Heidke Skill Sc	core (HSS) = [ ( a	+ d ) - E ] /( N - E )				
	E = [(a + c))(	a + b ) + ( b + d )	( c + d ) ] / N				

	Hail Signature									
		Ot	oserved	FAR	=	0.36				
		Yes	No	POD	=	0.88				
Forecast	Yes	7	4	CSI	=	0.58				
Hail	No	1	25	HSS	=	0.65				
		Microb	ourst Signatu	ire						
		Ot	oserved	FAR	=	0.25				
		Yes	No	POD	=	0.88				
Forecast	Yes	15	5	CSI	=	0.68				
Microburst	No	2	25	HSS	=	0.69				

Table 3.	Cell Trends	Attributes	Statistics
----------	-------------	------------	------------

## **5.0 Summary and Recommendations**

As part of the Instrumentation and Measurement Systems Evaluation Task (003), subtask 4, the AMU was tasked to evaluate the use of Cell Trends as a tool for operators to use in their evaluation of storm cell strength.

Analysis of the four case days has shown that most cells associated with significant weather do show a trend in certain cell attributes (a signature). Cells that exhibit a rapid increase or decrease in their height of maximum reflectivity and cell-based VIL over the same time period can be associated with significant weather. Those cells that do not show these changes are typically not associated with significant weather events. Other Cell Trends attributes did not show any useful signatures. As an example, the Hail Probability 100% threshold was indicated on 90% (47/52) of all storms.

The height of maximum reflectivity and cell-based VIL are two of the eight cell attributes that can be monitored by using the WSR-88D PUP Build 9.0 Cell Trends display.

One limitation of the WSR-88D SCIT algorithm which has been identified by this analysis is that it is not fine tuned for the central Florida weather environment. The cells that typically develop in Florida are small and at times their reflectivity core is above the .5 elevation scan. The SCIT algorithm loses track of these cells quickly making it very difficult to monitor trends of cells for any length of time. One set of radar algorithms for all radars may not be appropriate. Different areas of the country if not individual radar sites may need to be able to fine-tune all the parameters of the different WSR-88D algorithms according the meteorological situation.

Radar operators need to monitor storm cells and watch for trends that change quickly (1 scan). Any quick change in a cell's structure is usually a precursor that a cell characteristic has changed or is changing. These changes can be associated with the development or decay of a severe storm. Using the WSR-88D PUP Cell Trends display can help the forecaster in highlighting trends in a cell's attributes of: the maximum reflectivity, height of maximum reflectivity, storm top, storm base, hail and severe hail probability, and cell-based VIL. By monitoring these attributes a forecaster can get a sense of development or decay of a storm cell.

The AMU found that two of the important attributes to monitor are height of the maximum reflectivity and cell-based VIL. By monitoring these two cell attributes a forecaster can have advance warning that a storm cell may become severe and produce a microburst or hail. Lead times ranged from 5 to 20 minutes. A forecasters needs to be aware that any quick change (1 scan) in a cell's attributes can be a signal that a cell characteristics are changing and the cell maybe becoming severe. The WSR-88D Cell Trends display allows that forecaster to monitor these cell attributes by selecting a cell through the use of the graphic tablet.

One method to observe a storm on the WSR-88D PUP is to monitor the composite reflectivity product with storm track information overlaid. A forecaster can then use the puck and select a storm of interest (usually highly reflective) and display that cell's trend information. If a storm cell trend information matches the precursor information as described in this report a warning may be needed for that cell. During this analysis period the average time period of tracking a cell was 20 minutes with the longest being 1.3 hours.

## **6.0 References**

Johnson, J. T., 1998: Warning Decision Support System: The Next Generation. Preprints. 14<sup>th</sup> International Conference on Interactive Information and Processing Systems, Phoenix, AZ, Amer. Meteor. Soc.

Lambert, W. C. and M. Wheeler, 1997: Final Report on the AMU NEXRAD Exploitation Task, NASA Contractor Report, 45 pp.

OSF System Support Branch, 1996: WSR-88D Next Generation Weather Radar Operator Handbook Principal User Processor, Volume I, Graphic Tablet, 1-163.

Taylor, G. T., 1994: Report on the Comparison of the Scan Strategies Employed by the Patrick Air Force Base WSR-74C / McGill Radar and the NWS Melbourne WSR-88D Radar, NASA Contractor Report 196291, 30 pp.

Tables 4 – 7 list all the cell attributes that were analyzed during this study. Highlighted in bold with the letters W (wind) and H (hail) are the verified wind and hail events. Highlighted in bold (no letter W or H) are the wind and hail signatures with no observed verification (false alarms). ID = storm identification number by WATADS, AzRng = Azimuth/Range of cell, MR = Maximum Reflectivity, HMR = Height of Maximum Reflectivity, ST = Storm Top, SB = Storm Base, SVIL = Storm VIL, CAR = Core Aspect Ratio.

1940         100         255/9         68         12         25         5         44         280 W           1700         70         55         22         42         4         36         600           1705         70         55         22         42         5         36         540 W	Table 4	4. Cel	l Attribute	Data for	r 11 July	1995 (H	[ - hail ]	W - wind	d)
1845         30         57         8         40         5         60         610           1850         30         57         14         40         5         60         660           1855         30         57         14         30         5         55         600           1900         30         57         14         18         5         55         560           1905         30         57         14         18         5         55         560           1910         30         57         10         24         5         55         660           1920         30         56         14         30         5         44         640           1925         30         351/37         56         14         30         5         44         640           1933         30         55         12         28         5         30         470           1940         30         55         12         20         4         30         380           1945         30         55         16         40         5         50         400           1910	Time	ID	AzRng	MR	HMR	ST	SB	SVIL	CAR
1850         30         57         14         40         5         60         660           1855         30         57         14         30         5         55         600           1900         30         57         14         18         5         55         480           1905         30         57         14         18         5         55         560           1910         30         57         10         24         5         55         660           1920         30         56         14         30         5         40         640           1925         30         351/37         56         14         30         5         44         610           1930         30         55         12         28         5         30         470           1940         30         55         12         20         4         30         380           1945         30         55         12         20         4         30         380           1940         64         327         55         16         40         5         50         400	1840	30		57	6	40	5	60	600
1855         30         57         14         30         5         55         600           1900         30         57         14         18         5         55         480           1905         30         57         14         18         5         55         660           1910         30         57         8         24         5         55         660           1915         30         56         14         30         5         40         640           1920         30         351/37         56         14         30         5         44         610           1930         30         55         12         28         5         30         470           1940         30         55         12         20         4         30         380           1945         30         53         10         20         2         22         280           1910         64         327         55         16         40         5         50         460           1920         64         55         10         38         5         38         360      1	1845	30		57	8	40	5	60	610
1900         30         57         14         18         5         55         480           1905         30         57         14         18         5         55         560           1910         30         57         8         24         5         55         660           1915         30         57         10         24         5         55         660           1920         30         56         14         30         5         40         640           1925         30         351/37         56         14         30         5         44         640           1930         30         55         12         28         5         30         470           1940         30         55         12         20         4         30         380           1945         30         53         10         20         2         22         280           1910         64         327         55         16         40         5         50         460           1920         64         55         10         38         5         38         460      1	1850	30		57	14	40	5	60	660
1905         30         57         14         18         5         55         560           1910         30         57         8         24         5         55         660           1915         30         56         14         30         5         40         640           1920         30         351/37         56         14         30         5         44         640           1930         30         55         12         28         5         30         470           1940         30         55         12         20         4         30         380           1945         30         53         10         20         2         22         280           1910         64         327         55         16         40         5         50         460           1920         64         55         16         42         5         52         600           1920         64         55         10         38         5         38         460           1920         64         55         10         38         5         30         250	1855	30		57	14	30	5	55	600
1910         30         57         8         24         5         55         660           1915         30         57         10         24         5         55         660           1920         30         56         14         30         5         40         640           1925         30         351/37         56         14         30         5         44         640           1930         30         55         12         28         5         30         470           1940         30         55         12         20         4         30         380           1945         30         53         10         20         2         22         280           1910         64         327         55         16         40         5         50         400           1920         64         55         16         42         5         52         600           1920         64         55         10         38         5         36         380           1930         64         55         10         38         5         60         500      1	1900	30		57	14	18	5	55	480
1915 $30$ $57$ $10$ $24$ $5$ $55$ $660$ 1920 $30$ $56$ $14$ $30$ $5$ $40$ $640$ 1925 $30$ $351/37$ $56$ $14$ $30$ $5$ $44$ $640$ 1930 $30$ $56$ $14$ $30$ $5$ $44$ $610$ 1935 $30$ $55$ $12$ $28$ $5$ $30$ $470$ 1940 $30$ $55$ $12$ $20$ $4$ $30$ $380$ 1945 $30$ $53$ $10$ $20$ $2$ $22$ $280$ 1910 $64$ $327$ $55$ $16$ $40$ $5$ $50$ $400$ 1915 $64$ $55$ $16$ $40$ $5$ $50$ $460$ 1920 $64$ $55$ $10$ $38$ $5$ $38$ $460$ 1930 $64$ $55$ $10$ $38$ $5$ $36$ $380$ 1930 $64$ $55$ $10$ $38$ $5$ $30$ $250$ 1930 $64$ $55$ $8$ $30$ $5$ $24$ $380$ 1940 $64$ $55$ $8$ $30$ $5$ $24$ $380$ 1900 $100$ $65$ $20$ $38$ $5$ $60$ $500$ 1915 $100$ $65$ $22$ $32$ $5$ $58$ $380$ 1920 $100$ $65$ $22$ $32$ $5$ $58$ $380$ 1910 $100$ $65$ $22$ $32$ $5$ <t< td=""><td>1905</td><td>30</td><td></td><td>57</td><td>14</td><td>18</td><td>5</td><td>55</td><td>560</td></t<>	1905	30		57	14	18	5	55	560
1920         30         56         14         30         5         40         640           1925         30         351/37         56         14         30         5         44         640           1930         30         56         14         30         5         44         610           1935         30         55         12         28         5         30         470           1940         30         55         12         20         4         30         380           1945         30         53         10         20         2         22         280           1910         64         327         55         16         40         5         50         400           1920         64         55         16         42         5         52         600           1925         64         55         10         38         5         38         460           1930         64         55         10         38         5         36         380           1940         64         55         8         30         5         30         250      1	1910	30		57	8	24	5	55	660
1925         30         351/37         56         14         30         5         44         640           1930         30         56         14         30         5         44         610           1935         30         55         12         28         5         30         470           1940         30         55         12         20         4         30         380           1945         30         53         10         20         2         22         280           1910         64         327         55         16         40         5         50         460           1920         64         55         16         42         5         52         600           1925         64         55         10         38         5         38         460           1930         64         55         10         38         5         36         380           1940         64         55         8         30         5         24         380           1900         100         65         20         38         5         60         500	1915	30		57	10	24	5	55	660
1930       30       56       14       30       5       44       610         1935       30       55       12       28       5       30       470         1940       30       55       12       20       4       30       380         1945       30       53       10       20       2       22       280         1910       64       327       55       16       40       5       50       460         1920       64       55       16       42       5       52       600         1925       64       55       10       38       5       38       460         1930       64       55       10       38       5       38       460         1935       64       55       10       38       5       36       380         1940       64       55       8       30       5       24       380         1905       100       65       20       38       5       60       500         1910       100       65       18       38       5       60       400         1925	1920	30		56	14	30	5	40	640
1935       30       55       12       28       5       30       470         1940       30       55       12       20       4       30       380         1945       30       53       10       20       2       22       280         1910       64       327       55       16       40       5       50       400         1915       64       55       16       40       5       50       460         1920       64       55       16       42       5       52       600         1925       64       55       10       38       5       38       460         1935       64       55       10       38       5       36       380         1940       64       55       8       30       5       24       380         1940       64       55       8       30       5       30       250         1900       100       65       20       38       5       60       500         1910       100       65       18       38       5       60       400         1920	1925	30	351/37	56	14	30	5	44	640
1940       30       55       12       20       4       30       380         1945       30       53       10       20       2       22       280         1910       64       327       55       16       40       5       50       400         1915       64       55       16       40       5       50       460         1920       64       55       16       42       5       52       600         1925       64       55       12       42       5       48       550         1930       64       55       10       38       5       38       460         1935       64       55       10       38       5       36       380         1940       64       55       8       30       5       24       380         1900       100       65       20       38       5       60       500         1910       100       65       18       38       5       60       400         1925       100       65       22       32       5       58       380         1930	1930	30		56	14	30	5	44	610
1945       30       53       10       20       2       22       280         1910       64       327       55       16       40       5       50       400         1915       64       55       16       40       5       50       460         1920       64       55       16       42       5       52       600         1925       64       55       12       42       5       48       550         1930       64       55       10       38       5       36       380         1935       64       55       10       38       5       36       380         1940       64       55       8       30       5       24       380         1900       100       65       20       38       5       60       500         1915       100       63       18       38       5       60       400         1925       100       65       22       32       5       58       380         1920       100       65       22       32       5       58       380         1935	1935	30		55	12	28	5	30	470
1910         64         327         55         16         40         5         50         400           1915         64         55         16         40         5         50         460           1920         64         55         16         42         5         52         600           1925         64         55         12         42         5         48         550           1930         64         55         10         38         5         38         460           1935         64         55         10         38         5         36         380           1940         64         55         8         30         5         24         380           1900         100         60         18         30         5         30         250           1905         100         65         20         38         5         60         500           1910         100         65         18         38         5         60         400           1920         100         65         22         32         5         58         380           1930 <td>1940</td> <td>30</td> <td></td> <td>55</td> <td>12</td> <td>20</td> <td>4</td> <td>30</td> <td>380</td>	1940	30		55	12	20	4	30	380
1915 $64$ $55$ $16$ $40$ $5$ $50$ $460$ $1920$ $64$ $55$ $16$ $42$ $5$ $52$ $600$ $1925$ $64$ $55$ $12$ $42$ $5$ $48$ $550$ $1930$ $64$ $55$ $10$ $38$ $5$ $38$ $460$ $1935$ $64$ $55$ $10$ $38$ $5$ $36$ $380$ $1940$ $64$ $55$ $8$ $30$ $5$ $24$ $380$ $1900$ $100$ $60$ $18$ $30$ $5$ $30$ $250$ $1905$ $100$ $65$ $20$ $38$ $5$ $60$ $500$ $1910$ $100$ $65$ $20$ $38$ $5$ $60$ $420$ $1920$ $100$ $65$ $18$ $38$ $5$ $60$ $420$ $1920$ $100$ $65$ $22$ $32$ $5$ $58$ $380$ $1930$ $100$ $65$ $22$ $32$ $5$ $58$ $380$ $1935$ $100$ $67$ $24$ $28$ $5$ $55$ $360$ $W$ $1705$ $70$ $55$ $22$ $42$ $4$ $36$ $600$ $1705$ $70$ $55$ $22$ $42$ $4$ $36$ $600$ $1710$ $70$ $52$ $14$ $38$ $4$ $20$ $280$ $W$ $1715$ $70$ $295/31$ $45$ $10$ $18$ $4$ $5$ $100$	1945	30		53	10	20	2	22	280
1920 $64$ $55$ $16$ $42$ $5$ $52$ $600$ $1925$ $64$ $55$ $12$ $42$ $5$ $48$ $550$ $1930$ $64$ $55$ $10$ $38$ $5$ $38$ $460$ $1935$ $64$ $55$ $10$ $38$ $5$ $36$ $380$ $1940$ $64$ $55$ $8$ $30$ $5$ $24$ $380$ $1900$ $100$ $60$ $18$ $30$ $5$ $30$ $250$ $1905$ $100$ $65$ $20$ $38$ $5$ $60$ $500$ $1910$ $100$ $65$ $20$ $38$ $5$ $60$ $420$ $1920$ $100$ $65$ $18$ $38$ $5$ $60$ $400$ $1925$ $100$ $65$ $22$ $32$ $5$ $58$ $380$ $1930$ $100$ $65$ $22$ $32$ $5$ $58$ $380$ $1935$ $100$ $65$ $22$ $32$ $5$ $58$ $380$ $1935$ $100$ $65$ $22$ $32$ $5$ $58$ $380$ $1935$ $100$ $55$ $22$ $42$ $4$ $36$ $600$ $1705$ $70$ $55$ $22$ $42$ $4$ $36$ $600$ $1705$ $70$ $50$ $10$ $30$ $4$ $10$ $200$ $1710$ $70$ $295/31$ $45$ $10$ $18$ $4$ $5$ $100$	1910	64	327	55	16	40	5	50	400
1925 $64$ $55$ $12$ $42$ $5$ $48$ $550$ $1930$ $64$ $55$ $10$ $38$ $5$ $38$ $460$ $1935$ $64$ $55$ $10$ $38$ $5$ $36$ $380$ $1940$ $64$ $55$ $8$ $30$ $5$ $24$ $380$ $1900$ $100$ $60$ $18$ $30$ $5$ $30$ $250$ $1905$ $100$ $65$ $20$ $38$ $5$ $60$ $500$ $1910$ $100$ $65$ $20$ $38$ $5$ $60$ $500$ $1910$ $100$ $65$ $20$ $38$ $5$ $60$ $420$ $1920$ $100$ $65$ $18$ $38$ $5$ $60$ $400$ $1925$ $100$ $65$ $22$ $32$ $5$ $58$ $380$ $1930$ $100$ $65$ $22$ $32$ $5$ $58$ $380$ $1935$ $100$ $67$ $24$ $28$ $5$ $55$ $360$ $W$ $1700$ $70$ $55$ $22$ $42$ $4$ $36$ $600$ $1705$ $70$ $55$ $22$ $42$ $4$ $36$ $600$ $1710$ $70$ $52$ $14$ $38$ $4$ $20$ $280$ $W$ $1710$ $70$ $295/31$ $45$ $10$ $18$ $4$ $5$ $100$	1915	64		55	16	40	5	50	460
1930 $64$ $55$ $10$ $38$ $5$ $38$ $460$ $1935$ $64$ $55$ $10$ $38$ $5$ $36$ $380$ $1940$ $64$ $55$ $8$ $30$ $5$ $24$ $380$ $1900$ $100$ $60$ $18$ $30$ $5$ $30$ $250$ $1905$ $100$ $65$ $20$ $38$ $5$ $60$ $500$ $1910$ $100$ $65$ $20$ $38$ $5$ $60$ $500$ $1910$ $100$ $65$ $20$ $38$ $5$ $60$ $420$ $1920$ $100$ $65$ $18$ $38$ $5$ $60$ $420$ $1920$ $100$ $65$ $22$ $32$ $5$ $58$ $380$ $1930$ $100$ $65$ $22$ $32$ $5$ $58$ $360$ $1935$ $100$ $67$ $24$ $28$ $5$ $55$ $360$ $W$ $1700$ $70$ $55$ $22$ $42$ $4$ $36$ $600$ $1705$ $70$ $55$ $22$ $42$ $4$ $36$ $600$ $1710$ $70$ $52$ $14$ $38$ $4$ $20$ $280$ $W$ $1715$ $70$ $295/31$ $45$ $10$ $18$ $4$ $5$ $100$	1920	64		55	16	42	5	52	600
1935       64       55       10       38       5       36       380         1940       64       55       8       30       5       24       380         1900       100       60       18       30       5       30       250         1905       100       65       20       38       5       60       500         1910       100       65       20       38       5       60       500         1910       100       65       20       38       5       60       420         1910       100       65       18       38       5       60       420         1920       100       65       18       38       5       60       400         1925       100       65       22       32       5       58       380         1930       100       65       22       32       5       58       360       W         1935       100       67       24       28       5       55       360       W         1700       70       55       22       42       4       36       600	1925	64		55	12	42	5	48	550
1940         64         55         8         30         5         24         380           1900         100         60         18         30         5         30         250           1905         100         65         20         38         5         60         500           1910         100         65         20         38         5         60         500           1910         100         65         20         38         5         60         420           1920         100         65         18         38         5         60         400           1925         100         65         22         32         5         58         380           1930         100         65         22         32         5         58         380           1935         100         67         24         28         5         55         360 W           1940         100         255/9         68         12         25         5         44         280 W           1700         70         55         22         42         4         36         600           <	1930	64		55	10	38	5	38	460
19001006018305302501905100652038560500191010065203856050019151006318385604201920100651838560400192510065223255838019301006522325583801935100672428555360170070552242436600170570552242536540W171070501030410200172070295/3145101845100	1935	64		55	10	38	5	36	380
1905 $100$ $65$ $20$ $38$ $5$ $60$ $500$ $1910$ $100$ $65$ $20$ $38$ $5$ $60$ $500$ $1915$ $100$ $63$ $18$ $38$ $5$ $60$ $420$ $1920$ $100$ $65$ $18$ $38$ $5$ $60$ $400$ $1925$ $100$ $65$ $22$ $32$ $5$ $58$ $380$ $1930$ $100$ $65$ $22$ $32$ $5$ $58$ $380$ $1930$ $100$ $65$ $22$ $32$ $5$ $58$ $380$ $1935$ $100$ $67$ $24$ $28$ $5$ $55$ $360$ $W$ $1700$ $70$ $55$ $22$ $42$ $4$ $36$ $600$ $1705$ $70$ $55$ $22$ $42$ $5$ $36$ $540$ $W$ $1710$ $70$ $50$ $10$ $30$ $4$ $10$ $200$ $1720$ $70$ $295/31$ $45$ $10$ $18$ $4$ $5$ $100$	1940	64		55	8	30	5	24	380
1910 $100$ $65$ $20$ $38$ $5$ $60$ $500$ $1915$ $100$ $63$ $18$ $38$ $5$ $60$ $420$ $1920$ $100$ $65$ $18$ $38$ $5$ $60$ $400$ $1925$ $100$ $65$ $22$ $32$ $5$ $58$ $380$ $1930$ $100$ $65$ $22$ $32$ $5$ $58$ $380$ $1935$ $100$ $67$ $24$ $28$ $5$ $55$ $360$ $W$ $1940$ $100$ $255/9$ $68$ $12$ $25$ $5$ $44$ $280$ $W$ $1700$ $70$ $55$ $22$ $42$ $4$ $36$ $600$ $1705$ $70$ $55$ $22$ $42$ $5$ $36$ $540$ $W$ $1710$ $70$ $52$ $14$ $38$ $4$ $20$ $280$ $W$ $1715$ $70$ $50$ $10$ $30$ $4$ $10$ $200$ $1720$ $70$ $295/31$ $45$ $10$ $18$ $4$ $5$ $100$	1900	100		60	18	30	5	30	250
1915100 $63$ 18 $38$ $5$ $60$ $420$ 1920100 $65$ 18 $38$ $5$ $60$ $400$ 1925100 $65$ 22 $32$ $5$ $58$ $380$ 1930100 $65$ 22 $32$ $5$ $58$ $380$ 1935100 $67$ 2428 $5$ $55$ $360$ $W$ 1940100255/9 $68$ 12 $25$ $5$ $44$ $280$ $W$ 170070 $55$ 22 $42$ $4$ $36$ $600$ 170570 $55$ 22 $42$ $5$ $36$ $540$ $W$ 171070 $52$ 14 $38$ $4$ $20$ $280$ $W$ 171570 $50$ 10 $30$ $4$ 10 $200$ 172070 $295/31$ $45$ 10 $18$ $4$ $5$ $100$	1905	100		65	20	38	5	60	500
1920 $100$ $65$ $18$ $38$ $5$ $60$ $400$ $1925$ $100$ $65$ $22$ $32$ $5$ $58$ $380$ $1930$ $100$ $65$ $22$ $32$ $5$ $58$ $380$ $1930$ $100$ $65$ $22$ $32$ $5$ $58$ $380$ $1935$ $100$ $67$ $24$ $28$ $5$ $55$ $360$ $W$ $1940$ $100$ $255/9$ $68$ $12$ $25$ $5$ $44$ $280$ $W$ $1700$ $70$ $55$ $22$ $42$ $4$ $36$ $600$ $1705$ $70$ $55$ $22$ $42$ $5$ $36$ $540$ $W$ $1710$ $70$ $52$ $14$ $38$ $4$ $20$ $280$ $W$ $1715$ $70$ $50$ $10$ $30$ $4$ $10$ $200$ $1720$ $70$ $295/31$ $45$ $10$ $18$ $4$ $5$ $100$	1910	100		65	20	38	5	60	500
1925       100       65       22       32       5       58       380         1930       100       65       22       32       5       58       380         1935       100       67       24       28       5       55       360 W         1940       100       255/9       68       12       25       5       44       280 W         1700       70       55       22       42       4       36       600         1705       70       55       22       42       5       36       540 W         1710       70       52       14       38       4       20       280 W         1715       70       50       10       30       4       10       200         1720       70       295/31       45       10       18       4       5       100	1915	100		63	18	38	5	60	420
1930       100       65       22       32       5       58       380         1935       100       67       24       28       5       55       360 W         1940       100       255/9       68       12       25       5       44       280 W         1700       70       55       22       42       4       36       600         1705       70       55       22       42       5       36       540 W         1710       70       52       14       38       4       20       280 W         1715       70       50       10       30       4       10       200         1720       70       295/31       45       10       18       4       5       100	1920	100		65	18	38	5	60	400
1935         100         67         24         28         5         55         360 W           1940         100         255/9         68         12         25         5         44         280 W           1700         70         55         22         42         4         36         600           1705         70         55         22         42         5         36         540 W           1710         70         52         14         38         4         20         280 W           1715         70         50         10         30         4         10         200           1720         70         295/31         45         10         18         4         5         100	1925	100		65	22	32	5	58	380
1940         100         255/9         68         12         25         5         44         280 W           1700         70         55         22         42         4         36         600           1705         70         55         22         42         5         36         540 W           1710         70         52         14         38         4         20         280 W           1715         70         50         10         30         4         10         200           1720         70         295/31         45         10         18         4         5         100	1930	100		65	22	32	5	58	380
1700         70         55         22         42         4         36         600           1705         70         55         22         42         5         36         540 W           1710         70         52         14         38         4         20         280 W           1715         70         50         10         30         4         10         200           1720         70         295/31         45         10         18         4         5         100	1935	100		67	24	28	5	55	360 W
1705         70         55         22         42         5         36         540 W           1710         70         52         14         38         4         20         280 W           1715         70         50         10         30         4         10         200           1720         70         295/31         45         10         18         4         5         100	1940	100	255/9	68	12	25	5	44	280 W
1710         70         52         14         38         4         20         280 W           1715         70         50         10         30         4         10         200           1720         70         295/31         45         10         18         4         5         100	1700	70		55	22	42	4	36	600
171570501030410200172070295/3145101845100	1705	70		55	22	42	5	36	540 W
1720 70 295/31 45 10 18 4 5 100	1710	70		52	14	38	4	20	280 W
	1715	70		50	10	30	4	10	200
1725 45 10 18 6 5 100	1720	70	295/31	45	10	18	4	5	100
	1725	`		45	10	18	6	5	100

Tabl	Table 4.         Cell Attribute Data for 11 July 1995 (continued)									
Time	ID	AzRng	MR	HMR	ST	SB	SVIL	CAR		
1730	70		50	17	22	6	16	100		
1735	70		51	17	22	6	16	100		
1740	70	332/54	53	14	25	6	22	260		
1745	70		53	14	25	6	22	2		
1750	70		50	14	22	6	16	160		
1800	3		54	18	26	10	20	400		
1810	3		55	18	30	10	24	420		
1820	3		53	12	20	10	18	300		
1825	3	322/31	50	16	20	10	20	300		
1835	3		50	18	20	10	26	500		
1840	3		50	19	20	10	27	500		
1845	3		54	24	30	10	32	620 W		
1850	3		54	12	30	10	16	400 W		
1855	3		50	10	20	10	12	300		
1900	3		50	10	20	10	12	340		
1905	3	346/40	45	10	20	10	14	600		
1910	3		40	8	20	5	12	440		
1915	3		40	8	20	5	12	440		
1920	3		45	14	30	5	22	580		
1925	3		45	14	30	5	22	580		
1930	3		52	18	24	8	18	400		
1935	3		52	18	24	8	18	400		
1940	3		45	11	22	5	18	220		
1945	3	5/37	30	13	24	8	16	440		
1920	53		45	18	30	5	10	440		
1925	53		45	18	30	5	10	440		
1930	53		50	18	30	5	20	400		
1935	53		50	18	30	5	20	460		
1940	53		55	18	30	5	40	400		
1945	53		55	18	30	5	40	360		
1950	53		57	18	30	5	44	250		
1955	53		57	18	30	5	44	360		
2000	53		60	18	44	5	38	460		
2005	53	328/40	50	18	30	5	20	280		
1935	68		55	16	20	2	20	320		
1940	68		55	11	20	2	22	320		
1945	68		55	11	20	2	22	320		
1950	68		56	16	30	2	24	300		
2000	68		55	14	20	2	24	280		
2005	68		55	14	20	2	24	280		
2010	68		60	18	22	2	24	180		

Tabl	e 4. C	ell Attribu	te Data :	for 11 Jul	y 1995	(contin	ued)	
Time	ID	AzRng	MR	HMR	ST	SB	SVIL	CAR
2015	68	157/7	60	19	25	2	24	200
2020	68		60	19	25	2	24	200
2025	58	125/7	60	10	18	2	20	200
1805	46	246/32	55	18	32	16	30	600
1810	46		55	18	32	16	30	540
1815	46		55	18	32	16	40	500
1820	46		55	18	32	16	40	500
1825	46		56	18	32	16	30	400
1830	46		45	18	32	16	18	500
1935	14	237/4	62	18	20	4	24	0
1940	14		60	18	20	4	24	0
1945	14		65	16	18	2	20	0
1950	14		66	16	18	4	20	50
1955	14		66	16	18	4	20	50
2000	14		55	4	6	2	4	10
1807	12		55	12	24	4	20	400
1812	12		55	12	24	4	26	460
1817	12		55	13	34	4	34	500
1822	12		55	14	36	4	35	500 H
1827	12		55	26	42	4	50	220 H
1832	12		55	22	40	4	34	290
1837	12		55	18	35	10	24	500
1842	12		55	16	32	4	30	340
1847	12		55	16	30	4	30	200
1852	12	269/32	55	10	28	4	30	240
1742	38	327/32	55	10	28	4	20	200
1747	38		50	20	28	4	20	200
1752	38		47	20	24	8	55	400
1757	38		50	20	24	5	55	440
1802	38		55	12	38	6	50	640
1807	38		55	12	38	6	50	600
1812	38		55	12	45	6	44	500
1817	38		55	12	45	6	44	500
1822	38		55	12	45	6	22	540
1827	38	329/28	46	20	38	6	22	370
1832	38		55	20	40	6	20	360
1837	38		55	22	40	6	24	380
1842	38		60	22	40	6	32	600
1847	38		55	22	40	6	32	480
1852	38		50	20	40	6	30	360

Tabl	e 4. C	ell Attribu	te Data :	for 11 Jul	y 1995	(contin	ued)	
Time	ID	AzRng	MR	HMR	ST	SB	SVIL	CAR
1902	38		55	17	35	6	20	500
1907	38		55	16	15	6	10	380
1912	38		55	16	15	6	10	360
1917	79		55	18	20	6	22	200
1907	79	345/18	60	15	30	2	38	320 H
1912	79		62	26	30	2	50	500 H
1917	79		63	18	30	8	40	200
1922	79		63	18	30	6	42	300
1927	79		61	16	20	2	38	260
1932	79		61	16	20	2	38	250
1937	79		65	14	18	2	32	200
1942	79	360/9	55	2	16	0	8	150
1932	59	246/6	63	17	20	4	22	260
1937	59		63	17	20	4	22	240
1942	59		63	16	20	10	24	240
1947	59		63	16	20	10	24	150
1952	59		66	16	20	4	22	150
1957	59		66	16	20	4	22	150
2002	59		55	4	10	0	8	0
1900	59		60	20	36	8	60	260
1905	59		60	20	36	5	60	400
1910	59		65	24	40	2	60	400
1915	59		60	22	38	2	60	500
1920	59		60	22	38	2	60	540
1925	59		64	23	30	2	60	370
1930	59	259/13	65	12	28	2	57	300
1715	60	326/56	55	18	22	12	20	200
1720	60		60	17	22	8	22	120
1725	60		55	13	22	5	30	300
1730	60		53	18	20	5	22	240
1735	60		50	13	20	5	20	240
1740	60		50	12	20	5	18	220
1745	60		50	12	18	5	16	220
1750	60		49	12	16	5	14	220
1755	60		48	10	16	5	10	200
1800	71		54	18	30	5	20	400
1805	71		55	18	30	5	22	500
1810	71		55	18	30	5	22	460
1815	71		55	18	30	5	20	400
1820	71		55	18	30	5	20	400
1825	71		58	18	20	5	12	520

Tabl	e 4. C	Cell Attribu	te Data :	for 11 Jul	y 1995	(contin	uea)	
Time	ID	AzRng	MR	HMR	ST	SB	SVIL	CAR
1830	71	344/48	52	18	20	5	14	300
1835	71		52	18	20	5	14	300
1840	71		59	18	32	5	30	600
1845	71		59	18	32	5	30	600
1850	71		54	18	30	5	24	480
1855	71		54	14	30	5	24	400
1900	71		52	12	32	5	10	380
1905	71	346/40	56	12	32	5	10	420
1910	71		60	14	44	5	44	440
1915	71		48	27	42	5	50	500 W
1920	71		45	10	40	5	38	380 W
1925	71		45	10	40	5	38	380
1930	71		45	10	38	5	32	300
1935	71		42	10	38	5	32	300
1940	71		42	10	38	5	32	300
1945	71	355/33	53	8	38	5	22	300
1950	71		53	8	30	5	20	240
1955	71		53	8	30	5	20	240
2000	71	359/29	53	8	20	5	10	240
1830	8	340/21	55	18	40	10	20	240
1835	8		55	18	40	5	20	240
1840	8		57	20	44	5	40	560
1845	8		57	20	44	5	40	540
1850	8		57	14	40	5	40	380
1855	8		57	14	40	5	40	380
1900	8		55	14	40	10	25	580 H
1905	8		60	24	37	5	45	380 H
1910	8		60	24	37			380
1915	8		60	18	35	5	45	240
1920	8		60	18	35	5	45	200
1925	8		60	17	28	5	40	200
1815	59	270/36	57	14	30	5	20	200
1820	59		55	27	40	5	40	390
1825	59		55	20	40	5	40	380
1830	59		55	18	42	5	44	500
1835	59		55	18	40	12	40	340
1840	59		55	18	32	14	22	200
1845	59		55	18	32	5	20	200
1850	59		55	12	30	5	20	280
1855	59		51	6	24	5	10	180
1825	8	349/11	49	14	20	5	20	300

Tabl	e 4. C	ell Attribut	te Data :	for 11 Jul	y 1995	(contin	ued)	
Time	ID	AzRng	MR	HMR	ST	SB	SVIL	CAR
1830	8		50	14	20	5	20	300
1835	8		56	18	34	12	30	220
1840	8		55	18	42	5	42	60
1845	8		55	18	42	5	38	60
1850	8		55	12	20	5	20	60
1917	36	5/23	40	10	20	5	16	200
1922	36		40	10	20	5	16	200
1927	36		42	12	22	5	20	100
1932	36		55	18	30	12	32	320
1937	36		55	18	30	10	36	360
1942	36		55	18	42	5	42	360
1947	36		55	20	30	5	35	450 W
1952	36		55	12	28	5	23	230 W
1957	36		40	12	26	5	20	200
2002	36		36	8	20	5	10	100

Table 5.	Cel	l Attribute	Data for	13 Augu	ıst 1996	(H - ha	ail W - w	vind)
Time	ID	AzRng	MR	HMR	ST	SB	SVIL	CAR
1930	5	321	57	6	40	5	38	520
1935	5		56	14	40	5	36	340
1940	5		55	14	18	5	30	240
1945	5	321/30	55	8	24	5	28	180
1950	5		55	14	30	5	28	220
1955	5		55	14	30	5	30	220
2000	5		57	10	20	2	30	220
1932	34	313	58	12	18	5	36	150
1937	34		55	19	30	5	30	200
1942	34		55	18	37	5	32	300
1947	34		55	18	40	5	40	400
1952	34	313/26	57	18	18	5	27	220
2020	1	348/22	62	20	30	2	25	220
2025	1		66	24	40	2	56	220
2030	1		65	24	40	2	55	560 W
2035	1		50	11	45	2	40	340 W
2040	1		50	10	45	2	40	380
2045	1		50	8	40	2	38	200
2050	1		52	8	38	2	38	180
2055	1		55	8	36	2	30	200
2100	1		55	10	30	2	22	380
2105	1		55	8	30	2	22	200
2110	1		55	8	30	2	22	200
2115	1	13/28	53	8	27	2	15	200
2120	1	15/29	50	5	22	2	10	170
2105	64		55	24	20	2	27	200
2110	64		60	20	20	2	23	360
2115	64		62	23	20	2	23	420 W
2120	64		65	15	20	2	15	200 W
2125	64	326/7	65	17	20	2	25	240
2130	64		67	17	20	2	27	260
2135	64		67	17	20	2	32	240
2140	64		60	17	24	2	34	420 W
2145	64		60	12	24	2	22	200 W
2150	64		55	6	24	2	28	300
2155	64		55	6	24	2	28	200
2200	64		55	6	24	2	22	200
2022	3		47	6	18	5	10	240
2027	3		50	5	18	5	14	300
2032	3		55	5	24	5	20	340
2037	3		55	18	34	5	20	600

Time	ID	AzRng	MR	for 13 Au HMR	ST	SB	SVIL	CAR
2042	3	AZRIIg	55	16	34	5	22	410
2042	3		53	10	28	5	20	380
2052	3		55	12	28	5	20	380
2052	3		55	12	27	5	15	380
2102	3	322/31	50	10	10	5	10	280
2040	60		62	12	24	5	30	280
2045	60		62	14	26	5	34	240
2055	60		57	12	30	5	30	200
2100	60		57	12	30	5	30	250
2105	60		57	18	24	10	28	400
2110	60		60	18	24	8	28	250
2115	60	320/26	65	22	22	5	28	200
2120	60		65	25	24	5	36	160
2125	60		65	25	24	5	36	180
2130	60		63	23	24	5	33	100
2135	60		60	23	24	5	35	260 V
2140	60	5/37	58	10	24	5	24	80 W
2022	3	322/31	56	18	27	5	36	200
2027	3		57	20	30	5	40	300
2032	3		57	24	36	12	40	400
2037	3		63	24	44	5	60	620
2042	3		65	24	44	5	60	560
2047	3		60	22	44	5	53	370
2052	3		60	22	44	5	54	300
2057	3		58	22	40	5	50	360
2102	3		60	20	40	5	50	390
2107	3		63	12	38	5	40	180

Time         ID           1755         7           1800         7           1805         7           1805         7           1815         7           1815         7           1820         7           1825         7           1820         7           1820         7           1820         7           1820         7           1820         7           1820         7           1830         7           1821         1           1822         1           1837         1           1842         1           1757         2           1802         2           1802         2           1812         2           1812         2           1827         2           1832         2           1832         2           1832         2           1832         2           1842         2           1857         2           1857         2           1855         34	AzRng 304/65 312/53	MR 44 48 55 55 52 55 54 55 58 58 58 58 58 58 58 58 58 58 58 58	HMR 6 13 24 8 14 15 12 10 7 13 13 13 12 15 12 10 6	ST           40           40           18           24           30           30           24           20           32           38           40           28           28	SB         SB         SB         SB         SB         SS         SS <thss< th="">         SS         SS         SS<!--</th--><th>SVIL           5           10           40           30           32           32           30           32           30           32           30           32           30           32           30           32           30</th><th>CAR 200 370 V 110 V 320 440 320 200 400 400 400 320 222</th></thss<>	SVIL           5           10           40           30           32           32           30           32           30           32           30           32           30           32           30           32           30	CAR 200 370 V 110 V 320 440 320 200 400 400 400 320 222
1800       7         1805       7         1815       7         1815       7         1820       7         1825       7         1830       7         1825       7         1830       7         1825       7         1830       7         1825       7         1830       7         1817       1         1822       1         1837       1         1842       1         1757       2         1802       2         1807       2         1812       2         1812       2         1827       2         1837       2         1837       2         1832       2         1837       2         1837       2         1837       2         1842       2         1857       2         1855       34         1840       34         1855       34         1855       34         1855       34		48 55 52 55 54 55 58 58 58 58 58 58 58 58 58	13           24           8           14           15           12           10           7           13           13           13           12           10           7           13           12           10           7           13           12           10           12           10	40           18           24           30           30           24           20           32           38           40           28           28	<b>5</b> <b>5</b> 5 5 5 2 5 5 5 5 5 5 5 5 5	10           40           30           32           32           30           32           30           32           30           32           30           30           30           30           30           30           30           30           28           26	200 370 V 110 V 320 440 320 200 400 400 400 320
1805       7         1810       7         1810       7         1815       7         1820       7         1825       7         1830       7         1825       7         1830       7         1825       7         1830       7         1831       1         1822       1         1832       1         1832       1         1832       1         1832       1         1842       1         1757       2         1802       2         1802       2         1817       2         1822       2         1837       2         1832       2         1832       2         1833       34      1842       2         1847       2         1857       2         1855       34         1840       34         1855       34         1900       34         1905       34         1910       34	312/53	55           52           55           54           55           58           58           58           58           58           58           58           58           58           58           58           58           58           58           58           58           58           58           52           54           56	24         8           14         15           12         10           7         13           13         12           15         12           10         7           13         13           12         15           12         10	18           24           30           20           32           38           40           28           28	<b>5</b> <b>5</b> <b>5</b> <b>5</b> <b>2</b> <b>5</b> <b>5</b> <b>5</b> <b>5</b> <b>5</b> <b>5</b> <b>5</b> <b>5</b> <b>5</b>	40           30           30           32           32           32           30           30           30           30           30           30           30           28           26	<b>370 V</b> <b>110 V</b> 320 440 320 200 400 400 400 320
1810       7         1815       7         1820       7         1825       7         1825       7         1830       7         1817       1         1822       1         1827       1         1832       1         1837       1         1837       1         1842       1         1757       2         1802       2         1802       2         1812       2         1812       2         1822       2         1837       2         1837       2         1832       2         1837       2         1837       2         1837       2         1837       2         1842       2         1847       2         1855       34         1840       34         1855       34         1850       34         1855       34         1900       34         1900       34	312/53	55           52           55           54           55           58           58           58           58           58           58           58           58           58           58           58           58           58           58           58           58           58           58           52           54           56	8           14           15           12           10           7           13           12           15           12           10           7           13           12           10           7           13           12           15           12           10	24           30           30           24           20           32           38           40           28           28	<b>5</b> 5 5 2 5 5 5 5 5 5 5 5	30         30           30         32           32         32           30         30           30         30           30         28           26         26	110 V           320           440           320           400           400           400           400           400
1815       7         1820       7         1825       7         1830       7         1817       1         1822       1         1827       1         1827       1         1832       1         1837       1         1832       1         1837       2         1837       2         1802       2         1807       2         1812       2         1817       2         1827       2         1837       2         1837       2         1837       2         1837       2         1837       2         1837       2         1837       2         1837       2         1842       2         1842       2         1857       2         1855       34         1850       34         1855       34         1900       34         1910       34	312/53	52           55           54           55           58           58           58           58           58           58           58           58           58           58           58           58           58           58           58           58           58           58           58           56	14         15         12         10         7         13         13         12         15         12         10	30         30         24         20         32         38         40         28         28         28	5 5 2 5 5 5 5 5 5 5 5 5	30           32           32           30           30           30           30           28           26	320 440 320 200 400 400 400 320
1820       7         1825       7         1830       7         1817       1         1822       1         1827       1         1832       1         1837       1         1837       1         1837       2         1802       2         1802       2         1802       2         1812       2         1822       2         1822       2         1837       2         1837       2         1837       2         1837       2         1837       2         1837       2         1837       2         1837       2         1837       2         1847       2         1857       2         1835       34         1840       34         1850       34         1855       34         1855       34         1900       34         1900       34	312/53	55           54           55           58           56	15         12         10         7         13         13         12         15         12         10	30         24         20         32         38         40         28         28         28	5 5 2 5 5 5 5 5 5 5 5	32           32           30           30           30           28           26	440 320 200 400 400 400 320
1825       7         1830       7         1817       1         1822       1         1827       1         1827       1         1837       1         1837       1         1837       1         1842       1         1757       2         1802       2         1807       2         1812       2         1817       2         1822       2         1837       2         1837       2         1837       2         1837       2         1837       2         1837       2         1837       2         1837       2         1842       2         1857       2         1857       2         1835       34         1840       34         1850       34         1855       34         1900       34         1900       34         1910       34	312/53	54           55           58           52           54           56	12 10 7 13 13 13 12 15 12 10	24 20 32 38 40 40 28 28	5 2 5 5 5 5 5 5 5	32           30           30           30           28           26	320 200 400 400 400 320
1830       7         1817       1         1822       1         1827       1         1832       1         1832       1         1837       1         1832       1         1837       2         1842       1         1757       2         1802       2         1807       2         1817       2         1827       2         1832       2         1832       2         1832       2         1832       2         1832       2         1832       2         1832       2         1842       2         1842       2         1852       2         1855       34         1840       34         1855       34         1855       34         1900       34         1905       34	312/53	55           58           58           58           58           58           58           52           54           56	10 7 13 13 12 15 12 10	20 32 38 40 40 28 28 28	2 5 5 5 5 5 5 5	30           30           30           28           26	200 400 400 400 320
1817       1         1822       1         1827       1         1832       1         1837       1         1837       1         1837       1         1842       1         1757       2         1802       2         1802       2         1812       2         1817       2         1822       2         1837       2         1837       2         1837       2         1837       2         1842       2         1852       2         1855       34         1840       34         1855       34         1855       34         1900       34         1905       34	312/53	58           58           58           58           35           52           54           56	7 13 13 12 15 12 10	32           38           40           40           28           28	5 5 5 5 5 5	30 30 28 26	400 400 400 320
1822       1         1827       1         1837       1         1837       1         1837       1         1837       1         1842       1         1757       2         1802       2         1807       2         1812       2         1817       2         1827       2         1832       2         1837       2         1837       2         1837       2         1842       2         1845       34         1855       34         1855       34         1900       34         1910       34	312/53	58           58           58           35           52           54           56	13       13       12       15       12       10	38           40           40           28           28	5 5 5 5	30 28 26	400 400 320
1827       1         1832       1         1837       1         1837       1         1842       1         1757       2         1802       2         1807       2         1817       2         1812       2         1822       2         1832       2         1832       2         1832       2         1832       2         1832       2         1832       2         1842       2         1845       34         1855       34         1850       34         1855       34         1900       34         1901       34		58           58           35           52           54           56	13       12       15       12       10	40 40 28 28	5 5 5	28 26	400 320
1832       1         1837       1         1837       1         1842       1         1757       2         1802       2         1807       2         1807       2         1812       2         1817       2         1822       2         1837       2         1837       2         1837       2         1842       2         1842       2         1852       2         1855       34         1840       34         1855       34         1855       34         1900       34         1901       34		58           35           52           54           56	12 15 12 10	40 28 28	5 5	26	320
1837       1         1842       1         1757       2         1802       2         1807       2         1807       2         1817       2         1812       2         1822       2         1832       2         1832       2         1832       2         1832       2         1837       2         1842       2         1852       2         1857       2         1835       34         1840       34         1850       34         1855       34         1900       34         1901       34		35 52 54 56	15 12 10	28 28	5		
1842       1         1757       2         1802       2         1807       2         1812       2         1817       2         1817       2         1822       2         1837       2         1837       2         1842       2         1852       2         1855       34         1845       34         1855       34         1855       34         1900       34         1901       34		52 54 56	12 10	28		36	~~~
1757       2         1802       2         1807       2         1812       2         1817       2         1817       2         1822       2         1837       2         1837       2         1837       2         1842       2         1852       2         1855       34         1850       34         1855       34         1900       34         1901       34		54 56	10		5		220
1802       2         1807       2         1817       2         1817       2         1822       2         1827       2         1832       2         1837       2         1842       2         1857       2         1855       34         1845       34         1855       34         1900       34         1910       34		56				20	300
1807       2         1812       2         1817       2         1822       2         1827       2         1837       2         1837       2         1842       2         1845       2         1857       2         1835       34         1840       34         1855       34         1855       34         1900       34         1901       34			6	30	5	20	300
1812       2         1817       2         1822       2         1827       2         1832       2         1837       2         1837       2         1842       2         1845       2         1857       2         1835       34         1840       34         1855       34         1855       34         1900       34         1910       34		57	0	30	5	24	200
1817       2         1822       2         1827       2         1832       2         1837       2         1837       2         1837       2         1842       2         1845       2         1857       2         1835       34         1840       34         1850       34         1855       34         1900       34         1905       34         1910       34			10	34	5	30	400
1822       2         1827       2         1832       2         1837       2         1842       2         1847       2         1852       2         1855       34         1845       34         1855       34         1855       34         1900       34         1910       34		57	14	34	5	40	400
1827       2         1832       2         1837       2         1842       2         1847       2         1852       2         1855       34         1845       34         1855       34         1855       34         1855       34         1900       34         1910       34		62	12	30	5	34	420
1832       2         1837       2         1842       2         1847       2         1852       2         1855       34         1840       34         1855       34         1855       34         1855       34         1900       34         1905       34		60	12	30	5	34	400
1837       2         1842       2         1847       2         1852       2         1857       2         1835       34         1840       34         1855       34         1855       34         1900       34         1910       34		57	12	28	5	30	350
1842       2         1847       2         1852       2         1857       2         1835       34         1840       34         1845       34         1850       34         1855       34         1900       34         1905       34         1910       34	313/48	57	6	24	5	28	240
1847         2           1852         2           1857         2           1835         34           1840         34           1845         34           1850         34           1855         34           1900         34           1905         34           1910         34		57	10	26	5	30	240
1852         2           1857         2           1835         34           1840         34           1845         34           1850         34           1855         34           1900         34           1905         34           1910         34		58	14	30	5	35	300
1857       2         1835       34         1840       34         1845       34         1850       34         1855       34         1900       34         1905       34         1910       34		58	21	40	5	44	420 V
1835       34         1840       34         1845       34         1850       34         1855       34         1900       34         1905       34         1910       34		58	8	42	5	22	200 V
1840       34         1845       34         1850       34         1855       34         1900       34         1905       34         1910       34	321/41	57	10	42	5	20	220
1845     34       1850     34       1855     34       1900     34       1905     34       1910     34		54	11	24	5	20	220
1850       34         1855       34         1900       34         1905       34         1910       34		54	20	30	5	30	360
1855         34           1900         34           1905         34           1910         34		56	24	34	10	32	410
1900         34           1905         34           1910         34		56	22	40	5	40	460
1905         34           1910         34		57	18	42	5	44	440
1910 34		57	18	44	5	48	440
		60	20	44	5	55	440
1915 34	334/32	67	24	44	5	62	480
		65	16	38	5	62	420
1920 34		65	13	36	5	50	380
1925 34		65	20	40	5	55	480
1930 34	360/26	62	22	37	5	34	290
1935 34		62	21	20	5	34	290 \

Time	ID	AzRng	MR	HMR	ST	SB	SVIL	CAF
1932	31		42	10	10	2	6	0
1937	31		40	11	11	2	6	0
1942	31		44	11	18	2	6	0
1947	31		44	12	22	2	8	0
1952	31		48	12	25	10	8	0
1957	31		53	12	26	10	6	0
2002	31		55	12	20	8	6	0
2007	31		55	8	8	2	7	0
2012	31		55	8	8	2	7	0
2017	31	245/14	54	6	6	2	3	0
1817	41	5/37	44	10	18	5	10	100
1822	41		45	10	20	5	10	100
1827	41		50	10	20	5	10	200
1832	41		52	10	22	5	10	200
1837	41		48	6	22	5	10	240
1842	41		45	10	20	5	10	240
1847	41		50	15	22	5	20	240
1852	41		55	22	26	5	20	260
1857	41		50	22	22	10	10	200
1902	41	306/30	50	22	22	18	10	100
1817	73	277/41	45	10	18	5	10	100
1822	73		45	10	20	5	10	100
1827	73		45	10	22	5	10	200
1832	73		48	8	22	5	12	100
1837	73		45	8	22	5	12	200
1842	73		45	10	18	5	12	200
1847	73		50	12	22	5	15	300
1852	73		55	22	28	5	20	360
1857	73		53	22	26	12	17	200
1902	73		50	22	24	18	15	100
1840	41	307/5	45	8	22	5	10	220
1845	41		50	8	22	5	12	240
1850	41		55	10	22	5	24	240
1855	41		55	10	20	5	12	200
1900	41		55	14	18	5	10	100
1905	41		55	18	20	5	22	100
1910	41		50	18	24	5	22	240
1915	41		57	16	26	5	23	240
1920	41		55	10	24	5	20	220
1925	41		48	14	24	8	12	200

ruore /	. Cel	l Attribute	Data 101	25 Apri	1 1997 (1	1 – nai	1 w - wii	na)
Time	ID	AzRng	MR	HMR	ST	SB	SVIL	CAR
1430	40		52	6	40	5	18	100
1435	40		52	14	40	5	18	100
1440	40		58	14	36	5	18	100
1445	40		60	14	18	5	34	200
1450	40		60	8	24	5	50	400
1455	40		60	12	26	5	53	420
1500	40		64	14	30	5	60	450
1505	40		65	14	30	5	64	300
1510	40		60	14	26	5	40	300
1515	40	306/39	55	10	20	5	28	300
1430	24		57	23	42	5	50	300
1435	24		57	23	42	5	52	500
1440	24		60	25	42	5	52	520
1445	24		59	25	42	5	50	500
1450	24		59	28	44	10	40	360
1455	24		60	26	42	10	40	240
1500	24		60	18	44	5	38	100
1445	36	284/52	60	10	30	5	32	100
1450	36		60	10	30	5	32	140
1455	36		59	10	32	5	36	200
1500	36		60	22	42	5	50	400
1505	36		65	25	44	5	64	500
1515	36		65	14	40	5	40	240
1520	36		60	14	38	5	35	260
1525	36		57	14	38	5	30	460
1530	36		55	14	36	5	30	420
1535	36		50	14	30	5	30	420
1540	36		50	12	30	10	25	400
1545	36		29	10	25	10	18	220
1545	19	326/27	57	18	34	5	28	200
1550	19		56	22	34	10	32	220
1555	19		60	17	32	5	40	400
1600	19		60	17	18	5	26	300
1605	19		64	18	38	5	40	200
1610	19		64	18	40	5	40	200
1615	19		60	12	40	5	34	100
1425	3	306/52	58	18	32	5	44	400
1430	3		58	22	44	5	50	440
1435	3		58	21	42	5	55	520
1440	3		58	17	40	10	40	330
1445	3	322/31	62	25	40	5	52	440
1500	7		60	24	42	5	50	500

1 401	le /. C	Cell Attribut	le Dala	101 23 Ap	111 1997	(contin	lueu)	
Time	ID	AzRng	MR	HMR	ST	SB	SVIL	CAR
1505	7		60	24	44	5	24	220
1510	7		60	22	44	5	38	400
1515	7		60	12	42	5	50	600
1520	7		60	20	40	5	30	420
1525	7		60	20	40	5	40	340
1530	7		63	14	40	5	60	400
1535	7		62	14	40	5	55	440
1540	7		62	14	38	5	55	440
1545	7		60	6	38	5	52	480
1550	7	5/37	60	22	36	5	54	290
1430	27		55	10	24	5	20	200
1435	27		52	5	24	5	18	240
1440	27		55	14	30	5	30	300
1445	27		57	14	34	5	34	300
1450	27	328/33	57	10	34	5	34	400
1455	27		57	18	42	5	40	420
1500	27		60	22	42	5	42	450
1505	27		60	26	44	5	50	480
1510	27		64	27	44	5	65	540 V
1515	27		60	16	40	5	45	300 V
1520	27		60	15	40	5	38	300
1525	27		57	15	38	5	35	240
1425	2		50	17	34	5	40	260
1430	2		57	12	40	5	33	180 H
1435	2	314/45	57	24	44	5	50	440 I
1440	2		57	18	44	10	50	300
1445	2		62	24	42	5	55	520
1450	2		60	26	44	5	55	500 V
1455	2		58	18	44	18	40	200 V
1500	2		60	18	44	5	30	400
1505	2		60	20	44	5	35	400
1510	2		60	18	40	5	35	300
1515	2		60	16	40	5	40	280
1520	2		64	24	44	5	60	400
1525	2		64	20	44	5	60	400
1530	2		60	12	44	5	60	410
1535	2		60	12	40	5	60	430
1540	2	351/34	60	12	44	5	60	440
1545	2		57	6	40	5	60	500
1550	2		55	20	38	5	62	330
1435	22	300/44	57	20	42	5	50	220
1440	22		58	20	41	7	52	260

Time	ID	AzRng	MR	HMR	ST	SB	SVIL	CAF
1445	22		62	20	41	7	50	300
1450	22		60	24	43	5	57	330
1455	22		57	26	41	14	35	400
1500	22		60	22	41	8	30	400
1509	22		60	12	41	5	55	370
1515	22		62	20	38	5	38	330
1520	22	325/35	65	14	38	5	62	200
1507	20	306/39	57	12	42	5	60	260
1512	20		58	20	40	5	50	460
1517	20		58	20	40	5	45	400
1522	20		62	14	41	5	30	220
1527	20		60	12	40	5	15	200
1440	50	348/51	53	14	18	12	20	180
1445	50		55	18	32	8	38	240
1450	50		56	18	36	18	32	200
1455	50		57	12	22	8	26	140
1500	50		57	8	38	8	40	300
1505	50		54	8	36	5	20	200
1510	50		50	8	30	5	17	50
1515	50		45	8	25	5	12	30
1520	39		64	20	40	5	55	180
1525	39		60	12	38	5	60	400
1530	39		60	13	40	5	60	410
1535	39		60	13	40	5	60	410
1540	39		58	10	38	5	60	400
1545	39		60	12	38	5	55	420
1550	39		60	6	37	5	50	240
1555	39	318/24	60	22	34	5	62	390
1600	39		60	18	18	5	38	200
1427	12	304/53	58	18	32	5	42	400
1432	12		58	22	42	5	46	440
1437	12		58	22	42	5	54	500
1442	12		59	20	41	8	50	480
1447	12		60	18	40	12	44	300
1452	12		62	26	40	5	50	420
1457	12		60	24	40	5	60	520
1502	12		60	25	42	18	35	200
1507	12		60	20	42	5	60	600
1512	12		60	10	40	5	30	200
1517	12		64	15	40	5	35	300
1522	12		64	20	40	5	60	400
1527	12		62	14	40	5	55	400

	<u> </u>	ell Attribu	te Dutu	<u>101 25 11</u> p	<u> </u>	(contin	ilucu)	
Time	ID	AzRng	MR	HMR	ST	SB	SVIL	CAR
1532	12		62	12	40	5	58	420
1537	12		60	10	40	5	60	460
1542	12		60	14	42	5	58	420
1547	12		60	15	40	5	60	300
1552	12		60	24	37	5	58	200
1557	12		58	19	22	5	40	200
1447	27	304/42	55	18	40	5	40	200
1452	27		62	24	42	5	62	420 V
1457	27		60	12	42	16	30	300 V
1502	27		64	22	40	5	30	360
1507	27		62	21	38	5	30	350
1512	27		64	14	38	5	30	420
1517	27	322/28	65	19	40	5	64	320
1420	13	335/71	55	17	30	6	35	200
1425	13		55	15	40	6	33	200
1430	13		60	10	40	6	32	200 H
1435	13		60	18	50	20	44	400 H
1440	13		60	16	44	20	44	380 H
1445	13		62	26	44	20	60	200 H
1450	13		63	25	47	6	60	400
1455	13	346/66	55	24	47	6	60	260
1422	6	307/65	55	24	30	6	20	100
1427	6		57	6	36	6	40	400
1432	6		57	20	38	8	38	120
1437	6		57	20	40	18	30	160
1442	6		57	20	42	18	34	340 V
1447	6	318/61	57	10	44	6	22	130 V
1422	7	298/57	55	12	30	6	52	280
1427	7		57	18	36	6	58	400
1432	7		57	20	38	6	58	440
1437	7		57	22	42	6	58	480
1442	7		57	24	44	6	60	540 V
1447	7	315/54	60	12	40	12	48	280 V
1452	7		62	22	40	6	57	500
1457	7		57	26	40	16	59	360
1427	47	299/62	55	14	30	5	29	300
1432	47		55	14	32	5	31	220 H
1437	47		62	27	40	5	47	520 H
1442	47		55	23	28	5	39	280
1447	47	317/56	55	12	38	5	27	440
1452	47		55	12	35	5	27	400
1457	47		60	10	30	5	30	300

Tabl	Table 7. Cell Attribute Data for 23 April 1997 (continued)												
Time	ID	AzRng	MR	HMR	ST	SB	SVIL	CAR					
1427	17	320/72	60	10	30	5	30	300					
1432	17		57	12	50	5	40	180					
1437	17		62	30	44	22	40	200					
1442	17		62	22	46	5	40	430					
1447	17	339/63	62	22	46	5	12	250					
1552	17	344/59	64	28	50	5	65	440					