This resource assessment is designed to gather and display information specific to Emery County, Utah. This report will highlight the natural and social resources present in the county, detail specific concerns, and be used to aid in resource planning and target conservation assistance needs. This document is dynamic and will be updated as additional information is available through a multi-agency partnership effort. The general observations and summaries are listed first, followed by the specific resource inventories.

Contents

Observations and Summary

Land Use

Resource Concerns - Soils

Resource Concerns - Water

Resource Concerns - Air, Plants, Animals

Resource Concerns - Social and Economic

Survey Results

Footnotes/Bibliography





Introduction

Emery County is located in southeastern Utah. It encompasses 4,452 square miles of richly diversified landscapes: spectacular red rock canyons, high alpine mountain meadows, pristine desert wilderness, delightful trout streams and lakes, challenging white water rivers, and rugged badlands.

Emery County also contains a wealth of prehistoric civilization treasures with a world-renowned dinosaur quarry, unique Native American rock art and artifacts, pioneer cabins, wild West outlaw hideouts, and part of the Old Spanish Trail.

Emery County's economy was built and remains founded today on agriculture, livestock production, coal mining, and coal-fired electric power generation.

Equal Opportunity Providers and Employers.







Inside of this county there are 460 farms with a total of 38,679 acres. Approximately 25% of these farms are greater than 50 acres. In this county there is about 35,000 acres of irrigated land.

Average low winter temperatures: 19.8 degrees; average high summer temperatures: 81.6 degrees; average precipitation: 7 inches per year.

General Land Use Observations

Grass / Pasture / Hay Lands

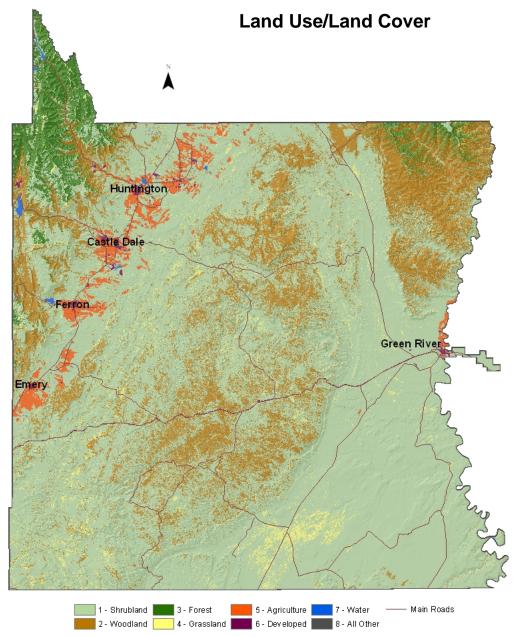
- Complications related to overgrazing include poor pasture condition, soil compaction and water quality issues.
- Control of noxious and invasive plants is an ever increasing problem.
- The small, part-time farms are less likely to adopt conservation due to cost and low farm income.

Mountains

- In Emery County there are various mountain ranges and hills. Although they are undeveloped they are wonderful scenery.
- The highest point in Emery County is 10,743 feet.

Resource Assessment Summary

Categories	Concern high, medium, or low	Description and Specific Location (quantify where possible)
Soil	medium	Sheet and Rill, Wind, Contaminants Salts and Other Chemicals
Water Quantity	high	Reduced Capacity of Conveyances by Sediment Deposition, Excessive Runoff, Flooding, or Ponding
Water Quality Ground Water	medium	Excessive Salinity in Groundwater
Water Quality Surface Water	high	Excessive Salinity in Surface Water, Colorado River Excessive Salinity
Air Quality	low	No real concerns
Plant Suitability	low	Plants not adapted or suited
Plant Condition	low	Noxious and Invasive Plants
Fish and Wildlife	medium	Inadequate Water
Domestic Animals	low	Inadequate Stock Water, Inadequate Quantities and Quality of Feed and Forage
Social and Economic	low	Full Time vs Part Time Agricultural Communities, Urban Encroachment on Agricultural Land

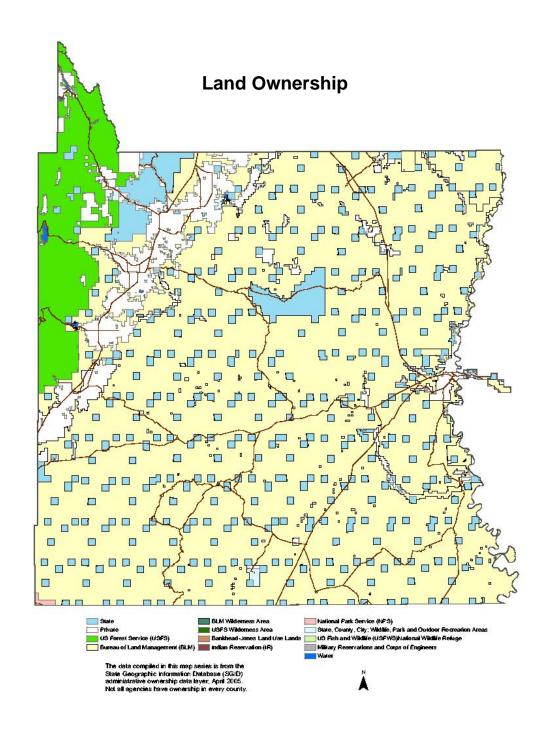


Land Cover/Land Use		
	Acres	%
Grain Crops	1,250	0%
Grass/Pasture/Haylands	42,500	2%
Orchards/Vineyards	20	0%
Shrub/Rangelands	1,995,000	97%
Water	435	0%
Developed	7,823	0%
Wetlands	530	0%
Emery County Totals *b	2,047,558	100%

*a: Estimate from Farm Service Agency records and include CRP/CREP. *b: Totals may not add due to rounding and small unknown acreages.

Special Considerations for Emery County:

- Spruce beetle infestation forces closure of Ferron Reservoir campground in June of 2001.
- Grass/Pasture/Hay includes approximately:
 - o 9,800 acres of pasture
 - o 16,100 acres of hay
- There are approximately 605 acres of grain
- In Emery County there are no recorded metropolitan areas.

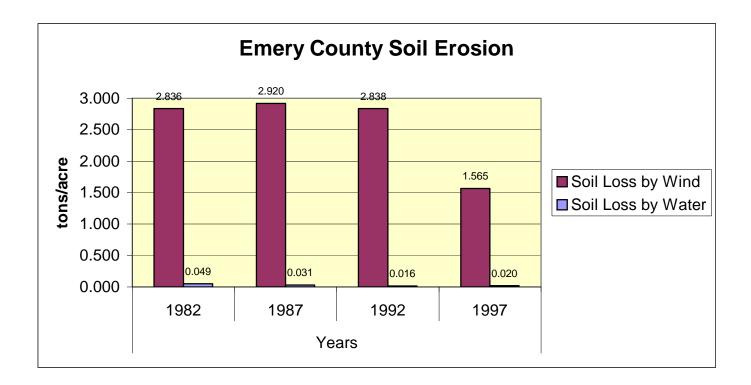


There are no digitized soil surveys for Emery County; therefore, Prime & Unique Farm Land and Land Capability Class on Cropland and Pasture will not be determined.

Resource Concerns - SOILS

Categories	Specific Resource Concern / Issue	Crop	Hay	Pasture	Grazed Range	Grazed Forest	Pasture Native/Naturalized	Wildlife	Watershed Protection	Forest	Headquarters	Urban	Recreation	Water	Mined	Natural Area
	Sheet and Rill	Х	Х	Х	Х	Х	Х	Х	Х	Х	Х	Х	Х	Х	Х	Х
	Wind	Х	Х	Х	Χ	Х	Χ	Х	Х	Х	Х	Х	Х	Х	Х	Х
	Ephemeral Gully				Χ	Χ	Χ			Χ			Χ		Х	Х
	Classic Gully	Х	Х	Х	Χ	Χ								Х	Х	Х
Soil Erosion	Streambank			Х	Χ	Х		Х	Х				Х	Х	Х	Х
	Shoreline															
	Irrigation-induced	Х	Х	Х												
	Mass Movement				Х	Х				Х						
	Road, roadsides and Construction Sites				Χ	Χ	Χ			Χ						Х
	Organic Matter Depletion	Х	Х	Х												
	Rangeland Site Stability				Х	Х				Х						
	Compaction	Х	Х													
	Subsidence															
	ContaminantsSalts and Other Chemicals	Х	Х	Х	Χ	Х	Χ	Х	Х	Х	Х	Х	Х	Х	Х	Х
	Contaminants: Animal Waste and Other															
	OrganicsN															Ш
Soil Condition	Contaminants: Animal Waste and Other															
Son Condition	OrganicsP															
	Contaminants: Animal Waste and Other															
	OrganicsK															
	Contaminants : Commercial FertilizerN															
	Contaminants : Commercial FertilizerP															
	Contaminants : Commercial FertilizerK															\Box
	ContaminantsResidual Pesticides															\Box
	Damage from Sediment Deposition															17

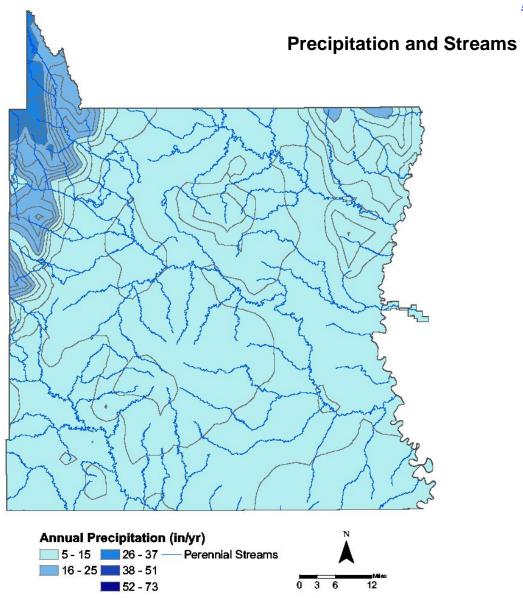
Soil Erosion



- Sheet and rill erosion by water on the subbasin croplands and pasturelands have been reduced by 1.27 tons of soil per acre from 1982 to 1997.
- NRI estimates indicate 1,400 acres of the subbasin agricultural land s still had water erosion rates above a sustainable level in 1997.
- Controlling erosion not only sustains the long-term productivity of the land, but also affects the amount of soil, pesticides, fertilizer, and other substances that move into the nation's waters.
- Through NRCS programs many farmers and ranchers have applied conservation practices to reduce the effects of erosion by water. As a result, erosion rates on croplands and pasturelands fell from 0.049 to 0.020 tons/acre/year from 1982 to 1997.

Resource Concerns – WATER

Categories	Specific Resource Concern / Issue	Crop	Нау	Pasture	Grazed Range	Grazed Forest	Pasture Native/Naturalized	Wildlife	Watershed Protection	Forest	Headquarters	Urban	Recreation	Water	Mined	Natural Area
	Water Quantity – Rangeland Hydrologic Cycle															
	Excessive Seepage															
	Excessive Runoff, Flooding, or Ponding	Х	Х	Х	Х	Х	Х	Χ	Х	Х	Х	Х	Х	Х	Х	Х
	Excessive Subsurface Water															
	Drifted Snow															
	Inadequate Outlets															
Water Quantity	Inefficient Water Use on Irrigated Land	Х	Х	Х	Х	Х	Х	Х	Х	Х	Х	Х	Х	Х	Х	Х
Water Guartity	Inefficient Water Use on Non-irrigated Land															
	Reduced Capacity of Conveyances by Sediment Deposition	х	х	х	х	х	х	х	х	х	х	х	х	х	х	х
	Reduced Storage of Water Bodies by Sediment Accumulation				х	х	х		х					х	Х	х
	Aquifer Overdraft															
	Insufficient Flows in Watercourses															
	Harmful Levels of Pesticides in Groundwater	Î														
	Excessive Nutrients and Organics in Groundwater															
Water Quality,	Excessive Salinity in Groundwater	Х	Х	х	Х	Х	Х	Х	х	Х	Х	Х	Х	Х	Х	х
Groundwater	Harmful Levels of Heavy Metals in Groundwater															
	Harmful Levels of Pathogens in Groundwater															
	Harmful Levels of Petroleum in Groundwater															
	Harmful Levels of Pesticides in Surface Water	l														
	Excessive Nutrients and Organics in Surface Water															
	Excessive Suspended Sediment and Turbidity in Surface Water															
Water Quality,	Excessive Salinity in Surface Water	х	х	х	х	х	х	х	х	х	х	х	х	х	Х	Х
Surface	Water Quality – Colorado River Excessive Salinity	Х	Х		Х	Х	Х	X	Х	Х	Х		X	X	Х	Х
24.1400	Harmful Levels of Heavy Metals in Surface Water	Ė	Ť						Ė		ļ	Ė				
	Harmful Temperatures of Surface Water															
	Harmful Levels of Pathogens in Surface Water	I														
	Harmful Levels of Petroleum in Surface Water															



		ACRES	ACRE-FEET
Irrigated Adjudicated	Surface Surface		574,016.00
Water Rights	Total Irrigated Adjudicated Water Rights	143,504.00	574,016.00
Water Rights	USGS 09330500 Muddy Creek near Emery		24,889
Stream Flow Data	0000 0900000 Midday Creek flear Efficiery	May-Sept Yield	9,176.00
Stream Flow Data			
		MILES	PERCENT
Stream Data	Stream Data Total Miles - Major (100K Hydro GIS Layer)		n/a
	303d (DEQ Water Quality Limited Streams)	435.20	9%

	Irrigation Efficiency:	<40%	40 - 60%	>60%
Percentage of Total	Cropland	65%	25%	10%
Acreage	Pastureland	65%	30%	5%

Watersheds & Total Maximum Daily Load (TMDL)

Wat	Watershed Projects, Plans, Studies and Assessments											
NRCS Water	shed Projects	NRCS Watershed Plans, Studies & Assessment										
Name	Status	Name Status										
Muddy Creek	Under Way	Green River Salinity	Underway									
Price-San Rafeal River	Completed	Area Wide Plan Study										
DEQ 1	TMDL's	NRCS Comprehensive Nu	trient Management Plans									
Name	Status	Number	Status									
		3	Planned									
	EPA Approved - 2004		Implemented									

AFO/CAFO

Animal Feeding Operations (A	AFO)					
Animal Type	Dairy	Feed Lot (Cattle)	Poultry	Swine	Sheep	Horses
No. of Farms	25	45	2	5	30	10
No. of Animals						

Potential Confined Animal Feeding Operations (PCAFO)											
Animal Type	ype Dairy Feed Lot (Cattle) Poultry Swine Sheep										
No. of Farms	0	6	0	0	0	0					
No. of Animals											

Confined Animal Feeding Operations - Utah CAFO Permit											
Animal Type Dairy Feed Lot (Cattle) Poultry Swine Sheet											
No. of Permitted Farms	0	0	0	0	0						
No. of Permitted Animals											

Resource Concerns – AIR, PLANTS, ANIMALS

Categories	Specific Resource Concern / Issue	Crop	Нау	Pasture	Grazed Range	Grazed Forest	Pasture Native/Naturalized	Wildlife	Watershed Protection	Forest	Headquarters	Urban	Recreation	Water	Mined	Natural Area
	Particulate matter less than 10 micrometers in diameter (PM															
	10)															\vdash
	Particulate matter less than 2.5 micrometers in diameter (PM 2.5)															
	Excessive Ozone															
	Excessive Greenhouse Gas: CO2 (carbon dioxide)															
	Excessive Greenhouse Gas: N2O (nitrous oxide)															П
Air Quality	Excessive Greenhouse Gas: CH4 (methane)															
	Ammonia (NH3)															
	Chemical Drift															
	Objectionable Odors															
	Reduced Visibility															
	Undesirable Air Movement															
	Adverse Air Temperature															
Plant Suitability	Plants not adapted or suited															
	Plant Condition – Productivity, Health and Vigor															
	Threatened or Endangered Plant Species: Plant Species Listed or Proposed for Listing under the Endangered Species Act															
Plant Condition	Threatened or Endangered Plant Species: Declining Species, Species of Concern															
	Noxious and Invasive Plants															
	Forage Quality and Palatability															
	Plant Condition – Wildfire Hazard															
	Inadequate Food															
	Inadequate Cover/Shelter															
	Inadequate Water				Х	Χ										
Fish and	Inadequate Space															
Wildlife	Habitat Fragmentation															
	Imbalance Among and Within Populations															
	Threatened and Endangered Species: Species Listed or															
	Proposed for Listing under the Endangered Species Act															
	Inadequate Quantities and Quality of Feed and Forage				Х	Х										Ш
Domestic	Inadequate Shelter															Ш
Animals	Inadequate Stock Water		<u> </u>		Х	Х										Ш
	Stress and Mortality															

Noxious Weeds

Utah Noxious Weed List

The following weeds are officially designated and published as noxious for the State of Utah, as per the authority vested in the Commissioner of Agriculture under Section 4-17-3, Utah Noxious Weed Act:

- Bermudagrass** (Cynodon dactylon)
- Canada thistle (Cirsium arvense)
- Diffuse knapweed (Centaurea diffusa)
- Dyers woad (Isatis tinctoria L)
- Field bindweed (Wild Morning Glory) (Convolvulus arvensis)
- Hoary cress (Cardaria drabe)
- Johnsongrass (Sorghum halepense)
- Leafy spurge (Euphorbia esula)
- Medusahead (Taeniatherum caput-medusae)
- Musk thistle (Carduus mutans)
- Perennial pepperweed (Lepidium latifolium)
- Perennial sorghum (Sorghum halepense L & Sorghum almum)
- Purple loosestrife (Lythrum salicaria L.)
- Quackgrass (Agropyron repens)
- Russian knapweed (Centaurea repens)
- Scotch thistle (Onopordum acanthium)
- Spotted knapweed (Centaurea maculosa)
- Squarrose knapweed (Centaurea squarrosa)
- Yellow starthistle (Centaurea solstitialis)

There are no additional noxious weeds declared by Emery County (2003).

Wildlife Species of Greatest Conservation Need

The Utah Comprehensive Wildlife Conservation Strategy (CWCS) prioritizes native animal species according to conservation need. At-risk and declining species in need of conservation were identified by examining species biology and life history, populations, distribution, and threats. The following table lists species of greatest conservation concern in the county.

	AT	-RISK SPECI	ES	
	Common Name	Group	Primary Habitat	Secondary Habitat
FEDERALLY-LISTED				
	Black-footed Ferret (extirpated)	Mammal	Grassland	High Desert Scrub
	Bonytail Chub	Fish	Water - Lotic	
Endangered:	Colorado Pikeminnow	Fish	Water - Lotic	
Endangered.	Humpback Chub	Fish	Water - Lotic	
	Razorback Sucker	Fish	Water - Lotic	
	Southwestern Willow Flycatcher	Bird	Lowland Riparian	Mountain Riparian
Threatened:	Mexican Spotted Owl	Bird	Cliff	Lowland Riparian
i nireatened.	Bald Eagle (breeding)	Bird	Lowland Riparian	Agriculture
Candidate:	Yellow-billed Cuckoo	Bird	Lowland Riparian	Agriculture
Proposed:	(None)			
STATE SENSITIVE				
	Northern Goshawk	Bird	Mixed Conifer	Aspen
Conservation	Bluehead Sucker	Fish	Water - Lotic	Mountain Riparian
Agreement Species:	Roundtail Chub	Fish	Water - Lotic	
	Flannelmouth Sucker	Fish	Water - Lotic	
	Burrowing Owl	Bird	High Desert Scrub	Grassland
	Ferruginous Hawk	Bird	Pinyon-Juniper	Shrubsteppe
	Greater Sage-grouse	Bird	Shrubsteppe	
Species of Concern:	Kit Fox	Mammal	High Desert Scrub	
	Townsend's Big-eared Bat	Mammal	Pinyon-Juniper	Mountain Shrub
	Western Toad	Amphibian	Wetland	Mountain Riparian
	White-tailed Prairie-dog	Mammal	Grassland	High Desert Scrub

^{*}Definitions of habitat categories can be found in the Utah Comprehensive Wildlife Conservation Strategy.

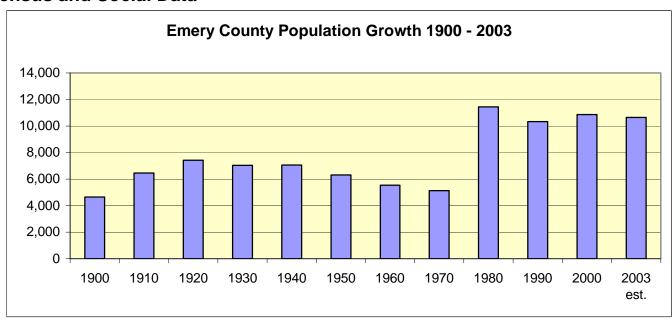
The Utah CWCS also prioritizes habitat categories based on several criteria important to the species of greatest conservation need. The top ten hey habitats state-wide are (in order of priority):

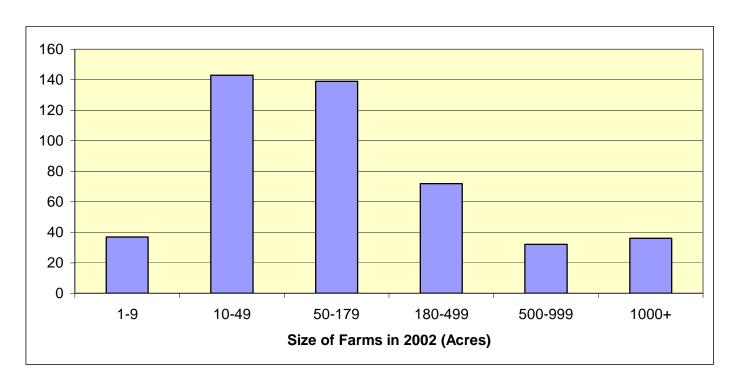
- 1) Lowland Riparian (riparian areas <5,500 ft elevation; principal vegetation: Fremont cottonwood and willow)
- 2) **Wetland** (marsh <5,500 ft elevation; principal vegetation: cattail, bulrush, and sedge)
- 3) **Mountain Riparian** (riparian areas >5,500 ft elevation; principal vegetation: narrowleaf cottonwood, willow, alder, birch and dogwood)
- 4) **Shrubsteppe** (shrubland at 2,500 11,500 ft elevation; principal vegetation: sagebrush and perennial grasses)
- 5) **Mountain Shrub** (deciduous shrubland at 3,300 9,800 ft elevation; principal vegetation: mountain mahogany, cliff rose, bitterbrush, serviceberry, etc.)
- 6) Water Lotic (open water; streams and rivers)
- 7) Wet Meadow (water saturated meadows at 3,300 9,800 ft elevation; principal vegetation: sedges, rushes, grasses and forbs)
- 8) Grassland (perennial and annual grasslands or herbaceous dry meadows at 2,200 9,000 ft elevation)
- 9) Water Lentic (open water; lakes and reservoirs)
- 10) Aspen (deciduous aspen forest at 5,600 10,500 ft elevation)

Resource Concerns – SOCIAL AND ECONOMIC

Categories	Specific Resource Concern / Issue	Crop	Нау	Pasture	Grazed Range	Grazed Forest	Pasture Native/Naturalized	Wildlife	Watershed Protection	Forest	Headquarters	Urban	Recreation	Water	Mined	Natural Area
Social and Economic	Non-Traditional Landowners and Tenants															
	Urban Encroachment on Agricultural Land	Х	Х	Х												
	Marketing of Resource Products															
	Innovation Needs															
	Non-Traditional Land Uses															
	Population Demographics, Changes and Trends															
	Special Considerations for Land Mangement (High State and Federal Percentage)															
	Active Resource Groups (CRMs, etc)															
	Full Time vs Part Time Agricultural Communities	Х	х	х												
	Size of Operating Units															
	Land Removed from Production through Easments															
	Land Removed from Production through USDA Programs															
Other																

Census and Social Data





Number of Farms: 459 Number of Operators:

Full-Time Operators: 253Part-Time Operators: 206

Public Survey/Questionnaire Results:

As of June 23, 2005

- Noxious Weeks
- Timber Resources (beetle kill)
- Water Quality
- Soil Quality (Salts)
- Wildlife Habitat
- Water Supply/Storage
- Prevent Wolf Reintroduction
- Endangered Species

Footnotes / Bibliography

- 1. General information about Emery County obtained from the official Emery County website: http://www.emerycounty.com/economicdevelopment/resourcebook/generalinfo/welcome.htm and the NRCS office.
- 2. Location and land ownership maps made using GIS shapefiles from the Automated Geographical Reference Center (AGRC), a Utah State Division of Information Technology. Website: http://agrc.utah.gov/
- 3. Land Use/Land Cover layer developed by the Utah Department of Water Resources. A polygon coverage containing water-related land-use for all 2003 agricultural areas of the state of Utah. Compiled from initial USGS 7.5 minute Digital Raster Graphic waterbodies, individual farming fields and associated areas are digitized from Digital Orthophotos, then surveyed for their land use, crop type, irrigation method, and associated attributes.
- 4. Prime and Unique farmlands derived from SURGO Soils Survey UT607 and Soil Data Viewer. Definitions of Prime and Unique farmlands from U.S. Geological Survey, http://water.usgs.gov/eap/env_guide/farmland.html#HDR5
- 5. Land Capability Classes derived from SURGO Soils Survey UT607 and Soil Data Viewer.
- 6. Tons of Soil Loss by Water Erosion data gathered from National Resource Inventory (NRI) data. Estimates from the 1997 NRI Database (revised December 2000) replace all previous reports and estimates. Comparisons made using data published for the 1982, 1987, or 1992 NRI may produce erroneous results. This is due to changes in statistical estimation protocols, and because all data collected prior to 1997 were simultaneously reviewed (edited) as 1997 NRI data were collected. In addition, this December 2000 revision of the 1997 NRI data updates information released in December 1999 and corrects a computer error discovered in March 2000. For more information: http://www.nrcs.usda.gov/technical/NRI/
- 7. Precipitation data was developed by the Oregon Climate Service at Oregon State University using average monthly or annual precipitation from 1960 to 1990. Publication date: 1998. Data was downloaded from the Resource Data Gateway, http://dgateway-wb01.lighthouse.itc.nrcs.usda.gov/lighthouse
- 8. Irrigated Adjudicated Water Rights obtained from the Utah Division of Water Rights.
- 9. Stream Flow data from
- 10. Stream length data calculated using ArcMap and 100k stream data from AGRC and 303d waters from the Utah Department of Environmental Quality.
- Watershed information from
- 12. The 2003 noxious weed list was obtained from the State of Utah Department of Food and Agriculture. For more information contact Steve Burningham, 801-538-7181 or visit their website at http://ag.utah.gov/plantind/noxious_weeds.html

- 13. Wildlife information derived from the Utah Division of Wildlife Resources' Comprehensive Wildlife Conservation Strategy (CWCS) (http://wildlife.utah.gov/cwcs/) and from the Utah Conservation Data Center (http://dwrcdc.nr.utah.gov/ucdc/).
- 14. County population data from the U.S. Census Bureau, Utah Quick Facts, http://quickfacts.census.gov/qfd/states/49000.html
- 15. Farm information obtained from the National Agricultural Statistics Service, 2002 Census of Agriculture. http://www.nass.usda.gov/census/census02/volume1/index2.htm