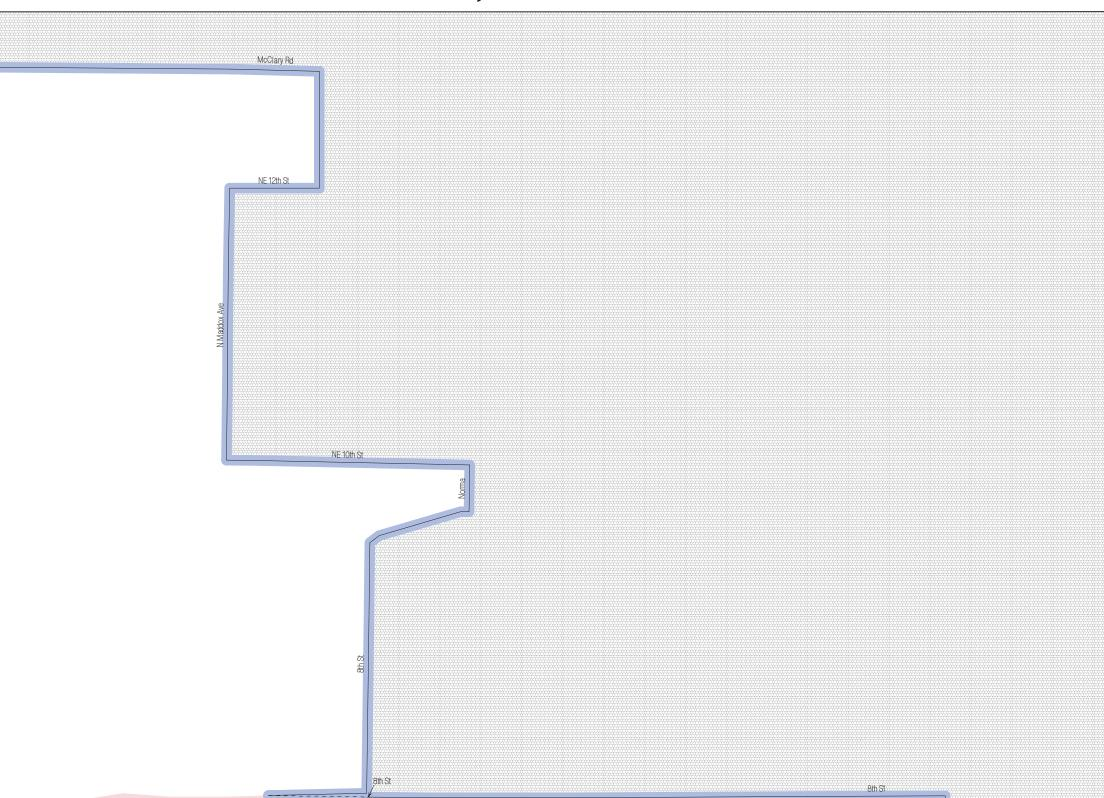



URBAN CLUSTER OUTLINE MAP (CENSUS 2000) Dumas, TX

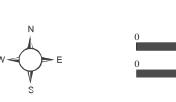


Dumas, TX 24904


StHwy 152 (1st St)

Dumas 21556





E 19th St





LI	EGEND		
SYMBOL DESCRIPTION / SYMBOL	NAME STYLE		
International	CANADA		
AIR (Federal) ¹	L'ANSE RES (1880)		
Trust Land / Home Land	T1880		
OTSA / TDSA / ANVSA	KAW OTSA (5340)		
Tribal Subdivision	SHONTO (620)		
AIR (State) ¹	Tama Res (4125)		
SDAISA	Lumbee (9815)		
ANRC	NANA ANRC 52120		
Urbanized Area	Baltimore, MD 04843		
Urban Cluster	Tooele, VT 88057		
State or Statistically Equivalent Entity	NEW YORK 36		
County or Statistically Equivalent Entity	ERIE 029		
Minor Civil Division (MCD) ¹	Pike Twp 59742		
Census County Division (CCD)	Kula CCD 91890		
Consolidated City	MILFORD 47500		
Incorporated Place ¹			
	Rome 63418		
Census Designated Place (CDP)			
	Zena 84187		

boundaries.				
ABBREVIATION REFERENCE: AIR = American Indian Reservation; Trust Land = Off-Reservation Trust Land; Home Land = Hawaiian Home Land; OTSA = Oklahoma Tribal Statistical Area; TDSA = Tribal Designated Statistical Area; ANVSA = Alaska Native Village Statistical Area; Tribal Subdivision = American Indian Tribal Subdivision; SDAISA = State Designated American Indian Statistical Area; ANRC = Alaska Native Regional Corporation				
FEATURE	SYMBOL	FEATURE	SYMBOL	
Major Roads	1-95	Stream or Shoreline ²	Rock Creek	
Other Roads ²	Marsh Ln	Large River or Lake	Spring Lake	
Railroad ²	+++++++++++++++++++++++++++++++++++++++	Military Installation	Fort Hood	
Pipeline or Power Line ²				
Ridgeline or other physical feature ²		Outside Subject Area		
Nonvisible Boundary ²		Major Airports	+ BWI	
Other Boundary Feature ³				
¹ A 'o' following an entity name indicates that the entity is also a false MCD; the false MCD name is not shown.				

 $^{\rm 2}$ Feature shown only when coincident with the subject urbanized area / urban cluster boundary. 3 Feature coincident with the boundary of an entity other than the subject urbanized area / urban cluster.

URBAN CLUSTER OUTLINE MAP (Census 2000) Dumas, TX (24904) Map Sheet: 1 (Total Sheets: 1)