

Figure 23A. Plot Showing soil volumetric water content for surface 20 cm for the lower (depositional) site at the Watershed 2 Nelson Farm, in northwestern Mississippi f for the period March 4, 1997 through June 20, 1997.

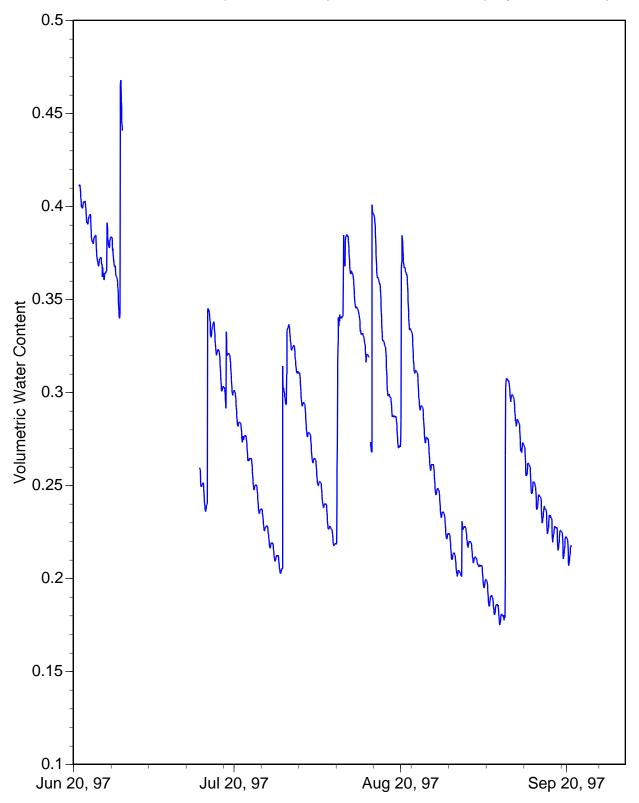


Figure 23B. Plot Showing soil volumetric water content for surface 20 cm for the lower (depositional) site at the Watershed 2 Nelson Farm, in northwestern Mississippi f for the period June 21, 1997 through September 20, 1997.

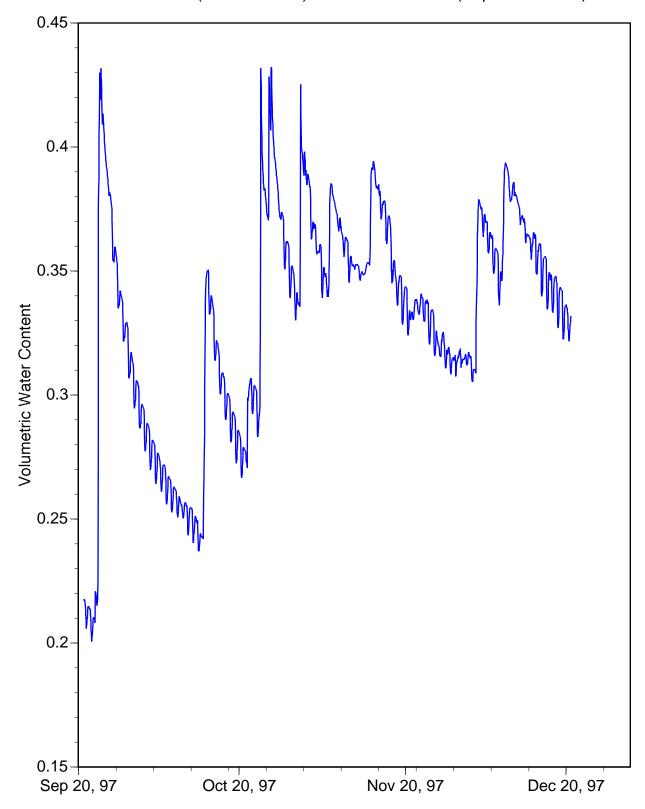


Figure 23C. Plot Showing soil volumetric water content for surface 20 cm for the lower (depositional) site at the Watershed 2 Nelson Farm, in northwestern Mississippi f for the period September 21, 1997 through December 20, 1997.

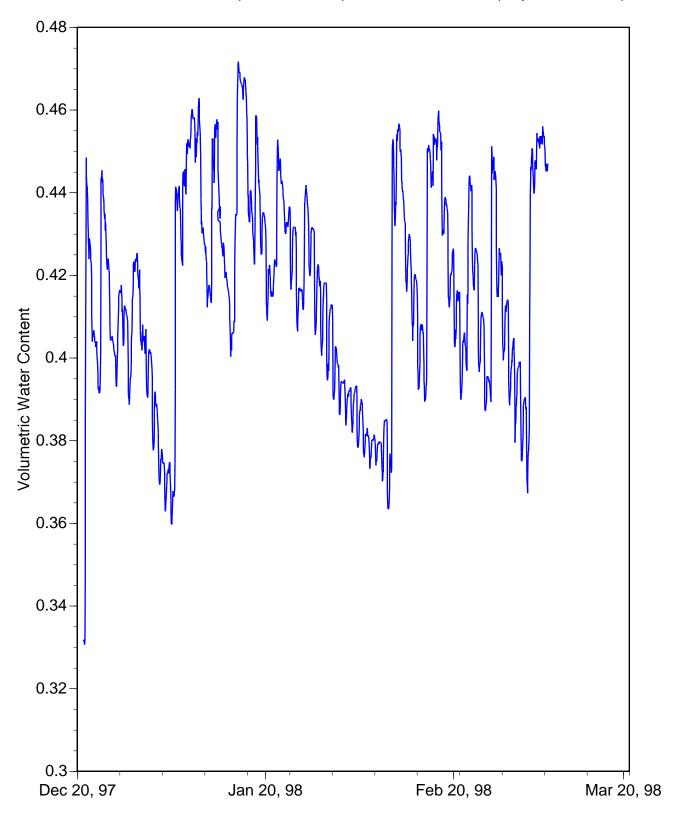


Figure 23D. Plot Showing soil volumetric water content for surface 20 cm for the lower (depositional) site at the Watershed 2 Nelson Farm, in northwestern Mississippi f for the period December 21, 1997 through March 21, 1998.