Transition from TSDIS to the Precipitation Processing System



John Kwiatkowski, Erich F. Stocker, Yimin Ji, John Stout, Joyce Chou, Patty McCaughey, Owen Kelley, Tony Stocker, Michael Hensley, and Steve Bilanow Precipitation Processing System (PPS), NASA Goddard. Contact: helpdesk@pps-mail.gsfc.nasa.gov

Introduction The Precipitation Processing System (PPS) will take over the operational production of TRMM Version 6 data. PPS will be used to process future versions of TRMM data as well as data from the Global Precipitation Measurement (GPM) mission at NASA.

The TRMM Science Data Information System (TSDIS) has generated the NASA TRMM products since launch in 1997. While automated, TSDIS is a single satellite system with little flexibility to incorporate new data sources. As the TRMM mission progressed the Precipitation Measuring Missions (PMM) Science team became able to incorporate new data sources and more complex precipitation retrieval schemes. In addition, NASA's Global Precipitation Measurement (GPM) mission will require the ability of the data system to incorporate data from multiple satellites at different rates, spatial resolutions and sources. As a response to these requirements, the Precipitation Processing System has been created to take on Version 6 and future TRMM processing and will be used as the processing system at NASA for GPM data.

PPS for TRMM Version 6 Processing An initial build of the PPS system with similar functionality to TSDIS will be used for processing TRMM Version 6 data. This system is designated PPS-- and is a subset of the planned functionality of the full PPS for GPM PPS-- runs on clusters of commodity PC's running Linux and legacy SGI systems.

Production System Hardware (Creation of retrieval products) Dual Host nodes (for redundancy)

. two dual core AMD 2216 Opteron CPU's, 8 GB of RAM.

 96 Compute nodes single dual core AMD 2216 Opteron CPU, 6 GB of RAM

 diskless nodes running in RAM only. Scyld ClusterWorks 4.1 Beowulf software on top of CentOS 4.6 Operating System.

· 34 TB of Panasas high-speed clustered storage using DirectFlow 3.0.6 client

Storage management (Access and Archiving Across System) Host node, with two dual core AMD Opteron CPU's, 8 GB of RAM.

- 8 Compute nodes single dual core AMD Opteron CPU, 8 GB of RAM additional Gigabit ethernet connections. Approximately 800 TB of RAID 6 SATA storage
- Front-end servers
- Four Dell 2950 servers running RHEL 4.6. using PolyServer for load-balanced request servicing.

Integration and Test Environment (ITE) Experience with TRMM retrieval algorithms has shown that a test environment at the data system is an invaluable tool when evaluating

ITE Cluster Hardware

algorithm checkout

· Host node, with two dual core AMD 2216 Opteron CPU's, 8 GB of RAM. 32 Compute nodes

new retrieval methods and performing sensitivity studies during

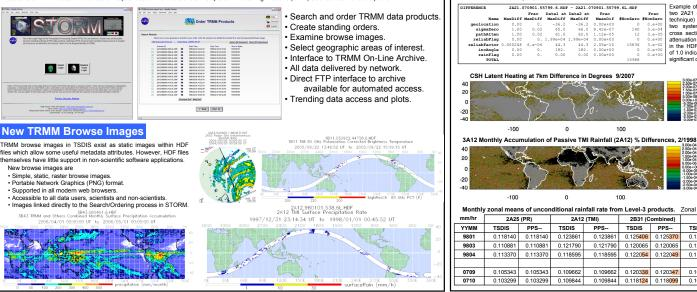
- single dual core AMD 2216 Opteron CPU, 6 GB of RAM. · diskless nodes running in RAM only.
- Scyld ClusterWorks 4.1 Beowulf software on top of CentOS 4.6 OS. 17 TB of Panasas high-speed clustered storage using DirectFlow 3.0.6

The clustered systems replace the large, expensive SGI systems of TSDIS. The PPS-- cluster is based on little-endian architecture and results in code porting issues that had to be addressed (see section at right). A legacy SGI system will remain in use for all Real-Time and L1 PR algorithm codes.

New User Interfaces for Searching and Ordering TRMM Data

STORM: Science Team On-Line Request Module.

Access to all TRMM data with full search capabilities for members of the Precipitation Measuring Missions (PMM) Science Team and the public.




TRMM Version 6 Precipitation Retrieval Algorithms in the PPS-- System

PPS-- will use a hybrid processing system combining SGI (big-endian) and PC-Linux (little-endian) computers. TRMM version 6 algorithms were intended for a big-endian platform and took advantage of some non-portable language/compiler features. This has presented porting challenges. In addition. Linux machines in PPS-- are 64-bit environments whereas the SGI is a 32 bit platform. The TRMM Version 6 algorithms have been ported to Linux with the help of the TRMM algorithm developers. In order to preserve the integrity and continuity of the TRMM Version 6 retrieval results, only code changes critical to porting were made. Several months of test data have been generated in the PPS-- system to determine that no biases or errors are introduced into the TRMM retrievals. The results of comparisons between the standard TRMM products produced in TSDIS and the test products produced in PPS-- are presented below.

Floating point calculations

The TRMM algorithms perform floating point calculations which have inherent porting issues. Rounding can be machine dependent and/or compiler dependent as in the case of FORTRAN. This has implications for any decision constructs based on floating point values such as thresholding, which then impact the final values of retrieved quantities, including rainfall rate.

- · Gridding with floating point latitude and longitude. · Scaling of values written into HDF products.
- · Algorithm decision trees:
- · Rain/no-rain detection.
 - · Surface type detection (land/ocean/coast).



two 2A21 (PIA, surface reference

technique) products between the

two systems. Note the surface

cross section and path integrated

attenuation are scaled to integers

in the HDF products. A difference

of 1.0 indicated rounding in the last

Maps

ence: 0.0015 mm

significant digit for those fields

Geolocation

The IFOVs of each instrument are

geolocated onto the Earth ellipsoid at

floating point accuracy, these differences

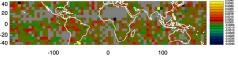
can have an impact on the final retrievals.

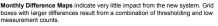
Orbital maximum difference Longitude: ± 1.5x10-5 degrees

Some algorithms are more sensitive to rounding effects. Combined algorithms that match IEOVs from the different instruments and those that depend heavily on surface type can produce outliers. In some cases the passive retrieval will determine rain over ocean but make no retrieval if the surface is changed to coast when the geolocation pushes the IFOV into another grid box in the surface type reference data.

Maps of differences or % differences (TSDIS-PPS)/TSDIS*100.0 for various monthly, gridded averages. Grev indicates a value close to zero in the middle of the color scale, while black indicates no data (no rain). Positive differences are red/yellow while negative differences are green/blue







nthly zonal means of unconditional rainfall rate from Level-3 products. Zonal Means indicate very little impact from the new system as well. Max % difference = 0.03%

								Lonar mound maioato rony		
mm/hr		2A25 (PR)		2A12 (TMI)		2B31 (Combined)		3A11 (TMI)		1
	YYMM	TSDIS	PPS	TSDIS	PPS	TSDIS	PPS	TSDIS	PPS	1
	9801	0.118140	0.118140	0.123861	0.123861	0.125 <mark>406</mark>	0.125 <mark>370</mark>	0.122688	0.1226 <mark>87</mark>] s
	9803	0.110881	0.110881	0.121790	0.121790	0.120065	0.120065	0.122172	0.122175	a
	9804	0.113370	0.113370	0.118595	0.118595	0.1220 <mark>54</mark>	0.122049	0.115658	0.115658	۱ [
										ן [
	0709	0.105343	0.105343	0.109662	0.109662	0.1203 <mark>38</mark>	0.120347	0.104491	0.10449 <mark>0</mark>] a
	0710	0.103299	0.103299	0.109844	0.109844	0.118 <mark>124</mark>	0.118 <mark>099</mark>	0.108366	0.108366] 0

Summary The TRMM algorithms are performing well in the PPS-system with no indications of errors or biases. We will continue to process and analyze test data in preparation of the PPS-- system assuming TRMM Version 6 processing duties. The exercise of porting the TRMM algorithms to Linux has provided valuable experience for both the algorithm developers and data system. This experience is beneficial for the continued development of the TRMM and GPM retrieval algorithms



3B42. 3B43 and 3G68 will be produced on Linux cluste

The Level-1 PR algorithms will be ported to Linux by JAXA. When this occurs, all algorithms will be run in the PPS-- Linux cluster environment. As of now the 1A21, 1B21 and 1C21 products in PPS -- are identical to the ones produced in TSDIS and there is no direct impact to algorithms reading these products.

Orbit Boundaries are based on a floating point representation of time. Over the period of 1511 orbits, orbit boundary times were different by 1 msec in 128 orbits. 20 orbits had orbit boundary times different by 2 msec. This results in some scans being placed in different orbits between the two systems. No scans are lost.

Level-1. Latitude and longitude are stored as single precision floating point values in the HDF products. While the changes are small and at the limit of single precision

Orbital maximum difference Latitude: ± 3.0x10⁻⁶ degrees

Instantaneous Pixel by Pixel Comparisons

Datal at Data2 at MaxDiff MaxDiff

0. -36.2 -36.2 .02 65.0 66.0 .02 61.0 62.0 0. 1.99e+04 1.99e+04

44.3 182. 0.00

0

awDiff

0.02

000248 6.e-06 0.00 0. 0.00 0.

-100

-100

Frac MeanDif #NonZero #N

100

100

15836

MeanDif 0.00e+00 8.42e-07 1.12e-05 0.00e+00

44.3 2.55e-10 182. 0.00e+00 0.00 0.00e+00

Frac

Examples of some level-2 instantaneous comparisons. Cases where the TSDIS and PPS- data agree are not shown in the figures.