### DOCKET FILE COPY ORIGINAL

RECEIVED

# Before the Federal Communications Commission Washington, D.C. 20554

NOV - 8 2002

PUBLICAL COLMAINICATIONS CONTAINSION OFFICE OF THE RECEIPTING

In the Matter of	)	MM Docket No
	)	RM
Amendment of Section 73.202(b)	)	
(Table of Allotments)	)	
FM Broadcast Stations	)	
	)	
Springfield, Tennessee and	)	
Oak Grove, Kentucky	)	
To: Assistant Chief, Media Bureau		
(A Ilocations)		

#### PETITION FOR RULE MAKING

Gary S. Smithwick, Esquire Smithwick & Belendiuk, P.C. 5028 Wisconsin Avenue, N.W. Suite 301 Washington, D.C. 20016 (202) 363-4050

Counsel for: Saga Communications of Tuckessee, LLC

## **Table of Contents**

	Page
Summary	i
Background	1
Expression of Continuing Interest	2
Springfield, Tennessee	3
Oak Grove, Kentucky	3
Tuck Showing	4
Section 307(b) Analysis	9
Other Public Interest Considerations	10
Conclusion	12

#### SUMMARY OF PETITION

Saga Communications of Tuckesscc, LLC ("Saga"), licensee of WJOT-FM,
Channel 232A, Springfield, Tennessee, seeks to reallot Channel 232A to Oak Grove,
Kcntucky, and modify the license of WJOI-FM to operate at Oak Grove. Saga shows
herein that the reallotment would be in the public interest because it would provide a first
local service to Oak Grove and would not leave Springfield without local radio service.

Springfield currently has three local stations and would be left with two local stations if
the Commission permits Saga to relocate WJOI-FM. Additionally, the public interest
would be served because WJOI-FM would greatly increase the population it will serve
and the loss area is well served by five or more services.

#### Before the

### **Federal Communications Commission**

Washington, D.C. 20554

In the Matter of	)	MM Docket No
		RM
Amendment of Section 73.202(b)	)	
(Table of Allotments)	)	
FM Broadcast Stations		
	)	
Springfield, Tennessee and	)	
Oak Grove, Kentucky	)	
To: Assistant Chief, Media Bureau		
(Allocations)		

#### **PETITION FOR RULE MAKING**

Saga Communications of Tuckessee, LLC. ("Saga"),by its attorneys, and pursuant to Section 1.420(i) of the Commission's Rules, hereby respectfully files this Petition for Rule Making to modify the Table of Allotments (47 C. F. R. \$73.202 (b)) to change the allotment of FM Channel 232A from Springfield, Tennessee, to Oak Grove, Kentucky, with a concurrent modification of the license of WJOI-FM, Springfield, Tennessee, to operate on Channel 232A at Oak Grove, Kentucky. In support whereof, the following is shown:

#### Background

1. WJOI-FM, Channel 232A, Springfield, Tennessee, is licensed to Saga. Saga requests the Commission to delete Channel 232A from Springfield and to reallot it *to* Oak Grove, Kentucky, with a concurrent modification of the license of WJOI-FM to operate on Channel 232A at Oak Grove. This change is permissible under Section 1.420(i) of the Rules, which authorizes the Commission to modify the license or permit of an FM station to specify a new

community of license where the amended allotment would be mutually exclusive with the licensee's present allotment.

2. Two factors must he demonstrated in order to change a station's city of license in a rule making proceeding: (1) the channel changes must be mutually exclusive, and (2) the rule making must not deprive a community of an existing service representing its only local transmission service. The Commission has stated that in making the determination of whether to amend the Table of Assignments it would "Lake into account the totality of the service improvements resulting from a proposed change in community of license in determining whether an allotment proposal should he approved." See Modification of FM and TV Authorizations (New Community of License), 4 FCC Rcd 4870 [66 RR 2d 877] (1989). Saga's proposal is consistent with the rules and Commission policies, i.e., the channel changes are mutually exclusive, and as shown infra, the rule making will not deprive Springfield of its only local transmission service. The proposal will result in bringing a first local service to Oak Grove, Kentucky.

#### **Expression of Continuing Interest**

- 3. If the Commission allots Channel 232A to Oak Grove, Saga will timely file an application for a minor change construction permit to operate WJOI-FM at Oak Grove, and upon grant, will pi-omptly construct and operate the facilities.
- 4. Attachment A is a Technical Exhibit, which is incorporated herein by reference, that provides the Commission with technical information about the proposed Springfield/Oak Grove channel exchange.

#### Springfield, Tennessee

5. According to the U.S. Census, Springfield had a 2000 population of 14,329 persons. Springfield has three commercial broadcast stations, WJOI-FM and WJQY(AM)<sup>1</sup>, also licensed to Saga, and WSGI(AM), 1100 kHz, 1 kW daytime, licensed to Lightning Broadcasting, LLC. Springfield will not be deprived of its only transmission service if the Commission reallots Channel 232A to Oak Grove, Kentucky, since two commercial radio stations will remain licensed to Springfield, Tennessee.

#### Oak Grove, Kentucky

6. Oak Grove is listed in the U.S. Census as a city which had a 2000 population of 7,064. The 1990 Census showed Oak Grove with 2,864 persons; therefore, in 10 years the population has more than doubled in size. Oak Grove is the second largest city in Christian County, Kentucky, which had a 2000 population of 72,265. Oak Grove has an elected mayor, an elected six member city council, a City Attorney and City Clerk. The city owns its own water and sewer systems. It has a fully staffed police department, volunteer fire department, and volunteer ambulance service. There is a Chamber of Commerce and a cable television system. Oak Grove has its own U. S. Post Office and ZIP Code, i.e., 42262. Oak Grove has commercial businesses. Schools are provided by the Christian County Board of Education. Oak Grove has health care professionals and a health care facility. Oak Grove has its own local phone directory. Oak Grove has churches.<sup>2</sup> Therefore, Oak Grove possesses the requisite "social, economic and cultural components that are commonly associated with community status." See, FM Table of

WJQY operates on 1590 kHz with 710 Watts days, 30 Watts nights

<sup>&</sup>lt;sup>2</sup> More detailed information is provided *supra* in the *Tuck* showing.

Allotments (East Hemet, CA), 67 RR 2d 146, 147 (1989). WJOI-FM would bring first local radio service to Oak Grove, since Oak Grove currently does not have a local station.

#### Tuck Showing

- 7. The Technical Exhibit shows that Oak Grove is located within the Clarksville, Tennessee-Kentucky, Urbanized Area. Oak Grove comprises only 5.6% of the Urbanized Area. From the reference coordinates at North Longitude 36" 35' 49", West Longitude 87" 14' 52" WJOI-FM would provide a city grade contour to approximately 80% of the Urbanized Area. Since Oak Grove is inside the Urbanized Area, Saga herein makes a showing pursuant to *Faye and Richard Tuck*, 3 FCC Rcd 5374 (1998), and *RKO General (KFRC)*, 5 FCC Rcd 3222 (1990) ("*Tuck-KFRC*") that stations licensed to the Urbanized Area should not be attributed to Oak Grove. Oak Grove warrants a first local service preference since it easily meets the tests set out in *Tuck-KFRC*. Oak Grove is not dependent on Clarksville, and the stations licensed to the Clarksville, Tennessee-Kentucky Urbanized Area should not be attributed to Oak Grove.
- 8. The Commission has previously determined that Oak Grove is an independent community which should be treated sufficiently separate and distinct from the Clarksville, Tennessee-Kentucky Urbanized Area and should not be credited with the aural services licensed to the Urbanized Area. See *Cadiz and Oak Grove, Kentucky*, 10FCC Rcd 10785 (1995), reconsideration denied, 11 FCC Rcd 22208 (1996) (herein "*Channel 293C3 Order*"), where the Commission authorized the licensee of WKDZ-FM, Channel 293C3, Cadiz, Kentucky, to relocate the station to Oak Grove.' Nevertheless, Saga herein provides a *Tuck* showing to update

By Memorandum Opinion and Order, Cadiz and Oak Grove, Kentucky, 16FCC Rcd 9556 (2001), the Chief, Allocations Branch, considered an application for review challenging the Channel 293C3 Order. The Channel 293C3 Order was set aside and the application for review was dismissed because the licensee of WKDZ-FM withdrew its request for the channel allotment

the information since seven years have elapsed since *Channel 293C3 Order* was decided. Saga restates the factors under which the Commission should again find that Oak Grove meets the tests in *Tuck-KFRC* that support a finding that Saga's proposal would bring a first local service to the residents of Oak Grove

- 9. To evaluate the three criteria enumerated in *Tuck-KFRC*. the Commission examines (I) the extent to which the proposed station could provide service not only to the suburban community, but also to the adjacent metropolis: (II) relative size and proximity of the suburban community to the metropolis; and (III) whether there is independence of the suburban community from the metropolis. The Commission should be judicious in its application of the *Tuck-KFRC* test to Clarksville and Oak Grove. It appears that the only reason Oak Grove is included in the Urbanized Area spawned by Clarksville is population density of the commercial corridor between Clarksville and Fort Campbell, Kentucky, which neighbors Oak Grove. This is not the typical situation where the Commission can easily apply its *Tuck-KFRC* criteria to find that a small community adjacent to a large "metropolis" is independent of that metropolis. Although Oak Grove easily meets the *Tuck-KFRC* tests, the application of the criteria should be made with the actual geopolitical characteristics of the situation firmly in mind. Each of the *Tuck-KFRC* criteria is discussed separately:
- 1. <u>Signal Population Coverage</u>. The attached Technical Exhibit shows that a Class **A** station operating from the reference coordinates would place a 60 dBu signal (primary service) over 100 percent of the Clarksville, Tennessee-Kentucky Urbanized Area which includes Oak

to Oak Grove (the licensee had separately applied for and received a construction permit for a one-step upgrade for WKDZ-FM at Cadiz.) Thus, although the allotment of Channel 293C3 to Oak Grove was set aside on other grounds, the finding that Oak Grove should not be credited

with the other aural services in the Urbanized Area was not rescinded,

Grove, Kentucky and Clarksville, Tennessee. A 70 dBu signal would serve 80% of the Urbanized Area or a population of 99,886 persons within the Urbanized Area.

II. Relative Size and Proximity. With respect to the second criterion, of relative size and proximity, Oak Grove is approximately 18 km (11 miles) north of Clarksville and has a population of 7,064 according to the 2000 census comprising 5.6% of the total population of the Urbanized Area, whereas Clarksville has a population of 103,455 which is about 14 times larger. Examination of the map of the Urbanized Area included in the Technical Exhibit reveals that Oak Grove is in the Urbanized Area simply because of population density in the comdor that connects Clarksville and Fort Campbell, Kentucky. In light of this, the fact that *Oak* Grove is NOT contiguous with Clarksville (it is 11 miles distant) should be considered with respect to the relative size and proximity factor as further proof of the separate status of Oak Grove.

III. <u>Independence of Oak Grove</u>. The Commission analyzes eight factors to determine whether a community is independent of the metropolis. Each factor is considered herein. In sum, the evidence addressing most of the factors, now, as it did in the 1995 *Channel 293C3*Order, supports a finding of independence of **Oak** Grove.

(a) The extent to which community residents work in Clarksville rather than

Oak Grove. According to the 2000 U. S. Census, the population of Oak Grove contains 3,527

workers age 16 and over. Of those, 2,561 or 73% work in Christian County, Kentucky; while
only 966 or 27% work out of stare. The majority of Oak Grove residents are military and work in
the neighboring Fort Campbell, Kentucky, area, rather than in Oak Grove. Oak Grove and Fort
Campbell are located in Christian County. Therefore, even assuming all 966 persons employed
out of state work in Clarksville, approximately 3/4 of the work force is employed in Christian
County, and not in Clarksville.

- (b) Whether Oak Grove has its own newspaper or other media that covers Oak Grove's needs and interests. Oak Grove does not have its own newspaper, but does have cable television service provided by Mediaone. Charter Communications provides cable television service to Clarksville. There are no radio or television stations licensed to Oak Grove at present.
- separate from Clarksville. There are attached letters from the mayor of Oak Grove and a member of the city council stating that Oak Grove is independent from the Clarksville Urbanized Area, and that they perceive Oak Grove as separate from the Urbanized Area. The Mayor, Jean Leavell, has been a resident of Oak Grove for 26 years and is in a position to know the perceptions of her constituents. Residents of Oak Grove are governed by the laws of Kentucky, not Tennessee, and pay their taxes to the State of Kentucky and Christian County, Kentucky. Oak Grove school children attend Kentucky schools. Residents of Oak Grove must transact government business (mamage licenses, drivers licenses, deed registrations, etc.) with the State of Kentucky and its subdivisions, not with Tennessee.
- (d) Oak Grove has its own local government and elected officials. As noted supra, Oak Grove has its own local government and elected officials. It has a mayor, city council, city attorney, city clerk and annual budget. Oak Grove is represented in the Kentucky State Legislature whereas Clarksville is represented by members of the Tennessee General Assembly. Additionally, Oak Grove residents are represented in the U.S. Congress by different members than those who represent residents of Clarksville, Tennessee.

<sup>4</sup> Attachment B, letter from Jean Leavell, Mayor, and Susan Laney, City Council Member.

- telephone company or ZIP code. Oak Grove has its own post office and ZIP code, but does not have its own telephone directory because all of the smaller communities in the region are combined into one regional telephone directory. Oak Grove listings are included in the regional directory covering Christian County. That directory does not include Clarksville. The area code for Oak Grove is 270. The area code for Clarksville is 931. The ZIP code for Oak Grove is 42262.
- (f) Oak Grove has its own commercial establishments, health facilities and transportation systems. Oak Grove has a wide variety of commercial businesses, including grocery stores, restaurants, furniture stores, banks, garages, automobile sales, mobile home sales, video rentals, liquor stores, pawn shops and dry cleaners. Health care is provided by neighboring Fort Campbell for military dependents and other health care providers not in Oak Grove.'
- advertising market. Arbitron includes Clarksville listeners in radio audience measurements for Montgomery County, Tennessee (Clarksville), but Oak Grove listeners are included in Arbitron audience measurements for Christian County, Kentucky. Therefore, Arbitron considers the communities as being in separate markets, although audience figures for both counties appear in the same survey book.
- (h) The extent to which Oak Grove relies on Clarksville for various municipal services such as police, fire protection, schools and libraries. Oak Grove has its own municipal services, which include a police department, fire department, and public library. Oak

<sup>5</sup> See Attachment C, incorporated herein by reference, copy of information on Oak Grove obtained from the internet and the Oak Grove Chamber of Commerce.

Grove school children attend schools provided by Christian County, Kentucky, not Clarksville.

changed in the 7 years that have elapsed since *Channel 293C3 Order* was released. While *Tuck-KFRC* factor one (signal population coverage) would appear to favor attributing the Urbanized Area aural services **Oak** Grove, the second factor (size/proximity of **Oak** Grove to Clarksville) and the third factor (independence of Oak Grove from the Urbanized Area) clearly support a finding of not attributing the Clarksville, Tennessee-Kentucky Urbanized Area aural services to Oak Grove. **As** stated in *Tuck*, the size and proximity of the specified community to the central city and signal population coverage are pertinent, but less significant than evidence of independence. As a result, we conclude that **Oak** Grove is sufficiently independent from the Clarksville, Tennessee-Kentucky Urbanized Area so that the aural services licensed to the Urbanized Area should NOT be attributed to **Oak** Grove.

#### Section 307(b) Analysis

11. In derermining which proposal will better serve the public interest, the Commission is guided by the allotment priorities set forth in *Revision of FM Assignment Policies and Procedures*, 90 FCC 2d 88 (1982). The FM allotment priorities are: (1) first full-time aural service; (2) second full-time aural service; (3) first local service; and (4) other public interest matters [Co-equal weight is given to priorities (2) and (3).] Under priority three, first local service, Oak Grove warrants a preference over retaining WJOI-FM as a third local service to Springfield. Retaining WJOI-FM at Springfield would not trigger priority three because Springfield already has three stations.

#### **Other Public Interest Considerations**

12. In changing its community of license, WJOI-FM proposes to relocate its transmitter site. The Technical Exhibit demonstrates that the 60 dBu (1.0 mV/m) contour of WJOI-FM at Springfield covers 1,867square kilometers, encompassing a population of 82,971 persons. WJOI-FM operating at Oak Grove would cover 2,516 square kilometers and 173,611 persons – more than double the licensed service. The Technical Exhibit indicates that there is no loss area resulting from the proposed WJOI-FM change receiving fewer than five aural services. The population within the gain area is 160,615 persons. The loss area of 1,209 square kilometers contains 69,975 persons. There are 5 AM and 9 FM stations that provide 100% coverage to the loss area. Therefore, the loss area is well-served. See, FM Table of Allotments (Douglas GA. et al.), 10 FCC Rcd 7706, 7707 (1995) (where loss area received service from at least five full-time reception services, Commission found area to be "well-served'). See also Wray and Otis, Colorado, 13 FCC Rcd 2612 (1998). The reallotment to Oak Grove will result in a significant gain in population served by the station, thus other grounds exist for granting this proposal. As noted above, since Springfield will continue to enjoy service from WJQY and WSGI, Saga's proposal will not deprive Springfield of its only local transmission service. The Commission has made allotment changes where only a daytime AM station remained in a community. See Johnstown and Altamount, New York, 13 FCC Rcd 12463 (1998) [WIZR, Johnstown, operating with 1 kW day and 28 watts at night]. Here, there will be two stations remaining in Springfield. The public interest would be served by reallotting Channel 232A to Oak Grove, Kentucky, from Springfield, Tennessee, since it would provide Oak Grove with its first local aural transmission service and enable WJOI-FM to serve greater population.

- 13. **As** shown in the attached Technical Exhibit, Oak Grove would be entirely covered by a 70 dBu or better signal from WJOI-FM. Thus, modification of the license for WJOI-FM would be consistent with the Commission's city-grade contour coverage requirements.
- 14. **As** set out in *Revision of FM Assignment Policies and Procedures, supra*, first local service to Oak Grove is greatly preferred to retaining three local services to Springfield. Thus, there would a preferential arrangement of allotments resulting from the allotment of Channel 232A to Oak Grove

WHEREFORE, Saga respectfully requests the Commission to amend Section 73.202(b) of the Commission's Rules, as follows:

	<u>Present</u>	Proposed
Springfield	Ten 232A	nessee <sup>6</sup>
		ntucky
Oak Grove	NONE	232A

- 11 -

<sup>&</sup>lt;sup>6</sup> WJQY(AM) and WSGI(AM) are to remain licensed to Springfield

#### Conclusion

IS. Saga requests the Commission to allot Channel 232A to Oak Grove, Kentucky, and modify the license of WJOI-FM to operate on FM Channel 232A at Oak Grove. If the Commission so modifies the license of WJOI-FM, Saga will timely file an application for minor change construction permit to operate WJOI-FM at Oak Grove, and upon grant thereof, Saga will construct the new facilities and operate WJOI-FM at Oak Grove, Kentucky.

Respectfully submitted,

SAGA COMMUNICATIONS OF

TUCKESSEE, LLC

Gary S. Smithwick Its Attorney

SMITHWICK & BELENDIUK, P.C.

5028 Wisconsin Avenue, N.W. Suite 301 Washington, D.C. 20016 (202) 363-4050

November 8, 2002

### **ATTACHMENT A**

#### PETITION FOR RULEMAKING

Assign Channel 232A to Oak Grove, Kentucky Delete Channel 232A from Springfield, Tennessee Order WJOI to the New Community of License

This Technical Exhibit supports the Petition For Rulemaking to assign Channel 232A to Oak
Grove, Kentucky as that community's first local service. It is proposed to delete Channel 232A from
Springfield, Tennessee'. The city of Oak Grove has a population of 7,064 persons according to the 2000
US Census. From the proposed reference point' all FM spacing per §73.207 of the Commission's Rules
are met. Additionally a station operating with maximum Class A facilities will provide the entire
community of Oak Grove with a 70 dBu or greater service

The Gain/Loss area map shows that from the reference coordinates a 60 dBu (Primary) contour will provide service to 100% of the proposed city of license. It will place a 60 dBu signal over 100% of Clarksville, Tennessee and Fort Campbell, Kentucky. It will also provide 60 dBu coverage over 100% of the Clarksville Urbanized Area.

Oak Grove is located inside the Clarksville. Tennessee Urbanized Area and comprises 5.6% of the total Urbanized Area. This area has a 2000 population of 124.857 persons. The proposed facility will provide a 70 dBu contour to 80% of the Urbanized Area or a population coverage of 99,886 persons.

Major communities within the Clarksville Urbanized Area are the City of Clarksville (103.455). City of Oak Grove (7,064) and the census designated place of Fort Campbell, North (14,338).

The center of Clarksville, Tennessee is located approximately 18 kilometers (11 miles) south of the center of Oak Grove. Clarksville is about 14.5 times larger in population than Oak Grove. A map is attached to this exhibit, which shows the proposed 70 dBu coverage of the Urbanized Area.

The population within the WJOI-FM 60 dBu licensed facility is 82,971 covering an area of 1,867 sq km. The population of the proposed facility will more than double to 173,611 with the area increasing to 2,516 sq. km. The population within the 1,858 sq km gain area is 160,615 persons. The loss area of 1.209 sq km area has a population of 69,975 persons. We show in the attached Gain/Loss Area Study

<sup>2</sup> Proposed Channel 232A Reference Point North Latitude 36" 35' 49". West Longitude 87° 14' 52"

<sup>&</sup>lt;sup>1</sup> Springfield will continue to receive local service from WSGI. 1100 kHz and WDBL, 1590 kHz

map where there are 5 **AM** and 9 FM stations that provide 100% coverage to the **loss** area. Therefore. the **loss** area remains adequately served.

Bromo Communications, Inc.

William G. i Drewy

#### WJOI-FM

Channel 232A - 94.3 mHz Oak Grove, Kentucky October 2002

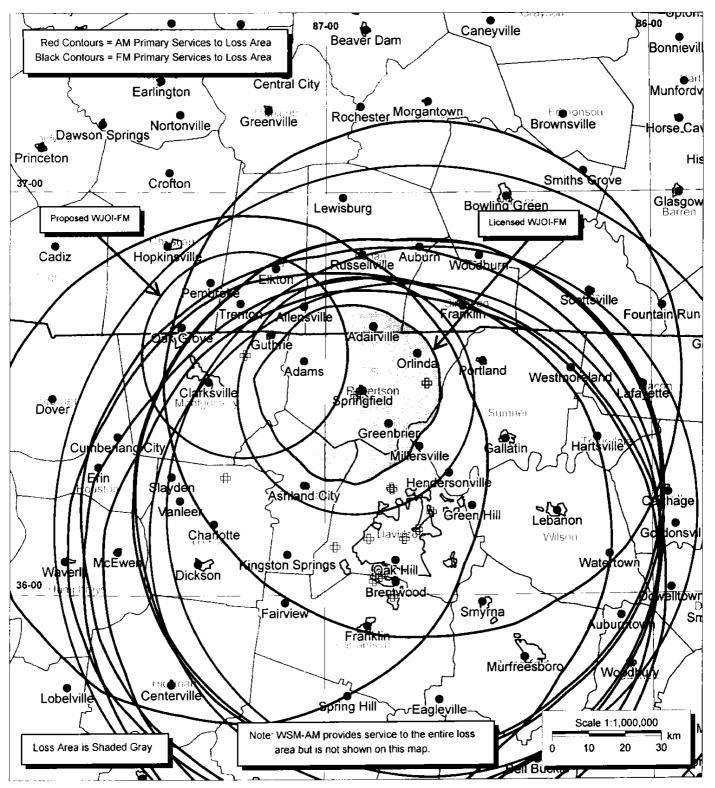
## TABULATION OF PRIMARY SERVICES TO LOSS AREA

#### AM Primary Services to Loss Area

WAMB (AM) 1160 kHz, Donelson, Tennessee WDBL (AM) 1590 kHz, Springfield, Tennessee WENO (AM) 760 kHz, Nashville, Tennessee WSM-AM 650 kHz, Nashville, Tennessee WYFN (AM) 980 kHz, Nashville, Tennessee

#### **FM Primary Services to Loss Area**

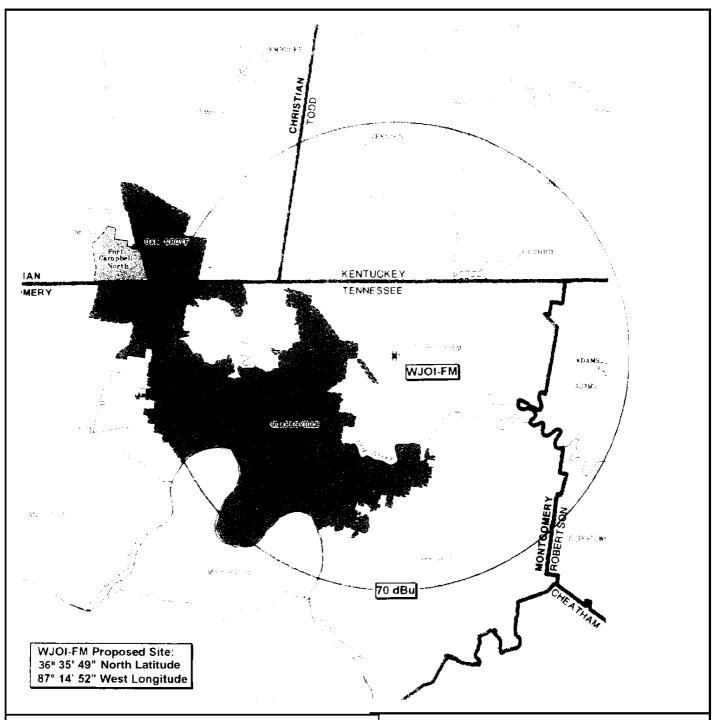
WGFX (FM) Channel 283C1, Gallatin, Tennessee WJXA (FM) Channel 225C, Nashville, Tennessee WKDF (FM) Channel 277C, Nashville, Tennessee WNRQ (FM) Channel 290C, Nashville, Tennessee WQZQ-FM Channel 273C1, Dickson, Tennessee WRVW (FM) Channel 298C1, Lebanon, Tennessee WSIX-FM Channel 250C, Nashville, Tennessee WSM-FM Channel 238C, Nashville, Tennessee WUBT (FM) Channel 266C1, Russellville. Kentucky



## **GAIN/LOSS AREA STUDY**

WJOI-FM Channel 232A - 94.3 mHz Oak Grove, Kentucky

Bromo Communications, Inc.
Atlanta, Georgia
October 2002



## Clarksville, TN Urbanized Area Map

WJOHFM
Channel 232A = 94.3 mHz
Oak Grove, Kentucky
October 2002

BROMO TRUNCAL CONSTITANTS

COMMUNICATIONS

## ATTACHMENT B

**2**002 Ø102

204

TX/RX NO. 7276

B1:41 20/70/11

Marlene Dortch, Esq. Secretary Federal Communications Commission Washington, DC 20554

Dear Ms. Dortch:

I am Jean Leavell, Mayor of Oak Grove, Kentucky. I have been a resident of Oak Grove for 26 years.

Based on my familiarity with the area, I can state that Oak Grove is independent from the Clarksville Urbanized Area, and that I and other residents of Oak Grove perceive Oak Grove as separate and distinct from the Clarksville Urbanized Area

We urge the FCC to allow WIOI-FM to change its community of license to Oak Grove so that we may have our own local radio station. m Seavel

Madene Dortoh, Esq.
Secretary
Pederal Communications Commission
Washington, DC 20554

Dear Ms. Dortch:

I am Susan Laney a member of the city council of Oak Grove, Kentucky. I have been a resident of Oak Grove since 1992.

Based on my familiarity with the area, I can state that Oak Grove is independent from the Clarksville Urbanized Area, and that I and other residents of Oak Grove perceive Oak Grove as separate and distinct from the Clarksville Urbanized Area.

We urge the FCC to allow WJOI-FM to change its community of license to Oak Grove so that we may have our own local radio station.

Susan Laney

## ATTACHMENT C

## Oak Grove, Kentucky

#### LOCATION

ak Grove, the second largest city in Christian County, is Fort Campbell's nearest neighbor with Gates 4, 5, and 6 adjoining U.S. Highway 41-A in Oak Grove, KÝ.

Until Fori Campbell was located, in 1942, the area around Oak Grove was primarily made up of large farms. Many are still owned by the descendants of the original settlers. Oak Grove was founded in 1828 and incorporated in 1974.

Oak Grove is bordered on the south by Clarksville, TN, and by Interstate 24 on the north. Oak Grove, population 5,000, is a very young, progressive minded community, 90 percent are military.

#### **GENERAL INFORMATION**

Oak Grove **is** fortunate to **be** near the finest educational facilities. The Christian County school system, one of the finest in the state of Kentucky, serves the community's elementary and secondary educational needs.

Hopkinsville Community College and Austin Peay State University, Clarksville, are outstanding higher educational facilities that serve the needs of our students.

Our community is an ideal retirement area due to our proximity to Fort Campbell, to many large cities, and only a few miles from Kentucky's best resorts and state

#### GOVERNMENT

The City of Oak Grove, **KY**, is governed by a mayor and a six member city council. The city enjoys excellent community relations with Fort Campbell, Hopkinsville, and our southern neighbor, Clarksville.

#### PLACES OF WORSHIP

Oak Grove is fortunate to have several churches which minister to the spiritual, material, mental and emotional needs of its residents

Ministries offered by Oak Grove churches include weekly worship services, Bible Study, discipleship training, evangelism and outreach, local benevolent work, fellowship, and recreation. Churches provide for persons of all ages from babies in the nursery to senior adults.

Churches in Oak Grove, their addresses, and telephone numbers are listed below. They are here to serve you and your family.

Korean /(bilingual)	430 Walter Garrett Cak Grove, KY 42262	(270) 439- 3297
First Baptist	Highway 911, Oak Grove, KY 42262	(270) 439- 5331
Good Hone	Highway 115, Oak Grove, KY 42262	(270) 439- 5070
Maranatha Baptist Church	152 Stateline Rd., Oak Grove, KY 42262	(270) 439- 6055



Oak Grove Home









## A Place to Live, Work, and Raise a Family

Dak Grove, Christian County, Kentucky

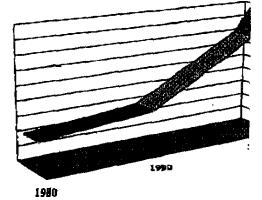
Oak Grove is proud to be one of the fastest growing cities in th offer many opportunities not Found anywhere else. Oak Grove is community for Fort Campbell, Kentucky, Clarksville, TN and Na Affordable housing and easy access to recreation, shopping an the key ingredients to our success.

#### Located in Western Kentucky...

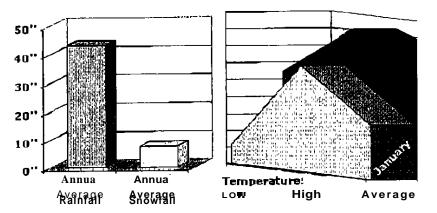
- 45 miles to Nashville
- 290 miles to Atlanta
- 300 miles to 5t. Louis
- 175 mlles to Louisville
- 244 miles to Indianap
- 180 miles to Memphis

#### Population:

The population of Oak Grove is expanding rapidly, showing growth of nearly 150% through the 1990's. By the end of 2002, these numbers are expected to have increased another 25% compared with the year 2000.



Climate / Weather



#### **Communications**

#### Newspaper:

- Kentucky New Fra
- Leaf Chronicle

#### Radio;

- WABD 1370 AM
- WCVQ 107.9 FM
- WHOP 1230 AM

#### **Television**

- WKAG T
- Cable:
- Mediaco

#### Transportation:

#### **Highways**

- Interstate 24
- ■US Route 41a
- KY Highways; 115, 117, 911, 400

#### Airports

- Nashville Internationa
- Ciarksville Outlaw Fie

#### **Bus Service (Christian**

■ Greyhound

### **Community and Recreational Facilities**

#### **Churches:**

- Protestant (5)
- Catholic (1)

- Motels (3)
- Shopping Centers (
- Parks (3)
- Fort Campbell MU—

Copyright @ 2002 by The City of Oak Grove. All rights reserved. Developed by Thor Systems

**About** Oak Grove. Kentucky



Oak Grove Home







Administration

#### About Oak Grove

City/County	Contacts
Department	

Mayor
Fire Department
Utilities
Tourism

Municipal Building

#### Phone E-Mail

270-439-6552 crgmuyur@odgrovcky.org 270-439-4941 ogfd@oakgrovcky.org 270-439-5433 ogutill@oakgrovcky.org 270-439-5675 marilyn@oakgrovcky-tourism

888-349-5675

270-439-4646 ogcc@oakgrovcky.org

ogdcc@oakgroveky.org

#### Related Links:

Fort Campbell Kentucky
Christian County Public Schools
Pennyrile Aren Development District
Pennyrile Bural Electric Cooperative
Corporation

Kentucky Rural Water Association Kentucky Cabinet for Economic

Development

Barge Waggoner Summer & Cannon, Inc.

Connect Kentucky

ABC Administrator Planning Office	210-439-4646 270-439-5979	ogabc@oakgroveky.org ogcp@ookgroveky.org
Police Department	270-439-4602	chief@oakgroveky.org
Finance Department	270-439-4602	ogfo@oukgroveky.org

ogapto@oakgroveky.org

 Disposal
 931-647-5714
 wendello@insn.com

 Electric
 270-886-2555
 www.precc.org

 Engineer
 615-252-4492
 nashville@bargewaggoner.co

 Board of Education
 270-887-1300
 www.christian.kl2.ky.us

License & Courthouse 270-889-6540 countyclerk@christiancounty mkem@christiancounty.org

 Library
 270-640-7221

 Port Office
 270-439-3710

 Oak Grove Chamber of Commerce
 270-439-7221

 Health Department
 270-887-4160

#### **History of Oak Grove**

The early origins of the Oak Grove community can be tra establishment of the first post office on April 26, 1828. Samuel the Postmaster. The post office was located in his store, since he miller and a merchant. Combining the post office and the

**4**014

Page 2 of 3

activities thus served as the mode through which people would a large scale. Initially this store was located at what is now Gate to Fort Campbell, along Highway 41A and was found among a g trees located there.

In 1884 the railroads influence was predominant on the l residents of Oak Grove. a combination freight-passenger train Clarksville to Gracey, Ky., and then to Princeton, Ky. The line the Buckberry Special after the conductor who operated it for years. In July of 1941 Oak Grove was selected by the war depa defense establishment. Oak Grove would never be the same.

In 1974, Articles of Incorporation for the City of Oak Grove, a city, were signed and the first Town Board meeting was incorporated city included one square mile off US 41A and KY 9 Oak Grove became a fifth class city. In 2001 Oak Grove becam class city with a population of over 8.000.

The community and businesses have grown and other businesse established to meet the needs of the civilian and military res Grove is one of the fastest growing cities in the state, we prid on our diversity, and our commitment to our community.

#### **City Government**

Administration: Mayor:

CITY CLERK: Colleen Ochs Iean Leavell

DEPUTY CITY CLERK: Dianna Alfamno City Council: FINANCE OFFICER: Sandra Harrison Lawrence Rosser

TAX CLERK: Susan Haley Eddie Cannon POLICE CHIEF: Milton Perry Rick Ford FIRE CHIEF: Eric Reece Susan Laney EMS: Allison Starks

Annette Martin

BUILDING INSPECTOR: Gary L. Resler Mick Boyd PLANNING/ZONING/CODE ENFORCEMEN

Keith D. Lampkin

CITY ATTORNEY: Jason Holland ROADS & GROUNDS: John Todd ANIMAL CONTROL: Bobby Combs

UTILITIES: Zeda Rosser

Please send questions to: 8505 Pembroke-Oak Grove Roa to pakgroveinfo@oakgroveky.org

- Oak Grove is a Fourth Class City Population 7064
- Mayor serves a four-year term.
- City council serves a two-year term.
- The city council meets the first and third Tuesday of ev month at 6:30 pm at the Municipal Building (8505 Pem Oak Grove Road).

#### Oak Grove Utilities

The City of Oak Grove is located at Fort Campbell's front do Kentucky-Tennessee state line. We are nestled in between H Kentucky and Clarksville, Tennessee. Our diverse community with all kinds of wonderful people, each with special qualities th to our uniqueness. Currently, we have almost 2900 customers. sole mission is to ensure that each customer receives nothing ie Service of excellence. We owe it to them and they certainly dese Our population now is nearly 9000 strong, having more than do

past 10 years. As our growth continues, we must be ready to at its needs. It is our expectation and duty to follow through as n city's future is bright. Nothing would please us more than t share it with us. We'll grow together, under the "Wings of the Ea

#### **Committees**

2001 -2002

#### **Utilities:**

Mr. Rick Ford - Chair Mr. Lawrence Rosser Ms. Annette Martin Ms. Zeda Rosser Mr. Keith Lampkin Ms. Colleen Ochs Mr. Bob Higgins Ms. Angela Walchuk

#### M.P.O.:

Mr. Boyd Mick

#### Planning:

Mr. Joe Shurnaker

#### Park & Recreation:

Mr. Steve Hubbard, Chair Mr. Jimmy Stewart Ms. Vicky McCullum

#### **Budget:**

Ms. Susan Laney, Chair Ms. Sandra Harrison Ms. Colleen Ochs Mr. Rick Ford Ms. Zeda Rosser Mr. leff Grace

#### Board of Zoning Adju

Mr. George Kettle, Chair Mr. Richard Elliott Mr. Steven Cassia Mr. Earl Deming Mr. Jeffery Rice

#### Code Enforcement Bo

Ms. Vickie Aragon, Chair Ms. Bea Burt

Mr. Mike Riebold
Mr. Ricky Clark
Ms. Susan Vaughn
Mr. Tony Mungo (Alt)
Ms. Pat Latham (Alt)

#### **Ethics Commission:**

Ms. Vickie Batten, Chair Ms. Tammy Ford Ms. Susan Laney - Coun

#### **Tourism Commission:**

Mr. Dennis Short, Chair
Ms. Rernonia Williams
Ms. Claudla Rankln
Mr. Henry Could
Mr. Jim Smith
Mr. Hiren

## **Current Positions Open:**

#### Dispatcher

#### Roads and Grounds Personnel

All applications maybe obtained at Oak Grove City Hall, 8505 Oak Grove Road, Oak Grave, Kentucky 42262 (No phone calls p

Copyright © 2002 by The City\_of\_Oak\_Grove. All rights reserved.
Developed and by Ihor\_Systems



Oak Grove Home



About Oak Cines



A Place to Live



Kenrucky Industrial
Development Council
Kentucky Cabinet far Economic
Development
Kentucky Department for
Employment Services

**Related Links:** 

### Industry & Development

Our purpose is to recruit and retain industry and busin community to help us sustain our economy, we are very ex what we have to offer. Nowhere will you find the labor Force, th potential like you will in Oak Grove. At this time, our development is being handled by our municipal personnel.

We are currently in the process of obtaining a industrial site, w offer superior infrastructure with public water and sewer sys some gas. We have several acres zoned industrial between exi on Interstate 24.

#### Central to Your Markets

Oak Grove is located on I-24 in Western Kentucky, 45 miles from 300 miles from St Louis, 290 miles from Atlanta, 400 miles from

#### Median household income:

**\$27,968** 

Demographics			Utilities
Total Population Male Female Median age Tulal Irouschulds Growth Rate	2000 7064 3748 3316 23.8 2529 146.7%	2002 9000*	<ul> <li>Oak Grove Waste Wa Treatment Plant MGD</li> <li>Oak Grove Water Tre Plant</li> <li>RellSouth (Telephone</li> <li>Pennyrile Rural Electr Cooperation</li> </ul>

Copyright © 2002 by The City of Oak Graye. All rights reserved.

Developed and by Thur Systems







## [ Activity Reports | Personnel | Stations | Apparatus ]

## Oak Grove Fire Department



P.O. Box 129 Oak Grove, KY 42262 USA

Scanner: 154.445 Mhz Phone: 502-439-4941

For emergencies: Dial 502-439-4602 Email: oqfd@commandnet.net

Submitted By: Eric Reece<medic22@usit.net>
Last Updated; Tue Apr 7 13:27:17 1998

## **About the Oak Grove Fire Department**

Oak Grove Fire Department proudly protects 6000+ people living in an area of 25 square miles. We operate out of 1 station that protects a primarily residential area. Our department is a public department whose members are on a volunteer status. We have an ISO rating of 6.

#### **Our Services:**

### **Our Dispatched Methods:**

- Fire
- EMS
- Haz-Mat
- ligg-inigr
- Search and Rescue
- Dialing 911
- Police
- County
- We Belong to These Organizations:
  - International Association of Fire Chief's
  - KFA
  - Christian County Fire and Rescue Association
  - NFPA
  - Kentucky Fire Chief Association

[Activity Reports | Personnel | Stations | Apparatus ]

This department has agreed to take full responsibility for the content of this free page. Please do not send bugs or questions to the Fire & EMS Information Network

Fire Departments, Fire-EMS Information Network



Home
Main Menu
Boards
Depts. Online
Site Map
FREE websites
Resources
Suppliers
Communications
Add a Link



Name	Title	Email
Robert Celing	Chief	fd201 Acornrnandnet.net
Eric Reece	Assistant Chief	medic22@Uslt.net
Greg Bequette	Assistant Chief	CABHORSE@aol.com
David Crunkilton	Assistant Chief	FFCRUNK@AOL.COM

### [Home Page | Activity Reports | Stations | Apparatus ]

This department has agreed to take full responsibility for the content of this free page. Please do not cond bugs or questions to the Fire 6 EME Information Network.

Questions or comments about this site? Please write to: webmaster@fire-ems.net

Help find a missing kidi



This site is developed and hostedby <u>Cambert, Ltd.</u>
Copyright © 1985-2002 Cambert, Ud.
All Rights Reserved

Oak Grove Kentucky Resource Guide, City or community of Oak Grove, Kentucky Facts and Inf... Page 1 of 2

<u>Home</u>

Advertise

National Attractions Directory

National Business Directory

Fundraisers









**Special Offers** 

\*\*\*\* Welcome to Key to the City's page for

Washington D.C. Our Nation's Capital

Oak Grove

\*\*\*\* Christian County,

Footsteps of history Kentucky

\*\*\*\*

Zip Code

community

Mottos & Nicknames

The Kentucky state capital is Frankfort

\*\*\*\*

What would you like to know about Oak Grove

Choose a **new** 

Community in

Statistics & Facts

ın

Kentucky Location

\*\*\*\*

Oak Grove Government

Choose a new

State

Oak Grove Organizations, Churches, and Sports.

\*\*\*\*

Check out these Special Messages

**Zip Codes** 

\*\*\*\*

42262

Oak Grove Kentucky Resource Guide, City or community of Oak Grove, Kentucky Facts and Infa., Page 2 of 2



Return to Index

\*\*\*\*

Statistics & Facts

CarPrices,com

The population of Oak Grove is approximately 5,000 (1997) The approximate number of families is 1,371 (1990).

The amount of land area in Oak Grove is 24.578 sq. kilometers.

The amount of surface water is 0 sq kilometers.

The distance from Oak Grove to Washington DC is 610 miles. The distance to the Kentucky state capital is 179 miles. (as the crow flies)

Oak Grove is positioned 36.66 degrees north of the equator and 87.42 degrees

Oak Grove is positioned 36.66 degrees north of the equator and 87.42 degrees west of the prime, meridian.

\*\*\*\*

Return to <u>Index</u>



Location

\*\*\*\*

Cak Grove location: next to Fort Campbell

SPOT AD \$100

Return to Index

The founding of Oak Grove: 1828

The incorporation date of Oak Grove: 1974

Contribute information free or for a small service charge for this community or any other community in the USA

Be sure to include the name of the community and its state when contacting Key to the City as you are 'NOT directly contacting this community.

Learn how to be a sponsor on Key to the City

Choose a new community in the state of **Kentucky** 

Return to the Key to the City Home Page.

Thanks for visiting Key to the City, Come back again! We'll leave the light on for vou!

UU 15662 Visitors

## HISTORY OF OAK GROVE, KY.

#### THEN

Until the establishment of Camp Campbell (nowFt. Campbell) in 1842, what is now the city of Cake Grove, named for a grove of oak trees, was made up of large farms still owned by descendants of the original settlers.

Samuel Gordon had **Cak** Grove's first postoffice in his general store located **on** the Clarksville, Tennessee to **Gracey**, Kentucky railroad near where it crossed what is **now** Highway 41A, just west of the present **Gate** 5 at Ft. Campbell.

When the store with the postoffice was destroyed by fire in the early 1900's the owner and postmaster, P.C Sallee, rebuilt the store, still containing the postoffice near the recently constructed Tennessee Central Railroad line, on what is now Route 911. The railroad is now owned by the Army. The postoffice remained Oak Grove, but the railroad shipping point was a blacksmith shop and a scale for weighing the products that the fanners were shipping on the railroad.

The community and **businesses have grown** and **other** businesses **are** being established **to** meet the needs of civilian and military residents.

#### **NOW**

In 1974. Articles of incorporation for the city of Oak Grove, a sixth class city, were signed and the first town board meeting was held on October 22, 1974. The incorporated city included a one square mile area off 41A on KY 911. Judge Stephen White named a Town board composed of chairman Jack Elliott, Ed Belew, Olin cook, Steve Cuniff and Dorothy G. Sandi Lyne. Lyndon Wilson was named Town Marshal, Edwin White became City and prosecuting Attorney, Alice Lyons was City Clerk and C.E. "Buddy" Elliot was city Judge. the city had its own Police Court and the ambulance service, already in service, was taken over, Soon a volunteer Fire Department was organized.

In 1976, Oak Grove became a fifth class city. The municipal government consists of a Mayor. a six member City Council, the City Attorney and City Clerk. The city now owns its own water and sewer systems. It has a fully staffed Police Department, volunteer Fire Department and volunteer ambulance service. Offices for these are all located on Thompsonville Lane (State Highway 911) east of 41A. There is also a Tourism with an office located on 41A near I-24, a Chamber of Commerce and Cablevision. The Tennessee State Line forms the southern boundary of the city. The city limits now extend north to the intersection of 41A and 1-24, from there east across state route 115, and south back to the state line.

Cak Grove is continuing to grow with homes for civilian and military personnel. There are now Day's Irn, Baymont Inn, Comfort Inn near 1-24 and a Bed and Breakfast called Tuckaway Inn on 41A.

The city attempts **to** meet the needs of both **the** military and civilian of 6,000 population.

[ Home ] [History] [ Tourism Commission ] [Food & Lodging ] [Trail of Tears ] [ Golf Courses ] [ Jefferson Davis Monument ] [ City Offices ] [ Map ] [ Events ]

Call us for area information;
Toll Free 1 (888) 349-5675
Email: info@oakgroveky-tourism.com
Email: webmaster@oakgroveky-tourism.com
Copyrighted 1998,1999@, City of Oak Grove, Kentucky








## **OAK GROVE KENTUCKY**

**Gateway** to Fort Campbell



Home of the 101st **Screaming Eagles** 



## Oak Grove Chamber & **Commerce**

P.O. Box 867 Oak Grove, Kentucky 42262 (502) 439-5622

— and —

## Oak Grove **Tourism Center**

P.O Box 756 Oak Grove, Kentucky 42262 (502) 439-5675

## History of Qak Grove

## Then

Until the establishment of Gamp Campbell (now Fir Gampbell) in 1842, what is now the city of Oak Grove, named for a grove of oak trees, was trade up of large farms still owned by descendants of the original settlers.

Samuel Gordon had Oak Grove's first postoffice in his general store located on the Charles ville, Terinessee to Gracey, Kentucky railroad rear where it crossed what is now Highway 41A, just west of the present Gate 5 at Ft Campbell.

When the store with the postoffice was destroyed by fire in the early 1900's, the owner and postmaster, P.C. Sallee, rebuilt the store, still containing the postoffice, near the recently constructed Tennessee Central Railroad line on what is row Route 911. The railroad is now owned by the army. The postoffice remained Oak Grove, but the railroad shipping point was named Thompsonville. By the store was a blacksmith shop and a scale lorweighing the products that the armers were shipping on the railroad.

The community and businesses have grown and other businesses are being established to meetine needs of civillan and military residents.

#### Now

In 1974 Articles of Incorporation for the City of Jak Grove, a south class city were signed and the first Toyo Board meetings was held on October 22, 1974. The incorporated city included a one square mile area of 41A on KY, 911. Judge Stephen White named a Town Board composed of Chairman Jac Elliot, Ed Belew, Olin Cook, Steve Cuniti and Borothy G. Sand Lyne, Lyndon Wilson was named Town Marshall, Edwin White became City and Prosecuting Attorney, Alice Lyons was City Clerk and C.E. Buddy. Elliott was City Judge. The city had its own Police Court and the ambulance service, already in service, was laken over. Soon a volunteer Fire Department was organized.

In 1976, Oak Grove became a fifth class city. The municipal government consists of a Mayor, a six member Gity Goundly. The City Attorney and City Clerk. The city now owns its own water and sewer systems. It has a fully-staffed Rolleg Department, volunteer Fire Department and volunteer. Department and volunteer ambulance service. Offices for these are all located on Thompsonville Lane (State Highway 911) east of 114 Tirele is also a Tourism Commission with an office located on 414 near 1-24, a Chamber of Commerce and Cablevision. The Tennessee State Line forms the southern boundary of the city. The city limits now extend north to the intersection of the and 1-24, from there east across state route 15 and south back to the state line.

Oak Grove is continuing to grow with homes for civilian and military personnel. There are now Day's Inn. Budgete Inn. Comfort Inn hear I-24 and a Bed and Breakfast Galled Tuckaway Inn on 41A

The city attempts to meet the needs of both the miliary an civilian population:

## Gale Grove Grove Chamber of Commerce Member

Carting Mobile Home Parks Certifiy 21 Alamo Resity Charles Steak House Danoing Dragon Tation Daiys Inin 🕞 🗠 Eagle Colns Eazy Food Store Economy Auto Sales Edgewood Mobile Home Park EZ Öll.Change EZ Suday : : First City Bank Foods Fine Food Gate & Body Shop Gata 6 Book Store Gete 6 Writcher Great American Bullet G's Pancaka House Hillcrest Mobile Home Parks HometInders/Femper Richard and Jean Leavell Khockum HIILBBQ Lnes Salon .... بندرجة خيLulgis Pizza Sandi Lynor Comercia Volus Fairles Inco SYMPOSITIFY. Only Grove Lions Club Oak Grove Dabantment of Oak Grove Tex Service City of Oak Grove Papa Johns : Pisidi Petes Pawn

A PANAL SANGER OF SANGER O

Higgins Analy:
Hopkinsvilled Integlation
Chamber of Sofrage
Walk Anald and Softs
Malian Borman
Wallace Lawson
Campball Maint

Olfice of Garrison C Sam Johnson Sak AUSA Clarksville Marth

AU ABOUT Pay rithe Artiva Beyer Mannet Ex Beverlys Burger Mirrouse Business bereiges Gale of Business Jacksons Foodball Marie Lake Outlew Disposales Participas and Marie Lake