# ST. PAUL RAB MEETING, JUNE 18 2004

# REVEGETATION

### Revegetation: -Vehicle Boneyard, 1 acre seeded, fertilized, covered with erosion controlmat



Source: (Pribiolof Project Office Database)

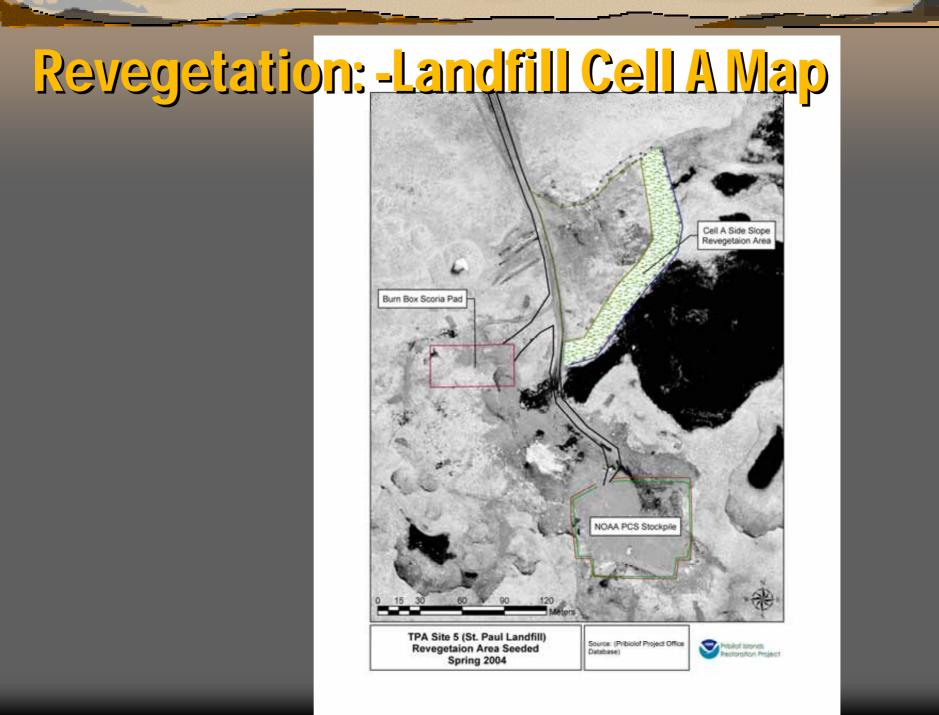


### Revegetation: -Vehicle Boneyard Photo of Area revegetated



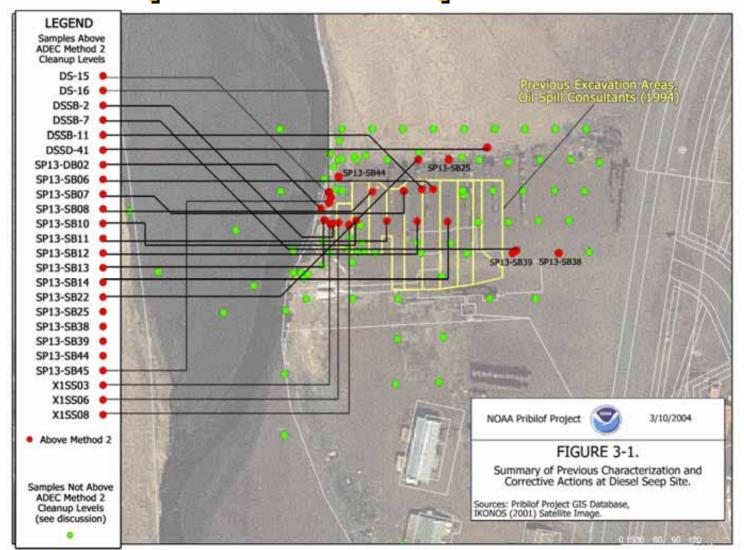
### Revegetation: -Landfill Cell A Side slopes, 1 Acre Seeded, Fertilized






# DIESEL SEEP

#### Diesel Seep: -Soil Samples



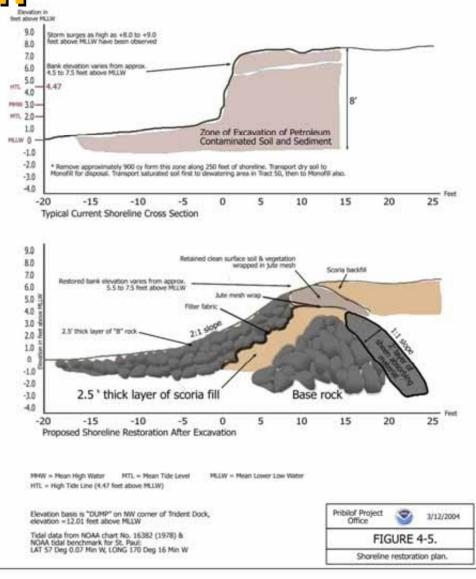
# Diesel Seep: –Foundation PCS

Pile



#### Diesel Seep: -Site Plan Biesel Seep Excavation Areas Area 2 Area 1 Stockpile Area 3a De-watering Area Legend Containment Boom De-watering Area **Excavation Area** Area 1 Area 2 Area 3A Area 3B Stockpile 100 400 Feet 200 Pribilof Islands Restoration Project

# Diesel Seep – Snoreline Resionation

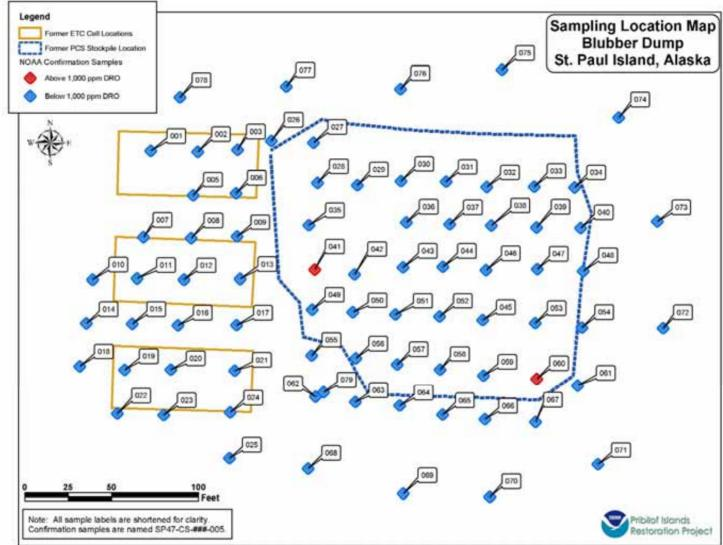


### Diesel Seep: -Construct New PCS Lined Storage Pile at Landfill



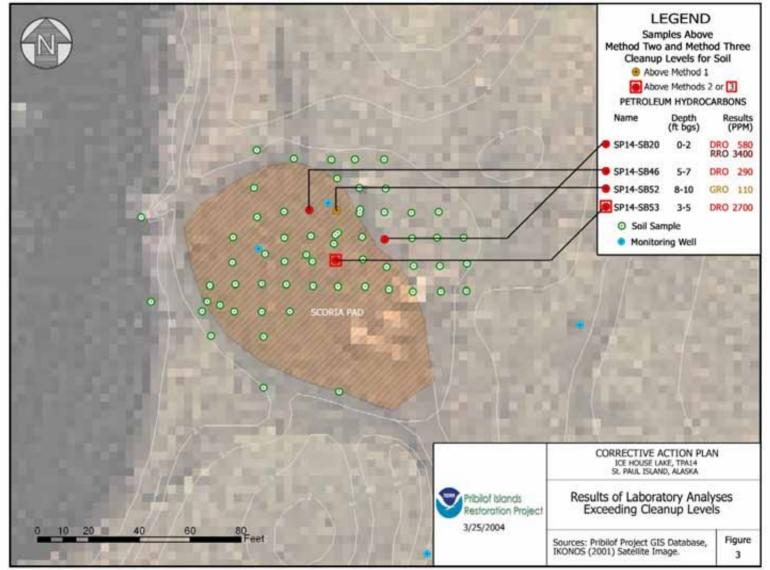
# BLUBBER DUMP

#### 



# **ICE HOUSE LAKE**

#### Ice House Lake: -Site Plan

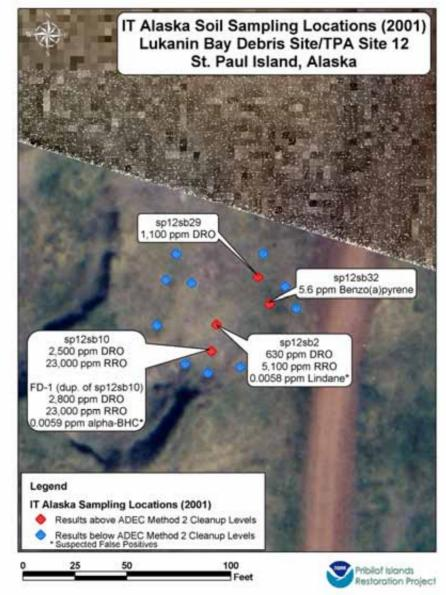


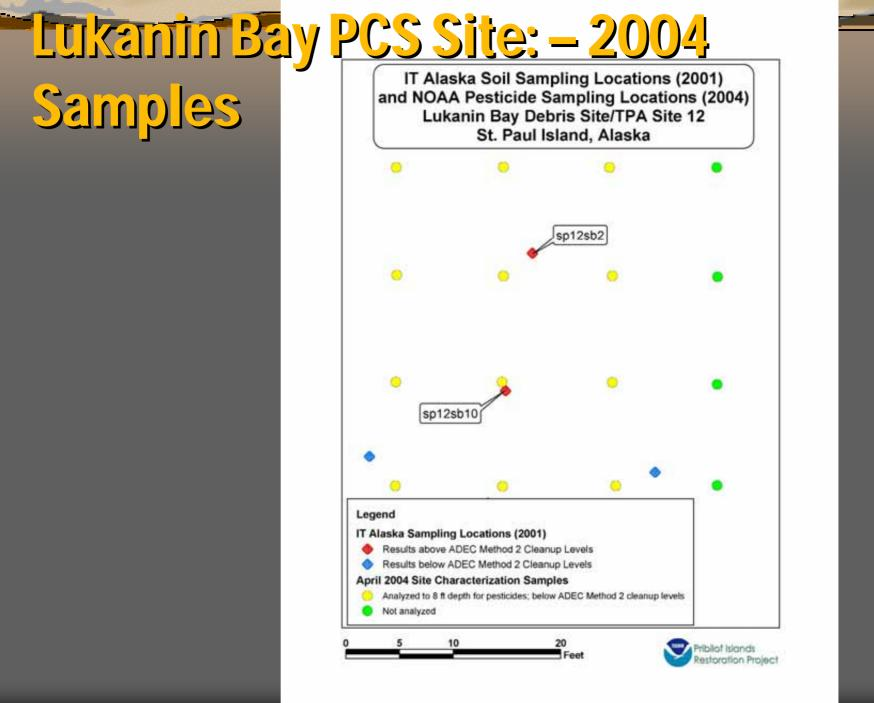
# LUKANIN BAY PCS



## Eukanin Bay PCS Sile: - 2001

Samples



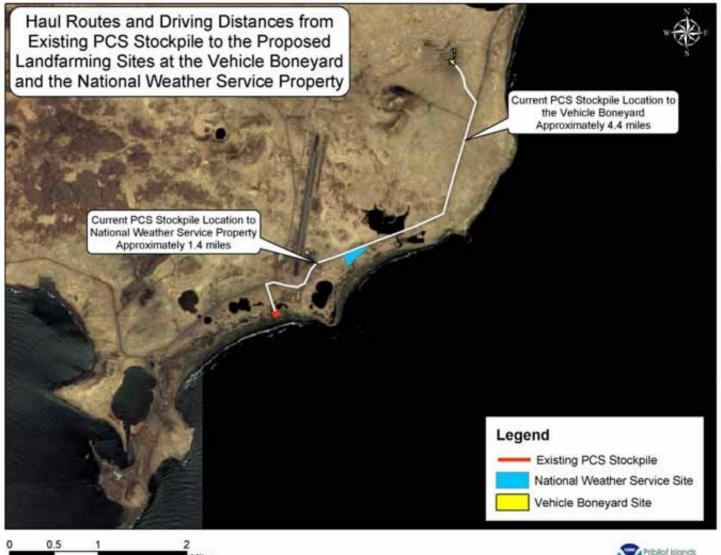


### Lukanin Bay: -PCS Excavation

# LANDFARMING

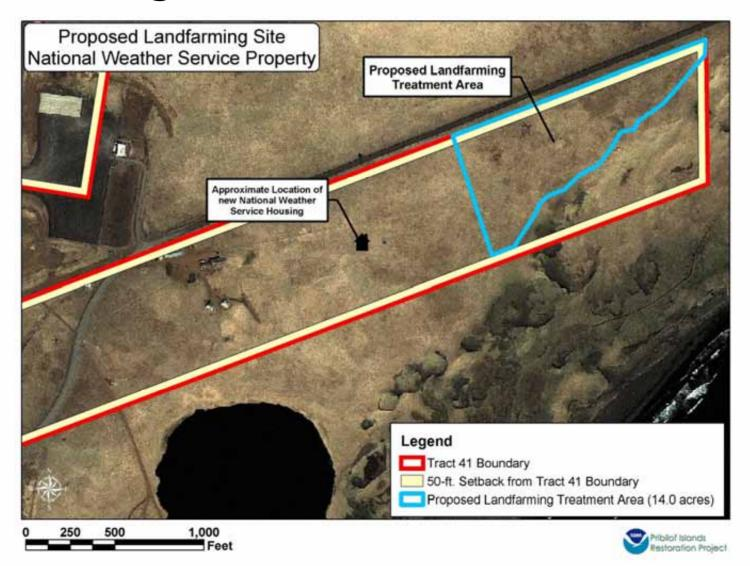
# Landrarming - 20tential-Site ----

Miles

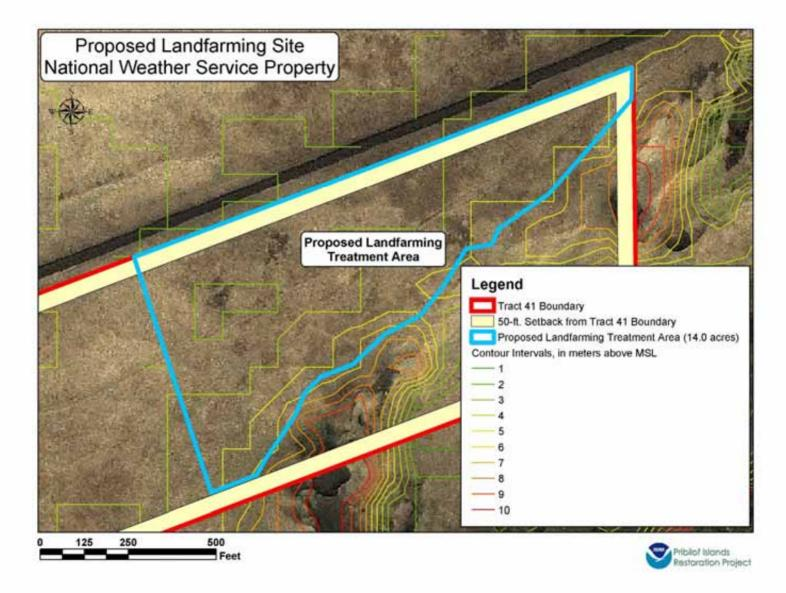


Restoration Project

### Landfarming: --NWS Site Location

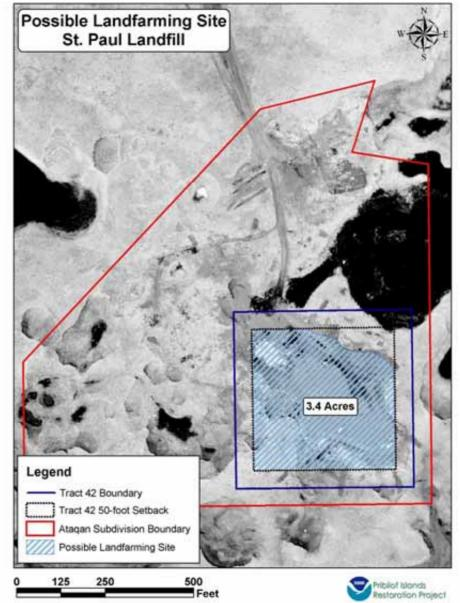


### Landfarming: –NWS Site Detail



#### Location Location Location





# **10X RULE AND** CRITICAL WATER MANAGEMENT AREA UPDATE

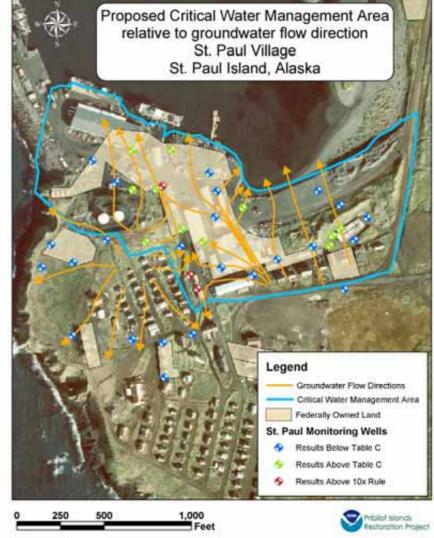
### 10x Rule And Critical Water Management Area: -Boundaries

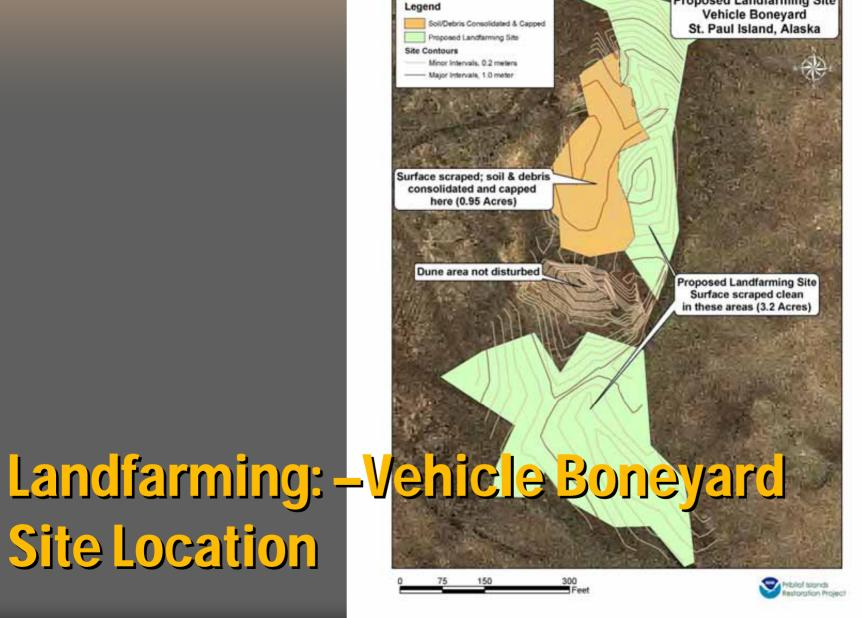


### 10x Rule: - Boundary



#### -Gritical-Water-Management-Area -Boundary and GW Flow





Proposed Landfarming Site