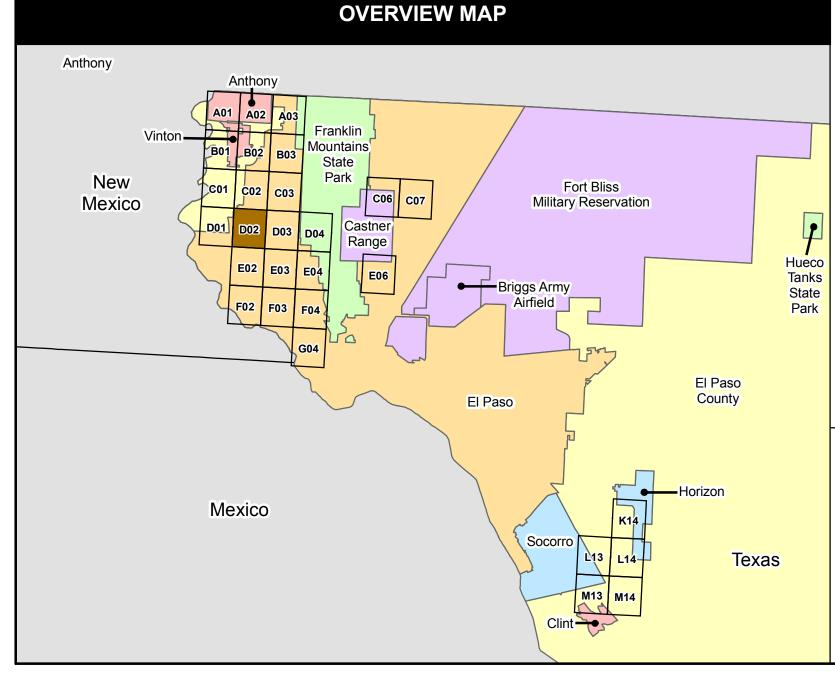




## **ADVISORY FLOOD RECOVERY MAP** El Paso County and Incorporated Communities, Texas

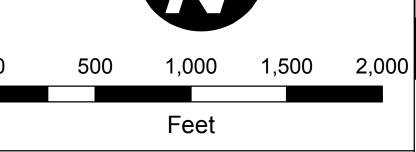
Map Number: D02

Disaster Declaration: FEMA-1658-DR



Date of Flood Events: July 31 - August 4, 2006 Date of Map: June 30, 2007





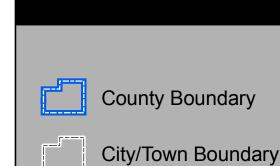
**Data Sources:** Aerial Imagery: Texas Department of Transportation, 2003 Topographic Data:

Texas Department of Transportation, 2005, 3-foot contours

MapVI, 2007

1% Annual Chance Flood Areas:

**Projection:** Texas State Plane, Central Zone (FIPS 4203) Horizontal Datum: NAD83, GRS80 Spheroid Vertical Datum: NAVD88



**Base Data** Military Reservation Boundary

**LEGEND** 

State Park Boundary

**Flood Advisory Related Data** 1% Annual Chance Flood Area Stream Station Limit of Study

## **NOTES**

<sup>1</sup> Subject to inundation by the 1% annual chance flood.

The 1% annual chance flood (100-year flood), also known as the base flood, is the flood that has a 1% chance of being equaled or exceeded in any given year. **Disaster Response Flood Recovery Data:** 

The 1% annual chance flood boundary was produced by Map IV based on field reconnaissance conducted in January 2007 and hydrologic and hydraulic modeling performed during February through April 2007.

MAPS FOR ADVISORY PURPOSES ONLY - NOT FOR INSURANCE RATING PURPOSES For insurance rating purposes, refer to the current effective Flood Insurance Rate Map (FIRM), available from your local government or the FEMA Map Service Center (1-800-358-9616 / http://msc.fema.gov)

Disaster Response Flood Recovery Data FEMA IDIQ Contract EMT-2002-CO-0052 Task Order J030 FEMA-1658-DR



Mapping Alliance Partnership One Park Square 6501 Americas Parkway NE, Suite 900 Albuquerque, NM 87110-5311

Study Stream

Centerline