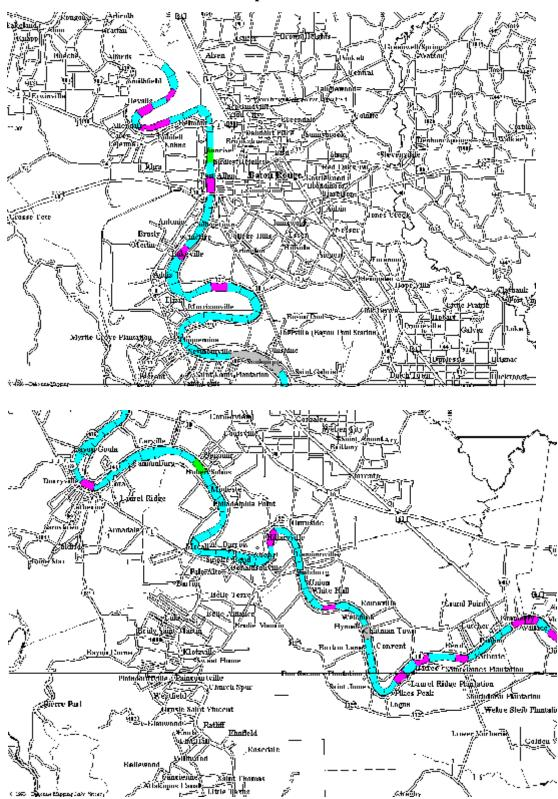
Appendix B Ship Receive SINAD Maps

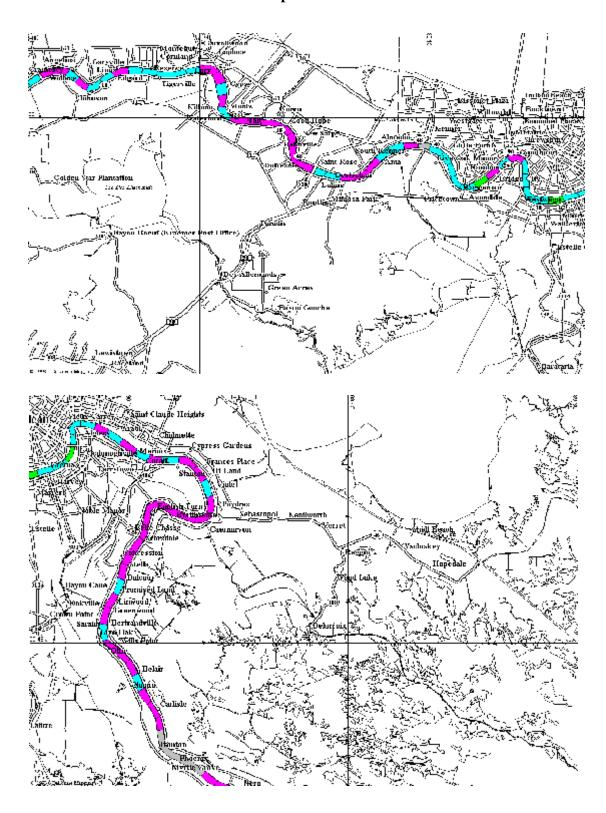
Each color corresponds to a SINAD value for that segment of the river.

00 - 03.9 dB 04 - 07.9 dB 08 - 11.9 dB 12 - 15.9 dB 16 - > dB NO DATA

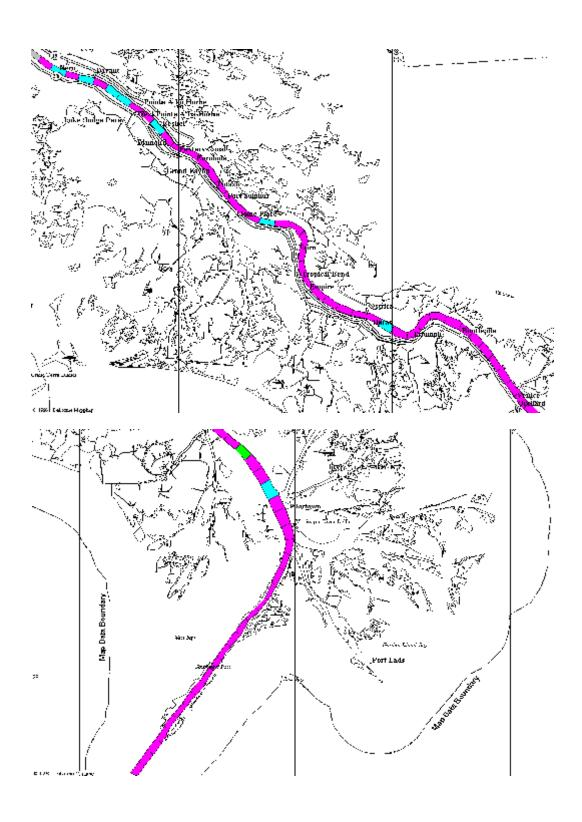
Channel 228 Ship Receive Distance Mode



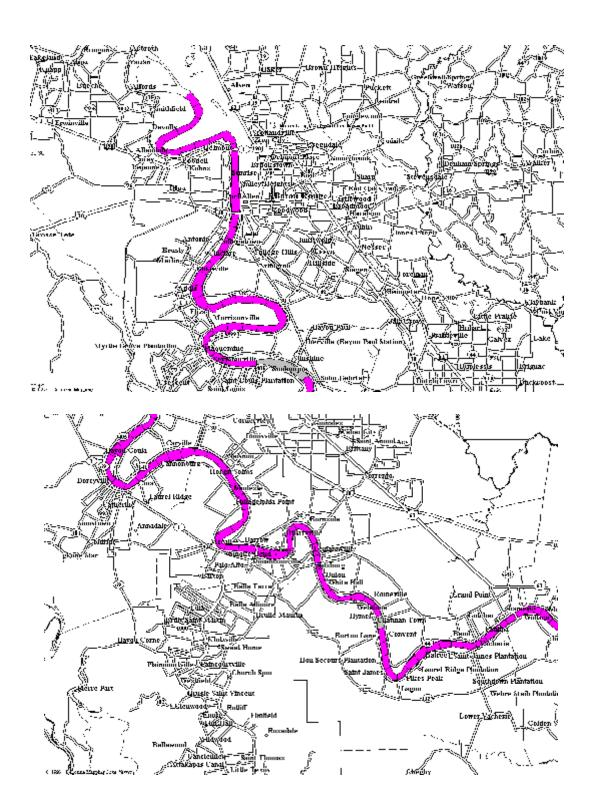
Channel 228 Ship Receive Distance Mode



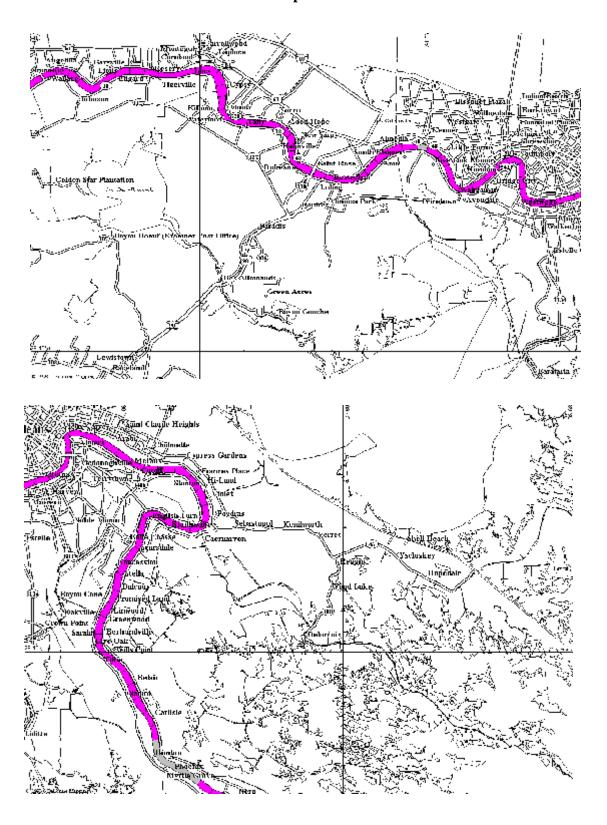
Channel 228 Ship Receive Distance Mode



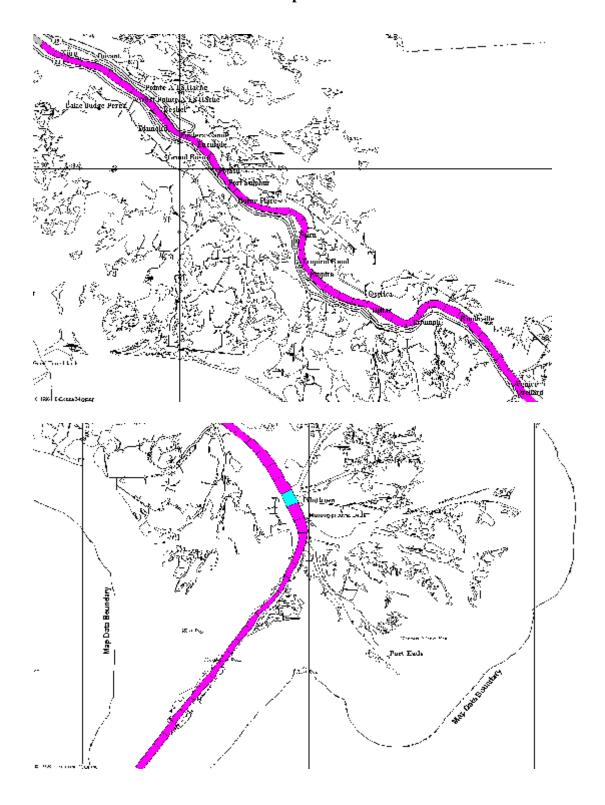
Channel 228 Ship Receive local Mode



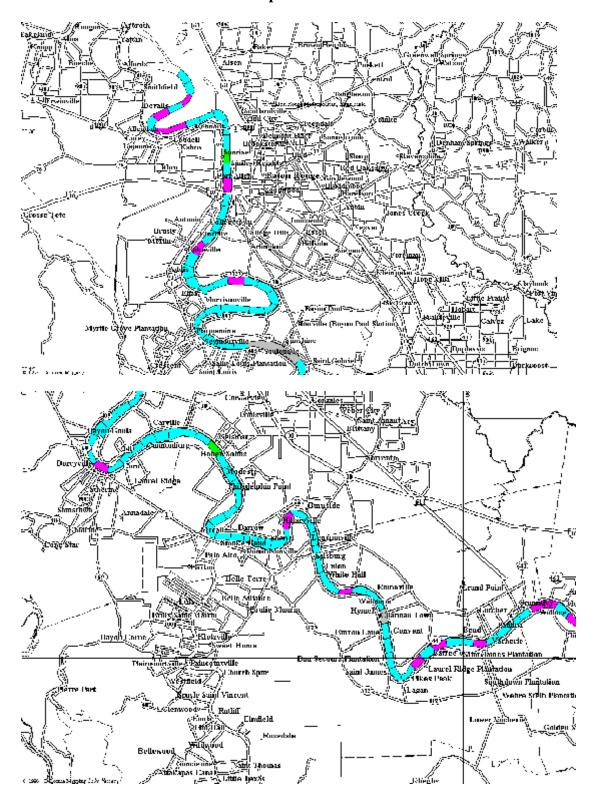
Channel 228 Ship Receive local Mode



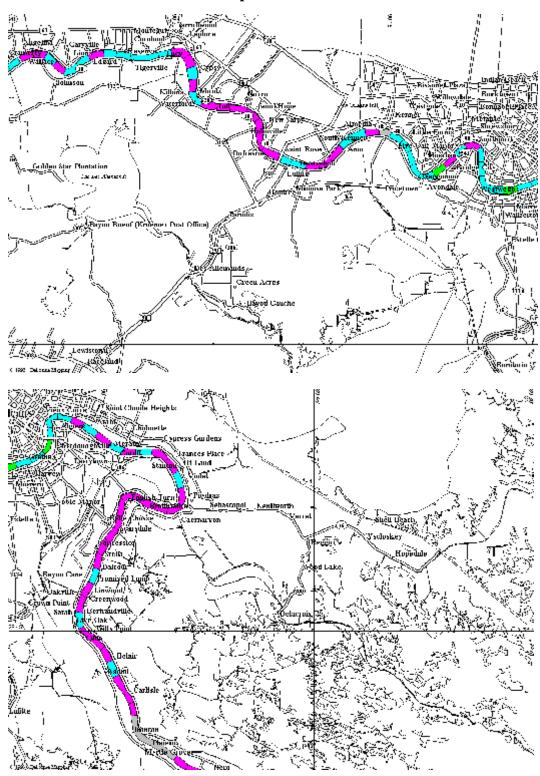
Channel 228 Ship Receive local Mode



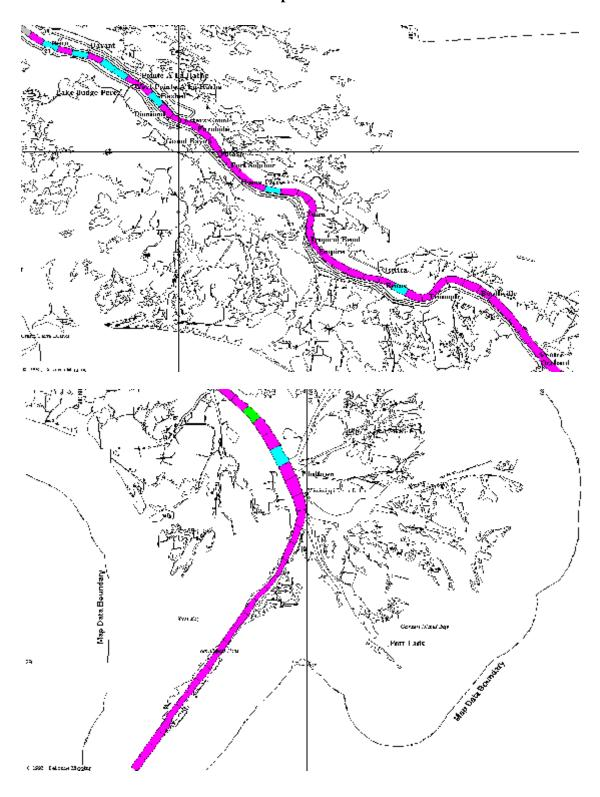
Channel 283 Ship Receive Distance Mode



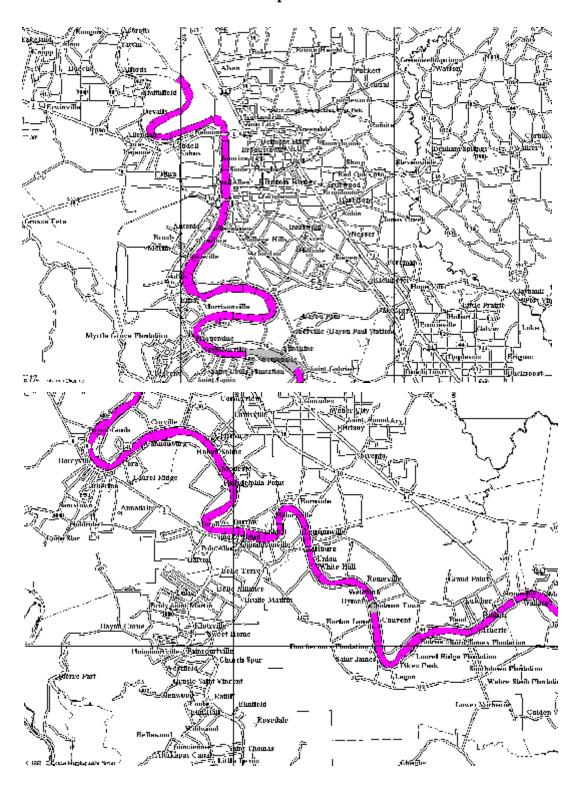
Channel 283 Ship Receive Distance Mode



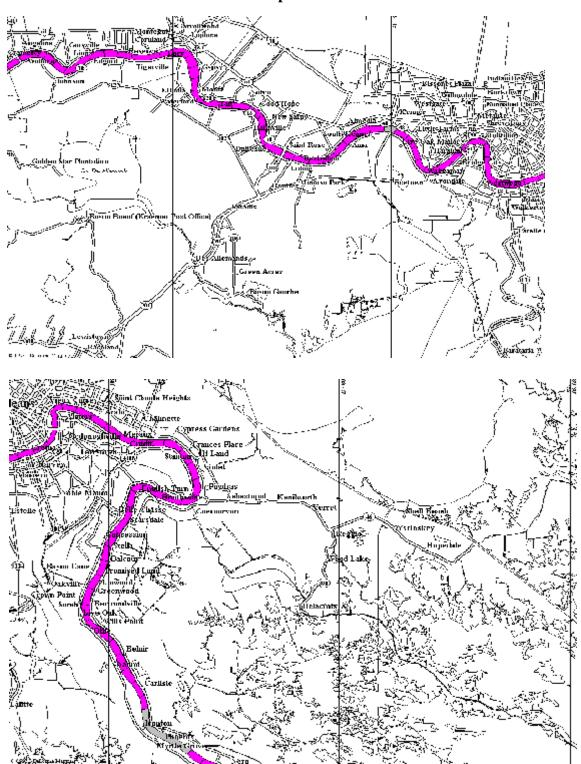
Channel 283 Ship Receive Distance Mode



Channel 283 Ship Receive Local Mode



Channel 283 Ship Receive Local Mode



Channel 283 Ship Receive Local Mode

