U.S. Fish & Wildlife Service

Alaska Refuges Report 07-004

Inventory of the Ahklun Mountain glaciers, southwest Alaska

Patrick Walsh, Darrell Kaufman, and Paul Liedberg



Togiak National Wildlife Refuge Dillingham, Alaska May 2007





The Alaska Region of the National Wildlife Refuge System reports its study findings through the *Alaska Refuges Report* series. This series publishes peer reviewed scientific findings to provide valuable information and data interpretation to natural resource managers, our partners and the public. Additionally, major scientific results of broad interest to the field of study are published in appropriate peer reviewed professional journals. The *Alaska Refuges Report* series is available online at: <u>http://alaska.fws.gov/science/report.htm</u>.

Citation:

Walsh, P., D. Kaufman, and P. Liedberg. 2007. Inventory of the Ahklun Mountain glaciers, southwest Alaska. U. S. Fish and Wildlife Service, Togiak National Wildlife Refuge, Dillingham, Alaska. Alaska Refuges Report Series no. 07-004.

Keywords:

Glacier, Ahklun Mountains, inventory.

Disclaimer: The use of trade names of commercial products in this report does not constitute endorsement or recommendation for use by the federal government.

Inventory of the Ahklun Mountain glaciers, southwest Alaska

Patrick Walsh, Darrell Kaufman, and Paul Liedberg¹

ABSTRACT

The Ahklun Mountains, centered at the northeast quadrant of the Togiak National Wildlife Refuge in southwest Alaska, support the only extant glaciers in western Alaska. These glaciers were originally mapped by the U.S. Geological Survey using photogrammetry methods based on 1972 aerial photos. We digitized their map into a geographic information system, then surveyed for presence or absence of glaciers by fixed-wing aircraft using a GPS-linked computer mapping application that permitted high precision navigation. Of 116 glaciers originally mapped, 109 were surveyed in September 2006. Ninety-seven were verified as extant and 12 (11%) were determined to have disappeared. Of those still extant, many are small fragments of their 1972 extent, suggesting a large decrease in the proportion of land area influenced by glacial ice.

INTRODUCTION

The global scientific community has long recognized the value of glaciers as indicators of climatic change, and has documented glacial status for over a century (IUGG(CCS) - UNEP - UNESCO 2005.) Glaciers respond sensitively to climate and often provide the most striking and irrefutable evidence of climatic change. Glaciers contract as summer temperature rises or as winter precipitation decreases, or both. Glaciers provide information on climate regimes from both modern-day and prehistoric time perspectives. Glaciers also serve as repositories of fresh water, influencing sea levels globally and contributing to regional hydrologic regimes. It is broadly accepted that water issues will be the most significant natural resource concerns of the 21st century (IAHS - UNESCO 1998). Glaciers strongly impact the discharge of sediment and water downstream, and thereby influence the ecology of riparian and lacustrian habitats within their drainage basins.

Globally, over 67,000 glaciers have been or are currently under study (National Snow and Ice Data Center 2005). However, the Ahklun Mountain glaciers in southwestern Alaska are

¹ **Authors:** Patrick Walsh and Paul Liedberg are biologist and refuge manager for the U.S. Fish and Wildlife Service at Togiak National Wildlife Refuge, PO Box 270, Dillingham, Alaska 99576, and can be reached at (907) 842-1063 or Patrick_Walsh@fws.gov and Paul_Liedberg@fws.gov. Darrell Kaufman is Professor of Geology and Environmental Sciences, Department of Geology, Northern Arizona University, Flagstaff, Arizona 86011-4099, and can be reached at (928)523-7192 or Darrell.Kaufman@nau.edu.

relatively unstudied. Chikuminuk Glacier, the largest Ahklun Mountain glacier, was mapped in 1957 (American Geographical Society 1960), then resurveyed in 1996 by Sapiano et al. (1998), who found that the terminus had retreated at an average rate of $\sim 21 \text{ m/yr}$ and that the glacier's area had decreased by $\sim 9\%$ over the 39 year period. Given a difference in methodologies used in the two studies, mass change estimates were uncertain. Manley (1999, see also Molnia 2006) used a GIS approach to calculate 32 physical parameters of the Ahklun Mountain glaciers, including area and elevation. He found a total of 106 glaciers with a median size of 0.26 km² and a total area of 59.6 km². He found a range in average elevation from 582 m to 1,176 m with a median elevation of 937 m.

The Ahklun Mountains contain the only glaciers in western Alaska north of the Aleutian Range. These glaciers are relatively small and therefore respond with short lag time compared to larger glacier systems that characterize most of the glacier ice in Alaska. Based on casual observations during the past several years, and comparison with aerial photographs, glaciers in the Ahklun Mountains have lost a significant portion of their mass in the past two decades.

The goals of this project are to inventory and begin monitoring change in the glaciers remaining in the Ahklun Mountains located near the northeastern boundary of Togiak National Wildlife Refuge. This report addresses the first of four objectives:

Objectives

- 1. Inventory the glaciers remaining in the Ahklun Mountains.
- 2. Document the current areal extent of all known glaciers in the Ahklun Mountains.
- 3. Document the current extent in three dimensions of a sample of six glaciers in the Ahklun Mountains.
- 4. Recapitulate all available history of glaciers in the Ahklun Mountains.

STUDY AREA

During the late Pleistocene Epoch, the Ahklun Mountains supported an extensive ice cap (Manley and Kaufman 2002), covering approximately half of modern day Togiak National Wildlife Refuge (Fig. 1). This area, referred to here as the Ahklun ice cap, was disjunct by >100 km from the Cordilleran Ice Sheet, which covered most of southern Alaska (Kaufman and Manley 2004).

The Ahklun ice cap advanced and retreated during multiple glacial-interglacial cycles of the Pleistocene (Kaufman et al. 2001), sculpting the deeply scoured landscape of the range. During the most recent glacial interval, which culminated about 20,000 years ago, the Ahklun ice cap covered approximately 17,500 km², and by about 12,000 years ago, it had receded in response to warming climate (Manley et al. 2001). Abundant moraines throughout the Refuge record the fluctuation and stagnation of glacier ice during the transition into the present interglacial interval (Briner et al. 2002). By 9000 years ago glaciers retreated to the highest elevations of the Ahklun Mountains. In the Waskey Lake valley, glaciers are sourced in a granitic pluton, and sediment deposited in Waskey Lake between 9000 and 3000 years ago lacks any indication of granitic rock flour, suggesting that the highest elevations of the Ahklun Mountains were entirely deglaciated during this interval (Levy et al. 2004). Around 3000 years ago, glaciers formed and expanded from the highest elevations, coincident with worldwide cooling of the Neoglaciation. Glaciers in the Ahklun Mountains generally advanced to their most recent maximum extent

during the mid 19th century, late in the Little Ice Age. Glacier termini during the Little Ice Age were generally no more than 1 km beyond their mid 20th century positions.

Currently, the Ahklun Mountains support approximately 100 cirque and small valley glaciers spread throughout an area of approximately 759 km² (calculated as a minimum convex polygon) located within the highest massifs near the center of the former Ahklun ice cap (Fig. 1). Most glaciers are sourced in north-facing cirques above 1 km elevation that are sheltered by the highest summits. They are concentrated within two massifs, Konarut Mountain in the north, and Mount Waskey in the south.

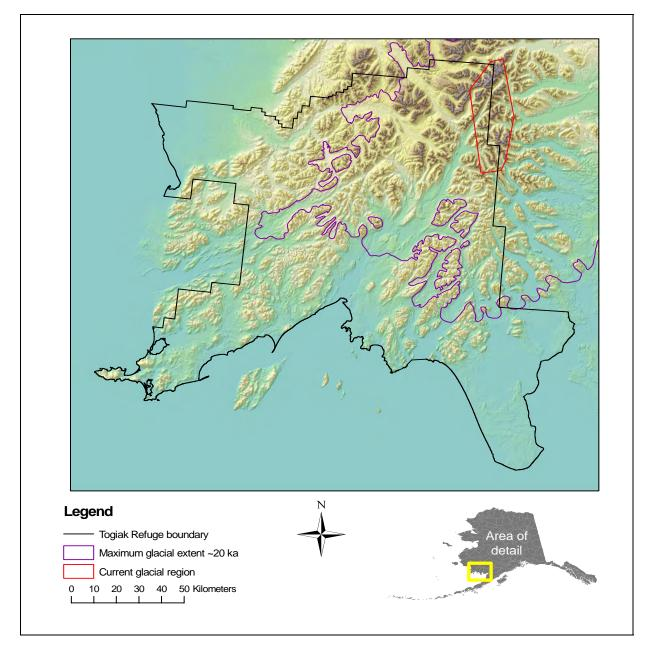


Figure 1. Study area location. Maximum extent of glaciers during late Wisconsonin taken from Manley and Kaufman 2002.

The U.S. Geological Survey (USGS) delineated the extent of Ahklun Mountain glaciers in 1979 onto topographic maps (USGS quadrangles Bethel A-1 and A-2, Goodnews Bay C-1 and D-1). The basis for these maps was aerial photographs taken in the summers of 1972 and 1973. Field checking was not performed.

The climate of the study area currently can be characterized as transitional between subarctic maritime and subarctic continental. The mean monthly maximum and minimum temperature averages -6.3 and -11.3° C in February, the coldest month, and 11.9 and 8.4° C in August, the warmest month (NCDC 1971-2000, Western Regional Climate Center, data for Cape Newenham). Precipitation averages 90.1 cm annually and total snowfall averages 197.8 cm annually.

METHODS

We performed a GIS inventory of glaciers based on 1:63,360 scale 1979 USGS topographic maps that were scanned into a digital format. We digitized the glaciers into a map using ArcView 3.3 (ESRI 1996). We calculated the area of each mapped glacier using the spatial analysis extension of ArcView 3.3. We determined the elevation of the approximate center point of each glacier using the waypoint tool in TOPO! version 3.4.3 (National Geographic Holding 2003).

Two of us (PW and PL) surveyed each glacier in a tandem two-seater aircraft (Piper Supercub) at an airspeed of approximately 130 km/hr and an approach to within about 400 m above or to the side of each glacier. The glaciers were surveyed during September 2006, at the end of the summer melt season and prior to snowfall. To ensure high precision navigation, location of the aircraft flight path was displayed during flight on a digital map of the glaciers and recorded by a portable computer interfaced with a GPS using ArcPad 6.0 (ESRI 2002). Each glacier was photographed obliquely. Empty cirques that were shown to contain glaciers on USGS maps were also photographed and recorded as absent. Qualitative notes were taken on relative proportions of snow and ice, but no quantitative measures of glacier extent were made. Glaciers within the study area that were incidentally encountered during surveys yet were not previously mapped were recorded and photographed. We did not perform a systematic survey to determine whether other unmapped glaciers were present in the study area.

We categorized the digitized glaciers into two size classes, large (> 0.1 km^2) and small (<= 0.1 km^2). We tested the hypothesis that over the period 1972 - 2006, small glaciers have a higher likelihood of disappearing than large glaciers using Fisher's exact test for proportions (Hintze 2001) on the numbers of surveyed glaciers we recorded as present or absent.

RESULTS AND DISCUSSION

Objective 1 was addressed in 2006, and Objectives 2-4 will be addressed in future years. We digitized all 116 glaciers plotted on the 1979 USGS maps (Fig. 2, and see Appendix 2 for expanded view). We found 46.5 km² of glacier cover. Glaciers averaged 0.40 km² in area (median size: 0.16 km^2 , standard error: 0.07 km^2 , range $0.02 - 6.32 \text{ km}^2$). Glacier elevation ranged from 476 - 1295 m (mean: 950.30 m, median: 959.97 m, standard error: 13.35 m) (Appendix 1).

We conducted surveys on 1, 20, 28, and 29 September 2006. One to six photos were taken of each glacier (Fig 3). A light dusting of new snow had fallen by 28 September although glaciers were still distinguishable. Flight speed during surveys averaged 136 kph (range 103-151 kph) and altitude averaged 1,399 m (range 1,140 - 1,566 m).

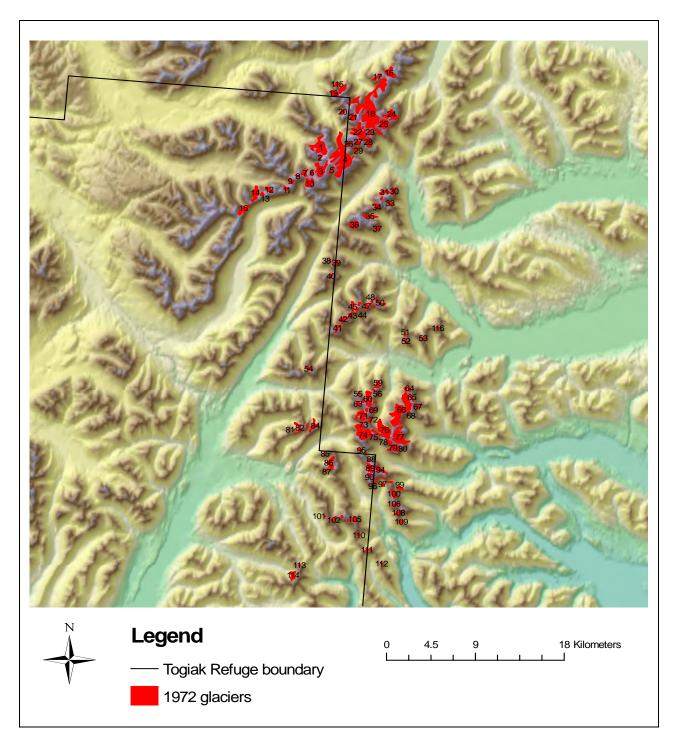


Figure 2. Locations of glaciers mapped by U.S. Geological Survey based on 1972 aerial photography.

We surveyed 109 glaciers and found 97 extant and 12 extinct. Weather prevented access to the remaining seven glaciers. Many of the extant glaciers were small remnants of their 1972 extent. Of the extant glaciers, 27% were categorized as small and 73% as large (Table 1). Of the glaciers that had disappeared, 75% were categorized as small. Significantly more (P < 0.001) of the small glaciers disappeared than large.



Figure 3a. Glacier 4 (foreground), an example of a relatively large (4.3 km² in 1972) Ahklun Mountain glacier.



Figure 3b. Glacier 111, an example of a relatively small (0.1 km² in 1972) Ahklun Mountain glacier.



Figure 3c. Glacier 101, an example of an empty cirque that contained a 0.03 km² glacier in 1972.

Table 1. Proportion of glaciers that disappeared from time of mapping in 1972 until surveyed in 2006.

Glacier status	Ν	Size ca N (prop	ategory portion)
		Small	Large
Extinct	12	9 (0.75)	3 (0.25)
Extant	97	26 (0.27)	71 (0.73)
Total	109	35 (0.32)	74 (0.68)

Incidental to the surveys, we found two substantial glaciers and 17 remnants of what appeared to have been larger glaciers in the recent past (Fig 4) but were not mapped on the original USGS maps. We find it likely that these glaciers were present but not detected during the original mapping.



Figure 4. New Glacier 7, an example of a relatively large glacier not shown during the original mapping.

We conclude that the Ahklun Mountain glaciers are rapidly disappearing since: 1) 11% have ablated completely over a period of 26 years, 2) the smallest glaciers have disappeared at a disproportionately high rate, and 3) many of those remaining appear to be much smaller than in 1972. Assuming that summer temperatures in Alaska continues to increase, we suspect that the rate of glacier extinction in the Ahklun Mountains will increase over the next few decades.

FUTURE WORK

Objective 1. Inventory the glaciers remaining in the Ahklun Mountains.

During the summer of 2007, we will complete this objective by photographing the seven glaciers that were not reached during 2006. We will also seek to understand and rectify if necessary measurement discrepancies between this study and past studies, as our area measurements are different from Manley's (1999).

Objective 2. Document the current areal extent of all known glaciers in the Ahklun Mountains.

We will vertically photograph all known glaciers at a scale of approximately 1:5,000 to 1:10,000. Photographs will be geo-referenced and two dimensional areal extent of each glacier will be determined. The new glacier map will be compared with the 1972 USGS maps to determine area changes.

Objective 3. Document the current extent in three dimensions of a sample of six glaciers in the Ahklun Mountains.

We will select a subset of approximately six glaciers and accurately document their current extent in three dimensions. Glaciers will be selected as representative of various microclimates and sizes. We will establish an elevational baseline from which future changes can be compared by documenting the change of the glacier surfaces. This will be done by profiling the centerline with high precision location measurements gained through an aircraft-based laser rangefinder combined with GPS. These measurements will be combined with the areal extent gained in Objective 2 to establish the full surface profile.

Objective 4. Recapitulate all available history of glaciers in the Ahklun Mountains.

Historical evidence of glacier extents through time will be researched. All available photographs of glaciers will be acquired and the extent of ice at the six study glaciers through time will be quantified.

ACKNOWLEDGEMENTS

This project was funded by the Togiak National Wildlife Refuge and the National Science Foundation. We appreciate the reviews provided by P. Spencer and S. McGee.

LITERATURE CITED

- American Geographical Society. 1960. Nine glacier maps, northwestern North America. American Geographical Society Special Publication 34. 37pp.
- Briner, J.P. Kaufman, D.S., Werner, A., Caffee, M., Levy, L., Kaplan, M.R. and R. C. Finkel. 2002. Glacier readvance during the late glacial (Younger Dryas?) in the Ahklun Mountains, southwestern Alaska: Geology 30:679-682.
- Environmental Systems Research Institute 1996. ArcView version 3.3. Environmental Systems Research Institute, Inc., Redlands, California, USA.
- Environmental Systems Research Institute 2002. ArcPad version 6.0. Environmental Systems Research Institute, Inc., Redlands, California, USA.
- Hintze, J. L. 2001. NCSS. Kaysville, Utah., url:http://www.ncss.com.
- International Association of Hydrological Sciences/ United Nations Educational, Scientific and Cultural Organization. 1998. Fluctuations of Glaciers 1990–1995. Volume VII, Zurich: World Glacier Monitoring Service.
- International Union of Geodesy and Geophysics (Commission on Cryospheric Sciences), United Nations Environment Programme and United Nations Educational, Scientific and Cultural Organisation. 2005. Fluctuations of Glaciers, 1995–2000, Volume VIII. World Glacier Monitoring Service, Zurich.
- Kaufman, D.S. and W. F. Manley. 2004. Pleistocene maximum and Late Wisconsin glacier extents across Alaska, U.S.A., in Ehlers, J. and Gibbard, P.L., eds., Quaternary Glaciations— Extent and Chronology, Part II: North America. Developments in Quaternary Science Volume 2, Amsterdam, Elsevier, 9-27.
- Kaufman, D.S., Manley, W.F., Forman, S.L., Hu, F.S., Preece, S.J., Westgate, J.A. and A. P. Wolfe. 2001. Paleoenvironment of the last interglacial-to-glacial transition, Togiak Bay, southwestern Alaska. Quaternary Research 55:190-202.
- Levy, L.B., Kaufman, D.S., and A. Werner. 2004. Holocene glacier fluctuations, Waskey Lake, northeastern Ahklun Mountains, southwestern Alaska. The Holocene 14:185-193.
- Manley, W.F., Kaufman, D.S., and J. P. Briner. 2001. Late Quaternary glacial history of the southern Ahklun Mountains, southeast Beringia—Soil development, morphometric, and radiocarbon constraints: Quaternary Science Reviews 20:353-370.
- Manley, W. F. and D. S. Kaufman. 2002. Alaska paleoglacier atlas: Institute of Arctic and Alpine Research, University of Colorado, URL:http://instaar.colorado.edu/QGISL/ak_paleoglacier_atlas, v. 1.

Molnia, B. F. 2006. Late nineteenth to early twenty-first century behavior of Alaskan glaciers as indicators of changing regional climate. In press, Global and Planetary Change, doi:10.1016/j.gloplacha.2006.07.011.

National Geographic Holdings. 2003. TOPO! URL: http://maps.nationalgeographic.com/topo/

- National Snow and Ice Data Center. 2005. World glacier inventory. World Glacier Monitoring Service and National Snow and Ice Data Center/World Data Center for Glaciology. Boulder, CO. url:http://nsidc.org/data/g01130.html
- Sapiano, JJ, Harrison, W. D. and K. A. Echelmeyer. 1998. Elevation, volume, and terminus changes of nine glaciers in North America. Journal of Glaciology 44:119-135.

Appendix 1. Current status of Ahklun Mountain glaciers.	Elevation and area were determined
from USGS maps based on 1972 aerial photography.	

1 Present 1054.61 1.70 60.0765 15 2 Present 1025.96 1.15 60.0639 15 3 Present 1025.96 1.15 60.0532 15 4 Present 1174.39 0.20 60.05508 1 6 Unknown 1065.28 0.17 60.050476 15 8 Unknown 1071.37 0.08 60.04071 15 9 Present 1034.80 0.22 60.04043 15 10 Present 951.89 0.17 60.03327 15 11 Present 822.35 0.30 60.03052 1 13 Present 803.02 0.53 60.01019 15 16 Present 876.30 0.70 60.15403 15 17 Present 829.67 0.30 60.14896 15 18 Present 853.14 0.87 60.12965 1	Glacier	Status	Elevation (m)	Area (km ²)	Latitude (degrees)	Longitude (degrees)
2 Present 1217.68 0.12 60.06639 15 3 Present 1025.96 1.15 60.05371 15 4 Present 1022.60 4.34 60.06532 15 5 Present 1174.39 0.20 60.05508 1 6 Unknown 1065.28 0.17 60.004076 15 8 Unknown 1071.37 0.08 60.044671 15 9 Present 1034.80 0.22 60.04043 15 10 Present 119.53 0.69 60.03927 15 12 Present 822.35 0.30 60.02531 15 13 Present 833.02 0.53 60.01019 15 16 Present 876.30 0.70 60.15403 15 17 Present 829.67 0.30 60.14896 15 16 Present 853.14 0.87 60.02257 15						159.37377
3 Present 1025.96 1.15 60.05371 15 4 Present 1022.60 4.34 60.06532 15 5 Present 1174.39 0.20 60.05508 1 6 Unknown 1065.28 0.17 60.05042 15 7 Unknown 949.45 0.29 60.04076 15 8 Unknown 1071.37 0.08 60.04671 15 9 Present 1119.53 0.69 60.03981 15 10 Present 822.35 0.30 60.03052 1 13 Present 833.02 0.53 60.01019 15 14 Absent 693.72 0.77 60.02531 15 14 Absent 833.02 0.53 60.011019 15 16 Present 876.30 0.70 60.15403 15 17 Present 829.67 0.30 60.11803 15 <td< td=""><td>2</td><td>Present</td><td>1217.68</td><td>0.12</td><td></td><td>159.37254</td></td<>	2	Present	1217.68	0.12		159.37254
4 Present 1022.60 4.34 60.06532 15 5 Present 1174.39 0.20 60.05508 1 6 Unknown 1065.28 0.17 60.05042 15 7 Unknown 949.45 0.29 60.04976 15 8 Unknown 1071.37 0.08 60.04671 15 9 Present 119.53 0.69 60.03981 15 10 Present 951.89 0.17 60.03052 1 13 Present 833.02 0.53 60.01019 15 14 Absent 693.72 0.77 60.02531 15 15 Absent 833.02 0.53 60.01113 15 16 Present 876.30 0.70 60.14896 15 18 Present 829.67 0.30 60.14896 15 20 Present 1022.30 0.40 60.1265 15 2						159.36902
5 Present 1174.39 0.20 60.05508 1 6 Unknown 1065.28 0.17 60.05042 15 7 Unknown 1071.37 0.08 60.04671 15 9 Present 1034.80 0.22 60.04043 15 10 Present 1119.53 0.69 60.0327 15 12 Present 822.35 0.30 60.02531 15 14 Absent 693.72 0.77 60.02531 15 15 Absent 833.02 0.53 60.01019 15 16 Present 876.30 0.70 60.15403 15 17 Present 829.67 0.30 60.14896 15 18 Present 829.67 0.30 60.14896 15 10 Present 1022.30 0.40 60.10801 15 21 Present 1022.30 0.40 60.12081 15						159.32622
6 Unknown 1065.28 0.17 60.05042 15 7 Unknown 949.45 0.29 60.04976 15 8 Unknown 1071.37 0.08 60.04671 15 9 Present 1034.80 0.22 60.04043 15 10 Present 1119.53 0.69 60.03981 15 11 Present 822.35 0.30 60.03052 1 13 Present 693.72 0.77 60.02531 15 14 Absent 693.72 0.77 60.15403 15 16 Present 876.30 0.70 60.15403 15 17 Present 829.67 0.30 60.14896 15 18 Present 762.00 0.17 60.11282 15 21 Present 762.00 0.17 60.11282 15 22 Unknown 1012.55 0.14 60.09257 15						159.3498
7 Unknown 949.45 0.29 60.04976 15 8 Unknown 1071.37 0.08 60.04976 15 9 Present 1134.80 0.22 60.04043 15 10 Present 1119.53 0.69 60.03327 15 11 Present 82.35 0.30 60.03052 1 13 Present 82.35 0.30 60.03052 1 13 Present 82.35 0.30 60.01019 15 14 Absent 693.72 0.77 60.02531 15 15 Absent 833.02 0.53 60.01019 15 16 Present 876.30 0.70 60.15403 15 18 Present 829.67 0.30 60.11113 15 19 Present 853.14 0.87 60.12965 1 20 Present 102.30 0.40 60.11282 15 21<						159.38471
8 Unknown 1071.37 0.08 60.04671 15 9 Present 1034.80 0.22 60.04043 15 10 Present 1119.53 0.69 60.03981 15 11 Present 951.89 0.17 60.03052 11 12 Present 822.35 0.30 60.02605 15 14 Absent 693.72 0.77 60.02531 15 15 Absent 833.02 0.53 60.01019 15 16 Present 876.30 0.70 60.15403 15 18 Present 990.90 6.32 60.11113 15 19 Present 853.14 0.87 60.12965 1 20 Present 1022.30 0.40 60.11848 15 21 Present 1012.55 0.14 60.09478 15 23 Unknown 1016 1.54 60.08151 15 <						159.39844
9 Present 1034.80 0.22 60.04043 15 10 Present 1119.53 0.69 60.03981 15 11 Present 951.89 0.17 60.03052 1 13 Present 822.35 0.30 60.03052 1 13 Present 693.72 0.77 60.02531 15 14 Absent 693.72 0.77 60.02531 15 15 Absent 833.02 0.53 60.01019 15 16 Present 876.30 0.70 60.15403 15 17 Present 829.67 0.30 60.14896 15 18 Present 853.14 0.87 60.12925 1 20 Present 762.00 0.17 60.11282 15 21 Present 1022.30 0.40 60.11821 15 22 Unknown 911.66 1.54 60.09478 15 <t< td=""><td></td><td></td><td></td><td></td><td></td><td>159.40993</td></t<>						159.40993
10 Present 1119.53 0.69 60.03981 15 11 Present 951.89 0.17 60.03327 15 12 Present 822.35 0.30 60.03052 1 13 Present 1027.79 0.13 60.02605 15 14 Absent 693.72 0.77 60.02531 15 15 Absent 833.02 0.53 60.01019 15 16 Present 876.30 0.70 60.15403 15 17 Present 829.67 0.30 60.14896 15 18 Present 990.90 6.32 60.11113 15 20 Present 762.00 0.17 60.12965 1 20 Present 1022.30 0.40 60.09267 15 23 Unknown 1012.55 0.14 60.09278 15 24 Present 887.27 0.91 60.11293 1						159.42181
11 Present 951.89 0.17 60.03327 15 12 Present 822.35 0.30 60.03052 1 13 Present 1027.79 0.13 60.02605 15 14 Absent 693.72 0.77 60.02531 15 15 Absent 833.02 0.53 60.01019 15 16 Present 876.30 0.70 60.15403 15 17 Present 829.67 0.30 60.14886 15 18 Present 990.90 6.32 60.11113 15 19 Present 762.00 0.17 60.12965 1 20 Present 1022.30 0.40 60.09277 15 23 Unknown 101.66 1.54 60.09277 15 24 Present 887.27 0.91 60.11293 1 25 Present 1055.22 0.77 60.03364 15 <						159.38747
12 Present 822.35 0.30 60.03052 1 13 Present 1027.79 0.13 60.02605 15 14 Absent 693.72 0.77 60.02531 15 15 Absent 833.02 0.53 60.01019 15 16 Present 876.30 0.70 60.15403 15 17 Present 829.67 0.30 60.14896 15 18 Present 990.90 6.32 60.11113 15 19 Present 853.14 0.87 60.12965 1 20 Present 762.00 0.17 60.11282 15 21 Present 1022.30 0.40 60.09257 15 23 Unknown 1012.55 0.14 60.09257 15 23 Unknown 1012.55 0.14 60.08154 15 24 Present 887.27 0.91 60.11293 1						159.42905
13 Present 1027.79 0.13 60.02605 15 14 Absent 693.72 0.77 60.02531 15 15 Absent 833.02 0.53 60.01019 15 16 Present 876.30 0.70 60.15403 15 17 Present 829.67 0.30 60.14896 15 18 Present 990.90 6.32 60.11113 15 19 Present 853.14 0.87 60.12965 1 20 Present 762.00 0.17 60.11282 15 21 Present 1022.30 0.40 60.1801 15 22 Unknown 1012.55 0.14 60.09257 15 23 Unknown 1015.22 0.77 60.10354 15 24 Present 887.27 0.91 60.11293 1 25 Present 105.22 0.77 60.10354 15						159.4591
14 Absent 693.72 0.77 60.02531 15 15 Absent 833.02 0.53 60.01019 15 16 Present 876.30 0.70 60.15403 15 17 Present 829.67 0.30 60.14896 15 18 Present 853.14 0.87 60.12965 1 20 Present 762.00 0.17 60.11821 15 21 Present 1022.30 0.40 60.09257 15 23 Unknown 911.66 1.54 60.09257 15 23 Unknown 1012.55 0.14 60.01293 1 25 Present 887.27 0.91 60.11293 1 25 Present 1055.22 0.77 60.10354 15 26 Unknown 1000.35 0.21 60.08161 15 27 Unknown 1000.35 0.27 60.04162 15						159.47147
15 Absent 833.02 0.53 60.01019 15 16 Present 876.30 0.70 60.15403 15 17 Present 829.67 0.30 60.14896 15 18 Present 990.90 6.32 60.11113 15 19 Present 853.14 0.87 60.12965 1 20 Present 762.00 0.17 60.11282 15 21 Present 1022.30 0.40 60.10801 15 22 Unknown 911.66 1.54 60.09257 15 23 Unknown 1012.55 0.14 60.01293 1 25 Present 887.27 0.91 60.11293 1 25 Present 1055.22 0.77 60.10354 15 26 Unknown 1000.35 0.21 60.08866 15 29 Present 831.80 0.15 60.0774 15						159.48417
16 Present 876.30 0.70 60.15403 15 17 Present 829.67 0.30 60.14896 15 18 Present 990.90 6.32 60.11113 15 19 Present 853.14 0.87 60.12965 1 20 Present 762.00 0.17 60.11282 15 21 Present 1022.30 0.40 60.09257 15 23 Unknown 911.66 1.54 60.09257 15 23 Unknown 1012.55 0.14 60.01293 1 24 Present 887.27 0.91 60.11293 1 25 Present 10856 0.16 60.08151 15 26 Unknown 1108.56 0.16 60.08151 15 28 Present 940.61 0.37 60.08364 15 29 Present 831.80 0.15 60.0774 15 <						159.50356
17Present829.670.3060.148961518Present990.906.3260.111131519Present853.140.8760.12965120Present762.000.1760.112821521Present1022.300.4060.108011522Unknown911.661.5460.092571523Unknown1012.550.1460.094781524Present887.270.9160.11293125Present1055.220.7760.103541526Unknown1108.560.1660.081511527Unknown1000.350.2160.083641528Present940.610.3760.085861529Present831.800.1560.07741530Present986.030.2760.041621531Present892.150.3060.038431532Present1251.810.0860.0237133Present815.340.2360.0237134Present815.340.1760.003381536Present703.780.3560.012681538Present995.170.1759.965321540Present934.820.1259.915611541Present906.190.2759.902331542						
18Present990.906.3260.111131519Present853.140.8760.12965120Present762.000.1760.112821521Present1022.300.4060.108011522Unknown911.661.5460.092571523Unknown1012.550.1460.094781524Present887.270.9160.11293125Present1055.220.7760.103541526Unknown1108.560.1660.081511527Unknown1000.350.2160.083641528Present940.610.3760.085861529Present831.800.1560.07741530Present986.030.2760.041621531Present892.150.3060.038431532Present1251.810.0860.031141533Present815.340.2360.0237134Present815.340.2360.003381535Present791.260.1760.00921538Present995.170.1759.965321540Present934.820.1259.915611541Present1066.190.2759.902331542Present1086.920.3159.90421544 <td></td> <td></td> <td></td> <td></td> <td></td> <td>159.25932</td>						159.25932
19Present853.140.8760.12965120Present762.000.1760.112821521Present1022.300.4060.108011522Unknown911.661.5460.092571523Unknown1012.550.1460.094781524Present887.270.9160.11293125Present1055.220.7760.103541526Unknown1108.560.1660.081511527Unknown1000.350.2160.083641528Present940.610.3760.085861529Present831.800.1560.07741530Present986.030.2760.041621531Present892.150.3060.038431532Present1251.810.0860.031141533Present860.150.1860.026941534Present815.340.2360.0237135Present703.780.3560.012681536Present91.820.0460.00921539Present934.820.1259.951611540Present934.820.1259.902331541Present1066.190.2759.902331542Present1086.920.3159.90421543 <td></td> <td></td> <td></td> <td></td> <td></td> <td>159.28203</td>						159.28203
20Present762.000.1760.112821521Present1022.300.4060.108011522Unknown911.661.5460.092571523Unknown1012.550.1460.094781524Present887.270.9160.11293125Present1055.220.7760.103541526Unknown1108.560.1660.081511527Unknown1000.350.2160.083641528Present940.610.3760.085861529Present831.800.1560.07741530Present986.030.2760.041621531Present892.150.3060.038431532Present1251.810.0860.031141533Present815.340.2360.0237134Present815.340.2360.0237135Present703.780.3560.012681536Present91.820.0460.00921539Present934.820.1259.951611540Present934.820.1259.902331541Present1066.190.2759.902331542Present1086.920.3159.90421543Present1048.510.0659.91541544						159.28779
21Present1022.300.4060.108011522Unknown911.661.5460.092571523Unknown1012.550.1460.094781524Present887.270.9160.11293125Present1055.220.7760.103541526Unknown1108.560.1660.081511527Unknown1000.350.2160.083641528Present940.610.3760.085861529Present831.800.1560.07741530Present986.030.2760.041621531Present892.150.3060.038431532Present1251.810.0860.0217133Present860.150.1860.026941534Present815.340.2360.0237135Present703.780.3560.012681536Present1007.970.5660.003381537Present991.820.0460.00921539Present934.820.1259.951611540Present934.820.1259.902331541Present1066.190.2759.902331542Present1086.920.3159.903421543Present1048.510.0659.91541544 </td <td></td> <td></td> <td></td> <td></td> <td></td> <td>159.3523</td>						159.3523
22Unknown911.661.5460.092571523Unknown1012.550.1460.094781524Present887.270.9160.11293125Present1055.220.7760.103541526Unknown1108.560.1660.081511527Unknown1000.350.2160.083641528Present940.610.3760.085861529Present831.800.1560.07741530Present986.030.2760.041621531Present892.150.3060.038431532Present1251.810.0860.026941534Present815.340.2360.0237135Present703.780.3560.012681536Present991.820.0460.000921539Present995.170.1759.965321540Present934.820.1259.951611541Present1066.190.2759.902331542Present1086.920.3159.909421543Present1048.510.0659.91541544Present109.110.1259.923391545Present854.350.2659.9233915						159.33898
23Unknown1012.550.1460.094781524Present887.270.9160.11293125Present1055.220.7760.103541526Unknown1108.560.1660.081511527Unknown1000.350.2160.083641528Present940.610.3760.085861529Present831.800.1560.07741530Present986.030.2760.041621531Present892.150.3060.038431532Present1251.810.0860.031141533Present860.150.1860.026941534Present815.340.2360.0237135Present703.780.3560.012681536Present991.820.0460.000921539Present934.820.1259.951611540Present934.820.1259.902331541Present1066.190.2759.902331542Present1086.920.3159.90421543Present109.110.1259.921141544Present109.110.1259.923391545Present854.350.2659.9233915						159.31893
24Present887.270.9160.11293125Present1055.220.7760.103541526Unknown1108.560.1660.081511527Unknown1000.350.2160.083641528Present940.610.3760.085861529Present831.800.1560.07741530Present986.030.2760.041621531Present892.150.3060.038431532Present1251.810.0860.031141533Present860.150.1860.026941534Present815.340.2360.0237135Present703.780.3560.012681536Present991.820.0460.000921539Present995.170.1759.965321540Present934.820.1259.951611541Present1066.190.2759.902331542Present1086.920.3159.909421543Present1048.510.0659.91541544Present109.110.1259.923391545Present854.350.2659.9233915						159.30498
25Present1055.220.7760.103541526Unknown1108.560.1660.081511527Unknown1000.350.2160.083641528Present940.610.3760.085861529Present831.800.1560.07741530Present986.030.2760.041621531Present892.150.3060.038431532Present1251.810.0860.031141533Present860.150.1860.026941534Present815.340.2360.0237135Present703.780.3560.012681536Present1007.970.5660.003381537Present991.820.0460.00921538Present995.170.1759.965321540Present934.820.1259.951611541Present1066.190.2759.902331542Present1048.510.0659.91541543Present1048.510.0659.91541544Present109.110.1259.9233915						159.28577
26Unknown1108.560.1660.081511527Unknown1000.350.2160.083641528Present940.610.3760.085861529Present831.800.1560.07741530Present986.030.2760.041621531Present892.150.3060.038431532Present1251.810.0860.031141533Present860.150.1860.026941534Present815.340.2360.0237135Present703.780.3560.012681536Present1007.970.5660.003381537Present991.820.0460.00921538Present995.170.1759.965321540Present934.820.1259.951611541Present1066.190.2759.902331542Present1086.920.3159.909421543Present1048.510.0659.91541544Present1099.110.1259.923391545Present854.350.2659.9233915						159.2485
27Unknown1000.350.2160.083641528Present940.610.3760.085861529Present831.800.1560.07741530Present986.030.2760.041621531Present892.150.3060.038431532Present1251.810.0860.031141533Present860.150.1860.026941534Present815.340.2360.0237135Present703.780.3560.012681536Present707.970.5660.003381537Present991.820.0460.00921538Present995.170.1759.965321540Present934.820.1259.951611541Present1066.190.2759.902331542Present1086.920.3159.909421543Present1048.510.0659.91541544Present109.110.1259.923391545Present854.350.2659.9233915		Present				159.26184
28Present940.610.3760.085861529Present831.800.1560.07741530Present986.030.2760.041621531Present892.150.3060.038431532Present1251.810.0860.031141533Present860.150.1860.026941534Present815.340.2360.0237135Present703.780.3560.012681536Present1007.970.5660.003381537Present791.260.1760.000921538Present995.170.1759.965321540Present934.820.1259.951611541Present1066.190.2759.902331542Present1048.510.0659.91541543Present1099.110.1259.923391545Present854.350.2659.9233915	26		1108.56	0.16	60.08151	159.32101
29Present831.800.1560.07741530Present986.030.2760.041621531Present892.150.3060.038431532Present1251.810.0860.031141533Present860.150.1860.026941534Present815.340.2360.0237135Present703.780.3560.012681536Present1007.970.5660.003381537Present791.260.1760.000921538Present995.170.1759.965321540Present934.820.1259.951611541Present1066.190.2759.902331542Present1086.920.3159.90421543Present1048.510.0659.91541544Present109.110.1259.923391545Present854.350.2659.9233915	27	Unknown	1000.35	0.21	60.08364	159.30566
30Present986.030.2760.041621531Present892.150.3060.038431532Present1251.810.0860.031141533Present860.150.1860.026941534Present815.340.2360.0237135Present703.780.3560.012681536Present1007.970.5660.003381537Present791.260.1760.000921538Present995.170.1759.965321540Present934.820.1259.951611541Present1066.190.2759.902331542Present1086.920.3159.909421543Present1048.510.0659.91541544Present109.110.1259.923391545Present854.350.2659.9233915	28	Present	940.61	0.37	60.08586	159.28766
31Present892.150.3060.038431532Present1251.810.0860.031141533Present860.150.1860.026941534Present815.340.2360.0237135Present703.780.3560.012681536Present1007.970.5660.003381537Present791.260.1760.000921538Present995.170.1759.965321539Present934.820.1259.951611540Present1066.190.2759.902331541Present1086.920.3159.909421543Present1048.510.0659.91541544Present109.110.1259.923391545Present854.350.2659.9233915	29	Present	831.80	0.15	60.0774	159.30975
32Present1251.810.0860.031141533Present860.150.1860.026941534Present815.340.2360.0237135Present703.780.3560.012681536Present1007.970.5660.003381537Present791.260.1760.000921538Present991.820.0460.000921539Present995.170.1759.965321540Present934.820.1259.951611541Present1066.190.2759.902331542Present1086.920.3159.909421543Present1048.510.0659.91541544Present1099.110.1259.923391545Present854.350.2659.9233915	30	Present	986.03	0.27	60.04162	159.23339
33Present860.150.1860.026941534Present815.340.2360.0237135Present703.780.3560.012681536Present1007.970.5660.003381537Present791.260.1760.000921538Present991.820.0460.000921539Present995.170.1759.965321540Present934.820.1259.951611541Present1066.190.2759.902331542Present1086.920.3159.909421543Present1048.510.0659.91541544Present1099.110.1259.921141545Present854.350.2659.9233915	31	Present	892.15	0.30	60.03843	159.24566
34Present815.340.2360.0237135Present703.780.3560.012681536Present1007.970.5660.003381537Present791.260.1760.000921538Present991.820.0460.000921539Present995.170.1759.965321540Present934.820.1259.951611541Present1066.190.2759.902331542Present1086.920.3159.909421543Present1048.510.0659.91541544Present1099.110.1259.923191545Present854.350.2659.9233915	32	Present	1251.81	0.08	60.03114	159.25434
34Present815.340.2360.0237135Present703.780.3560.012681536Present1007.970.5660.003381537Present791.260.1760.000921538Present991.820.0460.000921539Present995.170.1759.965321540Present934.820.1259.951611541Present1066.190.2759.902331542Present1086.920.3159.909421543Present1048.510.0659.91541544Present1099.110.1259.923191545Present854.350.2659.9233915	33	Present	860.15	0.18	60.02694	159.23941
36Present1007.970.5660.003381537Present791.260.1760.000921538Present991.820.0460.000921539Present995.170.1759.965321540Present934.820.1259.951611541Present1066.190.2759.902331542Present1086.920.3159.909421543Present1048.510.0659.91541544Present1099.110.1259.923141545Present854.350.2659.9233915	34	Present	815.34	0.23	60.0237	159.2599
37Present791.260.1760.000921538Present991.820.0460.000921539Present995.170.1759.965321540Present934.820.1259.951611541Present1066.190.2759.902331542Present1086.920.3159.909421543Present1048.510.0659.91541544Present1099.110.1259.923141545Present854.350.2659.9233915	35	Present	703.78	0.35	60.01268	159.27364
37Present791.260.1760.000921538Present991.820.0460.000921539Present995.170.1759.965321540Present934.820.1259.951611541Present1066.190.2759.902331542Present1086.920.3159.909421543Present1048.510.0659.91541544Present1099.110.1259.923141545Present854.350.2659.9233915					60.00338	159.30021
38Present991.820.0460.000921539Present995.170.1759.965321540Present934.820.1259.951611541Present1066.190.2759.902331542Present1086.920.3159.909421543Present1048.510.0659.91541544Present1099.110.1259.921141545Present854.350.2659.9233915					60.00092	159.25688
39Present995.170.1759.965321540Present934.820.1259.951611541Present1066.190.2759.902331542Present1086.920.3159.909421543Present1048.510.0659.91541544Present1099.110.1259.921141545Present854.350.2659.9233915						159.33758
40Present934.820.1259.951611541Present1066.190.2759.902331542Present1086.920.3159.909421543Present1048.510.0659.91541544Present1099.110.1259.921141545Present854.350.2659.9233915						159.32698
41Present1066.190.2759.902331542Present1086.920.3159.909421543Present1048.510.0659.91541544Present1099.110.1259.921141545Present854.350.2659.9233915						159.33459
42Present1086.920.3159.909421543Present1048.510.0659.91541544Present1099.110.1259.921141545Present854.350.2659.9233915						159.31365
43Present1048.510.0659.91541544Present1099.110.1259.921141545Present854.350.2659.9233915						159.30563
44Present1099.110.1259.921141545Present854.350.2659.9233915						159.29423
45 Present 854.35 0.26 59.92339 15						159.29423
						159.28097
						159.29009
						159.27671
						159.26525

U					
49	Absent	876.30	0.04	59.92496	159.25021
50	Absent	665.68	0.18	59.92784	159.23499
51	Absent	1010.72	0.04	59.8598	159.36024
52	Present	1007.67	0.07	59.89353	159.18832
53	Present	920.50	0.07	59.89764	159.15717
54	Present	996.70	0.16	59.85967	159.35975
55	Absent	958.60	0.08	59.83861	159.26592
56	Absent	890.93	0.05	59.8401	159.23244
57	Present	1039.98	0.05	59.84378	159.23884
58	Present	990.90	0.13	59.8468	159.23292
59	Present	750.72	0.16	59.8503	159.23265
60	Present	1128.67	0.83	59.83379	159.24686
61	Present	830.88	0.04	59.83178	159.23516
62	Present	1148.18	0.07	59.83184	159.25668
63	Present	1146.05	0.20	59.82872	159.2639
64	Present	1064.97	0.11	59.84625	159.17403
65	Present	1080.21	0.16	59.83898	159.16963
66	Present	1039.67	3.35	59.82663	159.18785
67	Present	872.03	0.10	59.83004	159.15796
68	Absent	1083.26	0.03	59.82403	159.17087
69	Present	1005.23	0.00	59.82387	159.23854
70	Present	1226.82	0.10	59.82342	159.24878
70	Present	1086.31	0.10	59.81852	159.25605
72	Present	915.31	0.13	59.81387	159.24145
73	Present	1109.17	0.13	59.81117	159.24145
		876.60			159.24772
74 75	Present		1.77	59.80042	
75 76	Present	1165.86	0.04	59.79716	159.22867
76 77	Present	837.29	1.84	59.80316	159.21044
77	Present	982.98	1.65	59.79819	159.18579
78	Present	1069.24	0.20	59.79307	159.2024
79	Present	1044.24	0.33	59.78839	159.19632
80	Present	954.33	0.19	59.78756	159.18694
81	Present	958.90	0.03	59.79872	159.37642
82	Present	844.30	0.29	59.80312	159.36664
83	Present	899.77	0.06	59.80351	159.35365
84	Present	719.33	0.46	59.80425	159.34096
85	Absent	982.98	0.05	59.7772	159.31634
86	Present	743.41	0.55	59.76895	159.30748
87	Present	934.21	0.05	59.76197	159.31181
88	Present	979.63	0.06	59.77441	159.23684
89	Present	1175.92	0.45	59.76687	159.23347
90	Present	1153.36	0.11	59.76084	159.23364
91	Present	1295.40	0.02	59.75867	159.2299
92	Absent	841.55	0.05	59.75735	159.21822
93	Absent	896.11	0.03	59.75836	159.20784
94	Present	757.12	0.39	59.7662	159.21665
95	Present	879.35	0.11	59.78342	159.25198
96	Present	998.22	0.09	59.75284	159.22482
97	Present	528.52	0.11	59.75206	159.2085
98	Present	791.57	0.09	59.75475	159.19535
99	Present	740.97	0.19	59.74964	159.17713
100	Present	930.55	0.37	59.74367	159.18684
101	Absent	821.44	0.03	59.71708	159.30656

102	Present	961.03	0.14	59.71693	159.29249
103	Present	1086.61	0.05	59.71778	159.27632
104	Present	1078.08	0.07	59.71441	159.26352
105	Present	900.68	0.23	59.71559	159.25297
106	Present	972.92	0.13	59.73221	159.18454
107	Present	1025.65	0.04	59.73373	159.17822
108	Present	861.06	0.20	59.72475	159.17718
109	Present	780.90	0.10	59.71712	159.1703
110	Present	819.30	0.06	59.70081	159.24427
111	Present	792.48	0.12	59.68683	159.22604
112	Present	852.53	0.05	59.67454	159.1981
113	Present	778.46	0.06	59.66679	159.34519
114	Present	476.10	0.43	59.65652	159.35563
115	Present	736.40	0.19	60.1388	159.35315
116	Present	999.44	0.07	59.90844	159.13282

Appendix 2. Enlarged view of Ahklun Mountain glacier locations based on 1972 aerial photography.

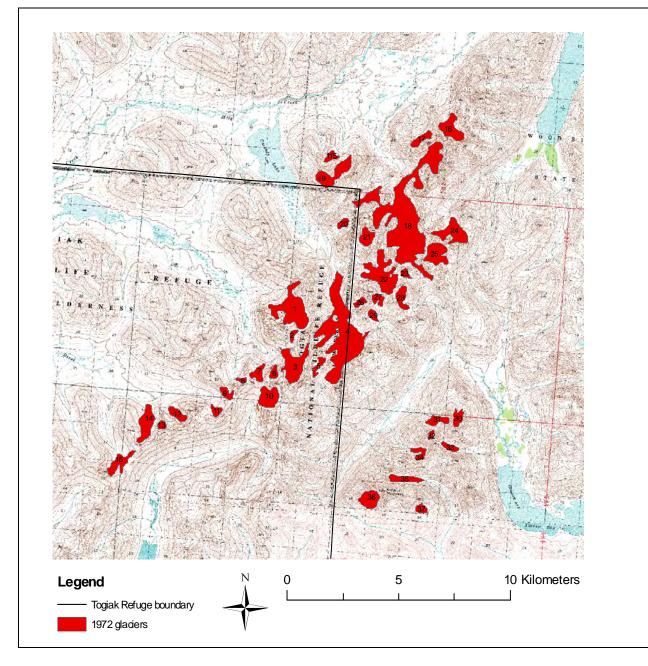


Figure A2-1. Northern glaciers of the Ahklun Mountains.

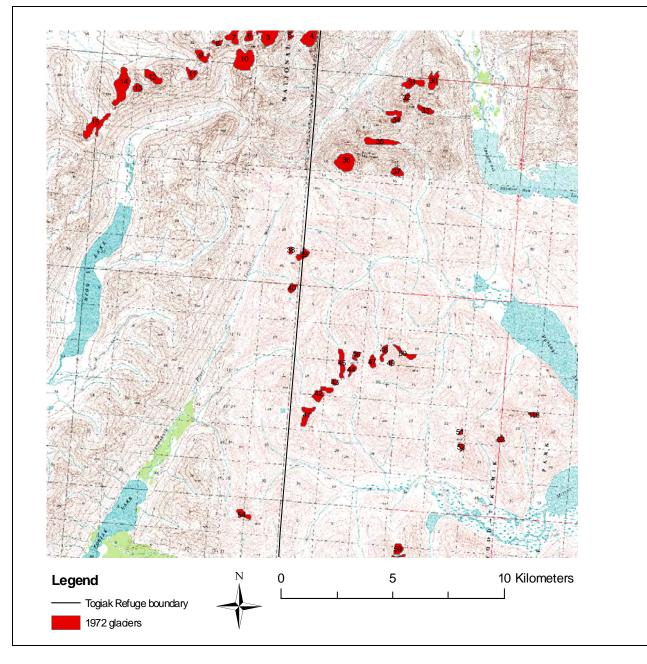


Figure A2-2. Central glaciers of the Ahklun Mountains.

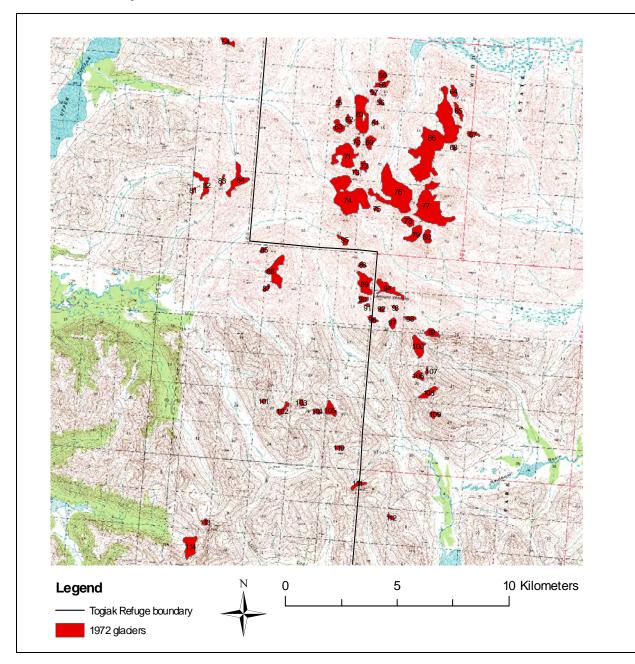


Figure A2-3. Southern glaciers of the Ahklun Mountains.