Desert National Wildlife Refuge HCR 38 Box 700 Las Vegas, NV 89124 702/879-6110

http://www.desertcomplex.fws.gov

U.S. Fish & Wildlife Service http://www.fws.gov

June 2005



U.S. Fish & Wildlife Service

Desert National Wildlife Refuge The Refuge is a remarkable land encompassing great diversity of terrain and climate wrapped in wild beauty and solitude.

Introduction

Welcome to the Desert National Wildlife Refuge The Desert National Wildlife Refuge includes more than 1.5 million acres (over 2,300 square miles) in southern Nevada. The vast refuge is large enough to cover the state of Rhode Island twice, and still have room left for over a quarter of a million football fields. This is the largest National Wildlife Refuge in the lower 48 states.

The Desert NWR forms one of the largest intact blocks of desert bighorn sheep habitat remaining in the Southwest. The population fluctuates with ecological conditions.

All roads are primitive, and ordinary passenger vehicles are not recommended. The wildlife and wildlands of the area are best appreciated by traveling on foot or horseback into the backcountry.

The Desert NWR contains six major mountain ranges rising to an elevation of almost 10,000 feet. Annual rainfall ranges from less than 4 inches at low elevations to more than 15 inches on the highest peaks. The wide range of elevation and rainfall has created amazingly diverse habitat suited to a wide variety of flora and fauna. The Desert NWR is a land of great diversity. Here the Mojave Desert ecosystem merges with the Great Basin ecosystem on this vast dry landscape.

Plan your trip wisely and take time to get out of your car and onto this remarkable land to experience its stark beauty, wildness and solitude.



Early History Of The Refuge

The area now known as the Desert NWR

1700s

1850s

1900s

1936-

DNWR

Established

Prehistoric People



has been utilized by ancient people for thousands of years: first by Archaic people and then during the last several hundred years by the Southern Paiutes and others. These Native Americans traveled in small mobile bands while following the seasonal ripening of plants and the movements of animals. The evidence of these ancient people is seen in numerous cultural resource sites such as agave roasting pits, rock shelters, camps, rock art and ancient artifacts.

Spears were commonly used for hunting larger game such as mule deer and bighorn sheep. The spear thrower or atlatl was a revolutionary advance in weapon design that allowed the spear to be thrown with far greater power, range and accuracy.

Roasting pits are circular mounds of

firecracked and whitened limestone

Agave Roasting Pit



that were used by ancient people for cooking meats and vegetables. Native foods such as agave were placed in a bed of hot coals mixed with limestone cobbles and covered with vegetation and earth to slow cook for many hours. Limestone was discarded after each use and eventually formed a low mounded hill with a central depression.

Petroglyphs



Petroglyphs are images chipped into stone, most often through a thin, dark layer on the rock known as desert varnish, exposing the light rock underneath to create the images. Pictographs or rock paintings are less common, usually found on the light-colored surfaces in protected places such as rock shelters and beneath overhangs.

The true meanings of these images remains unknown but are thought to document various aspects of social and religious life.

Later History Of The Refuge

Paiute Indians were living near the watering places in the late 1700s when Europeans first visited the region. These were Spanish pioneers searching for a route between settlements in present day New Mexico and California which later became known as the Spanish Trail. In the mid 1850s Mormon settlers moved into southern Nevada. Some settled in the area that is now near downtown Las Vegas. By the 1880s settlements in the Moapa Valley (east towards the Colorado River) were well established.

> Around the turn of the century, two wagon trails now known as the Alamo Road and the Mormon Well Road were developed as travel routes by pioneers in this region. These trails served early efforts at mining and ranching in this part of the state.

The Desert National Wildlife Refuge was established by executive order in 1936 for the protection, enhancement, and maintenance of desert bighorn sheep. Corn Creek Spring, purchased in 1939 by the Federal Government, was an old ranch site and stage coach stop used by prospectors and cattlemen, as well as poachers and bootleggers.

During the early stages of World War II an aerial bombing and gunnery range was superimposed on the western portion of the Desert NWR. This use continues today as the U.S. Air Force Nevada Test and Training Range. Due to safety and other security concerns this area is closed to all public entry.

Bighorn Sheep

The agile desert bighorn is at home in steep rocky mountains and foothills

where it finds food, water; escape

space. Bighorn can be extremely

intolerant of human interference and the 1.5 million acres of

terrain and, most importantly,

the Desert NWR provides much needed refuge. Having

rebounded from a record low

of 300 in the late 1930s, the desert bighorn population now


numbers approximately 750.

This is well below the peak numbers recorded during the late 70s to the middle

Bighorn Habitat



© Gary Kramer



Horns



The majestic curled horns of the mature desert bighorn ram weigh approximately 30 pounds and may reach 30-40 inches on the outside curl. The ewe has slightly curved horns only 10-13 inches long. These horns are permanent and continue to grow throughout the animal's life.

Water



Trapping and Radio Telemetry

Bighorn Management

The males clash with their horns to establish social rank. Two rams will charge one another at combined speeds of nearly 45 miles per hour with the resulting crack of impact heard over a mile away. The rams with the largest horns generally prove themselves most dominant.

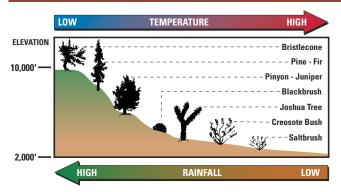
Water is the most limiting factor for bighorn populations and is in short supply on much of the Refuge. For this reason, over 30 springs have been improved and 30 "guzzlers" developed. Guzzlers, or rain catchments, collect precipitation and deliver it to storage tanks that fill a small drinking trough. The improvement and careful placement of water sources dramatically helps bighorn populations. More widespread distribution of water lowers competition for water and forage and reduces vulnerability to predators and disease.

In order to better manage the bighorn sheep population, animals are occasionally captured and relocated. At times, bighorn sheep are trapped with nets, then transported to release sites. The sheep are relocated to re-establish herds in former historic ranges, ensuring the survival of the desert bighorn.



Often the trapped sheep are marked with ear tags and may be fitted with a radio collar that enables tracking of individuals to determine seasonal movements.

Life Zones



Life Zones



The wide range of elevation and rainfall on the Desert NWR has created a great diversity of flora and fauna. Vegetation and associated wildlife depends on soil type, seasonal moisture, temperature, and elevation. These life zones change markedly with elevation. Seven distinct plant communities are recognized.

Over 500 species of plants have been identified in plant communities or zones varying from saltbrush on the valley floors to ponderosa pinewhite fir and bristlecone pines at the highest elevations.

The boundaries between these zones are seldom sharp. The lower communities extend upward on warm south facing slopes and the higher communities descend downslope on cooler or moister sites.

Plant Communities



Bristlecone Pine

Near 10,0001, where the growing seasons are the shortest, the only trees surviving the extreme conditions are the bristlecone pines. These very long lived trees are found in the Sheep Mountain Range.

Pine-Fir Forest

At elevations of approximately 7,5001 to 9,0001, where snow and rain linger, ponderosa pine and white fir are dominant. They form well developed, nearly closed canopy forests.

Life Zones













Pinyon-Juniper Woodland

This open canopy forest occurs from approximately 60001 to 75001 where precipitation may be 10t-15t per year, much of which is received as snow. Utah juniper and single-leaf pinyon pine dominate this community that forms a zone between brush and true forest.

Blackbrush Community

This community dominated by blackbrush is found at 4,2001 to 60001 on steep rolling hills. Soils are typically shallow. Different species of yucca, including Joshua tree, Mormon tea and cholla cactus are common associates.

Joshua Tree Woodland

The apparently dominant species in this habitat type is the Joshua tree, although the bulk of plant material consists of a variety of widely spaced shrubs known as the understory. Joshua trees are commonly found between 30001 to 50001 elevations.

Creosote Bush Community

This open scrubland dominated by the creosote bush consists of widely spaced shrubs and various cacti. Other common species include yucca, Mormon tea, bursage and range ratney. This community is found in elevations of 2,4001 to 3,6001 and receives less than 5 f of rain.

Saltbrush Community

In some basins on the valley floors, particularly those with low nocturnal temperatures and very high soil salinity, the saltbrush community predominates. A good example of this community can be found on the valley floor between Corn Creek Field Station and Highway 95.



Flowers

Desert Annual Wildflowers



and summer wildflowers that are spectacular in years of abundant winter rainfall. These desert annuals avoid the heat and drought by surviving as seeds in the soil, often for decades, until favorable conditions occur. When environmental conditions are right they quickly sprout, flower and drop seed, compressing their lives into a very brief time period.

The deserts of the Mojave are

known for their displays of spring

SFWS Photo





Palmer's Penstemon



Indian Paintbrush



Mojave Yucca

This common member of the mallow family has showy, scarlet to peach flowers. The foliage is a dusty graygreen covered with dense, short, shiny hairs. Ancient people used the globernallow as a treatment for eve infection as well as the source of a tea used as a hair conditioner and a treatment for sore throats.

Palmer's penstemon is a large multistemmed perennial with fragrant showy pale-pink or lavender flowers. The leaves of this plant were used by Native Americans to numb the pain of a sore tooth.

Indian paintbrush derives its name from the top leaves or bracts that look as though they have been dipped in vivid, scarlet paint. This partially parasitic species is often found growing in or near shrubs. Their roots tap into these host plants enabling the paintbrush to obtain much of its food and moisture from them.

All yucca species have evolved a special relationship with the vucca moth. The female moth enters the flower gathering pollen into a tiny ball and then flies to another flower and pollinates it. She then lays her eggs in the ovary of the flower and her young develop there with an assured food source of developing fruit. One cannot exist without the other.

Over 320 Species of Birds

Birds



Golden Eagle

The wide variety of vegetation communities in the Desert NWR provides an ideal habitat for many birds. Over 320 species have been identified within its boundaries.

Despite the hot, dry environment of the lower desert many species have adapted well to it. Species commonly seen include the black-throated sparrow, Le Conte's thrasher, sage sparrow, loggerhead shrike, cactus wren and the greater roadrunner.

The roadrunner is a ground dwelling

bird built for speed with a sleek body and long legs. It is able to fly short distances, but prefers to run, reaching speeds of 30 miles per hour.



Roadrunner

In the higher pinyon-juniper woodlands, species



Pygmy Owl

such as bushtit, spotted towhee, broad-tailed hummingbird and pinyon jav are common. The pinyon jay is a highly gregarious bird that is well known for collecting pinyon pine seeds and transporting them to communal caching areas where they store them in the ground for later use.

The high elevation pine forests are home to the olive-sided flycatcher. Clark's nutcracker, white-breasted nuthatch and the red-naped sapsucker. This woodpecker drills parallel rows of small holes in live trees, then returns later to feed on the sap and trapped insects.

Mammals

The Desert NWR, with its great diversity of habitat types, is home to 52 species of mammals. Species found in the higher pine forests include cliff chipmunk, spotted skunk, long-legged myotis bat and occasionally the porcupine.



Mountain Lion



Kit Fox



Kangaroo Rat

Coyote

In the brushy areas of the middle elevations, various species of bats along with cottontail rabbits, ground squirrels, and coyotes are commonly found. The less commonly seen mountain lion grows from 5-91 long including the tail, stands 2.51 at the shoulder, and weighs as much as 125– 200 pounds. Their favorite prey is the mule deer. Mountain lions often stalk

and ambush their prey by leaping on their backs and breaking their necks.

The low desert communities provide habitat for many mammals well adapted to the hot, dry climate, such as the kit fox. This small nocturnal fox, about the size of a domestic cat, has exceptionally large ears. The feet are heavily furred which gives them good support on the deep sandy soils of their desert habitat. Their range closely coincides with their favorite prey, the kangaroo rat. The nocturnal kangaroo rat spends the day in its burrow, plugging the entrance with soil to keep the interior cool. This desert dweller never needs to drink water, getting all the water it needs from seeds. Also found in this harsh community is the California myotis, whitetail antelope squirrel, and the blacktail jackrabbit.

Some species, such as the coyote, bobcat, gray fox, and mule deer, are found in many life zones. The highly adaptable coyote is similar in size and appearance to a medium-sized, slender dog. It scavenges carrion and may eat berries and plant material, as well as hunting small mammals, reptiles, and occasionally birds.

Reptiles



Rattlesnake



Horned Lizard



Chuckwalla



Collared Lizard

Amphibians

Over 35 reptiles, including snakes, lizards, and tortoises, as well as 4 amphibians have been identified in the Desert NWR and are present in all but the coldest life zones.

Reptiles and Amphibians

Reptiles found include the chuckwalla, horned lizard (also known as horned toad), Mojave rattlesnake, western king snake, banded gecko and the federally protected* desert tortoise. The desert tortoise feeds on forbs, grasses and flowers that provide much of their necessary moisture. Tortoises spend most of their lives underground in burrows that may be up to 301 long. Tortoises can live 75– 100 years and grow to 15£ in length.

The chuckwalla is a large vegetarian lizard found in areas of rocky outcroppings. It feeds on buds, flowers, and fruits of a variety of plants. When alarmed the chuckwalla will retreat to safety in a rock crevice and distend its body by gulping air, thus wedging itself firmly in place and making it difficult for a predator to capture it. Native Americans occasionally used them for food.

Colorful collared lizards are found on rocky slopes and rock strewn alluvial fans (bajadas). These lizards have powerful jaws and often hunt grasshoppers, cicadas, moths, wasps, and small lizards by sight, seizing their prey with a quick rush. The collared lizard often runs on its back legs when moving at high speeds.

Although temperatures soar in areas of direct sun, in the immediate vicinity of shaded, moist areas around springs and seeps, moderate temperatures prevail. Here, several species of amphibians can be found around the ponds at Corn Creek.

© Sharon Schafer

^{*} The desert tortoise is listed as Threatened under the Endangered Species Act.

Rules and Regulations

Vehicular Travel



All motorized vehicles must be licensed and registered for highway use. They are permitted only on designated named roads as shown on the map. Vehicular travel on Service Roads is prohibited.

Operation of All-terrain Vehicles (ATVs),

cycles and quads, is not permitted within

Roads are rough, unimproved and may

be impassable for passenger cars. They

are occasionally closed for maintenance

or rehabilitation. Road closed signs are

Make sure your vehicle is in good working

condition, has a full tank of fuel and

adequate emergency supplies. Don't

forget to check your spare tire! No fuel

or service is available within the Desert

NWR. Please call ahead for current road

Camping is permitted year round but is

twenty-eight (28) day period. Following

the 14 day period, person(s) may not relocate within ten (10) miles of the site that was just previously occupied until

limited to 14 consecutive days during any

completion of the 28 day period. All camps

except backpack camps must be within 501

of designated roads. Camping within 1/4

mile of water developments or springs is

Campfires are permitted but there is

own. Be careful with fire, a firepan is recommended. Please call ahead for

seasonal fire restrictions.

no wood available; you must bring your

including but not limited to all-terrain

the Refuge.

information.

prohibited.

posted for your safety.

NOTE: This is a partial list of common rules and regulations. Previously dated brochures may contain changes and/or new regulations which may be in effect. Please contact the Refuge Manager with specific questions.





Hiking and Horseback **Riding Areas**



The entire Desert NWR, (excluding the portion overlain by Nevada Test and Training Range), is open to hiking and horseback riding. Water is scarce and critical to wildlife. Horseback riders must carry feed and water for their stock. In order to protect native plants, it is highly recommended that only certified weedfree feed be brought onto the Refuge.

Hunting







Animal and Plant Life







The western half of the Desert NWR is used by the U.S. Air Force's Nevada Test and Training Range as a bombing, gunnery and aerial warfare training facility. There may be unexploded, live ordinance in this area. All public access to this area is prohibited by federal law.



Rules and Regulations

No hunting allowed within the Refuge boundary except for desert bighorn sheep hunting by permit only.

Carrying, possessing or discharging firearms or other weapons including crossbows, bow and arrows or airguns is prohibited. This includes carrying, possessing or discharging fireworks and explosives.

Damaging rock art or disturbing archeological sites is a violation of federal law. Removing objects of antiquity, rocks, minerals or fossils is not allowed.

All pets on the Desert NWR must be leashed at all times.


Attempting to collect, possess, disturb, injure, remove or transport any animal, plant, or parts thereof, is a violation of federal law.

There are no trash cans on the Refuge. Please carry out everything you bring in.

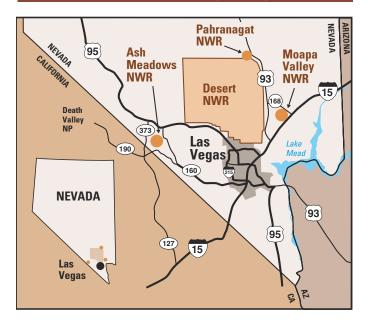
Littering is strictly prohibited!

Safety Tips for Desert

Be Prepared	Travel through the back country requires preparation to ensure a safe, enjoyable trip. Plan your trip carefully! When entering the Refuge from Corn Creek, please register at the
	Visitor Contact Station podium. Cellular telephone and radio coverage are limited in this area. Don't travel or hike alone! Let someone know your travel plans, schedule, and the general area you will be in. Stick to your plan and don't forget to report your return.
Carry Water	No water is available on the Desert NWR. Always bring plenty of water—don't ration it! A person requires at least one gallon of water per day in the summer heat.
Be Ready for Heat	Protect yourself from the sun! Wear a hat, light colored clothing, and sunscreen. Prevent exhaustion by pacing yourself and avoiding extreme midday heat.
Weather	Elevation ranges from 2,4001 to 10,0001. Climate varies widely and in summer temperatures may reach 117°F/47°C. Days may be hot and the nights may be cold.
No fuel or service is available within the Desert NWR.	Snow occurs almost every winter in the Sheep Range, with occasional sub-zero temperatures, and may result in road closures. It is smart to always dress in layers and obtain a current weather forecast. Flash floods can be caused, in a matter of minutes, by quick, severe
	thunderstorms. Never camp or park



Visit Nearby Refuges



Ash Meadows National Wildlife Refuge



Moapa Valley National Wildlife Refuge



Pahranagat National Wildlife Refuge



Admire the beauty of over 23,000 acres of spring-fed wetlands and alkaline desert uplands. Walk the Crystal Springs boardwalk to learn about some of the 25 species found here and nowhere else in the world—12 of which are threatened or endangered. Watch wildlife at Point of Rocks or visit the historic Longstreet cabin. 775/372-5435

Warm water springs from the hillsides giving life to the Moapa Valley. Refuge staff and their partners work to restore this fragile habitat for the endangered Moapa dace. The Refuge is currently closed to the public until all safety hazards are removed. 702/879-6110

This "valley of shining waters" bordering the Mojave and Great Basin deserts offers a resting spot for migratory birds and waterfowl. Enjoy this desert oasis while camping, fishing, hunting, or observing wildlife. 775/725-3417

Desert NWR Map

Desert NWR Map

PAHRANAGAT NATIONAL WILDLIFE REFUGE and US 93

Where Do I Start?

The major access point to the Desert NWR is through the Corn Creek Field Station, which can be reached by travelling north on U.S. Highway 95 approximately 25 miles from downtown Las Vegas. A brown sign on the east side of the highway marks the 4-mile gravel road into Corn Creek.

0

0

