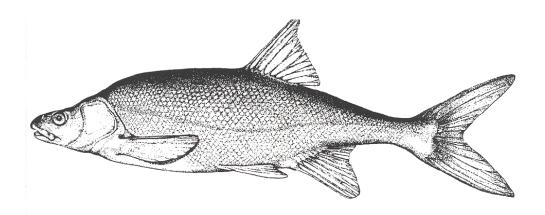
ROUNDTAIL CHUB (*GILA ROBUSTA*) STATUS SURVEY OF THE LOWER COLORADO RIVER BASIN

Jeremy B. Voeltz, Wildlife Technician Nongame Branch, Wildlife Management Division



Final Report to The Central Arizona Project Native Fish Conservation and Nonnative Aquatic Species Management and Control Program U.S. Fish and Wildlife Service Ecological Services Field Office Phoenix, Arizona

and

U.S. Bureau of Reclamation Phoenix Area Office Phoenix, Arizona

Technical Report 186 Nongame and Endangered Wildlife Program Program Manager: Terry B. Johnson Arizona Game and Fish Department 2221 West Greenway Road Phoenix, Arizona 85023-4399

January 2002

CIVIL RIGHTS AND DIVERSITY COMPLIANCE

The Arizona Game and Fish Commission receives federal financial assistance in Sport Fish and Wildlife Restoration. Under Title VI of the 1964 Civil Rights Act, Section 504 of the Rehabilitation Act of 1973, Title II of the Americans with Disabilities Act of 1990, the Age Discrimination Act of 1975, Title IX of the Education Amendments of 1972, the U.S. Department of the Interior prohibits discrimination on the basis of race, color, religion, national origin, age, sex, or disability. If you believe you have been discriminated against in any program, activity, or facility as described above, or if you desire further information please write to:

Arizona Game and Fish Department Office of the Deputy Director, DOHQ 2221 West Greenway Road Phoenix, Arizona 85023-4399

and

The Office for Diversity and Civil Rights U.S. Fish and Wildlife Service 4040 North Fairfax Drive, Room 300 Arlington, Virginia 22203

AMERICANS WITH DISABILITIES ACT COMPLIANCE

The Arizona Game and Fish Department complies with all provisions of the Americans with Disabilities Act. This document is available in alternative format by contacting the Arizona Game and Fish Department, Office of the Deputy Director at the address listed above or by calling (602) 789-3290 or TTY 1-800-367-8939.

RECOMMENDED CITATION

Voeltz, J.B. 2002. Roundtail chub (*Gila robusta*) status survey of the lower Colorado River basin. Nongame and Endangered Wildlife Program Technical Report 186. Arizona Game and Fish Department, Phoenix, Arizona.

ACKNOWLEDGMENTS

The author wishes to thank the following museums for use of information from their databases and/or collections: The Academy of Natural Sciences, Philadelphia, PA; Arizona State University Collection of Fishes, Tempe, AZ; Cornell University Ichthyology Collection, Ithaca, NY; Florida Museum of Natural History, Gainesville, FL; Harvard Museum of Comparative Zoology, Cambridge, MA; Illinois Natural History Survey, Champaign, IL; Muséum National d'Histoire Naturelle, Paris, France; Museum of Southwestern Biology, Albuquerque, NM; National Museum of Natural History, Smithsonian Institution, Washington, D.C.; Oklahoma State University, Collection of Vertebrates, Stillwater, OK; Texas Natural History Collections, Austin, TX; Tulane University Museum of Natural History, Belle Chasse, LA; University of Arizona Fish Collection, Tucson, AZ; University of Michigan Museum of Zoology, Ann Arbor, MI; USGS Biological Survey Collection, Fort Collins, CO (collection moved in 1993 to Museum of Southwestern Biology, Albuquerque, NM).

The author wishes to acknowledge Ross Timmons who played a large role in the development and implementation of this project. In addition, my sincere thanks to the following people for providing assistance in the completion of this project: Chuck Benedict, Rob Bettaso, Mark Brouder, Andy Clark, Adele Girmendonk, Jim Hatten, Lee Luedeker, Kevin Morgan, Pam Sponholtz, Brian Vrooman, Dave Weedman, Kirk Young, and many others who assisted with field work for this project or the preparation of this report.

PROJECT FUNDING

Funding for this project was provided by: U.S. Fish and Wildlife Service Contract No. 1448-00002-96-0814 as part of the Native Fish Conservation and Nonnative Aquatic Species Control and Management programs of the April 1994 and April 2001 Biological Opinions on the Central Arizona Project and its potential to introduce and spread nonnative aquatic species in the Gila River basin. Additional support from the Arizona Game and Fish Department's Heritage Fund, hunting and fishing license revenues, and voluntary contributions to Arizona's Nongame Wildlife Checkoff assisted in completion of this report.

EXECUTIVE SUMMARY

Purpose. The roundtail chub (*Gila robusta*) has been a species of concern since the late 1970s due to dwindling distribution and abundance throughout its range. The U.S. Fish and Wildlife Service funded this project to: (1) assemble existing information on the species, (2) identify existing information gaps, and (3) conduct surveys to fill these information gaps and establish its current status. This information is necessary to determine the need for future management of the species. This report serves to identify the present status of the roundtail chub and the headwater chub (*Gila nigra*, formerly referred to as *Gila robusta grahami*) in the lower Colorado River basin, including summaries of taxonomy and life history (habitat, diet, reproduction, and age and growth) of both species.

Historic Distribution. Historically, the roundtail chub was found throughout the Colorado River and its tributaries. In the lower Colorado River basin, the roundtail chub has been documented in the Little Colorado, Bill Williams, Gila, Salt, and Verde rivers, and most of their perennial tributaries. The headwater chub was found in the middle to headwater reaches of middle sized-streams in the Gila River basin.

Stream Survey Priorities. Roundtail and headwater chub populations with no current information available were identified and used to develop a survey strategy to fill existing information gaps. Populations surveyed for this report were prioritized based primarily upon three criteria: (1) streams known to contain historic populations of roundtail or headwater chubs with no museum collections associated with those streams, (2) streams with historic populations of roundtail or headwater chubs that have not been surveyed within the last ten years, and (3) streams with historic populations of roundtail or headwater chubs that have been surveyed within the last 10 years but the population are deemed highly vulnerable to changes or impacts.

Current Distribution. Currently, roundtail and headwater chubs are known to occur in at least 30 streams in the lower Colorado River basin. Roundtail and headwater chubs are considered extirpated from 13 streams. Due to lack of recent survey data (mainly due to access restrictions) the population status for 14 streams that historically contained roundtail or headwater chubs is unknown.

Species Status. It is estimated that the roundtail chub currently occupies about 18% of its historic range in the lower Colorado River basin, and the headwater chub currently occupies about 40% of its historic range in the lower Colorado River basin. Of the 30 streams known to currently contain roundtail or headwater chubs, 17 are classified as Unstable-Threatened, 12 are classified as Stable-Threatened, and 1 is classified as Stable-Secure.

Executive Summary	i
Introduction	1
Methods	2
Mapping and Reporting Methods	
Survey Methods	
Methods used to Describe Population Status	
Results	5
Taxonomy	
Taxonomic Status of Fishes in Genus Gila	
Life History	
Description of the Species	
Origins and Distribution	
Habitat	
Diet	
Reproduction	
Age and Growth	
Parasites	
Historic Distribution	
Lower Colorado River	
Little Colorado River and Tributaries	
Bill Williams River and Tributaries	
Gila River and Tributaries	
Salt River and Tributaries	
Verde River and Tributaries	
Agua Fria River and Santa Cruz River basins	
Mexico	
Site-Specific Distribution and Status	
Lower Colorado River Mainstream	
Little Colorado River and Tributaries	
Little Colorado River	
Zuni River	25
Chevelon Creek	
East Clear Creek	
Bill Williams River and Tributaries	
Bill Williams River	
Santa Maria River	
Big Sandy River	
Trout Creek	
Burro Creek	
Build Creek	
Conger Creek	
Francis Creek	

TABLE OF CONTENTS

Wilder Creek	37
Gila River and Tributaries	38
Upper Gila River	39
San Francisco River	40
Eagle Creek	41
San Carlos River	43
Ash Creek	43
Lower Gila River	44
San Pedro River	45
Aravaipa Creek	47
Salt River and Tributaries	
Salt River	48
White River	50
Black River	51
Carrizo Creek	52
Corduroy Creek	
Cedar Creek	54
Cibecue Creek	
Canyon Creek	55
Cherry Creek	
Salome Creek	
Tonto Creek	58
Horton Creek	60
Christopher Creek	
Haigler Creek	
Marsh Creek	62
Gordon Creek	63
Spring Creek	64
Rock Creek	
Buzzard Roost Creek	66
Rye Creek	67
Gun Creek	68
Verde River and Tributaries	69
Verde River	69
Oak Creek	71
Beaver Creek (Wet and Dry Beaver creeks)	72
West Clear Creek	74
East Verde River	76
Webber Creek	77
Fossil Creek	
Deadman Creek (South Fork)	80
Agua Fria River and Tributaries	81
Hassayampa River and Tributaries	81
Santa Cruz River and Tributaries	81
	<i>.</i> .
Summary and Conclusions	
Present Distribution	81

Current and Future Threats	87
Gaps In Knowledge	
Management Options	
	0.1
Literature Cited	

FIGURES

Figure 1. Historic distribution of roundtail and headwater chubs in the lower Co	olorado River
basin	
Figure 2. Current distibution of roundtail and headwater chubs in the lower Colorad	lo River basin
-	
Figure 3. Streams with an unknown current distribution of roundtail and headwater	r chubs in the
lower Colorado River basin	

TABLES

Table 1. Currently recognized Gila species in the Colorado River basin	2
Table 2. Taxonomic designations by authors for Gila populations morphologically intermedia	ate
between G. robusta and G. intermedia	9
Table 3. Morphometric differences between Gila robusta, Gila nigra, and Gila intermedia	10
Table 4. Roundtail and headwater chub population status in the lower Colorado River basin	82
Table 5. Estimated historic and current ranges (in linear stream km) of the roundtail and	
headwater chubs in the lower Colorado River basin	83
Table 6. Abundance of roundtail and headwater chubs in streams sampled during 1999-2001	86

APPENDIXES

Appendix A. Stream Sampling Criteria.	106
Appendix B. List of Abbreviations and Names of Fishes	108
Appendix C. Contact Information for Personal Communications.	110
Appendix D. Tables of Museum Collections	112
Appendix E. Tables of Sampling Records	152
Appendix F. Other Materials Examined	

Roundtail chub (*Gila robusta*) Status Survey of the Lower Colorado River Basin

Jeremy B. Voeltz

INTRODUCTION

The roundtail chub (*Gila robusta*) is a member of the minnow family Cyprinidae, and is one of six recognized species in the genus Gila endemic to the Colorado River basin (Minckley et al. 1986; Minckley and DeMarais 2000; J. Nelson, pers. comm. [Table 1]). The roundtail chub is included on the Arizona Game and Fish Department's (AGFD) list of Wildlife of Special Concern in Arizona (in prep.), which will replace Threatened Native Wildlife in Arizona (AGFD 1988). It is also listed as endangered in New Mexico (Propst 1999) by the New Mexico Department of Game and Fish (NMDGF). The U.S. Fish and Wildlife Service (USFWS) listed Gila robusta "grahami" in the Gila River basin as a category 2 candidate species during the 1982, 1985, and 1989 notices of review of candidate species (Harlow 1999). In 1989, ongoing genetic work considered the subspecies "grahami" invalid, and the Desert Fish Recovery Team (DFRT) recommended listing of the entire Gila robusta binomial as a category 2 candidate species (DFRT 1989). It remained in category 2 through the 1991 and 1994 notices of review of candidate species. The DFRT recommended listing *Gila robusta* as threatened or endangered in 1992, 1993, and 1996 (DFRT 1992, 1993, 1996). In 1993, the DFRT renewed its recommendation for listing of *Gila robusta* and concluded that new genetic information supported separate listing of the lower Colorado River basin population (DFRT 1993). However, no listing action was initiated and in 1995-1996 the species was dropped from recognition as a candidate species when policy changes abolished category 2 species from the notice of review of candidate species (Harlow 1999).

This report fulfills contract number 1448-00002-96-0814, to provide the USFWS with a complete status report on the roundtail chub in the lower Colorado River basin, including all putative subspecies (*Gila robusta "grahami*") with the exception of *Gila robusta jordani* (*G. r. jordani* is protected under the Endangered Species Act with a completed Recovery Plan [USFWS 1985]). The USFWS funded this project to: (1) assemble existing information on the species, (2) identify existing information gaps, and (3) conduct surveys to fill these information gaps and establish its current status. This information is necessary to determine the need for future management of the species.

The name *Gila grahami* (Baird and Girard 1854) was applied by Rinne (1969, 1976) as a subspecies of *Gila robusta*. As detailed later, DeMarais (1992) and Minckley and DeMarais (2000) identified syntypes of *Gila grahami* as *Gila robusta*, relegating the name "grahami" as synonymous with "robusta" and invalid for use. The earliest replacement name for "grahami" is *Gila nigra* (Cope and Yarrow 1875), now recognized as a full species (Minckley and DeMarais 2000, J. Nelson, pers. comm.). At the inception of this project, *Gila robusta* "grahami" (=nigra) was considered a subspecies of *G. robusta*, and therefore the status of *Gila nigra* will also be included in this report, with distribution information for the roundtail chub (*G. robusta*) and the headwater chub (*G. nigra*) provided in Minckley and DeMarais (2000). This report will

summarize historic distribution, life history, taxonomy, current distribution, and current status of the roundtail chub and the headwater chub in the lower Colorado River basin.

Table 1. Currently recognized <i>Gila</i> species in the Colorado River basin.	
Latin Name	Common Name
Gila cypha	humpback chub
Gila elegans	bonytail chub
Gila intermedia	Gila chub
Gila nigra	headwater chub
Gila robusta jordani	Pahranagat roundtail chub
Gila robusta	roundtail chub
Gila seminuda	Virgin chub

METHODS

MAPPING AND REPORTING METHODS

The scope of this survey covers the lower Colorado River basin, defined as the Colorado River basin from Glen Canyon Dam, Arizona, downstream to the Colorado River's confluence with the Sea of Cortez, Mexico. The mainstem Colorado River in the lower basin is reported on as a whole due to low abundance of specimens. To facilitate more efficient data summarization in this report the Gila River basin was divided into upper and lower reaches following the example of Minckley (1985). The upper Gila River basin is defined as the Gila River and its tributaries from Coolidge Dam upstream to its headwaters. The lower Gila River basin is defined as the Gila River and its tributaries from immediately below Coolidge Dam downstream to its confluence with the Colorado River.

Requests for historical data were submitted by posted letter, e-mail, or through collection database queries of museum collections via the Internet. Museum collection records queried included: The Academy of Natural Sciences Department of Ichthyology (ANSP); Arizona State University Collection of Fishes (ASU); Cornell University Ichthyology Collection (CU); Florida Museum of Natural History (FLMNH); Harvard Museum of Comparative Zoology (MCZ); Illinois Natural History Survey (INHS); Muséum National d'Histoire Naturelle (MNHN); Museum of Southwestern Biology Division of Fishes (MSB); National Museum of Natural History (NMNH); Oklahoma State University (OSU); Texas Natural History Collections (TNHC); Tulane University Museum of Natural History (TMNH); University of Arizona Fish Collection (UA); University of Michigan Museum of Zoology (UMMZ); and USGS Biological Survey Collection (USGS). Descriptions of collection localities are reported in the units provided with original collection data.

Despite best attempts by museums to assure accuracy of specimen identification, verification cannot be guaranteed and is the responsibility of researchers at the museums. Incomplete information gathered through database queries was supplemented by phone, e-mail, or postal mail requests for additional information.

Arizona Game and Fish Department	January 2002
NGTR 186: Roundtail Chub Status Survey of the Lower Colorado River Basin	Page 3

For the purpose of this report, a collection record refers to a record where fish were preserved and accessioned into a museum. A sampling record refers to a record where fish were identified by qualified biologists but no specimens were preserved. Collection records for roundtail and headwater chubs are provided in Appendix D. Sampling records for roundtail and headwater chubs are provided in Appendix E. In Appendixes D and E, streams are listed in alphabetical order by drainage (Colorado River mainstem, Little Colorado River and tributaries, Bill Williams River and tributaries, upper Gila River and tributaries, lower Gila River and tributaries, Salt River and tributaries, and Verde River and tributaries). In text, streams are listed by drainage, with the primary river in the drainage listed first, followed by its tributaries in downstream progression.

Historic and current ranges of roundtail and headwater chubs were estimated using information from museum collections, agency databases, records found in literature, and consultation with experts. Using this information, estimated historic range was recorded in linear stream kilometers (km) using ARC View and ARC Info software. Estimated current range was recorded with the same methods using information from recent collection and sampling data. Streams known to contain historic populations, but not sampled recently due to access restrictions were measured to determine estimated km of streams in which the current status of the chub population is unknown. Percentage of historic range currently occupied by roundtail and headwater chubs was calculated by dividing the estimated km of current range by the estimated km of historic range. Percentage of historic range where current status of the population is unknown was calculated using the same methods (km of unknown range/km of historic range).

AGFD Native Fish Program and Heritage Data Management System (HDMS) specialists compiled land ownership maps, provided separately. Maps were constructed to depict current estimated ranges of roundtail and headwater chubs and land ownership status within a 1.6 km (1.0 mile [mi]) buffer zone around the streams. Upper and lower end points for each stream were selected in an attempt to include all perennial water or suspected distribution of roundtail or headwater chubs, based upon best estimate. Land ownership statistics for Arizona were calculated by HDMS based on the Arizona State Land Department (ASLD) land ownership database. Geographic Information System (GIS) covers for perennial water were originally developed by the AGFD Statewide Riparian Inventory. Land ownership statistics and perennial water GIS covers for New Mexico were developed and provided by the New Mexico Resource GIS Program, a cooperative program between University of New Mexico and the New Mexico Information Technology Commission.

While reviewing the New Mexico land ownership data it was clear that the area surrounding the upper Gila and San Francisco rivers is not 100% private lands as indicated the New Mexico GIS covers. According to topographical maps, the area is predominately managed by the Gila National Forest (U.S. Forest Service) with some private holdings. Because the data was provided to this project by the New Mexico Resource GIS program, the error could not be corrected. To avoid confusion on the maps, the error is noted and the area is given a different hue.

Arizona Game and Fish Department	January 2002
NGTR 186: Roundtail Chub Status Survey of the Lower Colorado River Basin	Page 4

Recent records representing extant roundtail or headwater chub populations were identified on each map when survey locations could be determined based on available information. Many of the UTM coordinates for collections had already been identified and were provided to this project through the Arizona State University (ASU) Southwestern Fishes database, under the management of Peter J. Unmack at ASU. Information available for some records was not sufficient to accurately map survey locations and these records were not mapped. UTM coordinates provided (Appendixes D and E) with survey localities should be used with caution, as some of the coordinates were plotted after the surveys occurred, based upon descriptions of the survey locations. The coordinates are included to provide estimated historic and current ranges of the species and are not to be interpreted as finite locations of specific populations.

A list of abbreviations and names of fishes (common and scientific) used throughout this report are provided in Appendix B. Contact information for personal communication (pers. comm.) sources are listed in Appendix C. Materials cited specifically in text are provided in the Literature Cited section. Other materials examined, but not cited in text, are provided in Appendix F.

SURVEY METHODS

Stream-specific distribution and status information for roundtail and headwater chub populations in the lower Colorado River basin was gathered from published literature; unpublished agency reports, records, manuscripts, and files; scientific collecting permit reports; personal communications with knowledgeable biologists; and academic databases.

Information gathered was used to perform a "Gap Analysis" to identify streams with no current information on the status of roundtail and headwater chubs (Appendix A). Streams where current information was not available were identified and used to delineate information gaps to allow for development of a survey strategy. Streams surveyed for this report were prioritized using primarily three criteria. Highest priority was given to streams with known roundtail or headwater chub populations that did not have any chub collections in a museum associated with those streams. Second priority was given to streams with historic roundtail or headwater chub populations that had not been surveyed during the last ten years. Third priority was given to streams but the chub populations were deemed highly vulnerable to changes or impacts. Additional criteria were assessed (Appendix A), but (other than criterion for access availability) provided little input in determining priority.

AGFD personnel surveyed streams for this project during summers of 2000 and 2001 according to priorities established in the Gap Analysis. Surveys were qualitative, focusing on habitats considered likely to contain chubs (undercut banks, root wads, debris dams, large boulders and boulder complexes, pools, and eddies [Bestgen and Propst 1989, Ziebell and Roy 1989, Karp and Tyus 1990, Brouder et al. 2000]). Survey methods included the use of Smith-Root backpack electroshocking units, seines, experimental gill nets, trammel nets, hook and line, and visual

Arizona Game and Fish Department	January 2002
NGTR 186: Roundtail Chub Status Survey of the Lower Colorado River Basin	Page 5

observation. A sub-sample of chubs and other fishes sampled were preserved using techniques in Minckley (1973) and accessioned into the ASU Collection of Fishes.

METHODS USED TO DESCRIBE POPULATION STATUS

Stream-specific status designations for current roundtail and headwater chub populations were based upon the categories described by Weedman et al. (1996) and Girmendonk and Young (1997). Qualitative descriptors were used to describe estimated fish abundance (abundant, common, uncommon, rare, absent) due to a lack of quantifiable data. Using the most current information available, roundtail and headwater chub populations were placed into one of five categories:

Stable-Secure	chubs are abundant or common, data over the past 5-10 years shows a stable, reproducing population with successful recruitment; no impacts from nonnative aquatic species exist; and no current or future habitat altering land or water uses were identified.
Stable-Threatened	chubs are abundant or common, data over the past 5-10 years shows a reproducing population, although recruitment may be limited; predatory or competitive threats from nonnative aquatic species exist; and/or some current or future habitat altering land or water uses were identified.
Unstable-Threatened	chubs are uncommon or rare with a limited distribution; data over the past 5-10 years shows a declining population with limited recruitment; predatory or competitive threats from nonnatives aquatic species exist; and/or serious current or future habitat altering land or water uses were identified.
Extirpated	chubs are no longer believed to occur in the system.
Unknown	lack of data precludes determination of status.
	D

RESULTS

TAXONOMY

The original description of *Gila robusta* was made by Baird and Girard from specimens collected in 1851 from the Zuni River (Baird and Girard 1853a). The original description of *Gila nigra* was made by E.D. Cope from specimens collected in 1874 from Ash Creek and the San Carlos River (Cope and Yarrow 1875).

Arizona Game and Fish Department	January 2002
NGTR 186: Roundtail Chub Status Survey of the Lower Colorado River Basin	Page 6

Although full species status has not been questioned for *G. robusta* (Miller 1946), several generic and specific names have been applied to the species over the years. The following scientific names have been used in reference to the roundtail chub (*G. robusta*) and the headwater chub (*G. nigra*), and are based largely on the works of Rinne (1976), Sublette et al. (1990), and Minckley and DeMarais (2000):

- *Gila robusta*, Baird and Girard 1853a: 369 (original description from Zuni River, New Mexico), 1853b: 148-149; Girard 1856: 205; Cope and Yarrow 1875: 663; Evermann and Rutter 1895: 483; Jordan and Evermann 1896: 227; Gilbert and Scofield 1898: 493; Cockerell 1908: 171; Snyder 1915: 581; Jordan et al. 1930: 114; Miller 1945: 104; Winn and Miller 1954: 273; Koster 1957: 58; LaRivers 1962: 392; Miller and Lowe, 1964: 140; Minckley and Deacon 1968: 1427; Holden and Stalnaker 1970: 409; Rinne and Minckley 1970: 16; Miller 1972: 242; Minckley 1973: 99; Rinne 1976: 89; Smith et al. 1979: 614; Bestgen 1985a: 1; Bestgen et al. 1985: 1; Propst et al. 1986: 2; Bestgen et al. 1987: 353; Propst et al. 1988: 45; Minckley and DeMarais 2000: 251-256.
- *Gila gracilis*, Baird and Girard 1853a: 369 (original description from Zuni River, New Mexico); Girard 1856: 205; Cope and Yarrow 1875: 665; Jordan and Gilbert 1883: 228.
- Ptychocheilus vorax, Girard 1856: 209, 1859: 301.
- *Gila affinis*, Abbott 1860: 473-474 (original description from Kansas River in error, correct locality unknown).
- Lueciscus robustus, Günther 1868: 241.
- Lueciscus zunnensis, Günther 1868: 241.
- Gila nacrea, Cope 1871: 441.
- *Gila robusta robusta*, Miller 1946: 414, 1955: 131, 1961: 377-378; Simon 1951: 79; LaRivers 1952: 100, 1962: 392, 1994: 388-390; Beckman 1963: 45; Miller and Lowe 1964: 141; Uyeno and Miller 1965: 39; Barber and Minckley 1966: 317-319; Cole 1968: 471-472; Minckley and Alger 1968: 471-472; Rinne and Minckley 1970: 16-18; Minckley 1973: 100-101; Rinne 1976: 76-82, 87-91.
- *Gila nigra*, Cope and Yarrow 1875: 663 (original description from Ash Creek and the San Carlos River, Arizona); Minckley and DeMarais 2000: 251-256.
- *Gila grahami*, Baird and Girard 1854: 389; Girard 1856: 205, 1859: 61; Cope 1871: 441; Cope and Yarrow 1875: 665; Jordan and Gilbert 1883: 228.
- Lueciscus grahami, Günther 1868: 242.
- Ptychocheilus lucius, Evermann and Rutter 1895: 476 (misidentified).
- Richardsonius gibbosus, Snyder 1915: 582.
- Gila robusta: robusta x intermedia, Barber and Minckley 1966: 317-319.
- *Gila robusta grahami*, Rinne and Minckley 1970: 16-17; Minckley 1973: 102-103; Rinne 1976: 76-82, 87-91; Deacon et al. 1979; DeMarais 1986.

Taxonomic Status of Fishes in Genus Gila

Taxonomic status of fishes in the genus *Gila* has changed significantly over time. Closely related and even identical species were occasionally assigned to different genera by early taxonomists (Uyeno 1960). For example, the Gila chub (*Gila intermedia*) has at various times been placed in five separate cyprinid genera, namely *Tigoma*, *Squalius*, *Leuciscus*, *Richardsonius*, and *Gila* (DeMarais 1995). Miller (1946) assigned several currently recognized *Gila* species (*G. intermedia*, *G. robusta*, *G. seminuda*, and *G. elegans*) to the "*Gila robusta* complex", believing they comprised a series of ecological subspecies. Compounding the taxonomic problems associated with the genus *Gila* is a large degree of variation among populations, and in some cases overlap of morphological and meristic characters traditionally used to distinguish separate species. Following the example of DeMarais (1992), the name "*grahami*" is used for convenience in discussing populations to which the name has been previously applied in museum collections and in the literature reviewed, with no taxonomic validity implied.

Studies conducted by Rinne (1969, 1976) on populations of *Gila* from the Gila River basin used morphological and meristic characters to focus on taxonomic problems related to *G. intermedia* and *G. robusta*. He supported recognition of both species (*G. robusta* and *G. intermedia*), but also concluded that two subspecies of *G. robusta* were present in the Gila River basin (*G. r. robusta* and *G. r. grahami*).

Using morphological and meristic data, Holden and Stalnaker (1970) conducted a study of the genus *Gila* in the upper and lower Colorado River basins, which included 130 *G. robusta*; however, the study only included ten specimens of *G. robusta* from the lower Colorado River basin (all ten from the Black River). The authors concluded that *G. robusta* (which at the time, encompassed the problematic form, *G. r. grahami*, found in the Gila River basin) was morphologically uniform throughout the entire Colorado River basin. Lack of sufficient specimens from the lower Colorado River basin undoubtedly prevented recognition of the variability existing between many of the lower Colorado River basin populations identified as *G. robusta*.

DeMarais (1986) used morphological and meristic data to demonstrate that G. r. grahami populations spanned the entire morphological/meristic distance between G. *intermedia* and G. *robusta*, rather than forming a discrete unit. He proposed that the form referred to as G. r. grahami originated through hybridization between G. *robusta* and G. *intermedia* during the Miocene to early Pliocene.

Using protein electrophoresis, DeMarais (1992) examined genetic variation between *G. robusta*, *G. intermedia*, and *G. r. grahami*. Results identified a high degree of variation existing between populations of *G. r. grahami*. Examination of *G. robusta* populations (specimens representing four distinct sub-basins) indicated stronger genetic similarity between populations, relative to *G. r. grahami* and *G. intermedia*. DeMarais (1992) reported that syntypes of *G. grahami* examined by R.R. Miller and W.L. Minckley (cited as pers. comm. in DeMarais 1992) were actually

Arizona Game and Fish Department	January 2002
NGTR 186: Roundtail Chub Status Survey of the Lower Colorado River Basin	Page 8

specimens of *G. robusta*, relegating the name *grahami* to a synonym of *robusta*, thus unavailable to be used as the name for the intermediate form.

Based upon the reidentification of syntypes, Minckley and DeMarais (2000) reiterated the synonymy of *grahami* with *robusta* and the unavailability of the name "*grahami*" to be used for the intermediate form. The authors identified the earliest replacement name available as *Gila nigra* (Cope and Yarrow 1875) described from specimens collected in Ash Creek and the San Carlos River in 1874. The authors proposed full species status for *Gila nigra*, considering it a species of hybrid origin, stating "species-level recognition acknowledges the widespread, parapatric, inter- and intraspecific geographic ranges of the three forms" (*G. robusta, G. nigra,* and *G. intermedia*). The American Fisheries Society will recognize *Gila nigra* in the 2002 edition of *Common and Scientific Names of Fishes from the United States, Canada, and Mexico* (J. Nelson, pers. comm.). A summary of taxonomic nomenclature assigned to populations of "*grahami*" (=*nigra*) by several authors and museums is provided in Table 2, as is the current nomenclature that will be followed in this report.

Colloquial names for *G. robusta* published in the literature are numerous, and include roundtail chub (Minckley 1973, Sublette et al. 1990, Girmendonk and Young 1997), Gila trout (Minckley 1973), Verde trout (Minckley 1973, Siebert 1980, Girmendonk and Young 1997), bonytail (Madsen 1935a, Gee 1938, Hemphill 1954), squawfish (Simon 1951), Colorado Gila (LaRivers 1994), Colorado chub (Vanicek and Kramer 1969), roundtail (LaRivers 1994), and in Mexico, charalito aleta redondo (Rinne and Minckley 1991).

LIFE HISTORY

Description of the Species

Roundtail chub (Gila robusta)

The roundtail chub is a member of the minnow family Cyprinidae, and is endemic to the Colorado River basin. It occupies mainstem and primary tributaries of the Colorado River in the upper Colorado River basin, and middle-sized and larger tributaries throughout much of the lower Colorado River basin. The following description is modified from Weedman (1998).

Individuals of this species are most commonly 250-350 mm (9.8-13.8 in.) in total length (Sigler and Miller 1963, Minckley 1973, Sublette et al. 1990), but are occasionally found as large as 500-600 mm (19.7-23.6 in.) in large river environments (Sublette et al. 1990). The body is thick, compressed, and moderately streamlined with a slender (but not pencil-shaped) caudal peduncle (Minckley 1973, Page and Burr 1991). The dorsal fin is weakly falcate and a little higher than it is long (Baird and Girard 1853a, Sublette et al. 1990, Sigler and Sigler 1996). The pectoral fins are pointed and the pelvic fins are triangular with a bluntly pointed apex. The anal fin is strongly falcate and the caudal fin is deeply forked with pointed lobes (Sublette et al. 1990). The angle along the anal fin base continues into the middle of the caudal fin (Page and Burr 1991).

Table 2. Taxonomic designations by authors for <i>Gila</i> populations morphologically intermediate between <i>G. robusta</i> and <i>G. intermedia</i> .				
Location	Minckley (1973)	Rinne (1976) ¹	DeMarais (1986) ²	Current Designation (Minckley and DeMarais 2000)
Aravaipa Creek	"grahami"	"grahami"	G. robusta	G. robusta
Eagle Creek, upper	"grahami"	"grahami"	G. intermedia	<i>G. intermedia</i>
Eagle Creek, lower			G. robusta	G. robusta
East Verde River	"grahami"	"grahami"	intermediate	G. nigra
Fossil Creek	"grahami"	"grahami"	G. robusta	G. nigra (above the
				diversion dam)
				G. robusta (below the
				diversion dam)
Fossil Springs			intermediate	G. nigra
Upper Gila River	"grahami"	"grahami"	intermediate	G. nigra (above
				confluence with Mangas
				Creek, New Mexico)
				G. robusta (below
				confluence with Mangas
				Creek, New Mexico)
Lower Gila River	G. robusta	"grahami"	G. robusta	G. robusta
Oak Creek	G. robusta	G. robusta		G. robusta (lower)
	G. intermedia	G. intermedia		<i>G. intermedia</i> (upper)
Rye Creek			intermediate	G. nigra
Salt River	G. robusta	G. robusta	intermediate	G. robusta
San Francisco River		"grahami"		
San Pedro River, upper	G. intermedia	G. intermedia	intermediate	<i>G. intermedia</i>
San Pedro River, lower	"grahami"	"grahami"		G. robusta
Tonto Creek	"grahami"	"grahami"		G. nigra
W. Clear Creek, upper			intermediate	G. robusta
W. Clear Creek, lower			G. robusta	G. robusta

¹ Rinne (1976) reported "grahami" in the Little Colorado River basin in East Clear, Clear, and Chevelon creeks, and possibly the Little Colorado River. However, DeMarais (1986) identified chubs from the entire Little Colorado River drainage as *G. robusta*.

 2 intermediate refers to specimens determined to be phenotypically intermediate between *G. robusta* and *G. intermedia*.

The fatty nuchal hump is rare, and if present, weakly developed at 211-309 mm (8.3-12.2 in.) standard length (Sublette et al. 1990). Dorsal fin rays usually number nine with a range of 8-10, and the anal fin rays also number 9, ranging from 7-10 (Minckley 1973, Sublette et al. 1990, Page and Burr 1991). The scales are small and thin, and are only slightly imbricated. The basal radii are absent to weak on the scales (Minckley 1973). Lateral line series usually with more than 80 scales, but ranges from 75-99 (Minckley 1973, Page and Burr 1991). Vertebrae number 43-49 (Minckley 1973, Sublette et al. 1990). The head is depressed, sloping very rapidly from the nape to the snout and forming ¹/₄ the total length (Baird and Girard 1853a, Page and Burr 1991). The eyes are line of the pupil (Baird and Girard 1853a, Sublette et al. 1990, Page and Burr 1991). The eyes are

Arizona Game and Fish Department	January 2002
NGTR 186: Roundtail Chub Status Survey of the Lower Colorado River Basin	Page 10

proportionally small and subcircular (Baird and Girard 1853a). Pharyngeal teeth number 2,5-4,2 (Minckley 1973, Page and Burr 1991). Coloration of *G. robusta* is dusky to green on the back and upper sides, but sometimes metallic blue, and silvery or white below (Baird and Girard 1853a, Sigler and Miller 1963, Minckley 1973, Sublette et al. 1990, Page and Burr 1991). Both sexes have orange-red coloration on the lower cheek, the ventrolateral surface, and on all fins except the dorsal (Muth et al. 1985, Karp and Tyus 1990, Sublette et al. 1990, Page and Burr 1991), however, females exhibit less intense breeding colors than the males (Rinne and Minckley 1991). The largest recorded roundtail chub caught by hook and line was taken from the lower Salt River in March 1984, a specimen measuring 469.9 mm (18.5 in) and weighing 1782.62 g (3.93 lb) (Girmendonk and Young 1997, AGFD 2002).

Headwater chub (Gila nigra)

The headwater chub is a cyprinid species endemic to the Gila River basin of Arizona and New Mexico, occupying middle and headwater reaches of middle-sized streams (Minckley and DeMarais 2000). It is similar in appearance to the roundtail chub, and individual specimens are difficult to identify to species. In general, headwater chubs have meristic and morphometric counts intermediate between *G. robusta* and *G. intermedia* (DeMarais 1992, Minckley and DeMarais 2000). Headwater chubs do not grow as large as roundtail chubs, most likely a result of the smaller habitats that they occupy. Bestgen (1985b) speculated that that variability of chub length was the result of local habitat conditions.

Minckley and DeMarais (2000) provided a key for distinguishing species of *Gila* occurring in the Gila River basin. Portions of the key pertinent to *G. intermedia*, *G. nigra*, and *G. robusta* are reproduced in tabular form (Table 3).

Table 3. Morphometric differences between Gila robusta, Gila nigra, and Gila intermedia.			
	Species		
Characteristics	roundtail chub	headwater chub	Gila chub
	(<i>Gila robusta</i>)	(Gila nigra)	(<i>Gila intermedia</i>)
Head length/caudal peduncle depth	3.25 or greater	3.2 or less	3.0 or less
	(based on population	(based on population	(based on population
	means)	means)	means)
Number of lateral line scales	75-90	73-83	62-74
	(extremes 71-99)	(extremes 71-90)	(extremes 51-83)
Number of dorsal and anal fin rays	9	8	8
	(rarely 8 or 10)	(rarely 7 or 9)	(rarely 7 or 9)
Fin interradial membrane pigmentation	Dark pigmented	Usually pigmented, often dark	Transparent to translucent
Body coloration	Dark overall, belly lighter; sometimes diffuse longitudinal stripes	Dark overall, silver laterally, white below; often with diffuse longitudinal stripes, rarely dark dorsolateral blotches	Silvery, especially on sides; rarely with diffuse longitudinal stripes, sometimes with dark dorsolateral blotches

Origins and Distribution

Rinne (1976) concluded that the most plausible explanation for the present distribution of G. *robusta*, G. *r*. "*grahami*", and G. *intermedia* was through a series of invasions of the lower Colorado River. His explanation proposed: (1) drainages associated with the southern Colorado Plateau were occupied by an early form of G. *robusta* from the north which began to differentiate, followed by massive headward erosion and capture of southern Colorado Plateau waters by the ancestral Salt and Gila rivers; (2) invasion of G. *intermedia* (or its ancestor) from the south, which occupied waters south and west of the uplifting southern Colorado Plateau; (3) connection and integration of the Gila River basin with the lower Colorado River, allowing invasion by a more aggressive, large river form of G. *robusta*; and (4) ecological adjustments and displacements of the three forms, intergradations of the two forms of G. *robusta*, and attainment of present distributions.

DeMarais (1986) believed *G. r. grahami* to have originated through hybridization between *G. robusta* and *G. intermedia* during the Miocene to early Pliocene. Hybrid stocks (*G. r. grahami*) were replaced by invading *G. r. robusta* in suitable mainstem habitats, leaving isolated populations of *G. r. grahami* in a number of headwater habitats. In a later study, DeMarais (1992) proposed hybridization between *G. robusta* and *G. intermedia* (possibly multiple local events rather than a single event) as the most plausible explanation for the origin of "grahami," suggesting that restricted distribution of *G. intermedia* and "grahami" in small isolated tributaries effectively reduced migration and subsequent gene flow making them more susceptible to the effects of genetic drift or local selection. This likely accounts for the genetic subdivision between their respective populations. The preference of *G. robusta* for larger, better-integrated river systems allowed adequate gene flow in the species throughout the basin, reducing the opportunity for genetic drift or local selection to substantially change gene frequencies. DeMarais (1992) emphasized that selection of *G. robusta* for larger systems is likely a factor in its recent decline in the lower Colorado River basin, observing that habitat destruction and nonnative introductions have been greater in these relatively large systems.

Based on Minckley and DeMarais (2000), chub populations occupying the Little Colorado River and Bill Williams River drainages are *G. robusta*. In the Gila River basin, populations identified as *G. robusta* by Minckley and DeMarais (2000), and P. Unmack (pers. comm.) include:

- mainstem Gila River of Arizona New Mexico (below the confluence with Mangas Creek, New Mexico)
- Eagle Creek (except headwater populations comprised of *G. intermedia*)
- San Pedro River (tributary to the lower Gila River)
- Aravaipa Creek (tributary to the San Pedro River)
- Salt River mainstem
- Black River (tributary to the Salt River)
- East Fork Black River (tributary to the Black River)
- White River (tributary to the Salt River)

Arizona Game and Fish DepartmentJanuary 2002NGTR 186: Roundtail Chub Status Survey of the Lower Colorado River BasinPage 12

- North Fork White River (tributary to the White River)
- Carrizo Creek (tributary to the Salt River)
- Cedar Creek (tributary to Carrizo Creek)
- Corduroy Creek (tributary to Carrizo Creek)
- Cibecue Creek (tributary to the Salt River)
- Canyon Creek (tributary to the Salt River)
- Cherry Creek (tributary to the Salt River)
- Salome Creek (tributary to the Salt River)
- Verde River (tributary to the Salt River)
- Oak Creek (tributary to the Verde River)
- Beaver Creek (including Wet Beaver and Dry Beaver Creeks, tributaries to the Verde River)
- Lower Fossil Creek (tributary to the Verde River) below the diversion dam
- West Clear Creek (tributary to the Verde River)

With relatively few exceptions, chubs examined from the uppermost Gila River mainstem of New Mexico were attributable to *Gila nigra* (W.L. Minckley, pers. comm.). Populations in the Gila River basin recognized as *Gila nigra* by Minckley and DeMarais (2000) include:

- mainstem Gila River (above the confluence with Mangas Creek) in New Mexico including the West, Middle, and East forks of the Gila River
- San Carlos River (tributary to the upper Gila River)
- Ash Creek (tributary to the San Carlos River)
- Tonto Creek (tributary to the Salt River)
- Spring Creek (tributary to Tonto Creek)
- Upper Fossil Creek (tributary to the Verde River) above the diversion dam
- East Verde River (tributary to the Verde River)
- Deadman Creek (tributary to the Verde River)

The upper Fossil Creek population (above the diversion dam) is recognized as *G. nigra*, with *G. robusta* occupying the lower reaches of the stream (below the diversion dam) (Minckley and DeMarais 2000; P. Unmack, pers. comm.). The population in Turkey Creek (tributary to the upper Gila River in New Mexico) has been classified as *G. intermedia* (Minckley and DeMarais 2000).

Habitat

Roundtail chubs occur in cool to warm water, mid-elevation rivers and streams throughout the Colorado River basin, often occupying open areas of the deepest pools and eddies of middlesized to larger streams (Minckley 1973, Brouder et al. 2000, Minckley and DeMarais 2000). They occasionally concentrate in relatively swift, turbulent waters below rapids, moving into less turbulent chutes in small groups, presumably to feed (Minckley 1973, Vanicek and Kramer 1969). Habitats occupied by roundtail chubs are often associated with adjacent cover in the form of boulders, overhanging cliffs, undercut banks, or vegetation. However, roundtail chubs are less

Arizona Game and Fish Department	January 2002
NGTR 186: Roundtail Chub Status Survey of the Lower Colorado River Basin	Page 13

prone to using cover than other species of *Gila* in the Gila River basin (Minckley and DeMarais 2000). When uncommon in a system, roundtail chubs can be extremely localized in distribution, often occurring in a single pool when apparently suitable habitat occurs only a few meters away (Minckley and Clarkson 1979, Bestgen and Propst 1989, Propst 1999). Minckley (1973) described juvenile chubs utilizing quiet backwaters until they reached a size of 25 to 50 mm. Juveniles often occupy shallower and swifter habitats (glides and runs) associated with vegetated shorelines, undercut banks, and instream boulders (Propst 1999, Brouder et al. 2000, Bryan et al. 2000), while avoiding substrates of bedrock and boulders (Brouder et al. 2000). Carter et al. (1986) reported larval roundtail chubs (meso- and metalarvae) occurring in shoreline drift, comprising 6 to 13.1 percent of total catch. Bryan and Robinson (2000) found larval roundtail chubs in low velocity waters occupying the middle and bottom of the water column, using cobble and pebbles as cover.

Roundtail chubs in the upper Verde River were found most often associated with pool habitats (approximately 60%; n =1,271) and less often associated with glide habitat (approximately 18% [Stefferud 1996]). In Wet Beaver Creek, Barrett and Maughan (1995) found that roundtail chubs consistently used the deepest and slowest portion of their study reach. Substrates utilized were bedrock and large boulders with instream cover. Rinne (1992) describes roundtail chubs in Aravaipa Creek as utilizing pools of greater depth (> 30 cm) and lower velocity, often occupying "pools along canyon walls with undercuts" containing substrates of sand and gravel. Bryan and Robinson (2000) found the majority of roundtail chubs in the lower Verde River occupying glides, low gradient riffles, and lateral scour pools, while those in the lower Salt River were in main channel pools. In the upper Colorado River basin, Karp and Tyus (1990) most often found adult and juvenile roundtail chubs in eddies, pools, shoreline runs, and to a lesser extent in riffles and the lower portions of rapids.

Roundtail chubs have shown indications of seasonal movement into and out of the inner gorge of Aravaipa Creek (Siebert 1980). Roundtail chubs moved into waters of the inner gorge during warmer months and dispersed into the upper and lower reaches outside of the gorge during the cooler fall and winter months. The reach of stream within the gorge had higher flows, less direct light, and cooler air and water temperatures than upper and lower reaches outside the gorge. Siebert (1980) believed the seasonal movements served to take advantage of optimal thermal conditions in the system. Brouder et al. (2000) noted that movement of roundtail chubs in the upper Verde River was similar to movement observed by Siebert (1980) in Aravaipa Creek, with both studies observing the majority of movement by roundtail chubs to be less than 100 m. Brouder et al. (2000) also observed an apparent "site fidelity," with 25% (n=18) of the roundtail chubs recaptured during the study showing no movement at all, with a mean residence time of around 325 days.

Headwater chubs (*Gila nigra*) occur in middle to headwater reaches of mid-sized streams (Minckley and DeMarais 2000). In the upper Gila River basin, Bestgen and Propst (1989) found chubs occupying tributary and mainstem habitats at elevations from 1,325 m (4,347 ft) to 2,000 m (6,562 ft) with maximum temperatures ranging from 20 to 26.5 °C (68 to 79.9 °F). Adults

Arizona Game and Fish Department	January 2002
NGTR 186: Roundtail Chub Status Survey of the Lower Colorado River Basin	Page 14

typically occupied deep, nearshore pools adjacent to swift riffles and runs. Cover consisted of root wads, boulders, undercut cliff walls, submerged organic debris, or deep water. Adult chubs were observed feeding in moderate-velocity pools and runs, retreating to deep pools and undercut stream banks when disturbed. Juveniles were found in shallow, low velocity habitats associated with overhead bank cover. Following a large flood that altered typical habitat, Bestgen and Propst (1989) reported young chubs occupying shallow midstream riffles without associated cover.

In the Gila River mainstem, Bestgen (1985a) found that 90% of the chubs occurring below Mogollon Creek in New Mexico were less than 110 mm total length (TL). Habitat in this reach consisted primarily of run and riffles, with pools rare and almost exclusively formed by undercuts beneath tree root systems. Scarcity of pool habitat was suggested as a potential reason for the lack of large adults. Lack of suitable habitat (mainly deep pools) was suggested as a limiting factor to downstream distribution of chubs in the mainstem Gila River of New Mexico.

Adult headwater chubs in Fossil Creek generally utilized waters >1.8 m deep with velocities of <0.10 meters per second (mps), occasionally entering shallow waters with higher velocities (Barrett and Maughan 1995). Substrates that they were most often associated with were gravel, small boulders, and large instream objects. Chubs were observed retreating to shadows of instream structures when disturbed. Juvenile chubs most often selected depths between 0.9 and 1.5 m and velocities of 0.15 mps, often over sand substrates. Neve (1976) observed larval chubs in Fossil Creek showing preference for stream margins with little detectable habitat selection by juvenile chubs; adult chubs preferred pool and backwater habitats.

Diet

Roundtail chubs are generally described as omnivores, consuming aquatic and terrestrial invertebrates, aquatic vegetation, and detritus (Propst 1999). Schreiber and Minckley (1981) listed a wide variety of food items in the diet of roundtail chubs in Aravaipa Creek, including aquatic and terrestrial invertebrates, fish, lizards, filamentous algae, and detritus. The roundtail chub's diet was considered unique, with 6 of 21 (28.6%) food items in the roundtail chub's diet not used by any other fish species (Schreiber and Minckley 1981).

Neve (1976) reported the principal food items of adult headwater chubs from Fossil Creek consisted of aquatic insects, ostracods, and plant material. Seasonal variation in adult headwater chub diet was evident with the highest diversity of food items utilized during spring months. Dominant food items consumed during spring months included various aquatic invertebrates, macrophytes, and algae. Diet was similar during summer months, with diatoms and terrestrial insects comprising additional major components. A decreasing trend in diversity of food items was documented during fall and winter months, with diatoms, *Potomageton*, and filamentous algae occurring frequently in the diet of adult headwater chubs. No fish remains were found in stomach contents of any of the headwater chubs examined from Fossil Creek; however, remains

Arizona Game and Fish Department	January 2002
NGTR 186: Roundtail Chub Status Survey of the Lower Colorado River Basin	Page 15

of iguanid lizards were found in the stomachs of two headwater chubs. Diets of juvenile headwater chubs less than 50 mm consisted almost exclusively of filamentous algae and diatoms.

In chubs <100 mm TL in the mainstem Gila River in New Mexico, Bestgen (1985b) found algae to be the predominant dietary component with trichopterans and miscellaneous insect parts comprising the majority of additional food items. Algae were also a major dietary component in chubs between 100 mm and 170 mm with ephemeropterans, trichopterans, and unidentified insects also predominant food items. In chubs >170 mm, algae, trichopterans, and ephemeropterans were major dietary items, in addition to fish and crayfish.

Vanicek and Kramer (1969) described the feeding habits of roundtail chubs as opportunistic and sporadic. They reported a wide variety of food items utilized by roundtail chubs including filamentous algae, unidentified plant debris, aquatic and terrestrial insects, and fish. Stomachs of young roundtail chubs (<100mm TL) contained predominantly unidentified insect remains, with dipteran and ephemeropteran larvae comprising the bulk of identifiable food items. Fish were identified as part of the diet in roundtail chubs between 101 – 200 mm TL (n=8) and 201 – 370 mm (n=8). However, the authors reported an inability to distinguish between bonytail (*G. robusta*) chubs less than 200 mm as reason for combining specimens <200mm for analysis. They subsequently reported identifying all fish less than 200 mm containing fish remains as roundtail chubs, without elaborating on the means of distinction.

Reproduction

Roundtail chubs usually become reproductively active between the ages of 2-5 (Bestgen 1985a, Brouder et al. 2000). In reproductive condition roundtail chubs display breeding colors and tubercles over much of the body. Males develop bright red to orange coloration around the cheeks and ventro-lateral surfaces of the head, abdomen, and paired anal fins (Minckley 1973, Propst 1999). Females may also display color but when present it is usually restricted to the bases of the paired fins and is less intense than in males (Bestgen 1985a). Both sexes develop breeding tubercles prior to spawning. In males, tubercles cover most of the anterior body and fins occasionally extending posteriorly to include the caudal peduncle and anal fin. In females, tubercles develop to a lesser degree, primarily on the head, pectoral fins, and dorso-laterally between the dorsal fin and the head (Bestgen 1985a, Propst 1999). As females approach spawning condition the abdomen becomes noticeably enlarged, the vent distended, and the ovipositor considerably elongated relative to males; males remain relatively streamlined (Bestgen 1985a).

Gonadal development in adult roundtail chubs follows a seasonal cycle with spawning occurring in late-spring to early summer (Bestgen 1985b, Propst 1999). Neve (1976) reported that in adult headwater chubs from Fossil Creek gonadal weights increased to 4.5% and 8.5% of the total body weight for males and females (respectively) between January and March, while decreasing to less than 0.5% of total body weight during May. In females, increase in gonadal weight corresponded with an increase in ova size from 0.5 mm to 1.5 mm. Fecundity is size-dependant

Arizona Game and Fish Department	January 2002
NGTR 186: Roundtail Chub Status Survey of the Lower Colorado River Basin	Page 16

(Propst 1999) and possibly exponentially related to length (Neve 1976). Females from Fossil Creek ranging from 100 - 260 mm TL were found to contain between 1,000 and 4,300 eggs, with egg diameter ranging from 1.2 - 2.1 mm (Neve 1976). One female weighing 321 gm was reported to contain 36,959 eggs. Mature eggs are adhesive and yellow in color. Brouder et al. (2000) reported females from the Verde River ranging from 270 - 427 mm TL containing between 7,267 and 26,903 eggs, with egg diameter ranging from 1.8 - 3.8 mm. The average reproducing female from the upper Verde River was age-5, 328 mm TL, and produced 13,948 eggs (Brouder et al. 2000).

Water temperatures associated with roundtail chub spawning in the upper Colorado River basin ranged from 14 to 24 °C (Kaeding et al. 1990). Data collected from the upper Salt and Gila rivers by Bestgen (1985b) suggests that high and late winter runoff may postpone spawning activities until lower flows and warmer water temperatures prevail. In upper Colorado River basin waters, presence of gravid and ripe chubs during surveys suggested spawning occurred between mid-June and early July when water temperatures reached approximately 18 °C (Vanicek and Kramer 1969). Gravid and ripe roundtail and bonytail (*G. elegans*) chubs were taken during the same time period, but never in the same net sets, suggesting temporal concurrence but spatial segregation in spawning activity between the two species. Brouder et al. (2000) witnessed spawning roundtail chubs in the upper Verde River during May 1998, with water temperature on both days averaging 18.3 °C. Bestgen (1985b) captured ripe headwater chubs that freely expressed gametes in the East Fork Gila River when afternoon water temperatures reached 22 °C, and he believed that water temperature is the predominant cue to spawning activity.

Studies also suggest that spawning may be associated with a descending hydrograph (Vanicek and Kramer 1969, Kaeding et al. 1990). In the Yampa and Green rivers of the upper Colorado River basin, Karp and Tyus (1990) found most roundtail chubs in breeding condition occupying shoreline eddies during the five to six weeks following the highest spring runoff. Chubs were found in these habitats from May to June during low to average flow years and as late as July in years with extended high flows.

In the lower Colorado River basin, spawning occurs from February through June in pool, run, and riffle habitats, with slow to moderate water velocities (Neve 1976, Minckley 1981, Bestgen 1985b, Propst 1999, Brouder et al. 2000). In the upper Verde River, studies conducted during 1997-1998 found that gonadosomatic index (GSI = ovary weight [g]/total body weight [g] * 100) for roundtail chubs reached its highest point in April followed by a sharp decline in May, indicating that spawning occurred during this period (Brouder et al. 2000). Preferred substrate appears to be clean gravel, although spawning over substrates of sand and silt have been reported as well (Neve 1976, Minckley 1981). Roundtail chub spawning has been described as conforming to a "generalized cyprinoid spawning behavior" (Minckley 1981) with several males aggregating in suitable spawning areas, being joined by a female when she is ready to spawn. The female is accompanied by two or more males that align themselves posterio-laterally to the female, releasing sperm simultaneously to the release of ova by the female (Minckley 1981). Spawning activity conforming to this description was also observed by Brouder et al. (2000)

Arizona Game and Fish Department	January 2002
NGTR 186: Roundtail Chub Status Survey of the Lower Colorado River Basin	Page 17

with the release of gametes accompanied by a rapid quivering of the caudal region by both sexes. Minckley (1981) reported movement by aggregates of males over spawning sites prior to spawning which served to clear substrates of algae and debris, presumably enhancing egg placement. Brouder et al. (2000) observed spawning of roundtail chubs in the Verde River over substrates previously "cleaned" by the spawning activities of Sonora suckers (*Catostomus insignis*). Brouder (2001) speculates that restructuring of substrates during spring flooding provides clear interstitial spaces for eggs that may ultimately lead to increased spawning success.

Age and Growth

Muth et al. (1985) recorded developmental stages of roundtail chubs through the larval period. Development under laboratory conditions following fertilization and water hardening of the embryos *in situ* were reported as follows: 4 hours (hr.) – beginning of cleavage; 20 hr. – blastula; 36 hr. – late gastrula; 44 hr. – late neurula; 56 hr. – oval eyes; 60 hr. – early tail-bud; 92 hr. – finfold; 108 hr. – pigmented eyes; 126 – 156 hr. – hatching. Approximately 94% of the eggs hatched. Water temperature during development was maintained at 19°C. Snyder (1981) developed a guide for the identification of proto-, meso-, meta- larval, and juvenile roundtail chubs. Identification is based on ranges and means of selected morphometrics and myomere counts.

Propst (1999) reported the growth rate in chubs after the first year to be approximately 50 mm per year until the fourth year. After Age 4 growth rate slows and an Age 7 individual may achieve a length of 300 mm. Bestgen (1985b) found growth rates of Age 0 roundtail chubs were variable at different localities, speculating that differences were perhaps due to local habitat conditions. Differences in age and growth between chubs from Turkey Creek (Gila River tributary, Grant County, New Mexico) and the Gila River mainstem in New Mexico were observed (Bestgen 1985b). Chubs in Turkey Creek grew slower, matured at smaller size and younger age, were less fecund, and had a shorter life span than chubs found in mainstem habitats (5 years in Turkey Creek vs. 7+ years in Gila mainstem). Bestgen (1985b) speculated that this difference was attributable to earlier mortality in small habitats. However, chubs showed greatest incremental growth during their first summer, regardless of locality. Bestgen (1985b) also speculated that late runoff may retard time of spawning and influence growth rates of all age groups of fishes. W.L. Minckley (pers. comm.) has identified the Turkey Creek population to be G. intermedia while the majority of specimens examined from the upper Gila River in New Mexico (including East Fork Gila, Middle Fork Gila, and West Fork Gila rivers) have been identified as G. nigra. This may explain some of the inconsistencies noted by Bestgen (1985b) between the Turkey Creek and Gila River populations.

Brouder (2001) found a strong positive correlation between flooding events from one year and catch-per-unit-effort (CPUE) of age 1 fish the following year, concluding that late-winter/early-spring floods in the upper Verde River during 1998-1999 enhanced survival of age 0 roundtail chubs to age 1 the following year. CPUE for age 1 fish following years without late-winter/early-spring floods showed a significant decrease or remained low.

Arizona Game and Fish Department	January 2002
NGTR 186: Roundtail Chub Status Survey of the Lower Colorado River Basin	Page 18

Analysis of age and growth using scales from roundtail chubs was attempted by Neve (1976), but results were unclear due to formation of annuli throughout the year, which made aging fish using this method "difficult if not impossible." Using otoliths (lapilli) to estimate ages of 18 roundtail chubs, Marsh (1997a) found no clear relationship between fish age and fish size, speculating that lack of a clear relationship between age and size in the study was perhaps due to a small sample size. Absorptions due to environmental stress and scale regeneration were identified as two confounding factors when attempting to use bony structures or scales to accurately age cyprinoid fishes. Brouder et al. (2000) sacrificed and extracted the otoliths of 280 roundtail chubs collected from the upper Verde River to determine if analyzing otoliths was a valid technique for aging roundtail chubs. Roundtail chubs were also hatched and reared at AGFD's Bubbling Ponds Fish Hatchery, and therefore were of known age when sacrificed, providing a control for analyzing the otoliths of wild fish. Otolith annuli were laid down around May, probably with the onset of spawning. Annuli on otoliths from wild-caught and hatchery raised chub were analyzed; ages assigned by three independent otoliths "readers" were in agreement 100% of the time on knownaged fish. Brouder et al. (2000) concluded that analyzing otoliths is a valid technique for determining the age roundtail chubs.

Parasites

A factor potentially retarding growth rate in chubs is parasitism. The condition factor $(K=length/weight^3 \times 10^5)$ of roundtail chubs in the Verde River increased as abundance of *Gyrodactlyus* sp. infestation decreased (Robinson et al. 1998). Mpoame (1981) reported that roundtail chubs (101–364 mm TL) collected from Aravaipa, Canyon, and Oak creeks, were infected by protozoans (*Ichthyophthirius multifilis*), trematodes (*Ornithodiplostomum ptychocheilus, Clinostomum marginatum* and *Plagioporus* sp.) cestodes (*Isoglaridacris bulboocirrus*), and nematodes (*Dacnitoides* sp., *Rhabdochona decaturensis*, and other *Rhabdochona* sp.). The most prevalent parasite in roundtail chubs examined during the study was the cestode *Isoglaridacris bulboocirrus*, occurring in 7.14% of fish examined. Yellow grub (*Clinostomum marginatum*) was found in the skin, fins, musculature, peritoneum, oral cavity, and gills of infected fish from Canyon Creek.

Of three native fishes (*G. robusta, Catostomus insignis* [Sonora sucker], and *Pantosteus clarki* [desert sucker]) from the Salt River basin, roundtail chubs were found to be the most susceptible to infection by the copepod *Lernaea* (James 1968). Evidence of heavy blood loss from hemorrhagic and ulcerated areas surrounding the point of penetration by the copepod and high incidence of secondary fungal infection were reported. In the lower Verde and Salt rivers, Bryan et al. (2000) found *G. robusta* heavily infested with *Lernaea*, to a lesser degree with yellow grub (*Clinostomum* sp.), and an unidentified fungus. Vanicek (1967) reported anchor worms (*Lernaea* sp.) infecting the fins and gills of roundtail chubs in the Green River of the upper Colorado River basin.

Neve (1976) reported two species of trematodes (not identified to species) occurring occasionally in the digestive tracts of headwater chubs from Fossil Creek. Adult nematodes were also found,

Arizona Game and Fish Department	January 2002
NGTR 186: Roundtail Chub Status Survey of the Lower Colorado River Basin	Page 19

occurring most frequently between the months of January and May, with percentage of occurrence ranging from 43–65% in chubs collected. Brouder (1999) examined juvenile roundtail chubs (mean TL 156 mm) infected by the Asian fish tapeworm, *Bothriocephalus acheilognathi*. The roundtail chubs had been raised under hatchery conditions and were inadvertently infected via mosquitofish (*Gambusia affinis*) that occupied the source springs supplying the hatchery. Forty-four of 52 fish examined were heavily infected. The majority of tapeworms were found to form a "clump" in the anterior portion of the gastrointestinal tract of infected chubs. Brouder (1999) detected a strong negative correlation between the total length of fish and number of tapeworms. Abdomens of infected fish were distended as if having recently fed and externally fish appeared healthy. Necropsy of the infected fish determined the distention was due to tapeworms. In upper Colorado River basin waters, Vanicek and Kramer (1969) found tapeworms in 23% of stomachs from roundtail chubs greater than 200 mm TL, but absent in chubs less than 200 mm.

HISTORIC DISTRIBUTION

The historic range of the roundtail chub is poorly documented (Girmendonk and Young 1997), mainly due to the paucity of native fish surveys prior to habitat alterations and stockings (intentional and unintentional) of nonnative fish species. Based on museum collection records, agency database searches, literature (published and gray), and consultation with knowledgeable biologists, the estimated historic ranges of the roundtail chub and the headwater chub are depicted in Figure 1. Throughout much of its range, roundtail and headwater chubs were historically common in abundance (Minckley 1973, Holden and Stalnaker 1975, Propst 1999).

Lower Colorado River

Historical occurrence of the roundtail chub in the lower Colorado River mainstem is limited to a small number of museum collections and several references in literature that document roundtail chubs as historically occupying the lower Colorado River. Mapped localities from Minckley (1973) show occurrences of roundtail chubs in the vicinities of Shinimu Creek and Paria River although no documented collections were found for those localities. Valdez and Carothers (1998) reported that roundtail chubs historically occupied the Colorado River between Glen Canyon and Separation Canyon; however, C. O. Minckley (1996) described the historic distribution of roundtail chubs in the mainstem lower Colorado River as rare or essentially absent. Minckley (1979) reported that roundtail chubs historically occurred in the lower Colorado River from the Arizona-Mexico border upstream to near the Cibola National Wildlife Refuge, also stating that roundtails were probably never very abundant in the lower Colorado River. Regardless, collection records from Lake Mohave, Imperial Dam, Davis Dam, and Glen Canvon Dam (Appendix D-2) indicate that roundtail chubs have occurred in the lower Colorado River mainstem, and it's likely that the small number of roundtail chub specimens identified is a result of sparse collections prior to habitat alterations on the Colorado River that likely reduced their distribution in the mainstem lower Colorado River.

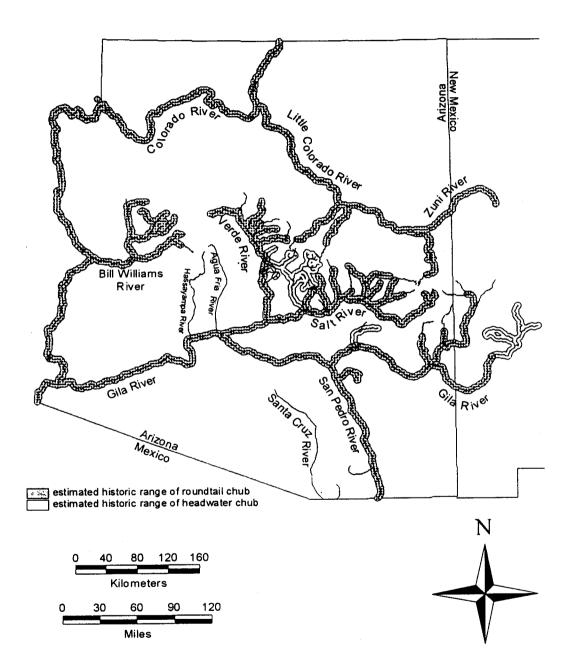


Figure 1. Historic distribution of roundtail and headwater chubs in the lower Colorado River basin (roundtail and headwater chubs' distribution from Minckley and DeMarais 2000).

Arizona Game and Fish Department	January 2002
NGTR 186: Roundtail Chub Status Survey of the Lower Colorado River Basin	Page 21

Little Colorado River and Tributaries

Historically, roundtail chubs were found in the mainstem Little Colorado River (LCR) and at least three tributaries of the LCR: the Zuni River, Chevelon Creek, and East Clear Creek. Original description of the roundtail chub was by Baird and Girard (1853a), based on specimens collected in 1851 by S.W. Woodhouse (NMNH 000246, NMNH 047983), Surgeon and Naturalist to the Sitgreaves Expedition. The type specimens were reportedly from the Zuni River (tributary to Little Colorado River). Later work by Smith et al. (1979) reported the type locality (Zuni River) as incorrect. Smith et al. (1979) concluded the correct locality of the type specimen collection was most likely the site of Sitgreaves' last station in the LCR basin during the expedition, below Grand Falls; however, Sublette et al. (1990) suggests that the specimens may have been collected from the Rio Pescado (tributary to the Zuni River) and incorrectly cited as the Zuni River. During a search of the literature, one reference was found for a former population of chub in another tributary to the LCR, Silver Creek (Kobetich 1974), but no other record of this population has been found.

Bill Williams River and Tributaries

Based on Minckley (1973) and museum and agency database searches (see Appendix D-4, and Appendix E-3), roundtail chubs historically occupied the Bill Williams River and most of its perennial tributaries. Museum records containing chubs were found for 11 streams in the drainage (Big Sandy, Bill Williams, and Santa Maria rivers; Boulder, Burro, Conger, Francis, Kirkland, Sycamore, Trout, and Wilder creeks).

Gila River and Tributaries

Collection records indicate roundtail and headwater chubs historically occupied much of the mainstem Gila River, with specimens collected from mainstem portions in New Mexico (Propst 1999) to near the confluence with the Colorado River in Arizona (Snyder 1915). Chubs in the lower mainstem Gila River (from below Coolidge Dam to the confluence with the Colorado River) were probably locally common where river morphology provided suitable habitat.

Tributaries to the Gila River in which chub collections were found, or where historic range likely occurred include the San Francisco, San Carlos, and San Pedro rivers; and Ash (tributary to San Carlos River), Beaver (tributary to East Fork Gila River), Eagle, Taylor (tributary to East Fork Gila River), Aravaipa, Turkey (tributary to Aravaipa Creek), and Babocomari (tributary to the San Pedro River) creeks. Starnes (1992) reported collecting roundtail chubs from "Blue River, at Blue River Camp", an area of easy access and high recreational use. Specimens were reportedly deposited in the ASU museum (Starnes 1992), but a search of the ASU Museum database failed to find any record of them. Extensive sampling prior to, and following this collection failed to detect the presence of any species of chubs in the Blue River drainage (Silvey and Thompson 1978) and the reported locality is believed erroneous (P. Marsh, pers. comm.). Current native fish composition in the Blue River is identical to other streams in the Gila River basin that contain roundtail chubs, and it's likely that the lower reaches of the Blue River historically contained roundtail chubs before habitat alterations in the early 1900s removed most of the pool habitat preferred by roundtail chubs (S. Stefferud, pers. comm.).

Arizona Game and Fish Department	January 2002
NGTR 186: Roundtail Chub Status Survey of the Lower Colorado River Basin	Page 22

Salt River and Tributaries

Distribution of chubs within the Salt River drainage of Arizona was extensive, with the Salt River mainstem and many of its tributary streams supporting large populations of chubs. Madsen (1935a) reported "bonytails" (= roundtail chubs) as abundant in the five miles of the Salt River sampled on the Tonto National Forest. Chubs have been found throughout the Black River mainstem, and as far upstream as Three Forks on the East Fork Black River (UMMZ 121651). Gee (1938) also recorded "bonytail" occurring in Boneyard Creek, tributary to East Fork Black River. No chub museum specimens were found from Boneyard Creek, but the chub encountered by Gee (1938) were likely *Gila robusta*. In the White River distribution of roundtail chubs in the system extended into the North Fork White River, upstream to above the confluence of Diamond Creek (ASU 11237). Additional tributaries to Salt River with historic roundtail chub collections include Canyon, Carrizo, Cedar, Cherry, Corduroy, and Salome creeks.

Headwater chubs were once widespread throughout the Tonto Creek (tributary to the Salt River) basin, occupying suitable habitats of Tonto Creek and its tributaries. Madsen (1935a) found "bonytails" (likely headwater chubs based on distribution information from Minckley and DeMarais [2000]) abundant in Christopher, Haigler, Marsh, and Spring creeks; common in Horton Creek; and rare in Sharp Creek (tributary to Christopher Creek). Other tributaries in the Tonto Creek basin that contained historic populations of headwater chubs included Gun and Rye creeks (tributaries to Tonto Creek), Buzzard Roost and Rock creeks (tributaries to Spring Creek), and Gordon Creek (tributary to Marsh Creek). Historical collections were not found for Gun, Rye, Buzzard Roost, Rock, and Gordon creeks, but recent surveys (1983-2001) indicate that headwater chubs currently occupy these streams (unpublished data from the AGFD Native Fish Database).

Verde River and Tributaries

Girmendonk and Young (1997) identified historical populations of chubs from the Verde River and eight tributaries (Wet Beaver, Dry Beaver, Oak, West Clear, East Verde, Webber, Fossil, and Deadman creeks). Roundtail chubs have been recorded from the headwaters of the Verde River near Sullivan Lake (Girmendonk and Young 1997) to its confluence with the Salt River (Bryan and Robinson 2000). Based on extensive collection and sampling records it is likely that roundtail chubs were abundant throughout the Verde River mainstem and its tributaries. In October 2001, a new population of chub was discovered in Wet Bottom Creek (Marsh 2001), but the current distribution of chubs in Wet Bottom Creek is unknown. Four specimens were preserved and deposited at the ASU Collection of Fishes, but have not been accessioned into the museum at the time of completion of this report (P. Unmack, pers. comm.). The population is likely *Gila nigra* due to Wet Bottom Creek's close proximity to the East Verde River and Deadman Creek (both identified as containing *G. nigra* [Minckley and DeMarais 2000; P. Unmack, pers. comm.]). See Appendix E-7i for location of the Wet Bottom Creek survey.

Agua Fria River and Santa Cruz River basins

Chub populations found within the Agua Fria and Santa Cruz river basins in Arizona are G. *intermedia*, with no evidence found to suggest that either roundtail or headwater chubs occurred

Arizona Game and Fish Department	January 2002
NGTR 186: Roundtail Chub Status Survey of the Lower Colorado River Basin	Page 23

in either drainage. Lack of persistent surface flows from the Santa Cruz River to the Gila River confluence and unsuitable habitat (lack of deep pools and runs) within the lower portions of the Santa Cruz River may have prevented the successful invasion by either *G. robusta* or *G. nigra* into the Santa Cruz River basin.

Mexico

Outside of the Colorado River basin, Hendrickson et al. (1981) reported roundtail chubs as widely distributed in the Rio Yaqui system of Sonora, Mexico, where it occurs in rivers or smaller streams with well-developed, permanent pools. Propst (1999) described the distribution of roundtail in Mexico to include the rios Yaqui, Fuerte, and Sinaloa in northwestern Mexico. Minckley and DeMarais (2000) reported forms in coastal rivers southward to the State of Sinaloa, Mexico, as largely unstudied, and based on genetic differences from chubs of the Colorado River basin, W.L. Minckley (pers. comm.) believes chubs in Mexican waters represent a separate species.

SITE-SPECIFIC DISTRIBUTION AND STATUS

Lower Colorado River Mainstem

Site Description:

For the purpose of this report, the lower Colorado River mainstem is the Colorado River from Glen Canyon Dam, Arizona, downstream to the confluence with the Gulf of California, Mexico. The Colorado River mainstem is one of the most highly modified and controlled rivers in North America (Minckley 1985). Downstream of the Grand Canyon, nearly the entire volume is diverted or held in reservoirs, with progressively smaller downstream flows maintained by return of agricultural and domestic wastewaters, seepage and tributary flows, until little or no water reaches the Gulf of California in Mexico.

Land Ownership:

Due to the length of the lower Colorado River, and because roundtail chubs are no longer found in the lower Colorado River, land ownership data was not calculated.

Land and Water Uses:

Land uses within the lower Colorado River include municipal and urban development, recreation, livestock grazing, wildlife and fisheries management, and mining. Water uses include impoundment and storage for hydropower, diversion, agricultural irrigation, municipal and domestic water supplies, industry, groundwater pumping, and recreation.

Collection History:

The earliest collections of roundtail chubs from the mainstem Colorado River below Glen Canyon Dam were made in 1966 from the Glen Canyon Dam site area (ASU 7037, ASU 2490). The most recent collection of roundtail chub was made in 1984 from Lake Mohave, Mohave

Arizona Game and Fish Department	January 2002
NGTR 186: Roundtail Chub Status Survey of the Lower Colorado River Basin	Page 24

County, Arizona (ASU 10423). Other roundtail chub collections were made in 1969 and 1973. See Appendix D-2 for complete collection history.

Results of Surveys Conducted for this Project:

The lower Colorado River was not surveyed for this project because the roundtail chub is extirpated from this river.

Population Status:

Extirpated. The roundtail chub is considered extirpated from the lower Colorado River mainstem (Minckley 1979, Valdez and Carothers 1998).

Little Colorado River and Tributaries

The Little Colorado River (LCR) basin occupies an area of approximately 70,160 km² within the Colorado Plateau Province of northeastern Arizona and western New Mexico. Elevation within the basin ranges from 3,850m at its highest point to 830m at the mouth of the LCR, where it joins the Colorado River (Young et al. 2001). Major tributaries to the LCR include the Zuni River and Chevelon, Clear, and Silver creeks.

Little Colorado River

Site Description:

Headwaters of the LCR originate on the northern slopes of the White Mountains in eastern Arizona, and the channel follows a northwesterly course to its confluence with the Colorado River. Perennial flows within the LCR mainstem typically disappear below the town of St. Johns (Young et al. 2001). The Lyman basin is delineated as the upper LCR drainage, from Lyman Lake Dam to the headwaters of the LCR. Lyman Lake is located approximately 10 km south of the town of St. Johns, Arizona. The drainage area of Lyman basin encompasses 2098 km², with elevation ranging from 3477–1811 m.

Land Ownership:

Land ownership within a 1.6 kilometer (km) (1.0 mile [mi]) buffer along the Little Colorado River is comprised of Navajo Indian Reservation (40%), private (38%), Arizona State Land Department (ASLD) (12%), Apache-Sitgreaves National Forest (4%), Bureau of Land Management (BLM) (3%), Zuni Indian Reservation (1%), Grand Canyon National Park (1%), Wapatki National Monument (1%), AGFD (<1%), and Fort Apache Indian Reservation (<1%) lands.

Land and Water Uses:

Land uses within the boundaries of the Lyman basin include agriculture, timber production, cattle grazing, mining, wildlife and fisheries management, recreation, and residential development. Young et al. (2001) reported 51 developed reservoirs and 2000 stock ponds within

Arizona Game and Fish Department	January 2002
NGTR 186: Roundtail Chub Status Survey of the Lower Colorado River Basin	Page 25

the upper LCR watershed. The upper LCR sub-basin contains an estimated 14,600 irrigated acres under cultivation, with approximately 18,360 acre-ft. of water diverted for irrigation.

Collection History:

The earliest known collection of roundtail chubs from the LCR was made in 1873, with the location described as "Col. Chiquito, Arizona" (NMNH 015799). The LCR was often called "Colorado Chiquito" by old-timers (Young et al. 2001). The most recent collection of roundtail chubs from the LCR was from 1939 (UMMZ 137080) approximately 5-6 miles south of St. Johns and roughly 6 miles north of Lyman Lake. Other roundtail chub collections were made in 1934 and 1938 (See Appendix D-3c for entire collection history). A paper by Hemphill (1953, 1954) reported "3,000 lbs. of bonytail (Gila robusta elegans)" killed in Lyman Lake as a result of treatment with a toxicant to remove unwanted fish species. The lake was drained 48 hours after initiation of treatment and an additional count of 3,000 bonytail was reported. Identification of chubs from Lyman Lake as G. robusta elegans (Hemphill 1953, 1954) is likely erroneous, the correct designation most likely G. r. robusta. However, it has been proposed that the chubs reported by Hemphill (1953, 1954) were instead Little Colorado suckers (Catostomus sp.) (D. Dorum, pers. comm.). Chamberlain (1904) referred to flannelmouth suckers (Catostomus latipinnis) as "bonytail suckers" and Little Colorado suckers were once identified as Catostomus latipinnis; a species that was abundant in the upper Little Colorado River basin (Minckley 1973). It is possible that these fish were simply identified as "bonytail", referring to "bonytail suckers", then incorrectly reported as Gila robusta elegans. Hemphill (1953, 1954) does not report presence of any suckers salvaged at Lyman Lake, while other treatments in the area around the same time period reported suckers killed, without the presence of any chubs (D. Dorum, pers. comm.).

Results of Surveys Conducted for this Project:

The Little Colorado River was not surveyed for this project because the roundtail chub is extirpated from this river.

Population Status:

Extirpated. Intensive sampling within the Lyman sub-basin over the previous decade has failed to detect any roundtail chubs. The Silver Creek Fish Hatchery should be considered as a location to propagate roundtail chubs for reintroduction or augmentation stockings in the LCR basin. Roundtail chubs from East Clear Creek could be used as brood stock for the hatchery, and high priority translocation sites have been identified on the LCR between Springerville and Lyman Lake (M. Lopez, pers. comm.).

Zuni River

Site Description:

Headwaters of the Zuni River drainage in New Mexico are comprised of several perennial waters including Cebolla Creek, Nutria and Pescado rivers, and McGaffey, Nutria, Black Rock and Ramah lakes. Sublette et al. (1990) refers to oral accounts of present day residents of the Zuni

Pueblo indicating that during the time of their grandparents the Zuni River was a deep perennial stream with pools up to 3m deep. Although flow might cease during dry years, the pools would persist.

Land Ownership:

Land ownership within a 1.6 km (1.0 mi) buffer along the Zuni River in Arizona is comprised of private (61%), ASLD (26%), BLM (5%), and Zuni Indian Reservation (7%) lands. In New Mexico, land ownership within a 1.6 km (1.0 mi) buffer along the Zuni River is comprised of 100% Zuni Indian Reservation lands.

Land and Water Uses:

Land and water uses along the Zuni River include livestock grazing, groundwater withdrawals, low-intensity and localized residential development, water storage reservoirs and diversions, agriculture, mining, and irrigation.

Collection History:

Type specimens of *Gila robusta* were collected from the Zuni River in 1851 by S.W. Woodhouse (NMNH 000246), but no specific locality information was provided. Other collections from the Zuni River were made in 1873 (NMNH 016635) and in 1874 (NMNH 015762). No roundtail chubs have been collected from the drainage since the late 1800s (Sublette et al. 1990). Based upon unsuitable size, flow and habitat, Smith et al. (1979) surmised that locality information for the Zuni River collection of 1851 is erroneous, with probable correct collection locality being the Little Colorado River below Grand Falls. However, Sublette et al. (1990) suggests that the specimens may have been collected from the Rio Pescado and incorrectly cited as the Zuni River. Regardless, no roundtail chubs have been collected from the drainage in New Mexico (Sublette et al. 1990, Propst 1999) and Arizona. Within the boundaries of Arizona, waters are intermittent, providing no known habitat for chubs. See Appendix D-3d for complete collection history.

Results of Surveys Conducted for this Project:

The Zuni River was not surveyed for this project because the roundtail chub is extirpated from this river (Propst 1999).

Population Status:

Extirpated. The majority of the Zuni River may have supported only "an extremely limited and marginal fish fauna", dependent upon periodic recruitment during high flows from the Rio Pescado (Sublette et al. 1990). Several piscivorous nonnative fishes have been introduced into the drainage in the past (Propst 1999). Sublette et al. (1990) found little evidence to suggest that the Zuni River was ever perennial except perhaps for small reaches below confluences with the rios Nutria and Pescado in New Mexico.

Chevelon Creek

Site Description:

Chevelon Creek is formed by the junctions of Woods and Willow Springs canyons at approximately 2,143 m elevation, atop the Mogollon Rim, and flows in a northeasterly direction to the confluence with the LCR. Runoff storage in the drainage is maintained in two headwater reservoirs (Woods Canyon and Willow Springs lakes) and one mainstem reservoir (Chevelon Lake). Area of the drainage encompasses 2,070 km², with elevation ranging from 2,410 – 1,494 meters.

Land Ownership:

Land ownership within a 1.6 km (1.0 mi) buffer along Chevelon Creek is comprised of Apache-Sitgreaves National Forest (50%), private (36%), ASLD (12%), BLM (1%), and AGFD (1%) lands.

Land and Water Uses:

Land and water uses along Chevelon Creek include timber production, cattle grazing, mining, recreation, and residential and industrial development. Young et al. (2001) reported 4 developed reservoirs and 417 stock ponds within the Chevelon Creek sub-basin, with an estimated total cultural depletion of water within the sub-basin of 6,470 ac-ft yr⁻¹, and an estimated undepleted flow of 35,740 ac-ft yr⁻¹.

Collection History:

The earliest identified roundtail chub collection from Chevelon Creek was made in 1965 below Chevelon Dam (ASU 2185). The most recent roundtail chub collections from Chevelon Creek were made in 1991 (ASU 12861, ASU 12871, ASU 13261, ASU 13265). Additional roundtail chub collections for the stream were made in 1966 and 1973. Surveys where roundtail chubs were sampled from Chevelon Creek were conducted in 1991, 1992, 1995, 1997, and 1998. See Appendix D-3a for complete collection history, and Appendix E-2a for complete sampling history.

Results of Surveys Conducted for this Project:

Chevelon Creek was not surveyed for this project because information gathered was recent enough (unpublished data from the AGFD Native Fish Database [AGFD NFDB] from 1998) to determine population status.

Population Status:

Unstable – **Threatened**. AGFD survey data from 1995-1998 indicates that roundtail are uncommon with an extremely limited distribution. At least 18 nonnative fish species have been recorded from the drainage. Stream evaluations within the watershed by ADEQ (1993) indicated water quality not meeting standards for sediments and turbidity, due to grazing and unknown sources. High channel erosion, habitat modification, and unsatisfactory watershed condition were reported for the watershed.

Arizona Game and Fish Department	January 2002
NGTR 186: Roundtail Chub Status Survey of the Lower Colorado River Basin	Page 28

The perennial habitats in Chevelon Creek upstream of Chevelon Lake between Pony Canyon and McLaws Road bridge are suitable for roundtail chubs. All other areas of Chevelon Creek are currently unsuitable for sustainable chub populations due to lack of perennial water and pool habitat, and overabundance of nonnative predatory fish (M. Lopez, pers. comm.). Juvenile roundtail chubs should be translocated from areas of Chevelon Creek where they currently occur into areas of the creek identified as suitable for chubs, if the translocations will not adversely affect the population currently in Chevelon Creek.

East Clear Creek and Clear Creek

Site Description:

The East Clear Creek drainage encompasses an area of approximately 2,070 km², with elevation ranging from 2,410 - 1,494 m. Its headwaters originate from the Mogollon Rim, at roughly 2,194 m elevation, and East Clear Creek flows in a northeasterly direction to its confluence with Willow Creek. At this point, East Clear Creek becomes Clear Creek downstream to confluence with the LCR. For reporting purposes, and to avoid confusion with West Clear Creek, the entire creek will be referred to as East Clear Creek. Runoff from several watersheds within the drainage is stored in four reservoirs, Blue Ridge Reservoir, Knoll and Bear Canyon lakes in the upper drainage, and Clear Creek Reservoir near its confluence with the LCR.

Land Ownership:

Land ownership within a 1.6 km (1.0 mi) buffer along East Clear Creek is comprised of Coconino National Forest (39%), private (29%), Apache-Sitgreaves National Forest (12%), ASLD (19%), Tonto National Forest (1%), and BLM (<1%) lands.

Land and Water Uses:

Land uses within the East Clear Creek sub-basin include recreation, agriculture, livestock grazing, mining, timber production, and limited residential development. Blue Ridge Reservoir serves as a storage basin from which water is pumped to the East Verde River in the Gila River basin. The East Clear Creek drainage contains 147 developed stock ponds, and 1010 irrigated acres consuming approximately 6,210 ac-ft yr⁻¹. Total cultural depletions within the drainage are estimated at 19,520 ac-ft yr⁻¹ (Young et al. 2001).

Collection History:

The earliest identified collection of roundtail chubs from East Clear Creek was made in 1960 (UMMZ 178691), about 13 miles west of the Chevelon Ranger Station. The only other roundtail chub collection identified from East Clear Creek was made in 1991 (ASU 12856), south of East Sunset Mountain. Surveys where roundtail chubs were sampled from East Clear Creek were conducted in 1964, 1991, 1999, and 2000. See Appendix D-3b for complete collection history, and Appendix E-2b for complete sampling history.

Results of Surveys Conducted for this Project:

East Clear Creek was not surveyed for this project because information gathered was recent enough (AGFD NFDB 2000) to determine population status.

Population Status:

Stable – Threatened. Sampling during 1999 and 2000 by AGFD showed roundtail chubs common, although occurring primarily in reaches of the stream identified as intermittent. Potential threats by nonnative fish species exist. Stream evaluations within the watershed by ADEQ (1993), indicated water quality not meeting standards due to point source discharge in exceedance of permit discharge limitations. At one site, turbidity due to channel erosion from rangeland, off-road vehicles, and habitat modifications exceeded acceptable levels; at another site, biological oxygen demand, soluble solids, settleable solids, and fecal coliforms exceeded acceptable standards (ADEQ 1993).

Bill Williams River and Tributaries

The Bill Williams basin encompasses roughly 14,141 km² (5,460 mi²), located entirely within the Basin-and-Range Province, north and west of the Gila River Basin. Primary drainages within the basin include the Santa Maria, Big Sandy (including Burro Creek and its tributaries), and the Bill Williams rivers.

Bill Williams River

Site Description:

The Bill Williams River is a tributary to the Colorado River, presently entering the Colorado River through Lake Havasu. The Bill Williams River was previously formed by the confluence of the Santa Maria and Big Sandy rivers, both of which now flow into Alamo Lake, formed following the completion of Alamo Dam in 1968. Alamo Lake is the only major impoundment in the system, constructed principally for flood control and desiltation of waters entering Lake Havasu through the Bill Williams arm (Minckley 1985). Flow of the Bill Williams River became regulated by Alamo Lake beginning March 2, 1969 (USGS 1998).

Land Ownership:

Land ownership within a 1.6 km (1.0 mi) buffer along the Bill Williams River is comprised of BLM (63%), private (19%), Havasu National Wildlife Refuge (7%), ASLD (6%), Army Corps of Engineers (3%), and Bureau of Reclamation (1%) lands.

Land and Water Uses:

Land and water uses around the Bill Williams River include mining, open-range livestock grazing, recreation, wildlife conservation, groundwater pumping, and water diversions.

Arizona Game and Fish Department	January 2002
NGTR 186: Roundtail Chub Status Survey of the Lower Colorado River Basin	Page 30

Collection History:

Only one collection record of roundtail chub was found from the Bill Williams River (ASU 5896), collected above Alamo Dam in 1970 by J.E. Johnson (Appendix D-4b). Kepner (1980) reported roundtail chubs totally absent from the Bill Williams River below Alamo Dam, where they had reportedly occurred prior to impoundment. No survey records from the Bill Williams River reporting the occurrence of roundtail were found. During 1993, 384 roundtail chubs from Burro Creek were introduced into waters on the Bill Williams River National Wildlife Refuge (USFWS 1993), but all were believed lost due to desiccation of the system (C.O. Minckley, pers. comm.).

Results of Surveys Conducted for this Project:

The Bill Williams River was not surveyed for this project because the roundtail chub is extirpated from this river (Kepner 1980).

Population Status:

Extirpated. Kepner (1980) reported roundtail as entirely absent from the Bill Williams River below Alamo Dam.

Santa Maria River

Site Description:

The Santa Maria River is formed by the confluence of Sycamore and Kirkland creeks, and flows southwest for approximately 66 km into Alamo Lake (Kepner 1980). Area of the Santa Maria watershed encompasses approximately 3,937 km². The stream channel of the Santa Maria is typically broad, shallow and low gradient, with predominant substrates of sand and gravel. Kepner (1979) reported fish habitat in the Santa Maria as "marginal at best", with lack of fish diversity believed due to habitat homogeneity.

Land Ownership:

Land ownership within a 1.6 km (1.0 mi) buffer along the Santa Maria River is comprised of BLM (49%), ASLD (34%), private (12%), and Army Corps of Engineers (5%) lands.

Land and Water Uses:

Land and water uses within the Santa Maria watershed include mining, livestock grazing, agriculture, groundwater pumping, recreation, locally heavy residential development, and dispersed residential development.

Collection History:

Roundtail chub collections from the Santa Maria watershed include those from Kirkland and Sycamore creeks (headwater tributaries), and the Santa Maria River. The earliest identified collection of roundtail chubs from the Santa Maria River was made in 1979 by W.G. Kepner (ASU 8865) below the Highway 96 bridge. The most recent collections of roundtail chubs from the Santa Maria River of Kirkland and Sycamore creeks

Arizona Game and Fish Department	January 2002
NGTR 186: Roundtail Chub Status Survey of the Lower Colorado River Basin	Page 31

(ASU 18495), and at the end of the canyon above Highway 96 (ASU 18503). Additional collections were made in 1979, 1980, and 1991. Surveys where roundtail chubs were sampled from the Santa Maria were conducted in 1998. The earliest identified collection of roundtail chubs from Sycamore Creek was made in 1980 by Kepner (ASU 8654) above the confluence with Kirkland Creek. The most recent chub collection from Sycamore Creek was made in 1999 at Scott's Basin (ASU 18486). The only collection of roundtail chubs found for Kirkland Creek (ASU 8643) was made in 1980 by W.G. Kepner (Appendix D-4g). Examination of gray literature identified one survey record of "several" roundtail chubs sampled in Kirkland Creek (Young 1992). Roundtail chubs were found above a rock-masonry diversion dam, which supplied irrigation water to the Muleshoe Ranch in the lower reach of the stream. Locality of the survey site was given as "T14N, R7W, sec 35 (east) or 36 (west)". See Appendixes D-4g, D-4h, and D-4i for complete collection history of the Santa Maria River drainage.

Results of Surveys Conducted for this Project:

The Santa Maria River was not surveyed for this project because information gathered was recent enough (surveys conducted in 1999 by ASU [P. Unmack, pers. comm.]) to determine population status.

Population Status:

Unstable – **Threatened**. Recent sampling by Arizona State University personnel during 1999 indicate chubs locally common in Sycamore Creek, absent in Kirkland Creek, and uncommon in the Santa Maria (P. Unmack, pers. comm.) where previously reported as numerous by Kepner (1980). Predatory and competitive nonnative species were common or abundant in all localities sampled. Lower reaches of the drainage exceeded acceptable standards for beryllium, cyanide and turbidity during sampling in the early 1990s (ADEQ 1996). Kepner (1979) reported the greatest threat to the Santa Maria watershed was the reopening of the Anderson Uranium Mine adjacent to the Santa Maria River downstream of the U.S. Highway 93 bridge, citing potential impacts from sediments, heavy metals, radionuclides, and water withdrawals from either surface or groundwater sources.

Big Sandy River

Site Description:

The Big Sandy River originates at the confluence of Knight and Trout creeks, and flows south 61 km into Alamo Lake. The Big Sandy River is primarily a broad, shallow, low gradient stream, comprised primarily of sandy runs, with few pools or riffles (Kepner 1980).

Land Ownership:

Land ownership within a 1.6 km (1.0 mi) buffer along the Big Sandy River is comprised of BLM (48%), private (42%), ASLD (8%), Army Corps of Engineers (<1%), and Hualapai Indian Reservation (<1%) lands, and other Indian allotments (<1%).

Land and Water Uses:

Land and water uses along the Big Sandy River include groundwater pumping for agriculture and domestic use, water diversion, mining, livestock grazing, burro management, wildlife management, limited recreation, and development.

Collection History:

The only roundtail chub collections identified from the Big Sandy River were four specimens collected in 1979 by W.G. Kepner (ASU 8984, ASU 11299, ASU 11632, ASU 8981). In the vicinity of the Burro Creek confluence, 26 roundtail chubs were sampled by Kepner (1979), but he attributed their presence in the stream as the result of outflow from perennial tributaries during flooding. Although sampling station localities were provided in the report by Kepner (1979), localities where roundtail were sampled, number per locality, and date of sampling were not provided. See Appendix D-4a for complete collection history, and Appendix E-3a for complete sampling history.

Results of Surveys Conducted for this Project:

The Big Sandy River was not surveyed for this project because the roundtail chub is extirpated from this river (Kepner 1979).

Population Status:

Extirpated. Four specimens were collected from the Big Sandy in 1979, and an additional 26 sampled, but Kepner (1979) believed their presence in the stream due to movement from perennial tributaries during flooding. His conclusion was based on the absence of suitable roundtail habitat in the main channel of the Big Sandy. Regardless, roundtail occurred in the mainstem river, if only intermittently, and movement of chubs between tributaries of the Big Sandy River and into the Bill Williams River likely occurred during wetter periods in the past.

Trout Creek

Site Description:

Trout Creek is a tributary to the Big Sandy River. Headwaters of Trout Creek drain the Aquarius and Mohon mountains in the northeastern portion of the Big Sandy drainage. No stocking records for any trout species were found for Trout Creek, so it is possible that the creek derived its name from a colloquial name for roundtail chub used by locals and old-timers; the Verde Trout. Kepner (1979) described the Trout Creek drainage as rugged, with moderate to steep slopes and deeply incised canyons. Aquatic habitats are much narrower, deeper, and heterogeneous than the Big Sandy River, with riffles, runs, and pools well represented. Stream banks are cut but stable, and substrates vary from gravel/cobble to small boulders.

Land Ownership:

Land ownership within a 1.6 km (1.0 mi) buffer along Trout Creek is comprised of ASLD (78%), private (21%), BLM (<1%), and Hualapai Indian Reservation (<1%) lands, and other Indian allotments (<1%).

Land and Water Uses:

Land and water uses along the Trout Creek include livestock grazing, limited recreation, and residential development. Old cattle sign was seen in the drainage above and leading to Trout Creek but no sign was seen along the stream. Riparian areas and banks appeared in good condition. Lands on the upper slopes of the drainage to the south, and in the upper drainage are being developed for residential use.

Collection History:

The earliest identified collection of roundtail chubs from Trout Creek was made in 1947 by R.R. Miller (NMNH 146097) near Hubbard Ranch, Mohave County, Arizona. Additional roundtail chub collections were made in 1950, 1966, 1979, and 1984. Surveys where roundtail chubs were sampled from Trout Creek were conducted in 1966, 1977, 1978, 1982, 1985, 1988, 1990, 1992, and 1999. See Appendix D-4j for complete collection history, and Appendix E-3h for complete sampling history.

Results of Surveys Conducted for this Project:

Surveys conducted in the middle reaches of Trout Creek during March 2001 found no roundtail chubs. Green sunfish (*Lepomis cyanellus*) and black bullhead (*Ameiurus melas*) were the only species found and both were abundant. Available habitats appeared extremely well suited for roundtail chubs (deep pools, undercut banks, boulders), but were occupied exclusively by nonnatives; underneath one well-developed undercut boulder 35 black bullheads were sampled. Surveys conducted in upper reaches of Trout Creek during summer 2001 collected roundtail chubs (ASU 18344, ASU 18345), although they were rare (5 roundtail chubs collected in 2876 shocking seconds). Black bullheads and green sunfish were also abundant in upper Trout Creek.

Population Status:

Unstable – **Threatened**. Kepner (1979) reported upper reaches of Trout Creek occupied exclusively by natives, with roundtail chubs the second most abundant species throughout the stream. Lower reaches were occupied by both native and nonnative species, with native species predominant. A die-off of fish was reported in Trout Creek during 1997 (T19N, R11W, sec. 27-28). Specimens were examined and found heavily infested with black grub (*Neascus* sp.), which may have weakened the fish sufficiently to cause bacterial hemorrhagic septicemia (M.F. Kubacki 1997). Prior to 1997, roundtail had been commonly encountered during monitoring activities by AGFD.

Burro Creek

Site Description:

Burro Creek is formed by the confluence of Pine Creek and Cabin Wash, flowing about 92 km southwest to its confluence with the Big Sandy River (Kepner 1979). Burro Creek drainage encompasses approximately 1,779 km², receiving runoff from the Aquarius, Mohon and Santa Maria mountains. Major tributaries to Burro Creek include Francis, Boulder, and Conger creeks. Kepner (1980) describes aquatic habitats as heterogeneous, with riffle, run, and pool habitats

well represented in the system, but much of the stream is reduced to intermittent flows during drier months.

Land Ownership:

Land ownership within a 1.6 km (1.0 mi) buffer along Burro Creek is comprised of BLM (52%), private (30%), and ASLD (18%) lands.

Land and Water Uses:

Land and water uses along Burro Creek include mining, livestock grazing, wild burro management, localized recreation, and groundwater pumping for industrial and domestic consumption.

Collection History:

The earliest identified collection of roundtail chubs from Burro Creek was made in 1947 by R.R. Miller (NMNH 146101) approximately 20 miles southeast of Wickieup, Mohave County, Arizona. The most recent roundtail chub collection was made in 1999 by W.L. Minckley and P. Unmack (ASU 18506) at Six Mile Crossing. Additional collections were made in 1965, 1966, 1974–1976, and 1978–1980. Surveys where roundtail chubs were sampled from Burro Creek were conducted in 1977, 1987, 1991–1996, and 1999. See Appendix D-4d for complete collection history, and Appendix E-3c for complete sampling history.

Results of Surveys Conducted for this Project:

Burro Creek was not surveyed for this project because information gathered was recent enough (Morgan et al. 1997; surveys conducted by ASU in 1999 [P. Unmack, pers. comm.]) to determine population status.

Population Status:

Unstable – Threatened. Kepner (1979) found introduced species increasing in abundance in the lower reaches of Burro Creek with the headwaters almost exclusively occupied by native species. Though roundtail numbers were comparable to those found by Kepner (1979), survey data provided by Morgan et al. (1997) indicated that native fishes in the system had declined while nonnatives had increased and possibly expanded in distribution. Morgan et al. (1997) believed that direct comparisons between the two surveys were not valid, due to sampling gear differences and indications of extreme differences in climatic and stream-flow conditions between the two periods. Several of the sites sampled during 1979 were dry during the 1996 sampling and fishes may have been concentrated in the only suitable habitats available during the 1996 surveys. Within Burro Creek, threats to roundtail chubs include release of toxic effluents into aquatic systems from mining operations, depletion of waters by withdrawal for mining and municipal use, degradation of riparian areas and aquatic systems through continued access by livestock and burros, and expansion in range and abundance of competitive and predaceous nonnative fishes.

Boulder Creek

Site Description:

Boulder Creek, a tributary to Burro Creek, flows in a southwesterly direction through Yavapai county until its confluence with Burro Creek about 2.5 km east of the Yavapai/Mohave county border. Boulder Creek consists of isolated pools between intermittent runs, with rubble and cobble substrates throughout (Morgan et at. 1997).

Land Ownership:

Land ownership within a 1.6 km (1.0 mi) buffer along Boulder Creek is comprised of ASLD (45%), Prescott National Forest (22%), private (21%), and BLM (12%) lands.

Land and Water Uses:

Land and water uses around Boulder Creek include mining, livestock grazing, wild burro management, localized recreation, and groundwater pumping for industrial and domestic consumption.

Collection History:

The earliest identified collections of roundtail chubs from Boulder Creek were made in 1978 by W.G. Kepner (ASU 8757, ASU 8758, ASU 8762, ASU 8771). The only other roundtail chub collection from Boulder Creek was made in 1999 by W.L. Minckley and P. Unmack (ASU 18505). Surveys where roundtail chub were sampled from Boulder Creek were conducted in 1993 and 1996. See Appendix D-4c for complete collection history, and Appendix E-3b for complete sampling history.

Results of Surveys Conducted for this Project:

Boulder Creek was not surveyed for this project because information gathered was recent enough (Morgan et al. 1997; surveys conducted by ASU in 1999 [P. Unmack, pers. comm.]) to determine population status.

Population Status:

Stable – Threatened. Roundtail chub was the most abundant species sampled in 1996 (Morgan et al. 1997), and based on a survey conducted during 1999 by ASU, roundtail remain abundant in Boulder Creek (P. Unmack, pers. comm.). Effluent from mining operations and the presence of green sunfish, red shiner, and yellow bullhead in Boulder Creek pose a threat to the native fish population (Morgan et al. 1997). Groundwater pumping for industrial and domestic use is a serious threat for all of the streams in the Burro Creek drainage.

Conger Creek

Site Description:

Conger Creek, a tributary to Burro Creek, flows in a westerly direction through Yavapai county before its confluence with Burro Creek about 11 km east of the Mohave/Yavapai county border.

Not surveyed since 1979 (Kepner 1979), Morgan et al. (1997) described difficult sampling conditions at Conger Creek due to rugged and remote terrain and private property restrictions.

Land Ownership:

Land ownership within a 1.6 km (1.0 mi) buffer along Conger Creek is comprised of ASLD (94%) and private (6%) lands.

Land and Water Uses:

Land and water uses around Conger Creek include mining, livestock grazing, wild burro management, localized recreation, and groundwater pumping for industrial and domestic consumption.

Collection History:

Only two collections of roundtail chubs from Conger Creek were found. In 1966 L.H. Carufel collected chubs three miles above the confluence with Burro Creek (ASU 2353), and in 1979 W.G. Kepner collected chubs above the confluence with Burro Creek (ASU 8908). No survey records documenting roundtail chub occurrence in Conger Creek were identified. See Appendix D-4e for complete collection history.

Results of Surveys Conducted for this Project:

Conger Creek was not surveyed for this project due to remote, rugged terrain and private property restrictions (Morgan et al. 1997).

Population Status:

Unknown. Due to rugged, remote terrain, lack of collection history, and private property restrictions, the current status of the chub population in Conger Creek is unknown, although Kepner (1979) found only native species in Conger Creek during his survey.

Francis Creek

Site Description:

Francis Creek, a tributary to Burro Creek, flows in a southeasterly direction through Mohave and Yavapai counties before its confluence with Burro Creek about 8.2 km east of the Mohave/Yavapai county border and about 4 km south of the Burro/Conger creek confluence. Morgan et al. (1997) described Francis Creek as dominated by rubble and cobble substrates, with the presence of a variety of pool, riffle, and run habitats.

Land Ownership:

Land ownership within a 1.6 km (1.0 mi) buffer along Francis Creek is comprised of private (57%), BLM (26%), and ASLD (17%) lands.

Land and Water Uses:

Land and water uses around Francis Creek include mining, livestock grazing, wild burro management, localized recreation, and groundwater pumping for industrial and domestic consumption.

Collection History:

The earliest identified collection of roundtail chubs from Francis Creek was made in 1950 by R.R. Miller and H.E. Winn (UMMZ 162659). Additional roundtail chub collections from Francis Creek were made in 1967, 1979, and 1991. Surveys where roundtail chubs were sampled from Francis Creek were conducted in 1991–1996 and 1998. See Appendix D-4f for complete collection history, and Appendix E-3d for complete samplings history.

Results of Surveys Conducted for this Project:

Francis Creek was not surveyed for this project because information gathered was recent enough (Morgan et al. 1997, AGFD Region 3 unpublished data from 1998) to determine population status.

Population Status:

Stable – Threatened. Morgan et al. (1997) reported a dominant native fish structure in Francis Creek, with natives representing 83% of the total catch. Roundtail chubs comprised 47% of the total catch, with 80% of the roundtail classified as juvenile fish, showing successful reproduction. However, impacts from nonnative green sunfish and black bullheads (species that comprised the remaining 17% of the total catch) could pose a serious threat to roundtail chubs and other native fish in the system.

Wilder Creek

Site Description:

Wilder Creek is a tributary of Boulder Creek, flowing in a southwesterly direction from its headwaters at Wilder Spring to the confluence with Boulder Creek near Hillside Mine. Hilwig (2000) describes Wilder Creek as a perennial stream with cobble/boulder substrate composed of small (3-10m long and 1-2 m wide) adjacent pools and very few riffles. The stream also contains small bogs and saturated root masses. The riparian area contains several storied stands of sycamore, ash, alder, walnut, and other riparian vegetation, with a 100% canopy cover.

Land Ownership:

Land ownership within a 1.6 km (1.0 mi) buffer along Wilder Creek is comprised of ASLD (92%), private (5%), and BLM (3%) lands.

Land and Water Uses:

Land and water uses along Wilder Creek include livestock grazing, wild burro management, localized recreation, and groundwater pumping for industrial and domestic consumption. During both the 2000 and 2001 efforts, old cattle sign was noted but cattle use appeared light. Stock

Arizona Game and Fish Department	January 2002
NGTR 186: Roundtail Chub Status Survey of the Lower Colorado River Basin	Page 38

ponds with water were available on mesas above the stream, and cattle present on the mesas appeared to be using only those resources during the time of the 2001 collection.

Collection History:

The earliest identified collection of roundtail chub from Wilder Creek was made in 1998 by J. Hinkle at Wilder Spring (ASU 16713). The only survey where roundtail chubs were sampled from Wilder Creek was conducted in May 2000, and reported roundtail chubs abundant in headwater reaches of the stream (Hilwig 2000). Over 250 roundtail of several size-classes were surveyed in approximately 0.8 km of stream. See Appendix D-4k for complete collection history, and Appendix E-3i for complete sampling history.

Results of Surveys Conducted for this Project:

Wilder Creek was surveyed at, and below, Wilder Spring during March 2001. Roundtail chubs were abundant and the only species sampled and collected (ASU 18301).

Population Status:

Unknown. Although the upper reach of Wilder Creek (near Wilder Spring) holds a stable, reproducing roundtail chub population without the presence of any nonnative species (roundtail were the only species sampled in 2000-2001), not enough temporal sampling data exists on the creek to determine population status. There are no mines in the Wilder Creek watershed and no nonnatives were sampled in 2000 or 2001, so immediate threats appear low. Over 90% of the land within a 1.0-mile buffer around Wilder Creek is managed by the Arizona State Land Department and developments or expansion from the Bagdad area could pose future threats.

The lower reach of Wilder Creek should be sampled to determine downstream range and abundance of chubs, and to identify why nonnative species have not invaded Wilder Creek from Boulder Creek. If a natural barrier exists or perennial water does not extend to Boulder Creek, Wilder Creek's chub population should not be threatened by nonnative species. Several large cattle tanks were noted on the mesa surrounding Wilder Creek. Sampling should be conducted on these tanks to determine if nonnative species (fish, crayfish, or bullfrogs) are present and could be flushed into Wilder Creek during a major flood. The Jeep trail on which the creek was accessed during the 2001 field season had a damaged fence through which livestock and burros could access the riparian area. Fences should be maintained to keep livestock and burros out of the riparian area. Contact the city of Bagdad and the ASLD and attempt to develop a management plan for Wilder Creek focusing on maintaining a secure roundtail chub population and a healthy riparian area.

Gila River and Tributaries

For purposes of this report, the upper Gila River basin is defined as the mainstem Gila River and its headwater tributaries in southwestern New Mexico to Coolidge Dam on the San Carlos Apache Indian Reservation in Arizona. Headwaters of the upper Gila River include the East, Middle, and West forks of the Gila River in southwestern New Mexico. Major tributaries of the

Arizona Game and Fish Department	January 2002
NGTR 186: Roundtail Chub Status Survey of the Lower Colorado River Basin	Page 39

upper Gila River include the San Francisco, San Carlos, and San Simon rivers; and Bonita and Eagle creeks. The lower Gila River basin is the Gila River from Coolidge Dam to the confluence with the Colorado River. Major tributaries to this reach are the San Pedro, Salt, Hassayampa, Santa Cruz, and Agua Fria rivers. Major tributaries to the Salt River include White, Black, and Verde rivers, and Tonto Creek.

Upper Gila River

Site Description:

The upper Gila River flows in a southwesterly direction through southwestern New Mexico and enters Arizona near the town of Duncan. In Arizona, the upper Gila River flows in a westerly direction through the San Carlos Indian Reservation and into San Carlos Lake, formed by Coolidge Dam. Drainage area of the upper Gila River encompasses roughly 33,375 km², of which approximately 9,065 km² is in New Mexico. The West Fork and Middle Fork drain the Mogollon Mountains within the Gila National Forest, and the East Fork drains the Black Range, part of the continental divide.

Land Ownership:

Land ownership within a 1.6 km (1.0 mi) buffer along the upper Gila River in Arizona is comprised of private (44%), BLM (28%), San Carlos Indian Reservation (20%), and ASLD (8%) lands. In New Mexico, land ownership within a 1.6 km (1.0 mi) buffer along the upper Gila River includes BLM (20%) and state (6%) lands. Due to an error in the New Mexico land ownership database (see the Mapping and Reporting Methods section) specific ownership for the remaining 74% could not be calculated for that area; however, topographical maps indicate that ownership along the upper Gila River in New Mexico is primarily Gila National Forest and private lands.

Land and Water Uses:

Land and water uses along the upper Gila River include agriculture, mining, livestock production, timber production, dispersed and concentrated recreation, localized municipal and urban development, and dispersed rural development. Irrigation diversions in the vicinities of Cliff, Redrock, and Virden, New Mexico often completely draw off surface flow (Bestgen 1985a). In Arizona, the upper Gila River is diverted for agricultural purposes throughout the Safford region.

Collection History:

The earliest identified collection of chub from the upper Gila River was made in 1938 by C.L. Hubbs at Cliff, Grant County, New Mexico (UMMZ 124744). Additional collections of chubs were made from the upper Gila River (including the West Fork Gila, Middle Fork Gila, and East Fork Gila rivers) in 1949–1953, 1965, 1966, 1971, 1974, 1977, 1980, 1983, 1984, 1987, 1991, and 1994. Only one collection record was found for the Arizona portion of the upper Gila River, collected by Lt. W.L. Carpenter at Fort Thomas (date unknown, NMNH 041173). Surveys where chubs were sampled from the upper Gila River (including the West Fork Gila, Middle Fork Gila, Middle Fork Gila, Niddle Fork Gila, Fork Gila, Fork Gila, Fork Gila, Fork Gila, Fork Gila, Fork Gila,

and East Fork Gila rivers) were conducted in 1973, 1988–1992, 1995, 1996, and 1998. See Appendix D-5d for complete collection history, and Appendix E-4b for complete sampling history.

Results of Surveys Conducted for this Project:

The upper Gila River was not surveyed for this project because information gathered was recent enough (Propst 1999) to determine population status.

Population Status:

Unstable – Threatened. Chub populations occupying the headwaters and upper mainstem of the Gila River (above Mangas Creek) in New Mexico are headwater chubs, *Gila nigra* (W.L. Minckley, pers. comm.). In the mainstem upper Gila River, occurrence of chub is now rare where they were formerly common during and prior to the 1940s (Propst 1999). Headwater chub populations in the upper Gila River persist in three small populations in New Mexico; the upper East Fork of the Gila River, the lower Middle Fork of the Gila River, and lower West Fork of the Gila River. All three populations are small and face threats from competitive and predaceous nonnative fishes (D. Propst, pers. comm.). In the upper Gila River near the Cliff/Gila Valley roundtail chubs are incidental or absent (Propst 1999). The roundtail chub is likely extirpated from the Arizona portion of the upper Gila River. The population of *Gila* sp. existing above a barrier falls in the headwaters of Turkey Creek (a small tributary to the Gila River) has been identified as *G. intermedia* (Minckley and DeMarais 2000). Propst (pers. comm.) believes recreational angling has direct impact on the remaining populations, due to misperception by anglers that chubs don't belong in waters from which they are caught, often being killed as a result.

San Francisco River

Site Description:

The San Francisco River is a tributary to the Gila River. Its headwaters arise in the White Mountains of eastern Arizona, flowing in an easterly direction to enter New Mexico, then flowing south and west to re-enter Arizona approximately 29 km (18 mi) northeast of Clifton, Arizona. The San Francisco sub-basin encompasses an area of roughly 7,366 km² (2,844 mi²), with approximately 4,921 km² (1,900 mi²) in New Mexico, and 2,445 km² (944 mi²) in Arizona.

Land Ownership:

Land ownership within a 1.6 km (1.0 mi) buffer along the San Francisco River in Arizona is comprised of Apache-Sitgreaves National Forest (57%), BLM (19%), private (23%), and ASLD (2%) lands. Due to an error in the New Mexico land ownership database (see the Mapping and Reporting Methods section), ownership could not be calculated for the portions of the San Francisco River that flow through New Mexico, but according to topographical maps the majority of the land ownership around the San Francisco River in New Mexico consists of Gila National Forest and private lands.

Land and Water Uses:

Land and water uses along the San Francisco River include mining, localized residential and municipal development, agriculture, livestock grazing, timber production, wildlife management, and recreation. Anderson and Turner (1977) reported heavy cattle grazing in the river bottom in portions of the San Francisco downstream of the Arizona–New Mexico border.

Collection History:

The earliest identified collections of roundtail chubs from the San Francisco River were made in 1872 by E.D. Cope from the New Mexico portion of the river (ANSP 19458, ANSP 19578, ANSP 19110). Three other collections of roundtail chubs from the San Francisco River in New Mexico were made in 1948 by W.J. Koster and K. Rafferty Jr. (MSB 1730, MSB 1731, MSB 1738). A local rancher reported regularly spending Sundays during the Depression fishing for chubs as a source of food in the vicinity of the San Francisco Box in New Mexico (D. Propst, pers. comm.). No survey records identifying roundtail chubs in the San Francisco River were found for New Mexico or Arizona, though they likely occurred in the Arizona portion of the San Francisco River in the past. Surveys conducted between 1994 and 1998 by ASU and USFS personnel using a variety of sampling gear types failed to detect roundtail chubs in the Arizona portion of San Francisco River (T. Myers, pers. comm.).

Results of Surveys Conducted for this Project:

The San Francisco River was not surveyed for this project because the roundtail chub is extirpated from this river (Propst 1999; T. Myers, pers. comm.).

Population Status:

Extirpated. There have been no documented collections of roundtail from the San Francisco River in New Mexico since 1948 (Bestgen and Propst 1989, Propst 1999). No collections or sampling records have been found for roundtail chubs from the San Francisco River in Arizona. Minckley (1985) reported roundtail persisting in tributaries to this system, but was not specific. No collection of roundtail chubs has been identified from Blue River, although one record of occurrence was found; the record is believed erroneous.

Eagle Creek

Site Description:

Eagle Creek is a tributary to the Gila River, with its headwaters originating at approximately 2800 m (9,190 ft) on U.S. Forest Service and Indian Reservation lands immediately below the Mogollon Rim, and south of the Black River drainage. Headwaters of Eagle Creek include Dry Prong and East Eagle creeks. Eagle Creek flows southward for over 64 km (40 mi) before joining the Gila River a short distance below the confluence of the San Francisco and Gila rivers. Substrates in the system are dominated by cobble and boulder, with sand restricted to riffles and stream margins, and silt accumulating only locally in pools (Marsh et al. 1990).

Arizona Game and Fish Department	January 2002
NGTR 186: Roundtail Chub Status Survey of the Lower Colorado River Basin	Page 42

Land Ownership:

Land ownership within a 1.6 km (1.0 mi) buffer along Eagle Creek is comprised of San Carlos Indian Reservation (33%), Apache-Sitgreaves National Forest (31%), private (16%), BLM (14%), and ASLD (7%) lands.

Land and Water Uses:

Land and water uses along Eagle Creek include livestock grazing, agriculture, mining, and limited recreation. Water is diverted by Phelps-Dodge Corporation from Black River roughly 0.5 miles below Freezeout Creek, and pumped into adjacent Willow Creek drainage, tributary to Eagle Creek. A major pumping station on lower Eagle Creek withdraws and transports water to mining operations in the Clifton-Morenci area. Eagle Creek often becomes intermittent in its lower reach below the pumping station during years of little precipitation, but flows are continuous in the upper reaches of the stream (Minckley 1985). The diverted water is used for mining, metal ore processing, and domestic consumption.

Collection History:

The earliest identified collection of chubs from Eagle Creek was made in 1934 by M.J. Madsen 100 yards above Honeymoon Ranch (UMMZ 216958) although these specimens may represent Gila chubs rather than roundtail chubs (Fig.1 in Minckley and DeMarais 2000). The most recent collection of roundtail chubs from Eagle Creek was made in 1992 (ASU 15986). Additional collections of roundtail chubs from Eagle Creek were made in 1950, 1964, 1977, 1978, 1980, 1982, 1983, 1985, 1987, and 1991. Surveys were roundtail chubs were sampled from Eagle Creek were conducted in 1964, 1986–1988, 1990, 1992, and 1993–1999. See Appendix D-5c for complete collection history, and Appendix E-4a for complete sampling history. Roundtail chub were sampled from Willow Tank Canyon in 1995 (see Appendix E-4d) and from Knight Canyon in 1996 (see Appendix E-4c); both canyons are tributaries of Eagle Creek. Both surveys were conducted close to the confluence with Eagle Creek, so the upstream range of chub in Willow Tank and Knight canyons is unknown. Due to rugged terrain and difficult access, neither canyon was sampled for this project.

Results of Surveys Conducted for this Project:

Eagle Creek was not sampled for this project because AGFD did not receive access approval to survey streams that flow through Reservation lands.

Population Status:

Unknown. The population found in upper Eagle Creek (in the vicinity of Honeymoon Campground and above) is *G. intermedia*, and in lower reaches of the stream *G. robusta* (Minckley and DeMarais 2000). Current range of population is unknown, but specimens have been regularly sampled throughout the last decade. Nonnative aquatic species are present in the system, posing a threat to the population. Livestock freely range or encroach in portions of the riparian corridors in upper Eagle Creek, potentially degrading aquatic habitats. Eagle Creek flows along the eastern border of the San Carlos Indian Reservation and despite contacting the Tribe, access was not given to survey waters on Tribal lands.

San Carlos River

Site Description:

The San Carlos River is a tributary to the Gila River, now flowing into San Carlos Reservoir, an impoundment on the Gila River formed after the closing of Coolidge Dam in 1928. Drainage of the San Carlos River encompasses over 2,657 km² (1,026 mi²), with elevations in the drainage ranging from approximately 1,768 m (5,800 ft) in the Natanes Mountains to 760 m (2,500 ft) at San Carlos Reservoir.

Land Ownership:

Land Ownership within a 1.6 km (1.0 mi) buffer along the San Carlos River is comprised of 100% San Carlos Indian Reservation lands.

Land and Water Uses:

Land and water uses along the San Carlos River include agriculture, livestock grazing, recreation, water diversions for irrigation, and inflow from sewage treatment plant. The lower reach of the San Carlos River is now impounded by San Carlos Reservoir.

Collection History:

Type specimens of *Gila nigra* were collected by H.W. Henshaw from "San Carlos" (MCZ 35963, and NMNH 16972) presumably near Camp San Carlos (established in 1873 and located roughly 1 mile north of the confluence of the San Carlos and Gila rivers [Nearing and Hoff 1995]). Other chub collections from the San Carlos River were made in 1968 and 1983. No survey records for the San Carlos River. See Appendix D-5e for complete collection history.

Results of Surveys Conducted for this Project:

The San Carlos River was not sampled for this project because AGFD did not receive access approval to survey streams that flow through Reservation lands.

Population Status:

Unknown. The chub population in San Carlos River is currently recognized as *G. nigra*. Minckley and DeMarais (2000) reported: "The NMNH syntypes correspond in morphology to recent specimens from the San Carlos River (ASU 4644), excluding *intermedia* from a tributary named Blue River." Based on information provided in Minckley and DeMarais (2000), forms occupying Blue River (tributary to San Carlos River) are *G. intermedia*. Current status of population unknown; sampling was not conducted because access requests were not granted by the Tribe.

Ash Creek

Site Description:

Ash Creek, headwater to the San Carlos River, flows in westerly direction before its confluence with Kidde Canyon (forming the San Carlos River).

Land Ownership:

Land ownership within a 1.6 km (1.0 mi) buffer along Ash Creek is comprised of 100% San Carlos Indian Reservation lands.

Land and Water Uses:

Land and water uses along Ash Creek include agriculture, livestock grazing, and recreation.

Collection History:

J.T. Rothrock collected *Gila nigra* type specimens from Ash Creek (no specific locality information was included) in 1874 (NMNH 16987, NMNH 15991). Although there is no specific locality information associated with the Ash Creek collections and there are at least six Ash Creeks in Arizona, it is most likely that the collections (NMNH 15991, NMNH 16987) were made from Ash Creek, tributary to San Carlos River. Field activities of the Rothrock party were concentrated in eastern and southeastern Arizona during the field season of 1874 in the vicinity of Camp Apache to that of abandoned Camp Crittenden (near present day Patagonia, Santa Cruz County [Yarrow 1875a, Nearing and Hoff 1995]). H.W. Henshaw, the ornithologist attached to Rothrock's party, reported collections of fishes obtained by hook and line from Ash Creek, between Camp Apache and the Gila River, enroute to Camp Grant to the south (Henshaw 1875). Arrival of the party at Camp Grant was July 28 1874, three days following the date of collection of NMNH 15991 from Ash Creek. No survey records were found for Ash Creek. See Appendix D-5a for complete collection history.

Results of Surveys Conducted for this Project:

Ash Creek was not sampled for this project because AGFD did not receive access approval to survey streams that flow through Reservation lands.

Population Status:

Unknown. The collections from 1874 represent the only known collections from Ash Creek. Current status of population unknown; sampling was not conducted because access requests were not granted by the Tribe.

Lower Gila River

Site Description:

The lower Gila River drains an area of approximately 116,550 km² (45,000 mi²). The river once flowed through southern Arizona in a westerly direction until its confluence with the Colorado River near Yuma. Currently, flows in the lower Gila River are controlled through releases from Coolidge Dam, although seepage, springs, and the San Pedro River often help maintain perennial water between Coolidge Dam and Ashurst-Hayden Dam. Except under extreme flood conditions, all flow remaining in the Gila River is diverted at the Ashurst-Hayden Dam into a system of canals and reservoirs, supplying water for municipal and agricultural purposes to a number of small central Arizona communities. Near Gila Bend, Arizona, Painted Rock Reservoir serves as

flood control storage for floodwaters entering the Gila River from the Hassayampa, Agua Fria, and Salt rivers.

Land Ownership:

Land ownership within a 1.6 km (1.0 mi) buffer along the lower Gila River is comprised of private (41%), BLM (23%), Gila River Indian Reservation (18%), ASLD (7%), Bureau of Reclamation (5%), San Carlos Indian Reservation (3%), AGFD (1%), regional or state parks (<1%), United States Military (<1%), Hohokam-Pima National Monument (<1%), Gila Bend Indian Reservation (<1%), and Fort Yuma Indian Reservation (<1%) lands.

Land and Water Uses:

Land and water uses along the lower Gila River include groundwater pumping, livestock grazing, agriculture, irrigation, municipal and domestic water supplies, mining, rural and urban development, industrial development, wildlife management, recreation, and municipal and agricultural water returns.

Collection History:

The earliest dated collection of roundtail chubs from the lower Gila River was made in 1929 below Gillespie Dam, roughly 32 km north of Gila Bend, Arizona (NMNH 094268). A collection that presumably occurred earlier (date unknown) was made by E.A. Mearns at Gila, Arizona (NMNH 075985). The most recent collection of chubs from the lower Gila River was made in 1943 by J.R. Simon below Winkelman (UMMZ 146666). See Appendix D-6c for complete collection history, and Appendix E-5b for complete sampling history.

Results of Surveys Conducted for this Project:

The lower Gila River was not surveyed for this project because the roundtail chub is extirpated from this river.

Population Status:

Extirpated. Lack of aquatic habitat over most of the reach and a diversity of nonnative species in habitats that do exist, preclude the occurrence of chubs in the lower Gila River. Annual surveys of the Gila River conducted since 1995 from the confluence of the San Pedro River to Ashurst-Hayden Dam have failed to detect any roundtail chubs (R. Clarkson, pers. comm.). The "Tres Rios" project, a cooperative plan between the City of Phoenix, Army Corps of Engineers, Bureau of Reclamation, the USFWS, AGFD, and other groups, is a project dedicated to restoring riparian habitats in the area near the confluence of the Gila and Salt rivers. Habitat may become suitable for native fish reintroductions in the future.

San Pedro River

Site Description:

The San Pedro River basin encompasses roughly 11,616 km², with 1,803 km² of the upper drainage in the state of Sonora, Mexico, and 9,813 km² in Arizona (USDA 1977). The highest

Arizona Game and Fish Department	January 2002
NGTR 186: Roundtail Chub Status Survey of the Lower Colorado River Basin	Page 46

point in the basin occurs on Mt. Graham in the Pinaleno Mountains, at 3,265 m elevation. Though normally intermittent over much of its reach, the channel of the San Pedro extends north approximately 240 km from near Cananea, Sonora, to its confluence with the Gila River near Winkelman, Arizona (Minckley 1985). Indications are that perennial and continuous surface flows remained in the San Pedro as recently as the end of the 19th century (Minckley and Meffe 1987). Prior to the 20th century, chubs likely occupied extensive reaches of the river from near its headwaters to its confluence with the Gila River. Around 1890, a change in hydrological conditions along major watercourses in southern Arizona occurred, initiating a period of severe downcutting in river channels, and major impacts to local water tables, riparian habitats and biological communities along the San Pedro River (Minckley and Meffe 1987).

Land Ownership:

Land ownership within a 1.6 km (1.0 mi) buffer along the San Pedro River (the United States portion) is comprised of private (44%), ASLD (30%), BLM (25%), Ft. Huachuca (<1%), and Bureau of Reclamation (<1%) lands, and other Indian allotments (<1%).

Land and Water Uses:

Land and water uses along the San Pedro River include groundwater pumping, livestock grazing, agriculture, irrigation, municipal and domestic water supplies, mining, industry, rural and urban development, wildlife management, and recreation.

Collection History:

Type specimens of *Gila grahami* (Baird and Girard 1854) were collected from the San Pedro River by J.H. Clark in 1840 and 1851; however, R.R. Miller and W.L. Minckley reidentified those syntypes as synonymous with *G. robusta* (Minckley and DeMarais 2000). The most recent roundtail chub collection from the San Pedro was made in 1931 by B. Campbell from near Tombstone (NMNH 130207). Miller (1961) reported roundtail chub sampled in 1846 and 1904 from the San Pedro River between Benson and Fairbanks. See Appendix D-6d for complete collection history, and Appendix E-5c for complete sampling history.

Specimens collected from Babocomari Creek (tributary to San Pedro River) in 1950 (UMMZ 162696; Appendix D-6b) were originally identified as *G. robusta intermedia*, but approaching *G. r. robusta*, and may prove to be *G. nigra*. Other populations found within the Babocomari Creek drainage (O'Donnell Canyon, and T-4 Spring on Babocomari Ranch) are recognized as *Gila intermedia* (Weedman et al. 1996).

Results of Surveys Conducted for this Project:

The San Pedro River was not surveyed for this project because the roundtail chub is extirpated from this river.

Population Status:

Extirpated. The last reported collection of roundtail chubs from the San Pedro River was in 1931, near Tombstone. Growth and development by nearby communities, municipalities, and

Arizona Game and Fish Department	January 2002
NGTR 186: Roundtail Chub Status Survey of the Lower Colorado River Basin	Page 47

industry can be expected to continue, placing additional demands on seriously limited water supplies. Pollution in the form of untreated sewage transported during flooding from Naco, Mexico, and acidified flows originating from mining operations in Cananea, Mexico have been documented in the past. The impacts to downstream riparian communities were severe and have the potential to occur again.

Aravaipa Creek

Site Description:

Described by Minckley (1985) as one of the most pristine native fish habitats remaining in Arizona, Aravaipa Creek is a perennial tributary of the San Pedro River, whose headwater reaches drain portions of the Pinaleno, Galiuro, and Santa Teresa mountains. The stream travels approximately 75 km from its headwaters near Klondyke, Graham County, Arizona, to its confluence with the San Pedro River, approximately 9 km south of Dudleyville, Pinal County, Arizona. Aravaipa Creek is one of the last streams in Arizona to maintain a relatively intact community of native fishes (seven native species), of which two are federally listed as threatened (spikedace, *Meda fulgida*; and loach minnow, *Tiaroga cobitis*). The central canyon of the creek is protected within the confines of the Aravaipa Canyon Wilderness Area (managed by BLM). The Nature Conservancy has established reserves on portions of land both upstream and downstream of the Wilderness Area.

Land Ownership:

Land ownership within a 1.6 km (1.0 mi) buffer along Aravaipa Creek is comprised of BLM (52%), private (27%), and ASLD (21%) lands, as well as unidentified Indian allotments (1%).

Land and Water Uses:

Land and water uses along Aravaipa Creek include groundwater pumping, water diversions, livestock grazing, mining, limited rural development, road maintenance, and recreation.

Collection History:

The earliest identified roundtail chub collections from Aravaipa Creek were made in 1943 by S. Hendrickson (UMMZ 141721, UA 95-87). The most recent collection of roundtail chubs from Aravaipa Creek was made in 1992 by A. Anderson (ASU 15985). This is recognized as one of the most intensely monitored streams in Arizona, see Appendix D-6a for complete collection history, and Appendix E-5a for complete sampling history.

Roundtail chubs have been collected from Turkey Creek, tributary to Aravaipa Creek (ASU 16136, ASU 16139), but the collections were made near the confluence with Aravaipa Creek and probably represent a population supported from Aravaipa Creek.

Results of Surveys Conducted for this Project:

Aravaipa Creek was not surveyed for this project because information gathered was recent enough (AGFD NFDB 2000) to determine population status.

Population Status:

Stable – Threatened. One of the most systematically monitored streams in Arizona waters, roundtail chubs appear to be maintaining a stable population with limited recruitment; however, recent reinvasion by red shiner places roundtail and other native fishes in the system under threat. A fish barrier on lower Aravaipa Creek was completed in 2001, constructed to prevent non-native species from entering Aravaipa Creek from the San Pedro River.

Aravaipa Creek should be monitored quarterly above, below, and in-between the fish barriers to determine effectiveness of the barriers in preventing nonnative species from entering the Aravaipa Creek from the San Pedro River.

Salt River and Tributaries

Salt River

Site Description:

The Salt River is formed by the confluence of the Black and White rivers at the boundary of the Fort Apache and San Carlos Apache reservations. It flows in a southwesterly direction to its confluence with the Gila River, near the city of Avondale, Arizona. Major tributaries to the Salt River include the Black and White rivers, Carrizo, Cibecue, Canyon, Cherry, Coon, Salome and Tonto creeks, and the Verde River. Drainage area for the Salt River basin encompasses approximately 35,480 km². Lentic conditions prevail in the reach from upper Roosevelt Lake to Stewart Mountain Dam on Saguaro Lake, about 64 km downstream. Below Stewart Mountain Dam, the Salt River flows again for several miles, receiving regulated input from the Verde River. At Granite Reef Dam, all flows from the Salt and Verde rivers are diverted into two canals, supplying water to the Phoenix metropolitan area for agricultural, industrial and domestic consumption, as well as numerous urban lakes. The Salt River is generally dry from below Granite Reef Dam to the confluence with the Gila River, except following extreme flooding.

Land Ownership:

Land ownership within a 1.6 km (1.0 mi) buffer along the Salt River is comprised of Tonto National Forest (52%), Fort Apache Indian Reservation (30%), San Carlos Apache Indian Reservation (16%), Salt River Indian Reservation (1%), and private (<1%) lands.

Land and Water Uses:

Land and water uses along Salt River include, urban and industrial development, mining, agriculture, recreation, surface water impoundments, diversions, and groundwater pumping for agricultural and domestic irrigation, municipal and domestic water supplies, wildlife management, and recreation.

Collection History:

The earliest identified collection of roundtail chubs from the Salt River were made in 1890 by G. Scofield at Tempe, Maricopa County, Arizona (NMNH 048120). The most recent collection of

Arizona Game and Fish Department	January 2002
NGTR 186: Roundtail Chub Status Survey of the Lower Colorado River Basin	Page 49

roundtail chubs from the Salt River was made in 1996 by T. Gray at Gleason Flat (ASU 16719). Other collections of roundtail chubs from the Salt River were made in 1904, 1926, 1934, 1937, 1950, 1958, 1959, 1964–1967, 1969, 1972, 1974, 1976, 1977, 1979, 1980, 1982, 1984, 1985, and 1989. Surveys were roundtail chubs were sampled from the Salt River were conducted in 1890, 1935, 1943, 1981, 1983–1986, 1988, 1989, 1993, 1994, 1996, 1997, 1999, and 2000. Surveys conducted by Madsen (1935a) indicated "bonytails" (= roundtail chubs) were abundant and in good condition throughout a 5 mile reach of the Salt River above Roosevelt Lake. During surveys in the lower Salt River (below Stewart Mountain Dam) roundtail chubs have been found as recently as 2000, although no roundtail chubs have been sampled from the upper Salt River since 1997. See Appendixes D-7p (lower Salt River) and D-7q (upper Salt River) for complete collection history. See Appendixes E-6s (lower Salt River) and E-6t (upper Salt River) for complete sampling history.

Roundtail chubs appear to regularly enter canal systems through the Granite Reef Dam diversion, occasionally gaining access to urban lakes in the Phoenix metropolitan area. Collections of roundtail chubs were found for a number of canals and are provided in Appendix D-9a. Sampling records of roundtail chubs found in canals are provided in Appendix E-8a. Urban lake collection records are provided in Appendix D-9b and sampling records in Appendix E-8b.

One survey record from Coon Creek (tributary to the Salt River) was found, described as "Coon Creek, above Salt River" (Appendix E-6i). In spring 2001, upper and lower Coon Creek were sampled, but no roundtail were found. Chub habitat in Coon Creek was marginal, consisting mainly of shallow runs, and it is likely that the sample occurred at the confluence with the Salt River.

Results of Surveys Conducted for this Project:

The Salt River was not surveyed for this project because information was recent enough (Jahrke and Clark 1999, Bryan and Robinson 2000) to determine population status.

Population Status:

Unstable – Threatened (Unknown). Surveys in the Salt River during the past decade show that roundtail chubs in the upper Salt River (above Roosevelt Lake) have become very rare, and may be extirpated in that reach (Creef and Clarkson 1993, Jahrke and Clark 1999). Data indicates that piscivorous flathead catfish (*Pylodictis olivaris*) and channel catfish (*Ictalurus punctatus*) comprise a predominant portion of the ichthyofaunal assemblage. Continued presence of flathead catfish in the upper Salt River will likely preclude the reestablishment of roundtail chubs in the system. The entire population of flathead catfish in the upper Salt River and Roosevelt Lake reportedly originated from a stocking above the Highway 288 bridge in the early 1970s by the Arizona Game and Fish Department (Jahrke and Clark 1999). In the upper Salt River between Horseshoe Bend and the 288 Highway bridge, sampling through 1999 found flathead catfish comprised 80% of all fish sampled. In a recent study on the lower Salt River, Bryan and Robinson (2000) observed a large number of roundtail chubs in main channel pools when low flows prevailed. With increased flows roundtail chubs appeared to move out of these habitats,

Arizona Game and Fish Department	January 2002
NGTR 186: Roundtail Chub Status Survey of the Lower Colorado River Basin	Page 50

and subsequent sampling efforts to capture chubs in this reach were unsuccessful. Bryan and Robinson (2000) speculated that with increased flows and lowered water temperatures, roundtails may have moved into warmer waters of the Verde River to spawn. Chub population status in portions of the Salt River that flows through the Fort Apache and San Carlos Apache reservation lands is unknown. Sampling did not occur on the reservations because access requests were not granted by the Tribes.

White River

Site Description:

The White River, a tributary to the Salt River, arises in the White Mountains of eastern Arizona and is formed by the confluence of the North Fork White River and the East Fork White River. Area of the White River drainage basin encompasses roughly 1650 km².

Land Ownership:

Land ownership within a 1.6 km (1.0 mi) buffer along the White River (including the North Fork and East Fork) is comprised of Fort Apache Indian Reservation (99%) and San Carlos Apache Indian Reservation (1%) lands, although the White River lies completely within the Fort Apache Indian Reservation (only a portion of the buffer falls within the San Carlos Apache Indian Reservation).

Land and Water Uses:

Fort Apache Indian Reservation lands are used for recreation, livestock grazing, agriculture, mining, timber production, fisheries and wildlife management, localized municipal, and urban and residential development.

Collection History:

The earliest identified collection of roundtail chub from the White River was made in 1874 by J.M. Rutter (NMNH 017078). The most recent collection of roundtail chub from the White River was made in 1985 by W.G. Kepner (ASU 11237). Other roundtail chub collections from the White River were made in 1950, 1954, 1966, and 1967. Surveys for loach minnow during 1988 (Western Technology and Engineering, Inc. 1988) sampled roundtail chub in the White River below the confluence of the North Fork White and the East Fork White rivers. Roundtail chubs represented 3% of all fish collected from White River during surveys (WESTECH 1988); however, sampling effort was concentrated on riffle habitat, which is not primary habitat for roundtail chub. See Appendix D-7t for complete collection history, and Appendix E-6x for complete sampling history.

Results of Surveys Conducted for this Project:

The White River was not sampled for this project because AGFD did not receive access approval to survey streams that flow through Reservation lands.

Population Status:

Unknown. Current status of the population is unknown. Surveys did not occur because access requests were not granted by the Tribe.

Black River

Site Description:

The Black River, a tributary of the Salt River, is formed by the confluence of the East Fork Black and the West Fork Black rivers. Area of the Black River drainage encompasses 3,243 km² (1,252 mi²). Headwaters of the East and West forks of the Black River arise primarily in the White Mountains of east-central Arizona on U.S. Forest Service (Apache-Sitgreaves National Forest) and Fort Apache Indian Reservation lands, draining the south and southeast portions of Mt. Baldy in the White Mountains. Additional tributaries of Black River arise on lands of the Fort Apache Indian Reservation, traversing Tribal lands to flow into Black River.

Land Ownership:

Land ownership within a 1.6 km (1.0 mi) buffer along the Black River (including the East Fork Black and West Fork Black rivers) is comprised of Apache-Sitgreaves National Forest (38%), San Carlos Apache Indian Reservation (31%), Fort Apache Indian Reservation (31%), private (<1%), and AGFD (<1%) lands.

Land and Water Uses:

Land and water uses along the Black River include livestock production, timber production, mining, recreation, and water diversion for municipal, agricultural, and mining purposes. Water is diverted by Phelps-Dodge Corporation from the Black River roughly 0.8 km below Freezeout Creek and pumped into an adjacent drainage (Willow Creek, tributary to Eagle Creek). The diverted water is used for mining, ore processing, and domestic consumption in the vicinity of Morenci.

Collection History:

The earliest identified collection of roundtail chubs from the Black River was made in 1935 by M.A. Gee, in the East Fork Black River at Buffalo Crossing (UMMZ 110438). The most recent collections of roundtail chubs in the Black River were made in 1977 by W.G. Kepner, 0.5 miles above the Fort Apache Indian Reservation boundary (ASU 7459, ASU 7557). Additional collections of roundtail chub from the Black River were made in 1936, 1937, and 1964–1968. Surveys where roundtail chubs were sampled from the Black River were conducted in 1937, 1993, 1996, 1997, and 2000. Marsh (1997b) initiated a general fisheries survey of the Black River on lands administered by the U.S. Forest Service. Discovery of loach minnow during this survey redirected efforts towards specific habitats preferred by loach minnow (mainly riffles) in an attempt to determine the extent of loach minnow distribution within the drainage. Surveys determined roundtail to be locally abundant between Forest Service Road (FR) 25 and the Fort Apache Indian Reservation boundary (Marsh 1997b). Although roundtail have also been previously recorded from the Three Forks area of the Black River, surveys in the vicinity of

Three Forks during the 1996 survey failed to detect the presence of chubs. Chubs were caught by hook and line in 2000 from the Black River at the confluence with Beaver Creek, near the Fort Apache Indian Reservation boundary (M. Lopez, pers. comm.). See Appendix D-7a for complete collection history, and Appendix E-6a for complete sampling history.

Results of Surveys Conducted for this Project:

The Black River was not sampled for this project because AGFD did not receive access approval to survey streams that flow through Reservation lands.

Population Status:

Unknown. Although Marsh (1997b) sampled chubs in the vicinity of FR 25 and the Fort Apache Indian Reservation boundary, distribution may be limited. Minckley (1973) reported suppression of reproductive success by roundtail chubs in Black River following a population explosion by smallmouth bass (*Micropterus dolomieu*). Current status of the population is unknown. Surveys did not occur on the Reservation because access requests were not granted by the Tribe.

Carrizo Creek

Site Description:

Tributary to the Salt River, Carrizo Creek flows in a southeasterly and southerly direction, entering Salt River roughly 15 km below the confluence of the Black and White rivers. Carrizo Creek has two major tributaries, Corduroy and Cedar creeks. The drainage is bounded to the north by the Mogollon Rim, and to the east by the White River drainage.

Land Ownership:

Land ownership within a 1.6 km (1.0 mi) buffer along Carrizo Creek is comprised of Fort Apache Indian Reservation (98%) and San Carlos Apache Indian Reservation (2%) lands.

Land and Water Uses:

Fort Apache Indian Reservation lands are used for recreation, livestock grazing, agriculture, mining, timber production, fisheries and wildlife management, localized municipal, and urban and residential development.

Collection History:

The earliest identified collection of roundtail chubs from Carrizo Creek was made in 1950 by R.R. Miller and H.E. Winn at the U.S. (Highway) 60 crossing (UMMZ 162773). The most recent collection of roundtail chubs from Carrizo Creek was made in 1986 by J. Brooks, also at the U.S. 60 crossing (ASU 11967). Additional roundtail chub collections from Carrizo Creek were made in 1965–1967, 1973, 1974, and 1985. Surveys where roundtail chubs were sampled from Carrizo Creek were conducted in 1984, 1985, and 1987. See Appendix D-7d for complete collection history, and Appendix E-6e for complete sampling history.

Arizona Game and Fish DepartmentJanuary 2002NGTR 186: Roundtail Chub Status Survey of the Lower Colorado River BasinPage 53

Results of Surveys Conducted for this Project:

Carrizo Creek was not sampled for this project because AGFD did not receive access approval to survey streams that flow through Reservation lands.

Population Status:

Unknown. Current status of the population is unknown. Surveys did not occur because access requests were not granted by the Tribe.

Corduroy Creek

Site Description:

Corduroy Creek, a tributary of Carrizo Creek, flows west-southwest through the Fort Apache Indian Reservation before its confluence with Carrizo Creek.

Land Ownership:

Land ownership within a 1.6 km (1.0 mi) buffer along Corduroy Creek is comprised of 100% Fort Apache Indian Reservation lands.

Land and Water Uses:

Fort Apache Indian Reservation lands are used for recreation, livestock grazing, agriculture, mining, timber production, fisheries and wildlife management, localized municipal, and urban and residential development.

Collection History:

The earliest identified collection of roundtail chubs from Corduroy Creek was made in 1965 by G. Kobetich near the inflow of Big Spring (MSB 2691). The only other collection of roundtail chubs from Corduroy Creek was made in 1966 by W. Barber at the Highway 60 crossing (ASU 2459). The only survey where roundtail chubs were sampled from Corduroy Creek was conducted in 1991, and roundtail chubs were abundant at all 6 sampling stations (P. Marsh, pers. comm.). See Appendix D-7h for complete collection history, and Appendix E-6j for complete sampling history.

Results of Surveys Conducted for this Project:

Corduroy Creek was not sampled for this project because AGFD did not receive access approval to survey streams that flow through Reservation lands.

Population Status:

Unknown. Current status of the population is unknown. Surveys did not occur because access requests were not granted by the Tribe.

Cedar Creek

Site Description:

Cedar Creek, a tributary of Carrizo Creek, flows in a southwesterly direction through the Fort Apache Indian Reservation before its confluence with Carrizo Creek, approximately 2.5 km above Carrizo Creek's confluence with the Salt River.

Land Ownership:

Land ownership within a 1.6 km (1.0 mi) buffer along Cedar Creek is comprised of 100% Fort Apache Indian Reservation lands.

Land and Water Uses:

Fort Apache Indian Reservation lands are used for recreation, livestock grazing, agriculture, mining, timber production, fisheries and wildlife management, localized municipal, and urban and residential development.

Collection History:

The only identified collection of roundtail chubs from Cedar Creek was made in 1986 by J. Brooks at the road 14 crossing (ASU 11974, Appendix D-7e). The only survey where roundtail chubs were sampled from Cedar Creek were conducted in 1987 by AGFD at the road 14 and road 18 crossings (Appendix E-6f).

Results of Surveys Conducted for this Project:

Cedar Creek was not sampled for this project because AGFD did not receive access approval to survey streams that flow through Reservation lands.

Population Status:

Unknown. Current status of the population is unknown. Surveys did not occur because access requests were not granted by the Tribe.

Cibecue Creek

Site Description:

Cibecue Creek, a tributary to the Salt River, enters the Salt River between Carrizo and Canyon creeks. The Cibecue Creek drainage is bounded to the north by the Mogollon Rim and to the west by the Canyon Creek drainage.

Land Ownership:

Land ownership within a 1.6 km (1.0 mi) buffer along Cibecue Creek is comprised of Fort Apache Indian Reservation (99%) and Tonto National Forest (1%) lands.

Land and Water Uses:

Fort Apache Indian Reservation lands are used for recreation, livestock grazing, agriculture, mining, timber production, fisheries and wildlife management, localized municipal, and urban and residential development.

Collection History:

The earliest identified collection of roundtail chubs from Cibecue Creek was made in 1950 by R.R. Miller and H.E. Winn at the confluence with Salt River (UMMZ 162777). The most recent collections of roundtail chubs from Cibecue Creek were made in 1967 by J. Rinne (ASU 3127, ASU 3152). Other collections of roundtail chubs from Cibecue Creek were made in 1964–1966. See Appendix D-7g for complete collection history. No roundtail chub sampling records for Cibecue Creek were found.

One collection of roundtail chub from Salt Creek Draw (tributary to the Salt River) was found from 1967 (ASU 3165). This is the only known chub collection from Salt Creek Draw, but the township, range, and section description indicates the collection may have been made from an unnamed tributary to Cibecue Creek (Appendix D-70).

Results of Surveys Conducted for this Project:

Cibecue Creek was not sampled for this project because AGFD did not receive access approval to survey streams that flow through Reservation lands.

Population Status:

Unknown. Current status of the population is unknown. Surveys did not occur because access requests were not granted by the Tribe.

Canyon Creek

Site Description:

Canyon Creek, a tributary to the Salt River, flows in a southerly direction from the Mogollon Rim on the Tonto National Forest, entering lands belonging to the White Mountain Apache Tribe just east of the Gila/Navajo County border. Major tributaries include Ellison, Oak, and Willow creeks.

Land Ownership:

Land ownership within a 1.6 km (1.0 mi) buffer along Canyon Creek is comprised of Fort Apache Indian Reservation (85%), Tonto National Forest (13%), Apache-Sitgreaves National Forest (2%), and private (<1%) lands.

Land and Water Uses:

National Forest lands are used for recreation, cattle grazing, logging mining, and fuelwood cutting. Fort Apache Indian Reservation lands are used for recreation, livestock grazing, agriculture, mining, timber production, fisheries, and wildlife management. AGFD operates a

Arizona Game and Fish Department	January 2002
NGTR 186: Roundtail Chub Status Survey of the Lower Colorado River Basin	Page 56

fish hatchery on upper Canyon Creek, mainly producing rainbow trout. The upper reaches of Canyon Creek are managed as a blue-ribbon trout fishery.

Collection History:

The only identified collection of roundtail chubs from Canyon Creek was made in 1967 by J. Rinne 18 miles NNW of Seneca (ASU 3168, Appendix D-7c). Surveys where roundtail chubs were sampled from Canyon Creek were conducted in 1987 and 1988 (Appendix E-6d). All of the identified collection and sampling records took place on the Fort Apache Indian Reservation.

Results of Surveys Conducted for this Project:

Canyon Creek was not sampled for this project because AGFD did not receive access approval to survey streams that flow through Reservation lands.

Population Status:

Unknown. Current status of the population is unknown. Surveys did not occur because access requests were not granted by the Tribe. No roundtail chub records were found for portions of the stream not on White Mountain Apache tribal lands.

Cherry Creek

Site Description:

Cherry Creek, a tributary to the Salt River, drains the eastern slopes of the Sierra Anchas, and is bounded to the north by the Naegelin Rim, northwest of Young, Gila County, Arizona. Major tributaries to Cherry Creek include Crouch, Walnut, and P B creeks.

Land Ownership:

Land ownership within a 1.6 km (1.0 mi) buffer along Cherry Creek is comprised of Tonto National Forest (99%) and private (1%) lands.

Land and Water Uses:

National Forest lands are used for recreation, cattle grazing, logging and fuelwood cutting. Land and water uses along Cherry Creek include mining, groundwater pumping, water diversions, recreation, localized and dispersed rural development, and limited agriculture.

Collection History:

The earliest identified collection of roundtail chubs from Cherry Creek was made in 1950 by R.R. Miller and H.E. Winn (UMMZ 162794). The most recent collection of roundtail chubs from Cherry Creek was made in 1993 by D. Hendrickson above Ellison Ranch (ASU 15973). Other collections of roundtail chubs from Cherry Creek were made in 1965, 1967, 1980, 1981, 1983, and 1988. Surveys where roundtail chubs were sampled from Cherry Creek were conducted during 1987, 1988, 1990, 1993 - 1995, and 1998. See Appendix D-7f for complete collection history, and Appendix E-6g for complete sampling history.

Arizona Game and Fish Department	January 2002
NGTR 186: Roundtail Chub Status Survey of the Lower Colorado River Basin	Page 57

Results of Surveys Conducted for this Project:

Cherry Creek was not surveyed for this project because information gathered was recent enough (AGFD NFDB 1995, 1998) to determine population status.

Population Status:

Stable – Threatened. Surveys conducted between 1990-95 indicate chubs still occur throughout much of Cherry Creek. Eight nonnative fish species were sampled in the 1990s (unpublished AGFD data), including predatory flathead catfish, yellow bullhead, smallmouth bass, channel catfish, green sunfish, and red shiner. Nonnative crayfish have removed much of the instream vegetation in the area at and below Horse Camp (A. Clark, pers. comm.). Private lands in the immediate vicinity of Young continue to develop, and water demands in the area can be expected to increase.

Ash Creek, a tributary of the Salt River downstream of Cherry Creek, has been identified as a suitable location for native fish to be stocked (D. Weedman, pers. comm.); roundtail chubs and other native fish should be translocated from Cherry Creek to Ash Creek.

Salome Creek

Site Description:

Salome Creek, a tributary to the Salt River, rises on the western slopes of the Sierra Ancha, roughly 21 km SSW of Young, Gila County, Arizona. Salome Creek flows in a southerly direction for nearly 30 km, where it enters Roosevelt Lake. In dry years surface flow in the lower reaches may be intermittent or entirely dry. Extensive reaches of the stream are canyon-bound and in the Salome Wilderness, making access difficult throughout much of the stream.

Land Ownership:

Land ownership within a 1.6 km (1.0 mi) buffer along Salome Creek is comprised of Tonto National Forest (99%) and private (1%) lands.

Land and Water Uses:

National Forest lands are used for recreation, cattle grazing, logging and fuelwood cutting. Signs of cattle grazing were apparent above the reach sampled on upper Salome, but impacts appeared moderate. Cattle sign was also present at lower Salome Creek, but all sign appeared old. Accessing Salome Creek is difficult; extensive reaches of the stream are canyon-bound, resulting in low recreational use.

Collection History:

No collections of chubs were found during the search of museum records. Surveys where roundtail chubs were sampled from Salome Creek were conducted in 1979 and 1997 (Appendix E-6r). Cooper (1979) reported collecting chubs during a general species survey on June 27, 1979, but final disposition of the specimens is unknown. The locality sampled was reported as "an area below the falls, which is approximately 3 miles north of Roosevelt Lake", and described as "...

Arizona Game and Fish Department	January 2002
NGTR 186: Roundtail Chub Status Survey of the Lower Colorado River Basin	Page 58

deep pools (up to 30 feet), to fast flowing, shallow rocky areas". Duncan (1997b) accessed the portion of the stream known as "The Jug", to perform a Spot Check Survey using fishing gear. A ten meter barrier fall exists at the location where accessed, with roundtail chub, rainbow trout (*Oncorhynchus mykiss*), an unidentified sucker occurring below the fall, and only green sunfish found above the falls. Edwards (1973) collected brown trout (*Salmo trutta*) from upper Salome Creek and noted that the population had diminished following a flood in 1970.

Results of Surveys Conducted for this Project:

Roundtail chubs were not found in the upper reaches of Salome Creek during sampling in June 2000, but specimens were obtained in the lower drainage. Access was gained to the upper stream via Indian Camp Canyon. There was no surface flow in the streambed of Indian Camp Canyon for several hundred meters below the road from which access was gained. There were a number of potholes in the bedrock of the channel that held water, and green sunfish were present in several of them. Natural downstream barriers (over 2 m high) suggest the origin of the fish in this portion of Indian Camp Canyon is likely from upstream sources. Green sunfish were abundant throughout the upper reach of Salome Creek. An unidentified species of salmonid was also present, but was rare and not successfully sampled. Edwards (1973) collected brown trout in upper Salome Creek, documenting the occurrence of a salmonid in upper Salome Creek. Edwards (1973) noted that prior to a flood in 1970, upper Salome Creek supported a large population of brown trout. Based on previous occurrence in the system it is likely that the salmonids seen during the 2000 surveys were brown trout. In the lower reach of Salome Creek the stream was accessed from A-Cross Road. Most of the lower channel south of Dutch Woman Butte was dry. Large pools of fresh water were found in canyon narrows adjacent to Dutch Woman Butte from which roundtail were collected (ASU 18304). Green sunfish were abundant, with yellow bullhead collected as well, but appearing uncommon.

Population Status:

Unstable – Threatened. The chub population in Salome Creek has been identified as *G. robusta* (P. Unmack, pers. comm.). The roundtail chub population in the Salome Creek is very localized in distribution due to the rarity of suitable habitat. Impacts of grazing within the drainage, although not recent, appeared moderate during summer of 2000.

Tonto Creek

Site Description:

Tonto Creek, formerly a tributary to Salt River, but now when surface flows are present in lower reaches of the stream, Tonto Creek flows into Roosevelt Lake. The basin encompasses roughly 2,473 km². Headwaters of Tonto Creek originate at the base of the Mogollon Rim in northern and western Gila County, at an approximate elevation of 2,072 m. It flows south approximately 80 km into the western arm of Roosevelt Lake at approximately 650 m elevation. Tonto Creek is perennial throughout much of its upper reach, becoming seasonally intermittent below Gun Creek, at which point the stream channel enters a broad alluvial basin, becoming shallow, wide

and braided. Tonto Creek has numerous tributary streams. During dry periods, surface flow may be absent in lower reaches of many of the tributaries.

Land Ownership:

Land ownership within a 1.6 km (1.0 mi) buffer along Tonto Creek is comprised of Tonto National Forest (93%), private (6%), Coconino National Forest (<1%), and Apache-Sitgreaves National Forest (<1%) lands.

Land and Water Uses:

Land and water uses along Tonto Creek include timber production, livestock grazing, in-channel sand and gravel mining, groundwater pumping, irrigation, urban and rural development, and dispersed and locally intense recreation, in-channel use by off-road vehicles. Groundwater discharge, evapotranspiration, and groundwater pumping from wells regularly lower water level in the alluvium to below streambed levels during part of the year (Abarca and Weedman 1993). The upper portions of Tonto Creek are managed as a put-and-take trout stream. National Forest lands are used for recreation, cattle grazing, logging, and fuelwood cutting. AGFD operates a fish hatchery on upper Tonto Creek, producing mainly rainbow trout.

Collection History:

The earliest identified collection of chubs from Tonto Creek was made in 1926 by C.L. Hubbs midway between Roosevelt Dam and Payson (UMMZ 094880). The most recent collection of chubs from Tonto Creek was made in 1992 by D.A. Hendrickson at Hells Gate, near the confluence with Haigler Creek (ASU 15989). Additional collections of chubs were made in 1936, 1937, 1950, 1967, 1970, 1979, 1983, 1987, and 1991. Surveys where chubs were sampled from Tonto Creek were conducted in 1935, 1987, 1988, 1991, 1992, and 1995. Madsen (1935a) surveyed approximately 49 miles of Tonto Creek on the Tonto National Forest, reporting "bonytails" (= headwater chubs) as occurring throughout the survey reach, abundant and in excellent condition. Abarca and Weedman (1993) found a fish community predominated by native species, however headwater chubs comprised less than 1% of the total fish captured in the survey. In 1993, headwater chubs were locally common in Tonto Creek at the confluence of Gun Creek, at 1.5 mi above Gun Creek, at 1.7 mi East of Jakes Corner, and at Hells Gate. See Appendix D-7s for complete collection history, and Appendix E-6w for complete sampling history.

Results of Surveys Conducted for this Project:

Tonto Creek was not surveyed for this project because information gathered was recent enough (Abarca and Weedman 1993) to determine population status.

Population Status:

Unstable – Threatened. Minckley and DeMarais (2000) identified chub populations found in Tonto Creek and its tributaries as *Gila nigra*. Threats to chubs in Tonto Creek include widespread distribution of competitive and predaceous nonnative fishes, water diversions and groundwater pumping, in-channel sand and gravel mining operations, habitat degradation due to

Arizona Game and Fish Department	January 2002
NGTR 186: Roundtail Chub Status Survey of the Lower Colorado River Basin	Page 60

cattle grazing and in-channel vehicular traffic. Distribution of chubs in Tonto Creek currently appears restricted to canyon bound reaches above Gun Creek (Abarca and Weedman 1993). Tonto Creek was dry at the Gun Creek confluence during the summer of 2000. Upper portions of Tonto Creek and some of its tributaries have been managed since the early 1930s as trout sportfisheries, with rainbow trout the predominant species stocked.

Horton Creek

Site Description:

Horton Creek, a tributary to Tonto Creek, begins at Horton Spring below the Mogollon Rim and to the northwest of Promentory Butte. Flow is in a southwesterly direction for approximately 5 km where the creek enters Tonto Creek near the U.S. Forest Service Tonto Creek Campgrounds. Lower portions of Horton Creek are often dry.

Land Ownership:

Land ownership within a 1.6 km (1.0 mi) buffer along Horton Creek is comprised of Tonto National Forest (96%), private (3%), and Apache-Sitgreaves National Forest (1%) lands.

Land and Water Uses:

National Forest lands are used for recreation, cattle grazing, logging, and fuelwood cutting. Recreational use, primarily camping and hiking, in the vicinity of Horton Creek is heavy especially during the summer months. Horton Creek is currently managed as a self-sustaining brown trout fishery.

Collection History:

No collections of chubs from Horton Creek were identified. Madsen (1935a) surveyed approximately 5 km of Horton Creek on the Tonto National Forest, reporting "bonytails" as occurring throughout the survey reach, common and in excellent condition (Appendix E-6n). The "bonytails" reported by Madsen (1935a) were likely *Gila nigra* although no museum specimens were found.

Results of Surveys Conducted for this Project:

Horton Creek was not surveyed for this project because the *Gila* sp. reported by Madsen (1935a) is extirpated from this stream.

Population Status:

Extirpated. Horton Creek is currently managed as a brown trout sportfishery. Other than Madsen (1935a), no survey records or collections reporting chubs in Horton Creek were found.

Christopher Creek

Site Description:

Christopher Creek is tributary to Tonto Creek, with its waters originating below the base of the Mogollon Rim and flowing in a southerly and westerly direction to its confluence with Tonto Creek.

Land Ownership:

Land ownership within a 1.6 km (1.0 mi) buffer along Christopher Creek is comprised of Tonto National Forest (78%), Apache-Sitgreaves National Forest (17%), and private (6%) lands.

Land and Water Uses:

National Forest lands are used for recreation, cattle grazing, logging, and fuelwood cutting. Other land and water uses in the vicinity of Christopher Creek include ground water pumping, localized residential development.

Collection History:

No collections of chubs from Christopher Creek were identified. Madsen (1935a) surveyed approximately 11 km of Christopher Creek on the Tonto National Forest, reporting "bonytails" as occurring throughout the survey reach, abundant and in excellent condition (Appendix E-6h). Madsen (1935a) also surveyed a two-mile reach of Sharp Creek (tributary of Christopher Creek) and reported catching very few "bonytails". No other records for chubs from Christopher or Sharp creeks were found. The "bonytails" reported by Madsen (1935a) were likely *Gila nigra* although no museum specimens were found.

Results of Surveys Conducted for this Project:

Christopher Creek was not surveyed for this project because the *Gila* sp. reported by Madsen (1935a) is extirpated from this stream.

Population Status:

Extirpated. Christopher Creek has been managed as a trout fishery for most of the previous century, and it is unlikely that chubs persist in this system. Crayfish are abundant in and around the recreation areas at Christopher Creek. Educational materials should be displayed at high-use recreation areas around Christopher Creek to educate the public about the negative effects of transporting crayfish to new locations.

Haigler Creek

Site Description:

Haigler Creek, a tributary to Tonto Creek, flows westerly from below the Mogollon Rim to its confluence with Tonto Creek roughly 19 km northwest of Young, Gila County, Arizona. Major tributaries to Haigler Creek include Gordon and Marsh creeks.

Land Ownership:

Land ownership within a 1.6 km (1.0 mi) buffer along Haigler Creek is comprised of Tonto National Forest (98%) and private (2%) lands.

Land and Water Uses:

National Forest lands are used for recreation, cattle grazing, logging, and fuelwood cutting. The lower reach of Haigler Creek flows through the Hellsgate Wilderness Area.

Collection History:

No collections of chubs from Haigler Creek were identified. Madsen (1935a) surveyed approximately 14 km of Haigler Creek on the Tonto National Forest, reporting "bonytails" (likely headwater chubs based on distribution from Minckley and DeMarais [2000]) as abundant throughout the survey reach. Surveys conducted in 1993 sampled chubs in Haigler Creek downstream of the Marsh Creek confluence. See Appendix E-6m for complete sampling history.

Results of Surveys Conducted for this Project:

A single survey conducted during the summer of 2000 found no chubs present in the portion of Haigler Creek sampled; about one mile upstream of the Marsh Creek confluence. The only native species found was speckled dace (*Rhinichthys osculus*), which were rare. Nonnative species collected included rainbow and brown trouts, which were common. Crayfish were abundant throughout the reach sampled. Water was turbid, and silt deposits heavy, which made sampling difficult and may have resulted in an under-representation of species present.

Population Status:

Stable – Threatened. Although no museum collections of chubs exist from Haigler Creek, the population is likely *Gila nigra* based on distribution information provided in Minckley and DeMarais (2000). Surveys conducted in 1993 by AGFD personnel found chubs in Haigler Creek in the vicinity of the Marsh Creek confluence and below. Chubs were caught by hook and line in and around the vicinity of the Gordon Creek confluence during the late 1990s (A. Clark, pers. comm.). Nonnative rainbow trout and brown trout are well established in Haigler Creek. Much of Haigler Creek is protected by the Hellsgate Wilderness Area.

Marsh Creek

Site Description:

Tributary to Haigler Creek, headwaters of Marsh Creek originate along the southwestern slopes of the Naegelin Rim, north of Young, Gila County, Arizona. It flows from its headwaters at an elevation of roughly 2,070 m to its confluence with Haigler Creek, at an elevation of approximately 1,370 m. Marsh Creek enters Haigler Creek roughly 13 km northwest of Young.

Land Ownership:

Land ownership within a 1.6 km (1.0 mi) buffer along Marsh Creek is comprised of Tonto National Forest (98%) and private (2%) lands.

Land and Water Uses:

National Forest lands are used for recreation, cattle grazing, logging, and fuelwood cutting. No sign of recent grazing in the Marsh Creek channel, though recent browsing on young alders was noted. Evidence of heavy grazing was seen above a fence in a side-drainage leading into Marsh Creek.

Collection History:

One collection of chub was identified from Marsh Creek, collected in 1992 (ASU 15989). Madsen (1935a) surveyed approximately 4 miles of Marsh Creek on the Tonto National Forest, reporting "bonytails" (= headwater chub) as occurring throughout the survey reach, abundant and in good condition. Abarca and Weedman (1993) reported five chubs collected as specimens from an unnamed tributary to Marsh Creek, 0.2 mi West of Marsh Creek Ranch, and chubs were abundant throughout pools in the drainage with no other species of fish observed or collected. See Appendix D-7k for complete collection history, and Appendix E-6o for complete sampling history.

Results of Surveys Conducted for this Project:

Headwater chubs were collected in the middle reach of Marsh Creek during surveys conducted in summer of 2000 (ASU 18312) and were abundant in pools, runs, and riffles (109 chub sampled in 1774 shocking seconds). The majority of chubs ranged between 80 and 150 mm. Green sunfish were also abundant, rainbow trout were common, and brown trout were rare. Stream flow was low and drought conditions during 2000 may have served to concentrate fishes in available habitats. No crayfish were found in the area sampled.

Population Status:

Stable – Threatened. The chub population in Marsh Creek is *Gila nigra* (Minckley and DeMarais 2000). Headwater chubs were abundant during surveys in 2000, with several age classes present. The most imminent threat to the headwater chub population in Marsh Creek is the presence of nonnative fish species.

Gordon Creek

Site Description:

Gordon Creek, a tributary to Haigler Creek, flows in a southwesterly direction through the Tonto National Forest, before its confluence approximately 1.6 km downstream of the Marsh/Haigler confluence.

Land Ownership:

Land ownership within a 1.6 km (1.0 mi) buffer along Gordon Creek is comprised of Tonto National Forest (98%) and private (2%) lands.

Land and Water Uses:

National Forest lands are used for recreation, cattle grazing, logging, and fuelwood cutting. Public access to the stream across private property is no longer available, and according to the current residents livestock grazing is no longer practiced on the property. No evidence of recreation or livestock use was observed along the reach sampled.

Collection History:

No collections of chubs were identified from Gordon Creek. Surveys where chubs were sampled from Gordon Creek were conducted in 1993 (Appendix E-6k).

Results of Surveys Conducted for this Project:

Headwater chubs were collected from Gordon Creek during surveys in summer of 2000 (ASU 18307, Appendix D-7i). Water in the stream was turbid with fine silt covering bedrock and boulder substrates. Sampling covered approximately 0.4 km of stream and found 19 chubs (including six juveniles) during 1950 seconds of electroshocking. Water turbidity may have resulted in an under-representation of numbers of individuals per species, or number of species present. Longfin dace were also present but appeared rare. No other fishes were sampled, but according to locals brown trout occur further up the drainage. No algal growth was present on substrates and crayfish were abundant throughout. Riparian vegetation appeared in good condition and stream banks appeared stable.

Population Status:

Stable – Threatened. The chub population in Gordon Creek is *Gila nigra* (Minckley and DeMarais 2000). The most imminent threat to the headwater chub population in Gordon Creek is the abundance of nonnative crayfish.

Spring Creek

Site Description:

Spring Creek, a tributary to Tonto Creek, flows in a northwesterly direction to its confluence with Tonto Creek roughly 22 km northwest of Young, Gila County, Arizona, in the Hellsgate Wilderness. Spring Creek and its tributaries drain the northwestern slopes of the Sierra Anchas.

Land Ownership:

Land ownership within a 1.6 km (1.0 mi) buffer along Spring Creek is comprised of Tonto National Forest (99%) and private (1%) lands.

Land and Water Uses:

National Forest lands are used for recreation, cattle grazing, mining, logging, and fuelwood cutting. A spring fed impoundment exists on private property on upper Spring Creek, providing recreation and irrigation. An abandoned mine (Spring Creek mine) is immediately upstream of the locality sampled during 2001.

Arizona Game and Fish Department	January 2002
NGTR 186: Roundtail Chub Status Survey of the Lower Colorado River Basin	Page 65

Collection History:

The earliest identified collections of chubs from Spring Creek were made in 1934 in the lower and upper portions of the creek (UMMZ 217026, UMMZ 216964). Additional collections of chubs were made in 1950 and 2000. Madsen (1935a) surveyed approximately 13 km of Spring Creek in the Tonto National Forest reporting "bonytails" (= headwater chubs) occurring throughout the survey reach, abundant and in good condition. Additional surveys where chubs were sampled from Spring Creek were conducted in 1992 and 1993. See Appendix D-7r for complete collection history and Appendix E-6v for complete sampling history.

Results of Surveys Conducted for this Project:

Chubs were abundant in the uppermost reaches of Spring Creek in 2001 (ASU 18309). Speckled dace were also abundant; brown trout were common, desert sucker uncommon, and mosquitofish and fathead minnow were rare. Chubs were common at the site surveyed in the middle reach of Spring Creek (ASU 18310); green sunfish and yellow bullhead were abundant, and brown trout were rare.

Population Status:

Stable – Threatened. The chub population in Spring Creek is *Gila nigra*. The most imminent threat to the headwater chub population in Spring Creek is the presence of nonnative fish species. A local informed the sampling crew in spring of 2001 that he had transplanted green sunfish from Spring Creek into several stock tanks in the Young area to provide angling opportunities for children.

The current land manager of Spring Creek Ranch is considering stocking rainbow trout into the pond, but during survey conducted in 2000-2001 the manager was interested in discussing other management options for the pond. Stocking rainbow trout into the pond would not likely have a negative effect on the native fish population occurring in Spring Creek (nonnative fish species are already established), but the pond could be used as a refugium for headwater chub, speckled dace, and other suitable native aquatic species.

Rock Creek

Site Description:

Rock Creek, a tributary to Spring Creek, forms at the confluence of Turkey Creek and Bearhead Canyon on the northeastern side of the Sierra Ancha mountains. Rock Creek flows in a northnortheasterly direction until it reaches Spring Creek about 2 km upstream of Spring Creek mine. During surveys conducted in spring of 2001 the stream channel was comprised primarily of scoured cobble and boulder; channel down-cutting and streambank collapse was noted.

Land Ownership:

Land ownership within a 1.6 km (1.0 mi) buffer along Rock Creek is comprised of Tonto National Forest (99%) and private (1%) lands.

Land and Water Uses:

National Forest lands are used for recreation, cattle grazing, mining, logging, and fuelwood cutting. Cattle were observed in the stream channel immediately above and outside of the J/X Ranch property fence on Turkey Creek (headwater tributary to Rock Creek).

Collection History:

No collections of chubs from Rock Creek were identified. Surveys where chubs were sampled from Rock Creek were conducted in 1993 (Appendix E-6p).

Results of Surveys Conducted for this Project:

Collections of chubs were made on lower and upper Rock Creek during 2001 (ASU 18311, ASU 18303; Appendix D-7l). The upper sample site included the lower portion of Turkey Creek (headwater tributary to Rock Creek) and the upper portion of Rock Creek. The lower site sampled was approximately 2 km downstream of the confluence with Buzzard Roost Creek. Chubs were found to be abundant at both localities on Rock Creek. In lower Rock Creek, chubs and brown trout were abundant, while speckled dace and desert sucker were rare.

Population Status:

Stable – Threatened. The chub population in Rock Creek is *G. nigra*. No nonnative species were sampled in upper Rock Creek; however, brown trout were abundant in lower Rock Creek and are possibly affecting the native fish community.

AGFD has been approached by a realtor from Tonto Basin who would like to sell property on the headwaters of Rock Creek (identified on Tonto National Forest map as "J/X", T7N R12E Sec. 3. Purchasing this property would be beneficial to all aquatic and terrestrial species in the area.

Buzzard Roost Creek

Site Description:

Buzzard Roost Creek, a tributary of Rock Creek, flows in a northerly direction until its confluence with Rock Creek about 1.6 km downstream of Buzzard Roost Creek Ranch. Stream channel is primarily bedrock with cobble and gravel, and a low sediment load (D. Weedman, pers. comm.).

Land Ownership:

Land ownership within a 1.6 km (1.0 mi) buffer along Buzzard Roost Creek is comprised of 100% Tonto National Forest lands.

Land and Water Uses:

National Forest lands are used for recreation, cattle grazing, mining, logging, and fuelwood cutting.

Arizona Game and Fish Department	January 2002
NGTR 186: Roundtail Chub Status Survey of the Lower Colorado River Basin	Page 67

Collection History:

No collections of chubs from Buzzard Roost Creek were identified. Surveys where chubs were sampled from Buzzard Roost Creek were conducted in 1993 (Appendix E-6c).

Results of Surveys Conducted for this Project:

A single specimen of headwater chub (ASU 18321, Appendix D-7b) was collected in June 2001 just downstream of Buzzard Roost Ranch. Chubs were visually observed to be abundant in deep canyon-bound pools near the Rock Creek confluence, but were not sampled because of deep water (D. Weedman, pers. comm.).

Population Status:

Stable – Threatened. Flow is intermittent from Buzzard Roost Ranch upstream and it is unlikely that a sustainable chub population exists above the ranch. During surveys of Spring Creek, a local reported catching and releasing brown trout up to 8lbs. in the deep pools of Buzzard Roost Creek, but stated that "Verde trout" (= headwater chub) were the most common fish in the stream, followed in abundance by "warmouth" (= green sunfish), and brown trout.

The lower reach of Buzzard Roost Creek should be surveyed using a variety of gear types (experimental gill nets, trammel nets, angling) to determine the distribution and abundance of the fish community in the deep pools near the confluence with Rock Creek.

Rye Creek

Site Description:

Rye Creek is a tributary to Tonto Creek, draining the northeastern slopes of the Mazatzal Mountains and entering Tonto Creek roughly 10 km southeast of Rye, Gila County, Arizona. Drought conditions prevailed during the period of sampling in 2000 and surface flows were restricted to a short distance above the FR 184 crossing to the confluence with Tonto Creek.

Land Ownership:

Land ownership within a 1.6 km (1.0 mi) buffer along Rye Creek is comprised of Tonto National Forest (95%) and private (5%) lands.

Land and Water Uses:

Land and water uses along Rye Creek include livestock grazing, mining, recreation, limited commercial, urban, and rural development, limited agriculture, and groundwater pumping. Most cattle sign within the stream channel appeared several weeks old but one bull was observed in the stream channel during the sampling. Beaver sign was seen through most of the reach sampled.

Collection History:

The earliest identified collections of chubs from Rye Creek were made in 1983 by B.D. DeMarais and K. Aitkin in 1983, from approximately 0.5 km above the confluence with Tonto

Creek (ASU 10408, ASU 10409, ASU 10410). One additional collection of chub was obtained from the same location in 1995 (ASU 14282). Surveys where chubs were sampled from Rye Creek were conducted in 1995. See Appendix D-7m for complete collection history, and Appendix E-6q for complete sampling history.

Results of Surveys Conducted for this Project:

In 2000, a survey was conducted from 100 m above Forest Road 184 bridge to 100 m above the confluence with Tonto Creek. Surface flow a short distance above Forest Road 184 was absent. Records suggest localized presence of chubs in lower drainage in 1983. Examination of the upper drainage and Rock Creek (tributary to Rye Creek) found no water. There were later reports, however, of a pond on private property west of Highway 87 that may have still held water. Nonnative fish and crayfish were abundant throughout the reach sampled. Native fishes found during the survey included longfin dace (common), Sonora sucker (uncommon), and desert sucker (rare).

Population Status:

Extirpated. The headwater chub population in Rye Creek is likely extirpated. Lack of suitable habitat and presence of nonnative fish and crayfish are the main threats to native fish in Rye Creek.

Gun Creek

Site Description:

Gun Creek is a tributary to Tonto Creek, flowing off the northern and western slopes of the Sierra Ancha Mountains. The upper half of the drainage flows in a northerly direction and the lower half in a southwesterly direction. Gun Creek enters Tonto Creek approximately 4 km southeast of Jakes Corner, Gila County, Arizona. During the time of the survey in 2000 general drought conditions prevailed throughout most of Arizona. No surface flow was found in any portion of the drainage sampled; however, bedrock pools did persist in some canyon-bound reaches. There were no stream banks throughout much of this reach, just scoured cobble and boulder between canyon walls, with an occasional strand of soil in the channel bottom. There were also no surface waters in Tonto Creek at the confluence with Gun Creek during the time of the survey.

Land Ownership:

Land ownership within a 1.6 km (1.0 mi) buffer along Gun Creek is comprised of Tonto National Forest (99%) and private (1%) lands.

Land and Water Uses:

National Forest lands are used for recreation, cattle grazing, mining, logging, and fuelwood cutting. Recent cattle sign was observed, but the majority of sign appeared several weeks old.

Collection History:

No collections of chubs from Gun Creek were identified. Surveys where chubs were sampled from Gun Creek were conducted in 1993 and 2000. See Appendix E-6l for complete sampling history.

Results of Surveys Conducted for this Project:

Headwater chubs were collected from lower Gun Creek during surveys in 2000 (ASU 18305, Appendix D-7j). A survey in middle reach of Gun Creek during summer 2000 found only speckled dace. Chubs in the lower portion of the drainage were found in three of eight small bedrock pools, roughly one mile above the confluence with Tonto Creek. All chubs were relatively small (< 175 mm TL); many showed signs of stress and many had *Lernaea*, black grub, lesions, and an unidentified fungus. Green sunfish were also present further down the drainage but were restricted to two pools downstream from a boulder barrier approximately 4 m high. In the lower reach of the stream, no sign of cattle or recreation were seen. Intermediate reaches of the drainage were dry for roughly 3.2 km upstream of Forest Road 894. Leopard frogs (*Rana* sp.) were seen at all of the pools in this reach.

Population Status:

Unstable – Threatened. The chub population occurring in Gun Creek is *Gila nigra*. Lack of perennial flow is the biggest threat to the headwater chub population in Gun Creek. All of the headwater chubs sampled from Gun Creek were found in small bedrock pools with very little surface flow connecting the pools.

Verde River and Tributaries

Verde River

Site Description:

The Verde River originates at Sullivan Lake in Chino Valley (Yavapai County, Arizona) at an elevation of 1,325 m, following a southeasterly and southerly direction for approximately 300 km to its confluence with Salt River (Maricopa County) at an elevation of approximately 402 m. In the upper drainage, surface flow decreases dramatically in the reach below the Arizona Power Company (TAPCO), an abandoned coal-burning power plant, as the river passes through the towns of Clarkdale, Cottonwood, Bridgeport, and Camp Verde. Water withdrawals and diversions for agricultural, municipal, and domestic consumption are substantial in this portion of the river. Surface flows increase downstream from urbanized areas as a result of tributary inflow and water returns from upstream diversions (Girmendonk and Young 1997). Perennial flows are supplemented along much of the Verde by a number of tributaries and springs. Perennial flows on the lower Verde River are controlled via releases from two water storage facilities; Bartlett and Horseshoe reservoirs.

Arizona Game and Fish Department	January 2002
NGTR 186: Roundtail Chub Status Survey of the Lower Colorado River Basin	Page 70

Land Ownership:

Land ownership within a 1.6 km (1.0 mi) buffer along the Verde River is comprised of Tonto National Forest (46%), private (18%), Coconino National Forest (14%), Prescott National Forest (8%), Fort McDowell Indian Reservation (9%), Salt River Indian Reservation (<1%), AGFD (<1%), Yavapai Apache Reservation (<1%), and National Park Service (Tuzigoot National Monument) (<1%) lands, as well as other Indian allotments (<1%).

Land and Water Uses:

Land and water uses along the Verde River include mining; livestock grazing; recreation; water diversion for agricultural, municipal, and industrial use; groundwater pumping for agriculture, urban, and municipal uses; and increasing municipal, urban, and rural development. Treated wastewaters from domestic use are passed into the system from Prescott, Sedona, Cottonwood, and smaller communities (Minckley 1985).

Collection History:

The earliest identified collections of roundtail chubs from the Verde River were made in 1888 by E. A. Mearns at Fort Verde (NMNH 076305, NMNH 039576). The most recent collection of roundtail chubs from the Verde River was made in 1993 by D. Weedman at Burnt Corral Ranch (ASU 14205). Additional collections of roundtail chubs from the Verde River were made in 1905, 1937, 1938, 1950, 1963, 1965, 1966, 1967, 1970, 1974, 1975, 1978, 1981, 1984–1989, 1992, and 1993. Surveys where roundtail chubs were sampled from the Verde River were conducted in 1892 and 1985–2001. Roundtail chubs remain common in the upper reaches of the Verde River (Brouder et al. 2000, A. Clark, pers. comm.) Monitoring summaries of the Verde River between Childs and Horseshoe Reservoir indicates chubs have become rare in that reach (Jahrke and Clark 1999). Sampling conducted in 1999-2000 on lower reach of the Verde River (below Bartlett Dam) indicates that roundtail chubs are common to abundant (Bryan and Robinson 2000). See Appendix D-8g for complete collection history, and Appendix E-7f for complete sampling history.

Collections of chubs from Sycamore Creek (tributary to the Verde River below Perkinsville and north of Clarkdale; UMMZ 216974, ASU 4963) have been limited to the lowermost perennial reaches with connection to the Verde River, suggesting that chubs may enter Sycamore Creek and be maintained from the mainstem Verde River(Girmendonk and Young 1997).

Results of Surveys Conducted for this Project:

The Verde River was not surveyed during this project because information gathered was recent enough (Brouder et al. 2000, Bryan et al. 2000, Stefferud et al. 2000) to determine population status.

Population Status:

Unstable – **Threatened.** Roundtail chubs are reported to remain fairly common in the upper Verde River above Sycamore Creek (Brouder et al. 2000), and in the lower river from below Bartlett Reservoir to the confluence with the Salt River (Bryan and Robinson 2000). Based on

Arizona Game and Fish Department	January 2002
NGTR 186: Roundtail Chub Status Survey of the Lower Colorado River Basin	Page 71

mark-recapture data, the lower Verde River population has been estimated at over 6000 fish, although documented recruitment is very low (S. Bryan, pers. comm.) However, data collected by United States Forest Service (USFS) during the last seven years at fixed stations in the upper river suggests an alarming decline in abundance in the reach of river above Sycamore Creek (Stefferud 2000). Recruitment of young roundtail in these reaches appears sporadic and limited. Reproducing populations of nonnative fish species (especially red shiner, smallmouth bass, channel catfish, and flathead catfish) are well established throughout most of the river and continue to pose a threat to the native fish assemblage. Crayfish throughout the system pose an additional threat. Flow records from the Verde indicate that water withdrawals are negatively impacting the system (Girmendonk and Young 1997). The City of Prescott is working on mitigation plans to offset possible reductions in base flows caused by ground water pumping in the Big Chino aquifer that is set to begin in the next five years (P. Sponholtz, pers. comm.). Bureau of Reclamation predicts that groundwater pumping may completely eliminate flows in up to 20 miles of the upper Verde River unless current trends are reversed (Harlow 1999).

Oak Creek

Site Description:

Oak Creek is a tributary to the Verde River in Coconino and Yavapai counties, Arizona, flowing south from Sterling Springs Fish Hatchery for roughly 82 km to its confluence with the Verde River. Oak Creek joins the Verde River near Cornville, Yavapai County. Portions of the western drainage in upper Oak Creek are contained within the boundaries of Red Rock Secret Mountain Wilderness Area. Oak Creek is the largest perennial Verde River tributary.

Land Ownership:

Land ownership within a 1.6 km (1.0 mi) buffer along Oak Creek is comprised of Coconino National Forest (73%), private (22%), ASLD (4%), Coconino County (1%), AGFD (<1%), and Prescott National Forest (<1%) lands. Private lands are found primarily in the Sedona, Cornville, and Oak Creek Canyon areas.

Land and Water Uses:

National Forest lands are used for recreation, cattle grazing, logging, and fuelwood cutting. Land and water uses along Oak Creek include ground and surface water withdrawals for municipal, agricultural, and industrial uses, and domestic consumption. Urban development within the drainage continues to increase, and water demands can be expected to increase as well. Recreational use along Oak Creek is high and seasonally intense in localized areas. Hiking trails occur along much of the stream's length. Three Arizona Game and Fish Department hatcheries operate within the Oak Creek drainage: Page Springs, Bubbling Ponds, and Sterling Springs.

Collection History:

The earliest identified collection of roundtail chubs from Oak Creek was made in 1936 by M.A. Gee at the Sedona Ranger Station (UMMZ 113523). The most recent collection of roundtail chubs from Oak Creek was taken in 1995 approximately 2.5 miles southwest of Sedona (INHS

Arizona Game and Fish Department	January 2002
NGTR 186: Roundtail Chub Status Survey of the Lower Colorado River Basin	Page 72

37457). Additional collections of roundtail chubs from Oak Creek were made in 1950, 1963, 1965, 1967, 1970, 1979, and 1981. Except for the 1995 collection, all of the other collections identified consisted of only one or two specimens. Surveys where roundtail chubs were sampled from Oak Creek were conducted in 1986 and 1987. Other collection and sampling records summarized in Girmendonk and Young (1997) indicated at least 13 sampling efforts expended in Oak Creek between 1970 and 1995 in which no chubs were found. Minckley (1973) reported a suspected undocumented introduction of Gila chubs into Oak Creek, but more recent studies from the Oak Creek basin suggest that Gila chubs are native to the watershed and are present in at least one tributary, Spring Creek (Weedman et al. 1996, Girmendonk and Young 1997). See Appendix D-8e for complete collection history, and Appendix E-7e for complete sampling history.

Results of Surveys Conducted for this Project:

Efforts to find roundtail chubs in Oak Creek during 2000 were unsuccessful. Sonora and desert suckers were common in an area sampled upstream of Sedona (at Huckaby Trail, east of Midgley Bridge), but downstream at Chavez Crossing, Sonora suckers were rare and desert suckers were absent. Additional surveys conducted in Oak Creek (above and below the Highway 179 bridge) during 2001 found three roundtail chubs, indicating that they still exist in the system but their occurrence is rare. Two of the chubs were in possession by an angler but were released (L. Luedeker, pers. comm.).

Population Status:

Unstable – **Threatened.** Recent collection efforts during 2000-2001 indicate that roundtail are rare in Oak Creek. Reproducing populations of nonnative fish species (especially red shiner, rock bass [*Ambloplites rupestris*], and channel catfish) are well established throughout most of the river and continue to pose a threat to the native fish assemblage. Water quality data provided by ADEQ (1996) indicate that water quality within the drainage exceeded standards for arsenic, iron, and turbidity during the 1990s.

Beaver Creek (Wet and Dry Beaver creeks)

Site Description:

Headwaters of Wet Beaver Creek originate in Coconino County, Arizona, on the Mogollon Rim south of Apache Maid Mountain. Most of the upper canyon-bound reach of Wet Beaver Creek is within the Wet Beaver Wilderness. The stream flows approximately 39 km to its confluence with Dry Beaver Creek in McGuireville (Yavapai County), at which point the two form Beaver Creek. Much of the upper Dry Beaver Creek drainage is found within Munds Mountain Wilderness. Except for intermittent waters near spring sources and runoff flows during periods of high precipitation, much of upper Dry Beaver Creek has little or no surface flow. In Wet Beaver Creek, aquatic habitat consists of pools separated by rocky drops. Dry Beaver Creek extends about 29 km to the confluence with Wet Beaver Creek in McGuireville (Girmendonk and Young 1997). Beaver Creek enters the Verde River above Camp Verde.

Land Ownership:

Land ownership within a 1.6 km (1.0 mi) buffer along Wet Beaver Creek (including Beaver Creek) is comprised of Coconino National Forest (74%), private (23%), National Park Service (Montezuma Castle National Monument) (2%), National Park Service (Montezuma Well) (1%), Yavapai Apache Indian Reservation (<1%), and ASLD (<1%) lands. Land ownership within a 1.6 km (1.0 mi) buffer along Dry Beaver Creek is comprised of Coconino National Forest (50%) and private (50%) lands.

Land and Water Uses:

National Forest lands are used for recreation, cattle grazing, logging, and fuelwood cutting. Beaver Creek is perennial from the confluence of Wet and Dry Beaver creeks to the Montezuma Castle National Monument. During the summer months most of the water at this point is diverted for irrigation purposes (Girmendonk and Young 1997). The Wet Beaver Wilderness Area protects much of upper Wet Beaver Creek from human impacts resulting from land uses.

Collection History:

Collectors have referred to Wet Beaver and Beaver creeks synonymously (Girmendonk and Young 1997). Collection site data for either stream may have been recorded as "Beaver Creek", and for that reason, reference to these collections should be made with caution. Dry Beaver Creek collection and sampling records will be referred to separately. See Appendix D-8a for complete collection history, and Appendix E-7a for complete sampling history.

The earliest identified collection of roundtail chubs from Beaver Creek was made in 1937 by E. Jackson near Montezuma Castle (UMMZ 120101). The most recent collection of roundtail chubs from Oak Creek was made in 1964 by W.L. Minckley, 0.5 miles above Montezuma Castle (ASU 783). Additional collections of roundtail chubs from Beaver Creek were made in 1937, 1938, and 1956. All of collections identified consisted of between one and three chubs. Surveys where roundtail chubs were sampled from Beaver Creek were conducted in 1962, 1988, 1995, 1998, and 1999. Sampling conducted by AGFD personnel in the upper, canyon-bound reaches of Wet Beaver Creek in 1998 reportedly found roundtail chubs common throughout the reach sampled (unpublished data from AGFD Research Branch; Rick Peebles, pers. comm.).

Three collections of roundtail chubs from Dry Beaver Creek were identified, the first in 1966 collected by L. Carufel at "Dry Beaver Creek at Beaverhead Springs" (ASU 2429), a second in 1970 by W. Kepner and R. Engrad at the same locality (ASU 7585), and the most recent in 1972 by C.O. Minckley at "Dry Beaver Creek, 15 miles NE of Camp Verde" (MNA 2740 Z5.36; inquiries to the Museum of Northern Arizona [MNA] for any collections of *Gila robusta* did not detect this collection, but the record was reported in Girmendonk and Young [1997]). In a survey conducted during 1995, the majority of upper Dry Beaver Creek was dry (Dorum et al. 1996). Where water was found in the upper drainage (one of six sites examined in Wood Canyon), green sunfish and black bullhead were the only species encountered. Flow was nearly continuous from Beaverhead Spring to approximately 9.5 km downstream. Three sites below the spring, and a pool immediately upstream of the spring were sampled, but no chubs were found. Of the 476

Arizona Game and Fish Department	January 2002
NGTR 186: Roundtail Chub Status Survey of the Lower Colorado River Basin	Page 74

fishes sampled, only two natives were sampled, both of them Sonora sucker. Five species of nonnatives were sampled, with green sunfish the most abundant at all sites (Dorum et al. 1996).

Results of Surveys Conducted for this Project:

Wet Beaver and Beaver creeks were not surveyed for this project because information was recent enough (unpublished data from AGFD Research Branch 1988) to determine the population status AGFD personnel sampled Dry Beaver Creek in June 2001; no chubs or suitable chub habitat (deep pools, undercut banks) was encountered in the survey, and green sunfish were abundant (C. Benedict, pers. comm.).

Population Status:

Unstable - Threatened (Beaver and Wet Beaver creeks). Beaver Creek was treated with rotenone in 1962 (Bassett 1962). Barrett and Maughan (1995) found the roundtail chub population in Beaver Creek comprised entirely of large adults, with no juveniles found, during surveys conducted from 1988 –1990. Presence of smallmouth bass may have displaced roundtail chubs from preferred habitats, resulting in a subviable roundtail population below canyon-bound reaches. Surveys noted a simultaneous increase in abundance of all size classes of smallmouth. Numerous other species of competitive and piscivorous nonnative fish and crayfish have been recorded from the stream. Montgomery et al. (1994) did not find chubs during spring and fall 1993 surveys near Montezuma Castle National Monument, indicating their rarity in the system. One roundtail was found during surveys during 1995 at Davis Hole on Montezuma Castle National Monument (L. Montgomery, pers. comm.). Surveys conducted by AGFD personnel during July 1998, found roundtail common in canyon-bound reaches above the gauge station in the upper reaches of the stream. In the stream reach above a barrier waterfall, brown trout, desert sucker and roundtail chub were common, with smallmouth bass first being sampled below the fall, and increasing in abundance with distance traveled downstream. Cumulatively, this suggests that the occasional roundtail sampled in lower Wet Beaver Creek may be moving down from the population remaining in the upper portions of the drainage.

Extirpated (Dry Beaver Creek). Intermittent water and invasions by nonnative predatory fish have likely caused extirpation of the chub population in Dry Beaver Creek. A complete and thorough survey is needed before chub populations should be declared extirpated. Except for a pool in the vicinity of Beaverhead Spring, Dry Beaver creek was believed entirely dry during drought conditions of summer 2000 (C. Benedict, pers. comm.). Green sunfish were reportedly abundant in the pool.

West Clear Creek

Site Description:

West Clear Creek is a tributary to the Verde River, flowing approximately 60 km in a westerly and southwesterly direction through Coconino and Yavapai counties, to its confluence with the Verde River. The West Clear Creek basin encompasses approximately 262 km². The headwaters of West Clear Creek are formed by Clover Creek and Willow Valley Spring, Coconino County,

Arizona. Much of this creek is a high gradient stream with numerous deep pools, coursing between high, sheer cliff walls. West Clear Creek enters the Verde River just upstream of Beasley Flat in Yavapai County.

Land Ownership:

Land ownership within a 1.6 km (1.0 mi) buffer along West Clear Creek is comprised of Coconino National Forest (92%), private (7%), Prescott National Forest (1%), and ASLD (<1%) lands.

Land and Water Uses:

Land and water uses along West Clear Creek include livestock grazing, agriculture, water diversion, timber production, and recreation. During summer months, the creek often runs dry near its confluence with the Verde River due to irrigation diversions (Girmendonk and Young 1997). The upper reach of West Clear Creek flows through the West Clear Creek Wilderness Area.

Collection History:

The earliest identified collection of roundtail chubs from West Clear Creek was made in 1937 by Tarzwell, approximately 1 mile above its confluence with the Verde River (UMMZ 120081). Additional collections of roundtail chubs from West Clear Creek were made in 1967, 1970, 1974, 1975, 1977, 1978, 1982, 1983, and 1992. Surveys where roundtail chubs were sampled from West Clear Creek were conducted in 1988, 1992, 1995, 1996, 1998 2000. See Appendix D-8i for complete collection history, and Appendix E-7h for complete sampling records.

Results of Surveys Conducted for this Project:

Roundtail chubs were common during surveys conducted in summer of 2001 (ASU 18343) in upper West Clear Creek, upstream of Tramway Trail (C. Benedict, pers. comm.). Lower West Clear Creek was not surveyed for this project because information gathered was recent enough (Brouder et al. 2000) to determine population status.

Population Status:

Stable – Threatened. Information provided in Minckley and DeMarais (2000) indicate the West Clear Creek population is *Gila robusta*. Brouder (pers. comm.) found roundtail chubs common during 1998-1999 at Bullpen Campground (approximately 16 km upstream of the confluence) on lower West Clear Creek. During this period roundtail chubs were the most abundant species sampled. A USFS employee reported catching chubs by hook and line in lower Willow Creek (headwater tributary) in 2001 (C. Benedict, pers. comm.). Brouder et al. (2000) found multiple cohorts present during sampling in 1998 and 1999, with no age-0 chubs found during sampling in 1999. In the lower drainage, the suitability to support aquatic species may be reduced due to residential development, grazing, and sand and gravel activities on private lands within one mile of the confluence with the Verde River (Girmendonk and Young 1997). Rainbow trout are stocked by AGFD near the Bullpen Campground from April to June each year. Threats include nonnative fishes, crayfish, and water depletion at the extreme lower end of the creek.

East Verde River

Site Description:

The East Verde River is perennial for much of its length, originating north of Payson below the Mogollon Rim in Gila County, Arizona. The river maintains about 64 km of perennial stream, flowing in a southwesterly and westerly direction. Flow varies greatly, and is supplemented by water pumped from Blue Ridge Reservoir on East Clear Creek (Little Colorado River basin), down from the Mogollon Rim and into the headwater reaches of the East Verde, near Washington Park, north of Payson. The East Verde River enters the Verde River roughly 7 km below Fossil Creek.

Land Ownership:

Land ownership within a 1.6 km (1.0 mi) buffer along the East Verde River is comprised of Tonto National Forest (97%), private (3%), and Coconino National Forest (<1%) lands.

Land and Water Uses:

Land and water uses within the East Verde drainage include groundwater pumping, recreation, residential development, municipal development, livestock grazing, agriculture, water diversion, timber production, and recreation.

Collection History:

The chub population in the East Verde River is *Gila nigra* (Minckley and DeMarais 2000). The earliest identified collection of chubs from the East Verde River was made in 1904 by F.W. Chamberlain at a site identified as "Angora", roughly 13 km north of Payson (NMNH 130020). The most recent identified collection of chubs from the East Verde was made in 1999 (ASU 18465). Additional collections of chubs from the East Verde River were made in 1926, 1937, 1950, 1963–1965, 1967, 1969, 1970, 1981, 1982, 1986, 1988, 1991, and 1992. Surveys where chubs were sampled from the East Verde River were conducted in 1935, 1966, 1970, 1979, 1987–1989, 1991, 1992, 1995, and 1997. Madsen (1935a) reported "bonytails" (=headwater chubs) as abundant and in excellent condition throughout a 25-mile reach of the river. See Appendix D-8c for complete collection history, and Appendix E-7c for complete sampling history.

Results of Surveys Conducted for this Project:

Surveys during 2000 found chubs common in a 0.3 km reach of the East Verde River above Webber Creek (ASU 18306). Flows in the East Verde were very low at the time of sampling, and habitats sampled in the upper reach were marginal. The largest chub taken was 131mm, suggesting successful reproduction in the years prior to 2000. Sampling was also conducted in the middle reach of East Verde River, above and below the confluence of Pine Creek. Surface flow was also very low in this area, except within the canyon-bound reach below the confluence, where extensive pools were formed in excess of 2 m depth. Nonnatives were predominant in this area, with no chubs found. In pools within the canyon, large smallmouth bass and green sunfish were seen in abundance.

Arizona Game and Fish Department	January 2002
NGTR 186: Roundtail Chub Status Survey of the Lower Colorado River Basin	Page 77

Population Status:

Unstable – Threatened. Fish populations within the East Verde drainage were heavily impacted following the Dude Fire in 1990. Runoff from storms following the fire washed ash and sediments off of the burned slopes into the system, reducing or eliminating fish populations in many of the small tributary streams in the area of the fire.

Increased groundwater pumping along the drainage can be expected to impact flows within East Verde River. Habitat maintenance is important in efforts to preserve and recover headwater chubs in the East Verde River. Records indicate that when water importation from Blue Ridge Reservoir is not occurring, the upper reach of the river from the headwaters to around Crackerjack Mine Road sometimes ceases to flow (Girmendonk and Young 1997). Water storage at Blue Ridge Reservoir and interbasin transfer into the East Verde River are the subject of water settlement discussions and may be modified in the future, possibly reducing flows into the East Verde River (K. Young, pers. comm.). Increased water withdrawals from the river could severely impact aquatic and riparian communities. Potential diversions from the river could occur by Payson, the Tonto-Apache Indian Community, and a possible joint diversion by the towns of Pine and Strawberry (USFWS 1989).

Webber Creek

Site Description:

Tributary to the East Verde River, Webber Creek has intermittent flows for approximately 19 km, from its headwaters at the base of the Mogollon Rim in Gila County (approximate elevation 2304 m) to its confluence with the East Verde River. Webber Creek is formed by the confluence of West Webber Creek and Patton Spring Draw. Webber Creek enters the East Verde River north of Payson near Sunflower Mesa on the Tonto National Forest at an elevation of 1402 m.

Land Ownership:

Land ownership within a 1.6 km (1.0 mi) buffer along Webber Creek is comprised of Tonto National Forest (97%) and private (3%) lands.

Land and Water Uses:

Land uses along Webber Creek include the Camp Geronimo Boy Scout Camp in the upper reaches of the stream and limited residential development on private in-holdings along the middle and lowermost reaches of Webber Creek. National Forest lands are used for recreation, cattle grazing, logging, and fuelwood cutting. Water uses along lower Webber Creek include groundwater withdrawals for domestic consumption and at least one diversion for limited agricultural use. Residential developments on the middle and lowermost portions of the drainage continues to increase, but are limited, as are sources of water in this area. Water demands can be expected to increase. Recreational use along Webber Creek is seasonally high in the uppermost reaches of the stream, but work projects annually undertaken by the Boy Scouts appear to have beneficial results in the surrounding areas. Trails occurring in the upper watershed are regularly maintained and trail use is light. Litter was common in the lower reach implying at least limited

Arizona Game and Fish Department	January 2002
NGTR 186: Roundtail Chub Status Survey of the Lower Colorado River Basin	Page 78

recreational use. In the lowermost reach, vegetation appeared heavily grazed and browsed, but did not appear recent. Elk sign was heavy in the vicinity of Webber Spring in the lower reach. Surface flow was low during sampling in June 2000. Surface water was absent a short distance above Webber Spring and the spring was dry. During sampling in July 2000, precipitation in the drainage had been sufficient to return surface flow to Webber Spring. A water diversion exists (apparently on USFS property) less than 1/4 mile upstream from private property boundary.

Collection History:

The only identified collection of chubs from Webber Creek was made in 1979 by R. Clarkson 1/4 mile above the confluence with the East Verde River (ASU 12104). Surveys where chubs were sampled from Webber Creek were conducted in 1979 and 2000. See Appendix D-8h for complete collection history, and Appendix E-7g for complete sampling history.

Results of Surveys Conducted for this Project:

In June 2000, chubs were collected from Webber Creek above Flowing Springs (ASU 18300). In July 2000, chubs were collected from Webber Creek 0.3 km upstream of the confluence with the Verde River (ASU 18302). During sampling in 2000, the stream channel along FR64 and FR440 were entirely dry. Headwater tributaries contained water, but no chubs were found. Chub were uncommon in the lower reach of the stream. Where chubs were found, they were associated with undercut banks and large boulders. Trout were collected in headwater tributaries (West Webber Creek and Patton Spring Draw), which are believed to be a strain of cutthroat (*Oncorhynchus clarki* ssp.), or cutthroat hybrid (*O. clarki* x *O. mykiss*). Stocking records indicate stocking of "native" trout in 1939, but at that time, cutthroats were commonly referred to as "speckled natives" or "spotted natives" by old timers (B. Silvey through L. Riley, pers. comm.). In the upper drainage, crayfish were abundant in Webber Creek on Camp Geronimo property, and for a short distance above, but appeared to be absent or rare in waters of West Webber Creek and Patton Spring Draw. Crayfish were abundant throughout the lower reach from Webber Spring to private property boundary. Surface flow during summer 2000 was found only in the uppermost and lower Webber Creek, but rock pools in the reach between the two are likely to exist.

Population Status:

Unstable – **Threatened.** The chub population in Webber Creek is *Gila nigra* (Minckley and DeMarais 2000). The largest threat to the headwater chub population in Webber Creek is the abundance of nonnative crayfish.

Fossil Creek

Site Description:

Fossil Creek is a tributary to the Verde River, originating at an elevation of 1690 m approximately 7 km west of Strawberry in Gila County, Arizona. The creek is a large, spring-fed stream, with several perennial springs at its source, and a consistent base flow of 1.2 cms (43 cfs). Fossil Creek flows in a southwesterly direction to its confluence with the Verde River (Yavapai County) approximately 23 km downstream. The waters are saturated with calcium

Arizona Game and Fish Department	January 2002
NGTR 186: Roundtail Chub Status Survey of the Lower Colorado River Basin	Page 79

salts, which begin to precipitate shortly after emergence from the spring source. Prior to its diversion in 1908 for hydropower generation, the stream deposited spectacular travertine formations throughout much of its upper course. The Childs hydropower plant was completed on the Verde River in 1908. Shortly after, the completion of a dam below the springs diverted virtually the entire flow into a flume system leading to the plant. A second power generating station, the Irving power plant, was built approximately 12 km upstream from the Childs plant in 1915. Talks are currently underway for decommissioning of the Childs and Irving power plants, with a tentative target date for the return of flows to Fossil Creek in December 2004. Hardscrabble Creek joins Fossil Creek roughly 3 km upstream of the Verde River confluence.

Land Ownership:

Land ownership within a 1.6 km (1.0 mi) buffer along Fossil Creek is comprised of Coconino National Forest (52%), Tonto National Forest (48%), and private (<1%) lands.

Land and Water Uses:

National Forest lands are used for recreation, cattle grazing, logging and fuelwood cutting. Water is diverted from upper Fossil Creek into flumes for energy production at the Childs and Irving power plants.

Collection History:

Chamberlain (1904) recorded taking "*Lueciscus*" (identified in Minckley [1999] as headwater chub) in 1904 from Fossil Creek downstream of the springhead (NMNH 130017). The most recent collection of chubs from Fossil Creek was made in 1992 (ASU 15990). Additional collections of chub from Fossil Creek were made in 1937, 1950, 1966, 1967, 1970, 1972, 1975, 1979, 1981, 1983, 1988, and 1989. Surveys where headwater chubs were sampled from Fossil Creek were conducted in 1935, 1988–1992, and 1994–1999. Madsen (1935a) reported "bonytails" (= headwater chub) as common and in good condition throughout a 1.2 km reach of Fossil Creek surveyed. See Appendix D-8d for complete collection history, and Appendix E-7d for complete sampling history.

Results of Surveys Conducted for this Project:

Fossil Creek was not surveyed for this project because information gathered was recent enough (AGFD NFDB 1999) to determine population status.

Population Status:

Unstable – **Threatened.** Chubs in Fossil Springs above the diversion dam and in upper portions of the stream are currently identified as *G. nigra* (Minckley and DeMarais 2000). Chubs found in the lower portions of the stream (below the diversion dam) are *Gila robusta* (B. DeMarais through P. Unmack, pers. comm.). Nonnative fishes currently prove to be the greatest threat to chubs in Fossil Creek. During February 1995 the largest flood since 1921 was observed in Fossil Creek, destroying the only apparent natural fish barrier in the lower reaches (Girmendonk and Young 1997). Jones et al. (1999) reported on surveys conducted during 1994, 1996, and 1998 at two sites below Irving Dam, noting the decline and disappearance of roundtail chubs and the

Arizona Game and Fish Department	January 2002
NGTR 186: Roundtail Chub Status Survey of the Lower Colorado River Basin	Page 80

concurrent increase in smallmouth bass at their study sites through 1998. Currently, smallmouth bass appear well established in pool habitats of Fossil Creek from the Verde River confluence to at least 16 km upstream. Flathead catfish were found in Fossil Creek approximately 1.6 km upstream from the Verde River confluence, in 1996. Crayfish currently inhabit the lower 19 km of Fossil Creek (P. Sponholtz, pers. comm.).

Expansion of the nearby communities of Strawberry, Pine, and Payson are limited by the availability of water to support such growth, and one or all of these communities can be expected to explore the potential for obtaining water from Fossil Creek, following decommissioning of the power plant. Indications are that the communities want to secure 10% of the base flows from Fossil Creek (P. Sponholtz, pers. comm.).

Deadman Creek (South Fork)

Site Description:

Deadman Creek is a Verde River tributary in Yavapai County, Arizona. The creek is fed by Maverick Basin, and is formed by flows from the North and South forks of Deadman Creek. The creek begins at a headwater elevation of 1219 m in the Mazatzal Wilderness Area, and terminates at its confluence with Horseshoe Reservoir at an approximate elevation of 616 m. The South Fork enters Deadman Creek at an elevation of about 1097 m, with flows reported at 50 to 60 percent of that in Deadman Creek itself (Lister 1991). Deadman Creek is generally perennial only along the upper one-third of the creek.

Land Ownership:

Land ownership within a 1.6 km (1.0 mi) buffer along Deadman Creek is comprised of 100% Tonto National Forest lands.

Land and Water Uses:

Land and water uses along Deadman Creek include limited livestock grazing and light recreation.

Collection History:

The only identified collection of chubs from Deadman Creek was made in 1993 by K. Young in the South Fork of Deadman Creek, one mile above the confluence with Deadman Creek (ASU 12993). AGFD and USFS personnel conducted the survey in the South Fork in October 1993 from Deadman Creek confluence to about 4 km (3 mi) upstream and chubs were common (Young 1994). In June and August 1989, USFS and AGFD personnel surveyed the South Fork of Deadman Creek from Club Trail crossing downstream. Approximately 20 years earlier, observation of an unidentified trout species had been reported from this drainage (Duncan 1997a). During April 1991, USFS and AGFD personnel surveyed upper Deadman Creek, specifically the South Fork of the drainage. The survey was conducted to verify reports of the unidentified trout species. Four chubs were caught from the first pool above the confluence of the South Fork. Specimens were preserved in formalin (Lister 1991). Current location of

Arizona Game and Fish Department	January 2002
NGTR 186: Roundtail Chub Status Survey of the Lower Colorado River Basin	Page 81

specimens is unknown. See Appendix D-8b for complete collection history, and Appendix E-7b for complete sampling history.

Results of Surveys Conducted for this Project:

Deadman Creek was not surveyed for this project because information gathered was recent enough (Girmendonk and Young 1997) to determine population status.

Population Status:

Stable – Secure. The population in Deadman Creek has been identified as *Gila nigra* (Minckley and DeMarais 2000). Headwater chubs are common and there are no immediate apparent threats to the South Fork or uppermost reaches of Deadman Creek. No nonnative fishes have been sampled or observed in the South Fork of Deadman Creek. Deadman Creek has been identified as a potential reintroduction site for the endangered Gila trout, *Oncorhynchus gilae* (Warnecke 2000). The creek is protected by isolation and difficult access, therefore, no habitat threats were identified. Leopard frogs and mud turtles have been observed along upper Deadman Creek (Lister 1991).

Agua Fria River and Tributaries

No known populations or collections of *G. robusta* or *G. nigra* were found from within this drainage. Previous reports (Bettaso and Young 1994, Weedman et al. 1996) point out collections identified as *G. robusta* from Sycamore and Little Sycamore creeks in the Agua Fria drainage as attributable to misidentification of *G. intermedia*.

Hassayampa River and Tributaries

No known populations or collections of *G. robusta* or *G. nigra* have been reported from this drainage.

Santa Cruz River and Tributaries

No known populations or collections of *G. robusta* or *G. nigra* have ever been reported from this drainage. Lack of persistent surface flows from the Santa Cruz River to the Gila River confluence, and unsuitable habitat within the lower portions of the Santa Cruz, may have prevented the successful invasion by either species into the Santa Cruz basin.

SUMMARY AND CONCLUSIONS

PRESENT DISTRIBUTION

Roundtail and headwater chubs are currently known to occur in at least 30 streams in Arizona and New Mexico (Fig. 2). The population status for 14 streams that historically contained chubs is unknown (Fig. 3). Roundtail and headwater chubs are considered extirpated from 13 streams known to historically contain chubs. Table 4 provides the list of streams that historically contained roundtail or headwater chubs, the current status of the chub population in the streams, and a number that coincides with the stream location on figures 2 and 3.

Table 4. Roundtail a	nd headwater chub populati	on status in the lower C	olorado River basin.
Stream	Current Taxonomic	Current Population	Stream number (Fig. 2
	Designation	Status	and Fig. 3)
	lower Colorado I	River mainstem	
Colorado River	Gila robusta	Extirpated	1
	Little Colorado	River drainage	-
Chevelon Creek	Gila robusta	Unstable-Threatened	2
East Clear Creek	Gila robusta	Stable-Threatened	3
Little Colorado River	Gila robusta	Extirpated	4
Zuni River	Gila robusta	Extirpated	5
	Bill Williams F	River drainage	
Big Sandy River	Gila robusta	Extirpated	6
Bill Williams River	Gila robusta	Extirpated	7
Boulder Creek	Gila robusta	Stable-Threatened	8
Burro Creek	<i>Gila robusta</i>	Unstable-Threatened	9
Conger Creek	<i>Gila robusta</i>	Unknown	10
Francis Creek	Gila robusta	Stable-Threatened	11
Kirkland Creek	Gila robusta	Unstable-Threatened	12
Santa Maria River	Gila robusta	Unstable-Threatened	13
Sycamore Creek	<i>Gila robusta</i>	Unstable-Threatened	14
Trout Creek	Gila robusta	Unstable-Threatened	15
Wilder Creek	Gila robusta	Unknown ¹	16
	upper Gila Ri		
Ash Creek	Gila nigra	Unknown	17
Blue River	Gila robusta	Extirpated	18
Eagle Creek	Gila robusta	Unknown ¹	19
San Carlos River	Gila nigra	Unknown	20
San Francisco River	Gila robusta	Extirpated	20
Upper Gila River	<i>Gila robusta</i> and <i>Gila nigra</i>	Unstable-Threatened	22
	lower Gila Ri		
Aravaipa Creek	Gila robusta	Stable-Threatened	23
Lower Gila River	Gila robusta	Extirpated	23
San Pedro River	Gila robusta	Extirpated	25
Sull'i Culo Itivei	Salt River		25
Black River	Gila robusta	Unknown ¹	26
Buzzard Roost Creek	Gila nigra	Stable-Threatened	20
Canyon Creek	Gila robusta	Unknown	28
Carrizo Creek	Gila robusta	Unknown	28
Cedar Creek	Gila robusta	Unknown	30
Cherry Creek	Gila robusta	Stable-Threatened	31
Christopher Creek	Gila nigra	Extirpated	32
Cibecue Creek	Gila robusta	Unknown	32
Corduroy Creek	Gila robusta	Unknown	33
Gordon Creek	Gila nigra	Stable-Threatened	35
Gun Creek		Unstable-Threatened	36
	Gila nigra	Stable-Threatened	30
Haigler Creek	Gila nigra		
Horton Creek	Gila nigra	Extirpated	38
Marsh Creek	Gila nigra	Stable-Threatened	39

Arizona Game and Fish Department

Table 4 (continued	d). Roundtail and headwater	chub population status	in the lower Colorado
River basin.			
Stream	Current Taxonomic	Current Population	Stream number (Fig. 2
	Designation	Status	and Fig. 3)
	Salt River Drain	age (continued)	
Rye Creek	Gila nigra	Extirpated	40
Rock Creek	Gila nigra	Stable-Threatened	41
Salome Creek	Gila robusta	Unstable-Threatened	42
Salt River	Gila robusta	Unstable-Threatened	43
Salt River (on	Gila robusta	Unknown	44
Reservation)			
Spring Creek	Gila nigra	Stable-Threatened	45
Tonto Creek	Gila nigra	Unstable-Threatened	46
White River	Gila robusta	Unknown	47
	Verde Rive		
Deadman Creek	Gila nigra	Stable-Secure	48
Dry Beaver Creek	Gila robusta	Extirpated	49
East Verde River	Gila nigra	Unstable-Threatened	50
Fossil Creek	Gila robusta and Gila nigra	Unstable-Threatened	51
Oak Creek	Gila robusta	Unstable-Threatened	52
Verde River	Gila robusta	Unstable-Threatened	53
Webber Creek	Gila nigra	Unstable-Threatened	54
West Clear Creek	Gila robusta	Stable-Threatened	55
Wet Beaver Creek	Gila robusta	Unstable-Threatened	56
Wet Bottom Creek	Gila nigra	Unknown ¹	57

NGTR 186: Roundtail Chub Status Survey of the Lower Colorado River Basin

¹ Although the current statuses of these populations are unknown, chubs are still found in these streams. See Site-Specific Distribution and Status section for more information.

It is estimated that roundtail and headwater chubs historically occupied approximately 5000 km of streams in the lower Colorado River basin. Roundtail and headwater chubs no longer occur in approximately 3300 km of their historic range. The current population status of chubs in 700 km of historic range is currently unknown (mainly due to access restrictions on Reservation lands). It is estimated that roundtail and headwater chubs currently occupy approximately 1000 km of streams in the lower Colorado River basin (Table 5).

Table 5. Estimated historic and current ranges (in linear stream km) of the roundtail and headwater chubs in the lower Colorado River basin.						
Species of chub	Estimated historic range	Estimated range with an unknown current population status (km & % of historic range)	Estimated current range (km and % of estimated historic range currently occupied)	Estimated reduction in range (km and % of estimated historic range that no longer contains chubs)		
Gila robusta	4500 km	650 km (14%)	800 km (18%)	3050 km (68%)		
Gila nigra	500 km	50 km (10%)	200 km (40%)	250 km (50%)		
Both Species	5000 km	700 km (14%)	1000 km (20%)	3300 km (66%)		

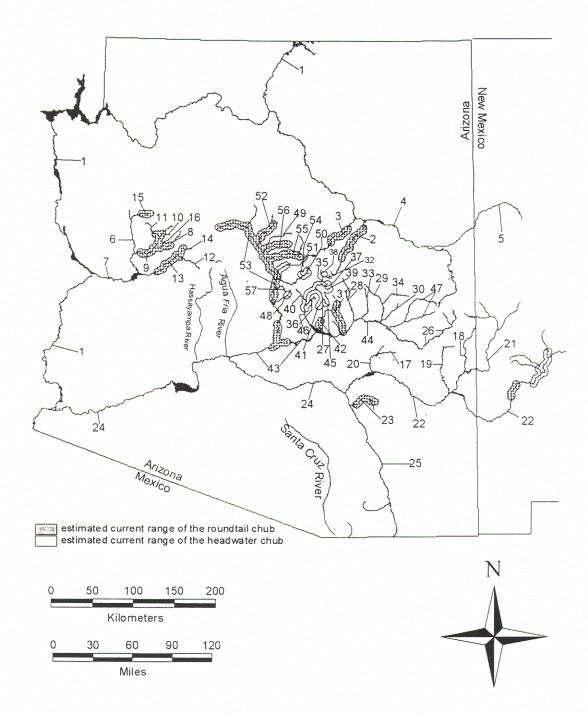


Figure 2. Current distribution of roundtail and headwater chubs in the lower Colorado River basin (roundtail and headwater chubs' distribution from Minckley and DeMarais 2000). Stream numbers are listed in Table 4.

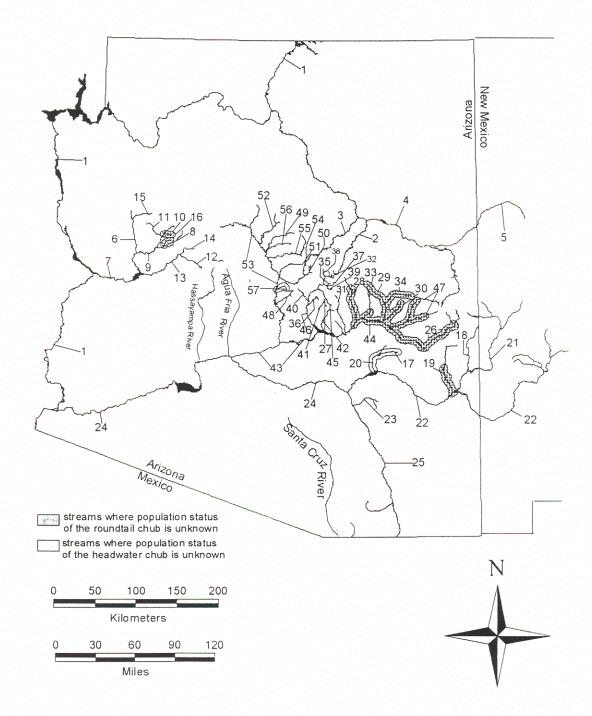


Figure 3. Streams with an unknown current distribution of roundtail and headwater chubs in the lower Colorado River basin (roundtail and headwater chubs' distribution from Minckley and DeMarais 2000). Stream numbers are listed in Table 4.

Arizona Game and Fish Department	January 2002
NGTR 186: Roundtail Chub Status Survey of the Lower Colorado River Basin	Page 86

There are few accounts of historic abundance of roundtail chubs, although Minckley (1973) and Holden and Stalnaker (1975) describe the roundtail chub as typically common throughout much of its historic range. Currently, abundance of chubs is still poorly documented based on lack of sufficient quantifiable data. Populations sampled during the project in which abundance estimates were made are based on the following qualitative categories: abundant, common, uncommon, rare, or absent (Table 6).

		ail and headwater chubs in streams sampled	
Stream	Sampled By	Reach Sampled – Location, T/R/S, UTM's	Abundance
Boulder Creek	ASU	Near confluence of Warm Spring Creek, T15N R9W Sec. 24, UTM=3833886 N 302637 E	Abundant
Burro Creek	ASU	At 6 mile crossing, above road, T14N R10W Sec. 7, UTM=3826918 N 284195 E	Common
Buzzard Roost Creek	AGFD	Downstream of Buzzard Roost Ranch, T8N R12E Sec. 24, UTM=3764078 N 492987 E	Locally abundant
Coon Creek	AGFD	Upstream and downstream of Coon Springs, T5N R14E Sec. 15, UTM=3736787 N 509369 E	Absent
Dry Beaver Creek	AGFD	Throughout	Absent
East Verde River	AGFD	Above Webber Creek, T11N R10E Sec. 9, UTM=3797257 N 470060 E	Rare
East Verde River	AGFD	Below Dollbaby Ranch, T10N R9E Sec. 18, UTM=3785877 N 455866 E	Absent
East Verde River	ASU	At First Crossing T 11N R 10E Sec. 35, UTM=3799380 N 472912 E	Abundant
East Verde River	ASU	At Crackerjack Ridge T11N R 9E Sec. 24, UTM=3793766 N 464564 E	Absent
Gordon Creek	AGFD	Above Ellinwood Ranch, T10N R13E Sec. 16 NW4, UTM=3786067 N 497552 E	Common
Gun Creek	AGFD	Middle, T8N R11E Sec. 9 SE4, UTM= 3767183 N 478865 E	Absent
Gun Creek	AGFD	Lower, T7N R10E Sec. 1 NE4, UTM=3759779 N 473638 E	Uncommon
Haigler Creek	AGFD	1 mile above of Marsh Creek, T10N R13E Sec. 15 SW4, UTM=3784708 N 499611 E	Absent
Marsh Creek	AGFD	Below Marsh Creek Ranch, T10N R13E Sec. 33 UTM=3780121 N 497832 E	Abundant
Oak Creek	AGFD	1 mile Above Highway 179 bridge, T17N R6E Sec. 8, UTM=3858948 N 431070 E	Rare
Oak Creek	AGFD	About 200m below Highway 179 bridge, T17N R6E Sec. 18, UTM=3857641 N 430328 E	Rare
Oak Creek	AGFD	At Huckaby Trail, T17N R6E Sec. 4, UTM=3860236 N 432281 E	Absent
Oak Creek	AGFD	At Huckaby Trail, T17N R6E Sec. 4, UTM=3860236 N 432281 E	Absent
Oak Creek	AGFD	At Chavez Crossing, T17N R6E Sec. 19 NW4, UTM=3855836 N 428972 E	Absent
Rock Creek	AGFD	Upper at J/X Ranch, T7N R12E Sec. 3, UTM=3759188 N 489305 E	Abundant

Arizona Game and Fish Department

1999-2001. Stream	Sampled By	Reach Sampled – Location, T/R/S, UTM's	Abundance
Rock Creek	AGFD	At F.R. 485 crossing, T8N R12E Sec. 12, UTM=3767223 N 492997 E	Abundant
Rye Creek	AGFD	Between F.R. 184 and Tonto Creek confluence, T8N R10E Sec. 14, UTM=3766298 N 472420 E	Absent
Salome Creek	AGFD	Between Indian Camp and Little Turkey Creek, T7N R13E Sec. 29, UTM=3752466 N 496636 E	Absent
Salome Creek	AGFD	Near Dutchwoman Butte, T5N R12E Sec. 22, UTM=3736111 N 488829 E	Uncommon
Santa Maria River	ASU	Junction of Kirkland and Sycamore Creek, T14N R7W Sec. 21, UTM=3823192 N 316965 E	Uncommon
Santa Maria River	ASU	Above highway 96 bridge, T13N R8W Sec. 1, UTM=3818058 N 312392 E	Uncommon
Spring Creek	AGFD	At Spring Creek Ranch pond, T8N R13E Sec. 17, UTM=3765300 N 496067 E	Abundant
Spring Creek	AGFD	Below Spring Creek Ranch, T8N R13E Sec. 17, UTM=3765346 N 496016 E	Abundant
Spring Creek	AGFD	At Spring Creek Mine, T9N R12E Sec. 36, UTM=3771033 N 492962 E	Common
Sycamore Creek	ASU	At Scott's Basin, T14.5N R7W Sec. 25, UTM=3831090 N 322153 E	Common
Tonto Creek	ASU	At Bear Flat, T11N R11.5E Sec. 24, UTM=3793444 N 493811 E	Absent
Trout Creek	AGFD	Middle, T19N R12W Sec. 35, UTM=3874086 N 269748 E	Absent
Trout Creek	AGFD	Near confluence with Ash Creek, T19N R11W Sec. 28, UTM=3875708 N 276796 E	Rare
Trout Creek	AGFD	Near confluence with McGee Wash, T19N R11W Sec. 27, UTM=3875522 N 278298 E	Rare
Webber Creek	AGFD	Upper, at confluence with Patton Spring Draw, T12N R9E Sec. 14, UTM=3808911 N 466048 E	Absent
Webber Creek	AGFD	Near confluence with East Verde, T11N R10E Sec. 4, UTM=3797794 N 469299 E	Uncommon
West Clear Creek	AGFD	Tramway Trail and above, T14N R9E Sec. 32, UTM=3823627 N 461943 E	Common
Wilder Creek	AGFD	At and below Wilder Spring, T15N R8W Sec. 6, UTM=3842443 N 305073 E	Abundant

CURRENT AND FUTURE THREATS

Stream specific threats can be found in text within each stream site assessment. In general, native fish species in Arizona are declining due to habitat alterations (diversions, domestic and agricultural use, reduced flow due to groundwater pumping, loss of riparian areas due to land use practices), and impacts from nonnative fishes and crayfish (Miller 1961, Minckley 1973, Pister 1981, Moyle et al. 1986, Minckley and Deacon 1991, Douglas et. al 1994). Nonnative fish introductions and habitat alterations (human and natural) are considered the main causes for roundtail chub population decreases in New Mexico (Bestgen and Propst 1989). As early as the

Arizona Game and Fish Department	January 2002
NGTR 186: Roundtail Chub Status Survey of the Lower Colorado River Basin	Page 88

turn of the century, Chamberlain (1904) identified cattle grazing, erosion, and water diversions for irrigation and mining as causes of water quality problems resulting in the decline and extinction of Southwestern fishes. Platts (1991) concluded that livestock grazing negatively impacts riparian habitats and fish populations. Unmanaged livestock practices trample stream banks, compact soils, and remove protective riparian vegetation from the stream banks. This results in increased erosion, sedimentation, water temperatures, and decreased habitat quality for native fish species (Krueper 1996). Watershed abuse, such as overgrazing, causes arroyo cutting, erosion and disappearance of riparian vegetation; direct results of a lowered water table and increased erosion (Rinne and Minckley 1991).

Several nonnative fish species have been documented to negatively affect native fish populations. The red shiner is known to compete with native southwestern cyprinids (Minckley and Deacon 1968, Minckley 1973, USFWS 1989, Douglas et al. 1994), and prey on larval fishes (Ruppert et al. 1993). In some Southwestern rivers, red shiners appear to be replacing native fishes within a short amount of time after their introduction into a system. Data taken from fixed stations on the upper Verde River shows an alarming trend with the reduction of native fish abundance corresponding with an explosion in population size of red shiners (Stefferud 2000). Bestgen and Propst (1989) reported that smallmouth bass, flathead catfish, and channel catfish were the species that most greatly impacted roundtail chub populations in New Mexico. M. Brouder (pers. comm.) found native fish remains in the stomachs of largemouth bass, smallmouth bass, green sunfish, channel catfish, and yellow bullhead. Recent surveys indicate a decline in roundtail chubs and other native fishes in the Salt River above Roosevelt Lake, with an increase in flathead and channel catfish numbers (Creef and Clarkson 1993, Jahrke and Clark 1999).

At least two species of crayfish (*Procambaris clark*i and *Orconectes virilis*) have been introduced in to Arizona aquatic systems. Crayfish negatively impact native fishes and aquatic habitats (Lorman and Magnuson 1978, Lodge et al. 1986, Lodge and Lorman 1987, Hanson et al. 1990, Olsen et al. 1991, Miller et al. 1992, Lodge et al. 1994). To increase public awareness of the negative impacts of crayfish, and to discourage further introductions of crayfish, the Arizona Game and Fish Commission passed a regulation banning the live transportation of crayfish in the state, except for a small part of southwestern Arizona (AGFD 2002).

Development, water diversions, and increased ground water pumping are an increasing problem in survivability of native fish populations throughout the state. Groundwater pumping for irrigation and development has lowered the water table more than 200 meters in some streams (Rinne and Minckley 1991). Roundtail chub habitat is essentially eliminated as flows drop below 0.3 cms (10 cfs) (USFWS 1989). The city of Prescott is working on a project to pump groundwater from the Big Chino aquifer and transport it to the city through a series of pipes. The project is scheduled to be completed in the next five years, and mitigation discussions have already begun in the event that the groundwater pumping alters base flows in the Verde River (P. Sponholtz, pers. comm.). Expansion of all communities in the Gila River basin will bring the need for more water, and groundwater pumping can be expected to increase to meet the demands of the growing communities (USFWS 1989).

GAPS IN KNOWLEDGE

Gaps in knowledge include:

- 1) The current status of all populations on reservation waters is unknown.
- 2) Although sampled regularly and presumed to be *Gila nigra*, no museum collections were found for the Middle Fork Gila River.
- 3) Reference by Kobetich (1974) raises the question about a possible roundtail chub population that once occurred in Silver Creek, tributary to the Little Colorado River.

MANAGEMENT OPTIONS

Stream specific management options can be found in text within each stream site assessment (where applicable). Overall management options include:

- 1) The existing range of variation among *Gila* should be preserved, regardless of taxonomic status or ultimate evolutionary origin, so as to preserve maximum genetic diversity and the species adaptive capabilities (DeMarais 1992, 1995; Weedman et al. 1996).
- 2) The American Fisheries Society will recognize *Gila nigra* in the 2002 edition of *Common and scientific names of fishes from the United States, Canada, and Mexico* (J. Nelson, pers. comm.). The Arizona Game and Fish Commission should add *Gila nigra* to Commission Order 40 (Fish) and other agency literature.
- 3) Current existing fishing regulations for roundtail chub (1 chub/day, >13 inches) likely does not have a severe negative impact on the roundtail chub population (Brouder et al. 2000). In the smaller, headwater habitats that headwater chubs occupy, many fish will not attain legal-take sizes of 13 inches (ca. 330 mm). Therefore, angling is not likely to have a negative impact on headwater chub populations either, and to avoid confusion in specimen identification (identifying individual specimens as roundtail or headwater chubs is difficult, if not impossible), the headwater chub should be managed under the same angling regulations as the roundtail chub.
- 4) Growth is continuing at an alarming rate in areas that were until recently considered too remote to sustain development. Many areas will increasingly be dependent on increased exploitation of limited groundwater supplies to support additional growth. Where possible, water rights on all AGFD properties should be secured and federal land managers should be encouraged to do likewise.

- 5) Excessive silt and other signs of instream degradation were qualitatively noted in a number of streams sampled during this survey. An important component of maintaining a healthy stream is to eliminate or reduce abuses to the stream channel, the riparian area, and the upland watershed environments. Such degradating factors can include ungulate grazing, recreational impacts, OHV use, and timber harvest.
- 6) Almost without exception, more thorough sampling of streams in which roundtail and headwater chubs are (or have been) found is required. Due to logistical, time and manpower constraints, and difficult terrain, sampling is very often sparse and restricted to areas that are easily accessible, which does not necessarily coincide with habitats that are ideal for chubs, and may provide inadequate information.
- 7) AGFD has identified potential stocking sites and donor streams for translocations of roundtail chubs. For example, roundtail chubs could be translocated from Cherry Creek into Ash Creek in the Salt River drainage (D. Weedman, pers. comm.).
- 8) The current status of 14% of the historic range of the roundtail and headwater chubs is unknown, mainly because Reservation waters were not sampled due to access restrictions. In order to fully understand the status of the roundtail and headwater chubs, attempts must be made to develop better working relationships with the White Mountain and San Carlos Apache Tribes.

LITERATURE CITED

- Abarca, F.J. and D.A. Weedman. 1993. Native fishes of Tonto Creek, Tonto National Forest, Arizona. Arizona Game and Fish Department, Phoenix, Arizona.
- Abbott, C.C. 1860. Descriptions of four new species of North America Cyprinidae. Proceedings Academy National Sciences Philadelphia, 12:473-474.
- Anderson, R. and P. Turner. 1977. Stream survey of the San Francisco River. Unpublished report to New Mexico Department of Game and Fish. Department of Fishery and Wildlife Science, New Mexico State University, Las Cruces, New Mexico.
- Arizona Department of Environmental Quality (ADEQ). 1993. Evaluation of activities occurring in riparian areas. Arizona Department of Environmental Quality, Nonpoint Source Unit, Water Assessment Section, Phoenix, Arizona.
- ADEQ. 1996. Arizona water quality assessment, 1996. Arizona Department of Environmental Quality, Phoenix, Arizona.
- AGFD. 1988. Threatened native wildlife in Arizona, Arizona Game and Fish Department, Phoenix, Arizona.
- AGFD. 2002. 2002 Fishing Regulations. Arizona Game and Fish Department, Information and Education Division, Phoenix, Arizona.
- Baird, S.F. and C. Girard. 1853a. Descriptions of some new fishes from the River Zuni. Proceedings of the Academy of Natural Sciences of Philadelphia, 6:368-369.
- Baird, S.F. and C. Girard. 1853b. Fishes collected by the expedition of Captain L. Sitgreaves. Pp. 148-152, pls. 1-3 in Captain L. Sitgreaves, report of an expedition down the Zuni and Colorado Rivers. Public Printer, Washington, D.C.
- Baird, S.F. and C. Girard. 1853c. Fishes. *in* Report of an Expedition down the Zuni and Colorado Rivers, by Capt. L. Sitgreaves. 32nd Congress, 2nd Session. Executive Report 59.
- Baird, S.F. and C. Girard. 1854. Descriptions of new species of fishes collected from Texas, New Mexico, and Sonora by Mr. John H. Clark, on the U.S. and Mexican Boundary Survey. Proceedings of the Academy of Natural Sciences of Philadelphia, 7:24-29.
- Barber, W.E. and W.L. Minckley. 1966. Fishes of Aravaipa Creek, Graham and Pinal counties, Arizona. Southwestern Naturalist, 11:313-324.

- Barrett, P.J. and O.E. Maughan. 1995. Spatial habitat selection of roundtail chub (*Gila robusta*) in two central Arizona streams. Southwestern Naturalist, 40(3):301-307.
- Bassett, H.M. 1962. Statewide fisheries investigations, a manipulation of environmental conditions pertaining to minor jobs of a developmental nature in District II (completion report). Dingell-Johnson Project F-7-R-5, work plan 2, Job D-II. Arizona Game and Fish Department, Phoenix, Arizona.
- Beckman, W.C. 1963. Guide to the fishes of Colorado. University of Colorado Museum, Boulder, Colorado.
- Bestgen, K.R. 1985a. Distribution, biology, and status of the roundtail chub, *Gila robusta*, in the Gila River Basin, New Mexico. M.S. thesis. Colorado State University, Fort Collins, Colorado.
- Bestgen, K.R. 1985b. Results of identification of collections of larval fish made in the upper Salt and Gila rivers, Arizona. Report for Office of Endangered Species, U.S. Fish and Wildlife Service, Albuquerque, New Mexico.
- Bestgen, K.R., D.L. Propst, and J.P. Hubbard. 1985. Roundtail chub (*Gila robusta*), Fish/CY/GI/RO: 1-2. *in* Handbook of species endangered in New Mexico. New Mexico Department of Game and Fish, Santa Fe, New Mexico.
- Bestgen, K.R., D.A. Hendrickson, D.M. Kubly, and D.L. Propst. 1987. Movements and Growth of Fishes in the Gila River Drainage, Arizona and New Mexico. Southwestern Naturalist, 32(3):351-356.
- Bestgen, K.R. and D.L. Propst. 1989. Distribution, status and notes on the ecology of *Gila robusta* (Cyprinidae) in the Gila River drainage, New Mexico. Southwestern Naturalist, 34(3):402-412.
- Brouder, M.J. 1999. Relationship between length of roundtail chub and infection intensity of Asian fish tapeworm *Bothriocephalus acheilognathi*. Journal of Aquatic Animal Health, 11:302-304.
- Brouder, M.J. 2001. Effects of flooding on recruitment of roundtail chub, *Gila robusta*, in a southwestern river. The Southwestern Naturalist, 46(3):302-310.
- Brouder, M.J., D.D. Rogers, and L.D. Avenetti. 2000. Life history and ecology of the roundtail chub *Gila robusta*, from two streams in the Verde River basin. Arizona Game and Fish Department, Research Branch, Technical Guidance Bulletin No.3, Phoenix, Arizona.

- Bryan, S.D., and A.T. Robinson. 2000. Population characteristics and movement of roundtail chub in the lower Salt and Verde rivers, Arizona. Final Report submitted to the Bureau of Reclamation. Cooperative Agreement No. 98-FG-32-0240. Arizona Game & Fish Department, Phoenix, Arizona.
- Bryan, S.D., A.T. Robinson, and M.J. Fry. 2000. Native-nonnative fish interactions in the lower Salt and Verde rivers. Final Report submitted to the Bureau of Reclamation. Cooperative Agreement No. 98-FG-32-0240. Arizona Game and Fish Department, Phoenix, Arizona.
- Carter, J.G., V.A. Lamarra, and R.Ryel. 1986. Drift of larval fishes in the Upper Colorado River. Journal Freshwater Ecology, 3(4): 567-577.
- Chamberlain, F.W. 1904. Unpublished Arizona field notes. Smithsonian Institution, Washington, D.C.
- Cockerell, Theodore D.A. 1908. The Fishes of the Rocky Mountain Region. University Colorado Studies 5:159-179.
- Cole, G.A. 1968. Desert Limnology. Pp. 423-485 in G.W. Brown, Jr. (ed.), Desert Biology. Vol. 1, Academic Press Inc., New York.
- Cooper, L. 1979. AGFD memo from Leonard Cooper to Jim Novy, regarding Fish Survey Salome Creek, June 30, 1979. Arizona Game and Fish Department, Phoenix, Arizona.
- Cope, E.D. 1871. Recent reptiles and fishes. Report on the reptiles and fishes obtained by the naturalists of the expedition. *in* F.V. Hayden (ed.), Part IV: Special reports. Preliminary report of the U.S. geological survey of Wyoming and portions of contiguous territories. Washington 1872:432-442.
- Cope, E.D. and H.C. Yarrow. 1875. Report upon the collection of fishes made in portions of Nevada, Utah, California, Colorado, New Mexico, and Arizona, during the years 1871, 1872, 1873, and 1874. Report Geography and Geology Exploration and Survey West of the 100th Meridian (Wheeler's Survey), 6:635-703, pls. 26-32.
- Creef, E.D. and R.W. Clarkson. 1993. Razorback sucker (*Xyrauchen texanus*) and Colorado squawfish (*Ptychocheilus lucius*) monitoring, Verde and Salt rivers, Arizona, 1991-1993.
 Completion report to U.S. Fish and Wildlife Service on Project E5-4, Job 7, Title VI of the Endangered Species Act. Arizona Game and Fish Department, Phoenix, Arizona.
- Deacon, J.E., G. Kobetich, J.D. Williams, and S. Contreras. 1979. Fishes of North America, Endangered, threatened, or of special concern. Fisheries, 4(2): 29-44.

- DeMarais, B.D. 1986. Morphological Variation in *Gila* (Pisces, Cyprinidae) and Geologic History: Lower Colorado River Basin. M.S. thesis. Arizona State University, Tempe, Arizona.
- DeMarais, B.D. 1992. Genetic relationships among fishes allied to the genus *Gila* (Teleostei: Cyprinidae) from the American southwest. Ph.D. dissertation. Arizona State University, Tempe, Arizona.
- DeMarais, B.D. 1995. Taxonomic history and status of the Gila chub, *Gila intermedia* (Girard). Report to Arizona Game and Fish Department, Nongame and Endangered Wildlife Program Phoenix, Arizona.
- Desert Fishes Recovery Team (DFRT). 1989. Minutes Desert Fishes Recovery Team, Tempe, Arizona, January 26-27, 1989.
- DFRT. 1992. Minutes Desert Fishes Recovery Team, Phoenix, Arizona, February 5-6, 1992.
- DFRT. 1993. Minutes Desert Fishes Recovery Team, Phoenix, Arizona, February 24, 1993.
- DFRT. 1996. Minutes Desert Fishes Recovery Team, Tempe, Arizona, June 25, 1996.
- Dorum, D.B., K.L. Young, and T.B. Johnson. 1996. Survey results of selected streams within the Gila, Verde, and Little Colorado river basins. Nongame and Endangered Wildlife Program Technical Report. Arizona Game and Fish Department, Phoenix, Arizona.
- Douglas, M.E., P.C. Marsh, and W.L. Minckley. 1994. Indigenous fishes of western north America and the hypothesis of competitive displacement: *Meda fulgida* (Cyprinidae) as a case study. Copeia, 1994(1):9-19.
- Duncan, B.J. 1997a. Arizona Game and Fish Department, April 09 AGFD file report from Brad Duncan (Region 6 Fisheries Technician) to files. Arizona Game and Fish Department, Phoenix, Arizona.
- Duncan, B.J. 1997b. AGFD Spot-check survey summary of Salome Creek "The Jug". October 30, 1997. Arizona Game and Fish Department, Region VI, Mesa, Arizona.
- Edwards, G. 1973. AGFD memo from Gary Edwards to Mike Yeager, regarding Preliminary Inventory of Salome Creek, May 29, 1973. Arizona Game and Fish Department, Phoenix, Arizona.
- Evermann, B.W. and C. Rutter. 1895. The fishes of the Colorado Basin. Bulletin U.S. Fisheries Commission, 15:473-486.

- Gee, M.A. 1938. Memorandum for Regional Forester. Plans Apache (National Forest): Lake and Stream Surveys. May 12, 1938. Albuquerque, New Mexico.
- Gilbert, C.H. and N.B. Scofield. 1898. Notes on a collection of fishes from the Colorado Basin in Arizona. Proceedings U.S. National Museum, 20:487-499 (plates XXXVI-XXXIX).
- Girard, C. 1856. Researches upon the cyprinoid fishes inhabiting the fresh waters of the United States of America, west of the Mississippi Valley, from specimens in the Museum of the Smithsonian Institution. Proceedings Academy National Sciences Philadelphia, 8:165-213.
- Girard, C. 1859. Ichthyology of the boundary. *in* W.H. Emory (ed.), U.S. and Mexican boundary survey under the order of Lieut. Col. W.H. Emory, Major, First Cavalry, and U.S. Commissioner. Report on U.S. and Mexican Boundary Survey, 2:1-85, 41 pls.
- Girmendonk, A.L. and K.L. Young. 1997. Status review of the roundtail chub (*Gila robusta*) in the Verde River basin. Technical Report No. 114. Nongame and Endangered Wildlife Program, Arizona Game and Fish Department, Phoenix, Arizona.
- Gunther, A. 1868. Catalogue of fishes in the British museum, VII. (reprinted 1964), southeast California. U.S. Geol. Surv. Prof. Pap. 400-B:B276-B277.
- Hanson, J.M., P.A. Chambers, and E.E. Prepas. 1990. Selective foraging by the crayfish *Orconectes virilis* and its impact on macroinvertebrates. Freshwater Biology, 24:69-80.
- Harlow, D.L. 1999. Memorandum Candidate Status for roundtail chub, January 14, 1999. U.S. Fish and Wildlife Service, Arizona Ecological Services Field Office, Phoenix, Arizona. 2 pp. + attachment.
- Hemphill, J.E. 1953. Toxaphene as a fish toxin? Arizona Game and Fish Commission, Regional Papers. Arizona Game and Fish Department, Phoenix, Arizona.
- Hemphill, J.E. 1954. Toxaphene as a fish toxin. The Progressive Fish-culturist, 16(1):41-42.
- Hendrickson, D.A., W.L. Minckley, R.R. Miller, D.J. Siebert, and P.H. Minckley. 1981. Fishes of the Rio Yaqui basin, Mexico and United States. Arizona-Nevada Academy of Science 15:65-106.
- Henshaw, H.W. 1875. Appendix I-1-II. Zoological Report, Field season of 1874. Notes by H.W. Henshaw, ornithologist. *in* Appendix L L. Annual report of Lieutenant George M. Wheeler, Corps of Engineers, for the fiscal year ending June 30, 1875. 44th Congress, 1st Session, Executive Document 1, part 2, volume I 1. Pp. 1069-1070.

- Hilwig, K. 2000. Wilder Creek, 18B spot check. Inter-office memo to Andy Clark, AGFD Region 3 Fisheries Program Manager; May 15, 2000. Arizona Game and Fish Department, Kingman, Arizona.
- Holden, P.B. and C.B. Stalnaker. 1970. Systematic studies of the cyprinid genus *Gila* in the upper Colorado River basin. Copeia, 3:409-420.
- Holden, P.B. and C.B. Stalnaker. 1975. Distribution and abundance of mainstem fishes of the Middle and Upper Colorado River basins, 1967-1873. Transactions American Fisheries Society, 104:217-231.
- Jahrke, E. and D.A. Clark. 1999. Razorback sucker and Colorado pikeminnow reintroduction and monitoring in the Salt and Verde rivers. Nongame and Endangered Wildlife Program Technical Report 147. Arizona Game and Fish Department, Phoenix, Arizona.
- James, A.E. 1968. *Lernaea* (copepod) infection of three native fishes from the Salt River basin, Arizona. M.S. thesis. Arizona State University, Tempe, Arizona.
- Jones, T.R., A. Adil, J. DeGroot, J. Gillis, G. Lee, J. Sluyter, K. Veatch and R. Vrtis. 1999. A Comparison of fish communities at Fossil Creek; report of a 1998 "fall fish count". Unpublished report, AGFD files.
- Jordan, D.S. and B.W. Evermann. 1896. The fishes of North and Middle America. Part 1. Bulletin U.S. National Museum, 47:1-1240.
- Jordan, D.S., B.W. Evermann, and H.W. Clark. 1930. Checklist of the fishes and fish-like vertebrates of North and Middle America north of the northern boundary of Venezuela and Colombia. Report U.S. Fisheries Commission, Part 2, Appendix 10:1-670.
- Jordan, D.S. and C.H. Gilbert. 1883. Synopsis of the fishes of North America. Bulletin U.S. National Museum, 16:I-vi + 1-1018.
- Kaeding, L.R., B.D. Burdick, P.A. Schrader, and C.W. McAda. 1990. Temporal and spatial relations between the spawning of humpback chub and roundtail chub in the Upper Colorado River. Transactions American Fisheries Society, 119:135-144.
- Karp, C.A. and H.M. Tyus. 1990. Humpback chub (*Gila cypha*) in the Yampa and Green Rivers, Dinosaur National Monument, with observations on roundtail chub (*G. robusta*) and other sympatric fishes. Great Basin Naturalist 50(3):257-264.
- Kepner, W.G. 1979. Aquatic inventory of the upper Bill Williams Drainage, Yavapai and Mohave Counties, Arizona. U.S. Department of the Interior, BLM Technical Note No. 352, Denver, Colorado.

- Kepner, W.G. 1980. Aquatic inventory of the Bill Williams and Hassayampa drainages, Maricopa, Yavapai and Yuma counties, Arizona. U.S. Department of the Interior, BLM Technical Note No. 354, Denver, Colorado.
- Kobetich, G. 1974. Reports from Great Basin Area Coordinators concerning status of habitats and species, and other matters relating to biological integrity: Lower Colorado. 6:148-149. *in* 1983. Proceedings of the Desert Fishes Council, the Third – Ninth Annual Symposia; Vol.s III – IX. E.P. Pister (ed.).
- Koster, W.J. 1957. Guide to the fishes of New Mexico. University of New Mexico Press, Albuquerque, New Mexico.
- Kubacki, M.F. 1997. AGFD inter-office memo to T.A. Liles, reporting Trout Creek Fish Kill preliminary results; July 14, 1997.
- LaRivers, I. 1952. A key to Nevada fishes. Bulletin Southern California Academy of Science, 51:86-102.
- LaRivers, I. 1962. Fishes and fisheries of Nevada. Nevada State Printing Office, Carson City, Nevada.
- LaRivers, I. 1994. Fishes and fisheries of Nevada. Reprint plus additions: Forward by Gary Vinyard and James E. Deacon. Current nomenclature and status of Nevada fishes by Craig Stockwell. University of Nevada Press, Reno, Nevada.
- Leon, S.C. 1994. Surveys for loach minnow in Carrizo Creek of the Fort Apache Indian Reservation, 1994. Final Report to White Mountain Apache Tribe, Whiteriver, Arizona, and U.S. Fish and Wildlife Service, Albuquerque, New Mexico.
- Lister, T. 1991. Arizona Game and Fish Department, April 10 inter-office memo from Tom Lister, Wildlife Manager. Arizona Game and Fish Department, Phoenix, Arizona.
- Lodge, D.M., M.W. Kershner, J.E. Aloi, and A.P. Covich. 1994. Effects of an omnivorous crayfish (*Orconectes rusticus*) on freshwater littoral food web. Ecology, 75:1265-1281.
- Lodge, D.M., T.K. Kratz, and G.M. Capelli. 1986. Long-term dynamics of three crayfish species in Trout Lake, Wisconsin. Can. J. Fish.. Aquat. Science, 43:993-998.
- Lodge, D.M., and J.G. Lorman. 1987. Reductions in submersed macrophyte biomass and species richness by the crayfish *Orconectes rusticus*. Can. J. Fish. Aquat. Sci. 44:591-597.
- Lorman J.G. and J.J. Magnuson. 1978. The role of crayfishes in aquatic ecosystems. Fisheries, 3:6-8.

- Madsen, M.J. 1935a. A biological survey of streams and lakes of Tonto National Forest, Arizona. Department of Commerce, Bureau of Fisheries, Washington, D.C.
- Marsh, P.C. 1997a. Age estimation from otoliths of roundtail chub *Gila robusta*, from the Verde River, Arizona. Final Report. Arizona Game and Fish Department, Phoenix, Arizona.
- Marsh, P.C. 1997b. Status of loach minnow in the Black River drainage, Arizona. Final report, Fed. Grant 6-FG-32-00710 to Bureau of Reclamation, Phoenix, Arizona.
- Marsh, P.C. 2001. Scientific Collecting Permit Report. Arizona Game and Fish Department, Nongame and Endangered Wildlife Program, Phoenix, Arizona.
- Marsh, P.C., J.E. Brooks, D.A. Hendrickson, and W.L. Minckley. 1990. Fishes of Eagle Creek, Arizona, with records for threatened spikedace and loach minnow (Cyprinidae). Journal of the Arizona-Nevada Academy of Science, 23(2):107-116.
- Miller, D. 1996. Fisheries Survey Report of the Gila River East Fork within the Gila National Forest, New Mexico June 3-6, 1996. Western New Mexico University, Silver City, New Mexico.
- Miller, J.E., J.F. Savino, and R.K. Neely. 1992. Competition for food between crayfish (*Orconectes virilis*) and the slimy sculpin (*Cottus cognatus*). Journal of Freshwater Ecology, 7:127-137.
- Miller, R.R. 1945. A new cyprinid fish from southern Arizona, and Sonora, Mexico, with description of a new subgenus of *Gila* and a review of related species. Copeia, 1945:104-110.
- Miller, R.R. 1946. *Gila cypha*, a remarkable new species of cyprinid fish from the lower Colorado River basin, Arizona. Journal Washington Academy Science, 36:206-212.
- Miller, R.R. 1961. Man and the changing fish fauna of the American Southwest. Paper Michigan Academy of Sciences, Arts, Letters, 46:365-404.
- Miller, R.R. 1965. Quaternary freshwater fishes of North America. pp. 569-581 *in* H.E. Wright, Jr. and D.G. Grey, editors. The Quaternary of the United States. Princeton University Press, Princeton, New Jersey.
- Miller, R.R. 1972. Threatened freshwater fishes of the United States. Transactions of the American Fisheries Society, 1972:239-252.

- Miller, R.R. and C.H. Lowe. 1964. Part 2, An annotated checklist of the fishes of Arizona. pp. 133-151 *in* C.H. Lowe editor. The vertebrates of Arizona. University of Arizona Press, Tucson Arizona.
- Minckley, C.O. 1996. Observations on the biology of the Humpback Chub in the Colorado River Basin 1908-1990. Report to Bureau of Reclamation, Upper Colorado River Region, Salt Lake City, Utah.
- Minckley, W.L. 1973. The fishes of Arizona. Arizona Game and Fish Department. Phoenix Arizona.
- Minckley, W.L. 1979. Aquatic habitats and fishes of the lower Colorado River, Southwestern United States. Final Report to Bureau of Reclamation, Lower Colorado Region, contract no: 14-06-300-2529.
- Minckley, W.L. 1981. Ecological studies of Aravaipa Creek, central Arizona, relative to past, present, and future uses. Final Report, U.S. Bureau of Land Management, Safford, Arizona.
- Minckley, W.L. 1985. Native fishes and natural aquatic habitats in U.S. Fish and Wildlife Service Region II, west of the Continental Divide. Report to the U.S. Fish and Wildlife Service, Division of Endangered Species, Albuquerque New Mexico.
- Minckley, W.L. 1999. Frederic Morton Chamberlain's 1904 survey of Arizona fishes, with annotations. Journal of the Southwest, 41:177-237.
- Minckley, W.L. and R.W. Clarkson. 1979. IV. C. Fishes. Pp. 510-531 in W.L. Minckley and M.R. Sommerfeld, editors. Resource inventory of the Gila River complex, eastern Arizona. Final Report to BLM, Safford District, Contract No. YA-512-CT6-216, Safford, Arizona.
- Minckley, W.L. and J.E. Deacon. 1968. Southwestern fishes and the enigma of "Endangered Species." Science, 159:1424-1432.
- Minckley, W.L. and J.E. Deacon (eds.). 1991. Battle against extinction: native fish management in the American West. The University of Arizona Press, Tucson, Arizona.
- Minckley, W.L. and B.D. DeMarais. 2000. Taxonomy of chubs (Teleostei, Cyprinidae, Genus *Gila*) in the American Southwest with Comments on Conservation. Copeia, 2000(1):251-256.

- Minckley, W.L., D.A. Hendrickson, and C.E. Bond. 1986. Geography of western North American freshwater fishes: Descriptions and relationships to intracontinental tectonism *in* The zoogeography of North American freshwater fishes, (eds.) C.H. Hocutt and E.O. Wiley. John Wiley, New York. Pp. 519-613.
- Minckley, W.L. and G.K. Meffe. 1987. Differential Selection by Flooding in stream-fish communities of the arid American Southwest. In: J.W. Matthews and D.C. Heins (eds.) Community and Evolutionary Ecology of North American Stream Fishes. University of Oklahoma, Norman, Oklahoma.
- Montgomery, W.L., W.C. Leibfried, and G.G. Hardwick. 1994. Beaver Creek aquatic study for Montezuma Castle National Monument: fish and herpetofauna. Second Annual Report, March 15, 1994. Northern Arizona University, Flagstaff, Arizona.
- Morgan, K., T.D. Fresques, T.A. Liles, and F.M Esparza. 1997. Native fish surveys of the Burro Creek drainage, and associated tributaries. AGFD Technical Report. Fisheries, Region 3, Kingman, Arizona.
- Moyle, P.B., H.W. Li, and B.A. Barton. 1986. The Frankenstein effect: Impact of introduced fishes on native fishes in North America. pp. 415-426 *in* R.H.Stroud, editor. Fish culture in fisheries management. American Fisheries Society, Bethesda, Maryland.
- Mpoame, M. 1981. Parasites of some fishes native to Arizona and New Mexico, with ecological notes. Ph.D. dissertation, Arizona State University, Tempe, Arizona.
- Muth, R.T., C.M. Haynes, and C.A. Carlson. 1985. Culture of roundtail chubs, *Gila robusta robusta* (Cyprinidae), through the larval period. The Southwestern Naturalist, 30:152-154.
- Nearing, R. and D. Hoff. 1995. Arizona military installations: 1752-1922. Presidios, camps and forts. Gem Publishing Company, Tempe, Arizona.
- Neve, L.L. 1976. The life history of the roundtail chub, *Gila robusta grahami*, at Fossil Creek, Arizona. M.S. thesis. Northern Arizona University, Flagstaff, Arizona.
- Olsen, T.M., D.M. Lodge, G.M. Capelli, and R.J. Houlihan. 1991. Mechanisms of impact on an introduced crayfish (*Orconectes rusticus*) on littoral congeners, snails, and macrophytes. Can. J. Fish. Aquat. Sci. 48:1853-1861.
- Parish, R. 1974. Fisheries inventory of lower Gila River. New Mexico Department of Game and Fish, Santa Fe, New Mexico.

- Pister, E.P. 1981. The conservation of desert fishes. Pp. 411-446. *in* R.J. Naiman and D.L. Soltz, eds. Fishes in North American deserts. Wiley-Interscience, New York, New York.
- Platts, W.S. 1991. Livestock grazing. Pp. 389-423 *in* W.R. Meehan, editor. Influences of forest and rangeland management on salmonid fishes and their habitats. American Fisheries Society Special Publication 19. Bethesda, Maryland.
- Propst, D.L. 1999. Threatened and endangered fishes of New Mexico. Technical Report No. 1. New Mexico Department of Game and Fish, Santa Fe, New Mexico. 84 pp.
- Propst, D.L., K.R. Bestgen, and C.W. Painter. 1986. Distribution, status, biology, and conservation of the spikedace (*Meda fulgida*) in New Mexico. Endangered Species Report No. 15, U.S. Fish and Wildlife Service, Albuquerque, New Mexico.
- Propst, D.L., K.R. Bestgen, and C.W. Painter. 1988. Distribution, status, biology, and conservation of the loach minnow (*Tiaroga cobitis*) in New Mexico. Endangered Species Report No. 17, U.S. Fish and Wildlife Service, Albuquerque, New Mexico.
- Rinne, J.N. 1969. Cyprinid fishes of the genus *Gila* from the lower Colorado River basin. M.S. thesis. Arizona State University, Tempe, Arizona.
- Rinne, J.N. 1976. Cyprinid fishes of the genus *Gila* from the lower Colorado River basin. Wasmann Journal Biology, 34(1):65-107.
- Rinne, J.N. 1992. Physical habitat utilization of fish in a Sonoran Desert stream, Arizona, southwestern United States. Ecology of Freshwater Fishes, 1:35-41.
- Rinne, J.N. and W.L. Minckley. 1970. Native Arizona fishes, Part III-the minnows called "chubs." Arizona Wildlife Views, 17(5):12-19.
- Rinne, J.N. and W.L. Minckley. 1991. Native fishes of arid lands: a dwindling resource of the desert southwest. General Technical Report RM-206. U.S. Department of Agriculture, Forest Service, Rocky Mountain Forest and Range Experiment Station. Ft. Collins, Colorado.
- Robins, C.R., R.M. Bailey, C.E. Bond, J.E. Brooker, E.A. Lachner, R.N. Lea, and W.B. Scott. 1991. A list of common and scientific names of fishes from the United States and Canada. American Fisheries Society Special Publication, 20. Bethesda, Maryland.

- Rothrock, J.T. 1875. Appendix H 1. Preliminary botanical report, with remarks upon the general topography of the region traversed in New Mexico and Arizona; its climatology, forage-plants, timber, irrigation, sanitary conditions, &c.: by Dr. J.T. Rothrock, Acting Assistant Surgeon, United States Army *in* Appendix L L. Annual report of Lieutenant George M. Wheeler, Corps of Engineers, for the fiscal year ending June 30, 1875. 44th Congress, 1st Session, Executive Document 1, part 2, volume I 1. Pp. 1037-1048.
- Ruppert, J.B., R.T. Muth, and T.P. Nesler. 1993. Predation on fish larvae by adult red shiner, Yampa and Green Rivers, Colorado. Southwestern Naturalist, 38:397-399.
- Schreiber, D.C. and W.L. Minckley. 1981. Feeding interrelations of native fishes in a Sonoran Desert stream. Great Basin naturalist, 41 (4):409-426.
- Siebert, D.J. 1980. Movements of fishes in Aravaipa Creek, Arizona. M.S. Thesis, Arizona State University, Tempe, Arizona.
- Sigler, W.F., and R.R. Miller. 1963. Fishes of Utah. Utah Department of Fish and Game, Salt Lake City, Utah.
- Sigler, W.F., and J.W. Sigler. 1996. Fishes of Utah. University of Utah press, Salt Lake City, Utah.
- Silvey, W., and M.S. Thompson. 1978. The Distribution of Fishes in selected streams of the Apache-Sitgreaves National Forest. Final Report submitted to USDA, U.S. Forest Service, Apache-Sitgreaves National Forest, Springerville, Arizona.
- Simon, J.R. 1951. Wyoming fishes. Wyoming Game and Fish Department Bulletin, 4:1-129. Cheyenne, Wyoming.
- Smith, G.R., R.R. Miller, and W.D. Sable. 1979. Species relationships among fishes of the genus *Gila* in the Upper Colorado River drainage. Proceedings of the First Conference on Scientific Research in the National Parks, 1:613-623.
- Snyder, D.E. 1981. Contributions to a guide to the Cypriniform fish larvae of the Upper Colorado River system in Colorado. Larval Fish Laboratory, Colorado State University, Fort Collins, Colorado.
- Snyder, J.O. 1915. Notes on a collection of fishes made by Dr. Edgar A. Mearns from rivers tributary to the Gulf of California. Proc. U.S. Nat. Mus., 49:573-586.
- Starnes, W.C. 1992. Scientific Collecting Permit Report. Arizona Game and Fish Department, Nongame and Endangered Wildlife Program, Phoenix, Arizona.

- Stefferud, J.A. 1996. January 22, 1996 memo from J. Stefferud, USFS, to distribution list regarding upper Verde River fish research by Rocky Mountain Research Station, Flagstaff, Arizona.
- Stefferud, J.A. 2000. May 12, 2000 summary for fishery studies conducted on the upper Verde River during Spring 2000, under direction of the Rocky Mountain Research Station, Flagstaff, Arizona. Tonto National Forest, Phoenix, Arizona.
- Sublette, J.E., M.D. Hatch, and M. Sublette. 1990. The fishes of New Mexico. University of New Mexico Press, Albuquerque, New Mexico.
- U.S. Bureau of Indian Affairs (USBIA) and White Mountain Apache Tribe. 1988. Biological assessment for the proposed Miner Flat dam project. Report to U.S. Fish and Wildlife Service, Ecological Services, Phoenix, Arizona.
- U.S. Department of Agriculture, Soil Conservation Service. 1977. Santa Cruz San Pedro River basin, Arizona, main report. Portland, Oregon.
- U.S. Fish and Wildlife Service (USFWS). 1985. Recovery Plan for the Pahranagat roundtail chub, *Gila robusta jordani*. U.S. Fish and Wildlife Service, Portland, Oregon.
- USFWS. 1989. Fish and Wildlife Coordination Act Substantiating Report. Central Arizona Project, Verde and East Verde River Water Diversions, Yavapai and Gila counties, Arizona. USFWS, Phoenix, Arizona.
- USFWS. 1993. Reintroduction of native fish into the Bill Williams River. Memo to Jim Hanson et al., Project Leader, Arizona Fisheries Resource Office (FRO); July 24, 1993. U.S. Fish and Wildlife Service, Parker FRO, Parker, Arizona.
- USGS. 1998. Water resources data, Arizona water year 1997. U. S. Geological Survey Water-Data Report AZ-97-1, Tucson, Arizona.
- Uyeno, T. 1960. Osteology and phylogeny of the American cyprinid genus *Gila*. Ph.D. dissertation. University of Michigan, Ann Arbor, Michigan.
- Uyeno, T. and R.R. Miller. 1965. Middle Pliocene cyprinid fishes from the Bidahochi Formation, Arizona. Copeia, 1965:28-41.
- Valdez, R.A. and S.W. Carothers. 1998. The aquatic ecosystem of the Colorado River in the Grand Canyon. Final Report to the Bureau of Reclamation, Upper Colorado Region, Salt Lake City, Utah.

- Vanicek, C.D. 1967. Ecological studies of native Green River fishes below Flaming Gorge Dam, 1964-1966. Ph.D. dissertation, Utah State University, Logan, Utah.
- Vanicek, C.D. and R.H. Kramer. 1969. Life history of the Colorado squawfish, *Ptychocheilus lucius*, and Colorado chub, *Gila robusta*, in the Green river in Dinosaur National Monument, 1964-1966. Transactions American Fisheries Society, 98(2):193-208.
- Warnecke, J. 2000. AGFD Inter-office Memo to D. Bayer: Sears Club / Chalk Mountain EA Review. Arizona Game and Fish Department, Mesa, Arizona.
- Weedman, D.A. 1998. Roundtail chub. Unpublished Biological Summary. Nongame and Endangered Wildlife Program, Arizona Game and Fish Department, Phoenix, Arizona.
- Weedman, D.A., A.L. Girmendonk, and K.L. Young. 1996. Status review of Gila chub, *Gila intermedia*, in the United States and Mexico. Technical Report 91. Nongame and Endangered Wildlife Program, Arizona Game and Fish Department, Phoenix, Arizona.
- Western Technology and Engineering, Inc.(Westech) 1988. Loach Minnow (*Tiaroga cobitis*) survey, Fort Apache Reservation, February 17-20 and June 6-9, 1988. Unpublished Report on waters that could be influenced by the Miner Flat Dam/Canyon Day Irrigation project, to Morrison-Maierle, Inc., Helena, Montana.
- Winn, H.E. and R.R. Miller. 1954. Native post-larval fishes of the lower Colorado River basin, with a key to their identification. California Fish and Game, 40:273-285.
- Yarrow, H.C. 1875a. Introductory letter to reports upon the zoological collections obtained from portions of Nevada, Utah, California, Colorado, New Mexico and Arizona, during the years 1871, 1872, 1873, and 1874. *in* Report upon Geographical and Geological Explorations and Surveys West of the 100th Meridian, in charge of First Lieut. Geo. M. Wheeler. Pp. 15-21.
- Young, K.L. 1992. Results from May 1991 Santa Maria River fish survey. Inter-office memo to Tom Liles, AGFD Region 3 Fisheries Program Manager; July 17, 1992. Arizona Game and Fish Department, Phoenix, Arizona.
- Young, K.L. 1994. South Fork of Deadman Creek Survey. Arizona Game and Fish Department, January 06 AGFD file report from Kirk Young to flies. Arizona Game and Fish Department, Phoenix, Arizona.
- Young, K.L. and R.H. Bettaso. 1994. Native fishes of Sycamore, Cave, and Silver Creeks, Tonto National Forest, Arizona. Arizona Game and Fish Department, Phoenix, Arizona.

Arizona Game and Fish Department	January 2002
NGTR 186: Roundtail Chub Status Survey of the Lower Colorado River Basin	Page 105

- Young, K.L., E.P. Lopez, and D.B. Dorum. 2001. Integrated fisheries management plan for the Little Colorado River basin. Nongame and Endangered Wildlife Program, Technical Report 146. Arizona Game and Fish Department, Phoenix, Arizona.
- Ziebell, C.D. and R.R. Roy. 1989. Distribution and angler use of the roundtail chub (*G. robusta*) in the upper Verde River. Arizona Cooperative Fish and Wildlife Research Unit, University of Arizona. Tucson, Arizona.

Appendix A. Stream Sampling Criteria.

The following are the criteria used in assessing streams in the lower basin to prioritize sampling:

- 1. Streams with known or reported populations that had no museum collections of specimens associated with it.
- 2. Site of historic population, but no reported sampling or collections of chubs within the last 10 years.
- 3. Site of historic population, sampled within the last 10 years, but population highly vulnerable to changes or impacts.
- 4. Site sampled within the last 10 years, but data or identification is questionable.
- 5. Site has not had chub reported, but is a logical extension of known distribution.
- 6. Access problems, including streams where access requests were not approved.

Stream (criteria for prioritizing sites)	Sampled	Results of sampling or why sampling did not occur
	(yes or no)	
Ash Creek (2,6)	No	Access denied
Black River, downstream of	No	Access denied
National Forest boundary (3,6)		
Blue River (1,4)	No	Erroneous report (P. Marsh, pers. comm.)
Boulder Creek (3)	No	Roundtail chubs collected by Minckley and Unmack in 1999: ASU 18505
Burro Creek (3)	No	Roundtail chubs collected by Minckley and Unmack in 1999: ASU 18506
Buzzard Roost Creek (1)	Yes	Headwater chubs collected: ASU 18321
Canyon Creek (3,6)	No	Access denied
Carrizo Creek (3,6)	No	Access denied
Cedar Creek (3,6)	No	Access denied
Coon Creek (1)	Yes	No roundtail chubs found, marginal habitat
Corduroy Creek (3,6)	No	Access denied
Dry Beaver Creek (3)	Yes	No roundtail chubs found, green sunfish abundant (C. Benedict, pers. comm.)
Eagle Creek (3,6)	No	Access denied on Reservation lands, current information from Scientific Collecting Permit Reports (unpublished data)
East Fork Black River (3)	No	Time constraints; chubs sampled in 1996 (M. Lopez, pers. comm.)
East Fork Gila River (3)	No	Time and travel constraints, sampled regularly by NMGFD
East Verde River (3)	Yes	Headwater chubs collected: ASU 18306
Francis Creek (3)	No	Roundtail chubs sampled in 1996 (Morgan et al. 1997)
Gila River, upper (3)	No	Time and travel constraints

Streams identified as priority for sampling during 2000 and 2001.

Arizona Game and Fish Department	January 2002
NGTR 186: Roundtail Chub Status Survey of the Lower Colorado River Basin	Page 107

Stream (criteria for prioritizing sites)	Sampled	Results of sampling or why sampling did not occur
	(yes or no)	
Gordon Creek (1)	Yes	Headwater chubs collected: ASU 18307
Gun Creek (1,3)	Yes	Headwater chubs collected: ASU 18305
Haigler Creek (1,3)	Yes	No headwater chubs sampled
Knight Canyon (1)	No	Difficult access, time constraints
Middle Fork Gila River, NM (1,3)	No	Time and travel constraints, sampled regularly by NMDGF
North Fork White River (3,6)	No	Access denied
Oak Creek (3)	Yes	Three roundtail chubs sampled above and below Hwy 179
		bridge (C. Benedict, pers. comm.)
Rock Creek (1)	Yes	Headwater chubs collected: ASU 18303, ASU 18311
Rye Creek (3)	Yes	No headwater chubs found, likely extirpated
Salome Creek (1,3)	Yes	Roundtail chubs Collected: ASU 18304
Salt Creek Draw (2, 4, 6)	No	Questionable data, access denied
Salt River (3, 6)	No	Lower Salt River sampled in 2000 (Bryan and Robinson,
		2000); Upper Salt River access denied above National
		Forest boundary
San Carlos River (2, 6)	No	Access denied
Spring Creek (1)	Yes	Headwater chubs collected: ASU 18309, ASU 18310
Sycamore Creek, Verde River	No	Population exists only in lower Sycamore Creek, likely
tributary (2)		maintained from Verde River (Girmendonk and Young 1997)
Tonto Creek (3)	No	Population range established (Abarca and Weedman 1993)
Trout Creek (3)	Yes	No roundtail chubs found in middle Trout Creek, roundtail
		chubs rare in upper Trout Creek: ASU 18344, ASU 18345
Verde River (3)	No	Sampled regularly (Brouder et al. 2000, Bryan and
		Robinson 2000, Stefferud 2000)
Webber Creek (3)	Yes	Headwater chubs collected: ASU 18300, ASU 18302
West Clear Creek (3)	Yes	Roundtail chubs collected: ASU 18343
Wet Beaver Creek (3)	No	Roundtail chubs surveyed in 1998 and 1999 (C. Benedict,
		pers. comm.)
Willow Tank Canyon (1)	No	Not surveyed due to difficult access, time constraints
Wilder Creek (1)	Yes	Roundtail chubs collected: ASU 18301; Additional
		Collection found from 1988: ASU 16713

Streams identified as priority for sampling during 2000 and 2001 (continued).

(1)-Site of known or reported population that has no museum collection of specimens associated with it; (2)-Site of historic population, but no reported sampling or collections of roundtail chubs within the last 10 years; (3)-Site of historic population, sampled within the last 10 years, but population highly vulnerable to changes or impacts; (4)-Site sampled within the last 10 years, but data or identification is questionable; (5)-Site has not had roundtail reported, but is a logical extension of known distribution; (6)-Access denied.

Arizona Game and Fish Department	January 2002
NGTR 186: Roundtail Chub Status Survey of the Lower Colorado River Basin	Page 108

Appendix B. List of Abbreviations and Names of Fishes.

Agency, museum, and miscellaneous abbreviations:

Agency, museum, and miscellaneous abbreviations:	
Name	Abbreviation
The Academy of Natural Sciences, Department of Ichthyology	ANSP
Arizona Department of Environmental Quality	ADEQ
Arizona Game and Fish Department	AGFD
Arizona State Land Department	ASLD
Arizona State University Southwestern Fishes database	ASUFD
Arizona State University Museum of Fishes	ASU
Cornell University Ichthyology Collection	CU
Florida Museum of Natural History	FLMNH
Harvard Museum of Comparative Zoology	MCZ
Illinois Natural History Survey	INHS
Muséum National d'Histoire Naturelle	MNHN
Museum of Southwestern Biology	MSB
National Museum of Natural History	NMNH
Oklahoma State University, Department of Ichthyology	OSU
Texas Natural History Collections	TNHC
Tulane University Museum of Natural History	TMNH
University of Arizona Fish Collection	UA
University of Michigan Museum of Zoology	UMMZ
US Department of Agriculture, United States Forest Service	USFS
US Department of the Interior, Bureau of Land Management	BLM
USGS Biological Survey Collection	USGS

Fish Species:

Scientific Name

Agosia chrysogaster Ambloplites rupestris Ameiurus natalis Ameiurus melas Catostomus sp. Catostomus insignis *Catostomus latipinnis Cyprinella lutrensis Cyprinus carpio* Gambusia affinis Gila cypha *Gila elegans Gila intermedia* Gila robusta jordani

Common Name

longfin dace rock bass vellow bullhead black bullhead Little Colorado River sucker Sonora sucker flannelmouth sucker red shiner common carp mosquitofish humpback chub bonytail chub Gila chub Pahranagat roundtail chub

Appendix B (continued). List of Abbreviations and Names of Fishes.

Fish Species:	
<u>Scientific Name</u>	<u>Common Name</u>
Gila nigra	headwater chub
Gila robusta	roundtail chub
Gila seminuda	Virgin River chub
Ictalurus punctatus	channel catfish
Lepomis cyanellus	green sunfish
Meda fulgida	spikedace
Micropterus dolomieu	smallmouth bass
Oncorhynchus gilae	Gila trout
Oncorhynchus mykiss	rainbow trout
Pantosteus clarki	desert sucker
Pimephales promelas	fathead minnow
Ptychocheilus lucius	Colorado pikeminnow
Pylodictis olivaris	flathead catfish
Rhinichthys osculus	speckled dace
Salmo trutta	brown trout
Tiaroga cobitis	loach minnow
Xyrauchen texanus	razorback sucker

Appendix C. Contact Information for Personal Communications.

Chuck Benedict Fisheries Biologist Arizona Game and Fish Department Region 2 3500 South Lake Mary Road Flagstaff, Arizona 86001-9342 (928) 774-5045

Mark Brouder Fisheries Research Biologist Arizona Game and Fish Department 2222 West Greenway Road Phoenix, Arizona 85023 (602) 942-3000

Andy Clark Fisheries Regional Supervisor Arizona Game and Fish Department Region 3 5325 N. Stockton Hill Road Kingman, Arizona 86401-1037 (928) 692-7700

Robert Clarkson U.S. Bureau of Reclamation P.O. Box 81169 Phoenix, Arizona 85069-1169 (602) 216-3858

David Dorum Fisheries Biologist Arizona Game and Fish Department Region 1 2878 E. White Mountain Drive Pinetop, Arizona 85935 (928) 367-4281 Mike Lopez Fisheries Biologist Arizona Game and Fish Department Region 1 2878 E. White Mountain Drive Pinetop, Arizona 85935 (928) 367-4281

Lee Luedeker Wildlife Manager Arizona Game and Fish Department Region 2 3500 South Lake Mary Road Flagstaff, Arizona 86001-9342 (928) 774-5045

Dr. Paul Marsh Department of Biology Arizona State University Tempe, Arizona 85287-1501 (480) 965-2977

Dr. Terry Myers Regional Fisheries Biologist Apache-Sitgreaves National Forest 309 South Mountain Ave. P.O. Box 640 Springerville, Arizona 85938 (928) 333-6265

Dr. Charles O. Minckley U. S. Fish and Wildlife Service 5114 Carefree Parker, Arizona 85344 (520) 667-44785

Dr. Wendell L. Minckley (1935-2001) Department of Zoology Arizona State University Tempe, Arizona 85287 Appendix C (continued). Contact Information for Personal Communications.

Dr. W. Linn Montgomery Professor of Biology Department of Biological Sciences Northern Arizona University Flagstaff, Arizona 86011-5640 linn.montgomery@nau.edu

Dr. Joseph Nelson Chairman, Committee on Names of Fishes American Fisheries Society University of Alberta Edmonton, Alberta Canada joe.nelson@ualberta.ca

Rick Peebles Wildlife Manager Recruit Arizona Game and Fish Department 2222 West Greenway Road Phoenix, Arizona 85023 (602) 942-3000

Dr. David Propst Endangered Species Program New Mexico Department of Game and Fish PO Box 25112 Santa Fe, New Mexico 87504 (505) 827-9906

Larry Riley Fisheries Branch Chief Arizona Game and Fish Department 2222 West Greenway Road Phoenix, Arizona 85023 (602) 942-3000 Pam Sponholtz Aquatic Habitat Specialist Arizona Game and Fish Department 2222 West Greenway Road Phoenix, Arizona 85023 (602) 942-3000

Sally Stefferud U.S. Fish and Wildlife Service Arizona Ecological Services Office 2321 W. Royal Palm Suite 103 Phoenix, Arizona 85021 (602) 242-0524

Peter Unmack Department of Biology Arizona State University Tempe, Arizona 85287 (480) 965-1578

Dave Weedman Fisheries Specialist Arizona Game and Fish Department Region 6 7200 E. University Drive Mesa, Arizona 85207 (480) 981-9400

Kirk Young Fisheries Supervisor Arizona Game and Fish Department 2222 West Greenway Road Phoenix, Arizona 85023 (602) 942-3000

Arizona Game and Fish Department	January 2002
NGTR 186: Roundtail Chub Status Survey of the Lower Colorado River Basin	Page 112

Appendix D. Tables of Museum Collections of *Gila robusta* and *Gila nigra* in the lower Colorado River basin. Museum names and abbreviations are found in Appendix B. Sources are provided at the end of the Appendix D.

DATE	COLLECTOR	MUSEUM	SOURCE	LOCATION DESCRIPTION
(YYYY-MM-DD)		NUMBER		
XXXX-XX-XX	Leconte	NMNH 000247	16	Gila River (Gila emoryi holotype)
XXXX-XX-XX	H.C. Yarrow	NMNH 020326	16	New Mexico
1858-11-09	Dr. Henry	MCZ 1986	13	Rio Gila
1870-XX-XX	Dr. O. Wheeler	MCZ 18604	13	Arizona
1871-XX-XX	Bischoff	NMNH 012891	16	Arizona
1871-XX-XX	Bischoff	NMNH 012892	16	Arizona
1873-06-XX	Dr. O. Loew	NMNH 012904	16	Apache County, Arizona
1873-08-XX	J.M. Rutter	NMNH 017079	16	Gila River, Arizona
1873-08-27	Dr. O. Loew	NMNH 015790	16	Apache County, Arizona
1892-XX-XX	E.A. Mearns	NMNH 130849	16	Gila River basin
1978-06-06	D.S. Lewis and	FLMNH 29353	11	New Mexico, Grant County
	W.S. Birkhead			

Table D-1. Collections without specific locality information.

Table D-2. Lower Colorado River Mainstem.

DATE (YYYY-MM-DD)	COLLECTOR	MUSEUM NUMBER	SOURCE	LOCATION DESCRIPTION
1966-05-14	AGFD	ASU 7037	1	Colorado River, Glen Canyon Dam site area, Coconino Co. (UTM=4087374 N 457057 E)
1966-05-19	AGFD	ASU 2490	1	Colorado River, below Glen Canyon Dam, Coconino Co. (UTM=4087374 N 457057 E)
1969-05-01	G. Edwards	ASU 4747	1	Colorado River, below Davis Dam, Mohave Co. (UTM=3896768 N 175099 E)
1973-03-01	AGFD	ASU 6254	1	Colorado River, near Imperial Dam, Yuma Co. (UTM=3643379 N 175688 E)
1984-11-04	W.G. Kepner	ASU 10423	1	Lake Mohave, Mohave Co. (UTM=3917497 N 172879 E)

Table D-3. Little Colorado River and Tributaries.

Table D-3a. Chevelon Creek.

DATE	COLLECTOR	MUSEUM	SOURCE	LOCATION DESCRIPTION
(YYYY-MM-DD)		NUMBER		
1965-09-13	R.K. Koehn and	ASU 2185	1	Chevelon Creek at Chevelon Dam, Coconino Co.
	M. Itzkowitz			(UTM=3866638 N 544264 E)
1966-07-09	(not recorded)	ASU 4758	1	Chevelon Creek, 1 mile above Chevelon Crossing, T14N R15E Sec. 19, Coconino
				Co. (UTM=3828159 N 520330 E)
1973-06-12	S.W. Aitchison	ASU 8910	1	Chevelon Creek, T16N R16E Sec. 10 SE4 (UTM=3849358 N 533838 E)
1991-07-25	AGFD	ASU 12861	1	Chevelon Creek, at Points of Wildcat, T15N R15E Sec. 36 SW4 SW4 (UTM=
				3832686 N 526351 E)
1991-07-25	(not recorded)	ASU 12871	1	Chevelon Creek (UTM=3835424 N 525452 E)
1991-08-04	B.D. DeMarais and	ASU 13261	1	Chevelon Creek, about 4.5 miles below Wildcat Point, Navajo Co.
	W.L. Minckley			(UTM=3837433 N 525083 E)
1991-08-05	W.L. Minckley and	ASU 13265	1	Chevelon Creek, at Wildcat gauge station, Navajo Co. (UTM=3832686 N 526351
	R. Timmons			E)

Table D-3b. East Clear Creek.

DATE (YYYY-MM-DD)	COLLECTOR	MUSEUM NUMBER	SOURCE	LOCATION DESCRIPTION
1960-08-25	R.R. Miller	UMMZ 178691	15	East Clear Creek, tributary of Little Colorado River, 13 miles by road W of Chevelon Ranger Station (UTM=3834569 N 500102 E)
1991-09-01	M. Brown	ASU 12856	1	East Clear Creek, south of East Sunset Mountain, T16N R14E NE4 SE4 Sec. 13 (UTM=3848126 N 508006 E)

Table D-3c. Little Colorado River.

DATE	COLLECTOR	MUSEUM	SOURCE	LOCATION DESCRIPTION
(YYYY-MM-DD)		NUMBER		
1873-10-XX	H.W. Henshaw	NMNH 015799	16	Col. Chiquito, Arizona (refers to Little Colorado River, often called Colorado
				Chiquito, see Young et al. [2001])
1934-06-06	I.A. and A.	UMMZ 117834	15	Little Colorado River, at crossing of US 260, 3 or 4 miles E of Holbrook
	Rodeheffer			(UTM=3859823 N 582168 E)
1934-06-06	I.A. and A.	UMMZ 117835	15	Little Colorado River, at US 66 crossing, 3 miles E of Winslow (UTM=3874900
	Rodeheffer			N 531486 E)

Table D-3c (continued). Little Colorado River.

DATE	COLLECTOR	MUSEUM	SOURCE	LOCATION DESCRIPTION
(YYYY-MM-DD)		NUMBER		
1938-07-01	Hubbs family	UMMZ 124752	15	Little Colorado River, elev. 7000 ft (UTM=3775934 N 655889 E)
1939-07-16	R.R. Miller and J.	UMMZ 137080	15	Little Colorado River, 5 to 6 miles S of St. Johns (UTM=3812034 N 648106)
	Davis			
1975-07-10	R.R. and F.H.	UMMZ 198453	15	Little Colorado River, from mouth of Colorado River to about 100 yds above
	Miller			(UTM=4005969 N 427701 E)

Table D-3d. Zuni River.

DATE	COLLECTOR	MUSEUM	SOURCE	LOCATION DESCRIPTION
(YYYY-MM-DD)		NUMBER		
XXXX-XX-XX	Capt. Sitgreaves	MCZ 35926	13	Zuni River (Gila gracilis cotype)
XXXX-XX-XX	Capt. Sitgreaves	NMNH 000245	16	Zuni River (Gila gracilis syntype)
1851-XX-XX	S.W. Woodhouse	NMNH 000246	16	Zuni River, New Mexico, no specific locale (Gila robusta syntype)
1851-XX-XX	S.W. Woodhouse	NMNH 047983	16	Zuni River, New Mexico, no specific locale (same collection as NMNH 246,
				recatalogued by error)
1873-07-XX	H.W. Henshaw	NMNH 016635	16	Zuni, New Mexico
1874-07-XX	(not recorded)	NMNH 015762	16	Zuni River, no specific locale

Table D-4. Bill Williams River and Tributaries.

Table D-4a. Big Sandy River.

DATE	COLLECTOR	MUSEUM	SOURCE	LOCATION DESCRIPTION
(YYYY-MM-DD)		NUMBER		
1979-02-28	W.G. Kepner and J.D. Burd	ASU 8984	1	Big Sandy River, below Burro Creek, T14N R13W Sec. 26 NW4 (UTM=3823992 N 262643 E)
1070 02 01		A CI I 11200	1	
1979-03-01	W.G. Kepner and J.D. Burd	ASU 11299	1	Big Sandy River, at USGS gauge station, T13N R13W Sec. 16 SE4 (UTM= 3816530 N 259056 E)
1979-03-01	W.G. Kepner and J.D. Burd	ASU 11632	1	Big Sandy River, T12N R13W Sec. 11 NW4, elev. 1280 ft, Stat. 63 (UTM=3809540 N 262705E)
1979-03-02	W.G. Kepner and J.D. Burd	ASU 8981	1	Big Sandy River, at Signal Road, T14N R13W SW4 Sec. 12 (UTM=3827881 N 263712 E)

Arizona Game and Fish Department

NGTR 186: Roundtail Chub Status Survey of the Lower Colorado River Basin

January 2002 Page 115

Table D-4b. Bill Williams River.

DATE (YYYY-MM-DD)	COLLECTOR	MUSEUM NUMBER	SOURCE	LOCATION DESCRIPTION
1970-04-24	J.E. Johnson	ASU 5896	1	Bill Williams River, above Alamo Dam (UTM=3799134 N 267355 E)

Table D-4c. Boulder Creek.

DATE	COLLECTOR	MUSEUM	SOURCE	LOCATION DESCRIPTION
(YYYY-MM-DD)		NUMBER		
1978-11-29	W.G. Kepner	ASU 8757	1	Boulder Creek, T15N R9W Sec. 16 NE4 (UTM=3835453 N 298051 E)
1978-11-30	W.G. Kepner	ASU 8758	1	Boulder Creek, T15N R10W Sec. 25 SE4 (UTM=3832254 N 293521 E)
1978-11-30	W.G. Kepner	ASU 8762	1	Boulder Creek, T15N R10W Sec. 26 SW4 (UTM=3831734 N 290629 E)
1978-11-30	W.G. Kepner	ASU 8771	1	Boulder Creek, T15N R10W Sec. 27 NW4 (UTM=3832636 N 288916 E)
1999-09-19	W.L. Minckley	ASU 18505	1	Boulder Creek, T15N R9W Sec. 24 (UTM=3833886 N 302637 E)
	and P. Unmack			

Table D-4d. Burro Creek.

DATE	COLLECTOR	MUSEUM	SOURCE	LOCATION DESCRIPTION
(YYYY-MM-DD)		NUMBER		
1947-06-15	R.R., R.G., and L.B. Miller	NMNH 146101	16	Burro Creek, ca. 20 miles SE of Wikieup (UTM=3826415 N 283802 E)
1965-07-17	W.L. Minckley and R.K. Koehn	ASU 1820	1	Burro Creek, at US 93 crossing, Mohave Co. (UTM=3825330 N 275765 E)
1965-09-25	J.E. Johnson and M. Itzkowitz	ASU 2212	1	Burro Creek, 0 to 1.5 miles above Hwy 93, Mohave Co. (UTM=3825330 N 275765 E)
1965-10-30	J.E. Johnson and M. Itzkowitz	ASU 2222	1	Burro Creek, 0 to 1.5 miles above Hwy 93, Mohave Co. (UTM=3824767 N 263684 E)
1965-10-30	J.E. Johnson and M. Itzkowitz	ASU 2225	1	Burro Creek, 5 miles E of Hwy 93 bridge, Mohave Co. (UTM=3825676 N 283321 E)
1966-05-24	L.H. Carufel	ASU 2351	1	Burro Creek, T16N R9W, Yavapai Co.
1966-08-04	D. Williams	ASU 2774	1	Burro Creek, at old Hwy 93 crossing, Mohave Co. (UTM=3824212 N 274845 E)
1974-09-01	Suttkus and Branch	TMNH 90741	18	Burro Creek, at Burro Creek Campground, 15.7 miles NW of Hwy 97 and Hwy 93 junction (UTM=3824384 N 274960 E)
1975-11-02	M. Asplund	ASU 6668	1	Burro Creek, 1 mile S of Hells a poppin (Hellzapoppin) Canyon, Yavapai Co. (UTM=3854873 N 302290 E)

DATE (YYYY-MM-DD)	COLLECTOR	MUSEUM NUMBER	SOURCE	LOCATION DESCRIPTION
1976-01-23	R. Mcnatt	ASU 6677	1	Burro Creek, at junction with Boulder Creek, Yavapai Co. (UTM=3832948 N 288745 E)
1976-01-24	R. Mcnatt	ASU 6674	1	Burro Creek, 8 miles upstream from Hwy 93 crossing, Yavapai Co. (UTM=3828301 N 285650 E)
1976-10-24	T.R. VanDeVender	UA 76-46	7	Burro Creek, ca. 9 miles above Hwy 93 bridge (UTM=3829960 N 286122 E)
1978-12-01	W.G. Kepner	ASU 8779	1	Burro Creek, above confluence with Boulder Creek, T15N R10W Sec. 22 SW4, Yavapai Co. (UTM=3833307 N 289237 E)
1978-12-05	W.G. Kepner	ASU 8790	1	Burro Creek, T15N R10W Sec. 29 SE4, elev. 2440 ft, Yavapai Co. (UTM=3831979 N 286658 E)
1978-12-06	W.G. Kepner	ASU 8797	1	Burro Creek, T15N R10W Sec. 32 SE4, elev. 2280 ft, Yavapai Co. (UTM=3830225 N 286490 E)
1978-12-06	W.G. Kepner	ASU 8803	1	Burro Creek, T14N R10W Sec 7 NE4, elev. 2220 ft, Mohave Co. (UTM=3828033 N 285292 E)
1978-12-07	W.G. Kepner	ASU 8807	1	Burro Creek, T14N R11W Sec. 14 NE4, elev. 2160 ft, Mohave Co. (UTM=3826378 N 282175 E)
1978-12-07	W.G. Kepner	ASU 8816	1	Burro Creek, T14N R11W Sec. 22 NE4, Mohave Co. (UTM=3824863 N 280512 E)
1978-12-07	W.G. Kepner	ASU 8823	1	Burro Creek, upstream from Hwy 93 Bridge, T14N R11W Sec. 17 SW4, Mohave Co. (UTM=3825824 N 276704 E)
1978-12-08	W.G. Kepner	ASU 8804	1	Burro Creek, below Six Mile Crossing, T14N R10W Sec. 13 NE4, elev. 2200 ft, Mohave Co. (UTM=3826590 N 283754 E)
1978-12-12	W.G. Kepner	ASU 8824	1	Burro Creek, at Schipps Ranch, T14N R11W Sec. 30 NW4, elev. 1880 ft, Mohave Co. (UTM=3823119 N 274301 E)
1978-12-13	W.G. Kepner	ASU 8831	1	Burro Creek, T14N R13W Sec. 23 SE4, elev. 1800 ft, Mohave Co. (UTM=3825082 N 264636 E)
1978-12-13	W.G. Kepner	ASU 8839	1	Burro Creek, T14N R12W Sec. 15 NE4, elev. 1720 ft, Mohave Co. (UTM=3826990 N 270959 E)
1978-12-13	W.G. Kepner	ASU 8846	1	Burro Creek, T14N R12W Sec. 17 SE4, elev. 1600 ft, Mohave Co. (UTM=3826009 N 267536 E)
1978-12-15	W.G. Kepner	ASU 8850	1	Burro Creek, at Levias Ranch above confluence with Big Sandy River T14N R12W Sec. 19 NW4, elev. 1540 ft, Mohave Co. (UTM=3825231 N 264869 E)

Table D-4d (continued). Burro Creek.

DATE (YYYY-MM-DD)	COLLECTOR	MUSEUM NUMBER	SOURCE	LOCATION DESCRIPTION
1979-02-13	W.G. Kepner	ASU 8890	1	Burro Creek, T15N R10W Sec. 14 SW4, Yavapai Co. (UTM=3835277 N 290709 E)
1979-02-14	W.G. Kepner	ASU 8897	1	Burro Creek, T16N R10W Sec. 25 SW4, elev. 2880 ft, Yavapai Co. (UTM=3841302 N 292857 E)
1979-02-14	W.G. Kepner	ASU 8901	1	Burro Creek, T16N R9W Sec. 5 SW4, Yavapai Co. (UTM=3847703 N 296105 E)
1979-02-15	W.G. Kepner	ASU 8912	1	Burro Creek, above confluence of Conger Creek, T17N R9W Sec. 28 SW4, Yavapai Co. (UTM=3850623 N 297637 E)
1979-02-16	W.G. Kepner	ASU 8937	1	Burro Creek, T17N R9W Sec. 28 NE4, Yavapai Co. (UTM=3852051 N 298821 E)
1979-02-16	W.G. Kepner and J.D. Burd	ASU 8942	1	Burro Creek, T18N R9W Sec. 35 SE4, Yavapai Co. (UTM=3853823 N 300945 E)
1980-04-26	D.A. Hendrickson	ASU 8373	1	Burro Creek, at Hwy 93 Bridge (UTM=3825330 N 275765 E)
1999-09-19	W.L. Minckley and P. Unmack	ASU 18506	1	Burro Creek, 6 Mile Crossing, just above road, T14N R10W Sec. 7 SW4 (UTM=3826918 N 284195 E)

Table D-4d (continued). Burro Creek.

Table D-4e. Conger Creek.

DATE	COLLECTOR	MUSEUM	SOURCE	LOCATION DESCRIPTION	
(YYYY-MM-DD)		NUMBER			
1966-05-24	L.H. Carufel	ASU 2353	1	Conger Creek, 3 miles above confluence with Burro Creek, T16.5N R9W (UTM=3849158 N 302177 E)	
1979-02-15	W.G. Kepner	ASU 8908	1	Conger Creek, above confluence with Burro Creek, T17N R9W Sec. 33 SW4 (UTM= 3847728 N 572114 E)	

Table D-4f. Francis Creek.

Tuelle B Intrante						
DATE	COLLECTOR	MUSEUM	SOURCE	LOCATION DESCRIPTION		
(YYYY-MM-DD)		NUMBER				
1950-04-10	R.R. Miller and	UMMZ 162659	15	Francis Creek (W fork), opposite of Bogle Cattle Co. pumping station		
	H.E. Winn			(UTM=3848983 N 292597 E)		
1967-04-24	McDonald	ASU 4618	1	Francis Creek headwaters, T17N R10W (UTM=3863101 N 279967 E)		

Table D-4f (continued). Francis Creek.

DATE	COLLECTOR	MUSEUM	SOURCE	LOCATION DESCRIPTION
(YYYY-MM-DD)	W.C.W	NUMBER		
1979-01-04	W.G. Kepner	ASU 8858	1	Francis Creek, above confluence with Burro Creek, T16N R10W NE4 (UTM=3847951 N 293224 E)
1991-07-07	J. Dunham and D. Oakey	ASU 13282	1	Francis Creek, no specific locale
1991-11-18	D.A. Hendrickson and W. Starnes	ASU 13458	1	Francis Creek, Bill Williams system, no specific locale

Table D-4g. Kirkland Creek.

DATE (YYYY-MM-DD)	COLLECTOR	MUSEUM NUMBER	SOURCE	LOCATION DESCRIPTION
1980-03-26	W.G. Kepner	ASU 8643	1	Kirkland Creek, T14N R7W Sec. 34 NE4 (UTM=3821422 N 318944 E)

Table D-4h. Santa Maria River.

DATE	COLLECTOR	MUSEUM	SOURCE	LOCATION DESCRIPTION
(YYYY-MM-DD)		NUMBER		
1979-02-06	W.G. Kepner and J.D. Burd	ASU 8865	1	Santa Maria River, below Hwy 96 Bridge, T13N R8W Sec. 11 SW4 elev. 2240 ft (UTM=3816713 N 309639 E)
1979-02-06	W.G. Kepner and J.D. Burd	ASU 8869	1	Santa Maria River, T13N R8W Sec. 21 NW4 elev. 2160 ft (UTM=3814635 N 307273 E)
1979-02-06	W.G. Kepner	ASU 8872	1	Santa Maria River, T13N R8W Sec. 30 SW4 elev. 2120 ft (UTM=3812253 N 303265 E)
1979-02-06	W.G. Kepner and J.D. Burd	ASU 8875	1	Santa Maria River, above Hwy 93 Bridge, T12N R9W Sec. 10 SE4 elev. 1800 ft (UTM=3808017 N 299573 E)
1979-02-08	W.G. Kepner and J.D. Burd	ASU 8881	1	Santa Maria River, T13N R9W Sec. 35 NE4 elev. 1960 ft (UTM=3811045 N 300821 E)
1980-03-27	W.G. Kepner	ASU 8659	1	Santa Maria River, below confluence of Kirkland and Sycamore creeks, T14N R7W Sec. 21 SW4 (UTM=3823453 N 316230 E)
1991-04-21	R. Timmons and D. Oakey	ASU 13394	1	Santa Maria River, at confluence of Kirkland and Sycamore creeks, Yavapai Co. (UTM=3823192 N 316965 E)
1999-09-18	W.L. Minckley and P. Unmack	ASU 18495	1	Santa Maria River, junction of Kirkland and Sycamore creeks, T14N R7W Sec. 21 (UTM=3823192 N 316965 E)

Table D-4h (continued). Santa Maria River.

DATE (YYYY-MM-DD)	COLLECTOR	MUSEUM NUMBER	SOURCE	LOCATION DESCRIPTION
1999-09-18	W.L. Minckley and P. Unmack	ASU 18503	1	Santa Maria River, at end of canyon above Hwy 96, T13N R8W Sec. 12 (UTM=3818058 N 312392 E)

Table D-4i. Sycamore Creek.

~				
DATE	COLLECTOR	MUSEUM	SOURCE	LOCATION DESCRIPTION
(YYYY-MM-DD)		NUMBER		
1980-03-27	W.G. Kepner	ASU 8654	1	Sycamore Creek, above confluence of Kirkland Creek, T14N R7W Sec. 21 SE4 (UTM= 3823496 N 317200 E)
1991-11-19	D.A. Hendrickson and W. Starnes	ASU 13454	1	Sycamore Creek, in canyon above confluence of Kirkland Creek, Yavapai Co. (UTM=3824476 N 319107 E)
1999-09-18	W.L. Minckley and P. Unmack	ASU 18486	1	Sycamore Creek, at Scott's Basin, T14.5N R7W Sec. 25 (UTM=3831090 N 322153 E)

Table D-4j. Trout Creek.

DATE	COLLECTOR	MUSEUM	SOURCE	LOCATION DESCRIPTION
(YYYY-MM-DD)		NUMBER		
1947-06-15	R.R. Miller	NMNH 146097	16	Trout Creek, near Hubbard Ranch (UTM=3869173 N 259997 E)
1950-04-08	R.R. Miller and	UMMZ 162653	15	Trout Creek, 1-3+ miles above Hubbard Ranch near mouth (UTM=3870631 N
	H.E. Winn			260848 E)
1966-05-26	L.H. Carufel	ASU 2359	1	Trout Creek, T19N R10-11W
1979-02-21	W.G. Kepner and	ASU 8950	1	Trout Creek, before confluence with Knight Creek, T18N R13W Sec. 23 SE4
	J.D. Burd			(UTM=3867873 N 260192 E)
1979-02-21	W.G. Kepner and	ASU 8953	1	Trout Creek, before confluence with Knight Creek, T18N R13W Sec. 23 SE4
	J.D. Burd			(UTM=3867873 N 260192 E)
1979-02-21	W.G. Kepner and	ASU 11625	1	Trout Creek, before confluence with Knight Creek, T18N R13W Sec. 23 SE4
	J.D. Burd			(UTM=3867873 N 260192 E)
1979-02-22	W.G. Kepner and	ASU 8958	1	Trout Creek, T19N R12W Sec. 35 NW4 (UTM=3874729 N 270304 E)
	J.D. Burd			
1984-03-27	J.N. Rinne and J.	ASU 11520	1	Trout Creek, T18N R12W Sec. 5 NE4 (UTM=3873433 N 265776 E) and T19N
	Belfit			R12W Sec. 32 SW4 (UTM=3873694 N 264829 E)

Table D-4j (continued). Trout Creek.

DATE (YYYY-MM-DD)	COLLECTOR	MUSEUM NUMBER	SOURCE	LOCATION DESCRIPTION
2001-07-05	A. Clark	ASU 18344	1	Trout Creek, near confluence with Ash Creek, T19N R11W Sec. 28 NE4 (UTM=3875708 N 276796 E)
2001-07-05	A. Clark	ASU 18345	1	Trout Creek, near confluence with McGee Wash, T19N R11W Sec. 27 C (UTM=3875522 N 278298 E)

Table D-4k. Wilder Creek.

DATE	COLLECTOR	MUSEUM	SOURCE	LOCATION DESCRIPTION
(YYYY-MM-DD)		NUMBER		
1988-07-09	J. Hinkle	ASU 16713	1	Wilder Canyon, at Wilder Spring (UTM=3842677 N 305154 E)
2001-03-28	R. Timmons and J.	ASU 18301	1	Wilder Creek, at and below Wilder Spring (UTM=3842443 N 305073 E)
	Voeltz			

Table D-5. Upper Gila River and Tributaries.

Table D-5a. Ash Creek.

DATE	COLLECTOR	MUSEUM	SOURCE	LOCATION DESCRIPTION
(YYYY-MM-DD)		NUMBER		
1874-07-XX	Dr. J.T. Rothrock	NMNH 016987	16	Ash Creek, Arizona, no specific locale (Gila nigra syntype)
1874-07-25	Dr. J.T. Rothrock	NMNH 015991	16	Ash Creek, Arizona, no specific locale

Table D-5b. Beaver Creek.

DATE	COLLECTOR	MUSEUM	SOURCE	LOCATION DESCRIPTION
(YYYY-MM-DD)		NUMBER		
1936-03-17	M.A. Gee	UMMZ 113528	15	Beaver Creek, at junction of Taylor and Beaver Creeks, Gila National Forest, 90
				miles S of Magdalena (UTM=3701799 N 769976 E)
1937-08-27	Gee and Carr	UMMZ 118182	15	Beaver Creek, tributary of East Fork of Gila River, no specific locale
1949-09-04	W.J. Koster and	MSB 2007	17	Beaver Creek, New Mexico, no specific locale
	K.R. Coburn			

Table	D-5c	Eagle	Creek.
1 uoio	D JU .	Lugio	CICCR.

DATE	COLLECTOR	MUSEUM	SOURCE	LOCATION DESCRIPTION	
(YYYY-MM-DD)		NUMBER			
1934-07-27	M.J. Madsen	UMMZ 216958	15	Eagle Creek 100 yds above Honeymoon Ranch (UTM=3704919 N 641182 E)	
1950-05-08	R.R. Miller	UMMZ 162744 thru 162746	8	Eagle Creek, 3.5-4 miles S of Eagle Creek Ranger Station (UTM=3699619 N 640775 E)	
1964-10-14	(not recorded)	ASU 1836	1	Eagle Creek, near Phelps Dodge Pumping Station (UTM=3660263 N 644270 E)	
1977-05-31	W.L. Minckley	ASU 7126	1	Eagle Creek, at diversion above Morenci Pumping Station, Graham Co. (UTM= 3658917 N 648008 E)	
1977-06-29	W.G. Kepner	ASU 7377	1	Eagle Creek, elev. 3700 ft (UTM= 3658916 N 648054 E)	
1977-07-01	W.G. Kepner	ASU 7329	1	Eagle Creek, elev. 3700 ft (UTM=3658916 N 648041E)	
1977-07-01	W.G. Kepner	ASU 7331	1	Eagle Creek, at 3700 ft contour at USGS Gauge near Phelps Dodge Power Plant above Morenci (UTM=3658923 N 648054 E)	
1977-07-02	W.G. Kepner	ASU 7342	1	Eagle Creek, elev. 3800 ft (UTM= 3660070 N 646326 E)	
1978-02-05	W.G. Kepner	ASU 7748	1	Eagle Creek, elev. 3700 ft (above USGS gauge) (UTM=3660263 N 644270 E)	
1978-08-16	W.G. Kepner	ASU 8055	1	Eagle Creek, elev. 3660 ft (UTM=3659886 N 646273 E)	
1978-08-16	W.G. Kepner	ASU 8063	1	Eagle Creek, elev. 3670 ft (UTM=3658930 N 647962 E)	
1978-08-16	W.G. Kepner	ASU 8066	1	Eagle Creek, elev. 3620 ft (UTM=3658910 N 647988 E)	
1980-06-25	W.G. Kepner	ASU 8423	1	Eagle Creek, 3/10 km above Phelps Dodge Pump Station (UTM=3659974 N 646398 E)	
1982-07-15	B. Jensen	ASU 12702	1	Eagle Creek, no specific locale	
1982-07-16	J. Brooks and P.C. Marsh	ASU 12009	1	Eagle Creek, ca. 1/4 mile below Phelps Dodge Reservoir (UTM=3659416 N 646008 E)	
1983-05-18	W.G. Kepner	ASU 10422	1	Eagle Creek, lower, no specific locale	
1983-05-19	B.D. DeMarais and W.L. Minckley	ASU 11471	1	Eagle Creek, below Phelps Dodge Pump Station, Greenlee Co. (UTM=3658898 N 647988 E)	
1983-05-21	B.D. DeMarais	ASU 10710	1	Eagle Creek, upper, 3 miles below Honeymoon, Greenlee Co. (UTM=3702384 N 641341 E)	
1985-05-19	W.L. Minckley and P.C. Marsh	ASU 10435	1	Eagle Creek, at Red Tanks, 4 miles above mouth, T5S R28E Sec. 18, Greenlee Co., Quad=Guthrie (UTM=3651413 N 648828 E)	
1985-05-19	W.L. Minckley and P.C. Marsh	ASU 10450	1	Eagle Creek, at Bat Cove, T5S R29E Sec. 6, Greenlee Co., Quad=Clifton (UTM=3654950 N 647889 E)	
1985-05-20	W.L. Minckley and P.C. Marsh	ASU 10434	1	Eagle Creek, just below new diversion dam (UTM=3659416 N 646008 E)	

uble D Se (continued). Eugle creek				
DATE (YYYY-MM-DD)	COLLECTOR	MUSEUM NUMBER	SOURCE	LOCATION DESCRIPTION
1985-05-21	W.L. Minckley and P.C. Marsh	ASU 10443	1	Eagle Creek, near San Carlos Reservation boundary, T4S R28E Sec. 5, Greenlee Co., Quad=Clifton (UTM=3664999 N 640573 E)
1985-05-21	W.L. Minckley and P.C. Marsh	ASU 10446	1	Eagle Creek, 3 miles below F.R. 217A, T1N R28E Sec. 18, Greenlee Co., Quad=Robinson Mesa (UTM=3700626 N 640496 E)
1985-05-22	W.G. Kepner	ASU 10428	1	Eagle Creek, gauge at Sheep Wash, T1S R29E Sec. 32, Quad=Bee Canyon (UTM=3683914 N 639958 E)
1985-05-23	W.L. Minckley and P.C. Marsh	ASU 10441	1	Eagle Creek, below Phelps Dodge pumping station (UTM=3658388 N 646185 E)
1985-10-16	J. Brooks and P.C. Marsh	ASU 13448	1	Eagle Creek, borrow pit below P-D Diversion Dam, Greenlee Co. (UTM=3659005 N 645862 E)
1987-07-16	J. Brooks and P.C. Marsh	ASU 11644	1	Eagle Creek, 0.25 miles below new diversion dam (UTM=3659005 N 645862 E)
1987-07-17	J. Brooks and P.C. Marsh	ASU 12017	1	Eagle Creek, below P-Bar Ranch, Greenlee Co (UTM=3664881 N 642600 E).
1991-06-19	R. Timmons and A. Velasco	ASU 14751	1	Eagle Creek, above diversion dam (UTM=3660263 N 644270 E)
1992-05-19	A. Anderson and D. Anderson	ASU 15986	1	Eagle Creek, just above Phelps Dodge Diversion (UTM=3660263 N 644270 E)

Table D-5c (continued). Eagle Creek

Table D-5d. Gila River (upper, above Coolidge Dam).

DATE	COLLECTOR	MUSEUM	SOURCE	LOCATION DESCRIPTION
(YYYY-MM-DD)		NUMBER		
XXXX-XX-XX	Lt. W.L. Carpenter	NMNH 041173	16	Gila River, at Fort Thomas (UTM=3656924 N 596955)
1938-06-30	Hubbs	UMMZ 124744	8	Gila River, on US 260 at Cliff, T15S R17W (UTM=3648722 N 724057 E)
1949-08-23	W.J. Koster and	MSB 1739	17	Gila River, 1 mile E of Arizona border (UTM=3618792 N 684465 E)
	K.R. Coburn			
1949-08-24	W.J. Koster and	MSB 2010	17	Gila River, at Redrock (UTM=3620803 N 712998 E)
	K.R. Coburn			
1949-08-25	W.J. Koster and	MSB 1732	17	Gila River, at Cliff (UTM=3648722 N 724057 E)
	K.R. Coburn			
1949-08-26	W.J. Koster and	MSB 1736	17	Gila River, 5 miles below Cliff (UTM=3640319 N 725089 E)
	K.R. Coburn			

	lilueu). Olla Kivel			
DATE (YYYY-MM-DD)	COLLECTOR	MUSEUM NUMBER	SOURCE	LOCATION DESCRIPTION
1949-08-26	W.J. Koster and K.R. Coburn	MSB 1737	17	Gila River, ca. 11 miles below Cliff (UTM=3632500 N 724476 E)
1949-08-27	W.J. Koster and K.R. Coburn	MSB 1752	17	Gila River, ca. 7 miles NE of Gila (UTM=3659330 N 730762 E)
1950-05-06	R.R. Miller and H.E. Winn	UMMZ 162740	15	Gila River, ca. 6 miles above Redrock, at mouth of box canyon (UTM=3623914 N 719263 E)
1951-08-18	E.H. Huntington	MSB 1748	17	West Fork of Gila River, no specific locale
1952-09-16	E.H. Huntington	MSB 1729	17	East Fork of Gila River, 0.5 miles above mouth of Taylor Creek (UTM=3702345 N 769918 E)
1953-06-11	J. Sands and E.H. Huntington	MSB 1743	17	Gila River, 56 miles above Gila (questionable locality information)
1953-06-11	J. Sands and E.H. Huntington	MSB 1745	17	Gila River, 4.5 miles below Cliff (UTM=3641086 N 724935 E)
1953-06-12	J. Sands and E.H. Huntington	MSB 1747	17	Gila River, 9 miles below Cliff (UTM=3635566 N 723862 E)
1965-10-28	G.C. Kobetich	MSB 3130	17	West Fork Gila River, at confluence with Gila River (UTM=3681841 N 751243 E)
1966-08-20	G.C. Kobetich	MSB 2767	17	Gila River, 0.5 miles below Lyon's lodge (UTM=3675307 N 763518 E)
1966-10-08	G.C. Kobetich and J. White	MSB 2624	17	Gila River, 0.25 miles below Lyon's lodge (UTM=3675048 N 763781 E)
1971-06-05	(not recorded)	ASU 7637	1	East Fork of Gila River, just above confluence with Middle Fork (UTM=3675273 N 763605 E)
1974-05-16	R.D. Suttkus	TMNH 89786	18	Gila River, 1.9 miles E of Cliff, old Hwy 180 (UTM=3648863 N 723272 E)
1977-08-05	Suttkus and Clemmer	TMNH 103403	18	Gila River, at new Hwy 180 bridge near Cliff (UTM=3647678 N 724016 E)
1977-08-05	Suttkus and Clemmer	TMNH 103411	18	Gila River, 0.6 miles S of Hwy 180, 1.9 miles SE of Riverside (UTM=3643750 N 724848 E)
1980-06-26	D.A. Hendrickson	ASU 8408	1	Gila River, between Cliff and Riverside, T6S R17W Sec 9 NE4 (UTM=3646342 N 725115 E)
1983-02-02	D.A. Hendrickson	ASU 11490	1	Gila River, at mouth of Patterson Canyon at IFG station (UTM=3634710 N 723429 E)
1983-04-06	D.A. Hendrickson	ASU 11496	1	Gila River, 1 mile above Redrock Bridge (UTM=3621962 N 714930 E)

Table D-5d (continued). Gila River (upper, above Coolidge Dam).

DATE	COLLECTOR	MUSEUM	SOURCE	LOCATION DESCRIPTION
(YYYY-MM-DD)		NUMBER		
1983-05-31	D.A. Hendrickson	ASU 13186	1	Gila River, at sandhill crane field below first bridge above Cliff (UTM=3650045 N 725247 E)
1983-06-03	D.A. Hendrickson	ASU 11536	1	Gila River, at mouth of Patterson Canyon (UTM=3634710 N 723429 E)
1983-06-06	D.A. Hendrickson	ASU 11327	1	Gila River, at mouth of Conner Box Canyon, 1km below USGS gauge (UTM=3624666 N 719565 E)
1983-08-03	L.M. Page and K.S. Cummings	INHS 88357	12	Gila River, 1 mile SE of Cliff (UTM=3648585 N 723305 E)
1984-06-01	D.A. Hendrickson	ASU 11827	1	Gila River, 0.5 miles below mouth of Mogollon Creek (UTM=3658276 N 731155 E)
1984-07-01	D. Kubly	ASU 11801	1	Gila River, at Patterson Canyon, 0.25 miles above IFG site (UTM=3634710 N 723429 E)
1984-07-18	(not recorded)	ASU 13141	1	Gila river, in backwater below Bonita Creek confluence (UTM=3639769 N 642553 E)
1984-08-01	D. Kubly	ASU 11504	1	Gila River, below bridge at sandhill crane field (UTM=3649780 N 725115 E)
1987-07-14	K.R. Bestgen and	MSB 4815	17	Gila River, at Indian ruins 5 km upstream of Gila Bridge (UTM=3654424 N
	L.A. Fitzgerald			728155 E)
1991-10-10	D.L. Propst	ASU 15992	1	East fork of Gila River, at Fowler Ranch (UTM=3693430 N 768627 E)
1994-06-10	C.L. Springer	MSB 25387	17	Gila River, at Gila Wilderness Area, New Mexico

Table D-5d (continued). Gila River (upper, above Coolidge Dam).

Table D-5e. San Carlos River.

DATE	COLLECTOR	MUSEUM	SOURCE	LOCATION DESCRIPTION
(YYYY-MM-DD)		NUMBER		
XXXX-XX-XX	H.W. Henshaw	MCZ 35963	13	San Carlos (<i>Gila nigra</i> syntype)
1874-10-17	H.W. Henshaw	NMNH 016972	16	San Carlos, Arizona (Gila nigra syntype)
1968-03-26	W.L. Minckley and G. Kobetich	ASU 4644	1	Warm Spring, on north side of San Carlos River 10 miles NE of San Carlos (UTM=3699479 N 573045 E)
1968-06-05	W.L. Minckley and J.N. Rinne	ASU 6853	1	San Carlos River, at Warm Spring (UTM= 3699526 N 572931 E)
1983-05-17	B.D. DeMarais and P.C. Marsh	ASU 10419 thru 10421	1	San Carlos River, above Warm Spring (UTM=3699377 N 572837 E)

Table D-5f. San Francisco River.

DATE	COLLECTOR	MUSEUM	SOURCE	LOCATION DESCRIPTION
(YYYY-MM-DD)		NUMBER		
1872-XX-XX	E.D. Cope	ANSP 19458	10	San Francisco River, New Mexico, no specific locale
1872-XX-XX	E.D. Cope	ANSP 19578	10	San Francisco River, New Mexico, no specific locale
1872-XX-XX	E.D. Cope	ANSP 19110	10	San Francisco River, New Mexico, no specific locale
1948-09-04	W.J. Koster and K.	MSB 1738	17	Rio San Francisco, 1 mile above Reserve (UTM=3734403 N 707360 E)
	Rafferty Jr.			
1948-09-07	W.J. Koster and K.	MSB 1730	17	Rio San Francisco, at Frisco Hot Springs (UTM=3679445 N 697638 E)
	Rafferty Jr.			
1948-09-08	W.J. Koster and K.	MSB 1731	17	Rio San Francisco, 0.75 miles below Frisco Hot Springs (UTM=3678159 N
	Rafferty Jr.			697295 E)

Table D-5g. Taylor Creek.

DATE	COLLECTOR	MUSEUM	SOURCE	LOCATION DESCRIPTION
(YYYY-MM-DD)		NUMBER		
1935-08-16	C.M. Tarzwell	UMMZ 110434	15	Taylor Creek, near road between Beaverhead and Silver City, Gila National Forest (UTM=3698167 N 775036 E)
1937-08-26	Gee and Carr	UMMZ 118180	15	Taylor Creek, tributary to East Fork of Gila River, no specific locale

Table D-6. Lower Gila River and Tributaries.

Table D-6a. Aravaipa Creek.

DATE	COLLECTOR	MUSEUM	SOURCE	LOCATION DESCRIPTION
(YYYY-MM-DD)		NUMBER		
1943-10-31	S. Hendrickson	UMMZ 141721	8	Aravaipa Creek, Pinal Co. (UTM=3634951 N 536789 E)
1943-10-31	S. Hendrickson	UA 95-87	7	Aravaipa Creek, 11-14 miles ENE from Winkelman (UTM=3640576 N 540766 E)
1949-05-26	W.I. Follett and R.C. Snyder	CU 18204	3	Aravaipa Creek, 12.6 miles from Winkelman, Pinal Co. (UTM=3640551 N 540689 E)
1950-XX-XX	R.R. Miller	UMMZ 162753	8	Aravaipa Creek, T6S R17E Sec. 19 (UTM=3639850 N 552094 E)
1953-03-22	C. Lowe	UA 95-115	7	Aravaipa Creek, 10 miles NE of Jct77 and Aravaipa Road, Pinal Co. (UTM=3633577 N 531226 E)
1955-02-26	C. Lowe	UA 95-134	7	Aravaipa Creek, at 2650 ft (UTM=3636815 N 538224 E)
1957-03-17	C. Lowe	UA 95-145	7	Aravaipa Creek, at 2600 ft (UTM=3636803 N 538218 E)

DATE	COLLECTOR	MUSEUM	SOURCE	LOCATION DESCRIPTION
(YYYY-MM-DD)		NUMBER	_	
1959-03-07	(not recorded)	UA 95-74	7	Aravaipa Creek, no specific locale
1960-04-03	W.G. Heath	UA 95-199	7	Aravaipa Creek, at Old Deer Creek (UTM=3641773 N 545764 E)
1960-10-16	W.G. Heath	UA 95-207	7	Aravaipa Creek, 12 miles E of highway at ca. 2500 ft contour, Pinal Co. (UTM=3636816 N 538205 E)
1964-04-15	J.T. Harralson	UA 95-219	7	Aravaipa Creek, ca. 2 miles W of Woods Ranch (UTM=3636784 N 538218 E)
1964-04-17	W.L. Minckley and A. Wick	ASU 664	1	Aravaipa Creek, at road end in canyon 12.5 miles from US 77, Pinal Co. (UTM=3640728 N 540540 E)
1964-04-17	W.L. Minckley and A. Wick	ASU 670	1	Aravaipa Creek, 10 miles by road from US 77 on Aravaipa Canyon Road, Pinal Co. (UTM=3640728 N 540540 E)
1964-04-17	W.L. Minckley and A. Wick	ASU 1232	1	Aravaipa Creek, 10 miles by road from US 77 on Aravaipa Canyon Road, Pinal Co. (UTM=3640728 N 540540 E)
1964-04-17	W.L. Minckley and A. Wick	ASU 1233	1	Aravaipa Creek, 10 miles by road from US 77 on Aravaipa Canyon Road, Pinal Co. (UTM=3640728 N 540540 E)
1964-04-17	W.L. Minckley	ASU 1234	1	Aravaipa Creek, 10 miles by road from US 77 on Aravaipa Canyon Road, Pinal Co. (UTM=3640728 N 540540 E)
1964-04-17	W.L. Minckley	ASU 1235	1	Aravaipa Creek, 10 miles by road from US 77 on Aravaipa Canyon Road, Pinal Co. (UTM=3640728 N 540540 E)
1964-04-17	W.L. Minckley and A. Wick	ASU 1434	1	Aravaipa Creek, 10 miles by road from US 77 on Aravaipa Canyon Road, Pinal Co. (UTM=3640728 N 540540 E)
1964-11-06	W.E. Barber and L. Gardner	ASU 1598	1	Aravaipa Creek, T6S R17E boundary Sec. 13 & 24, Pinal Co. (UTM=3640728 N 540540 E)
1964-12-22	W.E. Barber and L. Gardner	ASU 1625	1	Aravaipa Creek, T6S R18E Sec. 24, Pinal Co. (UTM=3641731 N 548768 E)
1965-02-27	W.E. Barber and W.E. Koehn	ASU 1634	1	Aravaipa Creek, T6S R17E boundary Sec. 13 & 24, Pinal Co. (UTM=3640728 N 540540 E)
1965-05-01	W.E. Barber	ASU 1796	1	Aravaipa Creek, T6S R18E Sec. 24, Pinal Co. (UTM=3641731 N 548768 E)
1965-08-05	G.F. Adams	UA 65-90	7	Aravaipa Creek, E of Brandenburg Peak at Woods Ranch (UTM=3640520 N 540664 E)
1966-05-11	D. Thomson	UA 66-134	7	Aravaipa Creek, lower, above Panoram (UTM=3640519 N 540714 E)

DATE	COLLECTOR	MUSEUM	SOURCE	LOCATION DESCRIPTION
(YYYY-MM-DD)		NUMBER		
1966-06-04	W.E. Barber	ASU 3106	1	Aravaipa Creek, T6S R18E Sec. 24 NE4 NW4, Pinal Co. (UTM=3641731 N 548768 E)
1966-08-07	W.E. Barber	ASU 3099	1	Aravaipa Creek, T6S R19E Sec. 19 SW4 NW4, Graham Co. (UTM=3640237 N 552126 E)
1966-09-17	W.E. Barber	ASU 3100	1	Aravaipa Creek, T6S R19E Sec. 19 SW4 NW4, Graham Co. (UTM=3640237 N 552126 E)
1966-10-15	W.E. Barber	ASU 3094	1	Aravaipa Creek, T6S R17E Sec. 24 NW4, Pinal Co. (UTM=3640728 N 540540 E)
1966-10-15	W.E. Barber	ASU 3117	1	Aravaipa Creek, T6S R17E Sec. 13 NE4 SE4, Pinal Co. (UTM=3640728 N 540540 E)
1966-11-11	W.E. Barber	ASU 3097	1	Aravaipa Creek, T6S R19E Sec. 19 SW4 NE4, Pinal Co. (UTM=3641731 N 548768 E)
1966-12-10	W.E. Barber	ASU 3095	1	Aravaipa Creek, T6S R17E Sec. 24 NW4, Pinal Co. (UTM=3640728 N 540540 E)
1967-01-14	W.E. Barber	ASU 3089	1	Aravaipa Creek, T6S R18E Sec. 24 NE4 NW4, Pinal Co. (UTM=3641731 N 548768 E)
1967-02-09	W.E. Barber	ASU 3096	1	Aravaipa Creek, T6S R17E Sec. 24 NW4, Pinal Co. (UTM=3640728 N 540540 E)
1967-02-11	W.E. Barber	ASU 3101	1	Aravaipa Creek, T6S R19E Sec. 19 SW4 NW4, Graham Co. (UTM=3641731 N 548768 E)
1967-02-12	W.E. Barber	ASU 3090	1	Aravaipa Creek, T6S R18E Sec. 24 NE4 NW4 (UTM=3641731 N 548768 E)
1967-02-12	W.E. Barber	ASU 3111	1	Aravaipa Creek, T6S R18E Sec. 14 SE4 SE4, Pinal Co. (UTM=3641731 N 548768 E)
1967-03-11	W.E. Barber	ASU 3091	1	Aravaipa Creek, T6S R18E Sec. 24 NE4 NW4, Pinal Co. (UTM=3641731 N 548768 E)
1967-03-11	W.E. Barber	ASU 3102	1	Aravaipa Creek, T6S R19E Sec. 19 SW4 NW4, Graham Co. (UTM=3640237 N 552126 E)
1967-03-11	W.E. Barber	ASU 3112	1	Aravaipa Creek, T6S R18E Sec. 14 SE4 SE4, Pinal Co. (UTM=3641731 N 548768 E)
1967-03-11	W.E. Barber	ASU 3115	1	Aravaipa Creek, T6S R18E Sec. 14 SW4 NE4, Pinal Co. (UTM=3641731 N 548768 E)

DATE (YYYY-MM-DD)	COLLECTOR	MUSEUM NUMBER	SOURCE	LOCATION DESCRIPTION
1967-03-11	W.E. Barber	ASU 3116	1	Aravaipa Creek, T6S R18E Sec. 15 SE4 NW4, Pinal Co. (UTM=3641731 N 548768 E)
1967-04-12	W.E. Barber	ASU 3092	1	Aravaipa Creek, T6S R18E Sec. 24 NE4 NW4, Pinal Co. (UTM=3641731 N 548768 E)
1967-04-12	W.E. Barber	ASU 3103	1	Aravaipa Creek, T6S R19E Sec. 19 SW4 NW4, Graham Co. (UTM=3640237 N 552126 E)
1967-04-12	W.E. Barber	ASU 3108	1	Aravaipa Creek, T6S R18E Sec. 24 NE4 NW4, Pinal Co. (UTM=3641731 N 548768 E)
1967-05-30	W.E. Barber	ASU 3093	1	Aravaipa Creek, T6S R18E Sec. 24 NE4 NW4, Pinal Co. (UTM=3641731 N 548768 E)
1967-05-30	W.E. Barber	ASU 3098	1	Aravaipa Creek, T6S R19E Sec. 19 SW4 NE4, Graham Co. (UTM=3640237 N 552126 E)
1967-05-30	W.E. Barber	ASU 3109	1	Aravaipa Creek, T6S R18E Sec. 24 NE4 NW4, Pinal Co. (UTM=3641731 N 548768 E)
1967-05-30	W.E. Barber	ASU 3113	1	Aravaipa Creek, T6S R18E Sec. 14 SE4 SE4, Pinal Co. (UTM=3641731 N 548768 E)
1967-05-30	W.E. Barber	ASU 3114	1	Aravaipa Creek, T6S R18E Sec. 14 SE4 SE4, Pinal Co. (UTM=3641731 N 548768 E)
1967-06-11	W.E. Barber	ASU 3107	1	Aravaipa Creek, T6S R18E Sec. 24 NE4 NW4, Pinal Co. (UTM=3641731 N 548768 E)
1967-07-29	W.E. Barber	ASU 3104	1	Aravaipa Creek, T6S R19E Sec. 19 SW4 NW4, Graham Co. (UTM=3640237 N 552126 E)
1967-07-29	W.E. Barber	ASU 3110	1	Aravaipa Creek, T6S R18E Sec. 24 NE4 NW4, Pinal Co. (UTM=3641731 N 548768 E)
1967-08-21	W.E. Barber	ASU 3105	1	Aravaipa Creek, T6S R19E Sec. 19 SW4 NW4, Graham Co. (UTM=3640237 N 552126 E)
1967-09-30	J. Rinne	ASU 4603	1	Aravaipa Creek, Pinal Co. (UTM=3640728 N 540540 E)
1969-04-20	W.L. Minckley	ASU 3902	1	Aravaipa Creek, at Wood's Ranch, Pinal Co. (UTM=3640728 N 540540 E)
1969-04-20	W.L. Minckley	ASU 4054	1	Aravaipa Creek, at Wood's Ranch, Pinal Co. (UTM=3640728 N 540540 E)
1971-06-14	Suttkus, Clemmer, and Caurso	TMNH 71104	18	Aravaipa Creek, 2.2 miles NE of Mammoth (questionable locality information, there is no stretch of Aravaipa Creek 2.2 miles NE of Mammoth)

DATE (YYYY-MM-DD)	COLLECTOR	MUSEUM NUMBER	SOURCE	LOCATION DESCRIPTION
1972-04-21	W.G. Kepner	ASU 6632	1	Aravaipa Creek, T6S R17E Sec. 24 SW4 NW4, Sta. 8, Pinal Co. (UTM=3640728 N 540540 E)
1972-04-22	Ichthyology class	ASU 11342	1	Aravaipa Creek, in pond created by dike on Woods Ranch, Pinal Co. (UTM=3640728 N 540540 E)
1972-05-06	W.G. Kepner	ASU 6639	1	Aravaipa Creek, Hells Half Acre Canyon, T6S R18E Sec. 8 center NE4, Pinal Co. (UTM=3642128 N 544858 E)
1973-09-09	R. Mcnatt	ASU 6700	1	Aravaipa Creek, at mouth of Turkey Creek (UTM=3640237 N 552126 E)
1973-09-10	R. Mcnatt	ASU 6699	1	Aravaipa Creek, at Hell Hole, Pinal Co. (UTM=3641731 N 548768 E)
1973-09-10	W.G. Kepner	ASU 7104	1	Aravaipa Creek, half-way between Booger and Horse Camp Canyons, Pinal Co. (UTM=3641731 N 548768 E)
1973-09-11	W.G. Kepner	ASU 7092	1	Aravaipa Creek, at Virgus Canyon, Graham Co. (UTM=3641773 N 545764 E)
1973-09-11	W.G. Kepner	ASU 7095	1	Aravaipa Creek, 0.5 miles upstream from Painted Cave Canyon, Pinal Co. (UTM=3642128 N 544858 E)
1973-09-11	W.G. Kepner	ASU 7100	1	Aravaipa Creek, at Woods Ranch, Pinal Co. (UTM=3640728 N 540540 E)
1974-11-09	Ichthyology Class	ASU 6285	1	Aravaipa Creek, T6S R18E Sec. 24 E2, Sta. 12, Pinal Co. (UTM=3640728 N 540540 E)
1974-11-09	Ichthyology Class	ASU 6300	1	Aravaipa Creek, T6S R18E Sec. 24 S2 NE4, Sta. 11, Pinal Co. (UTM=3641731 N 548768 E)
1974-11-09	Zoology 473	ASU 6753	1	Aravaipa Creek, T6S R19E Sec. 19 center, Graham Co. (UTM=3640237 N 552126 E)
1974-11-10	Ichthyology Class	ASU 6315	1	Aravaipa Creek, T6S R18E Sec. 17 NW4 NE4, Sta. 9, Pinal Co. (UTM=3642128 N 544858 E)
1976-10-23	W.L. Minckley	ASU 7000	1	Aravaipa Creek, 200 yds W of Turkey Creek T6S R19E Sec. 19 NE4 SW4, Graham Co.(UTM=3640237 N 552126 E)
1976-10-25	W.G. Kepner	ASU 7025	1	Aravaipa Creek, below Whites Ranch T6S R17E Sec. 34 SW4 SE4, Pinal Co. (UTM=3636357 N 537879 E)
1976-11-11	W.G. Kepner	ASU 7568	1	Aravaipa Creek, elev. 3090 ft, Graham Co. (UTM=3640237 N 552126 E)
1977-02-15	W.L. Minckley	ASU 7186	1	Aravaipa Creek, elev. 2475 ft, Pinal Co. (UTM=3636357 N 537879 E)
1977-02-15	W.L. Minckley	ASU 7190	1	Aravaipa Creek, elev. 2480 ft, Pinal Co.(UTM=3636357 N 537879 E)
1977-02-19	W.L. Minckley	ASU 7199	1	Aravaipa Creek, elev. 3200 ft, Graham Co. (UTM=3637363 N 557879 E)
1977-02-19	W.L. Minckley	ASU 7202	1	Aravaipa Creek, elev. 3090 ft, Graham Co. (UTM=3637363 N 557879 E)

DATE	COLLECTOR	MUSEUM	SOURCE	LOCATION DESCRIPTION
(YYYY-MM-DD)		NUMBER		
1977-07-16	W.G. Kepner	ASU 7291	1	Aravaipa Creek, elev. 2850 ft, Pinal Co. (UTM=3641731 N 548768 E)
1977-07-16	W.G. Kepner	ASU 7294	1	Aravaipa Creek, elev. 3090 ft, Graham Co. (UTM=3640237 N 552126 E)
1977-07-17	W.G. Kepner	ASU 7282	1	Aravaipa Creek, elev. 2400 ft, Pinal Co. (UTM=3636357 N 537879 E)
1977-07-19	W.G. Kepner	ASU 7305	1	Aravaipa Creek, between Horse Camp and Paisano canyons, Pinal Co. (UTM=3641731 N 548768 E)
1977-07-19	W.G. Kepner	ASU 7312	1	Aravaipa Creek, 0.5 miles above Javelina Canyon, Pinal Co. (UTM=3642128 N 544858 E)
1977-07-19	W.G. Kepner	ASU 7321	1	Aravaipa Creek, at mouth of Paisano Canyon, Pinal Co. (UTM=3641731 N 548768 E)
1977-07-20	W.G. Kepner	ASU 7317	1	Aravaipa Creek, at Paisano Canyon, Pinal Co. (UTM=3641731 N 548768 E)
1977-09-16	W.G. Kepner	ASU 7421	1	Aravaipa Creek, elev. 3090 ft, Graham Co. (UTM=3640237 N 552126 E)
1977-09-17	W.G. Kepner	ASU 7406	1	Aravaipa Creek, elev. 2400 ft, Pinal Co. (UTM=3633691 N 532857 E)
1977-09-17	R. Clarkson and S. Burton	ASU 7428	1	Aravaipa Creek, elev. 2850 ft, Pinal Co. (UTM=3641731 N 548768 E)
1977-09-23	W.G. Kepner	ASU 7441	1	Aravaipa Creek, half-way between Javelina Virgus canyons, Pinal Co. UTM=3642128 N 544858 E)
1977-09-23	W.G. Kepner	ASU 7450	1	Aravaipa Creek, at Paisano Canyon, Pinal Co. (UTM=3641731 N 548768 E)
1977-12-03	W.G. Kepner	ASU 7652	1	Aravaipa Creek, elev. 3090 ft, Graham Co. (UTM=3640237 N 552126 E)
1977-12-03	W.G. Kepner	ASU 7662	1	Aravaipa Creek, elev. 3090 ft, Graham Co. (UTM=3640237 N 552126 E)
1977-12-04	W.G. Kepner	ASU 7645	1	Aravaipa Creek, elev. 2480 ft, Pinal Co. (UTM=3636357 N 537879 E)
1980-01-15	N. Dye and B. Minckley	UA 95-64	7	Aravaipa Creek, at Woods Ranch, Pinal Co. (UTM=3640462 N 540657 E)
1983-04-16	W.G. Kepner	ASU 10315 thru 10340	1	Aravaipa Creek, at Woods Ranch, Pinal Co. (UTM=3640728 N 540540 E)
1983-04-22	D.A. Hendrickson	ASU 11698	1	Aravaipa Creek, no specific locale
1983-09-15	K. Karp	ASU 10619	1	Aravaipa Creek, between Paisano and Hell Hole canyons, Pinal Co. (UTM=3641731 N 548768 E)
1985-10-10	W.L. Minckley	ASU 10569	1	Aravaipa Creek, at Turkey Creek confluence, Graham Co. (UTM=3640030 N 552010 E)

DATE	COLLECTOR	MUSEUM	SOURCE	LOCATION DESCRIPTION
(YYYY-MM-DD)		NUMBER		
1985-10-20	W.L. Minckley	ASU 10576	1	Aravaipa Creek, at Sycamore Tree, Pinal Co. (UTM=3633858 N 535145 E)
1985-10-20	W.L. Minckley	ASU 10584	1	Aravaipa Creek, at Woods Ranch, Pinal Co. (UTM=3640728 N 540540 E)
1986-05-12	K. Karp	ASU 10639	1	Aravaipa Creek, between Turkey Creek & Paisano Canyon, Graham & Pinal Co. (UTM=3640030N 552010E)
1987-03-27	W.G. Kepner	ASU 11181	1	Aravaipa Creek, at Paisano Canyon, Pinal Co. (UTM=3641731 N 548768 E)
1987-08-10	K.L. Young and F.J. Abarca	ASU 14804	1	Aravaipa Creek, upper, T6S R19E Sec. 21/28, Graham Co. (UTM=3639660 N 552054 E)
1988-07-06	K.L. Young and F.J. Abarca	ASU 12636	1	Aravaipa Creek, west end about 0.5 miles upstream of Woods Ranch, Pinal Co. (UTM=3640506 N 540759 E)
1990-10-20	W.L. Minckley	ASU 14546	1	Aravaipa Creek, lower, Sec. 1-7, Pinal Co. (UTM=3640488 N 540714 E)
1992-05-18	A. Anderson and D. Anderson	ASU 15985	1	Aravaipa Creek, above wilderness area (UTM= 3639685 N 552131 E)

Table D-6b. Babocomari Creek.

DATE	COLLECTOR	MUSEUM	SOURCE	LOCATION DESCRIPTION
(YYYY-MM-DD)		NUMBER		
1950-04-26	R.R. Miller and H.E. Winn	UMMZ 162696	8	Babocomari Creek, 3.5 miles by road below Babocomari Ranch (UTM=3507541 N 573718 E) (Identified as <i>G. robusta</i> approaching <i>G. intermedia</i> ; may be <i>G. nigra</i>)

Table D-6c. Gila River (lower, below Coolidge Dam).

DATE	COLLECTOR	MUSEUM	SOURCE	LOCATION DESCRIPTION
(YYYY-MM-DD)		NUMBER		
XXXX-XX-XX	E.A. Mearns	NMNH 075985	16	Gila River, Gila Arizona (UTM=3626691 N 211205 E)
1929-04-19	G.M. Kranzthor	NMNH 094268	16	Gila River, just below Gillespie Dam, Arizona (UTM=3677577 N 334969 E)
	and G.S. Myers			
1943-05-09	J.R. Simon	UMMZ 146666	8	Gila River, 1 mile below Winkelman (UTM=3649744 N 519626 E)

Table D-6d. San Pedro River.

DATE	COLLECTOR	MUSEUM	SOURCE	LOCATION DESCRIPTION
(YYYY-MM-DD)		NUMBER		
XXXX-XX-XX	(not recorded)	MNHN 384	14	San Pedro River (<i>Gila grahami</i> syntype)
1840-XX-XX	J.H. Clark	MCZ 1985	4	San Pedro River (<i>Gila grahami</i> cotype)
1840-XX-XX	J.H. Clark	ANSP 4185	2	San Pedro River (<i>Gila grahami</i> cotype)
1851-XX-XX	J.H. Clark	NMNH 000252	22	San Pedro River (<i>Gila grahami</i> syntype)
1851-XX-XX	J.H. Clark	NMNH 000253	22	San Pedro River (<i>Gila grahami</i> syntype)
1931-06-09	B. Campbell	NMNH 130207	16	San Pedro River, near Tombstone (UTM=3509252 N 577426 E)

Table D-6e. Turkey Creek.

DATE	COLLECTOR	MUSEUM	SOURCE	LOCATION DESCRIPTION
(YYYY-MM-DD)		NUMBER		
1995-03-13	J.R. Simms	ASU 16136	1	Turkey Creek, near cliff dwelling (UTM=3638302 N 552667 E)
1995-03-13	J.R. Simms	ASU 16139	1	Turkey Creek, 0.5 miles above confluence with Aravaipa Creek (UTM=3638297 N 552791 E)

Table D-7. Salt River and Tributaries.

Table D-7a. Black River.

DATE	COLLECTOR	MUSEUM	SOURCE	LOCATION DESCRIPTION
(YYYY-MM-DD)		NUMBER		
1935-07-10	M.A. Gee	UMMZ 110438	8	East fork of Black River, at Buffalo crossing, ca. 0.5 miles above confluence with W fork of Black River (UTM=3736168 N 654590 E)
1936-06-16	M.A. Gee	UMMZ 113545	8	East fork of Black River, 3 miles above confluence with W fork of Black River (UTM=3739176 N 655785 E)
1937-04-23	Tarzwell and Smith	UMMZ 121651	8	West fork of East branch of Black River, at Three Forks (UTM=3748277 N 656650 E)
1937-06-17	R. Harrall	UMMZ 121628	8	East fork of Black River, at Buffalo crossing (UTM=3736047 N 654526 E)
1937-07-02	Tarzwell and Smith	UMMZ 121660	8	East fork of Black River, at Buffalo crossing (UTM=3736047 N 654526 E)
1964-06-13	Navarre	USGS 1148	19	Black River, 1 mile above Sharp Creek (UTM=3711887 N 621293 E)
1964-06-13	Navarre	USGS 1150	19	Black River, at mouth of Sharp Creek (UTM=3711133 N 620090 E)
1964-07-21	Navarre	USGS 1151	19	Black River, 1 mile below Bonito Creek (UTM=3715487 N 596442 E)
1964-11-04	Navarre	USGS 1149	19	Black River, at George's Basin Road (UTM=3721437 N 583783 E)

			COLIDOE	
DATE	COLLECTOR	MUSEUM	SOURCE	LOCATION DESCRIPTION
(YYYY-MM-DD)		NUMBER		
1965-07-08	G.C. Kobetich	MSB 3192	17	Black River, at old Military Crossing, Fort Apache Indian Reservation
				(UTM=3714892 N 598485 E)
1966-07-07	L.H. Carufel	ASU 2434	1	Black River, at Buffalo Crossing, T4N R28E Sec. 1 (UTM=3737879 N 655764
				E)
1967-06-21	G.C. Kobetich	MSB 3585	17	Black River, at old Military Crossing, Fort Apache Indian Reservation
				(UTM=3714892 N 598485 E)
1967-06-26	G.C. Kobetich	MSB 2507	17	Black River, at Tick Flats, Fort Apache Indian Reservation (UTM=3727725 N
				575791 E)
1967-06-26	J.N. Rinne	ASU 3203	1	Black River, T4N R21E Sec. 16, Gila Co. (UTM=3730379 N 573342 E)
1967-06-26	J.N. Rinne &	ASU 4776	1	Black River, at Tick Flats, T4N R21E Sec. 16, Gila Co. (UTM=3727725 N
	Anderson			575791 E)
1967-06-29	J.N. Rinne	ASU 3217	1	Black River, at 10 of Diamonds Ranch, Graham Co. (UTM=3717329 N 626058
				E)
1967-06-29	G.C. Kobetich	MSB 3584	17	Black River, 1.5 miles below 10 Diamonds Ranch (UTM=3715951 N 623485 E)
1968-06-03	J.E. Johnson	ASU 4646	1	Black River, at Black River Crossing on Fort Apache Indian Reservation, Gila Co.
				(UTM=3730379 N 573342 E)
1977-07-21	W.G. Kepner	ASU 7555	1	Black River, 100 m below Beaver Creek, Sta. 44, Apache-Greenlee Co. (UTM=
	-			3733010 N 651380 E)
1977-08-09	W.G. Kepner	ASU 7459	1	Black River, 0.5 miles above Fort Apache Indian Reservation, Apache-Greenlee
	-			Co. (UTM=3723840 N 638748 E)
1977-08-09	W.G. Kepner	ASU 7557	1	Black River, 0.5 miles above Fort Apache Indian Reservation, Apache National
	-			Forest line, Sec. 30, Apache-Greenlee Co. (UTM=3723840 N 638748 E)

Table D-7a (continued). Black River.

Table D-7b. Buzzard Roost Creek.

DATE	COLLECTOR	MUSEUM	SOURCE	LOCATION DESCRIPTION
(YYYY-MM-DD)		NUMBER		
2001-06-07	D. Weedman and	ASU 18321	1	Buzzard Roost Creek, downstream of Buzzard Roost Ranch T7N R12E Sec. 24 C
	P. Sponholtz			(UTM=3764078 N 492987 E)

Arizona Game and Fish Department

NGTR 186: Roundtail Chub Status Survey of the Lower Colorado River Basin

Table D-7c. Canyon Creek.

DATE (YYYY-MM-DD)	COLLECTOR	MUSEUM NUMBER	SOURCE	LOCATION DESCRIPTION
1967-06-17	J.N. Rinne	ASU 3168	1	Canyon Creek, 18 miles NNW Seneca (UTM=3743338 N 530762 E)

Table D-7d. Carrizo Creek.

DATE	COLLECTOR	MUSEUM	SOURCE	LOCATION DESCRIPTION
(YYYY-MM-DD)		NUMBER		
1950-05-18	R.R. Miller and	UMMZ 162773	8	Carrizo Creek, 66 miles NE of Globe at US 60 crossing (UTM=3761574 N
	H.E. Winn			565743 E)
1965-04-24	M.E. Braasch and	INHS 88498	12	Carrizo Creek, Carrizo (UTM=3761735 N 565341 E)
	D.L. Thomas			
1965-08-22	G.C. Kobetich	MSB 2885	17	Carrizo Creek, at Hwy 60 Bridge (UTM=3760726 N 566236 E)
1966-08-19	W.E. Barber	ASU 2455	1	Carrizo Creek, Hwy 60 crossing, Gila Co. (UTM=3761312 N 566510 E)
1967-06-21	W.S. Brown	ASU 3175	1	Carrizo Creek, T9N R17E Sec. 12, Navajo Co. (UTM=3784675 N 546345 E)
1967-06-22	W.S. Brown	ASU 3179	1	Carrizo Creek, T9N R18E Sec. 20, Navajo Co. (UTM=3780552 N 550119 E)
1967-06-25	J.N. Rinne	ASU 3196	1	Carrizo Creek, T8N R19E Sec. 24 SE4, Gila Co. (UTM=3761281 N 566516 E)
1967-06-25	J.N. Rinne	ASU 3199	1	Carrizo Creek, T8N R19E Sec. 24, Gila Co. (UTM=3761154 N 566551 E)
1967-06-25	J.N. Rinne	ASU 3202	1	Carrizo Creek, T8N R19E Sec. 35, Navajo Co. (UTM=3767600 N 563879 E)
1973-05-17	Suttkus, Clemmer,	TMNH 82257	18	Carrizo Creek, 0.7 miles S of Carrizo, Hwy 77
	and Caruso			(UTM=3760692 N 566503 E)
1974-05-29	Suttkus and	TMNH 89806	18	Carrizo Creek, near town of Carrizo, Hwy 60 (UTM=3760692 N 566503 E)
	Fogarty			
1985-05-21	W.G. Kepner	ASU 11134	1	Carrizo Creek, ca. 2.5 miles up from Corduroy Canyon, Gila Co. (UTM=3767457
				N 563631 E)
1985-05-21	W.G. Kepner	ASU 11136	1	Carrizo Creek, 9.5 miles upstream confluence with Corduroy Canyon, Gila Co.
				(UTM=3772866 N 557961 E)
1985-05-22	W.G. Kepner	ASU 11101	1	Carrizo Creek, ca. 1 mile downstream junction G20 & B30, Navajo Co.
				(UTM=3770782 N 561207 E)
1985-07-23	T. Winham, F.	ASU 14053	1	Carrizo Creek, on Fort Apache Indian Reservation (UTM=3772260 N 520070 E)
	Sosa, and W.			
	Hanson			
1986-06-10	J. Brooks	ASU 11967	1	Carrizo Creek, at US60, T7N R19E Sec. 24, Gila Co. (UTM=3761161 N 566283
				E)

Arizona Game and Fish Department

NGTR 186: Roundtail Chub Status Survey of the Lower Colorado River Basin

January 2002 Page 135

Table D-7e. Cedar Creek.

DATE (YYYY-MM-DD)	COLLECTOR	MUSEUM NUMBER	SOURCE	LOCATION DESCRIPTION
1986-06-10	J.E. Brooks	ASU 11974	1	Cedar Creek, at R14 (UTM=3752701 N 578549 E)

Table D-7f. Cherry Creek.

DATE	COLLECTOR	MUSEUM	SOURCE	LOCATION DESCRIPTION
(YYYY-MM-DD)		NUMBER		
1950-05-19	R.R. Miller and	UMMZ 162794	8	Cherry Creek, at Devore, 14 miles ENE of road from Hwy 88 to Young
	H.E. Winn			(UTM=3725201 N 518457 E)
1965-08-07	W.L. Minckley	ASU 2103	1	Cherry Creek, 20 miles NE Roosevelt (UTM=3735376 N 517680 E)
1967-08-10	J.N. Rinne	ASU 3241	1	Cherry Creek, 23 miles NE Roosevelt (UTM=3731646 N 517429 E)
1980-06-02	W.G. Kepner	ASU 8381	1	Cherry Creek, ca. 2 miles upstream from Ellison Ranch (UTM=3735522 N
	-			517608 E)
1981-06-23	(not recorded)	ASU 14058	1	Cherry Creek, so specific locale
1983-08-15	(not recorded)	ASU 14036	1	Cherry Creek, Dagger Ranch boundary (UTM=3728564 N 517224 E)
1988-10-25	B.D. DeMarais	ASU 13075	1	Cherry Creek, 0.5 miles upstream from Ellison Ranch (UTM=3736680 N 516967
	and R. Timmons			E)
1993-09-06	D.A. Hendrickson	ASU 15973	1	Cherry Creek, above Ellison Ranch, T6N R15E NE4 (UTM=3736606 N 517083
				E)

Table D-7g. Cibecue Creek.

DATE	COLLECTOR	MUSEUM	SOURCE	LOCATION DESCRIPTION
(YYYY-MM-DD)		NUMBER		
1950-05-18	R.R. Miller and H.E. Winn	UMMZ 162777	8	Cibecue Creek, at mouth of Salt River, 200-800 yds below creek (UTM=3744096 N 541059 E)
1964-11-04	Navarre	USGS 1152	19	Cibecue Creek, at mouth of Salt River (UTM=3744226 N 540865 E)
1965-08-21	G.C. Kobetich	MSB 2695	17	Cibecue Creek, at confluence with Salt River (UTM=3744226 N 540865 E)
1966-08-18	W.E. Barber	ASU 2445	1	Cibecue Creek, at Salt River 7 miles W Hwy 60 Bridge (UTM=3743813 N 540799 E)
1967-06-14	J.N. Rinne	ASU 3127	1	Cibecue Creek, T6N R17E Sec. 9 SW4 (UTM=3745298N 541374E)
1967-06-15	J.N. Rinne	ASU 3152	1	Cibecue Creek, T6N R17E Sec. 9 SW4 (UTM=3745041N 541546E)

Table D-7h. Corduroy Creek.

DATE (YYYY-MM-DD)	COLLECTOR	MUSEUM NUMBER	SOURCE	LOCATION DESCRIPTION
1965-07-21	G.C. Kobetich	MSB 2691	17	Corduroy Creek, 0.5 miles below inflow of Big Spring (UTM=3772553 N 591945 E)
1966-08-19	W.E. Barber	ASU 2459	1	Corduroy Creek, at Highway 60 crossing (UTM=3763818 N 569639 E)

Table D-7i. Gordon Creek.

DATE	COLLECTOR	MUSEUM	SOURCE	LOCATION DESCRIPTION
(YYYY-MM-DD)		NUMBER		
2000-07-18	R. Timmons and	ASU 18307	1	Gordon Creek, tributary to Haigler Creek (UTM=3786067 N 497552 E)
	D. Weedman			

Table D-7j. Gun Creek.

DATE	COLLECTOR	MUSEUM	SOURCE	LOCATION DESCRIPTION
(YYYY-MM-DD)		NUMBER		
2000-07-26	R. Timmons	ASU 18305	1	Gun Creek, T7N R10E Sec. 1 SW4, through upper tributary in Sec. 1 NE4
				(UTM=3759779 N 473638 E)

Table D-7k. Marsh Creek.

DATE	COLLECTOR	MUSEUM	SOURCE	LOCATION DESCRIPTION
(YYYY-MM-DD)		NUMBER		
1992-06-10	AGFD	ASU 12954	1	Marsh Creek, T10N R13E Sec. 33 SW4 SW4, Gila Co. (UTM=3780098 N 499170 E)
2000-07-19	R. Timmons and D. Weedman	ASU 18312	1	Marsh Creek, just below Marsh Creek Ranch (UTM=3780121 N 497832 E)

Table D-71. Rock Creek.

DATE	COLLECTOR	MUSEUM	SOURCE	LOCATION DESCRIPTION
(YYYY-MM-DD)		NUMBER		
2001-03-22	R. Timmons and J.	ASU 18311	1	Rock Creek, at F.S. road 485 crossing (UTM=3767223 N 492997 E)
	Voeltz			

Arizona Game and Fish Department

NGTR 186: Roundtail Chub Status Survey of the Lower Colorado River Basin

January 2002 Page 137

Table D-7l (continued). Rock Creek.

DATE (YYYY-MM-DD)	COLLECTOR	MUSEUM NUMBER	SOURCE	LOCATION DESCRIPTION
2001-03-23	R. Timmons and J. Voeltz	ASU 18303	1	Rock Creek, upper, at J/X Ranch and below (UTM=3759188 N 489305 E)

Table D-7m. Rye Creek.

DATE	COLLECTOR	MUSEUM	SOURCE	LOCATION DESCRIPTION
(YYYY-MM-DD)		NUMBER		
1983-07-01	B.D. DeMarais	ASU 10408 thru	1	Rye Creek, ca. 0.5 miles above Tonto Creek (UTM=3766268 N 472434 E)
		10410		
1995-09-26	D. Weedman	ASU 14282	1	Rye Creek, ca. 0.5 miles above Tonto Creek (UTM=3766268 N 472434 E)

Table D-7n. Salome Creek.

DATE (YYYY-MM-DD)	COLLECTOR	MUSEUM NUMBER	SOURCE	LOCATION DESCRIPTION
2000-06-08	R. Timmons	ASU 18304	1	Salome Creek, at tinajas west of Dutchwoman Butte (UTM=3736111 N 488829 E)

Table D-70. Salt Creek Draw.

DATE	COLLECTOR	MUSEUM	SOURCE	LOCATION DESCRIPTION
(YYYY-MM-DD)		NUMBER		
1967-06-17	J.N. Rinne	ASU 3165	1	Salt Creek Draw, T6N R17E Sec. 17 SW4 (UTM=3742289 N 540071 E)

Table D-7p. Salt River (lower, below Roosevelt Dam).

DATE	COLLECTOR	MUSEUM	SOURCE	LOCATION DESCRIPTION
(YYYY-MM-DD)		NUMBER		
1890-XX-XX	G. Scofield	NMNH 048120	21	Salt River, at Tempe (UTM=3699350 N 412100 E)
1926-09-11	Hubbs and Schultz	UMMZ 094872	8	Salt River, between Phoenix and Tempe (UTM=3700012 N 411752 E)
1926-09-11	Hubbs and Schultz	UMMZ 098473	8	Salt River, between Phoenix and Tempe (UTM=3699842 N 411951 E)

DATE	COLLECTOR	MUSEUM	SOURCE	LOCATION DESCRIPTION
(YYYY-MM-DD)		NUMBER		
1904-04-25	F.W. Chamberlain	NMNH 129964	20	Salt River, at vicinity of Roosevelt Dam site (UTM=3726010 N 485198 E)
1904-04-25	F.W. Chamberlain	NMNH 129965	20	Salt River, at vicinity of Roosevelt Dam site (UTM=3726010 N 485198 E)
1934-07-18	M.J. Madsen	UMMZ 216955	8	Salt River, bridge on Globe-Young road E of Roosevelt (UTM=3720000 N 507240 E)
1937-09-15	Tarzwell and Gee	UMMZ 131111	8	Salt River, 1 mile above upper end of Roosevelt Reservoir (UTM=3719950 N 503729 E)
1937-09-18	Tarzwell and Gee	UMMZ 131116	8	Salt River, at bridge above Roosevelt Dam (UTM=3719760 N 507727 E)
1950-05-15	R.R. Miller and H.E. Winn	UMMZ 162760	8	Salt River, at US 60, 41 miles N of Globe (UTM=3740184 N 545808 E)
1950-05-19	R.R. Miller and H.E. Winn	UMMZ 162788	8	Salt River, ca. 15 miles above Roosevelt Dam (UTM=3720032 N 508099 E)
1958-08-24	Branson	OSU 5388	5	Salt River, at US 60 bridge (UTM=3740106 N 546083 E)
1959-08-24	B. Branson	TMNH 85558	18	Salt River, at US Hwy 60 (UTM=3740106 N 546083 E)
1964-10-03	W.L. Minckley	ASU 1373	1	Salt River, at Hwy 288 crossing (UTM=3719600 N 506893 E)
1965-04-24	M.E. Braasch and D.L. Thomas	INHS 88499	12	Salt River, 3 miles N of Seneca (UTM=3740733 N 544916 E)
1966-08-18	W.E. Barber	ASU 2440	1	Salt River, at US 60 crossing (UTM=3739455 N 545962 E)
1966-08-18	W.E. Barber	ASU 2451	1	Salt River, 5 miles W of US 60 (UTM=3742361 N 542829 E)
1966-06-12	J.N. Rinne	ASU 3118	1	Salt River, T6N R16E Sec. 16 SE4 (UTM=3742361 N 542829 E)
1967-06-14	J.N. Rinne	ASU 3132	1	Salt River, at Cibecue Creek T6N R17E Sec. 9 SW4 (UTM=3743578 N 540666 E)
1967-06-14	J.N. Rinne	ASU 3140	1	Salt River, T6N R17E Sec. 16 (UTM=3742426 N 542518 E)
1967-06-14	J.N. Rinne	ASU 3149	1	Salt River, T6N R16E Sec. 17 NE4 (UTM=3743674 N 540815 E)
1967-06-17	J.N. Rinne	ASU 3159	1	Salt River, T6N R16E Sec. 25 SW4 (UTM= 3742740 N 539227 E)
1969-08-19	(not recorded)	ASU 4869	1	Salt River, at State Hwy 88 bridge just upstream from Lake Roosevelt (UTM=3719868 N 506747 E)
1972-07-01	P.O. Bersell and M. Busdosh	ASU 6192 thru 6194	1	Salt River, at confluence of Black and White rivers (UTM=3731035 N 570990 E)
1972-07-01	P.O. Bersell and M. Busdosh	ASU 6196	1	Salt River, T5N R20E Sec. 18 NE4 (UTM=3736287 N 565634 E)
1972-07-01	P.O. Bersell and M. Busdosh	ASU 6198	1	Salt River, at Gleason Flat at mouth of Medicine Creek (UTM=3736583 N 528979 E)

Table D-7q. Salt River (upper, above Roosevelt Dam).

DATE (YYYY-MM-DD)		MUSEUM NUMBER	SOURCE	LOCATION DESCRIPTION
1972-07-01		ASU 6199	1	Salt River, T5N R16E Sec. 31 SE4 (UTM=3733850 N 528448 E)
1972-07-01	P.O. Bersell and A M. Busdosh	ASU 6204	1	Salt River, 2 miles above junction of Cherry Creek on Salt River (UTM=3725969 N 520529 E)
1972-07-01	P.O. Bersell A	ASU 6216	1	Salt River, at Horseshoe Bend (UTM=3721367 N 518667 E)
1972-07-01	P.O. Bersell A	ASU 6217	1	Salt River, at Coon Creek confluence (UTM=3724562 N 514615 E)
1972-07-01	P.O. Bersell A	ASU 6220	1	Salt River, 2 miles above Hwy 288 (UTM=3720271 N 509367 E)
1972-07-01	P.O. Bersell A	ASU 6221	1	Salt River, 2 miles above Hwy 288 (UTM=3720271 N 509367 E)
1974-05-29	Suttkus and T Fogarty	ГMNH 89802	18	Salt River, 40 miles NNE of Globe, or 4 miles N of Seneca, Hwy 60 (UTM=3740184 N 545808 E)
1976-04-24	W.G. Kepner A	ASU 6732	1	Salt River, at Gleason Flat (UTM=3736820 N 529075 E)
1976-04-25	W.G. Kepner A	ASU 6738	1	Salt River, at Horseshoe Bend (UTM= 3721496 N 518549 E)
1977-04-09	W.G. Kepner A	ASU 7243	1	Salt River, at Horseshoe Bend (UTM=3721416 N 518496 E)
1979-06-10	D.J.W.	ASU 12714	1	Salt River, above Pinal Creek (UTM=3721009 N 509901 E)
1980-10-04	W.G. Kepner A	ASU 8354	1	Salt River, at Hwy 288 (UTM=3720057 N 506739 E)
1982-10-01	(not recorded) A	ASU 14046	1	Salt River, no specific locale
1984-05-01	B.D. DeMarais A and J. Brooks	ASU 10457	1	Salt River, below confluence of Cibecue Creek (UTM=3743700 N 540790 E)
1984-05-01		ASU 11661 thru 11665	1	Salt River, just below confluence of Cibecue Creek (UTM=3743590 N 540666 E)
1984-05-01	B.D. DeMarais A and J. Brooks	ASU 14499	1	Salt River, just below confluence of Cibecue Creek (UTM=3743969 N 540973 E)
1985-05-21		ASU 11241	1	Salt River, at confluence Cibecue Creek (UTM=3743728 N 540670 E)
1985-06-25	*	ASU 14763	1	Salt River, at salt cliffs (UTM=3743862 N 538053 E)
1985-06-25	J.E. Brooks A	ASU 14816	1	Salt River, upper end of Gleason Flat (UTM=3737984 N 530386 E)
1985-06-26		ASU 14658	1	Salt River, lower end of Gleason flat (UTM=3735280 N 528308 E)
1985-06-26	J.E. Brooks A	ASU 14770	1	Salt River, below Black Rock Rapid (UTM=3733245 N 527480 E)
1985-06-27		ASU 14775	1	Salt River, at mouth of Cherry Creek (UTM=3725788 N 518634 E)
1985-06-29	J.E. Brooks A	ASU 14806	1	Salt River, below Horseshoe Bend (UTM=3723648 N 517508 E)
1989-07-27		ASU 12405	1	Salt River, first rapid below Granite Rapid, river right (UTM=3739900 N 531900 E)
1996-04-02	T. Gray A	ASU 16719	1	Salt River, upper Gleason Flat (UTM=3738100 N 530300 E)

Table D-7q (continued). Salt River (upper, above Roosevelt Dam).

Table D-7r. S	pring Creek.
---------------	--------------

DATE	COLLECTOR	MUSEUM	SOURCE	LOCATION DESCRIPTION
(YYYY-MM-DD)		NUMBER		
1934-06-30	M.J. Madsen	UMMZ 217026	8	Spring Creek, just before it enters Tonto Creek, Gila Co. (UTM=3779949 N 484955 E)
1934-07-11	M.J. Madsen	UMMZ 216964	15	Spring Creek, Jim Sam Hough's Ranch at upper end (UTM=3765514 N 496000 E)
1950-05-22	R.R. Miller and H.E. Winn	UMMZ 162806	8	Spring Creek, above Flying W Ranch 10 miles W of Young (UTM=3773678 N 492006 E)
2000-12-14	D. Weedman and J. Voeltz	ASU 18308	1	Spring Creek, upper, at Spring Creek Ranch pond (UTM=3765300 N 496067 E)
2001-03-21	R. Timmons and J. Voeltz	ASU 18309	1	Spring Creek, upper, at Spring Creek Ranch, below pond (UTM=3765364 N 496016 E)
2001-03-21	R. Timmons and J. Voeltz	ASU 18310	1	Spring Creek, middle, at Spring Creek mine (UTM=3771033 N 492962 E)

Table D-7s. Tonto Creek.

DATE (YYYY-MM-DD)	COLLECTOR	MUSEUM NUMBER	SOURCE	LOCATION DESCRIPTION
1926-09-15	C.L. Hubbs	UMMZ 094880	8	Tonto Creek, midway between Roosevelt Dam and Payson (UTM=3758255 N 470664 E)
1936-09-30	Tarzwell and Chapel	UMMZ 113538	8	Tonto Creek, 3 miles below Indian Gardens, Tonto National Forest (UTM=3770937 N 473908 E)
1937-10-13	C.M. Tarzwell and M.A. Gee	UMMZ 131102	8	Tonto Creek, below mouth of Christopher Creek (UTM=3795733 N 493375 E)
1937-10-14	C.M. Tarzwell and M.A. Gee	UMMZ 131123	8	Tonto Creek, 200m above confluence with Houston Creek (UTM=3775174 N 475117 E)
1950-05-21	R.R. Miller and H.E. Winn	UMMZ 162803	8	Tonto Creek, above Gisela near last ranch at road end (UTM=3773793 N 475098 E)
1967-08-17	J.N. Rinne	ASU 3255	1	Tonto Creek, above Gisela (UTM=3775174 N 475117 E)
1970-08-01	W.G. Kepner	ASU 6907	1	Tonto Creek, at Gisela (Connoly Ranch) (UTM=3773651 N 475098 E)
1979-12-08	R.W. Clarkson and Grayson	ASU 8160	1	Tonto Creek, 200m above confluence with Houston Creek at USGS gauge elev. 3670 ft (UTM=3775898 N 476497 E)
1983-07-01	B.D. DeMarais	ASU 13729	1	Tonto Creek, near confluence with Rye Creek (UTM=3766484 N 473622 E)

DATE (YYYY-MM-DD)	COLLECTOR	MUSEUM NUMBER	SOURCE	LOCATION DESCRIPTION
1983-07-01	B.D. DeMarais and K. Aitkin	ASU 10484	1	Tonto Creek, at confluence with Rye Creek (UTM=3765119 N 473710 E)
1987-06-17	W.C.L.	ASU 15552	1	Tonto Creek, 0.25-0.5 miles above Houston Creek (UTM=3776018 N 476493 E)
1991-05-19	E. Milstead	ASU 13374	1	Tonto Creek, at USGS gauge station above Gisela (UTM=3775174 N 475117 E)
1991-08-29	J. Peterson	ASU 12907	1	Tonto Creek, east of Haycox Mountain, T9N R11E Sec. 18 SW4 NE4, Gila Co. (UTM=3775808 N 475971 E)
1991-08-29	J. Peterson	ASU 12909	1	Tonto Creek, west of Soldier Camp Creek, T9N R11E Sec. 17 NW4 NW4 (UTM=3775975 N 476741 E)
1991-08-29	J. Peterson	ASU 12910	1	Tonto Creek, west of Soldier Camp Creek, T9N R11E Sec. 17 NW4 NW4 (UTM=3775975 N 476741 E)
1991-08-29	J. Peterson	ASU 12984	1	Tonto Creek, T9N R11E (UTM=3776024 N 476499 E)
1991-08-29	J. Peterson	ASU 12915	1	Tonto Creek, east of Haycox Mountain, T9N R11E Sec. 18 NE4 SW4 (UTM=3775808 N 475971 E)
1992-05-12	D.A. Hendrickson	ASU 15989	1	Tonto Creek, at Hells Gate near confluence with Haigler Creek (UTM=3785780 N 491478 E)

Table D-7s (continued). Tonto Creek.

Table D-7t. White River.

DATE	COLLECTOR	MUSEUM	SOURCE	LOCATION DESCRIPTION
(YYYY-MM-DD)		NUMBER		
1874-07-XX	J.M. Rutter	UMMZ 017078	16	White River, Arizona, no specific locale
1950-05-16	R.R. Miller and	UMMZ 162766	2	White River, near Ft. Apache (UTM=3739100 N 593005 E)
	H.E. Winn			
1950-09-30	R. Hess	MSB 1744	17	White River, at White River (UTM=3739169 N 592784 E)
1954-07-17	L.H. Hutchins	MSB 1750	17	White River, below Ft. Apache bridge (UTM=3739169 N 592784 E)
1966-08-19	W.E. Barber and	ASU 2464	1	White River, 5 miles SE White River, Navajo Co. (UTM=3737403 N 590476 E)
	D. Williams			
1967-06-23	J.N. Rinne	ASU 3183	1	White River, T4.5N R21E Sec. 33, Navajo Co. (UTM=3733185 N 581877 E)
1967-06-24	J.N. Rinne	ASU 3186	1	White River, T4.5N R21E Sec. 32-33, Navajo Co. (UTM=3733185 N 581877 E)
1985-05-21	W.G. Kepner	ASU 11237	1	North Fork White River, ca 0.5 miles above Diamond Creek, Gila Co.
	-			(UTM=3750320 N 597489 E)

Table D-8. Verde River and Tributaries.

Table D-8a. Beaver Creek (Wet and Dry).

DATE	COLLECTOR	MUSEUM	SOURCE	LOCATION DESCRIPTION
(YYYY-MM-DD)		NUMBER		
1937-04-27	E. Jackson	UMMZ 120101	8	Beaver Creek, near Montezuma Castle, T14N R5E
				(UTM=3834630 N 433192)
1937-06-09	H. Tarzwell	UMMZ 120094	8	Beaver Creek, near Montezuma Castle, T14N R5E
				(UTM=3834507 N 430780 E)
1938-09-02	C.L. Hubbs	UMMZ 125020	8	Beaver Creek, near mouth of Verde River (UTM=3830572 N 419029 E)
1956-03-31	Robert E. Moss	UA 95-213	7	Beaver Creek, no specific locale
1964-05-16	W.L. Minckley	ASU 783	1	Wet Beaver Creek, 0.5 miles above Montezuma Castle (UTM=3833933 N
				432307 E)
1966-05-24	L.H. Carufel	ASU 2429	1	Dry Beaver Creek, at Beaverhead Springs, T15N R7E Sec. 14 (UTM=3844908 N
				430077 E)
1970-06-16	W.G. Kepner	ASU 7585	1	Dry Beaver Creek, at Beaverhead Springs (UTM=3844908 N 430077 E)

Table D-8b. Deadman Creek.

DATE (YYYY-MM-DD)	COLLECTOR	MUSEUM NUMBER	SOURCE	LOCATION DESCRIPTION
1993-10-20	AGFD	ASU 12993	1	South Fork of Deadman Creek, 1 mile above confluence with Deadman Creek (UTM=3771969 N 451574 E)

Table D-8c. East Verde River.

DATE	COLLECTOR	MUSEUM	SOURCE	LOCATION DESCRIPTION
(YYYY-MM-DD)		NUMBER		
XXXX-XX-XX	(not recorded)	ASU 7517	1	East Verde River, T11.5N R10E (UTM=3797105 N 468692 E)
1904-04-23	F.W. Chamberlain	NMNH 130020	16	East Verde River, at Angora, T11N R10E (UTM=3794609 N 467047 E)
1926-09-16	Hubbs and	UMMZ 094886	8	East Verde River, 6 miles N of Payson (UTM=3798941 N 472583 E)
	Schultz			
1937-06-09	Tarzwell	UMMZ 120091	8	East Verde River, at bridge on Pine-Payson road (UTM=3795632 N 467052 E)
1950-05-27	R.R. Miller and	UMMZ 162823	8	East Verde River, ca. 2.5 miles above road crossing between Pine and Payson
	H.E. Winn			(UTM=3797194 N 469894 E)

DATE	COLLECTOR	MUSEUM	SOURCE	LOCATION DESCRIPTION
(YYYY-MM-DD)		NUMBER		
1963-08-09	W.L. Minckley	ASU 407	1	East Verde River, T10N R10E NW4 (UTM=3795504 N 467311 E)
1963-08-11	W.L. Minckley	ASU 1223 and	1	East Verde River, 6 miles NNW Payson (UTM=37898941 N 472583 E)
		1224		
1964-06-28	W.L. Minckley	ASU 1065	1	East Verde River, 5 miles NNW Payson (UTM=3798269 N 470587 E)
1964-06-28	W.L. Minckley	ASU 1242	1	East Verde River, 6 miles NNW Payson (UTM=37898941 N 472583 E)
1965-10-13	L.H. Carufel	ASU 2299	1	East Verde River, T11N (11.5) R10E (UTM=3797105 N 468692 E)
1967-08-17	J.N. Rinne	ASU 3261	1	East Verde River, 6.5 miles NW Payson (UTM=3798941 N 472583 E)
1969-09-29	J.N. Rinne	ASU 4443	1	East Verde River, at Flowing Springs Rd (UTM=3797105 N 468692 E)
1970-05-07	(not recorded)	ASU 4999	1	East Verde River, below Flowing Springs (UTM=3797105 N 468692 E)
1981-04-XX	D.A. Hendrickson	ASU 16629	1	East Verde River, at Baby Doll Ranch (UTM=3786176 N 454617 E)
1981-09-18	M. McCarthy	ASU 13157	1	East Verde River, 10 miles SW of Payson, T10N R8E Sec. 12, Gila Co.
				(UTM=3786905 N 454714 E)
1982-09-11	D.A. Hendrickson	ASU 10118	1	East Verde River, at Flowing Springs Rd crossing N of Payson (UTM=3797105 N 468692 E)
1982-09-11	D.A. Hendrickson	ASU 10120	1	East Verde River, at mouth of Pine Creek (UTM=3786751N 454713 E)
1986-05-10	P.C. Marsh	ASU 10732	1	East Verde River, highway bridge 5 miles upstream, Gila Co. (UTM=3834134 N 414918 E)
1988-10-15	(not recorded)	ASU 12284	1	East Verde River, upstream 30m from Pine Creek, T10N R8E Sec. 12 (UTM=3785667 N 455866 E)
1991-11-03	S. Sebring	ASU 12934	1	East Verde River, near confluence with Pine Creek, T16N R16E, Gila Co. (UTM=3786071 N 454781 E)
1992-05-14	D.A. Hendrickson	ASU 15948	1	East Verde River, at Crackerjack Road, T10.5N R10E Sec. 19 NW4 (UTM=3794100 N 464796 E)
1999-05-19	W.L. Minckley and P. Unmack	ASU 18465	1	East Verde River, T11N R10E Sec. 35 (UTM=3799380 N 472912 E)
2000-07-29	R. Timmons	ASU 18306	1	East Verde River, above Webber Creek (UTM=3797257 N 470060 E)

Table D-8c (continued). East Verde River.

DATE	COLLECTOR	MUSEUM	SOURCE	LOCATION DESCRIPTION
(YYYY-MM-DD)		NUMBER		
1904-04-22	F.W. Chamberlain	NMNH 130017	16	Fossil Creek, downstream from springhead (UTM=3809214 N 447292 E)
1937-06-09	Tarzwell and Harrell	UMMZ 120088	8	Fossil Creek, at road crossing below power house (UTM=3806861 N 444226 E)
1950-05-27	R.R. Miller and H.E. Winn	UMMZ 162820	8	Fossil Creek, at bridge crossing below power house (UTM=3805897 N 443575 E)
1966-09-01	G.A. Cole	ASU 2479	1	Fossil Creek, 0.25 miles downstream from source above falls, Gila Co. (UTM=3809093 N 447036 E)
1966-09-01	W.L. Minckley	ASU 2482	1	Fossil Creek, 1/3 mile downstream from source below falls, Gila Co. (UTM=3808970 N 446933 E)
1967-12-03	W.L. Minckley	ASU 6849	1	Fossil Creek, at Fossil Springs above falls, Gila Co. (UTM=3809093 N 447036 E)
1970-05-09	(not recorded)	ASU 5080	1	Fossil Creek, at first bridge below Irving Power Plant, Yavapai Co. (UTM=3807014 N 442623 E)
1972-04-05	W.G. Kepner	ASU 7512	1	Fossil Creek, 4.5 miles above Irving Power Plant, just above dam, Gila-Yavapai Co. (UTM=3809093 N 447036 E)
1972-04-05	W.G. Kepner	ASU 7514	1	Fossil Creek, 4.5 miles above Irving Power Plant, 200 yds above dam, Gila- Yavapai Co. (UTM=3809093 N 447036 E)
1975-03-14	L.C. Neve	ASU 16265	1	Fossil Creek, above dam (UTM=3808558 N 447412 E)
1975-05-17	L.C. Neve	ASU 10044 and 10045	1	Fossil Creek, Gila Co., no specific locale
1975-08-03	L.C. Neve	ASU 10034	1	Fossil Creek, Gila Co., no specific locale
1975-09-20	W.G. Kepner	ASU 8578 thru 8590	1	Fossil Creek, near headspring, Gila-Coconino Co. (UTM=3809214 N 447292 E)
1979-09-29	R.W. Clarkson	ASU 12041	1	Fossil Creek, ca. 4 miles NE Childs Power Plant elev. 3360 ft, Gila Co. (UTM=3804826 N 439478 E)
1981-05-19	W.G. Kepner	ASU 9650	1	Fossil Creek, ca. 2 miles above Childs, Gila Co. (UTM=3802149 N 439026 E)
1983-06-29	B.D. DeMarais	ASU 10401 thru 10407	1	Fossil Creek, Coconino Co., no specific locale
1983-06-29	B.D. DeMarais and K. Aitken	ASU 15199	1	Fossil Creek, above dam/springhead (UTM=3808641 N 447349 E)
1983-06-30	B.D. DeMarais and K. Aitken	ASU 10388 thru 10400	1	Fossil Springs, Coconino Co., no specific locale

Table D-8d	(continued)). Fossil Creek.
------------	-------------	------------------

DATE (YYYY-MM-DD)	COLLECTOR	MUSEUM NUMBER	SOURCE	LOCATION DESCRIPTION
1988-09-28	P.C. Marsh and M.E. Douglas	ASU 14491 thru 14495	1	Fossil Creek, above APS dam at springhead, Gila Co. (UTM=3809214 N 447292 E)
1989-11-10	P.J. Barrett	ASU 12477	1	Fossil Creek, above dam/large pool below spring, T12S R8E Sec. 8, Yavapai Co. (UTM=3806854 N 443321 E)
1992-05-10	D.A. Hendrickson	ASU 15990	1	Fossil Creek, T12N R7E Sec. 14 SW4 (UTM=3809092 N 447062 E)

Table D-8e. Oak Creek.

DATE	COLLECTOR	MUSEUM	SOURCE	LOCATION DESCRIPTION
(YYYY-MM-DD)		NUMBER		
1936-03-12	M.A. Gee	UMMZ 113523	8	Oak Creek, at Sedona Ranger Station (UTM=3858429 N 430551 E)
1950-05-25	R.R. Miller and H.E. Winn	UMMZ 162813	8	Oak Creek, near Indian Head store, 9 miles above Sedona (UTM=3872471 N 432718 E)
1963-10-06	W.L. Minckley and R.K. Koehn	ASU 494	1	Oak Creek, 6 miles N Sedona, Coconino Co. (3864333 N 433068 E)
1965-08-16	W.L. Minckley	ASU 2150	1	Oak Creek, 1 mile above Cornville, Yavapai Co. (UTM=3842638 N 415835 E)
1965-08-16	W.L. Minckley	ASU 2149	1	Oak Creek, 1 mile above Cornville, Yavapai Co. (UTM=3842638 N 415835 E)
1967-08-18	J.N. and M. Rinne	ASU 3277	1	Oak Creek, at Cornville (UTM=3841895 N 416231 E)
1970-05-01	(not recorded)	ASU 4939	1	Oak Creek, at Cornville Bridge, Yavapai Co. (UTM=3841895 N 416231 E)
1979-10-11	R.W. Clarkson	ASU 8152	1	Oak Creek, 2 miles N of Page Springs elev. 2670 ft (UTM=3849643 N 418966 E)
1981-04-11	D.A. Hendrickson	ASU 8675	1	Oak Creek, at Page Springs Hatchery (UTM=3847294 N 418540 E)
1995-10-08	A. Toline and T.W. Kassler	INHS 37457	12	Oak Creek, 2.5 miles SW of Sedona (UTM=3855028 N 427969 E)

Table D-8f. Sycamore Creek.

<u></u>				
DATE	COLLECTOR	MUSEUM	SOURCE	LOCATION DESCRIPTION
(YYYY-MM-DD)		NUMBER		
1934-06-16	M.J. Madsen	UMMZ 216974	8	Sycamore Creek, at confluence with Verde River above Clarkdale
				(UTM=3858145 N 401374 E)

Table D-8f (continued). Sycamore Creek.

DATE (YYYY-MM-DD)	COLLECTOR	MUSEUM NUMBER	SOURCE	LOCATION DESCRIPTION
1965-04-29	(not recorded)	ASU 1833	1	Sycamore Creek, at Sycamore Ranger Station, Coconino Co. (UTM=3860984 N 401902 E)
1967-08-19	J.N. Rinne	ASU 3284	1	Sycamore Creek, 15 miles NNW Clarkdale (UTM=3860744 N 401852 E)
1970-05-02	(not recorded)	ASU 4963	1	Sycamore Creek, from mouth to ³ / ₄ mile upstream (UTM=3858254 N 401248 E)

Table D-8g. Verde River.

DATE	COLLECTOR	MUSEUM	SOURCE	LOCATION DESCRIPTION
(YYYY-MM-DD)		NUMBER	~ ~ ~ ~ ~ ~ ~	
XXXX-XX-XX	B.D. DeMarais	ASU 10494 thru	1	Verde River, at Perkinsville (UTM=3862632 N 390967 E)
		10496		
1888-04-XX	E.A. Mearns	NMNH 076305	16	Verde River, at Ft. Verde (UTM=3825069 N 422307 E)
1888-04-16	E.A. Mearns	NMNH 039576	16	Verde River, at Ft. Verde (UTM=3825069 N 422307 E)
1905-05-17	(not recorded)	ASU 2494	1	Verde River, Indian site n-4-2 near Perkinsville, Yavapai Co.
1937-03-30	E. Jackson	UMMZ 120100	8	Verde River, just above mouth of Beaver Creek (UTM=3830432 N 418992 E)
1938-09-02	C.L. Hubbs	UMMZ 125028	15	Verde River, just above Camp Verde near mouth of Beaver Creek (UTM=3830628 N 419010 E)
1950-05-26	R.R. Miller and H.E. Winn	UMMZ 162818	8	Verde River, above Camp Verde near mouth of Beaver Creek (UTM=3830439 N 418998 E)
1950-05-28	R.R. Miller and H.E. Winn	UMMZ 162827	8	Verde River, above Perkinsville at road crossing 30 miles S of Williams (UTM=3862343 N 390820 E)
1963-10-27	W.L. Minckley	ASU 496	1	Verde River, at Hwy 89 crossing in West Camp Verde (UTM=3842399 N 409328 E)
1965-08-17	W.E. Barber	ASU 2156	1	Verde River, at Cottonwood (UTM=3845565 N 407380 E)
1966-06-08	Carufel	ASU 4763	1	Verde River, above Chino Valley, T17N R1W Sec. 3, 4, 5 and 6; and T17N R2W Sec. 12 (UTM=3860990 N 373849 E)
1966-07-02	R.K. Koehn	ASU 2389	1	Verde River, 10 miles E of Paulden at Verde Ranch (UTM=3861878 N 378405 E)
1966-07-02	R.K. Koehn	ASU 2400	1	Verde River, at Perkinsville (UTM= 3862844 N 391256 E)
1966-10-22	W.L. Minckley	ASU 2475	1	Verde River, at Perkinsville (UTM= 3862870 N 391269 E)
1967-08-19	J.N. Rinne	ASU 3288	1	Verde River, at Perkinsville (UTM= 3862599 N 391069 E)
1970-02-17	(not recorded)	ASU 4881	1	Verde River, above Sycamore Canyon (UTM=3858782 N 399201 E)
1970-05-02	(not recorded)	ASU 4947	1	Verde River, at Tuzigoot National Monument (UTM=3847780 N 404640 E)

DATE (YYYY-MM-DD)	COLLECTOR	MUSEUM NUMBER	SOURCE	LOCATION DESCRIPTION
	(1	$V_{\rm end}$ = $D_{\rm end}$ = D
1970-05-02	(not recorded)	ASU 4950	1	Verde River, at mouth of Wet Beaver Creek (UTM=3825747 N 421490 E)
1970-05-02	(not recorded)	ASU 4993	1	Verde River, at mouth of Sycamore Creek (UTM-3858310 N 401287 E)
1974-09-01	Suttkus and Branch	TMNH 90747	18	Verde River, at SE edge of Camp Verde (UTM=3817611 N 425110 E)
1975-05-02	C.O. Minckley	ASU 13384	1	Verde River, just above confluence with Sycamore Creek (UTM=3857923 N 401795 E)
1975-06-01	Suttkus and R. Shoop	TMNH 94435	18	Verde River, at I-17, 3 miles NW of Camp Verde (UTM=3827434 N 419472 E)
1978-06-03	R. Suttkus et al.	TMNH 107638	18	Verde River, 1 mile E of Camp Verde (UTM=3824618 N 422123 E)
1981-04-19	D.A. Hendrickson	ASU 10069	1	Verde River, at Perkins Ranch, Jerome-Williams Road crossing (UTM=3862567 N 391043 E)
1981-08-15	D.A. Hendrickson	TNHC 21690	6	Verde River, at Perkinsville (UTM=3862683 N 391158 E)
1981-08-15	D.A. Hendrickson and D. Milstead	ASU 9714	1	Verde River, at Perkinsville (UTM=3862663 N 391124 E)
1984-04-21	B.D. DeMarais	ASU 10463	1	Verde River, at Perkinsville (UTM=3862694 N 391045 E)
1984-07-XX	J. Burton	ASU 16390	1	Verde River, at Perkinsville bridge (UTM=3862552 N 391244 E)
1985-03-24	B.D. DeMarais	ASU 10483	1	Verde River, at Perkinsville (UTM=3862632 N 390961 E)
1985-08-13	Brooks	ASU 10500 thru 10502	1	Verde River, at Beasley Flat (UTM=3862651 N 390974 E)
1985-08-13	J.E. Brooks	ASU 11470	1	Verde River, at Beasley Flat (UTM=3862608 N 390897 E)
1985-08-15	P.J. Barrett and J. Burton	ASU 15180	1	Verde River, 1/3 mile upstream of Beasley Flats (UTM=3815681 N 425957 E)
1985-08-19	J.E. Brooks	ASU 14105	1	Verde River, at Perkinsville bridge (UTM=3862552 N 391237 E)
1985-08-26	P.C. Marsh	ASU 10516 thru 10519	1	Verde River, at Perkinsville (UTM=3862595 N 390884 E)
1985-08-26	P.C. Marsh	ASU 10608	1	Verde River, at Perkinsville (UTM=3862630 N 391171 E)
1985-09-02	P.C. Marsh and D. Langhorst	ASU 10508 thru 10515	1	Verde River, at Perkinsville (UTM=3862614 N 390904 E)
1985-09-02	P.C. Marsh	ASU 10525 thru 10529	1	Verde River, at Perkinsville (UTM=3862601 N 390878 E)
1986-01-09	P.C. Marsh	ASU 10549 thru 10558	1	Verde River, at Perkinsville (UTM=3862602 N 390853 E)

Table D-8g (continued). Verde River.

DATE (YYYY-MM-DD)	COLLECTOR	MUSEUM NUMBER	SOURCE	LOCATION DESCRIPTION
1986-01-09	W.G. Kepner	ASU 11212	1	Verde River, at Perkinsville (UTM=3862844 N 391244 E)
1986-04-04	B.D. DeMarais	ASU 13561 thru 13565	1	Verde River, at Perkinsville (UTM=3862551 N 391218 E)
1986-05-10	P.C. Marsh	ASU 10732	1	Verde River, 5 miles above Camp Verde (UTM=3834134 N 414918 E)
1986-05-21	D.A. Hendrickson and C. Karp	ASU 10627	1	Verde River, at Bear Siding US Mining Road (UTM=3863350 N 385050 E)
1986-05-21	D.A. Hendrickson and K. Karp	ASU 10630	1	Verde River, E of Paulden at FR 638 (UTM=3860890 N 374530 E)
1986-06-23	D.A. Hendrickson	ASU 12133	1	Verde River, at FR 638 (UTM=3860890 N 374530 E)
1986-08-01	P.C. Marsh	ASU 14111	1	Verde River, at Perkinsville bridge (UTM=3862552 N 391237 E)
1987-10-22	D.A. Hendrickson	ASU 14099	1	Verde River, above Peck's Lake diversion dam above TAPCO (UTM=3849846 N 403504 E)
1988-07-31	D. Papoulias	ASU 17853	1	Verde River, at U.S. Mine (UTM=3863350 N 385050 E)
1989-06-09	D.A. Hendrickson	ASU 13570	1	Verde River, 1.2 miles below railroad bridge below Perkinsville (UTM=3861830 N 392148 E)
1989-08-17	F.J. Abarca and P.C. Marsh	ASU 14838	1	Verde River, at Perkinsville (UTM=3862532 N 391212 E)
1992-06-17	A. Anderson and M. Shaw	ASU 15968	1	Verde River, at bridge above Perkinsville, T18N R1E Sec. 36 SE4 (UTM=3862562 N 391084 E)
1993-07-26	P.C. Marsh	ASU 16279	1	Verde River, at Perkinsville, T18N R2E (UTM=3862570 N 391269 E)
1993-07-27	P.C. Marsh	ASU 16284	1	Verde River, at FR 638 (UTM=3858066 N 400369 E)
1993-10-12	D. Weedman	ASU 14205	1	Verde River, at Burnt Corral Ranch, T17N R1W Sec. 4 (UTM=3860417 N 372947 E)

Table D-8g (continued). Verde River.

Table D-8h. Webber Creek.

DATE	COLLECTOR	MUSEUM	SOURCE	LOCATION DESCRIPTION
(YYYY-MM-DD)		NUMBER		
1979-09-20	R. Clarkson	ASU 12104	1	Webber Creek, ca. 1/4 mile above confluence with East Verde River, elev. 4610 ft (UTM=3797565 N 469461 E)
2000-06-22	R. Timmons	ASU 18300	1	Webber Creek, above Flowing Springs, below Webber Spring (UTM=3797627 N 469269 E)

Table D-8h (continued). Webber Creek.

DATE	COLLECTOR	MUSEUM	SOURCE	LOCATION DESCRIPTION
(YYYY-MM-DD)		NUMBER		
2000-07-07	R. Timmons	ASU 18302	1	Webber Creek, near confluence with East Verde River (UTM=3797794 N
2000-07-07	R. Timmons	ASU 18302	1	Webber Creek, near confluence with East Verde River (UTM=379779 469299 E)

Table D-8i. West Clear Creek.

DATE	COLLECTOR	MUSEUM	SOURCE	LOCATION DESCRIPTION
(YYYY-MM-DD)		NUMBER		
XXXX-XX-XX	AGFD	ASU 7792	1	West Clear Creek, between Tramway and Maxwell trails, Coconino Co. (UTM=3823731 N 459765 E)
1937-06-09	Tarzwell	UMMZ 120081	8	West Clear Creek, ca. 1 mile above mouth (UTM=3820037 N 425364 E)
1967-XX-XX	L.H. Carufel	ASU 4640	1	West Clear Creek, below Tom's Creek, T14N R9E Sec. 32-33, Coconino Co. (UTM=3823881 N 462685 E)
1967-08-18	J.N. Rinne	ASU 3267	1	West Clear Creek, 4 miles SE Camp Verde, Yavapai Co. (UTM=3819979 N 427936 E)
1970-05-09	(not recorded)	ASU 5074	1	West Clear Creek, at bridge south of Camp Verde, Yavapai Co. (UTM=3820205 N 426466 E)
1970-05-09	(not recorded)	ASU 5085	1	West Clear Creek, above forest campground, 2 miles upstream from bridge S of Camp Verde, Yavapai Co. (UTM=3821789 N 437041 E)
1974-08-31	Suttkus and Branch	TMNH 90736	18	West Clear Creek, 6.4 miles SE of Camp Verde (UTM=3819154 N 430189 E)
1975-06-01	Suttkus and R. Shoop	TMNH 94428	18	West Clear Creek, 6.3 miles SE of Camp Verde (UTM=3819153 N 429996 E)
1975-08-05	Neve	ASU 15803	1	West Clear Creek, at Maxwell trail (UTM=3825603 N 453095 E)
1975-08-05	Neve	ASU 15804	1	West Clear Creek, no specific locale
1975-08-05	Neve	ASU 12707	1	West Clear Creek, Bull Pen Ranch, Yavapai Co. (UTM=3821789 N 437041 E)
1977-05-20	R. Suttkus and R. Shoop	TMNH 102030	18	West Clear Creek, 6.3 miles SE of Camp Verde (UTM=3819153 N 429996 E)
1978-05-03	R. Suttkus et al.	TMNH 107644	18	West Clear Creek, 5.4 miles E of Camp Verde (UTM=3819925 N 428839 E)
1982-08-27	M. Hatch	ASU 10091	1	West Clear Creek, USFS Campground, Coconino Co. (UTM=3821789 N 437041 E)
1983-06-16	B.D. DeMarais and K. Aitkin	ASU 11562	1	West Clear Creek, below Bull Pen Ranch at campground, Yavapai Co. (UTM=3821789 N 437041 E)

Table D-8i (continued). West Clear Creek.

	COLLECTOR	MUSEUM	SOURCE	LOCATION DESCRIPTION
(YYY-MM-DD) 1992-05-10 D	D.A. Hendrickson	NUMBER ASU 15983	1	West Clear Creek, at Bull Pen, T13N R6E Sec. 11 NW4 (UTM=3821500 N
2001-06-25 A	AGFD	ASU 18343	1	437231 E) West Clear Creek, upstream of Tramway Trail (UTM=3823627 N 461943 E)

Table D-9. Canals and Research Parks, Arizona.

Table D-9a. Canals.

DATE	COLLECTOR	MUSEUM	SOURCE	LOCATION DESCRIPTION
(YYYY-MM-DD)		NUMBER		
1964-11-02	W.S. Brown	ASU 1495	1	Tempe Canal #6, Baseline and Price Roads, Tempe (UTM=3693444 N 416892 E)
1964-11-03	W.S. Brown and	ASU 1513	1	Tempe Western Canal #7, Kyrene and Baseline, Tempe (UTM=3690184 N
	W.K. Taylor			413582 E)
1966-01-14	J.E. Johnson and	ASU 2229	1	Roosevelt Canal, at 51 st Street 2 blocks S Buckeye Road, Phoenix
	G. Lytle			(UTM=3699048 N 390767 E)
1981-10-10	P.C. Marsh	ASU 9948	1	South Canal #3, below Granite Reef Dam site #2 (UTM=3708144 N 435624 E)
1981-11-14	(not recorded)	ASU 14519	1	Arizona Canal, at Indian School and 56 th , Phoenix (UTM=3706528 N 409921 E)

Table D-9b. ASU Research Park.

DATE	COLLECTOR	MUSEUM	SOURCE	LOCATION DESCRIPTION
(YYYY-MM-DD)		NUMBER		
1988-03-15	P.C. Marsh and Young	ASU 15268	1	ASU Research Park, middle lake, Tempe (UTM=3689926 N 415912 E)
1989-04-17	P.C. Marsh and D. Langhorst	ASU 16040	1	ASU Research Park, Pond B (UTM=3689926 N 415918 E)

Sources for Appendix D:

- (1) Arizona Sate University Database (ASUFD), collection from ASU
- (2) ASUFD, collection from ANSP
- (3) ASUFD, collection from CU
- (4) ASUFD, collection from MCZ
- (5) ASUFD, collection from OSU
- (6) ASUFD, collection from TNHC
- (7) ASUFD, collection from UA
- (8) ASUFD, collection from UMMZ
- (9) ASUFD, collection from NMNH
- (10) internet search: www.neodat.org, collection from ANSP
- (11) internet search: www.neodat.org, collection from FLMNH
- (12) internet search: www.neodat.org, collection from INHS

- (13) internet search: www.neodat.org, collection from MCZ
- (14) internet search: www.neodat.org, collection from MNHN
- (15) internet search: www.neodat.org, collection from UMMZ
- (16) internet search: www.neodat.org, collection from NMNH
- (17) collection from MSB
- (18) TMNH
- (19) collection from USGS
- (20) Chamberlain 1904, collection from NMNH, see Literature Cited
- (21) Gilbert and Schofield 1898, collection from NMNH, see Literature Cited
- (22) Girard 1856, Girard 1859, collection from NMNH, see Literature Cited

Arizona Game and Fish Department	January 2002
NGTR 186: Roundtail Chub Status Survey of the Lower Colorado River Basin	Page 152

Appendix E. Tables of Sampling Records of *Gila robusta* and *Gila nigra* in the lower Colorado River basin. Collector Field Numbers (#) are only included when available. Sources are provided at the end of Appendix E.

Table E-1. Lower Colorado River Mainstem.

DATE	COLLECTOR	COLLECTOR	SOURCE	LOCATION DESCRIPTION		
(YYYY-MM-DD)		FIELD #				
Lower Colorado River Mainstem (below Glen Canyon Dam) – No Sampling Records						

Table E-2. Little Colorado River and Tributaries.

Table E-2a. Chevelon Creek.

DATE (YYYY-MM-DD)	COLLECTOR	COLLECTOR FIELD #	SOURCE	LOCATION DESCRIPTION
1991-06-20	AGFD	SLS001	AGFD NFDB ¹	Chevelon Creek, Points of Wildcat, T15N R15E Sec. 36 (UTM=3832686 N 526351 E)
1991-07-25	AGFD	DKW001	AGFD NFDB	Chevelon Creek, T15N R15E Sec. 26 (UTM=3835424 N 525452 E)
1991-07-25	AGFD	DKW002	AGFD NFDB	Chevelon Creek, Points of Wildcat, T15N R15E Sec. 36 (UTM=3832686 N 526351 E)
1992-05-27	W.C. Starnes		AGFD SCP ²	Chevelon Creek, at gauge station (UTM=3832686 N 526351 E)
1995-07-13	AGFD	DBD003	AGFD NFDB	Chevelon Creek, T14N R15E Sec. 1 NW4 (UTM=3832686 N 526351 E)
1995-08-15	AGFD	RJD001	AGFD NFDB	Chevelon Creek, 15m S of Chevelon Crossing, T14N R15E Sec. 19 NE4 NE4 (UTM=3827709 N 519538 E)
1995-08-15	AGFD	RJD002	AGFD NFDB	Chevelon Creek, 314m S of Chevelon Crossing, T14N R15E Sec. 19 NE4 NE4 (UTM=3827371 N 519539 E)
1995-10-03	AGFD	RJD001	AGFD NFDB	Chevelon Creek, at Durfee Crossing, T14N R15E Sec. 30 SW4 NW4 (UTM=3825581 N 518065 E)
1997-10-04	AGFD	DBD001	AGFD NFDB	Chevelon Canyon, at Durant Tank, T15N R15E Sec. 23 NW4 NE4 (UTM=3837390 N 525755 E)
1997-10-27	AGFD	DBD006	AGFD NFDB	Chevelon Canyon, 3.8 miles downstream of Mitchell Windmill, T15N R16E Sec. 6 NE4 SE4 (UTM=3851694 N 529186 E)
1998-06-16	AGFD	DBD002	AGFD NFDB	Chevelon Creek, between Rock Creek and God's Pocket (UTM=3853140 N 540340 E)

DATE	COLLECTOR	COLLECTOR	SOURCE	LOCATION DESCRIPTION
(YYYY-MM-DD)		FIELD #		
1964-XX-XX	AGFD	LHC002	AGFD NFDB	East Clear Creek, T14N R12E (UTM=3827307 N 488588 E)
1991-09-10	AGFD	MRB001	AGFD NFDB	East Clear Creek, South of East Sunset Mountain, T16N R13E Sec. 23 NE4 SE4 (UTM=3846203 N 506483 E)
1999-06-23	AGFD	DBD008	AGFD NFDB	East Clear Creek, 57.8 km upstream of Clear Creek Reservoir (UTM=3847650 N 510023 E)
1999-06-23	AGFD	DBD003	AGFD NFDB	East Clear Creek, 60.6 km upstream of Clear Creek Reservoir (UTM=3848030 N 508470 E)
1999-06-24	AGFD	DBD010	AGFD NFDB	East Clear Creek, 62.8 km upstream of Clear Creek Reservoir (UTM=3847540 N 507614 E)
1999-06-24	AGFD	DBD006	AGFD NFDB	East Clear Creek, 65.0 km upstream of Clear Creek Reservoir (UTM=3846320 N 506680 E)
1999-06-24	AGFD	DBD005	AGFD NFDB	East Clear Creek, 66.0 km upstream of Clear Creek Reservoir (UTM=3845570 N 506140 E)
1999-06-24	AGFD	DBD004	AGFD NFDB	East Clear Creek, 67.0 km upstream of Clear Creek Reservoir (UTM=3845360 N 505330 E)
1999-06-24	AGFD	DBD003	AGFD NFDB	East Clear Creek, 67.3 km upstream of Clear Creek Reservoir (UTM=3845356 N 505024 E)
1999-06-25	AGFD	DBD008	AGFD NFDB	East Clear Creek, 52.9 km upstream of Clear Creek Reservoir (UTM=3847034 N 511285 E)
1999-06-25	AGFD	DBD006	AGFD NFDB	East Clear Creek, 54.6 km upstream of Clear Creek Reservoir (UTM=3847020 N 510090 E)
1999-06-25	AGFD	DBD003	AGFD NFDB	East Clear Creek, 55.7 km upstream of Clear Creek Reservoir (UTM=3847242 N 509666 E)
1999-06-29	AGFD	DBD008	AGFD NFDB	East Clear Creek, 42.8 km upstream of Clear Creek Reservoir (UTM=3848300 N 515950 E)
1999-06-29	AGFD	DBD007	AGFD NFDB	East Clear Creek, 44.0 km upstream of Clear Creek Reservoir (UTM=3847830 N 515550 E)
1999-06-29	AGFD	DBD006	AGFD NFDB	East Clear Creek, 45.0 km upstream of Clear Creek Reservoir (UTM=3847860 N 514650 E)
1999-06-29	AGFD	DBD005	AGFD NFDB	East Clear Creek, 45.8 km upstream of Clear Creek Reservoir (UTM=3848410 N 514190 E)

DATE	COLLECTOR	COLLECTOR	SOURCE	LOCATION DESCRIPTION
	COLLECIUK		SOURCE	LUCATION DESCRIPTION
(YYYY-MM-DD)		FIELD #		
1999-06-29	AGFD	DBD003	AGFD NFDB	East Clear Creek, 46.9 km upstream of Clear Creek Reservoir (UTM=3848830
				N 514190 E)
1999-06-29	AGFD	DBD001	AGFD NFDB	East Clear Creek, 48.0 km upstream of Clear Creek Reservoir (UTM=3848502
				N 513402 E)
1999-06-30	AGFD	DBD010	AGFD NFDB	East Clear Creek, 35.2 km upstream of Clear Creek Reservoir (UTM=3851710
				N 519740 E)
1999-06-30	AGFD	DBD008	AGFD NFDB	East Clear Creek, 36.9 km upstream of Clear Creek Reservoir (UTM=3851210
				N 518650 E)
1999-06-30	AGFD	DBD002	AGFD NFDB	East Clear Creek, 40.4 km upstream of Clear Creek Reservoir (UTM=3849390
				N 516760 E)
1999-06-30	AGFD	DBD001	AGFD NFDB	East Clear Creek, 41.5 km upstream of Clear Creek Reservoir (UTM=3849410
				N 516160 E)
1999-07-01	AGFD	DBD003	AGFD NFDB	East Clear Creek, 31.9 km upstream of Clear Creek Reservoir (UTM=3852535
				N 520150 E)
2000-06-20	AGFD	DBD001	AGFD NFDB	East Clear Creek, 57.3 km upstream of bridge (UTM=3847272 N 511328 E)
2000-06-20	AGFD	DBD006	AGFD NFDB	East Clear Creek, 53.5 km upstream of bridge (UTM=3848043 N 512980 E)
2000-06-21	AGFD	DBD003	AGFD NFDB	East Clear Creek, 26.8 km upstream of bridge (UTM=3855971 N 523343 E)
2000-06-21	AGFD	DBD005	AGFD NFDB	East Clear Creek, 28.6 km upstream of bridge (UTM=3855982 N 522243 E)
2000-06-21	AGFD	DBD009	AGFD NFDB	East Clear Creek, 32.5 km upstream of bridge (UTM=3853300 N 521359 E)

Table E-2b (continued). East Clear Creek.

Table E-3. Bill Williams River and Tributaries.

Table E-3a. Big Sandy River.

DATE	COLLECTOR	COLLECTOR	SOURCE	LOCATION DESCRIPTION
(YYYY-MM-DD)		FIELD #		
1978-12-XX	W.G. Kepner		Kepner 1980 ³	Big Sandy River, station 61, T14N R13W Sec. 26 NW4, elev. 1480 ft, below confluence of Burro Creek (UTM=3824066 N 263080 E)
1978-12-XX	W.G. Kepner		Kepner 1980	Big Sandy River, station 62, T13N R13W Sec. 16 SE4, elev. 1400 ft, at USGS gauge station (UTM=3816149 N 258960 E)

DATE	COLLECTOR	COLLECTOR	SOURCE	LOCATION DESCRIPTION
(YYYY-MM-DD)		FIELD #		
1993-09-15	AGFD	XXX001	AGFD NFDB	Boulder Creek, T15N R9W Sec. 29 (UTM=3831991 N 295681 E)
1993-09-15	AGFD	XXX002	AGFD NFDB	Boulder Creek, T15N R9W Sec. 30 (UTM=3832203 N 294462 E)
1996-XX-XX	AGFD		Morgan et al.	Boulder Creek, T15N R9W Sec. 16 NE4 (UTM=3834938 N 298404 E)
			1997 ⁴	
1996-XX-XX	AGFD		Morgan et al. 1997	Boulder Creek, T15N R9W Sec. 29 SW4 (UTM=3832952 N 296730 E)
1996-XX-XX	AGFD		Morgan et al. 1997	Boulder Creek, T15N R10W Sec. 26 SW4 (UTM=3831501 N 290705 E)

Table E-3b. Boulder Creek.

Table E-3c. Burro Creek.

DATE	COLLECTOR	COLLECTOR	SOURCE	LOCATION DESCRIPTION
(YYYY-MM-DD)		FIELD #		
1977-06-09	AGFD		AGFD Reg. 3	Burro Creek, ca. 1 mile W of confluence with Boulder Creek, T15N R10 W Sec.
			Data ⁵	29 (UTM=3832484 N 287093 E)
1977-06-09	AGFD		AGFD Reg. 3	Burro Creek, at confluence with Boulder Creek, T15N R10W Sec. 27
			Data	(UTM=3833069 N 288489 E)
1987-XX-XX	B.D. DeMarais		AGFD SCP	Burro Creek, no specific locale
1991-10-03	W.L. Montgomery		AGFD SCP	Burro Creek, no specific locale
1991-12-04	AGFD Fall Fish	FC6211	AGFD NFDB	Burro Creek, at 6 Mile Crossing, T14N R13W Sec. 13 NE4 (UTM=3826918 N
	Count (FFC)			284195 E)
1991-12-06	AGFD FFC	FC6213	AGFD NFDB	Burro Creek, above Boulder Creek confluence, T15N R10W Sec. 27 NW4 NW4
				(UTM=3833096 N 289003 E)
1991-12-06	AGFD FFC	FC6212	AGFD NFDB	Burro Creek, below Boulder Creek confluence, T15N R10W Sec. 22 SW4 SW4
				(UTM=3831907 N 287115 E)
1992-10-20	AGFD FFC	FC6212	AGFD NFDB	Burro Creek, 1 mile below Boulder Creek, T15N R10W Sec. 29 SE4 SE4
				(UTM=3831907 N 287115 E)
1992-10-20	AGFD FFC	FC6213	AGFD NFDB	Burro Creek, above Boulder Creek confluence, T15N R10W Sec. 22 SW4 SW4
				(UTM=3833096 N 289003 E)
1992-10-22	AGFD FFC	FC6211	AGFD NFDB	Burro Creek, Six Mile Crossing, T14N R10W Sec. 7 SW4 SW4
				(UTM=3826918 N 284195 E)
1993-04-13	AGFD	DBD002	AGFD NFDB	Burro Creek, below Boulder Creek, T15N R10W Sec. 22 SW4 SW4
				(UTM=3831907 N 287115 E)

DATE	COLLECTOR	COLLECTOR	SOURCE	LOCATION DESCRIPTION
(YYYY-MM-DD)		FIELD #		
1993-04-13	AGFD	DBD001	AGFD NFDB	Burro Creek, Six Mile Crossing, T14N R10W Sec. 7 SW4 SW4 (UTM=3826918 N 284195 E)
1993-09-15	AGFD	XXX003	AGFD NFDB	Burro Creek, T16N R10W Sec. 24 (UTM=3843596 N 293647 E)
1993-09-15	AGFD	XXX004	AGFD NFDB	Burro Creek, T15N R10W Sec. 28 (UTM=3833052 N 288263 E)
1993-09-15	AGFD	XXX006	AGFD NFDB	Burro Creek, T14N R10W Sec. 7 (UTM=3826918 N 284195 E)
1993-09-15	AGFD	XXX007	AGFD NFDB	Burro Creek, T14N R10W Sec. 18 (UTM=3826918 N 284195 E)
1993-11-01	AGFD FFC	FC6212	AGFD NFDB	Burro Creek, below Boulder Creek, T15N R10W Sec. 22 SW4 SW4 (UTM=3831907 N 287115 E)
1993-11-01	AGFD FFC	FC6211	AGFD NFDB	Burro Creek, Six Mile Crossing, T14N R10W Sec. 7 SW4 SW4 (UTM=3826918 N 284195 E)
1993-11-02	AGFD FFC	FC6213	AGFD NFDB	Burro Creek, above Boulder Creek, T15N R10W Sec. 22 SW4 SW4 (UTM=3833096 N 289003 E)
1994-11-09	AGFD FFC	FC6212	AGFD NFDB	Burro Creek, Six Mile Crossing (UTM=3826918 N 284195 E)
1994-11-09	AGFD FFC	FC6213	AGFD NFDB	Burro Creek, above Boulder Creek, T15N R10W Sec. 22 SW4 SW4 (UTM=3833096 N 289003 E)
1994-11-09	AGFD FFC	FC6211	AGFD NFDB	Burro Creek, Six Mile Crossing, T14N R10W Sec. 7 SW4 SW4 (UTM=3826918 N 284195 E)
1995-11-01	AGFD FFC	FC6212	AGFD NFDB	Burro Creek, 1.6 km below Boulder Creek, T15N R10W Sec. 29 SE4 SE4 (UTM=3831907 N 287115 E)
1995-11-01	AGFD FFC	FC6213	AGFD NFDB	Burro Creek, above Boulder Creek confluence, T15N R10W Sec. 22 SW4 SW4 (UTM=3833096 N 289003 E)
1995-11-02	AGFD FFC	FC6211	AGFD NFDB	Burro Creek, at Six Mile Crossing (UTM=3826918 N 284195 E)
1996-XX-XX	AGFD		Morgan et al. 1997	Burro Creek, T16N R9W Sec. 5 SW4 (UTM=3847613 N 296239 E)
1996-XX-XX	AGFD		Morgan et al. 1997	Burro Creek, T16N R9W Sec. 7 NE4 (UTM=3847122 N 295570 E)
1996-XX-XX	AGFD		Morgan et al. 1997	Burro Creek, T16N R9W Sec. 18 NW4 (UTM=3845984 N 294633 E)
1996-XX-XX	AGFD		Morgan et al. 1997	Burro Creek, T16N R9W Sec. 19 NW4 (UTM=3844689 N 294209 E)
1996-XX-XX	AGFD		Morgan et al. 1997	Burro Creek, T15N R10W Sec. 2 SE4 (UTM=3838330 N 291933 E)

DATE	COLLECTOR	COLLECTOR	SOURCE	LOCATION DESCRIPTION
(YYYY-MM-DD)	COLLECTOR	FIELD #	SOURCE	LOCATION DESCRIPTION
1996-XX-XX	AGFD		Morgan et al. 1997	Burro Creek, T15N R10W Sec. 29 SE4 (UTM=3831836 N 286688 E)
1996-XX-XX	AGFD		Morgan et al. 1997	Burro Creek, T15N R10W Sec. 32 SE4 (UTM=3829627 N 286421 E)
1996-XX-XX	AGFD		Morgan et al. 1997	Burro Creek, T14N R10W Sec. 7 NE4 (UTM=3827908 N 285327 E)
1996-XX-XX	AGFD		Morgan et al. 1997	Burro Creek, T14N R11W Sec. 13 NE4 (UTM=3826368 N 283743 E)
1996-XX-XX	AGFD		Morgan et al. 1997	Burro Creek, T14N R11W Sec. 14 NE4 (UTM=3826145 N 281913 E)
1996-XX-XX	AGFD		Morgan et al. 1997	Burro Creek, T14N R11W Sec. 22 NE4 (UTM=3824851 N 280462 E)
1996-XX-XX	AGFD		Morgan et al. 1997	Burro Creek, T14N R11W Sec. 17 SW4 (UTM=3825253 N 275932 E)
1996-XX-XX	AGFD		Morgan et al. 1997	Burro Creek, T14N R12W Sec. 23 NE4 (UTM=3826748 N 270956 E)
1996-XX-XX	AGFD		Morgan et al. 1997	Burro Creek, T14N R12W Sec. 15 NE4 (UTM=3825186 N 272451 E)
1999-01-05	AGFD		AGFD Reg. 3 Data	Burro Creek, T14N R10W Sec. 7 SW4 (UTM=3827014 N 284395 E)
1999-01-15	AGFD		AGFD Reg. 3 Data	Burro Creek, T16N R9W Sec. 18 NW4 (UTM=3845524 N 294643 E)

Table E-3c (continued). Burro Creek.

Table E-3d. Francis Creek.

DATE	COLLECTOR	COLLECTOR	SOURCE	LOCATION DESCRIPTION
(YYYY-MM-DD)		FIELD #		
1991-11-18	W.C. Starnes		AGFD SCP	Francis Creek, above Burro Creek (UTM=3846691 N 294480 E)
1991-12-07	AGFD FFC	FC6110	AGFD NFDB	Francis Creek, T16N R10W Sec. 1 SE4 NE4 (UTM=3847791 N 293537 E)
1992-10-21	AGFD FFC	FC6110	AGFD NFDB	Francis Creek, T16N R10W Sec. 1 SE4 (UTM=3847791 N 293537 E)
1993-09-15	AGFD	XXX008	AGFD NFDB	Francis Creek, T16N R10W Sec. 1 (UTM=3847791 N 293537 E)
1993-09-15	AGFD	XXX009	AGFD NFDB	Francis Creek, T16N R10W Sec. 12 (UTM=3847103 N 293954 E)

DATE	COLLECTOR	COLLECTOR	SOURCE	LOCATION DESCRIPTION
(YYYY-MM-DD)		FIELD #		
1993-11-03	AGFD FFC	FC6110	AGFD NFDB	Francis Creek, First Crossing, T16N R10W Sec. 1 SE4 (UTM=3847791 N
				293537 Е)
1994-11-08	AGFD FFC	FC6110	AGFD NFDB	Francis Creek, T16N R10W Sec. 1 SE4 (UTM=3847791 N 293537 E)
1995-11-02	AGFD FFC	FC6110	AGFD NFDB	Francis Creek, First Crossing, T16N R10W Sec. 1 SE4 (UTM=3847791 N
				293537 E)
1996-XX-XX	AGFD		Morgan et al.	Francis Creek, T16N R10W Sec. 1 NW4 (UTM=3848729 N 293026 E)
			1997	
1996-XX-XX	AGFD		Morgan et al.	Francis Creek, T16N R10W Sec. 1 SE4 (UTM=3847992 N 293539 E)
			1997	
1996-XX-XX	AGFD		Morgan et al.	Francis Creek, T16N R10W Sec. 12 NE4 (UTM=3847323 N 293718 E)
			1997	
1998-12-21	AGFD		AGFD Reg. 3	Francis Creek, T16N R10W Sec. 1 NW4 (UTM=3848744 N 292642 E)
			Data	

Table E-3d (continued). Francis Creek.

Table E-3e. Kirkland Creek.

DATE (YYYY-MM-DD)	COLLECTOR	COLLECTOR FIELD #	SOURCE	LOCATION DESCRIPTION
1992-05-22	AGFD		Young 1992 ⁶	Kirkland Creek, above masonry rock diversion dam, T14N R7W Sec. 35 (UTM=3820065 N 320905 E)

Table E-3f. Santa Maria River.

DATE (YYYY-MM-DD)	COLLECTOR	COLLECTOR FIELD #	SOURCE	LOCATION DESCRIPTION
1998-05-15	M.E. Douglas		AGFD SCP	Santa Maria River, upstream of Hwy 93 bridge (UTM=3807362 N 299367 E)

Table E-3g. Sycamore Creek.

DATE (YYYY-MM-DD)	COLLECTOR	COLLECTOR FIELD #	SOURCE	LOCATION DESCRIPTION
1991-11-19	W.C. Starnes		AGFD SCP	Sycamore Creek, 2 miles above Kirkland Creek, T140N R070W Sec. 14 (UTM=3824704 N 318443 E)

	Table E-3h.	Trout	Creek.
--	-------------	-------	--------

DATE	COLLECTOR	COLLECTOR	SOURCE	LOCATION DESCRIPTION
(YYYY-MM-DD)		FIELD #		
1966-05-25	AGFD		AGFD Reg. 3	Trout Creek, at Coyote Wash, T19N R12W Sec. 35 (UTM=3874888 N 270601
			Data	E)
1977-06-14	AGFD		AGFD Reg. 3	Trout Creek, 2 miles E of confluence with Big Sandy River (UTM=3869977 N
			Data	260415 E)
1977-06-14	AGFD		AGFD Reg. 3	Trout Creek, 8 miles above confluence with Big Sandy River, T19N R12W Sec.
			Data	35 (UTM=3873148 N 266098 E)
1978-12-XX	AGFD		AGFD Reg. 3	Trout Creek, T18N R13W Sec. 23 (UTM=3868083 N 260231 E)
			Data	
1982-06-XX	AGFD	TXL002	AGFD NFDB	Trout Creek, Big Sandy River tributary, E Of Hwy 93, N Of Cane Springs
				(UTM=3873429 N 265896 E)
1985-08-05	AGFD		AGFD Reg. 3	Trout Creek, T18N R13W Sec. 14 (UTM=3870064 N 260925 E) and T19N
			Data	R12W Sec. 35 (UTM=3874888 N 270601 E)
1985-08-06	AGFD		AGFD Reg. 3	Trout Creek, T19N R11W Sec. 29 (UTM=3875084 N 275425 E)
			Data	
1988-10-15	AGFD FFC	OFC631	AGFD NFDB	Trout Creek, 2.2 miles above confluence with Big Sandy River (UTM=3870198
				N 260887 E)
1990-05-16	AGFD		AGFD Reg. 3	Trout Creek, T18N R12W Sec. 4 (UTM=3873238 N 266686 E)
			Data	
1992-05-20	AGFD	DAW001	AGFD NFDB	Trout Creek, T19N R11W Sec. 27 (UTM=3876000 N 277500 E)
1999-03-26	AGFD		AGFD Reg. 3	Trout Creek, T19N R11W Sec. 27 NW4 (UTM=3875851 N 277849 E)
			Data	,

Table E-3i. Wilder Creek.

DATE	COLLECTOR	COLLECTOR	SOURCE	LOCATION DESCRIPTION
(YYYY-MM-DD)		FIELD #		
2000-05-14	AGFD	KDH001	AGFD NFDB	Wilder Creek, headwaters to 0.5 miles downstream (UTM=3842400 N 304955
				E)

Table E-4. Upper Gila River and Tributaries.

Table E-4a. Eagle Creek.

DATE	COLLECTOR	COLLECTOR	SOURCE	LOCATION DESCRIPTION
(YYYY-MM-DD)		FIELD #		
1964-XX-XX	AGFD	LHC004	AGFD NFDB	Eagle Creek, Apache National Forest (UTM=3660263 N 644270 E)
1986-XX-XX	P.C. Marsh		AGFD SCP	Eagle Creek, no specific locale
1987-XX-XX	B.D. DeMarais		AGFD SCP	Eagle Creek, no specific locale
1987-07-14	AGFD	KLY036	AGFD NFDB	Eagle Creek, 100m below Sheep Wash (UTM=3683797 N 639886 E)
1987-07-14	AGFD	KLY034	AGFD NFDB	Eagle Creek, 2 miles below Honeymoon Campground (UTM=3698042 N 640714 E)
1987-07-14	AGFD	KLY035	AGFD NFDB	Eagle Creek, gauge station near Hidden Tank Wash (UTM=3685412 N 640768 E)
1987-07-15	AGFD	KLY041	AGFD NFDB	Eagle Creek, 1 mile below Cienega Creek (UTM=3677573 N 637671 E)
1987-07-15	AGFD	KLY040	AGFD NFDB	Eagle Creek, 0.5 miles below Cienega Creek (UTM=3678124 N 637405 E)
1987-07-15	AGFD	KLY037	AGFD NFDB	Eagle Creek, 2 miles below Sheep Wash (UTM=3681510 N 639350 E)
1987-07-15	AGFD	KLY038	AGFD NFDB	Eagle Creek, 3 miles below Sheep Wash (UTM=3681136 N 639070 E)
1987-07-16	AGFD	KLY049	AGFD NFDB	Eagle Creek, 1 mile below Sycamore Canyon (UTM=3668526 N 640520 E)
1987-07-16	AGFD	KLY044	AGFD NFDB	Eagle Creek, 100 m above 15 Mile Canyon (UTM=3676603 N 638798 E)
1987-07-16	AGFD	KLY048	AGFD NFDB	Eagle Creek, 2 miles above Sycamore Canyon (UTM=3671349 N 639754 E)
1987-07-16	AGFD	KLY047	AGFD NFDB	Eagle Creek, 2 miles below 15 Mile Canyon (UTM=3674297 N 639064 E)
1987-07-16	AGFD	KLY045	AGFD NFDB	Eagle Creek, at 15 Mile Canyon (UTM=3676603 N 638798 E)
1987-07-17	AGFD	KLY050	AGFD NFDB	Eagle Creek, 2 miles below Sycamore Canyon (UTM=3667540 N 640482 E)
1988-XX-XX	J.E. Brooks		AGFD SCP	Eagle Creek, no specific locale
1990-10-27	AGFD FFC	FC5510	AGFD NFDB	Eagle Creek, above Diversion Dam at least 0.25 miles, T4 R28E Sec. 22 (UTM=3660263 N 644270 E)
1992-05-16	W.C. Starnes		AGFD SCP	Eagle Creek, at Honeymoon Campground (UTM=3704788 N 641259 E)
1992-05-19	W.C. Starnes		AGFD SCP	Eagle Creek, above PD Diversion Dam (UTM=3659603 N 645473 E)
1993-07-05	P.C. Marsh		AGFD SCP	Eagle Creek, at Honeymoon Campground (UTM=3704788 N 641259 E)
1993-07-06	P.C. Marsh		AGFD SCP	Eagle Creek, at Sheep Wash (UTM=3683708 N 640612 E)
1993-07-07	P.C. Marsh		AGFD SCP	Eagle Creek, below PD Pump Station (UTM=3658740 N 645434 E)
1993-07-07	P.C. Marsh		AGFD SCP	Eagle Creek, at P-Bar Ranch (UTM=3664787 N 648508 E)
1994-06-06	AGFD	DAW001	AGFD NFDB	Eagle Creek, T2S R27E (UTM=3682683 N 639514 E)
1994-06-06	AGFD	DBD001	AGFD NFDB	Eagle Creek, T1S R28E Sec. 32 (UTM=3685412 N 640768 E)
1994-06-06	AGFD	DBD002	AGFD NFDB	Eagle Creek, T2S R27E (UTM=3684692 N 640029 E)
1994-06-07	AGFD	DBD002	AGFD NFDB	Eagle Creek, T2S R27E (UTM=3680981 N 639021 E)

Table E-4a (continued). Eagle Cree	ek.	
------------------------------------	-----	--

DATE	COLLECTOR	COLLECTOR	SOURCE	LOCATION DESCRIPTION
(YYYY-MM-DD)		FIELD #		
1994-06-07	AGFD	DBD005	AGFD NFDB	Eagle Creek, T2S R27E (UTM=3678135 N 638207 E)
1994-06-07	AGFD	DBD006	AGFD NFDB	Eagle Creek, T2S R27E (UTM=3678135 N 638207 E)
1994-06-07	AGFD	MAL001	AGFD NFDB	Eagle Creek, T3S R28E Sec. 32 (UTM=3667540 N 640483 E)
1994-06-07	AGFD	MAL002	AGFD NFDB	Eagle Creek, T4S R28E Sec. 5 NE4 SE4 (UTM=3664838 N 641118 E)
1994-06-08	AGFD	AWM001	AGFD NFDB	Eagle Creek, T3S R27E (UTM=3671687 N 639672 E)
1994-06-08	AGFD	AWM002	AGFD NFDB	Eagle Creek, T3S R27E (UTM=3671687 N 639672 E)
1994-06-08	AGFD	AWM004	AGFD NFDB	Eagle Creek, T3S R27E (UTM=3667070 N 639919 E)
1994-06-08	AGFD	AWM005	AGFD NFDB	Eagle Creek, T3S R27E (UTM=3667070 N 639919 E)
1994-06-08	AGFD	AWM006	AGFD NFDB	Eagle Creek, T3S R27E (UTM=3667070 N 639919 E)
1994-06-08	AGFD	AWM007	AGFD NFDB	Eagle Creek, T3S R27E (UTM=3667070 N 639919 E)
1994-06-08	AGFD	MAL001	AGFD NFDB	Eagle Creek, T4S R28E Sec. 4 NW4 SE4 (UTM=3664917 N 642309 E)
1994-06-08	AGFD	MAL003	AGFD NFDB	Eagle Creek, T4S R28E Sec. 10 SW4 SW4 (UTM=3662716 N 643508 E)
1994-06-09	AGFD	AWM001	AGFD NFDB	Eagle Creek, T3S R27E (UTM=3667070 N 639919 E)
1994-06-09	AGFD	MAL001	AGFD NFDB	Eagle Creek, T4S R28E Sec. 15 NW4 SE4 (UTM=3661700 N 643497 E)
1994-06-09	AGFD	MAL002	AGFD NFDB	Eagle Creek, T4S R28E Sec. 22 SE4 NE4 (UTM=3660263 N 644270 E)
1994-07-05	P.C. Marsh		AGFD SCP	Eagle Creek, at Honeymoon Campground (UTM=3704981 N 641259 E)
1994-07-06	P.C. Marsh		AGFD SCP	Eagle Creek, above PD Diversion Dam (UTM=3659603 N 645473 E)
1995-06-18	AGFD	MAL001	AGFD NFDB	Eagle Creek (UTM=3683458 N 639865 E)
1995-06-18	AGFD	MAL003	AGFD NFDB	Eagle Creek (UTM=3681102 N 638890 E)
1995-06-18	AGFD	MAL004	AGFD NFDB	Eagle Creek (UTM=3680205 N 638618 E)
1995-06-18	AGFD	MAL005	AGFD NFDB	Eagle Creek (UTM=3679129 N 638788 E)
1995-06-18	AGFD	MAL006	AGFD NFDB	Eagle Creek (UTM=3678805 N 637628 E)
1995-06-19	AGFD	MAL001	AGFD NFDB	Eagle Creek (UTM=3677358 N 637700 E)
1995-06-19	AGFD	MAL005	AGFD NFDB	Eagle Creek (UTM=3673252 N 639235 E)
1995-06-19	AGFD	MAL006	AGFD NFDB	Eagle Creek (UTM=3671687 N 639672 E)
1995-06-20	AGFD	MAL002	AGFD NFDB	Eagle Creek (UTM=3667636 N 640740 E)
1995-06-20	AGFD	MAL003	AGFD NFDB	Eagle Creek (UTM=3671564 N 639637 E)
1995-07-18	P.C. Marsh		AGFD SCP	Eagle Creek, at Honeymoon Campground (UTM=3704788 N 641259 E)
1996-07-21	Bagley		AGFD SCP	Eagle Creek, at Knight Canyon Confluence (UTM=3667540 N 640483 E)
1996-08-06	J. Tress (SWCA)		AGFD SCP	Eagle Creek, lower, above PD Diversion Dam (UTM=3659603 N 645473 E)
1996-11-12	J. Tress (SWCA)		AGFD SCP	Eagle Creek, lower, above PD Diversion Dam (UTM=3659603 N 645473 E)
1997-06-23	Marsh and Bagley		AGFD SCP	Eagle Creek, at P-Bar Ranch (UTM=3664787 N 648508 E)

DATE (YYYY-MM-DD)	COLLECTOR	COLLECTOR FIELD #	SOURCE	LOCATION DESCRIPTION
1997-06-23	Marsh and Bagley		AGFD SCP	Eagle Creek, above PD Diversion Dam (UTM=3659603 N 645473 E)
1998-06-17	P.C. Marsh		AGFD SCP	Eagle Creek, at Honeymoon Campground (UTM=3704788 N 641259 E)
1999-05-24	Dr. T.L. Myers		AGFD SCP	Eagle Creek, confluence with Whitewater Canyon (UTM=3670676 N 640670
				E)

Table E-4a (continued). Eagle Creek.

Table E-4b. Gila River (upper, above Coolidge Dam).

DATE	COLLECTOR	COLLECTOR	SOURCE	LOCATION DESCRIPTION
(YYYY-MM-DD)		FIELD #	2	
1973-07-02	New Mexico		Parish 1974 ⁷	Gila River, at crossing just below junction with Turkey Creek (UTM=3662171
	Department of			N 735186 E)
	Game and Fish			
	(NMDGF)			
1973-07-03	NMDGF		Parish 1974	Gila River, 2 miles south of Hwy 180 on Bill Evans Lake Road (UTM=3637223
				N 724913 E)
1973-10-13	NMDGF		Parish 1974	Gila River, at end of road where river starts into middle box (UTM=3618072 N
				710201 E)
1988-10-14	AGFD FFC	OFC831	AGFD NFDB	Middle Fork Gila River, at Middle Fork Trailhead (UTM=3679805 N 757064
				E)
1988-10-15	AGFD FFC	OFC841	AGFD NFDB	East Fork Gila River, at Fowler Ranch (UTM=3693430 N 768627 E)
1989-10-18	AGFD FFC	FC0851	AGFD NFDB	West Fork of Gila River, at cliff dwellings (UTM=3680006 N 755061 E)
1989-10-18	AGFD FFC	FC0831	AGFD NFDB	Middle Fork Gila River, at Middle Fork Trailhead (UTM=3679805 N 757064
				E)
1989-10-19	AGFD FFC	FC0841	AGFD NFDB	East Fork Gila River, at Fowler Ranch (UTM=3693430 N 768627 E)
1990-10-18	AGFD FFC	FC8310	AGFD NFDB	Middle Fork Gila River, at Middle Fork Trailhead (UTM=3679805 N 757064
				E)
1990-10-20	AGFD FFC	FC8410	AGFD NFDB	East Fork Gila River, at Fowler Ranch (UTM=3693430 N 768627 E)
1991-10-07	D.L. Propst et al.	DLP2229	NMDGF	Gila River, at Riverside, T16S R17W Sec. 4 NW4 (UTM=3646335 N 725348
	1		FFC ⁸	E)
1991-10-08	D.L. Propst et al.	DLP2231	NMDGF FFC	Middle Fork Gila River, at Trailhead (UTM=3679805 N 757064 E)
1991-10-08	D.L. Propst et al.	DLP2232	NMDGF FFC	West Fork Gila River, at Cliff Dwellings (UTM=3680006 N 755061 E)
1991-10-10	D.L. Propst et al.	DLP2236	NMDGF FFC	East Fork Gila River, at Fowler Ranch (UTM=3693430 N 768627 E)
1992-10-27	D.L. Propst et al.	DLP2579	NMDGF FFC	East Fork Gila River, at Fowler Ranch (UTM=3693430 N 768627 E)

DATE	COLLECTOR	COLLECTOR	SOURCE	LOCATION DESCRIPTION
(YYYY-MM-DD)		FIELD #		
1992-11-02	D.L. Propst et al.	DLP2586	NMDGF FFC	Middle Fork Gila River, at Trailhead (UTM=3679805 N 757064 E)
1992-11-02	D.L. Propst et al.	DLP2587	NMDGF FFC	West Fork Gila River, at Cliff Dwellings (UTM=3680006 N 755061 E)
1995-05-23	D.L. Propst et al.	ALH214	NMDGF FFC	West Fork Gila River, at Cliff Dwellings (UTM=3680006 N 755061 E)
1995-08-08	D.L. Propst et al.	DLP3227	NMDGF FFC	West Fork Gila River, at Cliff Dwellings (UTM=3680006 N 755061 E)
1995-10-20	D.L. Propst et al.	DLP3384	NMDGF FFC	West Fork Gila River, at Cliff Dwellings (UTM=3680006 N 755061 E)
1995-11-04	D.L. Propst et al.	DLP3395	NMDGF FFC	West Fork Gila River, at Heart Bar Ranch (UTM=3677978 N 759356 E)
1996-06-XX	D. Miller		Miller 1996 ⁹	East Fork Gila River, between Spring Canyon and Corral Canyon
				(UTM=3675532 N 762847 E)
1996-06-06	A.L. Hobbs et al.	ALH351	NMDGF FFC	West Fork Gila River, at Cliff Dwellings (UTM=3680006 N 755061 E)
1998-10-22	Stefferud et al.		Stefferud	Middle Fork Gila River, just upstream from USFS visitor center, Catron Co.
			field notes ¹⁰	(UTM=3681283 N 757966 E)

Table E-4b (continued). Gila River (upper, above Coolidge Dam).

Table E-4c. Knight Canyon.

DATE	COLLECTOR	COLLECTOR	SOURCE	LOCATION DESCRIPTION
(YYYY-MM-DD)		FIELD #		
1996-07-21	Bagley		AGFD SCP	Knight Canyon, about 2.4 km upstream of Eagle Creek confluence (UTM=3668790 N 641708 E)

Table E-4d. Willow Tank Canyon.

DATE	COLLECTOR	COLLECTOR	SOURCE	LOCATION DESCRIPTION
(YYYY-MM-DD)		FIELD #		
1995-06-20	M. Lopez	MAL001	AGFD NFDB	Willow Tank Canyon (UTM=3670314 N 640572 E)

Table E-5. Lower Gila River and Tributaries.

Table E-5a. Aravaipa Creek.

DATE	COLLECTOR	COLLECTOR	SOURCE	LOCATION DESCRIPTION
(YYYY-MM-DD)		FIELD #		
1964-04-17	W.L. Minckley		AGFD SCP	Aravaipa Creek, T6S R17E Sec. 26 SW4 SW4 (UTM=3641742 N 545751 E)
1964-04-17	W.L. Minckley		AGFD SCP	Aravaipa Creek, T6S R17E (UTM=3640400 N 540599 E)
1964-06-11	W.E. Barber		AGFD SCP	Aravaipa Creek, T6S R17E Sec. 23 SE4 (UTM=3640431 N 540599 E)
1964-06-11	W.E. Barber		AGFD SCP	Aravaipa Creek, T6S R17E Sec. 24 SW4 NW4 (UTM=3640476 N 540600 E)

DATE	COLLECTOR	COLLECTOR	SOURCE	LOCATION DESCRIPTION
(YYYY-MM-DD)		FIELD #		
1964-12-21	W.E. Barber		AGFD SCP	Aravaipa Creek, T6S R19E Sec. 19 (UTM=3639813 N 552133 E)
1965-02-11	W.E. Barber		AGFD SCP	Aravaipa Creek, T6S R17E Sec. 24 SW4 NW4 (UTM=3640514 N 540606 E)
1965-05-01	W.E. Barber		AGFD SCP	Aravaipa Creek, T6S R18E Sec. 24 E2 (UTM=3640564 N 540715 E)
1983-10-29	AGFD	DAH002	AGFD NFDB	Aravaipa Creek, ca. 0.5 miles below Hell Hole, T6S R18E Sec. 14 S2 S2 (UTM=3641097 N 549900 E)
1983-10-29	AGFD	DAH003	AGFD NFDB	Aravaipa Creek, ca. 0.5 miles below Paisano Canyon, T6S R18E Sec. 15 SW4 NE4 (UTM=3641888 N 547844 E)
1983-10-29	AGFD	DAH001	AGFD NFDB	Aravaipa Creek, primitive area, T6S R19E Sec. 20 SE4 NE4 (UTM=3640257 N 554087 E)
1983-10-30	AGFD	DAH001	AGFD NFDB	Aravaipa Creek, 0.25 miles above Horse Camp Canyon (UTM=3642338 N 545322 E)
1983-10-30	AGFD	DAH002	AGFD NFDB	Aravaipa Creek, mouth of Virgus Canyon, T6S R18E Sec. 16 NW4 (UTM=3642150 N 544726 E)
1983-10-30	AGFD	DAH004	AGFD NFDB	Aravaipa Creek, Wagner Ranch, T6S R17E Sec. 24 NE4 NW4 (UTM=3640562 N 540603 E)
1986-XX-XX	C.A. Karp		AGFD SCP	Aravaipa Creek, no specific locale
1987-03-28	W.R. Courtenay		AGFD SCP	Aravaipa Creek, between Parson and Paisano canyon (UTM=3641034 N 549127 E)
1988-09-24	AGFD FFC	OFC411	AGFD NFDB	Aravaipa Creek, mouth of Turkey Creek, T6S R19E Sec. 19 NE4 SW4 (UTM=3640030 N 552010 E)
1988-09-24	AGFD FFC	OFC412	AGFD NFDB	Aravaipa Creek, upstream of Bill's Crossing, T6S R19E Sec. 19 NE4 NE4 (UTM=3640342 N 552788 E)
1988-09-24	AGFD FFC	OFC414	AGFD NFDB	Aravaipa Creek, 100m below Chimney Rock (UTM=3639798 N 554661 E)
1988-10-04	AGFD FFC	OFC321	AGFD NFDB	Aravaipa Creek, Wood's Ranch, T6S R17E Sec. 24 SW4 NW4 NW4 (UTM=3640728 N 540540 E)
1989-10-07	AGFD FFC	OFC411	AGFD NFDB	Aravaipa Creek, mouth of Turkey Creek, T6S R19E Sec. 19 SE4 NW4 (UTM=3640030 N 552010 E)
1989-10-07	AGFD FFC	OFC412	AGFD NFDB	Aravaipa Creek, Bill's Crossing, T6S R19E Sec. 19 NE4 NE4 (UTM=3640342 N 552788 E)
1989-10-07	AGFD FFC	OFC413	AGFD NFDB	Aravaipa Creek, east of Bear Canyon crossing, T6S R19E Sec. 20 NE4 SE4 (UTM=3640073 N 554322 E)

DATE	COLLECTOR	COLLECTOR	SOURCE	LOCATION DESCRIPTION
(YYYY-MM-DD)		FIELD #		
1989-10-07	AGFD FFC	OFC414	AGFD NFDB	Aravaipa Creek, Chimney Rock, T6S R19E Sec. 21 NW4 SW4 (UTM=3639798 N 554609 E)
1989-10-07	AGFD FFC	OFC415	AGFD NFDB	Aravaipa Creek, 100m below Tapia diversion (UTM=3638726 N 555629 E)
1989-11-18	AGFD FFC	FC4310	AGFD NFDB	Aravaipa Creek, Wood's diversion upstream to first trail crossing, T6S R17E Sec. 24 NW4 SW4 (UTM=3639884 N 540476 E)
1990-09-29	AGFD FFC	FC4310	AGFD NFDB	Aravaipa Creek, Wood's Ranch, T6S R17E Sec. 24 SW4 NW4 NW4 (UTM=3640728 N 540540 E)
1990-09-30	AGFD FFC	FC4120	AGFD NFDB	Aravaipa Creek, Bill's Crossing, T6S R19E Sec. 19 NE4 NE4 (UTM=3640342 N 552788 E)
1990-09-30	AGFD FFC	FC4110	AGFD NFDB	Aravaipa Creek, Turkey Creek (east end gauge), T6S R19E Sec. 19 SE4 NW4 (UTM=3640030 N 552010 E)
1991-07-17	J.R. Simms		AGFD SCP	Aravaipa Creek, at Turkey Creek confluence (UTM=3640030 N 552010 E)
1992-05-18	W.C. Starnes		AGFD SCP	Aravaipa Creek, near Turkey Creek confluence (UTM=3640030 N 552010 E)
1992-08-10	AGFD	RHB001	AGFD NFDB	Aravaipa Creek, Guest House, T6S R19E Sec. 27 SE4 SW4 (UTM=3637963 N 556906 E)
1992-08-11	AGFD	RHB002	AGFD NFDB	Aravaipa Creek, Chimney Rock, T6S R19E Sec. 21 NW4 SW4 (UTM=3639798 N 554609 E)
1992-08-11	AGFD	RHB004	AGFD NFDB	Aravaipa Creek, Hell Hole, T6S R18E Sec. 14 SE4 SE4 (UTM=3641097 N 549900 E)
1992-08-11	AGFD	RHB005	AGFD NFDB	Aravaipa Creek, Horse Camp, T6S R18E Sec. 16 NW4 NW4 (UTM=3642338 N 545323 E)
1992-08-11	AGFD	RHB006	AGFD NFDB	Aravaipa Creek, Painted Cave, T6S R18E Sec. 18 SW4 NW4 (UTM=3641708 N 542182 E)
1992-08-11	AGFD	RHB003	AGFD NFDB	Aravaipa Creek, Turkey Creek, T6S R19E Sec. 19 SE4 NW4 (UTM=3640030 N 552010 E)
1992-08-12	AGFD	RHB007	AGFD NFDB	Aravaipa Creek, Wagner Ranch, T6S R17E Sec. 24 NW4 NW4 (UTM=3640562 N 540603 E)
1992-11-10	AGFD	RHB001	AGFD NFDB	Aravaipa Creek, Turkey Creek, T6S R19E Sec. 19 SE4 NW4 (UTM=3640030 N 552010 E)
1992-11-11	AGFD	RHB002	AGFD NFDB	Aravaipa Creek, Guest House, T6S R19E Sec. 27 SE4 SW4 (UTM=3637963 N 556906 E)

DATE	COLLECTOR	COLLECTOR	SOURCE	LOCATION DESCRIPTION
(YYYY-MM-DD)		FIELD #		
1992-11-11	AGFD	RHB003	AGFD NFDB	Aravaipa Creek, Hell Hole, T6S R18E Sec. 14 SE4 SE4 (UTM=3641097 N 549900 E)
1992-11-12	AGFD	RHB001	AGFD NFDB	Aravaipa Creek, Painted Cave, T6S R18E Sec. 18 SW4 NW4 (UTM=3641708 N 542182 E)
1992-12-09	AGFD	DBD003	AGFD NFDB	Aravaipa Creek, Guest House, T6S R19E Sec. 27 SE4 SW4 (UTM=3637963 N 556906 E)
1992-12-09	AGFD	DBD001	AGFD NFDB	Aravaipa Creek, Turkey Creek, T6S R19E Sec. 19 SE4 NW4 (UTM=3640030 N 552010 E)
1993-03-09	AGFD	RHB001	AGFD NFDB	Aravaipa Creek, Turkey Creek, T6S R19E Sec. 19 SE4 NW4 (UTM=3640030 N 552010 E)
1993-03-10	AGFD	DAW001	AGFD NFDB	Aravaipa Creek, Hell Hole, T6S R18E Sec. 14 SE4 SE4 (UTM=3641097 N 549900 E)
1993-03-10	AGFD	DAW002	AGFD NFDB	Aravaipa Creek, Horse Camp, T6S R18E Sec. 16 NW4 NW4 (UTM=3642338 N 545323 E)
1993-03-10	AGFD	DAW003	AGFD NFDB	Aravaipa Creek, Painted Cave, T6S R18E Sec. 18 SW4 NW4 (UTM=3641708 N 542182 E)
1993-03-10	AGFD	KLY002	AGFD NFDB	Aravaipa Creek, Wagner Ranch, T6S R17E Sec. 24 NW4 NW4 (UTM=3640562 N 540603 E)
1993-05-19	AGFD	BPD002	AGFD NFDB	Aravaipa Creek, Chimney Rock, T6S R19E Sec. 21 NW4 SW4 (UTM=3639798 N 554609 E)
1993-05-19	AGFD	BPD001	AGFD NFDB	Aravaipa Creek, Turkey Creek, T6S R19E Sec. 19 SE4 NW4 (UTM=3640030 N 552010 E)
1993-05-20	AGFD	BPD001	AGFD NFDB	Aravaipa Creek, Guest House, T6S R19E Sec. 27 SE4 SW4 (UTM=3637963 N 556906 E)
1993-05-20	AGFD	BPD002	AGFD NFDB	Aravaipa Creek, Hell Hole, T6S R18E Sec. 14 SE4 SE4 (UTM=3641097 N 549900 E)
1993-05-20	AGFD	BPD003	AGFD NFDB	Aravaipa Creek, Horse Camp, T6S R18E Sec. 16 NW4 NW4 (UTM=3642338 N 545323 E)
1993-05-21	AGFD	RHB001	AGFD NFDB	Aravaipa Creek, Painted Cave, T6S R18E Sec. 18 SW4 NW4 (UTM=3641708 N 542182 E)
1993-05-21	AGFD	DBD001	AGFD NFDB	Aravaipa Creek, Wagner Ranch, T6S R17E Sec. 24 NW4 NW4 (UTM=3640562 N 540603 E)

DATE (YYYY-MM-DD)	COLLECTOR	COLLECTOR FIELD #	SOURCE	LOCATION DESCRIPTION
1993-06-15	AGFD	CEP001	AGFD NFDB	Aravaipa Creek, Turkey Creek, T6S R19E Sec. 19 SE4 NW4 (UTM=3640030 N 552010 E)
1993-06-16	AGFD	DBD001	AGFD NFDB	Aravaipa Creek, Wagner Ranch, T6S R17E Sec. 24 NW4 NW4 (UTM=3640562 N 540603 E)
1993-08-18	AGFD	DBD001	AGFD NFDB	Aravaipa Creek, Chimney Rock, T6S R19E Sec. 21 NW4 SW4 (UTM=3639798 N 554609 E)
1993-08-18	AGFD	RHB002	AGFD NFDB	Aravaipa Creek, Guest House, T6S R19E Sec. 27 SE4 SW4 (UTM=3637963 N 556906 E)
1993-08-18	AGFD	RHB001	AGFD NFDB	Aravaipa Creek, Turkey Creek, T6S R19E Sec. 19 SE4 NW4 (UTM=3640030 N 552010 E)
1993-08-19	AGFD	DBD001	AGFD NFDB	Aravaipa Creek, Hell Hole, T6S R18E Sec. 14 SE4 SE4 (UTM=3641097 N 549900 E)
1993-08-19	AGFD	DBD002	AGFD NFDB	Aravaipa Creek, Horse Camp, T6S R18E Sec. 16 NW4 NW4 (UTM=3642338 N 545323 E)
1993-08-20	AGFD	DBD001	AGFD NFDB	Aravaipa Creek, Painted Cave, T6S R18E Sec. 18 SW4 NW4 (UTM=3641708 N 542182 E)
1993-08-20	AGFD	BMR001	AGFD NFDB	Aravaipa Creek, Wagner Ranch, T6S R17E Sec. 24 NW4 NW4 (UTM=3640562 N 540603 E)
1993-11-29	AGFD	DBD001	AGFD NFDB	Aravaipa Creek, Guest House, T6S R19E Sec. 27 SE4 SW4 (UTM=3637963 N 556906 E)
1993-11-29	AGFD	BPD001	AGFD NFDB	Aravaipa Creek, Turkey Creek, T6S R19E Sec. 19 SE4 NW4 (UTM=3640030 N 552010 E)
1993-11-30	AGFD	DBD001	AGFD NFDB	Aravaipa Creek, Hell Hole, T6S R18E Sec. 14 SE4 SE4 (UTM=3641097 N 549900 E)
1993-11-30	AGFD	DBD002	AGFD NFDB	Aravaipa Creek, Horse Camp, T6S R18E Sec. 16 NW4 NW4 (UTM=3642338 N 545323 E)
1993-12-01	AGFD	DAW001	AGFD NFDB	Aravaipa Creek, Wagner Ranch, T6S R17E Sec. 24 NW4 NW4 (UTM=3640562 N 540603 E)
1994-04-05	AGFD	SBZ001	AGFD NFDB	Aravaipa Creek, Chimney Rock, T6S R19E Sec. 21 NW4 SW4 (UTM=3639798 N 554609 E)
1994-04-05	AGFD	MAL001	AGFD NFDB	Aravaipa Creek, Guest House, T6S R19E Sec. 27 SE4 SW4 (UTM=3637963 N 556906 E)

DATE	COLLECTOR	COLLECTOR	SOURCE	LOCATION DESCRIPTION
(YYYY-MM-DD)		FIELD #		
1994-04-05	AGFD	DBD001	AGFD NFDB	Aravaipa Creek, Turkey Creek, T6S R19E Sec. 19 SE4 NW4 (UTM=3640030 N 552010 E)
1994-04-06	AGFD	DBD001	AGFD NFDB	Aravaipa Creek, Hell Hole, T6S R18E Sec. 14 SE4 SE4 (UTM=3641097 N 549900 E)
1994-04-06	AGFD	DBD002	AGFD NFDB	Aravaipa Creek, Horse Camp, T6S R18E Sec. 16 NW4 NW4 (UTM=3642338 N 545323 E)
1994-04-07	AGFD	SBZ001	AGFD NFDB	Aravaipa Creek, Painted Cave, T6S R18E Sec. 18 SW4 NW4 (UTM=3641708 N 542182 E)
1994-04-07	AGFD	DFG001	AGFD NFDB	Aravaipa Creek, Wagner Ranch, T6S R17E Sec. 24 NW4 NW4 (UTM=3640562 N 540603 E)
1995-10-07	W.L. Minckley		AGFD SCP	Aravaipa Creek, 100m upstream from Chimney Rock (UTM=3639798 N 554609 E)
1995-10-07	W.L. Minckley		AGFD SCP	Aravaipa Creek, 200m downstream of Turkey Creek (UTM=3640030 N 552010 E)
1995-10-07	W.L. Minckley		AGFD SCP	Aravaipa Creek, 500 yds upstream of Guest House (UTM=3637963 N 556906 E)
1995-10-07	W.L. Minckley		AGFD SCP	Aravaipa Creek, at Hell Hole (UTM=3641097 N 549900 E)
1995-10-07	W.L. Minckley		AGFD SCP	Aravaipa Creek, at Horse Camp (UTM=3642338 N 545323 E)
1995-10-07	W.L. Minckley		AGFD SCP	Aravaipa Creek, at Painted Cave (UTM=3641708 N 542182 E)
1995-10-07	W.L. Minckley		AGFD SCP	Aravaipa Creek, at Wes Car Ranch (UTM=3640562 N 540603 E)
1995-10-07	W.L. Minckley		AGFD SCP	Aravaipa Creek, at White's Ranch (UTM=3638092 N 539054 E)
1995-10-07	W.L. Minckley		AGFD SCP	Aravaipa Creek, at Sycamore Tree (UTM=3633858 N 535145 E)
1996-03-14	W.L. Minckley		AGFD SCP	Aravaipa Creek, at west end
1996-04-05	W.L. Minckley		AGFD SCP	Aravaipa Creek, at Turkey Creek confluence (UTM=3640030 N 552010 E)
1996-04-05	W.L. Minckley		AGFD SCP	Aravaipa Creek, at Horse Camp (UTM=3642338 N 545323 E)
1996-04-05	W.L. Minckley		AGFD SCP	Aravaipa Creek, at Painted Cave (UTM=3641708 N 542182 E)
1996-04-05	W.L. Minckley		AGFD SCP	Aravaipa Creek, at Hell Hole (UTM=3641097 N 549900 E)
1996-04-05	W.L. Minckley		AGFD SCP	Aravaipa Creek, at Chimney Rock (UTM=3639798 N 554609 E)
1996-04-05	W.L. Minckley		AGFD SCP	Aravaipa Creek, at Guest House (UTM=3637963 N 556906 E)
1996-04-05	W.L. Minckley		AGFD SCP	Aravaipa Creek, at west end
1996-10-19	W.L. Minckley		AGFD SCP	Aravaipa Creek, at east end
1996-10-19	W.L. Minckley		AGFD SCP	Aravaipa Creek, in canyon

DATE	COLLECTOR	COLLECTOR	SOURCE	LOCATION DESCRIPTION
(YYYY-MM-DD)		FIELD #		
1996-10-19	W.L. Minckley		AGFD SCP	Aravaipa Creek, at west end
1997-04-XX	W.L. Minckley		AGFD SCP	Aravaipa Creek, above canyon
1997-04-XX	W.L. Minckley		AGFD SCP	Aravaipa Creek, in canyon
1997-04-XX	W.L. Minckley		AGFD SCP	Aravaipa Creek, below canyon
1997-06-11	AGFD	DAW001	AGFD NFDB	Aravaipa Creek, east boundary of USFS/TNC properties, upstream 0.5 miles, T6S R19E Sec. 27 SE4 SW4 (UTM=3637963 N 556906 E)
1997-10-XX	W.L. Minckley		AGFD SCP	Aravaipa Creek, above canyon
1997-10-XX	W.L. Minckley		AGFD SCP	Aravaipa Creek, in canyon
1997-10-XX	W.L. Minckley		AGFD SCP	Aravaipa Creek, below canyon
1998-04-XX	W.L. Minckley & Unmack		AGFD SCP	Aravaipa Creek, no specific locale
1998-10-XX	W.L. Minckley & Unmack		AGFD SCP	Aravaipa Creek, no specific locale
1999-04-XX	W.L. Minckley & Unmack		AGFD SCP	Aravaipa Creek, no specific locale
1999-10-XX	W.L. Minckley & Unmack		AGFD SCP	Aravaipa Creek, no specific locale
1999-10-18	AGFD	RHB002	AGFD NFDB	Aravaipa Creek, at Chimney Rock, T6S R19E Sec. 21 NW4 SW4 (UTM=3639798 N 554609 E)
1999-10-18	AGFD	RHB001	AGFD NFDB	Aravaipa Creek, at Turkey Creek, T6S R19E Sec. 19 SE4 NW4 (UTM=3640030 N 552010 E)
1999-10-19	AGFD	DAW001	AGFD NFDB	Aravaipa Creek, at Guest House, T6S R19E Sec. 27 SE4 SW4 (UTM=3637963 N 556906 E)
1999-10-19	AGFD	RHB002	AGFD NFDB	Aravaipa Creek, at Horse Camp, T6S R19E Sec. 16 NW4 NW4 (UTM=3642338 N 545323 E)
2000-11-28	AGFD		AGFD NFDB	Aravaipa Creek, at Guest House, T6S R19E Sec. 27 SE4 SW4 (UTM=3637963 N 556906 E)
2000-11-28	AGFD		AGFD NFDB	Aravaipa Creek, at Horse Camp, T6S R19E Sec. 16 NW4 NW4 (UTM=3642338 N 545323 E)

Table E-5b. Gila River (lower, below Coolidge Dam).

DATE (YYYY-MM-DD)	COLLECTOR	COLLECTOR FIELD #	SOURCE	LOCATION DESCRIPTION
1892-XX-XX	E.A. Mearns		Snyder 1915 ¹¹	Gila River, at Gila City (UTM=3629444 N 185614 E)

Table E-5c. San Pedro River.

DATE (YYYY-MM-DD)	COLLECTOR	COLLECTOR FIELD #	SOURCE	LOCATION DESCRIPTION
1846-XX-XX	(not recorded)		Miller 1961 ¹²	San Pedro River, between Benson and Fairbanks (UTM=3527624 N 572694 E)
1904-XX-XX	(not recorded)		Miller 1961	San Pedro River, between Benson and Fairbanks (UTM=3527624 N 572694 E)

Table E-5d. Turkey Creek.

DATE	COLLECTOR	COLLECTOR	SOURCE	LOCATION DESCRIPTION
(YYYY-MM-DD)		FIELD #		
1991-05-31	J.R. Simms		AGFD SCP	Turkey Creek, downstream of cliff dwelling (UTM=3638524 N 552642 E)
1991-10-04	AGFD FFC	FC4111	AGFD NFDB	Turkey Creek, 2 km above Aravaipa creek confluence, T6S R19E Sec. 30 SE4 NE4 (UTM=3638186 N 552617 E)
1995-03-13	J.R. Simms		AGFD NFDB	Turkey Creek, at Aravaipa Creek confluence (UTM=3640031 N 552010 E)

Table E-6. Salt River and Tributaries.

Table E-6a. Black River.

DATE	COLLECTOR	COLLECTOR	SOURCE	LOCATION DESCRIPTION
(YYYY-MM-DD)		FIELD #		
1937-06-XX	M.A. Gee		Gee 1938 ¹³	East Fork Black River, at Buffalo Crossing (UTM=3737000 N 652420 E)
1993-06-10	D.A. Hendrickson		AGFD SCP	Black River, on San Carlos Indian Reservation
1996-07-23	Bagley		AGFD SCP	Black River, about 1.6 km upstream of FR 25 (UTM=3730994 N 644018 E)
1997-06-11	P.C. Marsh		AGFD SCP	Black River, below Bear Creek (UTM=3732756 N 650428 E)
1997-06-12	P.C. Marsh		AGFD SCP	Black River, at FR 25 (UTM=3730368 N 643358 E)
2000-07-19	M. Lopez, AGFD		M. Lopez,	Black River, just upstream of confluence with Beaver Creek, T4N R28E Sec. 13
			Pers. Comm.	SW4 (UTM=3733807 N 652156 E)

Arizona Game and Fish Department

NGTR 186: Roundtail Chub Status Survey of the Lower Colorado River Basin

January 2002 Page 171

Table E-6b. Boneyard Creek.

DATE (YYYY-MM-DD)	COLLECTOR	COLLECTOR FIELD #	SOURCE	LOCATION DESCRIPTION
1937-06-XX	M.A. Gee		Gee 1938	Boneyard Creek

Table E-6c. Buzzard Roost Creek.

DATE (YYYY-MM-DD)	COLLECTOR	COLLECTOR FIELD #	SOURCE	LOCATION DESCRIPTION
1993-06-15	AGFD	RHB003	AGFD NFDB	Buzzard Roost Creek, site #2, T8N R18E (UTM=3763143 N 492932 E)

Table E-6d. Canyon Creek.

DATE	COLLECTOR	COLLECTOR	SOURCE	LOCATION DESCRIPTION
(YYYY-MM-DD)		FIELD #		
1987-05-30	AGFD	JEB566	AGFD NFDB	Canyon Creek, confluence with Salt and up 0.5 miles, T5N R16E Sec. 21 (UTM=3741399 N 531209 E)
1988-09-22	AGFD	DAH001	AGFD NFDB	Canyon Creek, crossing at Indian Road #12, upstream, T7N R15.5E Sec. 36 NE4 NE4 (UTM=3758052 N 527370 E)
1988-09-22	AGFD	KLY002	AGFD NFDB	Canyon Creek, site 2, T7N R15.5E Sec. 31 SE4 SW4 (UTM=3756800 N 529220 E)
1988-09-22	AGFD	KLY003	AGFD NFDB	Canyon Creek, site 3, T6N R16E Sec. 6 NE4 NW4 (UTM=3756281 N 529000 E)
1988-09-22	AGFD	KLY005	AGFD NFDB	Canyon Creek, site 5, T6N R15.5E Sec. 12 NE 4 NE 4 (UTM=3754712 N 528370 E)
1988-09-22	AGFD	KLY006	AGFD NFDB	Canyon Creek, site 6, T6N R16E SW4 SW4 (UTM=3753589 N 528629 E)
1988-09-23	AGFD	KLY001	AGFD NFDB	Canyon Creek, site 7, T6N R16E Sec. 18 SE4 NW4 (UTM=3752926 N 529220 E)

Table E-6e. Carrizo Creek.

DATE	COLLECTOR	COLLECTOR	SOURCE	LOCATION DESCRIPTION
(YYYY-MM-DD)		FIELD #		
1984-01-04	USFWS		Leon 1994 ¹⁴	Carrizo Creek, from Deer Springs to Hwy 60 bridge (UTM=3780929 N 549705
				E to 3760534 N 566482 E)
1985-XX-XX	B.L. Jensen		AGFD SCP	Carrizo Creek, no specific locale
1985-XX-XX	D.L. Propst		AGFD SCP	Carrizo Creek, no specific locale

DATE (YYYY-MM-DD)	COLLECTOR	COLLECTOR FIELD #	SOURCE	LOCATION DESCRIPTION
1985-XX-XX	D.L. Propst	TIELD #	AGFD SCP	Carrizo Creek, 2.6 miles above Corduroy Canyon (UTM=3764281 N 564317
1987-06-22	AGFD	WCL001	AGFD NFDB	E) Carrizo Creek, 1/2 mile above Hwy 60 bridge, T7N R19E (UTM=3761125 N 566243 E)
1987-06-22	AGFD	WCL002	AGFD NFDB	Carrizo Creek, 100m above Hwy 60 bridge, T7N R19E (UTM=3760787 N 566243 E)
1987-06-22	AGFD	WCL003	AGFD NFDB	Carrizo Creek, 2 miles above Carrizo, T7N R19E Sec. 11 (UTM=3763396 N 565073 E)
1987-06-23	AGFD	WCL003	AGFD NFDB	Carrizo Creek, R16 road crossing, T5N R19E Sec. 1 SW4 (UTM=3746059 N 565655 E)
1987-06-24	AGFD	WCL001	AGFD NFDB	Carrizo Creek, 1 mile below R16 road crossing, T5N R19E (UTM=3745196 N 565635 E)

Table E-6e (continued). Carrizo Creek.

Table E-6f. Cedar Creek.

DATE	COLLECTOR	COLLECTOR	SOURCE	LOCATION DESCRIPTION
(YYYY-MM-DD)		FIELD #		
1987-06-23	AGFD	WCL002	AGFD NFDB	Cedar Creek, road 18 crossing, T6N R20E Sec. 35 SW4 (UTM=3747536 N 537841 E)
1987-06-23	AGFD	WCL001	AGFD NFDB	Cedar Creek, road 14 crossing, T5N R20E Sec. 11 (UTM=3743473 N 570197 E)

Table E-6g. Cherry Creek.

DATE	COLLECTOR	COLLECTOR	SOURCE	LOCATION DESCRIPTION
(YYYY-MM-DD)		FIELD #		
1987-06-01	AGFD	JEB572	AGFD NFDB	Cherry Creek, 1.5 miles above Ellison's Ranch, T5N R15E Sec. 31
				(UTM=3740763 N 515169 E)
1988-08-23	AGFD	BEB001	AGFD NFDB	Cherry Creek, 1 mile above Ellison's Ranch, T5N R15E Sec. 5 (UTM=3741748
				N 514859 E)
1988-09-19	AGFD	KLY001	AGFD NFDB	Cherry Creek, about 1 mile above Ellison Ranch, T5N R15E Sec. 5
				(UTM=3740424 N 515118 E)

DATE (YYYY-MM-DD)	COLLECTOR	COLLECTOR FIELD #	SOURCE	LOCATION DESCRIPTION
1990-10-06	AGFD FFC	FC1511	AGFD NFDB	Cherry Creek, at Cold Springs Canyon, 1 mile above USGS gauge (UTM=3743747 N 513057 E)
1993-06-09	D.A. Hendrickson		AGFD SCP	Cherry Creek, no specific locale
1994-09-07	AGFD	AXC004	AGFD NFDB	Cherry Creek, above Horse Camp Canyon road, T6N R14E (UTM=3748087 N 511304 E)
1994-09-07	AGFD	AXC003	AGFD NFDB	Cherry Creek, At Horse Camp Canyon road, T6N R14E (UTM=3747810 N 511330 E)
1994-11-22	AGFD FFC	FC1412	AGFD NFDB	Cherry Creek, T6N R15E Sec. 30 SW4 (UTM=3742860 N 513390 E)
1995-10-28	AGFD FFC	FC1511	AGFD NFDB	Cherry Creek, T6N R15E Sec. 30 W2 (UTM=3743747 N 513057 E)
1995-10-28	AGFD FFC	FC1512	AGFD NFDB	Cherry Creek, T6N R15E Sec. 30 SW4 (UTM=3742860 N 513390 E)
1995-10-28	AGFD FFC	FC1514	AGFD NFDB	Cherry Creek, T7N R14E Sec. 3 (UTM=3758250 N 509890 E)
1998-11-17	AGFD	MDJ001	AGFD NFDB	Cherry Creek, at USGS gauge station #09497980 (UTM=3742860 N 513390 E)

Table E-6g (continued). Cherry Creek.

Table E-6h. Christopher Creek.

DATE (YYYY-MM-DD)	COLLECTOR	COLLECTOR FIELD #	SOURCE	LOCATION DESCRIPTION
1935-XX-XX	M.J. Madsen		Madsen 1935a ¹⁵	Christopher Creek, abundant throughout 7 mile stretch

Table E-6i. Coon Creek.

DATE (YYYY-MM-DD)	COLLECTOR	COLLECTOR FIELD #	SOURCE	LOCATION DESCRIPTION
1981-05-28	AGFD	JEB042	AGFD NFDB	Coon Creek, above Salt River (UTM=3725147 N 514627 E)

Table E-6j. Corduroy Creek.

DATE	COLLECTOR	COLLECTOR	SOURCE	LOCATION DESCRIPTION
(YYYY-MM-DD)		FIELD #		
1991-08-30	P.C. Marsh		AGFD SCP	Corduroy Creek, at road bridge to town of Carrizo (UTM=3762349 N 567083
				E)
1991-08-30	P.C. Marsh		AGFD SCP	Corduroy Creek, at canyon (lower) gauge station (UTM=3764348 N 570004 E)
1991-08-30	P.C. Marsh		AGFD SCP	Corduroy Creek, at US 60 bridge crossing (UTM=3763818 N 569639 E)

DATE (YYYY-MM-DD)	COLLECTOR	COLLECTOR FIELD #	SOURCE	LOCATION DESCRIPTION
1991-08-30	P.C. Marsh		AGFD SCP	Corduroy Creek, at FAIR road 51 (UTM=3766951 N 571194 E)
1991-08-30	P.C. Marsh		AGFD SCP	Corduroy Creek, at Hop Canyon Road Crossing (UTM=3770108 N 574454 E)
1991-08-30	P.C. Marsh		AGFD SCP	Corduroy Creek, at meadow (upper) gauge station (UTM=3774582 N 580031
				E)

Table E-6k. Gordon Creek.

DATE	COLLECTOR	COLLECTOR	SOURCE	LOCATION DESCRIPTION
(YYYY-MM-DD)		FIELD #		
1993-08-19	AGFD	AXC001	AGFD NFDB	Gordon Creek, no specific locale
1993-08-19	AGFD	AXC001	AGFD NFDB	Gordon Creek, lower, station 1 (Region 6 Site) (UTM=3785164 N 496545 E)
1993-08-19	AGFD	AXC002	AGFD NFDB	Gordon Creek, lower, station 1 (Region 6 Site) (UTM=3785164 N 496545 E)
1993-08-19	AGFD	AXC003	AGFD NFDB	Gordon Creek, lower, station 1 (Region 6 Site) (UTM=3785164 N 496545 E)

Table E-61. Gun Creek.

DATE	COLLECTOR	COLLECTOR	SOURCE	LOCATION DESCRIPTION
(YYYY-MM-DD)		FIELD #		
1993-07-08	AGFD	DAW002	AGFD NFDB	Gun Creek, station 4 (UTM=3759577 N 472904 E)
1993-07-08	AGFD	DAW003	AGFD NFDB	Gun Creek, station 5 (UTM=3759730 N 472981 E)
2000-08-17	M.E. & M.R.		AGFD SCP	Gun Creek, 0.5 miles above confluence (UTM=3759132 N 472671 E)
	Douglas			

Table E-6m. Haigler Creek.

DATE (YYYY-MM-DD)	COLLECTOR	COLLECTOR FIELD #	SOURCE	LOCATION DESCRIPTION
1935-XX-XX	M.J. Madsen		Madsen 1935a	Haigler Creek, abundant throughout 9 mile stretch
1993-05-06	AGFD	ALF001	AGFD NFDB	Haigler Creek, ca. 3/4 mile downstream of Marsh Creek confluence (UTM=3783562 N 496801 E)
1993-08-18	AGFD	AXC002	AGFD NFDB	Haigler Creek, no specific locale

Arizona Game and Fish Department

NGTR 186: Roundtail Chub Status Survey of the Lower Colorado River Basin

Table E-6n. Horton Creek.

DATE (YYYY-MM-DD)	COLLECTOR	COLLECTOR FIELD #	SOURCE	LOCATION DESCRIPTION
1935-XX-XX	M.J. Madsen		Madsen 1935a	Horton Creek, common throughout 3 mile stretch

Table E-60. Marsh Creek.

1		1		
DATE	COLLECTOR	COLLECTOR	SOURCE	LOCATION DESCRIPTION
(YYYY-MM-DD)		FIELD #		
1935-XX-XX	M.J. Madsen		Madsen 1935	Marsh Creek, abundant throughout 4 mile stretch
1992-06-10	AGFD	DAW002	AGFD NFDB	Unnamed drainage west of Marsh Creek (UTM=3780079 N 497594 E)
1993-05-05	AGFD	ALF001	AGFD NFDB	Marsh Creek, ca. 0.5-1.0 miles above Haigler Creek (UTM=3783255 N 495905
				E)

Table E-6p. Rock Creek.

DATE	COLLECTOR	COLLECTOR	SOURCE	LOCATION DESCRIPTION
(YYYY-MM-DD)		FIELD #		
1993-06-15	AGFD	RHB004	AGFD NFDB	Rock Creek, site #1(UTM=3764530 N 492563 E)
1993-06-15	AGFD	RHB002	AGFD NFDB	Rock Creek, site #3 (UTM=3764684 N 492691 E)
1993-06-15	AGFD	RHB001	AGFD NFDB	Rock Creek, site #4 (UTM=3766008 N 493205 E)
1993-06-16	AGFD	RHB002	AGFD NFDB	Rock Creek, site #5 (UTM=3766655 N 492949 E)
1993-07-06	AGFD	DAW001	AGFD NFDB	Rock Creek, station #1 (UTM=3759390 N 489608 E)
1993-07-06	AGFD	DAW002	AGFD NFDB	Rock Creek, station #2 (UTM=3761391 N 490380 E)

Table E-6q. Rye Creek.

DATE (YYYY-MM-DD)	COLLECTOR	COLLECTOR FIELD #	SOURCE	LOCATION DESCRIPTION
1995-09-26	AGFD	DAW001	AGFD NFDB	Rye Creek, ca. 0.5 miles from confluence with Tonto Creek (UTM=3776623 N 463693 E)

Table E-6r. Salome Creek.

DATE (YYYY-MM-DD)	COLLECTOR	COLLECTOR FIELD #	SOURCE	LOCATION DESCRIPTION
1979-06-30	AGFD		Cooper 1979 ¹⁶	Salome Creek, area below falls, 3 miles north of Roosevelt Lake (UTM=3733381 N 489198 E)
1997-06-30	B. Duncan and R. Carlson		Duncan 1997b ¹⁷	Salome Creek, at "the Jug", T4N R12E Sec. 15 (UTM=3736968 N 489316 E)

Table E-6s. Salt River (lower, below Roosevelt Dam).

DATE	COLLECTOR	COLLECTOR	SOURCE	LOCATION DESCRIPTION
(YYYY-MM-DD)		FIELD #		
1890-XX-XX	(not recorded)		Miller 1961	Salt River, near Tempe (UTM=3699860 N 411961 E)
1943-01-12	(not recorded)		Miller 1961	Salt River, near Tempe (UTM=3699860 N 411961 E)
1989-02-14	E.W. Bianchi		AGFD SCP	Salt River, below Saguaro Lake (UTM=3713362 N 443133 E)
1989-02-15	E.W. Bianchi		AGFD SCP	Salt River, below Saguaro Lake (UTM=3713362 N 443133 E)
1999-05-12	S. Bryan		AGFD	Salt River, at site #106 (UTM=3712280 N 439656 E)
			WMRS	
			Data ¹⁸	
1999-09-09	S. Bryan		AGFD	Salt River, at site #104 (UTM=3712203 N 443858 E)
			WMRS Data	
1999-09-09	S. Bryan		AGFD	Salt River, at site #107 (UTM=3708555 N 436716 E)
			WMRS Data	
1999-11-10	S. Bryan		AGFD	Salt River, at site #102 (UTM=3712539 N 446581 E)
			WMRS Data	
1999-11-10	S. Bryan		AGFD	Salt River, at site #103 (UTM=3712833 N 445503 E)
			WMRS Data	
1999-11-10	S. Bryan		AGFD	Salt River, at site #106 (UTM=3712280 N 439656 E)
			WMRS Data	
2000-02-15	S. Bryan		AGFD	Salt River, at site #104 (UTM=3712203 N 443858 E)
			WMRS Data	
2000-02-16	S. Bryan		AGFD	Salt River, at site #106 (UTM=3712280 N 439656 E)
			WMRS Data	
2000-02-17	S. Bryan		AGFD	Salt River, at site #105 (UTM=3713252 N 443568 E)
			WMRS Data	

DATE	COLLECTOR	COLLECTOR	SOURCE	LOCATION DESCRIPTION
(YYYY-MM-DD)		FIELD #		
1935-XX-XX	M.J. Madsen		Madsen	Salt River, abundant throughout 5 mile stretch from Roosevelt Dam upstream
			1935a	
1981-05-28	AGFD	JEB039	AGFD NFDB	Salt River, just above Redmond Flat (UTM=3723500 N 515800 E)
1981-05-28	AGFD	JEB041	AGFD NFDB	Salt River, Redmond Flat (UTM=3724900 N 515500 E)
1981-05-28	AGFD	JEB035	AGFD NFDB	Salt River, site I (UTM=3722443 N 518135 E)
1981-05-28	AGFD	JEB036	AGFD NFDB	Salt River, site II (UTM=3724940 N 515500 E)
1981-05-28	AGFD	JEB037	AGFD NFDB	Salt River, site III (UTM=3724940 N 515500 E)
1981-05-28	AGFD	JEB038	AGFD NFDB	Salt River, site IV (UTM=3724940 N 515500 E)
1981-05-28	AGFD	JEB040	AGFD NFDB	Salt River, upper end Redmond Flat (UTM=3724500 N 516100 E)
1981-05-29	AGFD	JEB045	AGFD NFDB	Salt River, about 3 miles below Redmond Flat (UTM=3721800 512600 E)
1981-05-29	AGFD	JEB046	AGFD NFDB	Salt River, about 4 miles below Redmond Flat (UTM=3721500 N 511200 E)
1981-05-29	AGFD	JEB043	AGFD NFDB	Salt River, at Redmond Flats (UTM=3724800 N 515000 E)
1983-08-16	AGFD	JEB158	AGFD NFDB	Salt River, ca. 1/2 mile below Horseshoe Bend (UTM=3723300 N 518100 E)
1983-08-16	AGFD	JEB157	AGFD NFDB	Salt River, ca. 1/2 mile below Horseshoe Bend (UTM=3723300 N 518100 E)
1983-08-16	AGFD	JEB156	AGFD NFDB	Salt River, ca. 1/4 mile below Horseshoe Bend (UTM=3722700 N 518000 E)
1983-08-23	AGFD	JEB170	AGFD NFDB	Salt River, Gleason Flat in canyon at Pete's Pond (UTM=3739300 N 531300 E)
1983-08-24	AGFD	JEB171	AGFD NFDB	Salt River, Gleason Flat (UTM=3738100 N 530300 E)
1983-08-24	AGFD	JEB172	AGFD NFDB	Salt River, Gleason Flat (below Mid-Braid) (UTM=3736600 N 529600 E)
1984-05-01	AGFD	JEB223	AGFD NFDB	Salt River, 300m below Cibecue Creek (UTM=3744000 N 540800 E)
1984-05-04	AGFD	JEB229	AGFD NFDB	Salt River, at Cherry Creek (UTM=3725600 N 518800 E)
1984-05-15	AGFD	JEB230	AGFD NFDB	Salt River, Horseshoe Bend (UTM=3722100 N 519300 E)
1984-05-16	AGFD	JEB232	AGFD NFDB	Salt River, 1.0 mile below Coon Creek (UTM=3733200 N 514100 E)
1985-XX-XX	D.L. Propst		AGFD SCP	Salt River, at Cibecue Creek confluence (UTM=3745462 N 541759 E)
1986-XX-XX	J.E. Brooks		AGFD SCP	Salt River, no specific locale
1986-05-09	AGFD	JEB001	AGFD NFDB	Salt River, lower Pete's Pond (UTM=3738800 N 530700 E)
1986-05-16	AGFD	JEB003	AGFD NFDB	Salt River, Chalk Creek to Goose Necks (UTM=3723800 N 514500 E)
1988-XX-XX	J.E. Brooks		AGFD NFDB	Salt River, Fort Apache Indian Reservation
1988-04-10	AGFD	DAH004	AGFD NFDB	Salt River, no specific locale
1988-04-10	AGFD	DAH003	AGFD NFDB	Salt River, below Canyon Creek to below Granite Rapid (UTM=3740900 N
				531800 E)
1988-05-11	AGFD	JEB666	AGFD NFDB	Salt River, 2.0 to 2.5 mile below Calf Creek (UTM=3735061 N 569718 E)

Table E-6t. Salt River (upper, above Roosevelt Dam).

DATE	COLLECTOR	COLLECTOR	SOURCE	LOCATION DESCRIPTION
(YYYY-MM-DD)		FIELD #		
1988-05-12	AGFD	JEB675	AGFD NFDB	Salt River, 0.6 mile below Alkalai Canyon to Big Bend to N.E. (UTM=3738988
				N 558245 E)
1988-05-12	AGFD	JEB676	AGFD NFDB	Salt River, 1.3 to 0.2 mile above K&M Mine road (UTM=3740984 N 557282
1000 07 10				
1988-05-12	AGFD	JEB670	AGFD NFDB	Salt River, above Popcorn Canyon to above Buzzard Hole (UTM=3736207 N 566340 E)
1988-05-12	AGFD	JEB672	AGFD NFDB	Salt River, Carrizo Creek and down 1.3 miles (UTM=3738338 N 562493 E)
1988-05-12	AGFD	JEB674	AGFD NFDB	Salt River, just above Alkalai Canyon to below 0.5 mile (UTM=3738752 N
				559893 E)
1989-07-23	AGFD	BXW001	AGFD NFDB	Salt River, above Hwy 60 bridge at Mine road (UTM=3739879 N 546592 E)
1989-07-27	AGFD	EEP008	AGFD NFDB	Salt River, 1st rapid below Granite Rapid (UTM=3739900 N 531900 E)
1989-10-26	AGFD	SDH005	AGFD NFDB	Salt River, at lower Pete's Pond (UTM=3738800 N 530700 E)
1993-06-03	AGFD	KLY003	AGFD NFDB	Salt River (UTM=3742300 N 535800 E)
1993-06-04	AGFD	KLY002	AGFD NFDB	Salt River (UTM=3741100 N 533900 E)
1993-06-04	AGFD	KLY004	AGFD NFDB	Salt River (UTM=3736700 N 529700 E)
1994-04-22	AGFD	RHB002	AGFD NFDB	Salt River, 0.5 miles below wakeup rapid (UTM=3722800 N 518900 E)
1996-04-02	AGFD	TEG001	AGFD NFDB	Salt River, upper Gleason Flat (UTM=3738100 N 530300 E)
1996-04-03	AGFD	KLY001	AGFD NFDB	Salt River, 1.5 miles below Black Rock (UTM=3732100 N 526500 E)
1997-04-21	AGFD	JEB004	AGFD NFDB	Salt River, 0.7 miles above to 0.3 miles below Canyon Creek (UTM=3740800 N
				531700 E)

Table E-6t (continued). Salt River (upper, above Roosevelt Dam).

Table E-6u. Sharp Creek.

DATE (YYYY-MM-DD)	COLLECTOR	COLLECTOR FIELD #	SOURCE	LOCATION DESCRIPTION
1935-XX-XX	M.J. Madsen		Madsen 1935a	Sharp Creek, very few throughout 2 mile stretch

Table E-6v. Spring Creek.

DATE	COLLECTOR	COLLECTOR	SOURCE	LOCATION DESCRIPTION
(YYYY-MM-DD)		FIELD #		
1935-XX-XX	M.J. Madsen		Madsen	Spring Creek, abundant throughout 9 mile stretch
			1935a	
1992-11-09	AGFD FFC	FC2560	AGFD NFDB	Spring Creek, upstream of Flying W Ranch (UTM=3772569 N 492441 E)
1992-11-10	AGFD FFC	FC2560	AGFD NFDB	Spring Creek, upstream of Flying W Ranch (UTM=3772446 N 492543 E)
1993-06-14	AGFD FFC	FC2560	AGFD NFDB	Spring Creek (UTM=3770998 N 492978 E)
1993-06-14	AGFD	RHB002	AGFD NFDB	Spring Creek, site #1 (UTM=3765606 N 496025 E)
1993-06-14	AGFD	RHB001	AGFD NFDB	Spring Creek, site #3 (UTM=3764682 N 495897 E)
1993-06-15	AGFD	RHB006	AGFD NFDB	Spring Creek, site #1a (UTM=3766161 N 496007 E)
1993-06-15	AGFD	RHB005	AGFD NFDB	Spring Creek, site #2 (UTM=3766161 N 495385 E)
1993-06-16	AGFD	RHB001	AGFD NFDB	Spring Creek, site #5 (UTM=3770721 N 493029 E)
1993-07-28	AGFD FFC	A C001	AGFD NFDB	Spring Creek (UTM=3773894 N 491904 E)
1993-07-29	AGFD FFC	A C001	AGFD NFDB	Spring Creek (UTM=3774726 N 491725 E)

Table E-6w. Tonto Creek.

DATE	COLLECTOR	COLLECTOR	SOURCE	LOCATION DESCRIPTION
(YYYY-MM-DD)		FIELD #		
1935-XX-XX	M.J. Madsen		Madsen	Tonto Creek, source to lower end, abundant throughout
			1935a	
1987-06-17	AGFD	WCL002	AGFD NFDB	Tonto Creek, above Gisela, end of FR 417 (UTM=3775898 N 476600 E)
1988-XX-XX	B.D. DeMarais		AGFD SCP	Tonto Creek, no specific locale
1988-10-12	AGFD	OFC251	AGFD NFDB	Tonto Creek, above Punkin Center, pool habitat (UTM=3749601 N 471796 E)
1991-08-29	AGFD	TNF009	AGFD NFDB	Tonto Creek (UTM=3759980 N 471981 E)
1991-08-29	AGFD	TNF010	AGFD NFDB	Tonto Creek (UTM=3760870 N 472882 E)
1991-08-29	AGFD	TNF011	AGFD NFDB	Tonto Creek (UTM=3763427 N 472915 E)
1992-05-12	AGFD	RHB001	AGFD NFDB	Tonto Creek (UTM=3786030 N 491198 E)
1992-05-12	W.C. Starnes		AGFD SCP	Tonto Creek, at Hellsgate (UTM=3786030 N 491172 E)
1995-10-24	AGFD	FC2510	AGFD NFDB	Tonto Creek, above Punkin Center (UTM=3751357 N 471725 E)

Table E-6x. White River.

DATE	COLLECTOR	COLLECTOR	SOURCE	LOCATION DESCRIPTION
(YYYY-MM-DD)		FIELD #		
1988-02-18	Western		USBIA	White River, station 3, T5N R22E Sec. 35 SW4 NW4 (UTM=3739169 N
	Technology and		1988 ¹⁹	592783 E)
	Engineering, Inc. (WESTECH)			
1988-02-18	WESTECH		USBIA 1988	White River (East Fork), station 6, T5N R22E Sec. 34 SE4 NE4 (UTM=3738681 N 591685 E)
1988-02-18	WESTECH		USBIA 1988	White River, station 8, T5N R22E Sec. 34 SE4 NE4 (UTM=3739014 N 592682 E)
1988-02-18	WESTECH		USBIA 1988	White River, station 13, T5N R22E Sec. 34 SW4 NE4 (UTM=3738824 N 592092 E)
1988-02-18	WESTECH		USBIA 1988	White River, station 15, T4.5N R22E Sec. 14 SW4 (UTM=3737264 N 590024 E)
1996-10-22	Tennessee		AGFD SCP	White River, White Mountain Apache Indian Reservation (UTM=3733783 N
	Aquarium			571786 E)

Table E-7. Verde River and Tributaries.

Table E-7a. Beaver Creek (Wet and Dry).

DATE	COLLECTOR	COLLECTOR	SOURCE	LOCATION DESCRIPTION
(YYYY-MM-DD)	COLLECTOR	FIELD #	BOOKEL	
1962-04-XX	AGFD	HMB001	AGFD NFDB	Beaver Creek, upper, springs to below Beaver Creek Ranger Station, T15N R6E (UTM=3836660 N 435040 E)
1988-XX-XX	P.J. Barrett		AGFD SCP	Wet Beaver Creek, no specific locale
1995-10-XX	W.C. Leibfried		AGFD SCP	Wet Beaver Creek, at Montezuma Castle National Monument (UTM=3834368 N 430608 E)
1995-10-14	G. Hardwick & L. Montgomery		W. Linn Montgomery, Pers. Comm.	Wet Beaver Creek, at Davis Hole on Montezuma Castle grounds (UTM=3829784 N 423216 E)
1998-07-07	AGFD		AGFD WMRS Data	Wet Beaver Creek, above falls, T15N R7E Sec. 14 SW4 (UTM=383800 N 446690 E)
1998-07-08	AGFD		AGFD WMRS Data	Wet Beaver Creek, below falls, T15N R7E Sec. 15 SW4 (UTM=3837760 N 444780 E)

Table E-7a (continued). Beaver Creek (Wet and Dry).

DATE (YYYY-MM-DD)	COLLECTOR	COLLECTOR FIELD #	SOURCE	LOCATION DESCRIPTION
1998-07-09	AGFD		AGFD WMRS Data	Wet Beaver Creek, below falls, T15N R7E Sec. 20 SE4 (UTM=3836620 N 442340 E)
1999-11-10	L. Montgomery		AGFD SCP	Beaver Creek, Montezuma Castle National Monument (UTM=3834199 N 431115 E)

Table E-7b. Deadman Creek.

DATE	COLLECTOR	COLLECTOR	SOURCE	LOCATION DESCRIPTION
(YYYY-MM-DD)		FIELD #		
1991-04-04	AGFD	TXL001	AGFD NFDB	Deadman Creek, in south fork just above confluence (UTM=3772534 N
				451009 E)

Table E-7c. East Verde River.

DATE	COLLECTOR	COLLECTOR	SOURCE	LOCATION DESCRIPTION
(YYYY-MM-DD)		FIELD #		
1935-XX-XX	M.J. Madsen		Madsen	Abundant throughout 25 mile stretch
			1935a	
1966-09-09	AGFD	REG001	AGFD NFDB	East Verde River, crossing below Cold Springs (UTM=3799920 N 473400 E)
1966-09-09	AGFD	REG002	AGFD NFDB	East Verde River, Flowing Springs (UTM=3796960 N 468760 E)
1970-05-05	AGFD	BAR001	AGFD NFDB	East Verde River, below Flowing Springs (UTM=3796960 N 468760 E)
1970-05-05	AGFD	BAR002	AGFD NFDB	East Verde River, below Hwy 87 for about 4 miles (UTM=3795160 N 467090
				E)
1979-09-19	AGFD	RWC001	AGFD NFDB	East Verde River, elev. 4570 ft (UTM=3796780 N 468531 E)
1987-XX-XX	E.W. Bianchi		AGFD SCP	East Verde River, no specific locale
1987-XX-XX	B.D. DeMarais		AGFD SCP	East Verde River, no specific locale
1988-10-15	AGFD FFC	OFC302	AGFD NFDB	East Verde River, upstream from Pine Creek, T10N R8E Sec. 12 NE4 SE 4
				(UTM=3786524 N 454891 E)
1989-10-21	AGFD FFC	OFC301	AGFD NFDB	East Verde River, below Doll Baby Ranch, T10N R9E Sec. 18 NW4 NW4
				(UTM=3786440 N 455270 E)
1991-11-03	AGFD FFC	FC3020	AGFD NFDB	East Verde River, above Baby Doll, 100m upstream of Pine Creek
				(UTM=3785950 N 455590 E)
1992-05-14	W.C. Starnes		AGFD SCP	East Verde River, at Crackerjack road (UTM=3794100 N 464796 E)

DATE	COLLECTOR	COLLECTOR	SOURCE	LOCATION DESCRIPTION
(YYYY-MM-DD)		FIELD #		
1992-05-14	AGFD	RHB001	AGFD NFDB	East Verde River, T10.5N R10E Sec. 19 NW4 (UTM=3794070 N 465830 E)
1992-XX-XX	AGFD	BJD001	AGFD NFDB	East Verde River, Mazatzal Wilderness Area, Pine Creek Confluence, T10N
				R8E Sec. 12 (UTM=3786524 N 454891 E)
1995-08-11	AGFD	BJD001	AGFD NFDB	East Verde River, Mazatzal Wilderness Area, T10N R8E (UTM=3786660 N
				454000 E)
1997-04-08	AGFD	JXW001	AGFD NFDB	East Verde River (UTM=3788485 N 460357 E)
1997-04-08	AGFD	JXW003	AGFD NFDB	East Verde River (UTM=3788122 N 459994 E)
1997-04-08	AGFD	BJD002	AGFD NFDB	East Verde River, 0.5 miles above American Gulch (UTM=3789614 N 461305
				E)
1997-04-08	AGFD	BJD001	AGFD NFDB	East Verde River, 1.5 miles below American Gulch (UTM=3788921 N 460506
				E)

Table E-7c (continued). East Verde River.

Table E-7d. Fossil Creek.

DATE	COLLECTOR	COLLECTOR	SOURCE	LOCATION DESCRIPTION
(YYYY-MM-DD)		FIELD #		
1935-XX-XX	M.J. Madsen		Madsen	Fossil Creek, common from spring to flume (0.75 miles)
			1935a	
1988-XX-XX	P.J. Barrett		AGFD SCP	Fossil Creek, no specific locale
1988-09-18	P.C. Marsh		AGFD SCP	Fossil Creek, no specific locale
1988-09-28	P.C. Marsh		AGFD SCP	Fossil Creek, no specific locale
1988-10-19	AGFD FFC	OFC321	AGFD NFDB	Fossil Creek, 50m above the Dam at Fossil Springs (UTM=3809018 N 447290
				E)
1989-10-21	AGFD FFC	FC3210	AGFD NFDB	Fossil Creek, above Dam at Fossil Springs (UTM=3808990 N 447130 E)
1989-11-XX	P.J. Barrett		AGFD SCP	Fossil Creek, at Fossil Springs (UTM=3809245 N 447318 E)
1989-11-10	AGFD FFC	FC3210	AGFD NFDB	Fossil Creek, above Dam (UTM=3806854 N 443321 E)
1990-09-18	AGFD FFC	FC3210	AGFD NFDB	Fossil Creek, above Dam at Fossil Springs (UTM=3809018 N 447290 E)
1991-08-09	J.A. Stefferud		AGFD SCP	Fossil Creek, below Irvin (UTM=3805000 N 439400 E)
1991-08-12	AGFD	TXC001	AGFD NFDB	Fossil Creek, lower reach (UTM=3796550 N 437891 E)
1991-08-14	AGFD	TXC001	AGFD NFDB	Fossil Creek, lower reach (UTM=3796550 N 437891 E)
1991-08-14	AGFD	TXC002	AGFD NFDB	Fossil Creek, upper reach (UTM=3807264 N 443630 E)
1991-08-15	AGFD	TXC001	AGFD NFDB	Fossil Creek, lower reach (UTM=3796550 N 437891 E)
1992-05-10	W.C. Starnes		AGFD SCP	Fossil Creek, at Fossil Springs (UTM=3808990 N 447130 E)

DATE	COLLECTOR	COLLECTOR	SOURCE	LOCATION DESCRIPTION
(YYYY-MM-DD)		FIELD #		
1992-05-10	AGFD	RHB002	AGFD NFDB	Fossil Spring (UTM=3808990 N 447130 E)
1992-05-11	AGFD	RHB001	AGFD NFDB	Fossil Spring (UTM=3796550 N 437891 E)
1994-07-19	AGFD	SXR003	AGFD NFDB	Fossil Creek, Region 2 station 3, 4.8 miles below Diversion Dam (and below
				Irving) (UTM=3806500 N 442720 E)
1994-07-19	AGFD	SXR004	AGFD NFDB	Fossil Creek, Region 2 station 4, 7.8 miles below Diversion Dam (and below
				Irving) (UTM=3805000 N 439400 E)
1994-07-19	AGFD	SXR001	AGFD NFDB	Fossil Creek, Region 2 station 1, 0.4 miles downstream Diversion Dam
				(UTM=3808780 N 447100 E)
1994-07-19	AGFD	SXR002	AGFD NFDB	Fossil Creek, Region 2 station 2, 3.6 miles downstream Diversion Dam
				(UTM=3807600 N 4443000 E)
1994-10-26	AGFD	JNY001	AGFD NFDB	Fossil Creek (UTM=3802166 N 439384 E)
1994-10-26	AGFD	JNY002	AGFD NFDB	Fossil Creek (UTM=3803120 N 439594 E)
1994-10-26	AGFD	JNY003	AGFD NFDB	Fossil Creek (UTM=3804814 N 439554 E)
1994-11-05	AGFD FFC	FC3205	AGFD NFDB	Fossil Creek (UTM=3805490 N 440430 E)
1995-07-XX	AGFD	SXR002	AGFD NFDB	Fossil Creek, Region 2 station 3, 4.8 miles below Diversion Dam (and below
				Irving) (UTM=3806500 N 442720 E)
1995-07-XX	AGFD	SXR001	AGFD NFDB	Fossil Creek, Region 2 station 1, 0.4 miles downstream Diversion Dam
				(UTM=3808780 N 447100 E)
1995-10-28	AGFD	FC3210	AGFD NFDB	Fossil Creek (UTM=3806854 N 443321 E)
1996-07-08	AGFD	RII001	AGFD NFDB	Fossil Creek, Region 2 station 4 (UTM=3803920 N 439540 E)
1996-07-09	AGFD	RII001	AGFD NFDB	Fossil Creek, Region 2 station 1 (UTM=3808760 N 446910 E)
1996-07-10	AGFD	RII002	AGFD NFDB	Fossil Creek, Region 2 alternate site 1 (UTM=3808745 N 447070 E)
1996-07-10	AGFD	RII003	AGFD NFDB	Fossil Creek, Region 2 alternate site 2 (UTM=3806490 N 442620 E)
1996-07-10	AGFD	RII006	AGFD NFDB	Fossil Creek, Region 2 alternate site 5 (UTM=3796550 N 437891 E)
1996-07-10	AGFD	RII001	AGFD NFDB	Fossil Creek, Region 2 station 3 (UTM=3805910 N 442140 E)
1996-10-19	AGFD	TRJ001	AGFD NFDB	Fossil Creek, from upstream side of FR 708 bridge to 200m upstream
				(UTM=3805900 N 442100 E)
1996-10-20	AGFD	TRJ001	AGFD NFDB	Fossil Creek, below large pool at base of landslide, campsite, 0.2 miles S FR
				502 (UTM=3804160 N 439520 E)
1997-07-07	AGFD	JXN001	AGFD NFDB	Fossil Creek, Region 2 station 4 (UTM=3803920 N 439540 E)
1997-07-08	AGFD	JXN001	AGFD NFDB	Fossil Creek, Region 2 station 1 (UTM=3808760 N 446910 E)
1997-07-08	AGFD	JXN002	AGFD NFDB	Fossil Creek, Region 2 station 2 (UTM=3807050 N 443800 E)

DATE	COLLECTOR	COLLECTOR	SOURCE	LOCATION DESCRIPTION
(YYYY-MM-DD)		FIELD #		
1997-07-09	AGFD	JXN002	AGFD NFDB	Fossil Creek, Region 2 alternate site 1 (UTM=3808745 N 447070 E)
1997-07-09	AGFD	JXN003	AGFD NFDB	Fossil Creek, Region 2 alternate site 2 (UTM=3806490 N 442620 E)
1997-07-09	AGFD	JXN001	AGFD NFDB	Fossil Creek, Region 2 station 3 (UTM=3805910 N 442140 E)
1998-09-26	T. Dowling		AGFD SCP	Fossil Creek, near Fossil Spring (UTM=3809049 N 447316 E)
1999-10-09	AGFD	TRJ001	AGFD NFDB	Fossil Creek, From upstream side of FR 708 bridge to 200m upstream (UTM=3805900 N 442100 E)
1999-10-10	AGFD	TRJ001	AGFD NFDB	Fossil Creek, below large pool at base of landslide, campsite, 0.2 miles S FR 502 (UTM=3804160 N 439520 E)
1999-10-12	AGFD	DAC001	AGFD NFDB	Fossil Creek, above Dam near Trail Crossing (UTM=3809500 N 447500 E)
1999-10-12	AGFD	DAC003	AGFD NFDB	Fossil Creek, pool below Diversion Dam (UTM=3808800 N 447150 E)
1999-10-12	AGFD	DAC002	AGFD NFDB	Fossil Creek, pool directly above Diversion Dam (UTM=3808850 N 447200 E)
1999-10-12	AGFD	MJB006	AGFD NFDB	Fossil Creek, pool directly downstream bridge to Irving Power Plant (UTM=3806500 N 442720 E)
1999-10-12	AGFD	MJB001	AGFD NFDB	Fossil Creek, travertine pool #1 just downstream Irving Power Plant (UTM=3806800 N 443300 E)
1999-10-12	AGFD	MJB002	AGFD NFDB	Fossil Creek, travertine pool #2 immediately upstream of road crossing below Irving (UTM=3806800 N 443300 E)
1999-10-12	AGFD	MJB003	AGFD NFDB	Fossil Creek, travertine pool #4 downstream access point before Irving (UTM=3806500 N 442720 E)
1999-10-12	AGFD	MJB004	AGFD NFDB	Fossil Creek, travertine pool #5 downstream access point before Irving (UTM=3806500 N 442720 E)
1999-10-12	AGFD	MJB005	AGFD NFDB	Fossil Creek, travertine pool #6 downstream access point before Irving (UTM=3806500 N 442720 E)
1999-10-13	AGFD	PEL001	AGFD NFDB	Fossil Creek, big pool directly downstream Irving Power Plant (UTM=3806800 N 443300 E)
1999-10-13	AGFD	MJB001	AGFD NFDB	Fossil Creek, downstream Irving Power Plant (UTM=3806032 N 442081 E)
1999-10-13	AGFD	DAC001	AGFD NFDB	Fossil Creek, Pool 300m downstream of Diversion Dam (UTM=3808780 N 447100 E)
1999-10-13	AGFD	DAC002	AGFD NFDB	Fossil Creek, Pool 500m downstream of Diversion Dam (UTM=3808780 N 447100 E)
1999-10-14	AGFD	PEL002	AGFD NFDB	Fossil Creek, travertine pool #3 downstream access point before Irving (UTM=3806500 N 442720 E)

Table E-7e. Oak Creek.

DATE	COLLECTOR	COLLECTOR	SOURCE	LOCATION DESCRIPTION
(YYYY-MM-DD)		FIELD #		
1986-XX-XX	W.L. Montgomery		AGFD SCP	Oak Creek, no specific locale
1997-10-19	W.L. Minckley		AGFD SCP	Oak Creek, by Page Springs fish hatchery (UTM=3847537 N 417640 E)
2001-05-31	C. Benedict		AGFD NFDB	Oak Creek, at Tlaquepaque, just downstream of Hwy 179 bridge
				(UTM=3857641 N 430328 E)
2001-05-31	C. Benedict		AGFD NFDB	Oak Creek, ca. 1 mile upstream of Hwy 179 bridge (UTM=3858948 N 431070
				E)

Table E-7f. Verde River.

DATE	COLLECTOR	COLLECTOR	SOURCE	LOCATION DESCRIPTION
(YYYY-MM-DD)		FIELD #		
1892-XX-XX	E.A. Mearns		Snyder 1915	Verde River, near Fort Verde (UTM=3825540 N 421661 E)
1985-XX-XX	C.O. Minckley		AGFD SCP	Verde River, at Perkinsville bridge (UTM=3862092 N 389899 E)
1985-XX-XX	B.D. DeMarais		AGFD SCP	Verde River, no specific locale
1985-09-02	P.C. Marsh		AGFD SCP	Verde River, at Perkinsville (UTM=3862466 N 391115 E)
1985-09-04	AGFD	JEB001	AGFD NFDB	Verde River, at Perkinsville bridge (UTM=3861895 N 389896 E)
1986-XX-XX	M.D. Jakle		AGFD SCP	Verde River, at FR 638 (UTM=3861088 N 374552 E)
1986-XX-XX	C.A. Karp		AGFD SCP	Verde River, upper, no specific locale
1986-XX-XX	P.C. Marsh		AGFD SCP	Verde River, at Perkinsville (UTM=3862663 N 391124 E)
1986-05-21	AGFD	DAH001	AGFD NFDB	Verde River, at FR 638 (UTM=3860890 N 374530 E)
1986-05-22	AGFD	DAH001	AGFD NFDB	Verde River, 1.9 miles below Hell Canyon confluence (UTM=3863230 N
				385160 E)
1986-06-23	AGFD	DAH001	AGFD NFDB	Verde River, above and below FR 638 (UTM=3860890 N 374530 E)
1987-06-10	AGFD	WCL005	AGFD NFDB	Verde River, 0.25 miles above TAPCO Plant (UTM=3850484 N 404679 E)
1987-06-10	AGFD	WCL002	AGFD NFDB	Verde River, adjacent to TAPCO Plant (UTM=3850364 N 404312 E)
1987-06-10	AGFD	WCL001	AGFD NFDB	Verde River, at Clarkdale Diversion (UTM=3849073 N 404054 E)
1987-07-07	AGFD	WCL028	AGFD NFDB	Verde River, above D. Alvarez Ranch (UTM=3858940 N 399190 E)
1987-07-08	AGFD	CDZ001	AGFD NFDB	Verde River, 0.5 miles below Perkinsville bridge (UTM=3862350 N 390580 E)
1987-07-08	AGFD	WCL029	AGFD NFDB	Verde River, upstream of Alvarez Ranch (UTM=3859140 N 398510 E)
1987-07-08	AGFD	CDZ002	AGFD NFDB	Verde River, 0.9 miles above Clarkdale Diversion Dam (UTM=3850040 N
				403080 E)

	lucu). Verue River			
DATE	COLLECTOR	COLLECTOR	SOURCE	LOCATION DESCRIPTION
(YYYY-MM-DD)		FIELD #		
1987-07-09	AGFD	WCL033	AGFD NFDB	Verde River, 0.5-1.0 miles below Perkinsville bridge (UTM=
				390580 E)
1987-07-09	AGFD	WCL032	AGFD NFDB	Verde River, 1 mile above Perkinsville bridge (UTM=38620
1987-08-06	AGFD	CDZ001	AGFD NFDB	Verde River, 0.9 miles above Clarkdale Diversion Dam (UT
				403080 E)
1987-08-18	AGFD	CDZ002	AGFD NFDB	Verde River, at Tuzigoot (UTM=3847551 N 404860 E)
1987-08-19	AGFD	CDZ002	AGFD NFDB	Verde River, at P-6 Ranch (UTM=3862350 N 390580 E)
1987-08-20	AGFD	CDZ001	AGFD NFDB	Verde River, at Beasley Flat (UTM=3815760 N 426660 E)
1987-10-15	AGFD	CDZ001	AGFD NFDB	Verde River, at Perkinsville bridge (UTM=3861860 N 3898
1987-10-15	AGFD	CDZ002	AGFD NFDB	Verde River, 0.5 miles below Perkinsville bridge (UTM=386
1987-12-02	AGFD	WCL001	AGFD NFDB	Verde River, below Clarkdale Diversion (UTM=3847780 N
1097 12 02	ACED	WCI 001	A CED MEDD	Varda Divar 15 miles below ED 628 (UTM-2860610 N 27

DATE	COLLECTOR	COLLECTOR	SOURCE	LOCATION DESCRIPTION
(YYYY-MM-DD)		FIELD #		
1987-07-09	AGFD	WCL033	AGFD NFDB	Verde River, 0.5-1.0 miles below Perkinsville bridge (UTM=3862350 N 390580 E)
1987-07-09	AGFD	WCL032	AGFD NFDB	Verde River, 1 mile above Perkinsville bridge (UTM=3862090 N 388520 E)
1987-08-06	AGFD	CDZ001	AGFD NFDB	Verde River, 0.9 miles above Clarkdale Diversion Dam (UTM=3850040 N 403080 E)
1987-08-18	AGFD	CDZ002	AGFD NFDB	Verde River, at Tuzigoot (UTM=3847551 N 404860 E)
1987-08-19	AGFD	CDZ002	AGFD NFDB	Verde River, at P-6 Ranch (UTM=3862350 N 390580 E)
1987-08-20	AGFD	CDZ001	AGFD NFDB	Verde River, at Beasley Flat (UTM=3815760 N 426660 E)
1987-10-15	AGFD	CDZ001	AGFD NFDB	Verde River, at Perkinsville bridge (UTM=3861860 N 389850 E)
1987-10-15	AGFD	CDZ002	AGFD NFDB	Verde River, 0.5 miles below Perkinsville bridge (UTM=3862350 N 390580 E)
1987-12-02	AGFD	WCL001	AGFD NFDB	Verde River, below Clarkdale Diversion (UTM=3847780 N 404640 E)
1987-12-03	AGFD	WCL001	AGFD NFDB	Verde River, 1.5 miles below FR 638 (UTM=3860610 N 376140 E)
1987-12-04	AGFD	WCL001	AGFD NFDB	Verde River, 0.25 miles below FR 638 to 1 mile above (UTM=3860870 N 374930 E)
1988-01-23	AGFD	CDZ001	AGFD NFDB	Verde River, 0.5 miles below Perkinsville bridge (UTM=3862350 N 390580 E)
1988-02-19	AGFD	CDZ002	AGFD NFDB	Verde River, at P-6 Ranch (UTM=3862350 N 390580 E)
1988-02-19	AGFD	CDZ001	AGFD NFDB	Verde River, at Perkinsville bridge (UTM=3861860 N 389850 E)
1988-05-18	M.D. Jakle		AGFD SCP	Verde River, at Beasley Flats (UTM=3815980 N 426210 E)
1988-05-25	AGFD	CDZ001	AGFD NFDB	Verde River, 0.5 miles below Perkinsville bridge (UTM=3862350 N 390580 E)
1988-06-06	AGFD	CDZ001	AGFD NFDB	Verde River, at Beasley Flat (UTM=3815760 N 426660 E)
1988-06-07	AGFD	CDZ001	AGFD NFDB	Verde River, 0.9 miles above Clarkdale Diversion Dam (UTM=3850040 N 403080 E)
1988-06-26	M.D. Jakle		AGFD SCP	Verde River, at FR 638 (UTM=3861088 N 374552 E)
1988-06-27	AGFD	CDZ002	AGFD NFDB	Verde River, at FR 638 (UTM=3860890 N 374530 E)
1988-06-28	M.D. Jakle		AGFD SCP	Verde River, at Perkinsville bridge (UTM=3862092 N 389899 E)
1988-07-29	AGFD	DAH001	AGFD NFDB	Verde River, 0.25 miles below Perkinsville road bridge (UTM=3862106 N 390254 E)
1988-07-30	AGFD	DAH001	AGFD NFDB	Verde River, 0.75 to 1 miles below Perkinsville bridge (UTM=3861456 N 393140 E)
1988-07-30	AGFD	DAH002	AGFD NFDB	Verde River, 2 miles below RR bridge below Perkinsville (UTM=3860717 N 393081 E)
1988-07-30	AGFD	DAH004	AGFD NFDB	Verde River, at RR tunnel (UTM=3860333 N 394320 E)

DATE	COLLECTOR	COLLECTOR	SOURCE	LOCATION DESCRIPTION
(YYYY-MM-DD)		FIELD #		
1988-07-31	AGFD	DAH001	AGFD NFDB	Verde River, approx. 0.37 miles above RR draw (UTM=3859120 N 398500 E)
1988-07-31	AGFD	DMP003	AGFD NFDB	Verde River, U.S. Mine, FR 492a (UTM=3863215 N 385216 E)
1988-10-08	AGFD	DAH001	AGFD NFDB	Verde River, Perkinsville bridge (UTM=3861803 N 389844 E)
1988-10-08	AGFD	DAH002	AGFD NFDB	Verde River, ca. 1 mile downstream from Perkinsville bridge (UTM=3862466 N 391071 E)
1988-10-08	AGFD	DAH003	AGFD NFDB	Verde River, < 0.1 miles above RR bridge (UTM=3861808 N 389832 E)
1988-10-09	AGFD	DAH002	AGFD NFDB	Verde River, 0.9 miles below RR tunnel (UTM=3860333 N 394270 E)
1988-10-09	AGFD	DAH001	AGFD NFDB	Verde River, 2.9 miles below RR bridge (UTM=3860163 N 392998 E)
1988-10-26	AGFD	DSK004	AGFD NFDB	Verde River, opposite Indian Ruins below gravel pit (UTM=3850472 N 402899 E)
1988-10-26	AGFD	DSK001	AGFD NFDB	Verde River, above TAPCO Power Plant (UTM=3850575 N 404724 E)
1988-10-26	AGFD	DSK002	AGFD NFDB	Verde River, opposite TAPCO Plant (UTM=3850432 N 404576 E)
1988-10-26	AGFD	DSK003	AGFD NFDB	Verde River, 0.4 miles below TAPCO campground (UTM=3850397 N 404144 E)
1989-01-12	AGFD	DAH002	AGFD NFDB	Verde River, 0.1 miles below Perkinsville bridge (UTM=3861955 N 389973 E)
1989-01-12	AGFD	DAH005	AGFD NFDB	Verde River, 0.9 miles below Perkinsville bridge (UTM=3862466 N 391045 E)
1989-01-13	AGFD	DAH001	AGFD NFDB	Verde River, 1.5 miles below Perkinsville bridge (UTM=3861872 N 391749 E)
1989-01-13	AGFD	DAH008	AGFD NFDB	Verde River, 0.1 miles above E entrance to RR tunnel (UTM=3860364 N 394321 E)
1989-01-13	AGFD	DAH007	AGFD NFDB	Verde River, 0.5 miles above W entrance to RR tunnel (UTM=3859735 N 394113 E)
1989-01-15	AGFD	DAH002	AGFD NFDB	Verde River, 1.2 miles above Sycamore Creek confluence (UTM=3858085 N 399704 E)
1989-01-14	AGFD	DAH002	AGFD NFDB	Verde River, above footbridge (UTM=3861268 N 396058 E)
1989-01-15	AGFD	DAH005	AGFD NFDB	Verde River, 1/2 mile above gauge station (below Sycamore Creek) (UTM=3856425 N 402226 E)
1989-01-15	AGFD	DAH004	AGFD NFDB	Verde River, 1/2 mile below Sycamore Creek confluence (UTM=3857506 N 401983 E)
1989-01-16	AGFD	DAH001	AGFD NFDB	Verde River, 1.8 miles below Sycamore Creek confluence (UTM=3856940 N 402650 E)
1989-01-16	AGFD	DAH003	AGFD NFDB	Verde River, 2.8 miles below Sycamore Creek confluence (UTM=3855770 N 403490 E)

	nued). Verde Rive		1	
DATE	COLLECTOR	COLLECTOR	SOURCE	LOCATION DESCRIPTION
(YYYY-MM-DD)		FIELD #		
1989-01-16	AGFD	DAH004	AGFD NFDB	Verde River, 3/4 mile below power line and rapid (UTM=3855120 N 403760 E)
1989-01-17	AGFD	DAH003	AGFD NFDB	Verde River, 0.7 miles above TAPCO campground (UTM=3851400 N 404580 E)
1989-01-17	AGFD	DAH001	AGFD NFDB	Verde River, 1.4 miles below Sob Canyon confluence (UTM=3851910 N 403680 E)
1989-01-17	AGFD	DAH004	AGFD NFDB	Verde River, near TAPCO campground (UTM=3850510 N 404680 E)
1989-02-14	AGFD	KLY002	AGFD NFDB	Verde River, 0.2 miles above Cottonwood Creek confluence (UTM=3814260 N 427880 E)
1989-02-19	E.W. Bianchi		AGFD SCP	Verde River, near West Clear Creek (UTM=3819583 N 423243 E)
1989-05-22	AGFD	TRJ002	AGFD NFDB	Verde River, 1.1 miles below Perkinsville bridge (UTM=3862247 N 391225 E)
1989-05-22	AGFD	TRJ001	AGFD NFDB	Verde River, 0.1 miles above Perkinsville bridge (UTM=3861864 N 389845 E)
1989-05-23	AGFD	BEB006	AGFD NFDB	Verde River, 0.1 miles above E entrance to RR tunnel (UTM=3860364 N 394321 E)
1989-05-23	AGFD	BEB007	AGFD NFDB	Verde River, 0.4 miles below RR tunnel (UTM=3859804 N 394771 E)
1989-05-23	AGFD	BEB008	AGFD NFDB	Verde River, 0.7 miles below RR tunnel (UTM=3859157 N 395256 E)
1989-05-23	AGFD	BEB003	AGFD NFDB	Verde River, 1.5 miles below RR bridge (UTM=3860733 N 393074 E)
1989-05-24	AGFD	BEB006	AGFD NFDB	Verde River, 0.2 miles below RR draw (UTM=3858860 N 399230 E)
1989-05-24	AGFD	BEB008	AGFD NFDB	Verde River, 0.2 miles below Sycamore Creek confluence (UTM=3857848 N 401657 E)
1989-05-24	AGFD	BEB001	AGFD NFDB	Verde River, 0.8 miles below footbridge (UTM=3860948 N 397120 E)
1989-05-24	AGFD	BEB003	AGFD NFDB	Verde River, 1.0 miles below footbridge (UTM=3860642 N 396914 E)
1989-05-24	AGFD	BEB007	AGFD NFDB	Verde River, 1.2 miles above Sycamore Creek confluence (UTM=3857991 N 399830 E)
1989-05-25	AGFD	BEB007	AGFD NFDB	Verde River, 0.1 miles above Sob Canyon confluence (UTM=3853955 N 402682 E)
1989-05-25	AGFD	BEB008	AGFD NFDB	Verde River, 0.4 miles below Sob Canyon confluence (UTM=3853366 N 402911 E)
1989-05-25	AGFD	BEB002	AGFD NFDB	Verde River, 1.5 miles below Sycamore Creek confluence (UTM=3856458 N 402023 E)
1989-05-25	AGFD	BEB004	AGFD NFDB	Verde River, 3.0 miles below Sycamore Creek confluence (UTM=3855087 N 403403 E)

DATE	COLLECTOR	COLLECTOR	SOURCE	LOCATION DESCRIPTION
(YYYY-MM-DD)		FIELD #		
1989-05-25	AGFD	BEB005	AGFD NFDB	Verde River, 4.0 miles below Sycamore Creek confluence (UTM=3854554 N
				404365 E)
1989-05-26	AGFD	BEB005	AGFD NFDB	Verde River, 0.7 miles above TAPCO (UTM=3851098 N 404863 E)
1989-05-26	AGFD	BEB004	AGFD NFDB	Verde River, 0.9 miles above TAPCO (UTM=3851379 N 404510 E)
1989-05-26	AGFD	BEB001	AGFD NFDB	Verde River, 1.0 mile below Sob Canyon confluence (UTM=3852409 N
				403374 E)
1989-05-26	AGFD	BEB003	AGFD NFDB	Verde River, 1.25 miles above TAPCO (UTM=3851383 N 404078 E)
1989-06-05	M.D. Jakle		AGFD SCP	Verde River, at FR 638 (UTM=3861088 N 374552 E)
1989-06-06	M.D. Jakle		AGFD SCP	Verde River, at Perkinsville bridge (UTM=3862092 N 389899 E)
1989-06-11	AGFD	TRJ005	AGFD NFDB	Verde River, 0.2 miles below Cottonwood Creek confluence (UTM=3813919 N 428212 E)
1989-06-12	AGFD	TRJ001	AGFD NFDB	Verde River, 0.5 miles below Chasm Creek confluence (UTM=3811092 N 427523 E)
1989-06-27	AGFD	DRV001	AGFD NFDB	Verde River, 0.1 miles below Houston Creek confluence (UTM=3795360 N 437120 E)
1989-09-05	AGFD	DAH001	AGFD NFDB	Verde River, pool above Perkinsville bridge (UTM=3861860 N 389850 E)
1989-09-05	AGFD	DAH002	AGFD NFDB	Verde River, 1.3 miles below Perkinsville bridge (UTM=3862080 N 391400 E)
1989-09-06	AGFD	DAH004	AGFD NFDB	Verde River, 1.2 miles below RR bridge below Perkinsville (UTM=3861000 N 393390 E)
1989-09-06	AGFD	DAH005	AGFD NFDB	Verde River, 1.8 miles below RR bridge below Perkinsville (UTM=3860490 N 392810 E)
1989-09-06	AGFD	DAH001	AGFD NFDB	Verde River, 100 m below RR bridge below Perkinsville (UTM=3861930 N 392010 E)
1989-09-06	AGFD	DAH006	AGFD NFDB	Verde River, at RR tunnel (UTM=3860100 N 394220 E)
1989-09-07	AGFD	DAH003	AGFD NFDB	Verde River, 1 mile above RR draw (UTM=3859230 N 397510 E)
1989-09-07	AGFD	DAH004	AGFD NFDB	Verde River, 1.5 miles above Sycamore Creek (UTM=3858110 N 399710 E)
1989-09-07	AGFD	DAH001	AGFD NFDB	Verde River, 2.1 miles below E entrance to RR tunnel (UTM=3861410 N 396370 E)
1989-09-07	AGFD	DAH002	AGFD NFDB	Verde River, 2.8 miles below E entrance to RR tunnel (UTM=3860780 N 397110 E)
1989-09-08	AGFD	DAH007	AGFD NFDB	Verde River, 0.7 miles above TAPCO (UTM=3851290 N 404810 E)
1989-09-08	AGFD	DAH001	AGFD NFDB	Verde River, 1.8 miles below Sycamore Creek (UTM=3856940 N 402650 E)

DATE	COLLECTOR	COLLECTOR	SOURCE	LOCATION DESCRIPTION
(YYYY-MM-DD)		FIELD #		
1989-09-08	AGFD	DAH004	AGFD NFDB	Verde River, 3.5 miles above TAPCO (UTM=3853920 N 403320 E)
1989-09-22	AGFD	DAH002	AGFD NFDB	Verde River, 0.3 miles below Beasley Flat (UTM=3814100 N 427270 E)
1989-09-22	AGFD	DAH004	AGFD NFDB	Verde River, 1.1 miles below Beasley Flat (UTM=3814200 N 427470 E)
1989-09-23	AGFD	DAH003	AGFD NFDB	Verde River, at and immediately below mouth of Chasm Creek (UTM=3811750 N 427490 E)
1989-09-23	AGFD	DAH006	AGFD NFDB	Verde River, 5.8 miles below Beasley Flat (UTM=3811110 N 428840 E)
1989-12-11	AGFD	BEB003	AGFD NFDB	Verde River, 0.3 miles below Granite Creek (UTM=3858830 N 369560 E)
1989-12-12	AGFD	DAH001	AGFD NFDB	Verde River, 0.4 miles below Granite Creek (UTM=3858850 N 369720 E)
1989-12-12	AGFD	DAH009	AGFD NFDB	Verde River, 0.5 miles below FR 638 (UTM=3861010 N 375270 E)
1989-12-12	AGFD	DAH002	AGFD NFDB	Verde River, 0.9 miles below Granite Creek (UTM=3859060 N 370380 E)
1989-12-12	AGFD	DAH003	AGFD NFDB	Verde River, 1.1 miles below Granite Creek (UTM=3859200 N 370700 E)
1989-12-12	AGFD	DAH007	AGFD NFDB	Verde River, 1.7 miles above FR 638 (UTM=3859940 N 372410 E)
1989-12-12	AGFD	DAH004	AGFD NFDB	Verde River, 1.7 miles below Granite Creek (UTM=3858800 N 371500 E)
1989-12-12	AGFD	DAH006	AGFD NFDB	Verde River, 2.6 miles above FR 638 (UTM=3859420 N 372190 E)
1989-12-13	AGFD	DRV006	AGFD NFDB	Verde River, 0.5 miles above Duff Spring (UTM=3860140 N 381410 E)
1989-12-13	AGFD	DRV004	AGFD NFDB	Verde River, 1.0 miles above Bull Basin Canyon confluence (UTM=3861730 N 378520 E)
1989-12-13	AGFD	DRV003	AGFD NFDB	Verde River, 1.5 miles above Bull Basin Canyon confluence (UTM=3862040 N 377890 E)
1989-12-14	AGFD	BEB003	AGFD NFDB	Verde River, 1.0 miles above power line crossing near Hell Point (UTM=3862280 N 381740 E)
1989-12-15	AGFD	DAH003	AGFD NFDB	Verde River, 0.4 miles above Perkinsville bridge (UTM=3861720 N 389190 E)
1989-12-15	AGFD	SDH001	AGFD NFDB	Verde River, 0.3 miles below Perkinsville bridge (UTM=3862170 N 390280 E)
1989-12-15	AGFD	SDH002	AGFD NFDB	Verde River, 1.2 miles below Perkinsville bridge (UTM=3862160 N 391320 E)
1989-12-16	AGFD	EEP001	AGFD NFDB	Verde River, 0.3 miles below RR bridge (UTM=3861930 N 392360 E)
1989-12-16	AGFD	EEP009	AGFD NFDB	Verde River, 1.1 miles below RR tunnel (UTM=3860510 N 395230 E)
1989-12-16	AGFD	EEP005	AGFD NFDB	Verde River, 2.75 miles below RR bridge (UTM=3859720 N 393920 E)
1989-12-17	AGFD	DRV005	AGFD NFDB	Verde River, 1.2 miles above RR draw (UTM=3859240 N 397270 E)
1989-12-17	AGFD	DRV006	AGFD NFDB	Verde River, Diversion (0.7 miles) above RR draw (UTM=3859240 N 398010 E)
1989-12-18	AGFD	BEB003	AGFD NFDB	Verde River, 1.7 miles below Sycamore Creek (below Perkinsville) (UTM=3856780 N 402420 E)

DATE	COLLECTOR	COLLECTOR	SOURCE	LOCATION DESCRIPTION
(YYYY-MM-DD)		FIELD #		
1989-12-18	AGFD	BEB005	AGFD NFDB	Verde River, 3.0 miles below Sycamore Creek (below Perkinsville) (UTM=3855400 N 403430 E)
1989-12-19	AGFD	SDH007	AGFD NFDB	Verde River, 0.8 miles above TAPCO (UTM=3851290 N 404810 E)
1989-12-19	AGFD	SDH005	AGFD NFDB	Verde River, 1.3 miles above TAPCO (UTM=3851370 N 404240 E)
1989-12-19	AGFD	SDH002	AGFD NFDB	Verde River, 3.0 miles above TAPCO (UTM=3853490 N 402870 E)
1990-01-08	AGFD	DRV002	AGFD NFDB	Verde River, 0.9 miles below Beasley (UTM=3813880 N 426700 E)
1990-03-08	AGFD	DRV005	AGFD NFDB	Verde River, 0.6 miles below confluence of Granite Creek (UTM=3858980 N 369990 E)
1990-03-08	AGFD	DRV007	AGFD NFDB	Verde River, 2.8 miles below confluence of Granite Creek (UTM=3859550 N 372550 E)
1990-03-09	AGFD	WAR008	AGFD NFDB	Verde River, 0.4 miles below FR road 638 (UTM=3861020 N 375130 E)
1990-03-09	AGFD	WAR006	AGFD NFDB	Verde River, 100 m above FR road 638 (UTM=3860920 N 374440 E)
1990-03-09	AGFD	WAR001	AGFD NFDB	Verde River, 3.2 miles below confluence of Granite Creek (UTM=3859860 N 372600 E)
1990-03-09	AGFD	WAR003	AGFD NFDB	Verde River, 4.2 miles below confluence of Granite Creek (UTM=3860800 N 373380 E)
1990-03-10	AGFD	SDH006	AGFD NFDB	Verde River, 0.4 miles below Bull Basin Canyon mouth (UTM=3860380 N 379990 E)
1990-03-10	AGFD	SDH004	AGFD NFDB	Verde River, 0.9 miles below gauge station above King Canyon Mouth (UTM=3861600 N 378600 E)
1990-03-11	AGFD	TEC001	AGFD NFDB	Verde River, 1.0 mile below Cliff Dwelling (UTM=3860490 N 382110 E)
1990-03-11	AGFD	TEC003	AGFD NFDB	Verde River, 1.5 miles above Hell Canyon confluence (UTM=3862790 N 381880 E)
1990-03-12	AGFD	DRV006	AGFD NFDB	Verde River, 0.4 miles above Perkinsville bridge (UTM=3861720 N 389190 E)
1990-03-19	AGFD	DRV003	AGFD NFDB	Verde River, 0.2 miles above Railroad bridge (UTM=3859790 N 394140 E)
1990-03-19	AGFD	DRV001	AGFD NFDB	Verde River, 0.5 miles below Perkinsville bridge (UTM=3862350 N 390580 E)
1990-03-20	AGFD	LJB004	AGFD NFDB	Verde River, 0.1 miles above upper end of RR tunnel (UTM=3859920 N 394220 E)
1990-03-20	AGFD	LJB003	AGFD NFDB	Verde River, 0.8 miles above upper end of RR tunnel (UTM=3860190 N 393520 E)
1990-03-20	AGFD	LJB005	AGFD NFDB	Verde River, 0.8 miles below end of RR tunnel (UTM=3859800 N 395070 E)
1990-03-20	AGFD	LJB001	AGFD NFDB	Verde River, 1.6 miles below RR bridge (UTM=3860610 N 392870 E)

DATE	COLLECTOR	COLLECTOR	SOURCE	LOCATION DESCRIPTION
(YYYY-MM-DD)		FIELD #		
1990-03-21	AGFD	SDH008	AGFD NFDB	Verde River, 0.5 miles below Sycamore Creek (UTM=3857590 N 401960 E)
1990-03-21	AGFD	SDH003	AGFD NFDB	Verde River, 3.0 miles below end of RR tunnel (UTM=3860780 N 397110 E)
1990-03-21	AGFD	SDH004	AGFD NFDB	Verde River, 3.5 miles below end of RR tunnel (UTM=3860720 N 397000 E)
1990-03-22	AGFD	TEC005	AGFD NFDB	Verde River, 0.6 miles above Sob Creek (UTM=3853920 N 403320 E)
1990-03-22	AGFD	TEC002	AGFD NFDB	Verde River, 1.5 miles below Sycamore Creek (UTM=3856640 N 402290 E)
1990-03-22	AGFD	TEC004	AGFD NFDB	Verde River, 4.0 miles below Sycamore Creek (UTM=3854530 N 404330 E)
1990-03-23	AGFD	DRV003	AGFD NFDB	Verde River, 0.9 miles above TAPCO power line (UTM=3851290 N 404810 E)
1990-03-23	AGFD	DRV002	AGFD NFDB	Verde River, 1.3 miles above TAPCO power line (UTM=3851400 N 404395 E)
1990-03-23	AGFD	DRV001	AGFD NFDB	Verde River, 1.4 miles above TAPCO power line (UTM=3851370 N 404240 E)
1990-07-18	AGFD	DRV005	AGFD NFDB	Verde River, 0.6 miles below Granite Creek (UTM=3858980 N 369990 E)
1990-07-18	AGFD	DRV007	AGFD NFDB	Verde River, 1.0 miles below Granite Creek confluence (UTM=3859260 N
				370460 E)
1990-07-18	AGFD	DRV008	AGFD NFDB	Verde River, 1.6 miles below Granite Creek confluence (UTM=3858750 N
				371290 E)
1990-07-18	AGFD	DRV009	AGFD NFDB	Verde River, 1.7 miles below Granite Creek confluence (UTM=3858800 N 371500 E)
1990-07-18	AGFD	DRV010	AGFD NFDB	Verde River, 2.8 miles below Granite Creek confluence (UTM=3859550 N
1990-07-18	AGID	DRV010	AGPD NPDB	372550 E)
1990-07-18	AGFD	DRV002	AGFD NFDB	Verde River, pool above Granite Creek (UTM=3858430 N 368830 E)
1990-07-19	AGFD	SDH007	AGFD NFDB	Verde River, 0.5 miles below F.S. Road 638 (UTM=3861010 N 375270 E)
1990-07-19	AGFD	SDH009	AGFD NFDB	Verde River, 0.9 miles above Bull Basin Canyon (UTM=3861600 N 378600 E)
1990-07-19	AGFD	SDH008	AGFD NFDB	Verde River, 2.5 miles above Bull Basin Canyon (UTM=3861790 N 376350 E)
1990-07-19	AGFD	SDH001	AGFD NFDB	Verde River, 3.0 miles below Granite Creek confluence (UTM=3859810 N
				372770 E)
1990-07-19	AGFD	SDH002	AGFD NFDB	Verde River, 3.2 miles below Granite Creek confluence (UTM=3859860 N
				372600 E)
1990-07-19	AGFD	SDH003	AGFD NFDB	Verde River, 3.3 miles below Granite Creek confluence (UTM=3859940 N
				372410 E)
1990-07-19	AGFD	SDH004	AGFD NFDB	Verde River, 4.1 miles below Granite Creek confluence (UTM=3860800 N
				373380 E)
1990-07-19	AGFD	SDH006	AGFD NFDB	Verde River, about 0.1 miles below pipeline (UTM=3860850 N 374750 E)
1990-07-19	AGFD	SDH005	AGFD NFDB	Verde River, just below pipeline (UTM=3860850 N 374640 E)

DATE	COLLECTOR	COLLECTOR	SOURCE	LOCATION DESCRIPTION
(YYYY-MM-DD)		FIELD #		
1990-07-20	AGFD	FJA003	AGFD NFDB	Verde River, 0.4 miles below Duff Springs (UTM=3860400 N 382180 E)
1990-07-20	AGFD	FJA002	AGFD NFDB	Verde River, 0.7 miles above Duff Springs (UTM=3859937 N 381230 E)
1990-07-20	AGFD	FJA004	AGFD NFDB	Verde River, 0.7 miles below Duff Springs (UTM=3860600 N 381900 E)
1990-07-20	AGFD	FJA001	AGFD NFDB	Verde River, 0.9 miles below Bull Basin Canyon (UTM=3860080 N 380470 E)
1990-07-20	AGFD	FJA007	AGFD NFDB	Verde River, 1.0 miles above Hell Canyon (UTM=3863590 N 382120 E)
1990-07-21	AGFD	TEC003	AGFD NFDB	Verde River, 1.4 miles above Wildcat Draw (UTM=3863080 N 386980 E)
1990-07-21	AGFD	TEC002	AGFD NFDB	Verde River, 1.8 miles below Hell Canyon (UTM=3863330 N 385050 E)
1990-07-22	AGFD	MRC001	AGFD NFDB	Verde River, 0.2 miles below Perkinsville bridge (UTM=3862080 N 390190 E)
1990-07-22	AGFD	MRC002	AGFD NFDB	Verde River, 0.3 miles below Perkinsville bridge (UTM=3862170 N 390280 E)
1990-07-22	AGFD	MRC005	AGFD NFDB	Verde River, 0.1 miles above RR bridge (UTM=3861790 N 391860 E)
1990-07-22	AGFD	MRC006	AGFD NFDB	Verde River, just below RR bridge (UTM=3861930 N 392010 E)
1990-07-23	AGFD	DRV001	AGFD NFDB	Verde River, 0.4 miles above start of RR tunnel (UTM=3859720 N 393920 E)
1990-07-23	AGFD	DRV002	AGFD NFDB	Verde River, just past end of RR tunnel (UTM=3860230 N 394460 E)
1990-07-24	AGFD	SDH004	AGFD NFDB	Verde River, 1.0 mile above Sob Canyon (UTM=3854160 N 404000 E)
1990-07-24	AGFD	SDH001	AGFD NFDB	Verde River, 1.1 miles above Railroad Draw (UTM=3859230 N 397400 E)
1990-07-24	AGFD	SDH002	AGFD NFDB	Verde River, around and into Sycamore Creek, below Perkinsville
				(UTM=3858220 N 401430 E)
1991-01-23	AGFD	SDH001	AGFD NFDB	Verde River, pool above Perkinsville bridge (UTM=3861850 N 389850 E)
1991-02-07	AGFD	SDH002	AGFD NFDB	Verde River, 1.1 miles below Granite Creek (UTM=3859200 N 370700 E)
1991-02-07	AGFD	SDH005	AGFD NFDB	Verde River, T17N R1W Sec. 40 (UTM=3859530 N 372230 E)
1991-02-07	AGFD	SDH007	AGFD NFDB	Verde River, 0.4 miles above Roper Tank Drainage (UTM=3860220 N 372760
				E)
1991-02-07	AGFD	SDH006	AGFD NFDB	Verde River, 0.6 miles above Roper Tank Drainage (UTM=3860220 N 372760
				E)
1991-02-08	AGFD	RJD004	AGFD NFDB	Verde River, 0.2 miles above Ball Basin (UTM=3860710 N 379300 E)
1991-02-08	AGFD	RJD001	AGFD NFDB	Verde River, 0.5 miles below FR 638 (UTM=3861010 N 375270 E)
1991-02-08	AGFD	RJD005	AGFD NFDB	Verde River, 0.8 miles below Ball Basin (UTM=3860200 N 380560 E)
1991-02-09	AGFD	MRC002	AGFD NFDB	Verde River, < 0.1 miles below Duff Spring (UTM=3860040 N 382310 E)
1991-02-09	AGFD	MRC004	AGFD NFDB	Verde River, 1.2 miles above Hell Canyon (UTM=3863180 N 381870 E)
1991-02-19	AGFD	JOP004	AGFD NFDB	Verde River, 0.3 miles above Orchard Draw (UTM=3862080 N 391400 E)
1991-02-19	AGFD	JOP001	AGFD NFDB	Verde River, pool above Perkinsville bridge (UTM=3861860 N 389850 E)
1991-02-21	AGFD	MRC002	AGFD NFDB	Verde River, 0.1 miles above Rafael Draw (UTM=3861120 N 395760 E)

DATE	COLLECTOR	COLLECTOR	SOURCE	LOCATION DESCRIPTION
(YYYY-MM-DD)		FIELD #		
1991-02-22	AGFD	RJD005	AGFD NFDB	Verde River, 0.3 miles above gauge station (UTM=3856640 N 402290 E)
1991-02-22	AGFD	RJD001	AGFD NFDB	Verde River, pool above boulder field at Railroad Draw (UTM=3858990 N
				399010 E)
1991-02-22	AGFD	RJD003	AGFD NFDB	Verde River, pool directly above confluence of Sycamore Creek
				(UTM=3858220 N 401430 E)
1991-02-22	AGFD	RJD006	AGFD NFDB	Verde River, pool/run below rapids at River Mile 106.4 (UTM=3855660 N
				403480 E)
1991-02-23	AGFD	SDH004	AGFD NFDB	Verde River, pool above diversion (UTM=3853040 N 403060 E)
1991-02-23	AGFD	SDH005	AGFD NFDB	Verde River, 1.4 miles above TAPCO bridge (UTM=3851371 N 404120 E)
1991-02-23	AGFD	SDH001	AGFD NFDB	Verde River, 1.6 miles above Sob Canyon (UTM=3854990 N 404150 E)
1991-05-21	AGFD	MRC001	AGFD NFDB	Verde River, below Beasley Flat (UTM=3814010 N 426530 E)
1992-03-25	AGFD	DKM001	AGFD NFDB	Verde River, River Mile 121.7 (UTM=3861860 N 389860 E)
1992-06-17	W.C. Starnes		AGFD SCP	Verde River, above Perkinsville (UTM=3862061 N 389924 E)
1992-06-17	AGFD	RHB002	AGFD NFDB	Verde River, just upstream of Perkinsville bridge (UTM=3861681 N 389514 E)
1992-06-18	W.C. Starnes		AGFD SCP	Verde River, at Sycamore Creek confluence above Clarkdale (UTM=3858326 N
				401358 E)
1992-06-18	AGFD	RHB001	AGFD NFDB	Verde River, ca. 0.2 miles above Sycamore Creek (UTM=3858290 N 401200
				E)
1992-06-19	W.C. Starnes		AGFD SCP	Verde River, near TAPCO (UTM=3850681 N 404681 E)
1992-06-19	AGFD	RHB001	AGFD NFDB	Verde River, at Clarkdale Diversion (UTM=3849100 N 404050 E)
1992-09-28	AGFD	EDC004	AGFD NFDB	Verde River, River Mile 124.7 to 121.6 (UTM=3863970 N 386990 E)
1992-10-05	AGFD	EDC001	AGFD NFDB	Verde River (UTM=3861940 N 389940 E)
1992-10-05	AGFD	EDC002	AGFD NFDB	Verde River, River Mile 120.9 (UTM=3862340 N 390578 E)
1992-10-05	AGFD	EDC003	AGFD NFDB	Verde River, River Mile 119.1 to 119.0 (UTM=3861520 N 393020 E)
1992-10-06	AGFD	EDC004	AGFD NFDB	Verde River (UTM=3860390 N 392793 E)
1992-10-06	AGFD	EDC005	AGFD NFDB	Verde River (UTM=3859640 N 394010 E)
1992-10-06	AGFD	EDC006	AGFD NFDB	Verde River, River Mile 115.85 (UTM=3860230 N 394460 E)
1992-10-06	AGFD	EDC008	AGFD NFDB	Verde River, River Mile 114.1 (UTM=3861400 N 396570 E)
1992-10-06	AGFD	EDC009	AGFD NFDB	Verde River (UTM=3860050 N 396695 E)
1992-10-07	AGFD	EDC011	AGFD NFDB	Verde River, pool between Alvarez Dam and Ranch (UTM=3858990 N 399010
				E)
1992-10-07	AGFD	EDC013	AGFD NFDB	Verde River, pool at Sycamore Creek confluence (UTM=3858220 N 401430 E)

DATE	COLLECTOR	COLLECTOR	SOURCE	LOCATION DESCRIPTION
(YYYY-MM-DD)	COLLECTOR	FIELD #	Soonel	
1992-10-07	AGFD	EDC014	AGFD NFDB	Verde River, pool at River Mile 108 (UTM=3856660 N 401980 E)
1992-10-07	AGFD	EDC015	AGFD NFDB	Verde River, River Mile 107.5 (UTM=3856780 N 402420 E)
1992-10-07	AGFD	EDC016	AGFD NFDB	Verde River, under power lines (UTM=3855870 N 403560 E)
1992-10-08	AGFD	EDC018	AGFD NFDB	Verde River, pool below trestle bridge (UTM=3853830 N 402630 E)
1992-11-07	W.L. Montgomery		AGFD SCP	Verde River, at Perkinsville bridge (UTM=3862092 N 389899 E)
1993-04-20	AGFD	DAW003	AGFD NFDB	Verde River, US Mines, Bear Siding (UTM=3863340 N 385065 E)
1993-04-20	AGFD	ALF002	AGFD NFDB	Verde River, 1.0 mile below RR bridge (UTM=3861362 N 393241 E)
1993-04-20	AGFD	ALF001	AGFD NFDB	Verde River, RR bridge (UTM=3861854 N 391938 E)
1993-04-21	AGFD	ALF001	AGFD NFDB	Verde River, RR tunnel (UTM=3860118 N 394267 E)
1993-07-26	P.C. Marsh		AGFD SCP	Verde River, at Perkinsville (UTM=3862663 N 391124 E)
1993-07-27	P.C. Marsh		AGFD SCP	Verde River, at FR 638 (UTM=3861088 N 374552 E)
1993-10-XX	J.N. Rinne		AGFD SCP	Verde River, 1 mile above I-17 bridge (UTM=3829837 N 419519 E)
1993-10-12	AGFD	DAW002	AGFD NFDB	Verde River, Burnt Corral Ranch (UTM=3858959 N 371765 E)
1993-10-12	AGFD	DAW001	AGFD NFDB	Verde River, Granite Creek confluence (UTM=3858593 N 369209 E)
1993-10-12	AGFD	KLY001	AGFD NFDB	Verde River, Perkinsville bridge (UTM=3861860 N 389850 E)
1993-10-13	AGFD	DBD001	AGFD NFDB	Verde River, Perkinsville bridge (UTM=3861874 N 389898 E)
1993-10-13	AGFD	DBD003	AGFD NFDB	Verde River, Hell Point (UTM=3864290 N 383098 E)
1993-10-13	AGFD	DBD002	AGFD NFDB	Verde River, 0.3 miles below Perkinsville bridge (UTM=3862167 N 390280 E)
1993-10-13	AGFD	BPD001	AGFD NFDB	Verde River, 0.7 miles below RR bridge (UTM=3861707 N 392712 E)
1993-10-13	AGFD	DAW001	AGFD NFDB	Verde River, RR bridge (UTM=3861854 N 391938 E)
1993-10-14	AGFD	DBD002	AGFD NFDB	Verde River, 0.5 miles below FR 638 crossing (UTM=3860799 N 375427 E)
1993-10-14	AGFD	DBD003	AGFD NFDB	Verde River, FR 638 Crossing (UTM=3860890 N 374599 E)
1993-10-15	AGFD	DBD001	AGFD NFDB	Verde River, RR draw (UTM=3858958 N 399078 E)
1993-10-15	AGFD	DBD002	AGFD NFDB	Verde River, Sycamore Canyon at confluence (UTM=3858127 N 401482 E)
1994-XX-XX	J.N. Rinne		AGFD SCP	Verde River, at Sycamore Creek (UTM=3858127 N 401482 E)
1994-01-04	AGFD	SBZ003	AGFD NFDB	Verde River, above Sycamore Creek confluence (UTM=3858340 N 400800 E)
1994-03-01	AGFD	SBZ003	AGFD NFDB	Verde River, above Sycamore Creek confluence (UTM=3858340 N 400800 E)
1994-03-01	AGFD	SBZ002	AGFD NFDB	Verde River, above Tuzigoot bridge (UTM=3847780 N 404640 E)
1994-04-13	AGFD	SBZ002	AGFD NFDB	Verde River, above Sycamore Creek confluence (UTM=3858340 N 400800 E)
1994-04-14	AGFD	SBZ001	AGFD NFDB	Verde River, above Sycamore Creek confluence (UTM=3858340 N 400800 E)
1994-04-29	J.N. Rinne		AGFD SCP	Verde River, at Bear Siding (UTM=3863340 N 385065 E)
1994-05-XX	J.N. Rinne		AGFD SCP	Verde River, at Duff Spring (UTM=3860217 N 382157 E)

DATE	COLLECTOR	COLLECTOR	SOURCE	LOCATION DESCRIPTION
(YYYY-MM-DD)		FIELD #		
1994-05-XX	J.N. Rinne		AGFD SCP	Verde River, at Burnt Ranch (UTM=3860436 N 372689 E)
1994-05-XX	J.N. Rinne		AGFD SCP	Verde River, at Perkinsville (UTM=3861863 N 389921 E)
1994-05-XX	J.N. Rinne		AGFD SCP	Verde River, FR 638 Crossing (UTM=3861925 N 389922 E)
1994-05-XX	J.N. Rinne		AGFD SCP	Verde River, Burnt Corral Ranch (UTM=3858959 N 371765 E)
1994-05-XX	J.N. Rinne		AGFD SCP	Verde River, US Mines Bear Siding (UTM=3863340 N 385065 E)
1994-05-XX	J.N. Rinne		AGFD SCP	Verde River, at Black Bridge (UTM=3861808 N 389832 E)
1994-05-XX	J.N. Rinne and J.		AGFD SCP	Verde River, at Sycamore Creek (UTM=3857923 N 401795 E)
	Stefferud			
1994-05-18	AGFD	RHB001	AGFD NFDB	Verde River, Houston Creek confluence (UTM=3793420 N 437000 E)
1994-05-23	AGFD	SBZ002	AGFD NFDB	Verde River, above Sycamore Creek confluence (UTM=3858340 N 400800 E)
1994-05-24	AGFD	SBZ001	AGFD NFDB	Verde River, above Sycamore Creek confluence (UTM=3858340 N 400800 E)
1994-06-02	AGFD	TAL001	AGFD NFDB	Verde River, Bear Siding (US Mines) (UTM=3863350 N 385050 E)
1994-07-18	AGFD	SBZ002	AGFD NFDB	Verde River, above Tuzigoot bridge (UTM=3847780 N 404640 E)
1994-08-25	AGFD	SBZ002	AGFD NFDB	Verde River, above Tuzigoot bridge (UTM=3847780 N 404640 E)
1994-09-20	AGFD	SBZ002	AGFD NFDB	Verde River, above Tuzigoot bridge (UTM=3847780 N 404640 E)
1994-09-28	AGFD	SBZ001	AGFD NFDB	Verde River, below TAPCO (UTM=3850570 N 404720 E)
1994-09-28	AGFD	SBZ002	AGFD NFDB	Verde River, above diversion dam (UTM=385000 N 403250 E)
1994-09-28	AGFD	SBZ003	AGFD NFDB	Verde River, 0.25 miles below diversion dam (UTM=3848700 N 404100 E)
1994-09-28	AGFD	SBZ004	AGFD NFDB	Verde River, Tuzigoot bridge (UTM=3847550 N 404860 E)
1994-10-XX	J.N. Rinne		AGFD SCP	Verde River, 1 mile above I-17 bridge (UTM=3829837 N 419519 E)
1994-10-03	AGFD	MAL001	AGFD NFDB	Verde River, 0.5 miles above FR 638 crossing (UTM=3860991 N 373966 E)
1994-10-04	AGFD	MAL001	AGFD NFDB	Verde River, Hell Point (UTM=3864446 N 383455 E)
1994-10-04	AGFD	MAL002	AGFD NFDB	Verde River, Verde Ranch gauge station (UTM=3861962 N 377356 E)
1994-10-05	AGFD	MAL001	AGFD NFDB	Verde River, Perkinsville bridge (UTM=3861863 N 389921 E)
1994-10-05	AGFD	MAL002	AGFD NFDB	Verde River, RR bridge (UTM=3861854 N 391938 E)
1994-10-06	AGFD	MAL001	AGFD NFDB	Verde River, RR draw (UTM=3858923 N 399154 E)
1994-10-06	AGFD	MAL002	AGFD NFDB	Verde River, Sycamore Creek confluence (UTM=3858127 N 401482 E)
1994-10-13	AGFD	KLY001	AGFD NFDB	Verde River, River Mile 121.7 (UTM=3861860 N 389850 E)
1994-10-19	AGFD	SBZ003	AGFD NFDB	Verde River, above Sycamore Creek confluence (UTM=3858340 N 400800 E)
1995-05-XX	AGFD	JAS004	AGFD NFDB	Verde River, FR 638 crossing (UTM=3861925 N 389922 E)
1995-05-XX	AGFD	JAS005	AGFD NFDB	Verde River, Burnt Corral Ranch (UTM=3858959 N 371765 E)
1995-05-XX	AGFD	JAS001	AGFD NFDB	Verde River, Perkinsville bridge (UTM=3861863 N 389921 E)

DATE	COLLECTOR	COLLECTOR	SOURCE	LOCATION DESCRIPTION
(YYYY-MM-DD)		FIELD #		
1995-05-XX	AGFD	JAS002	AGFD NFDB	Verde River, US Mines Bear Siding (UTM=3863340 N 385065 E)
1995-05-XX	AGFD	JAS003	AGFD NFDB	Verde River, Duff Spring (UTM=3860019 N 382154 E)
1995-05-XX	J.N. Rinne		AGFD SCP	Verde River, at Sycamore Creek (UTM=3857923 N 401795 E)
1995-05-05	AGFD	JAS001	AGFD NFDB	Verde River, RR bridge (UTM=3861854 N 391938 E)
1995-05-10	AGFD	JAS001	AGFD NFDB	Verde River, Sycamore Creek confluence (UTM=3858192 N 401474 E)
1995-10-10	AGFD	MAL001	AGFD NFDB	Verde River, RR draw (UTM=3858923 N 399154 E)
1995-10-10	AGFD	MAL002	AGFD NFDB	Verde River, Sycamore Creek confluence (UTM=3858192 N 401474 E)
1995-10-11	AGFD	MAL001	AGFD NFDB	Verde River, RR bridge (UTM=3861839 N 391952 E)
1995-10-11	AGFD	MAL002	AGFD NFDB	Verde River, Perkinsville bridge (UTM=3861863 N 389921 E)
1995-10-12	AGFD	MAL001	AGFD NFDB	Verde River, US Mines (UTM=3863340 N 385065 E)
1995-10-12	AGFD	MAL002	AGFD NFDB	Verde River, Hell Point (UTM=3864446 N 383455 E)
1995-10-13	AGFD	MAL001	AGFD NFDB	Verde River, FR 638 crossing (UTM=3860991 N 373966 E)
1995-10-13	AGFD	MAL002	AGFD NFDB	Verde River, Verde Ranch gauge station (UTM=3861962 N 377356 E)
1995-10-13	J.B. Gebler		AGFD SCP	Verde River, ca. 0.5 miles upstream of West Clear Creek confluence (UTM=3820149 N 423356 E)
1995-10-16	AGFD	SBZ001	AGFD NFDB	Verde River, between TAPCO and diversion dam (UTM=3850570 N 404720 E)
1995-10-16	AGFD	SBZ002	AGFD NFDB	Verde River, diversion dam to Tuzigoot bridge (UTM=3849100 N 404050 E)
1995-10-16	AGFD	SBZ003	AGFD NFDB	Verde River, Tuzigoot bridge to Deadhorse Ranch State Park (UTM=3847550 N 404860 E)
1995-11-17	AGFD FFC	FC2025	AGFD NFDB	Verde River, Deadhorse State Park (UTM=3845690 N 406680 E)
1995-11-19	AGFD	SBZ003	AGFD NFDB	Verde River, Tuzigoot bridge to Deadhorse Ranch State Park (UTM=3847550 N 404860 E)
1995-12-06	J.N. Rinne		AGFD SCP	Verde River, at RR bridge (UTM=3861854 N 391938 E)
1995-12-19	AGFD	SBZ003	AGFD NFDB	Verde River, Tuzigoot bridge To Deadhorse Ranch State Park (UTM=3847550 N 404860 E)
1996-02-14	AGFD	MAL001	AGFD NFDB	Verde River, at Perkinsville (UTM=3861874 N 389898 E)
1996-02-15	AGFD	MAL001	AGFD NFDB	Verde River, at Perkinsville (UTM=3861874 N 389898 E)
1996-04-XX	J.N. Rinne		AGFD SCP	Verde River, at Black Bridge (UTM=3861808 N 389832 E)
1996-04-XX	J.N. Rinne		AGFD SCP	Verde River, at Burnt Ranch (UTM=3860436 N 372689 E)
1996-04-XX	J.N. Rinne		AGFD SCP	Verde River, at Bear Siding (US Mines) (UTM=3863350 N 385050 E)
1996-04-XX	J.N. Rinne		AGFD SCP	Verde River, at Perkinsville (UTM=3862663 N 391124 E)

DATE COLLECTOR COLLECTOR SOURCE LOCATION DESCRIPTION (YYYY-MM-DD) FIELD # 1996-04-XX J.N. Rinne AGFD SCP Verde River, at FR 638 (UTM=3861088 N 374552 E) 1996-04-XX J.N. Rinne AGFD SCP Verde River, at Duff Spring (UTM=3860217 N 382157 E) Verde River, at Sycamore Creek confluence above Clarkdale (UTM=3858326 N 1996-04-XX AGFD SCP J.N. Rinne 401358 E) Verde River, at Perkinsville bridge (UTM=3862092 N 389899 E) 1996-04-23 AGFD SCP J.A. Stefferud 1996-04-26 AGFD SCP Verde River, at Sycamore Creek confluence above Clarkdale (UTM=3858326 N J.A. Stefferud 401358 E) AGFD SCP Verde River, at Burnt Ranch (UTM=3860436 N 372689 E) 1996-04-29 J.A. Stefferud 1006 06 00 TECOO A CED NEDD 407010 E) 1 1 1

1996-06-09	AGFD	TEG005	AGFD NFDB	Verde River, Childs to Sheep Bridge (UTM=3796100 N 437910 E)
1996-09-XX	J.N. Rinne		AGFD SCP	Verde River, at Burnt Ranch (UTM=3860436 N 372689 E)
1996-09-XX	J.N. Rinne		AGFD SCP	Verde River, at Sycamore Creek confluence above Clarkdale (UTM=3858326 N
				401358 E)
1997-XX-XX	J.N. Rinne		AGFD SCP	Verde River, at Burnt Ranch (UTM=3860436 N 372689 E)
1997-XX-XX	J.N. Rinne		AGFD SCP	Verde River, at Sycamore Creek (UTM=3858127 N 401482 E)
1997-05-XX	J.N. Rinne		AGFD SCP	Verde River, at FR 638 (UTM=3861088 N 374552 E)
1997-05-XX	J.N. Rinne		AGFD SCP	Verde River, at Duff Spring (UTM=3860217 N 382157 E)
1997-05-XX	J.N. Rinne		AGFD SCP	Verde River, at Burnt Ranch (UTM=3860436 N 372689 E)
1997-05-XX	J.N. Rinne		AGFD SCP	Verde River, at Black Bridge (UTM=3861808 N 389832 E)
1997-05-28	AGFD	JXW003	AGFD NFDB	Verde River, at Beasley Flat, River Mile 59, backwater, river right, mouth
				(UTM=3814130 N 426530 E)
1997-05-28	AGFD	JXW001	AGFD NFDB	Verde River, at Beasley Flat, River Mile 59.5 (UTM=3814860 N 426510 E)
1997-11-11	AGFD	TXL001	AGFD NFDB	Verde River, above intact and functional TAPCO diversion (UTM=3850570 N
				404720 E)
1997-12-16	AGFD	TXL001	AGFD NFDB	Verde River, above intact and functional TAPCO diversion (UTM=3850570 N
				404720 E)
1998-01-13	AGFD	TXL001	AGFD NFDB	Verde River, above TAPCO diversion (intact and functional part)
				(UTM=3850484 N 404679 E)
1998-02-19	AGFD	TXL001	AGFD NFDB	Verde River, above TAPCO diversion (intact and functional part)
				(UTM=3850484 N 404679 E)
1998-04-23	AGFD	TXL001	AGFD NFDB	Verde River, above TAPCO diversion (intact and functional part)
				(UTM=3850484 N 404679 E)
1998-04-27	J.N. Rinne		AGFD SCP	Verde River, at FR 638 (UTM=3861088 N 374552 E)

DATE	COLLECTOR	COLLECTOR	SOURCE	LOCATION DESCRIPTION
(YYYY-MM-DD)		FIELD #		
1998-04-27	J.N. Rinne		AGFD SCP	Verde River, at Burnt Ranch (UTM=3860436 N 372689 E)
1998-04-29	J.N. Rinne		AGFD SCP	Verde River, at Perkinsville (UTM=3861863 N 389921 E)
1998-04-29	J.N. Rinne		AGFD SCP	Verde River, at Bear Siding (UTM=3863340 N 385065 E)
1998-05-01	J.N. Rinne		AGFD SCP	Verde River, at Duff Spring (UTM=3860217 N 382157 E)
1998-05-06	J.N. Rinne		AGFD SCP	Verde River, at Black Bridge (UTM=3861808 N 389832 E)
1998-05-26	AGFD	TXL001	AGFD NFDB	Verde River, above TAPCO diversion (intact and functional part)
				(UTM=3850484 N 404679 E)
1998-05-27	AGFD	EXJ001	AGFD NFDB	Verde River, River Mile 32.0 – 31.3 (UTM=3790730 N 436510 E)
1998-08-05	AGFD	EXJ003	AGFD NFDB	Verde River, 0.75 miles below Riverside Campground (UTM=3740571 N
				439262 E)
1998-08-05	AGFD	EXJ006	AGFD NFDB	Verde River, 1.5 miles above Needle Rock (UTM=3738967 N 438852 E)
1998-08-06	AGFD	EXJ001	AGFD NFDB	Verde River, at Needle Rock (UTM=3737156 N 438617 E)
1998-08-06	AGFD	EXJ002	AGFD NFDB	Verde River, 0.5 miles above Box Bar Ranch (UTM=3734112 N 438790 E)
1998-08-06	AGFD	EXJ003	AGFD NFDB	Verde River, just below Box Bar Ranch (UTM=3732875 N 439276 E)
1998-09-19	W.L. Minckley		AGFD SCP	Verde River, at Perkinsville (UTM=3861863 N 389921 E)
	and P. Unmack			
1998-09-19	J.N. Rinne		AGFD SCP	Verde River, at Sycamore Creek (UTM=3857923 N 401795 E)
1999-01-20	S. Bryan		AGFD	Verde River, at Blue Point (UTM=3712539 N 446581 E)
			WMRS Data	
1999-01-22	S. Bryan		AGFD	Verde River, at Granite Reef (UTM=3708555 N 436716 E)
			WMRS Data	
1999-01-26	S. Bryan		AGFD	Verde River, at Rio Verde Estates (UTM=3731598 N 439479 E)
	~ ~		WMRS Data	
1999-02-08	S. Bryan		AGFD	Verde River, at Granite Reef (UTM=3708555 N 436716 E)
1000 01 07	<u> </u>		WMRS Data	
1999-04-05	S. Bryan		AGFD	Verde River, at Site #1 (UTM=3740658 N 439709 E)
1000 04 05	G D		WMRS Data	
1999-04-05	S. Bryan		AGFD	Verde River, at Site #2 (UTM=3740565 N 439281 E)
1000 04 07	C D		WMRS Data	
1999-04-06	S. Bryan		AGFD	Verde River, at Site #6 (UTM=3739584 N 438713 E)
			WMRS Data	

DATE (YYYY-MM-DD)	COLLECTOR	COLLECTOR FIELD #	SOURCE	LOCATION DESCRIPTION
(<u>1</u> <u></u>	S. Bryan	FIELD#	AGFD	Verde River, at Site #7 (UTM=3739189 N 438914 E)
1777 01 00	5. Di juli		WMRS Data	
1999-04-06	S. Bryan		AGFD	Verde River, at Site #8 (UTM=3738915 N 438690 E)
			WMRS Data	
1999-04-06	S. Bryan		AGFD	Verde River, at Site #9 (UTM=3738738 N 438606 E)
1999-04-06	S. Bryan		WMRS Data	Verde River, at Site #10 (UTM=3738811 N 438632 E)
1999-04-06	S. Bryan		AGFD WMRS Data	Verde River, at Site #10 ($U1M=3/38811$ in 438032 E)
1999-04-06	S. Bryan		AGFD	Verde River, at Site #11 (UTM=3738409 N 438708 E)
17777 01 00	5. Di juli		WMRS Data	
1999-04-06	S. Bryan		AGFD	Verde River, at Site #14 (UTM=3737712 N 439595 E)
			WMRS Data	
1999-04-07	S. Bryan		AGFD	Verde River, at Site #15 (UTM=3737267 N 438675 E)
1000 04 07	C D		WMRS Data	
1999-04-07	S. Bryan		AGFD WMRS Data	Verde River, at Site #16 (UTM=3737234 N 438641 E)
1999-04-07	S. Bryan		AGFD	Verde River, at Site #17 (UTM=3737019 N 438596 E)
1777 07 07	5. Diyun		WMRS Data	
1999-04-07	S. Bryan		AGFD	Verde River, at Site #20 (UTM=3733377 N 439434 E)
	-		WMRS Data	
1999-04-07	S. Bryan		AGFD	Verde River, at Site #21 (UTM=3732892 N 439571 E)
1000 01 00			WMRS Data	
1999-04-08	S. Bryan		AGFD WMRS Data	Verde River, at Site #25 (UTM=3729897 N 439643 E)
1999-04-08	S. Bryan		AGFD	Verde River, at Site #26 (UTM=3728690 N 438741 E)
1777-04-00	5. Dryan		WMRS Data	$\sqrt{100}$ ($\sqrt{100}$ ($\sqrt{100}$ $\sqrt{20}$) ($\sqrt{100}$ $\sqrt{100}$ ($\sqrt{100}$ $\sqrt{100}$ $\sqrt{100}$
1999-04-08	S. Bryan		AGFD	Verde River, at Site #27 (UTM=3728239 N 438487 E)
	5		WMRS Data	
1999-04-08	S. Bryan		AGFD	Verde River, at Site #28 (UTM=3726170 N 439237 E)
			WMRS Data	
1999-04-09	S. Bryan		AGFD	Verde River, at Site #41 (UTM=3715047 N 437637 E)
			WMRS Data	

DATE	COLLECTOR	COLLECTOR	SOURCE	LOCATION DESCRIPTION
(YYYY-MM-DD)		FIELD #		
1999-04-09	S. Bryan		AGFD	Verde River, at Site #42 (UTM=3714024 N 438124 E)
			WMRS Data	
1999-04-09	S. Bryan		AGFD	Verde River, at Site #43 (UTM=3713510 N 437959 E)
			WMRS Data	
1999-04-09	S. Bryan		AGFD	Verde River, at Site #44 (UTM=3713688 N 438060 E)
			WMRS Data	
1999-05-XX	J.N. Rinne		AGFD SCP	Verde River, at Sycamore Creek (UTM=3857923 N 401795 E)
1999-05-XX	J.N. Rinne		AGFD SCP	Verde River, at Burnt Ranch (UTM=3860436 N 372689 E)
1999-05-XX	J.N. Rinne		AGFD SCP	Verde River, at FR 638 (UTM=3861088 N 374552 E)
1999-05-XX	J.N. Rinne		AGFD SCP	Verde River, at Duff Spring (UTM=3860217 N 382157 E)
1999-05-XX	J.N. Rinne		AGFD SCP	Verde River, at Black Bridge (UTM=3861808 N 389832 E)
1999-09-13	S. Bryan		AGFD	Verde River, at Site #35 (UTM=3719281 N 437261 E)
			WMRS Data	
1999-09-13	S. Bryan		AGFD	Verde River, at Site #36 (UTM=3718556 N 437090 E)
			WMRS Data	
1999-09-13	S. Bryan		AGFD	Verde River, at Site #37 (UTM=3718121 N 437425 E)
			WMRS Data	
1999-09-13	S. Bryan		AGFD	Verde River, at Site #38 (UTM=3717625 N 437506 E)
			WMRS Data	
1999-09-13	S. Bryan		AGFD	Verde River, at Site #39 (UTM=3717376 N 437612 E)
			WMRS Data	
1999-09-13	S. Bryan		AGFD	Verde River, at Site #40 (UTM=3716941 N 437781 E)
			WMRS Data	
1999-09-14	S. Bryan		AGFD	Verde River, at Site #41 (UTM=3715047 N 437637 E)
			WMRS Data	
1999-09-14	S. Bryan		AGFD	Verde River, at Site #42 (UTM=3714024 N 438124 E)
			WMRS Data	
1999-09-14	S. Bryan		AGFD	Verde River, at Site #43 (UTM=3713510 N 437959 E)
			WMRS Data	
1999-09-15	S. Bryan		AGFD	Verde River, at Site #1 (UTM=3740658 N 439709 E)
			WMRS Data	

DATE	COLLECTOR	COLLECTOR	SOURCE	LOCATION DESCRIPTION
(YYYY-MM-DD)		FIELD #		
1999-09-15	S. Bryan		AGFD	Verde River, at Site #2 (UTM=3740565 N 439281 E)
			WMRS Data	
1999-09-15	S. Bryan		AGFD	Verde River, at Site #3 (UTM=3740797 N 438963 E)
			WMRS Data	
1999-09-15	S. Bryan		AGFD	Verde River, at Site #4 (UTM=3740530 N 438246 E)
			WMRS Data	
1999-09-15	S. Bryan		AGFD	Verde River, at Site #5 (UTM=3740145 N 438330 E)
			WMRS Data	
1999-09-15	S. Bryan		AGFD	Verde River, at Site #8 (UTM=3738915 N 438690 E)
	5		WMRS Data	
1999-09-15	S. Bryan		AGFD	Verde River, at Site #10 (UTM=3738811 N 438632 E)
	5		WMRS Data	
1999-09-15	S. Bryan		AGFD	Verde River, at Site #13 (UTM=3737234 N 438641 E)
			WMRS Data	
1999-09-15	S. Bryan		AGFD	Verde River, at Site #16 (UTM=3737234 N 438641 E)
	-		WMRS Data	
1999-09-15	S. Bryan		AGFD	Verde River, at Site #18 (UTM=3735300 N 437663 E)
	-		WMRS Data	
1999-09-16	S. Bryan		AGFD	Verde River, at Site #20 (UTM=3733377 N 439434 E)
			WMRS Data	
1999-09-16	S. Bryan		AGFD	Verde River, at Site #21 (UTM=3732892 N 439571 E)
			WMRS Data	
1999-09-16	S. Bryan		AGFD	Verde River, at Site #23 (UTM=3731598 N 439479 E)
	-		WMRS Data	
1999-09-16	S. Bryan		AGFD	Verde River, at Site #25 (UTM=3729897 N 439643 E)
			WMRS Data	
1999-09-16	S. Bryan		AGFD	Verde River, at Site #28 (UTM=3726170 N 439237 E)
			WMRS Data	
1999-09-16	S. Bryan		AGFD	Verde River, at Site #29 (UTM=3725590 N 439197 E)
			WMRS Data	
1999-09-16	S. Bryan		AGFD	Verde River, at Site #30 (UTM=3723125 N 437865 E)
			WMRS Data	

DATE	COLLECTOR	COLLECTOR	SOURCE	LOCATION DESCRIPTION
(YYYY-MM-DD)		FIELD #		
1999-09-16	S. Bryan		AGFD	Verde River, at Site #32 (UTM=3721879 N 438232 E)
			WMRS Data	
1999-09-16	S. Bryan		AGFD	Verde River, at Site #33 (UTM=3721350 N 438269 E)
			WMRS Data	
1999-09-16	S. Bryan		AGFD	Verde River, at Site #34 (UTM=3720669 N 438223 E)
			WMRS Data	
1999-09-16	S. Bryan		AGFD	Verde River, at Site #35 (UTM=3719281 N 437261 E)
			WMRS Data	
1999-10-06	J.N. Rinne		AGFD SCP	Verde River, at Burnt Ranch (UTM=3860436 N 372689 E)
1999-10-27	J.N. Rinne		AGFD SCP	Verde River, at FR 638 (UTM=3861088 N 374552 E)
1999-11-18	J.N. Rinne		AGFD SCP	Verde River, at Burnt Ranch (UTM=3860436 N 372689 E)
2000-XX-XX	J.N. Rinne		AGFD SCP	Verde River, at Burnt Ranch (UTM=3860436 N 372689 E)
2000-XX-XX	J.N. Rinne		AGFD SCP	Verde River, at Duff Spring (UTM=3860217 N 382157 E)
2000-XX-XX	J.N. Rinne		AGFD SCP	Verde River, at Bear Siding (UTM=3863340 N 385065 E)
2000-XX-XX	J.N. Rinne		AGFD SCP	Verde River, at Black Bridge (UTM=3861808 N 389832 E)
2000-02-22	S. Bryan		AGFD	Verde River, at Site #2 (UTM=3740565 N 439281 E)
	-		WMRS Data	
2000-02-22	S. Bryan		AGFD	Verde River, at Site #6 (UTM=3739584 N 438713 E)
			WMRS Data	
2000-02-22	S. Bryan		AGFD	Verde River, at Site #7 (UTM=3739189 N 438914 E)
			WMRS Data	
2000-02-22	S. Bryan		AGFD	Verde River, at Site #11 (UTM=3738409 N 438708 E)
	-		WMRS Data	
2000-02-22	S. Bryan		AGFD	Verde River, at Site #12 (UTM=3738188 N 439611 E)
	-		WMRS Data	
2000-02-22	S. Bryan		AGFD	Verde River, at Site #14 (UTM=3737712 N 439595 E)
	-		WMRS Data	
2000-02-23	S. Bryan		AGFD	Verde River, at Site #17 (UTM=3737019 N 438596 E)
	-		WMRS Data	
2000-02-23	S. Bryan		AGFD	Verde River, at Site #18 (UTM=3735300 N 437663 E)
			WMRS Data	

DATE (YYYY-MM-DD)	COLLECTOR	COLLECTOR FIELD #	SOURCE	LOCATION DESCRIPTION
2000-02-23	S. Bryan		AGFD WMRS Data	Verde River, at Site #19 (UTM=3734297 N 438668 E)
2000-02-23	S. Bryan		AGFD WMRS Data	Verde River, at Site #20 (UTM=3733377 N 439434 E)
2000-02-23	S. Bryan		AGFD WMRS Data	Verde River, at Site #21 (UTM=3732892 N 439571 E)
2000-02-23	S. Bryan		AGFD WMRS Data	Verde River, at Site #23 (UTM=3731598 N 439479 E)
2000-02-23	S. Bryan		AGFD WMRS Data	Verde River, at Site #25 (UTM=3729897 N 439643 E)
2000-02-23	S. Bryan		AGFD WMRS Data	Verde River, at Site #27 (UTM=3728239 N 438487 E)
2000-02-23	S. Bryan		AGFD WMRS Data	Verde River, at Site #29 (UTM=3725590 N 439197 E)
2000-02-24	S. Bryan		AGFD WMRS Data	Verde River, at Site #32 (UTM=3721879 N 438232 E)
2000-02-24	S. Bryan		AGFD WMRS Data	Verde River, at Site #34 (UTM=3720669 N 438223 E)
2000-02-24	S. Bryan		AGFD WMRS Data	Verde River, at Site #35 (UTM=3719281 N 437261 E)
2000-02-24	S. Bryan		AGFD WMRS Data	Verde River, at Site #39 (UTM=3717376 N 437612 E)
2000-02-25	S. Bryan		AGFD WMRS Data	Verde River, at Site #41 (UTM=3715047 N 437637 E)
2000-02-25	S. Bryan		AGFD WMRS Data	Verde River, at Site #42 (UTM=3714024 N 438124 E)
2000-02-25	S. Bryan		AGFD WMRS Data	Verde River, at Site #43 (UTM=3713510 N 437959 E)
2000-05-22	S. Bryan		AGFD WMRS Data	Verde River, at Site #1 (UTM=3740658 N 439709 E)
2000-05-22	S. Bryan		AGFD WMRS Data	Verde River, at Site #2 (UTM=3740565 N 439281 E)

DATE	COLLECTOR	COLLECTOR	SOURCE	LOCATION DESCRIPTION
(YYYY-MM-DD)		FIELD #		
2000-05-22	S. Bryan		AGFD	Verde River, at Site #6 (UTM=3739584 N 438713 E)
			WMRS Data	
2000-05-22	S. Bryan		AGFD	Verde River, at Site #7 (UTM=3739189 N 438914 E)
			WMRS Data	
2000-05-22	S. Bryan		AGFD	Verde River, at Site #9 (UTM=3738738 N 438606 E)
	5		WMRS Data	
2000-05-22	S. Bryan		AGFD	Verde River, at Site #10 (UTM=3738811 N 438632 E)
	5		WMRS Data	
2000-05-22	S. Bryan		AGFD	Verde River, at Site #11 (UTM=3738409 N 438708 E)
	5		WMRS Data	
2000-05-23	S. Bryan		AGFD	Verde River, at Site #12 (UTM=3738188 N 439611 E)
	j.		WMRS Data	
2000-05-23	S. Bryan		AGFD	Verde River, at Site #13 (UTM=3737234 N 438641 E)
	5		WMRS Data	
2000-05-23	S. Bryan		AGFD	Verde River, at Site #14 (UTM=3737712 N 439595 E)
	5		WMRS Data	
2000-05-23	S. Bryan		AGFD	Verde River, at Site #17 (UTM=3737019 N 438596 E)
	5		WMRS Data	
2000-05-23	S. Bryan		AGFD	Verde River, at Site #20 (UTM=3733377 N 439434 E)
	5		WMRS Data	
2000-05-23	S. Bryan		AGFD	Verde River, at Site #21 (UTM=3732892 N 439571 E)
	5		WMRS Data	
2000-05-23	S. Bryan		AGFD	Verde River, at Site #23 (UTM=3731598 N 439479 E)
	5		WMRS Data	
2000-05-24	S. Bryan		AGFD	Verde River, at Site #28 (UTM=3726170 N 439237 E)
	5		WMRS Data	
2000-05-24	S. Bryan		AGFD	Verde River, at Site #29 (UTM=3725590 N 439197 E)
	J		WMRS Data	,
2000-05-24	S. Bryan	ľ	AGFD	Verde River, at Site #30 (UTM=3723125 N 437865 E)
	·····		WMRS Data	
2000-05-24	S. Bryan		AGFD	Verde River, at Site #31 (UTM=3722170 N 438571 E)
	·····		WMRS Data	

DATE	COLLECTOR	COLLECTOR	SOURCE	LOCATION DESCRIPTION
(YYYY-MM-DD)	COLLECTOR	FIELD #	Source	
2000-05-24	S. Bryan		AGFD WMRS Data	Verde River, at Site #32 (UTM=3721879 N 438232 E)
2000-05-24	S. Bryan		AGFD WMRS Data	Verde River, at Site #33 (UTM=3721350 N 438269 E)
2000-05-24	S. Bryan		AGFD WMRS Data	Verde River, at Site #38 (UTM=3717625 N 437506 E)
2000-05-24	S. Bryan		AGFD WMRS Data	Verde River, at Site #42 (UTM=3714024 N 438124 E)
2000-05-24	S. Bryan		AGFD WMRS Data	Verde River, at Site #43 (UTM=3713510 N 437959 E)
2000-07-31	S. Bryan		AGFD WMRS Data	Verde River, at Site #1 (UTM=3740658 N 439709 E)
2000-07-31	S. Bryan		AGFD WMRS Data	Verde River, at Site #2 (UTM=3740565 N 439281 E)
2000-07-31	S. Bryan		AGFD WMRS Data	Verde River, at Site #4 (UTM=3740530 N 438246 E)
2000-07-31	S. Bryan		AGFD WMRS Data	Verde River, at Site #6 (UTM=3739584 N 438713 E)
2000-07-31	S. Bryan		AGFD WMRS Data	Verde River, at Site #7 (UTM=3739189 N 438914 E)
2000-07-31	S. Bryan		AGFD WMRS Data	Verde River, at Site #11 (UTM=3738409 N 438708 E)
2000-07-31	S. Bryan		AGFD WMRS Data	Verde River, at Site #12 (UTM=3738188 N 439611 E)
2000-07-31	S. Bryan		AGFD WMRS Data	Verde River, at Site #14 (UTM=3737712 N 439595 E)
2000-08-01	S. Bryan		AGFD WMRS Data	Verde River, at Site #20 (UTM=3733377 N 439434 E)
2000-08-01	S. Bryan		AGFD WMRS Data	Verde River, at Site #21 (UTM=3732892 N 439571 E)
2000-08-01	S. Bryan		AGFD WMRS Data	Verde River, at Site #28 (UTM=3726170 N 439237 E)

DATE	COLLECTOR	COLLECTOR	SOURCE	LOCATION DESCRIPTION
(YYYY-MM-DD)		FIELD #		
2000-08-01	S. Bryan		AGFD	Verde River, at Site #29 (UTM=3725590 N 439197 E)
			WMRS Data	
2000-08-01	S. Bryan		AGFD	Verde River, at Site #30 (UTM=3723125 N 437865 E)
			WMRS Data	
2000-08-02	S. Bryan		AGFD	Verde River, at Site #32 (UTM=3721879 N 438232 E)
			WMRS Data	
2000-08-02	S. Bryan		AGFD	Verde River, at Site #33 (UTM=3721350 N 438269 E)
			WMRS Data	
2000-08-02	S. Bryan		AGFD	Verde River, at Site #40 (UTM=3716941 N 437781 E)
			WMRS Data	
2000-08-02	S. Bryan		AGFD	Verde River, at Site #41 (UTM=3715047 N 437637 E)
			WMRS Data	
2000-08-02	S. Bryan		AGFD	Verde River, at Site #42 (UTM=3714024 N 438124 E)
			WMRS Data	
2000-08-02	S. Bryan		AGFD	Verde River, at Site #43 (UTM=3713510 N 437959 E)
			WMRS Data	
2001-04-20	J. Stefferud	JAS952	AGFD SCP	Verde River, at Burnt Ranch (UTM=3859845 N 372737 E)
2001-04-23	J. Stefferud	JAS953	AGFD SCP	Verde River, at FR 638 (UTM=3861041 N 374777 E)
2001-04-25	J. Stefferud	JAS955	AGFD SCP	Verde River, at Bear Siding (UTM=3863642 N 385381 E)
2001-04-27	J. Stefferud	JAS957	AGFD SCP	Verde River, at Sycamore Creek (UTM=3858308 N 401150 E)

Table E-7g. Webber Creek.

DATE	COLLECTOR	COLLECTOR	SOURCE	LOCATION DESCRIPTION
(YYYY-MM-DD)		FIELD #		
1979-11-20	AGFD	RWC001	AGFD NFDB	Webber Creek, elev. 4610 ft, 0.25 miles above East Verde River confluence
				(UTM=3797303 N 469505 E)
2000-09-14	B. Bagley		AGFD SCP	Webber Creek, at Webber Spring, T11N R10E Sec. 4 (UTM=3797903 N
				469215 E)

DATE	COLLECTOR	COLLECTOR	SOURCE	LOCATION DESCRIPTION
(YYYY-MM-DD)		FIELD #		
1988-XX-XX	B.D. DeMarais		AGFD SCP	West Clear Creek, no specific locale
1992-05-10	AGFD	RHB001	AGFD NFDB	West Clear Creek (UTM=3821840 N 436740 E)
1992-05-10	W.C. Starnes		AGFD SCP	West Clear Creek, at Bull Pen Ranch, gauge station (UTM=3822097 N 436378 E)
1995-10-11	J.B. Gebler		AGFD SCP	West Clear Creek, at Bull Pen Ranch, gauge station (UTM=3822097 N 436378 E)
1996-10-23	J.B. Gebler		AGFD SCP	West Clear Creek, reach A, USGS gauge station 9505800 (UTM=3821931 N 436386 E)
1996-10-30	J.B. Gebler		AGFD SCP	West Clear Creek, reach B, downstream of A (UTM=3822007 N 435473 E)
1996-11-05	J.B. Gebler		AGFD SCP	West Clear Creek, reach C, upstream of A (UTM=3821766 N 437467 E)
1998-05-27	AGFD		AGFD WMRS Data	West Clear Creek, downstream of Meadow Canyon (UTM=3824088 N 450887 E)
1998-05-28	AGFD		AGFD WMRS Data	West Clear Creek, above barrier falls near Indian Flat (UTM=3824584 N 445128 E)
1998-05-29	AGFD		AGFD WMRS Data	West Clear Creek, above Chalk Point Spring (UTM=3820205 N 441908 E)
1998-06-08	M. Brouder		AGFD WMRS Data	West Clear Creek, below Bullpen Campground, Station 2 (UTM=3822025 N 435236 E)
1998-09-01	M. Brouder		AGFD WMRS Data	West Clear Creek, below Bullpen Campground, Station 3 (UTM=3821660 N 434871 E)
1998-12-15	M. Brouder		AGFD WMRS Data	West Clear Creek, below Bullpen Campground, Station 4 (UTM=3821442 N 434506 E)
1999-03-02	M. Brouder		AGFD WMRS Data	West Clear Creek, below Bullpen Campground, Station 1 (UTM=3821952 N 435783 E)
1999-06-14	M. Brouder		AGFD WMRS Data	West Clear Creek, below Bullpen Campground, Station 2 (UTM=3822025 N 435236 E)
1999-09-13	M. Brouder		AGFD WMRS Data	West Clear Creek, below Bullpen Campground, Station 3 (UTM=3821660 N 434871 E)
1999-12-08	M. Brouder		AGFD WMRS Data	West Clear Creek, below Bullpen Campground, Station 4 (UTM=3821442 N 434506 E)
2000-09-26	B. Bagley		AGFD SCP	West Clear Creek, at campground, T13N R6E Sec. 18 (UTM=3822097 N 436378 E)

Table E-7i. Wet Bottom Creek.

DATE (YYYY-MM-DD)	COLLECTOR	COLLECTOR FIELD #	SOURCE	LOCATION DESCRIPTION
2001-10-31	B. Bagley		Marsh 2001 ²⁰	Wet Bottom Creek, 3 miles upstream from Verde River, T10N R7E Sec. 32 (UTM=3781201 N 438372) (4 specimens preserved and sent to ASU but not accessioned into the museum at the time of completion of this report)

Table E-8. Canals and Research Parks.

Table E-8a. Canals.

DATE (YYYY-MM-DD)	COLLECTOR	COLLECTOR FIELD #	SOURCE	LOCATION DESCRIPTION
1995-10-21	P.C. Marsh		AGFD SCP	SRP South Canal, below fish barrier (UTM=3705477 N 432466 E)
1995-11-25	P.C. Marsh		AGFD SCP	SRP Arizona Canal, between fish barrier and Indian Bend Wash (UTM=3710966 N 415971 E)
1996-10-26	P.C. Marsh		AGFD SCP	SRP South Canal
1997-01-18	P.C. Marsh		AGFD SCP	SRP Arizona Canal, below Granite Reef Dam (UTM=3708723 N 435250 E)
1997-10-25	P.C. Marsh		AGFD SCP	SRP South Canal, below Granite Reef Dam (UTM=3708322 N 435376 E)
1998-11-25	P.C. Marsh		AGFD SCP	SRP South Canal, 0-2.8 miles below Granite Reef Dam (UTM=3708723 N 435250 E)
2001-06-05	P.C. Marsh		Marsh 2001	SRP South Canal, no specific locale (1 specimen preserved and sent to ASU but not accessioned at the time of completion of this report)
2001-11-27	P.C. Marsh		Marsh 2001	SRP South Canal, at McDowell Road, T2N R6E Sec. 31 (UTM=3703308 N 428021 E)
2001-11-27	P.C. Marsh		Marsh 2001	SRP South Canal, at River Road Siphon, T2N R6E Sec. 27 (UTM=3705310 N 432400 E)

Table E-8b. ASU Research Park.

DATE (YYYY-MM-DD)	COLLECTOR	COLLECTOR FIELD #	SOURCE	LOCATION DESCRIPTION
1988-03-16	P.C. Marsh		AGFD SCP	ASU Research Park (UTM=3690008 N 416771 E)

Sources for Appendix E:

(1) - AGFD NFDB, Arizona Game and Fish Department (AGFD), Native

Fish Database

- (2) AGFD SCP, AGFD, Scientific Collection Permit Database
- (3) Kepner 1980, Literature Cited
- (4) Morgan et al. 1997, Literature Cited
- (5) AGFD Reg. 3 Data, unpublished data from AGFD Region 3, Kingman, Arizona
- (6) Young 1992, Literature Cited
- (7) Parish 1974, Literature Cited
- (8) NMGFD FFC, results from New Mexico Department of Game and Fish Fall Fish Count
- (9) Miller 1996, Literature Cited
- (10) Stefferud Field Notes, from 1998-10-22
- (11) Snyder 1915, see Literature Cited
- (12) Miller 1961, see Literature Cited
- (13) Gee 1938, see Literature Cited
- (14) Leon 1994, see Literature Cited
- (15) Madsen 1935a, see Literature Cited
- (16) Cooper 1979, see Literature Cited
- (17) Duncan 1997b, see Literature Cited
- (18) AGFD WMRS Data, unpublished data from AGFD Research Branch, Phoenix, Arizona
- (19) USBIA 1988, see Literature Cited
- (20) Marsh 2001, see Literature Cited

Appendix F. Other Materials Examined.

The following are references not specifically cited in text, but providing supplemental information on ecology, distribution, and natural history of *Gila robusta*, the drainages in which it has historically occurred, and information considered pertinent to the species.

- Anderson, R.M. 1978. The distribution and aspects of life history of *Meda fulgida* in New Mexico. M.S. Thesis. New Mexico State University, Las Cruces, New Mexico.
- Arizona Department of Water Resources. 1994. Statewide water planning, 1994. Arizona Department of Water Resources, Phoenix, Arizona.
- AGFD. 1993. Upper Verde River survey, April 1993. Arizona Game and Fish Department, Phoenix, Arizona.
- Bagley, B. 1996. Progress report: Black River and tributaries, Apache and Greenlee counties, fisheries survey, July 22 26, 1996. Arizona State University, Tempe, Arizona.
- Bagley, B. 1997. Progress report: Black River and tributaries, Nutrioso Creek and Luna Lake, Apache and Greenlee counties, fisheries survey, June 10 13, 1997. Arizona State University, Tempe, Arizona.
- Baird, S.F. and C. Girard. 1854. Description of new species of fish collected by Mr. John H. Clark, on the United States and Mexican Survey, under Lt. Col. Jas. Graham. Proceedings of the Academy of Natural Sciences of Philadelphia, 6:387-390.
- Bancroft, D.C., R. Clarkson, and R. Lipinski. 1980. Statewide fisheries investigations, survey of aquatic resources. Project F-7-R-22, Work Plan 1, Job 2. Arizona Game and Fish Department, Phoenix, Arizona.
- Barnes, W.C. 1988. Arizona Place Names. The University of Arizona Press. Tucson, Arizona.
- Barrett, P.J. 1992. Spatial habitat preference of smallmouth bass (*Micropterus dolomieu*), roundtail chub (*Gila robusta*), and razorback sucker (*Xyrauchen texanus*). Ph.D. dissertation. University of Arizona, Tucson, Arizona.
- Barrett, P.J., W.G. Kepner, J.E. Burton, and M.D. Jakle. 1985. Upper Verde River aquatic study. U.S. Fish and Wildlife Service, Phoenix, Arizona.
- Bestgen, K.R. 1986. Analysis of larval fish microhabitat point collections made in the Verde River, Arizona, Spring. 1986. Arizona Game and Fish Department, Phoenix, Arizona.

- Bettaso, R.H., D.B. Dorum, and K.L. Young. 1995. Results of the 1992-1994 Aravaipa Creek fish monitoring project. Arizona Game and Fish Department, Technical Report 73, Phoenix, Arizona.
- Bockting, K., T. Davidson, and J. Ward. 1997. West Fork of the Black River and Mineral Creek stream surveys. Final Report, Arizona Game and Fish Department Heritage Project 195017. Arizona Game and Fish Department, Phoenix, Arizona.
- Bonomo, T. 1996. Public involvement and consensus building in the Verde River watershed in central Arizona. Pp. 230-236. *in* Desired future conditions for Southwestern riparian ecosystems: Bringing interests and concerns together. Proceedings of symposium, September 18-22, 1995, Albuquerque, NM. D.W. Shaw and D.M. Finch, Tech. Coord.s. USDA Forest Service, Rocky Mountain Forest and Range Experiment Station, General Technical Report RM-GTR-272. Fort Collins, Colorado.
- Brock, J.H. 1987. I. Potential effects of partial water withdrawals from the Verde River on riparian vegetation. II. Structure of riparian habitats at selected sites along the Verde and East Verde Rivers of central Arizona. Final Report to U.S. Bureau of Reclamation.
- Brooks, J.E. 1986. Annual reintroduction and monitoring report for razorback sucker Xyrauchen texanus, in the Gila River basin, Arizona, 1985. U.S. Fish and Wildlife Service, Office of Endangered Species and Fishery Resources, Albuquerque, New Mexico.
- Brown, D.E., N.B. Carmony, and R.M. Turner. 1981. Drainage maps of Arizona showing perennial streams and some important wetlands. U.S. Geological Survey.
- Brown, D.E. and C.H. Lowe. 1974. A digitized computer-compatible classification for natural and potential vegetation in the Southwest with particular reference to Arizona. Journal Arizona Academy of Science. Vol. 9, Sup. 2.
- Burdick, B.D. 1995. Ichthyofaunal studies of the Gunnison River, Colorado, 1992-1994. Final report prepared for the Recovery Implementation Program for Endangered Fishes in the Upper Colorado River Basin. U.S. Fish and Wildlife Service, Colorado River Fishery Project, Grand Junction, Colorado.
- Conway, M. 1975. New Mexico's endangered fishes. New Mexico Wildlife 20(3): 18-23.
- Crispin, V.A. 1981. Stream rehabilitation of the West Fork, Deer Creek, Nevada. Bureau of Land Management, Elko, Nevada.

- DeMarais, B.D., T.E. Dowling, M.E. Douglas, W.L. Minckley, and P.C. Marsh. 1992. Origin of *Gila seminuda* (Teleostei: Cyprinidae) through introgressive hybridization: implications for evolution and conservation. Proceedings National Academy Science, USA, 89:2747-2751.
- DeMarais, B.D. and W.L. Minckley. 1992. Hybridization in native cyprinid fishes, *Gila ditaenia* and *Gila* sp., in northwestern Mexico. Copeia, 1992:697-703.
- Douglas, J.M. 1996. Upper Verde River instream flow assessment. USDA Forest Service: Southwestern Region, Prescott National Forest.
- Douglas, M.E., W.L. Minckley, and H.M. Tyus. 1989. Qualitative characters, identification of Colorado River chubs (Cyprinidae: genus *Gila*) and the "art of seeing well." Copeia, 1989(3):652-653.
- Douglas, M.E., R.R. Miller, and W.L. Minckley. 1998. Multivariate discrimination of Colorado Plateau *Gila* spp.: The "art of seeing well" revisited. Transactions of the American Fisheries Society, 127(2):163-173.
- Dowling, T.E., and B.D. DeMarais. 1993. Evolutionary significance of introgressive hybridization in cyprinid fishes. Nature, 362:444-446.
- Dudley, R.K. 1995. The effects of green sunfish on the distribution, abundance, and habitat use of Gila chub in Sabino Creek, Tucson, Arizona. M.S. thesis. University of Arizona, Tucson, Arizona.
- Duncan, B.J. 1995. Lower East Verde River angling survey, August 23 AGFD file report, Arizona Game and Fish Department Region VI, Mesa, Arizona.
- Dunsmoor, L. 1993. Laboratory studies of fathead minnow predation on catastomid larvae. Klamath tribes research report: KT-93-01. Natural Resources Department, The Klamath Tribes, Chiloquin, Oregon.
- Ecology Audits, Inc. 1979. Habitat study of roundtail chub (*Gila robusta grahami*), loach minnow (*Tiaroga cobitis*), Gila National Forest, Silver City, New Mexico. Ecology Audits, Inc., Dallas, Texas.
- Eddy, S. and J.C. Underhill. 1978. How to know the freshwater fishes. Third edition. W.C. Brown Co., Dubuque, Iowa.

- Environmental Defense Fund (EDF). 1989. Opportunities for riparian ecosystem preservation in the Verde River basin, Arizona. Paper presented by Deborah Moore, Staff Scientist, at the American Water Resources Association's Symposium on Headwaters Hydrology, June 26-30, 1989, Missoula, Montana.
- Fuller, P.L., L.G. Nico and J.D. Williams. 1999. Nonindigenous fishes introduced into inland waters of the United States. American Fisheries Society, Special Publication 27. Bethesda, Maryland.
- Hammon, R.L. 1981. Hybridization of three species of chub in a hatchery. The Progressive Fish Culturist, 43:140-141.
- Hendrickson, D.A. 1983. Distribution records of native and exotic fishes in Pacific drainages of northern Mexico. Arizona-Nevada Academy of Science, 18:33-38.
- Hendrickson, D.A. 1993. Evaluation of the razorback sucker (*Xyrauchen texanus*) and Colorado squawfish (*Ptychocheilus lucius*) reintroduction programs in central Arizona based on surveys of fish populations in the Salt and Verde rivers from 1986 to 1990. Nongame and Endangered Wildlife Program, Arizona Game and Fish Department, Phoenix, Arizona.
- Hendrickson, D.A. and W.L. Minckley. 1984. Cienegas-vanishing climax communities of the American Southwest. Desert Plants 6(3). Boyce Thompson Southwestern Arboretum, Superior, Arizona.
- Hepworth, D.K., and D.J. Duffield. 1987. Interactions between an exotic crayfish and stocked rainbow trout in Newcastle Reservoir, Utah. North American Journal of Fisheries Management 7:554-561.
- Hubbs, C.L. and K.F. Lagler. 1964. Fishes of the Great Lakes region (rev. ed.). Bulletin Cranbrook Institute Science, 26:1-213.
- Huntington, E.H. 1955. Fisheries survey of the Gila and Mimbres Rivers drainages. New Mexico Department of Game and Fish, Santa Fe, New Mexico.
- Jones, T.R., J.P. Collins, T.D. Kocher, and J.R. Mitton. 1988. Systematic status and distribution of *Ambystoma tigrinum stebbinsi* Lowe (Amphibia: Caudata). Copeia, 1988, 621-635.
- Joseph, T.W., J.A. Sinning, R.J. Behnke, and P.B. Holden. 1977. An evaluation of the status, life history, and habitat requirements of endangered and threatened fishes of the upper Colorado River system. Report No. FWS/OBS-77/62. Office of Biological Services, U.S. Fish and Wildlife Service, Washington, D.C.

- Kepner, W.G., M.D. Jakle, and F.M. Baucom. 1983. Middle Gila River Aquatic Study. U.S. Bureau of Land Management, Phoenix District Office, Phoenix, Arizona.
- Kruckenberg, J. 1968. Stream survey and renovation success of Wet Beaver Creek. Unpublished report. Department of Biology, Northern Arizona University, Flagstaff, Arizona.
- Krueper, D.J. 1996. Effects of livestock management on southwestern riparian ecosystems. pp. 281-301 in D.W. Shaw and D.M. Finch, technical coordinators. Desired future conditions for southwestern riparian ecosystems: bringing interests and concerns together. September 18-22, 1995; USDA Forest Service Guide General Technical Report RM-GTR-272. Fort Collins, Colorado. USDA Forest Service, Rocky Mountain Forest and Range Experiment Station. Albuquerque, New Mexico.
- Kynard, B.E. 1976. A study of pollution sources and their effect on the aquatic habitat of Eagle Creek watershed, Apache-Sitgreaves National Forest, Arizona. Final Report, Cooperative Agreement No. 16-514-CA, U. S. Forest Service, Rocky Mountain Forest and Range Experiment Station, Tempe, Arizona.
- LaBounty, J.F. and W.L. Minckley. 1972. Native Fishes of the Upper Gila River System, New Mexico. Symposium on Rare and Endangered Wildlife of the Southwestern United States. September 22-23, 1972. University of New Mexico, Albuquerque, New Mexico.
- Lee, D.S., C.R. Gilbert, C.H. Hocutt, R.E. Jenkins, D.E. McAllister, and J.R. Stauffer, Jr. (eds.). 1980 et seq. Atlas of North American freshwater fishes. North Carolina State Museum of Natural History, Raleigh, North Carolina.
- Liles, T.A. 1996. Movement and spatial inter-action of stocked rainbow trout with native fishes in the Verde River. Heritage IIPAM Project Number I93056. Arizona Game and Fish Department, Kingman, Arizona.
- Luchitta, I. 1984. Development of landscape in northwestern Arizona: the country of plateaus and canyons, pp.269-301 in Landscapes of Arizona, the geological story. T.L. Smiley, J.D. Nations, T.L. Péwé, J.P. Schafer, eds. University Press of America, Lanham, Maryland.
- Madsen, M.J. 1935b. A biological survey of streams and lakes of Apache and Crook National forests, Arizona. Department of Commerce, Bureau of Fisheries, Washington, D.C.
- Madsen, M.J. 1935c. A biological survey of streams and lakes of Coconino National Forest, Arizona. Department of Commerce, Bureau of Fisheries, Washington, D.C.

- Mangum, F.A. 1992. Aquatic ecosystem inventory macroinvertebrate analysis for Tonto National Forest 1990-1991. Annual Progress Report. Aquatic Ecosystem Analysis Laboratory, Brigham Young University, Provo, Utah.
- Marsh, P.C., 1985. Effects of incubation temperature on survival of embryos of native Colorado River fishes. The Southwestern Naturalist, 30(1):129-140.
- Marsh, P.C. 1991. Scientific Collecting Permit Report. Arizona Game and Fish Department, Nongame and Endangered Wildlife Program, Phoenix, Arizona.
- Marsh, P.C. and W.L. Minckley. 1982. Fishes of the Phoenix metropolitan area in central Arizona. North American Journal of Fisheries Management, 4:395-402.
- McDonald, D.B. and P.A. Dotson. 1960. Fishery investigations of the Glen Canyon and Flaming Gorge impoundment areas. Utah State Department Fish and Game, Information Bulletin, 60-3.
- McKee, E.D., R.F. Wilson, W.J. Breed, and C.S. Breed (eds.). 1967. Evolution of the Colorado River in Arizona. Bulletin Museum of Northern Arizona, 44:1-67.
- Meek, S.E. 1904. The fresh-water fishes of Mexico north of the Isthmus of Tehuantepec. Publication of the Field Columbian Museum, Zoological Series, Vol. 5, Chicago, Illinois.
- Miller, R.R. 1955. Fish remains from archaeological sites in the lower Colorado River basin, Arizona. Pap. Michigan Acad. Sci., Arts, Lett., 40:125-136.
- Miller, R.R. 1976. An evaluation of Seth E. Meek's contributions to Mexican ichthyology. Fieldiana Zoology, 69:1-31.
- Minckley, W.L. 1972. Icthyofauna of the Orme, Buttes, Charleston, and Hooker Reservoir sites, Arizona-New Mexico. Arizona State University, Tempe, Arizona. 42 pp.
- Minckley, W.L. 1981. Ecological studies of Aravaipa Creek, central Arizona, relative to past, present, and future uses. Bureau of Land Management. Safford, Arizona. 362 pp.
- Minckley, W.L. 1983. Status of the razorback sucker, *Xyrauchen texanus* (Abbott), in the lower Colorado River basin. Southwestern Naturalist 28:165-187.
- Minckley, W.L. 1993. A review of fishes of the Coconino National Forest Region, Arizona. Department of Zoology, Arizona State University final report to Coconino National Forest, Flagstaff, Arizona.

- Minckley, W.L. and N.T. Alger. 1968. Fish remains from an archaeological site along the Verde River, Yavapai County, Arizona. Plateau, 40:91-97.
- Minckley, W.L. and D.E. Brown. 1982. Wetlands. Pp. 222-277 in D.E. Brown, editor. Biotic communities of the American southwest, United States and Mexico. Desert Plants 4 (Special issue), University of Arizona. Tucson, Arizona.\
- Minckley, W.L. and M.R. Sommerfeld. 1979. Resource inventory of the Gila River complex, eastern Arizona. Final Report to BLM, Safford District, Contract No. YA-512-CT6-216, Safford, Arizona.
- Montgomery, J.M. 1985. Wildlife and fisheries studies, upper Gila water supply project, Part 2: Fisheries. Final Report, to U.S. Bureau of Reclamation, Contract No. 3-CS-30-00280, Boulder City, Nevada.
- Mpoame, M. and J.N. Rinne. 1983. Parasites of some fishes native to Arizona and New Mexico. The Southwestern Naturalist, 28(4):399-405.
- Navajo Fish and Wildlife Department (NFWD). 1993. Endangered species list for the Navajo Nation. Navajo Fish and Wildlife Department, Window Rock, Arizona.
- New Mexico Department of Game and Fish. 1988. Handbook of Species Endangered in New Mexico. Santa Fe, New Mexico.
- Novy, J. and M. Lopez. 1991a. West Fork of Black River fish management report, 1989-1990. Statewide fisheries investigations survey of aquatic resources, federal aid project F-7-M-33. Arizona Game and Fish Department, Phoenix, Arizona.
- Novy, J. and M. Lopez. 1991b. East Fork of Black River Fish Management Report, 1988-1990. Statewide fisheries investigations survey of aquatic resources, federal aid project F-7-M-33. Arizona Game and Fish Department, Phoenix, Arizona.
- Ohmart, R.D. 1982. Past and present biotic communities of the lower Colorado River mainstem and selected tributaries. Volume I-V. The Salt, Verde, Aqua Fria, and Bill Williams rivers. U.S. Bureau of Reclamation, Contract No. 7, Boulder City, Nevada.
- Ohmart, R.D., W.O. Deason, and C. Burke. 1977. A riparian case history: the Colorado River. Symposium on Importance, Preservation and Management of Riparian Habitat. Tucson, Arizona.
- Owen-Joyce, S.J. and C.K. Bell. 1983. Appraisal of water resources in the upper Verde River Area, Yavapai and Coconino counties, Arizona. Prepared by the Department of the Interior, U.S. Geological Service for Arizona Department of Water Resources. Bulletin 2.

- Page, L.M. and B.M. Burr. 1991. A field guide to freshwater fishes of North America north of Mexico: Peterson field guide series. Houghton Mifflin Co., Boston, Massachusetts.
- Pennak, R.W. 1989. Fresh-water invertebrates of the United States, protozoa to mollusca (third edition). John Wiley and Sons, Inc., New York, New York.
- Platts, W.S. and R.L. Nelson. 1985. Stream habitat and fisheries response to livestock grazing and instream improvement structures, Big Creek, Utah. J. Soil and Water Cons., 40(4):374-379.
- Propst, D.L. and A.L. Hobbes. 1996. Distribution, status and notes on the biology of the Zuni bluehead sucker, *Catostomus discobolus yarrowi*, in the Zuni River drainage, New Mexico. Project Completion Report (E-25), New Mexico Department of Game and Fish, Santa Fe, New Mexico.
- Propst, D.L., P.C. Marsh, and W.L. Minckley. 1985. Arizona survey for spikedace (*Meda fulgida*) and loach minnow (*Tiaroga cobitis*): Fort Apache and San Carlos Apache Indian Reservations, and Eagle Creek, 1985. Report for Office of Endangered Species, U.S. Fish and Wildlife Service, Albuquerque, New Mexico.
- Rea, A.M. 1983. Once a river: bird life and habitat changes on the middle Gila. University of Arizona Press, Tucson, Arizona.
- Rinne, J.N. 1991. Habitat use by spikedace, *Meda fulgida* (Pisces: Cyprinidae) in southwestern United States streams with reference to probable habitat competition by red shiner, *Notropis lutrensis* (Pisces: Cyprinidae). Southwestern Naturalist, 34(1):109-117.
- Rinne, J.N., J.A. Stefferud, A. Clark, and P. Sponholtz. 1998. Fish community structure in the Verde River. *in* International Symposium and Workshop on Management and Ecology of River Fisheries. March 30 – April 3, 1998. Hull, England.
- Roberson, J., S. Reger, and C. Benedict. 1996. Fossil Creek management report. Summary of survey data 1994-1996. Federal Aid Project F-7-M-38. Arizona Game and Fish Department, Phoenix, Arizona. 19 pp.
- Robertson, B. and R.E. Burraychak. 1974. Fisheries inventory, including coordinative measures, for the Tonto National Forest. U.S. Forest Service, Phoenix, Arizona. 111 pp.
- Roy, R.R. 1989. Presence of fish in irrigation diversions from the Verde River basin and Wet Beaver Creek, Arizona. M.S. thesis, University of Arizona. Tucson, Arizona.
- Ryder, O.A. 1986. Species conservation and systematics: the dilemma of subspecies. Trends Ecol. Syst., (1) 9-10.

- Schuhardt, S. 1989. Stream survey report for Verde River, Oak Creek, and tributaries. Cooperative report by U.S. Forest Service, Coconino National Forest and the Arizona Game and Fish Department, Region II. Flagstaff, Arizona.
- Schumann, P.B. 1977. Preliminary report on thermal tolerances of *Gila robusta. in*: Proceedings of the Desert Fishes Council, 9:302-310.
- Secretaría de Desarrollo Social (SDS). 1994. Que determina las especies y subspecies de flora y fauna silvestres terrestres y aquáticas en peligro de extinción, amenazadas, raras y las sujetas a protección especial, y que establece espesificaciones para su protección. Diario Oficial de la Federación, México, CDLXXXVIII (10): 2-60.
- Shadegg, S.C. 1969. One hundred years of water development in the Salt River valley. Century One, Salt River Project. W.A. Krueger Co., Phoenix, Arizona.
- Silvey, W., J.N. Rinne, and R. Sorenson. 1984. Run wild wildlife/habitat relationships: Index to the natural drainage systems of Arizona a computer compatible digital identification of perennial lotic waters. U.S. Department of Agriculture Wildlife Unit Technical Report, Southwestern Region. Albuquerque, New Mexico.
- Smith, G.R. 1960. Annotated list of fishes of the Flaming Gorge Reservoir basin, 1959. pp. 163-168 in A.M. Woodbury, editor. Ecological studies of the flora and fauna of Flaming Gorge Reservoir basin, Utah and Wyoming. Anthropological Papers 48, University of Utah Press, Salt Lake City, Utah.
- Springer, C.L. 1995. Fishery survey of the Gila River within the Gila Wilderness Area, Gila National Forest, New Mexico. June and August 1994. U.S. Fish and Wildlife Service, Albuquerque, New Mexico. 11 pp.
- Sublette, J.M. 1975. The summer food habits of *Notropis lutrensis*, the red shiner. New Mexico Academy Science Bulletin, 16:20.
- Sullivan, M.E. and M.E. Richardson. 1993. Functions and values of the Verde River riparian ecosystem and an assessment of adverse impacts to these resources. U.S. Fish and Wildlife Service, Arizona Ecological Services Office, Phoenix, Arizona.
- Thornburg, T. and P. Tabor. 1991. Verde River Corridor Project, final report and plan of action. Verde River Corridor Project Steering Committee, Verde Valley, Arizona.
- Titley, S.R. 1984. Arizona landforms viewed from the perspective of geological history. Pp. 37-53. *in* Landscapes of Arizona, the geological story. T.L. Smiley, J.D. Nations, T.L. Péwé, J.P. Schafer, eds. University Press of America, Lanham, Maryland.

- Turner, P.A. and R.J. Tafanelli. 1983. Evaluation of the instream flow requirements of fishes in the Burro Creek drainage, Arizona, by the incremental methodology. Department of Fishery and Wildlife Sciences, New Mexico State University, Las Cruces, New Mexico.
- Tyus, H.M., B.D. Burdick, R.A. Valdez, C.M. Hayes, T.A. Lytle, and C.R. Berry. 1982. Fishes of the Upper Colorado River Basin: Distribution, abundance, and status. Pp. 12-70 in W.H.. Miller, H.M. Tyus, and C.A. Carlson (eds.). Fishes of the Upper Colorado River System: Present and Future. Western Division of the American Fisheries Society, Bethesda, Maryland.
- U.S. Fish and Wildlife Service (USFWS). 1980. Special report on distribution and abundance of fishes of the lower Colorado River. U.S. Fish and Wildlife Service, Ecological Services, Phoenix, Arizona.
- USFWS. 1988. Upper Verde River fish sampling data, 1986-1987 IFIM study. U.S. Fish and Wildlife Service, Phoenix, Arizona. 51 pp.
- USFWS. 1994a. Yaqui fishes recovery plan. U.S. Fish and Wildlife Service, Albuquerque, New Mexico.
- USFWS. 1994b. Endangered Species Act Section 7 Biological Opinion: transportation and delivery of Central Arizona Project water to the Gila River basin (Hassayampa, Agua Fria, Salt, Verde, San Pedro, Middle and Upper Gila rivers and associated tributaries) in Arizona and New Mexico. U.S. Fish and Wildlife Service, Ecological Services Office, Phoenix, Arizona.
- Uyeno, T. and R.R. Miller. 1963. Summary of late Cenozoic freshwater fish records for North America. Occasional Papers Museum Zoology University Michigan, 631:1-34.
- Uyeno, T. and R.R. Miller. 1973. Chromosomes and the evolution of the plagopterin fishes (Cyprinidae) of the Colorado River system. Copeia, 1973(4):776-782.
- Vanicek, C.D. 1970. Distribution of Green River fishes in Utah and Colorado following closure of Flaming Gorge Dam. The Southwestern Naturalist, 14(3):297-315.
- Velasco, A.L. 1994. Fish population sampling: Aravaipa Creek, Graham and Pinal counties, Arizona, 1991 – 1992. Unpublished Report to The Nature Conservancy, Contract No. AZFO-053091-1.
- Vives, S.P. 1990. Element stewardship abstract for *Gila robusta* roundtail chub. The Nature Conservancy, Arizona Field Office, Tucson, Arizona.

- Wagner, R.A. 1954. Basic survey of Verde River and its on-stream impoundments. Arizona Game and Fish Commission, Phoenix, Arizona. 27 pp.
- Williams, C.M. 1991. Fish movement relative to physical environment in a Sonoran Desert stream. Unpublished M.S. Thesis, Arizona State University, Tempe, Arizona.
- Williams, J.E. and D.W. Sada. 1985. Americas desert fishes: increasing their protection under the endangered species act. Endangered Species Bulletin, 10:8-14.
- Windes, J.D., M.J. Sredl, J.E. Wallace, and B.L. Christman. 1997. Wet Beaver Creek Wilderness Herpetofauna Inventory. Nongame and Endangered Wildlife Program Technical Report 107. Arizona Game and Fish Department, Phoenix, Arizona.
- Yarrow, H.C. 1875b. Appendix I 1. Zoological Report, Field season of 1874. General Itinerary, by acting assistant surgeon, H.C. Yarrow, United States Army. *in* Appendix L L. Annual report of Lieutenant George M. Wheeler, Corps of Engineers, for the fiscal year ending June 30, 1875. 44th Congress, 1st Session, Executive Document 1, part 2, volume I 1. Pp. 1059-1068.
- Young. K.L. and M.A. Lopez. 1995. Fall fish count summary: 1988-1994. Nongame and Endangered Wildlife Program Technical Report 81. Arizona Game and Fish Department, Phoenix, Arizona.
- Young, K.L. 1998. Wildlife field notes: roundtail chub. Arizona Wildlife Views, 41(7):5. Arizona Game and Fish Department, Phoenix, Arizona.