# Mapping Regional Development for Smart Growth Planning to Minimize Degradation of Water Quality and to Enhance Green Infrastructure

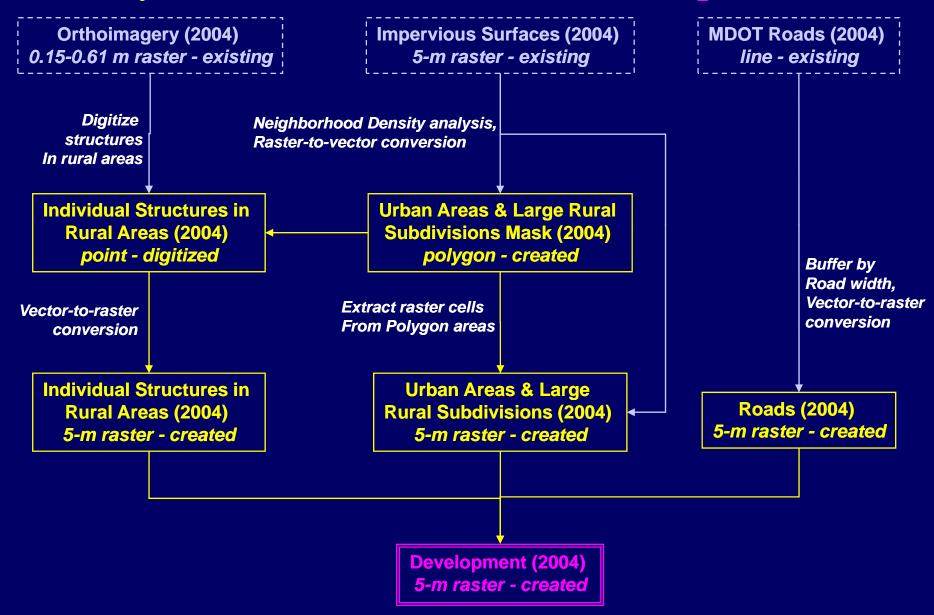


Don Katnik, Maine Dept. of Inland Fisheries & Wildlife Steve Walker, Maine Dept. of Inland Fisheries & Wildlife Elizabeth Hertz, Maine State Planning Office

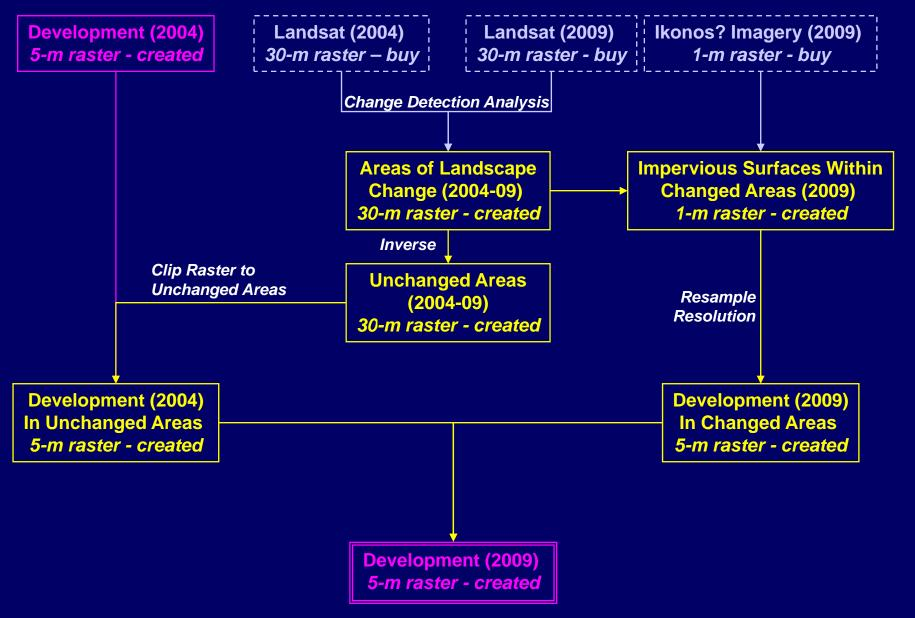
### How This Project Supports Sustainability

- Riparian areas and water resources are a critical natural resource for long-term sustainability of natural ecosystems
- Beginning with Habitat provides maps of natural resource data to municipalities & land trusts to encourage Smart Growth development and landscape planning to conserve habitat and open space
- The current maps only shows half of the picture: what areas are most valuable to conserve, but NOT what areas are under the most threat from recent development
- Showing planners the landscape pattern of growth that their current ordinances & policies is creating will help guide smarter growth
- Smarter growth will lead to better conservation of natural resources

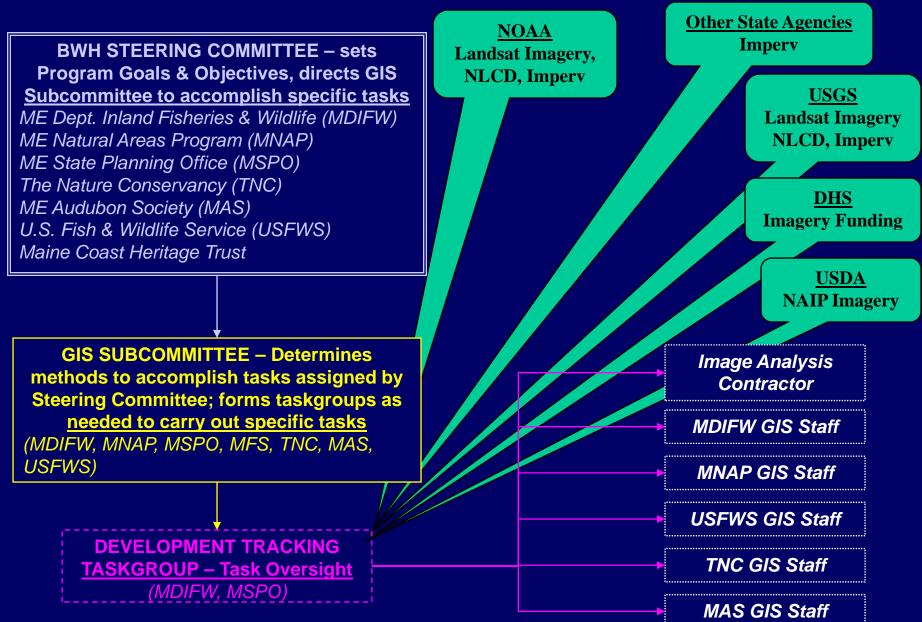
## Systems Overview – 2004 Development



## Systems Overview – 2009 Development



#### Current/Potential Partners & Roles



#### Findings & Lessons Learned So Far

- Considerable interest in acquiring the data (when completed)
- High risk of Repetitive Motion Injury when digitizing
- Stylus/tablet works much better than mouse for digitizing
- Coordinating multiple digitizers is time-consuming and complex
- Free NAIP imagery may eliminate need for digitizing

## Questions/Contacts For This Meeting

- USGS/NOAA collaboration on NLCD/Impervious mapping 5-year cycle for updates
- DHS potential funding for imagery acquisition
- USDA future "gifts" of NAIP imagery
- Single source contracts?
- Direct billing for large contracts?