International Boundary and Water Commission United States Section

Work Plan Rio Grande Flood Control System Rehabilitation Program at Lower Rio Grande Valley January 25, 2006

Program/Project Description

- A. *Background* Numerous miles of interior floodways and levees were constructed by the IBWC under various flood control projects to protect the public and adjacent lands from floods. These floodways and levees comprise the Project. The main purpose of the levees is to constrain river meandering (movement of the international boundary), hence providing flood protection to many Texas cities including El Paso, Presidio, McAllen-Mission, Harlingen, and Brownsville, as well as their respective sister cities in Mexico. The projects located within the United States are operated and maintained by the USIBWC to assure achievement of the purposes of the Project, and Mexico maintains its portion of the levees and floodways.
- B. Summary of Program The Rehabilitation Program, originally funded in 2001, is a multivear effort to evaluate and rehabilitate, where necessary, 520 miles of U.S. river and interior floodways levees. The project focuses only on the Lower Rio Grande Flood Control Project (LRGFCP), Presidio Flood Control Project, and Rectification Flood Control Project. From 2001 to 2004, the program was primarily investigative. In 2000, the USIBWC and US Army Engineering Research and Development Center, Vicksburg, entered into a Memorandum of Understanding (MOU IBM 01-12) to conduct a condition assessment of the levee system. This included aerial geophysical methods: multi-frequency electromagnetic (EM), digital video, magnetometer, and high resolution topography using Light Detection and Ranging (LIDAR). A comprehensive enterprise GIS system was developed to integrate, analyze and display data. In this way, historical, geological, geophysical, and other derivative product A condition assessment model was developed using numerical data could be combined. quantitative and qualitative criteria, and a rating system was used to rank all areas of the levee system. Ten criteria were used in the model, and three criteria - geology, levee slope stability, and material type – were felt to be the most significant in terms of levee integrity. These criteria were used to identify areas that needed structural improvements. Areas were also identified where there is freeboard encroachment or levee overtopping. The encroachment and overtopping information was obtained from the 2003 USIBWC hydraulic model for the LRGFCP. From the data sets, levee reaches in the LRGFCP requiring structural improvements or raising were identified and prioritized based on proximity to urban areas or high potential for downstream flooding, such as below the floodway diversion points. The areas that were identified are those further discussed below.

This document is provided for information purposes only.

RGF-LRGV Work Plan

Performance Goals

- A. Performance Objective For the purposes of this Work Plan, the projects identified below are only for the Lower Rio Grande Flood Control Project and are estimated to cost approximately \$125 M. Cost for the work has increased from the 2004 work plan due to inclusion of river levees subject to freeboard encroachment, and the interior floodway system. The 2004 workplan addressed only areas where there was levee overtopping. In addition, costs for levee surfacing, environmental mitigation, and inflation have been added and the contingency increased.
 - 1. City of Hidalgo Protective Work (Main Floodway South to Lateral A)

\$11.4 M

a. Main Floodway South Levee to Hidalgo/Reynosa Bridge - 3.3 miles (\$6.69M)

Description - Levee reach, commonly referred to as the Hidalgo Loop levee, ties into the south levee of the Main Floodway and continues in a southerly direction for 3.3 miles to the Hidalgo/Reynosa bridges. Levee protects the city of Hidalgo from flooding. Levee is approximately 6 feet deficient in height throughout the reach, with only marginal structural integrity problems.

b. New Levee - 1.2 miles (\$4.71M)

Description - Existing levee extends approximately from the Hidalgo/Reynosa bridges east to beyond the historic San Juan pumping station. The middle segment of the levee reach is approximately 6 feet deficient in height and considered primarily a levee raising project. However, flood protection is approximately 9 feet deficient in height near the historic pump house. The preferred alternative is to relocate the levee to the south side of the historic pump intake canal and cross the intake channel midway between the Hidalgo Reynosa Bridge and the historic pump station. This would require construction of 0.70 miles of new levee on the south side of the old intake channel, and the channel would be crossed to tie the new structure to the existing levee system. Floodwall placement would be required in the vicinity of the Hidalgo Reynosa Bridges.

2. Penitas to Anzalduas

\$30.5 M

a. Levee Raising - non structural - 12 miles (\$21.1M)

Description - The levee within this 12 - mile reach is approximately 5 feet deficient in height. Levee protects several communities from Penitas to Anzalduas dam including

the residential/industrial interests of Sharyland. Marginal geology (subsurface) concerns exist within this reach of the levee.

b. Structural Rehabilitation - 3.0 miles (\$9.40M)

Description - Initial investigations catagorize the geology in the Mission Inlet closure vicinity as poor, thus warranting additional investigations. This area also has historical borrow areas located immediately adjacent to the levee toe. Since its closure, significant development has occurred in the old Mission Floodway. Should the levee breach in this reach, extensive flood damages can be expected. If additional geotechnical investigations suggest corrective action, a subsurface barrier (slurry trench, sheet pilings) will most likely be the proposed alternative. Note: TXDOT has a project in this vicinity.

3. Donna Pump to Retamal Dam - 3 miles \$8.8 M

Description - This levee reach connects Retamal Dam into the levee system and is commonly referred to as Retamal Dike. The purpose of Retamal Dam is to divert flood flows into the Mexican floodway. Failure of Retamal Dike would result in uncontrolled flows downstream of Retamal Dam. Initial geotechnical investigations indicated structural integrity problems with Retamal Dike. Large cracks exists on the surface and within the core of the levee. Additional investigations have been conducted and indicate that the presence of clay layers that were severely dehydrated caused these problems. A test pond simulating an in situ test in November 2004 showed little leakage under a typical flood hydrograph scenario.

4. Anzalduas to beginning of Hidalgo Loop levee- 5.25 miles \$16.5 M

Description - This levee reach is referred to as the Common Levee and ties into Anzalduas Dam. The purpose of Anzalduas Dam is to divert the U.S allocation of floodwaters into the Main floodway. The Common Levee serves as the southern levee of the Main Floodway and also provides protection from mainstem flows of the Rio Grande. The Common Levee will have water on both sides of the levee during a flood event. Failure of the Common levee will result in uncontrolled flows below Anzalduas Dam. The Common Levee is approximately 6 feet deficient in height and has marginal structure problems. It is assumed that 1.5 miles of this levee will require rehabilitation using slurry trench techniques.

5. Lateral A (Hidalgo) to Donna Pump Sta - 11 miles \$22.9 M

Description - The levee is approximately 4.5 feet deficient in height with little structural problems within this reach.

RGF-LRGV Work Plan

6. Progreso Bridge Area - 5 miles \$13.7 M (FM 88 to Mercedes Pump Sta.)

Description - Initial geotechnical investigations indicated levee structural integrity concerns both upstream and downstream of Progreso bridge which may warrant further geotechnical investigations.

7. Interior Floodway Levee Rehabilitation - 29.4 miles \$20.8 M

Description - Approximately 1 mile of levee is up to 3-4 feet deficient in height, the remaining distance is approximately 0.5 feet deficient in height. No structural integrity problems are anticipated.

B. Project Schedule - The attached Schedule is an outlook for the next four years.

Rio Grande Flood Control System Rehabilitation Project Lower Rio Grande Valley

ID	Task Name	2004	2005	2006	2007	2008	2009	2010
1	1.1 Hidalgo Loop Levee	HLL: Env. Docs (4						
2	Environmental Assmt (Mile 0 - Mile 4.5)	HLL: ENV. DOCS (4	.5 MI)					
2	Issue TO: Environmental Assmt							
		10/21/04						
6	Environmental Assessment (EA)	1/17/0	5 9/9/05					
11								
	1.2 Hidalgo Loop Levee		ILL: Project Design (Mi 0 - Mi	3.3)				
13	Project Design (Mile 0 - Mile 3.3)							
14	Issue TO: Project Design		6/8/05 9/30/0					
17	Draft Design		10/1/05	3/29/06				
21	Final Design		3	/30/06 5/19/06				
24								
25	1.3 Hidalgo Loop Levee	H	ILL: Conc. Design (Mi 3.3 - Mi	4.5)				
26	Conceptual Design (Mile 3.3 - Mile 4.5)							
27	Issue TO: Conceptual Design		6/8/05 9/30/0					
30	Conceptual Design		10/3/05	5/19/06				
36								
37	1.4 Hidalgo Loop Levee		H	LL: Proj. Design (Mi 3.3 - Mi 4.	5)			
38	Project Design (Mile 3.3 - Mile 4.5)							
39	Issue TO: Project Design			5/22/06 9/15/06				
42	Draft Design			9/16/06	2/14/06			
45	Final Design			12/15/06	2/3/07			
48								
49	1.5 Hidalgo Loop Levee			HLL: Constrcn (Mi 0 - Mi 3	3)			
50	Construction (Mile 0 - Mile 3.3)							
51	Prep Solic. & Issue IFB Pkg			5/22/06 7/3/06				
52	Eval. Bids & Award Contract 1A			7/5/06 10/4/06				
53	Issue NTP for CC-1A			CC-1A 🔶 11				
54								
55	1.6 Hidalgo Loop Levee			ННЦ	: Constrcn (Mi 3.3 - Mi 4.5)			
56	Construction (Mile 3.3 - Mile 4.5)							
57	Prep Solic. & Issue IFB Pkg			2/5/0	7 3/19/07			
58	Eval. Bids & Award Contract 1B				0/07 6/19/07			
59	Issue NTP for CC-1B				CC-1B 8/3/07			
60								

Rio Grande Flood Control System Rehabilitation Project Lower Rio Grande Valley

ID	Task Name	2004	2005	2006	2007	2008	2009	20	010
61	2.1 Peñitas - Main Floodway		Peñ M. Fwy: Env. (1	2 Mi)					
62	Environmental Assmt (Mile 0 - Mile 12)			2 mi)					
63	Issue TO: Environmental Assmt		6/1/05 8/4/05						
66	Environmental Assessment (EA)		8/5/05	8/30/06					
71				8/30/00					
	2.2 Peñitas - Main Floodway		Doã M Eu	ry: Conc. Design (12 Mi)					
73	Conceptual Design (Mile 0 - Mile 12)		Feii M. Fw	y. conc. Design (12 Mil)					
74	Issue TO: Conceptual Design		1/2/06	6/9/06					
74	Conceptual Design		1/2/06	6/12/06	4/27/07				
	Conceptual Design			6/12/06	4/27/07				
83									
84	2.3 Peñitas - Main Floodway				Peñ M. Fwy: Project I	Design (12 Mi)			
85	Project Design (Mile 0 - Mile 12)								
86	Issue TO: Project Design			3/	19/07 7/27/07				
89	Draft Design				7/30/07	1/25/08			
92	Final Design				1/28/0	8 3/21/08			
95									
	2.4 Peñitas - Main Floodway					Peñ M. Fwy: Const. (~ 4 m	niles)		
97	Construction (~ 4 mi. segment)								
98	Prep Solic. & Issue IFB Pkg				2/2	5/08 4/4/08			
99	Eval. Bids & Award Contract 2A					4/7/08 7/8/08			
100	Issue NTP for CC-2A					CC-2A 🔶 8/22/08			
101									
102	2.5 Peñitas - Main Floodway					Peñ M. Fwy: Const. (~ 4 m	niles)		
103	Construction (~ 4 mi. segment)								
104	Prep Solic. & Issue IFB Pkg					10/1/08 11			
105	Eval. Bids & Award Contract 2B					11/14/08	2/19/09		
106	Issue NTP for CC-2B						CC-2B 🔶 4/5/09		
107									
108	2.6 Peñitas - Main Floodway						Peñ M. Fwy: Const. (~ 4 n	niles)	
109	Construction (~ 4 mi. segment)								
110	Prep Solic. & Issue IFB Pkg						10/1/09	11/13/09	
111	Eval. Bids & Award Contract 2C						11/16/09	2/22/10	
112	Issue NTP for CC-2C							CC-2C 🔶 4/8/1	10
113									

Rio Grande Flood Control System Rehabilitation Project Lower Rio Grande Valley

ID	Task Name	2004	2005	2006	2007	2008	2009	2010	
114	3.1 Main Floodway - Hidalgo Loop Levee			M. Fwy - HLL: Env. (5.25 Mi)					
115	Environmental Assmt (5.25 Miles)								
116	Issue TO: Environmental Assmt			6/5/06 8/28/06					
119	Environmental Assessment (EA)			8/29/06	7/25/07				
124									
125	3.2 Main Floodway - Hidalgo Loop Levee		M. Fw	y - HLL: Conc. Design (5.25 Mi)					
126	Conceptual Design (5.25 Miles)								
127	Issue TO: Conceptual Design			6/5/06 10/27/0	6				
130	Conceptual Design			10/30/06	5/25/07				
136									
137	3.3 Main Floodway - Hidalgo Loop Levee			M. Fwy -	HLL: Project Design (5.25	Mi)			
138	Project Design (5.25 miles)								
139	Issue TO: Project Design				7/26/07	2/5/07			
142	Draft Design				12/6/07	3/26/08			
145	Final Design				3/	27/08 5/21/08			

Lower Rio Grande Valley Levee Rehabilitation



Lower Rio Grande Valley Levee Rehabilitation Penitas to Anzalduas Dam



The levee within this 12 mile reach is approximately 5 feet deficient in height. Levee protects several communities from Penitas to Anzalduas Dam including the residential/industrial interests of Sharyland. Marginal geology (subsurface) concerns exist within this reach of the levee. Estimated Construction Cost - \$ 21.1 million



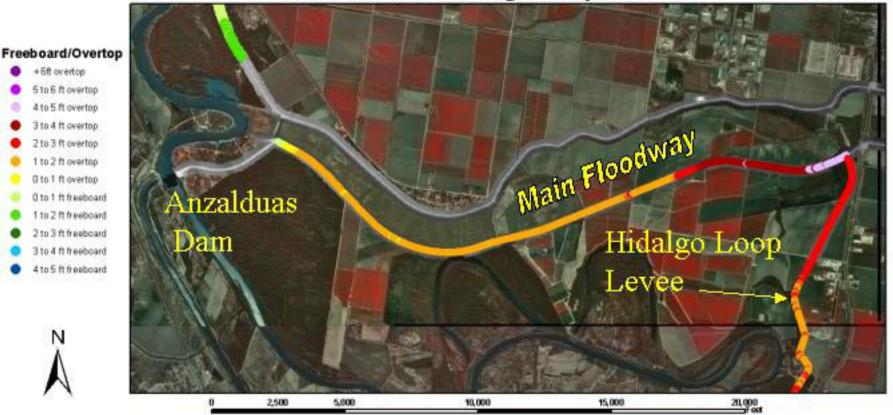
Lower Rio Grande Valley Levee Rehabilitation Mission Inlet Closure



Initial investigations categorize the geology in the Mission Inlet closure vicinity as poor, thus warranting additional investigations. This area also has historical borrow areas located immediately adjacent to the levee toe. Since its closure, a development boom has occurred in the old Mission Floodway. Should the levee breach in this reach, extensive flood damages could be expected. If additional geotechnical investigations suggest corrective action, a subsurface barrier (slurry trench, sheet pilings) will most likely be the proposed alternative. Note: TXDOT has a project in this vicinity. Estimated Construction Cost - \$9.4 million



Lower Rio Grande Valley Levee Rehabilitation South Levee Banker Floodway Anzalduas to Hidalgo Loop Levee



This levee reach is referred to as the Common Levee and ties into Anzalduas Dam. The purpose of Anzalduas Dam is to divert the U.S. allocation of floodwaters into the Main Floodway. The Common Levee serves as the southern levee of the Main Floodway and also provides protection from the mainstem flows of the Rio Grande. The Common Levee will have water on both sides of the levee during a flood event. Failure of the Common Levee will result in uncontrolled flows within the Main Floodway and along the Rio Grande below Anzalduas Dam. The Common Levee is approximately 6 feet deficient in height and has marginal structural problems. It is assumed that 1.5 miles of this levee will require slurry trench rehabilitation. Estimated Construction Cost - \$16.5 million



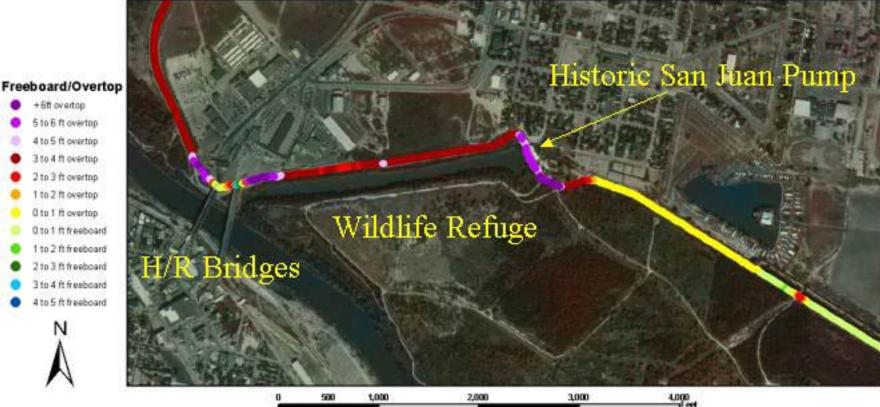
Lower Rio Grande Valley Levee Rehabilitation Hidalgo Loop Levee



Levee reach, commonly referred to as the Hidalgo Loop levee, ties into the south levee of the Main Floodway and continues in a southerly direction for 3.3 miles to the Hidalgo/Reynosa bridges. Levee protects the city of Hidalgo from flooding. Levee is approximately 6 feet deficient in height throughout the reach, with only marginal structural integrity problems. Estimated Construction Cost - \$ 6.7 million



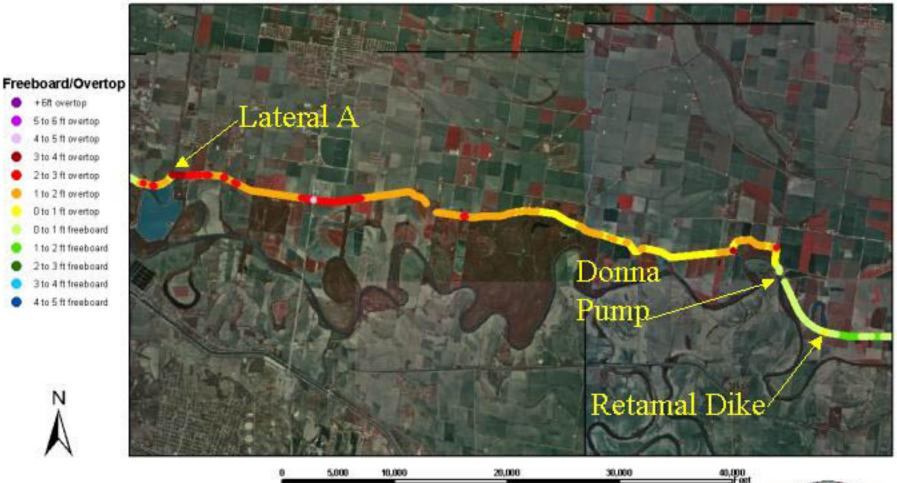
Lower Rio Grande Valley Levee Rehabilitation Historic San Juan Pump



Existing levee extends from the Hidalgo/Reynosa bridges east to beyond the historic San Juan pumping station. The middle segment of the levee reach is approximately 6 feet deficient in height and considered primarily a levee raising project. However, flood protection is approximately 9 feet deficient in height near the bridges and the historic pump house. These areas will require alternative flood protection methods such as retaining walls due to limited ROW and historic considerations. One alternative would be to relocate the levee from the north side of the historic pump intake canal to the south side of the canal adjacent to the wildlife refuge. This would require constuction of 0.70 mile of new levee, 0.55 mile of levee raising and special consideration at the canal crossing and in the vicinity of the bridges. This alternative would reduce adverse impacts to the hike and bike trail and historic area. Estimated Construction Cost - \$4.71 million.



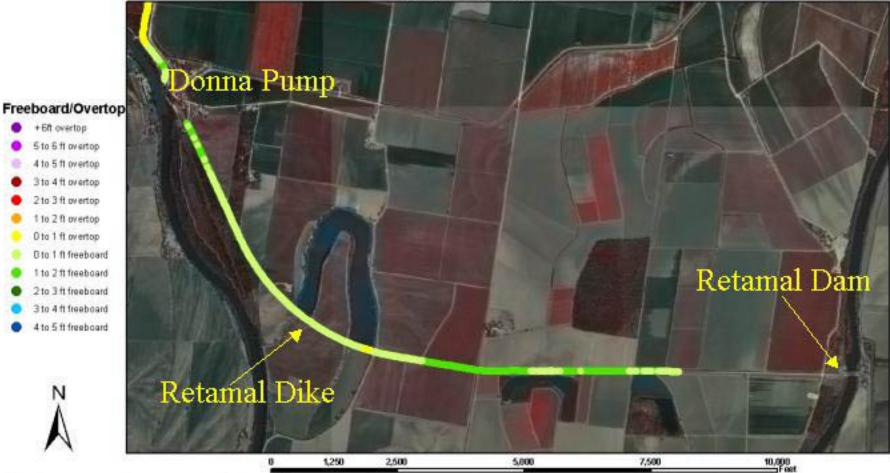
Lower Rio Grande Valley Levee Rehabilitation Lateral A to Donna Pump Station



The levee is approximately 4.5 feet deficient in height with little structural problems within this reach. Estimated Construction Cost - \$ 22.9 million



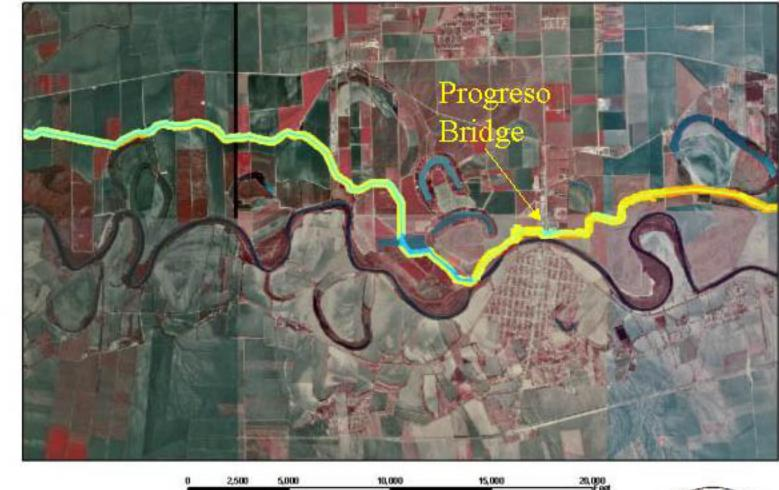
Lower Rio Grande Valley Levee Rehabilitation Retamal Dike



The levee reach connects Retamal Dam into the levee system and is commonly referred to as Retamal Dike. The purpose of Retamal Dam is to divert flood flows into the Mexican floodway. Failure of Retamal Dike would result in uncontrolled flows downstream of Retamal Dam. Investigations have indicated clay layers that dehydrate and hydrate; an insitu ponding test showed little seepage. Levee needs to be raised 2 feet on average. Estimated Construction Costs - \$8.8 million



Lower Rio Grande Valley Levee Rehabilitation Progreso Bridge Reach (NO RAISING, STRUCTURAL IMPROVEMENTS ONLY)



Initial geotechnical investigations indicated levee structural integrity concerns both upstream and downstream of Progreso bridge which may warrant further geotechnical investigations. Estimated Construction Cost - \$13.7 millon



Lower Rio Grande Valley Levee Rehabilitation Main Floodway



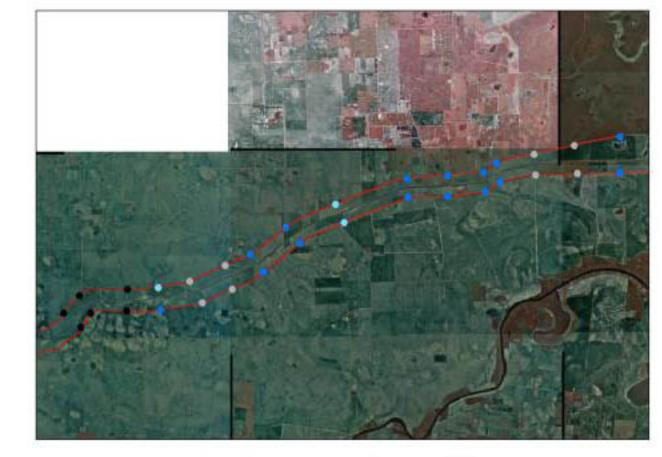
LEGEND:

- >8.1 ft overtop
- 7.0 -8.0 ft overtop
- 6.0 7.0 ft overtop
- 5.0 6.0 ft overtop
- 4.0 5.0 ft overtop
- 3.0 4.0 ft overtop
- 2.0 3.0 ft overtop
- 1.0 2.0 ft overtop
- 0.0 1.0 ft overtop
- 0.0 1.0 ft freeboard
- 1.0 2.0 ft freeboard
- 2.0 3.0 ft freeboard
- 3.0 4.0 ft freeboard
- >4.0 ft freeboard



The levees within this reach vary from 0.2 feet to 3.5 feet deficient in height. A total of 4.5 miles of levee will need to be raised. Estimated construction cost - \$3.9M

Lower Rio Grande Valley Levee Rehabilitation North Floodway Lower Reach






The levees within this reach vary from 0.1 feet to 0.6 feet deficient in height. A total of 17.1 miles require raising. Estimated construction cost - \$10.9 M



LEGEND:

- >8.1 ft overtop
- 7.0 -8.0 ft overtop
- 6.0 7.0 ft overtop
- 5.0 6.0 ft overtop
- 4.0 5.0 ft overtop
- 3.0 4.0 ft overtop
- 2.0 3.0 ft overtop
- 1.0 2.0 ft overtop
- 0.0 1.0 ft overtop
- 0.0 1.0 ft freeboard
- 1.0 2.0 ft freeboard
- 2.0 3.0 ft freeboard
- 3.0 4.0 ft freeboard
- >4.0 ft freeboard

Lower Rio Grande Valley Levee Rehabilitation North Floodway Upper Reach



20,000 5,000 10,000 30,000 0

40,000



LEGEND:

- >8.1 ft overtop
- 7.0 -8.0 ft overtop
- 6.0 7.0 ft overtop
- 5.0 6.0 ft overtop
- 4.0 5.0 ft overtop
- 3.0 4.0 ft overtop
- 2.0 3.0 ft overtop
- 1.0 2.0 ft overtop
- 0.0 1.0 ft overtop
- 0.0 1.0 ft freeboard
- 1.0 2.0 ft freeboard
- 2.0 3.0 ft freeboard
- 3.0 4.0 ft freeboard
- >4.0 ft freeboard

The levees within this reach vary from 0.1 feet to 4.4 feet deficient in height. A total of 8.7 miles require raising. Estimated construction cost - \$6.0 M