DRAFT

COMPREHENSIVE CONSERVATION PLAN and ENVIRONMENTAL ASSESSMENT

# POCOSIN LAKES NATIONAL WILDLIFE REFUGE

U.S. Department of the Interior Fish and Wildlife Service

Southeast Region Atlanta, Georgia 30345

July 2007

# **TABLE OF CONTENTS**

# SECTION A. DRAFT COMPREHENSIVE CONSERVATION PLAN

| EXECUTIVE SUMMARY                           | 1  |
|---|----|
| I. BACKGROUND                               | 1  |
|   |    |
| Introduction                                |    |
| Purpose and Need For The Plan               |    |
| U.S. Fish and Wildlife Service              |    |
| National Wildlife Refuge System             |    |
| Legal Policy Context                        | 3  |
| National Conservation Plans and Initiatives |    |
| Relationship To State Partners              | 4  |
| II. REFUGE OVERVIEW                         | 5  |
| Introduction                                | 5  |
| Location                                    | 5  |
| Establishment                               | 5  |
| Refuge History and Purposes                 |    |
| History                                     |    |
| Purposes                                    |    |
| Special Designations                        |    |
| Ecosystem Context                           |    |
| Regional Conservation Plans and Initiatives |    |
| Ecological Threats and Problems             |    |
| Forest and Fragmentation                    |    |
| Alterations To Hydrology                    |    |
| Siltation of Aquatic Ecosystems             |    |
| Proliferation of Invasive Aquatic Plants    |    |
| Conservation Priorities                     |    |
| Physical Resources                          |    |
| Climate                                     |    |
| Geology                                     |    |
| Subsurface Resources                        |    |
| Soils                                       |    |
| Hydrology                                   |    |
| Water QualityAir Quality                    |    |
| Visual Resources/Aesthetics                 |    |
| Biological Resources                        |    |
| Habitat                                     |    |
| Wildlife                                    |    |
| Invasive and/or Exotic Species              | 40 |
| Cultural Resources                          |    |
| Socioeconomic Environment                   |    |
| History of the Area                         |    |
| Land Use in the Area                        |    |
| Demographics In The Area                    |    |
| Employment In The Area                      |    |
| i 🗸   |    |

|      | Forestry In The Area                              | 49  |
|------|---|-----|
|      | Outdoor Recreation In The Area                    | 50  |
|      | Outdoor Recreation Economics                      | 51  |
|      | Tourism In The Area                               | 53  |
|      | Transportation                                    | 53  |
|      | Cultural Environment                              |     |
|      | Refuge Administration and Management              |     |
|      | Land Protection and Conservation                  |     |
|      | Visitor Services                                  |     |
|      | Personnel, Operations, and Maintenance            |     |
| III. | PLAN DEVELOPMENT                                  | 63  |
|      | Public Involvement and the Planning Process       |     |
|      |   |     |
|      | Summary Of Issues, Concerns, and Opportunities    |     |
|      | Hydrology   |     |
|      | Fish and Wildlife Populations                     |     |
|      | Habitats  |     |
|      | Wilderness Review                                 |     |
|      | Public Use  |     |
|      | Resource Protection                               | 67  |
| IV.  | . MANAGEMENT DIRECTION                            | 69  |
|      | Vision  | 69  |
|      | Goals   | 69  |
|      | Objectives and Strategies                         |     |
|      | Fish and Wildlife Populations                     |     |
|      | Habitat Management                                |     |
|      | Public Use  |     |
|      | Resource Protection                               |     |
|      | Refuge Administration                             |     |
| V    | PLAN IMPLEMENTATION                               | g3  |
| ٧.   |   |     |
|      | Introduction                                      |     |
|      | Proposed Projects                                 |     |
|      | Volunteers  | 99  |
|      | Partnership Opportunities                         |     |
|      | Step-Down Management Plans                        |     |
|      | Monitoring and Adaptive Management                | 101 |
| SE   | ECTION B. ENVIRONMENTAL ASSESSMENT                |     |
| ı F  | BACKGROUND  | 103 |
| C    |   |     |
|      | Purpose and Need For The Environmental Assessment | 103 |
|      | Decisions To Be Made                              |     |
|      | Planning Study Area                               |     |
|      | Authority, Legal Compliance, and Compatibility    |     |
|      | Planning Process and Associated Issues            |     |
|      | Planning Process                                  | 104 |
|      | Planning Issues                                   | 104 |
|      |   |     |

| II. AFFECTED ENVIRONMENT                            | 109 |
|---|-----|
| III. DESCRIPTION OF ALTERNATIVES                    | 111 |
| Formulation Of Alternatives                         | 111 |
| Description Of Management Alternatives              |     |
| Alternative 1 - Current Management                  |     |
| Alternative 2 - Proposed Alternative                |     |
| Alternative 3 - Substantial increase                |     |
| Alternative 4 - Caretaker Status                    |     |
| Features Common To All Alternatives                 |     |
| Compatible Uses                                     |     |
| Other Management                                    |     |
| Land Protection                                     |     |
| Refuge Revenue Sharing                              |     |
| Education and Visitor Services                      |     |
| Comparision Of Alternatives                         |     |
| Proposed Action                                     |     |
| Compatible Secondary Uses                           |     |
| Other Management                                    |     |
| IV. ENVIRONMENTAL CONSEQUENCES                      | 141 |
| Overview  | 141 |
| Comparison Of Effects Among Management Alternatives |     |
| Biological Environment                              |     |
| Physical Environment                                |     |
| Social Environment                                  |     |
| Economic Environment                                | 145 |
| Effects Common To All Management Alternatives       |     |
| Health and Safety Effects                           |     |
| Regulatory Effects                                  | 149 |
| Cultural and Historic Resource Effects              | 149 |
| Environmental Justice                               | 149 |
| Water Quality, Wetlands, and Floodplains            | 150 |
| Public Health and Safety Effects                    | 150 |
| Refuge Revenue Sharing                              |     |
| Uncertainty Of Future Action Effects                | 150 |
| Cumulative Effects                                  | 150 |
| Mitigation Measures                                 | 151 |
| Wildlife Disturbances                               | 151 |
| User-Group Conflicts                                | 152 |
| Efffects On Adjacent Landowners                     | 152 |
| Land Ownership and Site Development                 | 152 |
| V. CONSULTATION AND COORDINATION                    | 153 |

# **SECTION C. APPENDICES**

| APPENDIX I. GLOSSARY                                   | .157  |
|--|-------|
| APPENDIX II. REFERENCES AND LITERATURE CITED           | .163  |
| APPENDIX III. RELEVANT LEGAL MANDATES                  | .169  |
| APPENDIX IV. PUBLIC INVOLVEMENT                        | .177  |
| APPENDIX V. DECISIONS AND APPROVALS                    | .185  |
| APPENDIX VI. REFUGE BIOTA                              | .237  |
| APPENDIX VII. PRIORITY BIRD SPECIES AND SPECIES SUITES | . 253 |
| APPENDIX VIII. BUDGET REQUESTS                         | . 255 |
| ADDENDIV IV WILDEDNIESS DEVIEW                         | 202   |

# List of Figures

| Figure 1. | The location of Pocosin Lakes National Wildlife Refuge in Tyrrell, Washington,   |     |
|-----------|--|-----|
|           | and Hyde Counties, North Carolina  | 6   |
| Figure 2. | Pocosin Lakes National Wildlife Refuge in the South Atlantic Coastal Plain       |     |
|           | Physiographic Area   | 9   |
| Figure 3. | Characteristics of soils of Pocosin Lakes National Wildlife Refuge               | 18  |
| Figure 4. | Vegetative Habitat Types of Pocosin Lakes NWR                                    | 25  |
| Figure 5. | Existing boundary of the Pocosin Lakes National Wildlife Refuge                  | 55  |
| Figure 6. | Current visitor facilities at Pocosin Lakes National Wildlife Refuge             | 58  |
| Figure 7. | Proposed Visitor Facilities of the Pocosin Lakes National Wildlife Refuge        | 116 |
| Figure 8. | Wilderness inventory units of Pocosin Lakes National Wildlife Refuge             | 284 |
| Figure 9. | Potential wilderness study areas of the Pocosin Lakes National Wildlife Refuge . | 288 |

# **List of Tables**

| Table 1. Pocosin Lakes National Wildlife Refuge acquisition history                          | 5   |
|--|-----|
| Table 2. The Nature Conservancy ranking of vegetative communities of Pocosin Lakes National  |     |
| Wildlife Refuge  | 8   |
| Table 3. Federally threatened and endangered animal species that occur on the South Atlantic |     |
| Table 4. Characteristics of soils of Pocosin Lakes National Wildlife Refuge                  | 17  |
| Table 5. Active National Pollution Discharge Elimination System (NPDES) permits in Tyrrell,  |     |
| Washington, and Hyde Counties, North Carolina  | 21  |
| Table 6. Classifications of water bodies and streams surrounding the Pocosin Lakes           |     |
|  | 22  |
| Table 7. Habitat types by approximate acreage for Pocosin Lakes National Wildlife Refuge     | 24  |
| Table 8. 1999-2000 Monthly peak waterfowl use on Pocosin Lakes National Wildlife Refuge      | 35  |
| Table 9. 1999-2000 Monthly waterfowl use days on Pocosin Lakes National Wildlife Refuge      | 36  |
| Table 10. 1988-2005 annual peak waterfowl use on Pungo Unit                                  | 37  |
| Table 11. 1988-2005 annual waterfowl use days on Pungo Unit                                  | 38  |
| Table 12. 2002-2005 (aerial survey only) annual peak waterfowl use on Pocosin Lakes          |     |
| National Wildlife Refuge (including the Pungo Unit)  | 39  |
| Table 13. 2002-2005 (aerial survey only) annual waterfowl use days on Pocosin Lakes          |     |
| National Wildlife Refuge (including the Pungo Unit)  | 39  |
| Table 14. Tyrrell County agricultural statistics from the 2002 USDA Census                   | 45  |
| Table 15. Commodity production in Tyrrell County in 2002 and 1997 from the 2002 and 1997     | 45  |
| Table 16. Hyde County agricultural statistics from the 2002 USDA Census                      | 46  |
| Table 17. Commodity production in Hyde County in 2002 and 1997 from the 2002 and 1997        | 46  |
| Table 18. Washington County agricultural statistics from the 2002 USDA Census                | 47  |
| Table 19. Commodity production in Washington County in 2002 and 1997 from the 2002 and       | 47  |
| Table 20. Economic and population data for northeastern North Carolina Counties              | 52  |
| Table 21. Protected lands in Tyrrell, Washington, and Hyde Counties                          | 54  |
| Table 22. Staff of the Pocosin Lakes National Wildlife Refuge                                | 60  |
| Table 23. Projects supporting fish and wildlife population strategies                        | 93  |
| Table 24. Projects supporting habitat strategies   | 94  |
| Table 25. Projects supporting public use strategies  | 95  |
| Table 26. Projects supporting resource protection strategies                                 | 96  |
| Table 27. Projects supporting refuge administration strategies                               | 97  |
| Table 28. Proposed staff for the Pocosin Lakes National Wildlife Refuge                      | 98  |
| Table 29. Summary of wildlife objectives and strategies                                      | 118 |
| Table 30. Summary of habitat objectives and strategies                                       | 122 |
| Table 31. Summary of public use objectives and strategies                                    | 127 |
| Table 32. Summary of resource protection objectives and strategies                           | 130 |
| Table 33. Summary of administration objectives and strategies                                | 132 |
| Table 34. Summary of projects proposed under each alternative                                | 133 |
| Table 35. A comparison of the effects of Alternatives 2, 3, and 4 to Alternative 1           | 142 |
| Table 36. North Carolina present use value calculation                                       | 147 |
| Table 37. Pocosin Lakes National Wildlife Refuge Comprehensive Conservation Plan Core        | 153 |
| Table 38. Pocosin Lakes National Wildlife Refuge Comprehensive Conservation Plan             |     |
| Biological Review Team Members   | 154 |
| Table 39. Expert Contributors to the Pocosin Lakes National Wildlife Refuge Comprehensive    |     |
| Conservation Plan and their Area(s) of Expertise   | 155 |
|  |     |

# Executive Summary

This Draft Comprehensive Conservation Plan and Environmental Assessment (Draft CCP/EA) was prepared to guide the management of Pocosin Lakes National Wildlife Refuge in Tyrrell, Washington, and Hyde Counties, North Carolina. The Draft CCP/EA outlines programs and corresponding resource needs for the next 15 years, as mandated by the National Wildlife Refuge Improvement Act of 1997.

In preparation for this Draft CCP/EA, a biological review of the refuge's wildlife and habitat management program was conducted. The biological review team was composed of biologists from Federal and State agencies and non-governmental organizations that have an interest in the refuge. The staff held six public scoping meetings to solicit comments from the public. Another round of public meetings was held to solicit public reaction to the proposed alternatives.

The Service developed and analyzed four alternatives. Alternative 1, also called the "No Action" alternative, is the baseline or status quo of refuge programs and is usually a continuation of current planning objectives and management strategies. The refuge currently manages its impoundments very intensively by controlling water levels and vegetation to create optimum habitat for migrating waterfowl. It also manages pine forests and marshes with prescribed fire. Waterfowl are surveyed on a routine basis. The refuge has a visitor center, which includes an auditorium and indoor and outdoor classrooms, but depends on volunteers and cooperating agency personnel to staff and maintain the center. With regard to public use, each of the priority public uses as defined in the National Wildlife Refuge System Improvement Act of 1977 (e.g., hunting, fishing, wildlife observation, wildlife photography, and environmental education and interpretation) is encouraged. The staff conducts a limited number of environmental education and interpretation programs. There are eight staff members (7.5 full-time equivalents) dedicated to refuge management and eight staff members (7.5 full-time equivalents) dedicated to fire management.

Alternative 2, the proposed alternative, would allow for moderate program increases to address the refuge priorities. The refuge would manage its impoundments very intensively by controlling water levels and vegetation to create optimum habitat for migrating waterfowl. It would also manage pine forests and marshes with prescribed fire and would manage the vegetative composition of habitats in selected areas. Waterfowl would be surveyed on a routine basis. The staff would develop inventory plans for all species and implement them in selected habitats. The staff would develop and implement a black bear management plan. The staff would maintain the visitor center with volunteers and cooperating agency personnel supplementing refuge personnel. There would be eighteen staff members (17.5 full-time equivalents) dedicated to refuge management and eight staff members (7.5 full-time equivalents) dedicated to fire management. The volunteer program would be expanded to recruit volunteers to contribute 4,000 hours of service. Two workamper pads would be built to attract volunteers with recreational vehicles. The six priority public uses would be allowed and the staff would conduct environmental education and interpretation programs to meet local needs.

Alternative 3 would allow substantial program increases. The refuge would manage its impoundments very intensively by controlling water levels and vegetation to create optimum habitat for migrating waterfowl. It would also manage pine forests and marshes with prescribed fire and would manage the vegetative composition of habitats on the entire refuge. Waterfowl would be surveyed on a routine basis. The staff would develop inventory plans for all species and implement them over the entire refuge. The staff would develop and implement a black bear management plan. The staff would maintain the visitor center with volunteers and cooperating agency personnel supplementing refuge personnel. There would be twenty-five staff members (25 full-time equivalents) dedicated to refuge management and seven staff members (7 full-time equivalents) dedicated to fire

management. The refuge would conduct forest management and hydrology restoration by contract. The volunteer program would be expanded to recruit volunteers to contribute 10,000 hours of service. Eight workamper pads would be built to attract volunteers with recreational vehicles. The six priority public uses would be allowed and the staff would conduct environmental education and interpretation programs to meet local needs and expand outreach to the communities.

Alternative 4 would maintain the refuge in caretaker status. The refuge would manage its impoundments very intensively by controlling water levels and vegetation to create optimum habitat for migrating waterfowl. It would manage pine forests and marshes with prescribed fire. Waterfowl would be surveyed on a routine basis. The visitor center would depend on volunteers and cooperating agency personnel to staff and maintain it. There would be four staff members (3.5 full-time equivalents) dedicated to refuge management and eight staff members (7.5 full-time equivalents) dedicated to fire management. The six priority public uses would be allowed; however, the staff would not conduct any environmental education and interpretation programs.

# SECTION A. DRAFT COMPREHENSIVE CONSERVATION PLAN

# I. Background

#### INTRODUCTION

This Draft Comprehensive Conservation Plan and Environmental Assessment (Draft CCP/EA) was prepared to provide a foundation for the management and use of Pocosin Lakes National Wildlife Refuge in Tyrrell, Washington, and Hyde Counties, North Carolina. The Draft CCP/EA is a guide for the refuge's management programs and actions over the next 15 years.

The Service developed this Draft CCP/EA in compliance with the National Wildlife Refuge System Improvement Act of 1997 and Part 602 (National Wildlife Refuge System Planning) of the Fish and Wildlife Service Manual. The actions described herein also meet the requirements of the National Environmental Policy Act of 1969. The staff complied with this Act through the involvement of the public and the incorporation of the EA (Section B), with a description of the alternatives considered and an analysis of the environmental consequences of the alternatives (Section B, Chapters III and IV). When final, the CCP will strive to achieve the vision and purposes of Pocosin Lakes National Wildlife Refuge.

A planning team, consisting of representatives from various Service programs, including Refuges, Fisheries, Ecological Services, Realty and Migratory Birds, prepared the Draft CCP/EA. The planning team incorporated the input of State agencies, non-governmentel organizations, local citizens, and the general public through a series of stakeholder and public scoping meetings. This public involvement and the planning process itself are described in the Plan Development section.

The Draft CCP/EA represents the Service's proposed alternative, which is being put forth fter considering three other alternatives, as described in Section B. After reviewing a wide range of public comments and management needs, the planning team developed these alternatives in an attempt to determine how to best meet the goals and objectives of Pocosin Lakes National Wildlife Refuge.

#### PURPOSE AND NEED FOR THE PLAN

The purpose of this Draft CCP/EA is to identify the role that Pocosin Lakes National Wildlife Refuge will play in support of the mission of the National Wildlife Refuge System, and to provide long-term guidance to the refuge's management programs and activities for the next 15 years.

# The plan will:

- provide a clear statement of the desired future conditions when refuge purposes and goals are accomplished;
- provide refuge neighbors and visitors with a clear understanding of the management actions on the refuge;
- ensure management of the refuge reflects policies and goals of the Refuge System;
- ensure refuge management is consistent with Federal, State, and local plans;
- provide long-term continuity in refuge management; and
- provide a basis for operation, maintenance, and capital improvement budget requests.

Perhaps the greatest need of the Service is to communicate with the public and include public participation in its efforts to carry out the mission of the National Wildlife Refuge System. Many agencies, organizations, institutions, businesses, and private citizens have developed relationships with the Service to advance the goals of the Refuge System. This Draft CCP/EA supports the following: Partners in Flight Initiative, South Atlantic Coastal Plain Migratory Bird Conservation Plan, North American Waterfowl Management Plan, Western Hemisphere Shorebird Reserve Network, and National Wetlands Priority Conservation Plan.

#### U.S. FISH AND WILDLIFE SERVICE

The U.S. Fish and Wildlife Service is the primary Federal agency responsible for the conservation, protection, and enhancement of the Nation's fish and wildlife populations and their habitats. Although the Service shares some conservation responsibilities with other Federal, State, Tribal, local, and private entities, it has specific trustee obligations for migratory birds, threatened and endangered species, anadromous fish, and certain marine mammals. In addition, the Service administers a national network of lands and waters for the management and protection of these resources.

As part of its mission, the Service manages more than 540 national wildlife refuges covering over 93 million acres. These areas comprise the National Wildlife Refuge System, the world's largest collection of lands and waters specifically managed for fish and wildlife. The majority of these lands (77 million acres) is in Alaska. The remaining 16 million acres are spread across the other 49 states and several island territories.

# **NATIONAL WILDLIFE REFUGE SYSTEM**

The mission of the Refuge System, as defined by the National Wildlife Refuge System Improvement Act of 1997, is:

... to administer a national network of lands and waters for the conservation, management, and where appropriate, restoration of the fish, wildlife and plant resources and their habitats within the United States for the benefit of present and future generations of Americans.

The National Wildlife Refuge System Improvement Act of 1997 established, for the first time, a clear mission of wildlife conservation for the Refuge System. The Act states that the Service shall manage each refuge to:

- Fulfill the mission of the Refuge System;
- Fulfill the individual purposes of each refuge;
- Consider the needs of fish and wildlife first;
- Fulfill the requirement of developing a comprehensive conservation plan for each unit of the Refuge System, and fully involve the public in the preparation of these plans;
- Maintain the biological integrity, diversity, and environmental health of the Refuge System;
- Recognize that wildlife-dependent recreation activities, including hunting, fishing, wildlife
  observation, wildlife photography, and environmental education and interpretation, are
  legitimate and priority public uses; and
- Retain the authority of refuge managers to determine compatible public uses.

Following the passage of the Act in 1997, the Service immediately began efforts to carry out the direction of the new legislation, including the preparation of comprehensive conservation plans for all refuges. The development of these plans is now ongoing nationally. Consistent with the Act, all refuge comprehensive conservation plans are being prepared in conjunction with public involvement, and each refuge must complete its own plan within a 15-year schedule.

Approximately 36.7 million people visited the country's national wildlife refuges in 2004, mostly to observe wildlife in their natural habitats. As this visitation continues to grow, substantial economic benefits are being generated to the local communities that surround the refuges. Economists have reported that national wildlife refuge visitors contribute more than \$1.37 billion annually to the regional economies (U.S. Fish and Wildlife Service 2005). In addition, the National Survey of Fishing, Hunting, and Wildlife Associated Recreation reports that nearly 40 percent of the country's adults spent \$108 billion on wildlife-related recreational pursuits in 2001 (U.S. Fish and Wildlife Service 2001).

Volunteerism continues to be a major contributor to the successes of the Refuge System. In 1998, volunteers contributed more than 1.5 million person-hours on the refuges nationwide, a service valued at more than \$20.6 million.

The wildlife and habitat vision for national wildlife refuges stresses that wildlife comes first; that ecosystems, biodiversity, and wilderness are vital concepts in refuge management; that refuges must be healthy and growth must be strategic; and that the Refuge System serves as a model for habitat management with broad participation from others.

#### **LEGAL POLICY CONTEXT**

A variety of international treaties, Federal laws and regulations, Department and Service Policies, and Presidential executive orders guide the administration of Pocosin Lakes National Wildlife Refuge. The documents and acts listed in Appendix III contain management options under the refuge's establishing authority and the National Wildlife Refuge System Administration Act of 1966 and National Wildlife Refuge System Improvement Act of 1997 (the legal and policy guidance for the operation of national wildlife refuges).

# NATIONAL CONSERVATION PLANS AND INITIATIVES

Along with the Service's legal mandates and initiatives, other planning activities directly influence the development of the comprehensive conservation plan. Various groups and agencies develop and coordinate planning initiatives involving Federal, State, and local agencies; local communities, non-governmental organizations, and private individuals to help restore habitats for fish and wildlife on and off public lands.

The Service is initiating cooperative partnerships in an effort to reduce the declining trend in biological diversity. Biological planning for species groups targeted in this plan reflects the North American Waterfowl Management Plan. The North American Waterfowl Management Plan of 1986 brings together international teams of biologists from private and government organizations from Canada and the United States. The partnerships, called joint ventures, are working to restore waterfowl and other migratory bird populations to the levels of the early 1970s by protecting about 6 million acres of priority wetland habitats from the Gulf of Mexico to the Canadian Arctic.

The United States Shorebird Conservation Plan and Waterbirds for the Americas outline approaches to conserving those species groups. Restoration of migratory songbird populations is a high priority of the Partners in Flight Plan. It also provides strategies for conserving and managing wintering, breeding, and migration habitat for mid-continental wood duck and colonial bird populations.

The Partners in Flight Plan emphasizes land bird species as a priority for conservation. Habitat loss, population trends, and the vulnerability of species and habitats to threats are all factors used in the priority ranking of species. Further, biologists have identified priority species for each habitat type from which they will determine population and habitat objectives and conservation actions. This list of priority species, objectives, and conservation actions will aid migratory bird management on the refuge.

The Farm Bill programs administered by the United States Department of Agriculture provide costshare funding and technical assistance to private landowners to install and manage conservation practices on working farms and forests, restoring cropland to natural habitats. The programs provide opportunities for landowners in the vicinity of national wildlife refuges to manage their land better as wildlife habitat or protect it with easements.

# **RELATIONSHIP TO STATE PARTNERS**

A provision of the National Wildlife Refuge System Improvement Act of 1997, and subsequent agency policy, is that the Service shall ensure timely and effective cooperation and collaboration with other Federal agencies and State fish and wildlife agencies during the course of acquiring and managing refuges. This cooperation is essential in providing the foundation for the protection and management of fish and wildlife throughout the United States.

The North Carolina Wildlife Resources Commission is the State-partnering agency with the Service, charged with enforcement responsibilities for migratory birds and endangered species, as well as managing the State's natural resources. The Commission also manages approximately 1.8 million acres of game lands in North Carolina.

The Commission coordinates the state's wildlife conservation program and provides public recreation opportunities, including an extensive hunting and fishing program, on several game lands and from several boat ramps located near Pocosin Lakes National Wildlife Refuge. The agency's participation and contribution throughout this comprehensive conservation planning process has been valuable, and it is continuing its work with the Service to provide ongoing opportunities for an open dialogue with the public to improve the condition of fish and wildlife populations in North Carolina. Not only has the agency participated in biological reviews, stakeholder meetings, and field reviews as part of the planning process, it is also an active partner in annual hunt coordination planning and various wildlife and habitat surveys. Pocosin Lakes National Wildlife Refuge provided hunting opportunities for deer and waterfowl in cooperation with the agency. A key part of the comprehensive conservation planning process is the integration of common mission objectives between the Service and the North Carolina Wildlife Resources Commission, where appropriate.

# II. Refuge Overview

#### INTRODUCTION

#### LOCATION

Pocosin Lakes National Wildlife Refuge is in Tyrrell, Washington, and Hyde Counties, North Carolina (Figure 1). The Service named the refuge for the pocosin habitat that dominates the landscape and the lakes that occur within the pocosin. A pocosin is a swamp on a hill dominated by a dense, shrubby plant community and deep organic soil. The population of Tyrrell County is 4,419; the population of Washington County is 13,723; and the population of Hyde County is 5,826. The eastern edge of the refuge is on the Alligator River, just west of the Alligator River National Wildlife Refuge, and 47 miles west of the Atlantic Ocean. The northern edge of the refuge is U.S. Highway 64, four miles south of Albemarle Sound. The western edge of the refuge is just east of North Carolina Highway 45. The southern edge of the refuge is on the Intracoastal Waterway, four miles north of Mattamuskeet National Wildlife Refuge. This region is part of the physiographic area known as the South Atlantic Coastal Plain and the Fish and Wildlife Service administrative ecosystem known as the Roanoke-Tar-Neuse-Cape Fear Ecosystem.

#### **ESTABLISHMENT**

Congress established the 12,000-acre Pungo National Wildlife Refuge in 1963 by the authority of the Migratory Bird Conservation Act of 1929 and the Fish and Wildlife Act of 1956. The Service established the Pocosin Lakes National Wildlife Refuge in 1990 and made the Pungo Refuge a unit of the refuge. The refuge now includes 110,106 acres.

#### **REFUGE HISTORY AND PURPOSES**

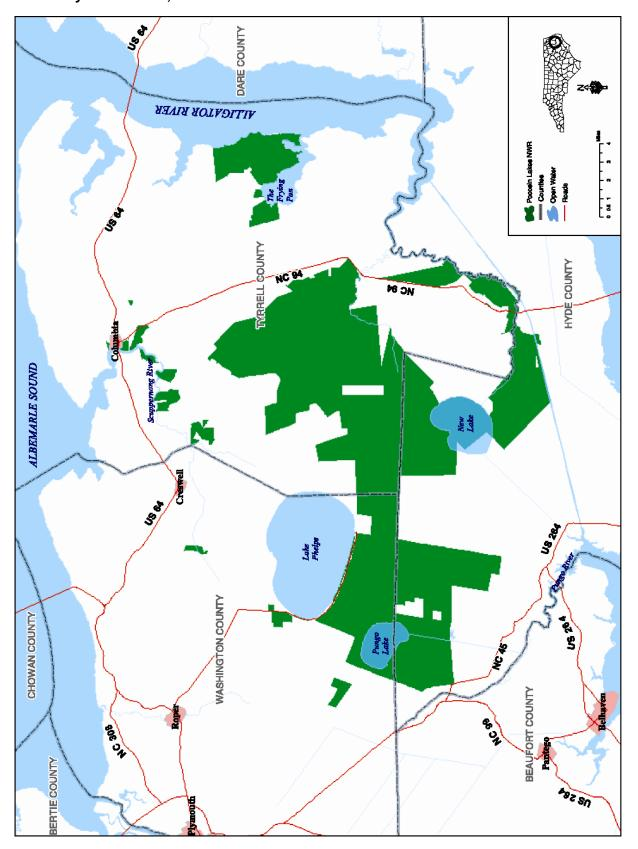
#### **HISTORY**

The refuge's complete acquisition history is in Table 1.

Table 1. Pocosin Lakes National Wildlife Refuge acquisition history

| DATE  | TRACTS | ACRES      | COST        | COST<br>ACRE | TOTAL<br>ACREAGE | TOTAL<br>COST |
|-------|--------|------------|-------------|--------------|------------------|---------------|
| 1990  | 1      | 89,658.00  | \$0         | \$0          | 89,658.00        | \$0           |
| 1991  | 3      | 19,465.37  | \$1,682,158 | \$93.14      | 109,123.37       | \$1,682,158   |
| 1993  | 1      | 55.53      | \$0         | \$0          | 109,178.90       | \$1,682,158   |
| 1994  | 1      | 879.32     | \$0         | \$0          | 110,058.22       | \$1,682,158   |
| 1999  | 2      | 48.32      | \$0         | \$0          | 110,106.54       | \$1,682,158   |
| Total | 8      | 110,106.54 | \$1,682,158 | \$15.27      |                  |               |

Figure 1. The location of Pocosin Lakes National Wildlife Refuge in Tyrrell, Washington, and Hyde Counties, North Carolina



# **PURPOSES**

The purpose of Pocosin Lakes National Wildlife Refuge, as reflected in the legislation under which Congress authorized the refuge and the refuge has acquired land, is to protect and conserve migratory birds and other wildlife resources through the protection of wetlands, in accordance with the following laws:

...for use as an inviolate sanctuary, or for any other management purpose, for migratory birds... 16 U.S.C. Sec. 664 (Migratory Bird Conservation Act of 1929);

...for the conservation of the wetlands of the Nation in order to maintain the public benefits they provide and to help fulfill international obligations contained in various migratory bird treaties and conventions... 16 U.S.C. Sec 3901 (b) 100 Stat. 3583 (Emergency Wetland Resources Act of 1986)

...for the development, advancement, management, conservation, and protection of fish and wildlife resources... 16 U.S.C. Sec 742f(a)(4) (Fish and Wildlife Act of 1956)

...for the benefit of the United States Fish and Wildlife Service in performing its activities and services. Such acceptance may be subject to the terms of any restriction or affirmative covenant or condition of servitude... 16 U.S.C. Sec 742f(a)(4) (Fish and Wildlife Act of 1956)

The following objectives for the refuge were established in the Interim Management Plan completed soon after the establishment of Pocosin Lakes Refuge:

- 1. to protect and enhance habitat for those species which are classified as endangered, threatened, or of special concern;
- 2. to protect and restore wetlands which will contribute to the Presidential Initiative of "No Net Loss of Wetlands:"
- to protect the watershed of nearby lakes, rivers and estuaries which support recreational and commercial fisheries and which provide wintering habitat for Canada geese, snow geese, tundra swans, and a variety of ducks;
- 4. to protect organic soils and pocosin wetlands from wildfires;
- 5. to protect and enhance production habitat for wood ducks and songbirds and winter habitat for other waterfowl; and
- 6. to provide opportunities for wildlife-dependent interpretation, outdoor recreation, and environmental education.

The North American Waterfowl Management Plan's Atlantic Coast Joint Venture office, working through a collaborative effort with private, State, and Federal agencies, has established certain habitat objectives for the physiographic area.

#### SPECIAL DESIGNATIONS

The North Carolina Natural Heritage Program has designated most of the refuge, with the exception of cropland, moist-soil areas, and the shop area, as a "Significant Natural Heritage Area." The Nature Conservancy ranks certain vegetative communities as imperiled or rare (Table 2).

The North Carolina Division of Water Quality has designated several water bodies in the vicinity of Pocosin Lakes National Wildlife Refuge as outstanding resource waters or high-quality waters (Table 2).

The North Carolina Division of Marine Fisheries has designated several streams and water bodies within and off the eastern border of the refuge as anadromous fish spawning habitats.

Table 2. The Nature Conservancy ranking of vegetative communities of Pocosin Lakes National Wildlife Refuge

| Vegetative Community                 | State Rank | Global Rank |
|--------------------------------------|------------|-------------|
| Nonriverine Wet Hardwood Forest      | S1         | G1          |
| Peatland Atlantic White Cedar Forest | S2         | G2          |
| Nonriverine Swamp Forest             | S2, S3     | G2, G3      |
| Low Pocosin                          | S2         | G3          |

S1 = Critically imperiled in North Carolina because of extreme rarity or otherwise very vulnerable to extirpation in the state.

#### **ECOSYSTEM CONTEXT**

Pocosin Lakes National Wildlife Refuge lies within a physiographic area known as the South Atlantic Coastal Plain (Figure 2). The South Atlantic Coastal Plain was once a 25-million-hectare (62-million-acre) complex of forested wetlands and uplands, dunes, and marshes that extended from Florida to North Carolina. Historically, the extent and duration of seasonal flooding along the ecosystem's rivers fluctuated annually, recharging the South Atlantic Coastal Plain's aquatic systems, creating a rich diversity of dynamic habitats that supported a vast array of fish and wildlife resources. The natural hydrology of nonriverine wetlands maintained saturated conditions in mineral and organic soils. Precipitation in excess of the soil's storage capacity ran off of the surface in sheet flow to area streams and water bodies.

The refuge is one of the ten national wildlife refuges in eastern North Carolina. Those ten national wildlife refuges – Alligator River, Pea Island, Cedar Island, Currituck, Great Dismal Swamp, Mackay Island, Mattamuskeet, Roanoke River, Pocosin Lakes, Swanquarter – and the Back Bay National Wildlife Refuge in Virginia are all located in the watersheds of the Roanoke, Tar, Neuse, and Cape Fear Rivers, which has been designated as Ecosystem Unit # 34, the Roanoke-Tar-Neuse- Cape Fear Ecosystem, by the Fish and Wildlife Service.

S2 = Imperiled in North Carolina because of rarity or otherwise very vulnerable to extirpation in the state.

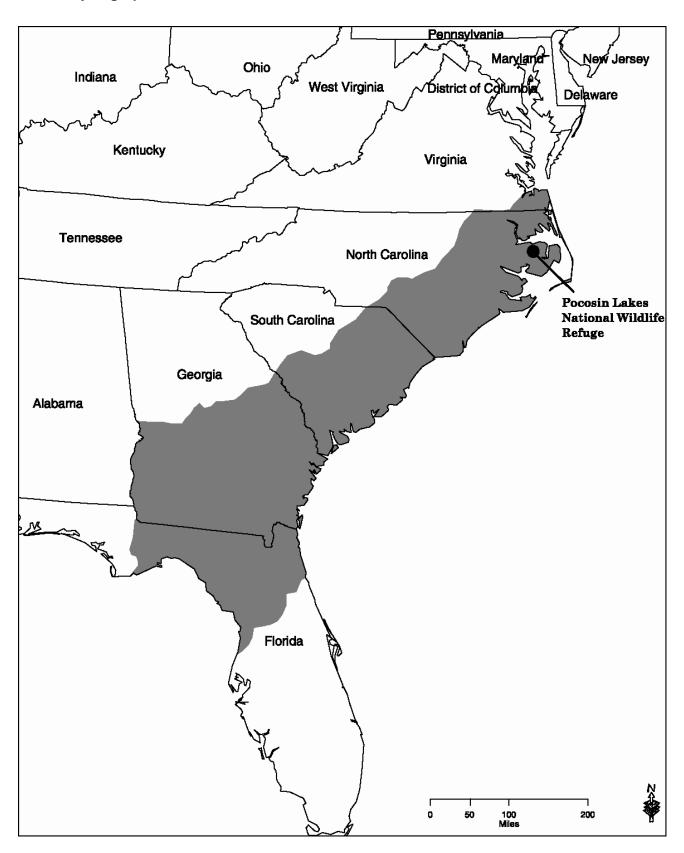
S3 = Rare or uncommon in North Carolina.

G1 = Critically imperiled globally because of extreme rarity or otherwise very vulnerable to extinction throughout its range.

G2 = Imperiled globally because of rarity or otherwise very vulnerable to extinction throughout its range.

G3 = Either very rare or local throughout its range, or found locally in a restricted area.

Figure 2. Pocosin Lakes National Wildlife Refuge in the South Atlantic Coastal Plain Physiographic Area.



# **REGIONAL CONSERVATION PLANS AND INITIATIVES**

Along with the Service's legal mandates and initiatives, other planning activities directly influence the development of the comprehensive conservation plan. Various groups and agencies develop and coordinate planning initiatives involving regional, state, and local agencies; local communities; non-governmental organizations; and private individuals to help restore habitats for fish and wildlife on and off public lands.

The Service is initiating cooperative partnerships in an effort to reduce the declining trend in biological diversity. Biological planning for species groups targeted in this plan reflect the North American Waterfowl Management Plan, which includes the Atlantic Coast Joint Venture, the Joint Venture between North Carolina Wildlife Resources Commission and Fish and Wildlife Service, Partners in Flight Plan, and the South Atlantic Migratory Bird Initiative.

The Atlantic Coast Joint Venture focus is that of the middle and upper Atlantic coast. Within the Atlantic Coast Joint Venture is the joint venture formed between the North Carolina Wildlife Resources Commission, the Fish and Wildlife Service, and private conservation organizations.

The South Atlantic Coastal Plain serves as a primary migration habitat for migratory songbirds returning from Central and South America. It also provides wintering, breeding, and migration habitat for midcontinental wood duck and colonial bird populations. Restoration of migratory songbird populations is a high priority of the Partners in Flight Plan for the South Atlantic Physiographic Region.

The Partners in Flight Plan emphasizes land bird species as a priority for conservation. Habitat loss, population trends, and the vulnerability of species and habitats to threats are all factors used in the priority ranking of species. Further, biologists from local offices of the Service; the North Carolina Wildlife Resources Commission; and conservation organizations, such as Audubon Society and The Nature Conservancy, have identified priority species for each habitat type from which they will determine population and habitat objectives and conservation actions. This list of priority species, objectives, and conservation actions will aid migratory bird management on the refuge.

The Farm Bill programs administered by the U.S. Department of Agriculture each have State level plans and priority ranking systems in which the Service has input. The Service also utilizes those programs to assist private landowners in the vicinity of national wildlife refuges to manage habitat for wildlife or protect their land with easements.

The North Carolina Wildlife Resources Commission has its own Comprehensive Wildlife Conservation Strategy to help direct the State's allocation of funds from the federally funded State Working Grants Program. The Service has provided input to the development and execution of the strategy.

# **ECOLOGICAL THREATS AND PROBLEMS**

#### FOREST AND FRAGMENTATION

The South Atlantic Coastal Plain has changed markedly over the last 100 years as civilization spread throughout the area. It has been estimated that 40 percent of the natural vegetation has been lost to land conversion. The greatest changes to the landscape have been in the form of land clearing for agriculture and urban development (Hunter et al., 2001).

Although these changes have allowed people to settle and earn a living in the area, they have had a tremendous effect on biological diversity, biological integrity, and environmental health of the South Atlantic Coastal Plain. Development has reduced vast areas of bottomland hardwood forests to forest fragments, ranging in size from very small tracts of limited functional value to a few large areas that have maintained many of the original functions and values of forested habitats. Severe fragmentation has resulted in a substantial decline in biological diversity and integrity. Animal species endemic to the South Atlantic Coastal Plain that have become extinct, threatened, or endangered include the red wolf and Bachman's sparrow (Table 3).

Table 3. Federally threatened and endangered animal species that occur on the South Atlantic Coastal Plain in North Carolina

| Region        | Status     | Common Name               | Scientific Name            |
|---------------|------------|---------------------------|----------------------------|
| Coastal Plain | Endangered | Manatee, West Indian      | Trichechus manatus         |
| Coastal Plain | Endangered | Sea Turtle, Hawksbill     | Eretmochelys imbricata     |
| Coastal Plain | Endangered | Sea Turtle, Kemp's Ridley | Lepidochelys kempii        |
| Coastal Plain | Endangered | Sea Turtle, Leatherback   | Dermochelys coriacea       |
| Coastal Plain | Endangered | Stork, Wood               | Mycteria americana         |
| Coastal Plain | Endangered | Sturgeon, Shortnose       | Acipenser brevirostrum     |
| Coastal Plain | Endangered | Tern, Roseate             | Sterna dougallii           |
| Coastal Plain | Endangered | Whale, Finback            | Balaenoptera physalus      |
| Coastal Plain | Endangered | Whale, Humpback           | Megaptera novaeangliae     |
| Coastal Plain | Endangered | Whale, Right              | Balaena glacialis          |
| Coastal Plain | Endangered | Whale, Sea                | Balaenoptera borealis      |
| Coastal Plain | Endangered | Whale, Sperm              | Physeter catodon           |
| Coastal Plain | Endangered | Wolf, Red                 | Canis rufus                |
| Coastal Plain | Endangered | Woodpecker, Red-cockaded  | Picoides borealis          |
| Coastal Plain | Threatened | Alligator, American       | Alligator mississippiensis |
| Coastal Plain | Threatened | Eagle, Bald               | Haliaeetus leucocephalus   |
| Coastal Plain | Threatened | Plover, Piping            | Charadrius melodus         |
| Coastal Plain | Threatened | Sea Turtle, Green         | Chelonia mydas             |
| Coastal Plain | Threatened | Sea Turtle, Loggerhead    | Caretta caretta            |
| Coastal Plain | Threatened | Silverside, Waccamaw      | Menidia extensa            |
| Coastal Plain | Endangered | Sparrow, Bachman's        | Aimophila aestivalis       |

Breeding bird surveys show continuing declines in species and species populations. The avian species most adversely affected by fragmentation and habitat degradation include those that are area-sensitive (dependent on large continuous blocks of hardwood forest); those that depend on forest interiors; those that depend on special habitat requirements, such as mature forests or a particular food source; and/or those that depend on good water quality. Increased nest parasitism from brown-headed cowbirds is also common in fragmented forests.

More that 300 species of breeding migratory songbirds are found in the region. Some of these species, including Swainson's warbler, prothonotary warbler, swallow-tailed kites, wood thrush, and cerulean warbler, have declined substantially and need the benefits of large forested blocks to recover and sustain their existence.

Fragmentation has also brought the forest edge and brown-headed cowbird (a seed-eating bird common in agricultural areas) closer to the natural nesting sites of many forest interior-nesting birds. The brown-headed cowbird is a parasitic nester that lays eggs in the nests of other birds, rather than building a nest of its own. Nestling cowbirds are typically bigger and more aggressive and outcompete the young of the species building the nest. This results in poor reproductive success and declining populations of forest interior-nesting species that are forced to nest near forest edges.

Fragmentation of bottomland hardwood forests has left many of the remaining forested tracts surrounded by a sea of agricultural lands. Intensive agriculture has removed most of the forested corridors along sloughs that formerly connected the forest patches. The loss of connectivity between the remaining forested tracts hinders the movement of wildlife between tracts and reduces the functional values of many remaining smaller forest tracts. The lost connections also result in a loss of gene flow. Restoring the connections to allow gene flow and reestablish travel corridors is particularly important for some wide-ranging species such as the black bear and red wolf.

# ALTERATIONS TO HYDROLOGY

In addition to the loss of vast acreage of bottomland forested wetlands, there have been substantial alterations in the region's hydrology due to managed stream flows from flood control and hydroelectric power generation reservoirs, drainage ditches, river channel modification, flood control levees, deforestation, and degradation to aquatic systems from excessive sedimentation, contaminants, and urban development.

The natural hydrology of a region is directly responsible for the connectedness of forested wetlands and indirectly responsible for the complexity and diversity of habitats through its effects on topography and soils. Natural resource managers recognize the importance of dynamic hydrology to forested wetlands and waterfowl-habitat relationships (Fredrickson and Heitmeyer 1988).

Instead of natural hydrology, large-scale man-made hydrological alterations have changed the spatial and temporal patterns of flooding throughout the entire South Atlantic Coastal Plain. In addition, these alterations have modified both the extent and duration of annual seasonal flooding. The alteration of this annual flooding regime has had a tremendous effect on the forested wetlands and their associated wetland-dependent species. Specifically, the combination of managed stream flows and drainage ditches in bottomland forests exposes the forests to more frequent flooding than occurs naturally, drains back swamps through natural levees, and floods the back swamps at low flows through the ditches.

In view of the hydrologic changes, it is very difficult, if not impossible, to fully emulate and reconstruct the structure and functions of a natural wetland. According to Mitsch and Gosselink (1993), restoration of wetland functions is especially difficult since wetlands depend on a dynamic interface of hydrologic regimes to maintain water, vegetation, and animal complexes and processes.

# SILTATION OF AQUATIC ECOSYSTEMS

Siltation from deforestation and hydrologic alteration has degraded aquatic systems, including lakes, rivers, sloughs and bayous. Clearing of bottomland hardwood forests has led to an accelerated accumulation of sediments and contaminants in all aquatic systems. Sediment now fills many water bodies, greatly reducing their surface area and depth. It also reduces light penetration in shallow water and the growth of submerged aquatic vegetation growing in the water. Concurrently, the non-point source runoff of excess nutrients and contaminants is threatening the area's remaining aquatic resources. Six species of federally threatened aquatic organisms and twelve species of federally endangered aquatic species occur in North Carolina and Virginia.

Hydrologic alterations have basically eliminated the geomorphologic processes that created oxbow lakes, sloughs, and river meander scars. Consequently, the protection, conservation, and restoration of these aquatic resources take on an added importance in light of the alterations associated with flood control and navigation.

#### PROLIFERATION OF INVASIVE AQUATIC PLANTS

Compounding the problems faced by aquatic systems is the growing threat from invasive aquatic vegetation. Static water levels caused by the lack of annual flooding and reduced water depths resulting from excessive sedimentation have created conditions favorable for the establishment and proliferation of several species of invasive aquatic plants. Additionally, the introduction of exotic (nonnative) vegetation capable of aggressive growth is further threatening viability of aquatic systems. These invasive aquatic species threaten the natural aquatic vegetation important to aquatic systems, and choke waterways to a degree that limits biodiversity and often prevents recreational use.

# **CONSERVATION PRIORITIES**

The declines in the South Atlantic Coastal Plain's bottomland hardwood forests and their associated fish and wildlife resources have prompted the Service to designate these forest systems as areas of special concern. A collaborative effort involving private, State, and Federal conservation partners is now underway to implement a variety of tools to restore the functions and values of wetlands in the South Atlantic Coastal Plain. The goal is to prioritize and manage wetlands to most effectively maintain and possibly restore the biological diversity in the South Atlantic Coastal Plain. Some areas are prioritized as focus areas for reforestation.

Conservation agencies and organizations have initiated several coordinated efforts to set priorities and establish focus areas to overcome the impacts of hydrologic changes and forest fragmentation. A cooperative private-State-Federal partnership, known as the North American Waterfowl Management Plan, Atlantic Coast Joint Venture, was established in 1986 to help provide sufficient wintering waterfowl habitat throughout the Atlantic Coastal Plain.

The initial Atlantic Coast Joint Venture effort for waterfowl has expanded to also establish breeding bird objectives for shorebirds, marsh birds, wading birds, and neotropical migratory songbirds. The Atlantic Coast Joint Venture is working with the U.S. Shorebird Conservation Working Group to

establish step-down objectives for shorebird foraging habitat for the fall and spring migration period throughout the South Atlantic Coastal Plain.

Partners in Flight has developed bird conservation plans to focus a number of private, State, and Federal restoration programs into specific areas in an effort to provide maximum program benefits for neotropical migratory songbirds. The goal of this collaborative restoration effort is to provide islands or blocks of habitat in an otherwise highly fragmented landscape. The targeted block sizes of forest habitat range from 10,000 to 100,000 acres. Such areas are large enough to support viable populations of various suites of neotropical migratory interior forest-dwelling songbirds. Of course, these areas will also support other species that depend on large forested blocks. The plans are anchored by existing or proposed State wildlife management areas or national wildlife refuges. These public lands serve as centers of biodiversity that are enhanced and supported by the expansion of blocks of habitat, either through public or private management.

One of the biggest challenges to the management and restoration efforts underway in the South Atlantic Coastal Plain, and one that affects refuges in particular, is the need to meet long-term management objectives that address comprehensive ecosystem needs, including those of wintering migratory waterfowl, neotropical migratory birds, shorebirds, wading birds, threatened and endangered species, large mammals, and other wide-ranging species. Often management for one species or species group conflicts with that of another species or species group. The tendency is to pursue short-term priorities that frequently change as scientific knowledge expands and interests in special resources shift. Land managers must exercise caution to prevent the start-up of management and restoration actions that are difficult to reverse and fail to meet the long-term, comprehensive management needs of the ecosystem or a specific area within the ecosystem. An example might be a tendency to manage the forests on Pocosin Lakes National Wildlife Refuge in an effort to provide habitat for many species of neotropical migratory songbirds that use dense understories of shrubs. Such an approach may overlook the critical habitat needs of other songbirds that prefer forests with sparse understories.

Partners in the Atlantic Coast Joint Venture can only meet their habitat goals through active management of croplands, moist-soil areas, and forested wetlands on both public and private land (Reinecke and Baxter 1996). Biologists must actively manage land (i.e., vegetation manipulation and hydrology restoration) to compensate for the spatial and temporal habitat changes that deforestation and hydrologic alterations have caused throughout the South Atlantic Coastal Plain. Properly managed, the Pocosin Lakes National Wildlife Refuge will make a substantial contribution to meeting the objectives of the Atlantic Coast Joint Venture. Setting habitat and species objectives from the perspective of the South Atlantic Coastal Plain is advantageous, because it looks at the big picture and enables managers to plan and provide habitat for a diversity of species throughout their range.

Although forest stand management is probably the best solution for restoring the vast forests in the region, land managers must remember that hydrology (i.e., flooding) drives the ecological system in the South Atlantic Coastal Plain. The plant and animal community throughout the South Atlantic Coastal Plain is dependent upon the hydrologic cycle. It is incumbent upon land managers to manage hydrology in an effort to restore the ecological diversity that once characterized the South Atlantic Coastal Plain. Refuges can install impoundments and structures to control and manage water in an effort to mimic historic flood cycles and to meet wildlife habitat objectives.

# PHYSICAL RESOURCES

#### CLIMATE

Since the flow of air over North Carolina is predominantly from west to east, the continental influence has a great influence on precipitation patterns while the maritime influence affects climatological factors, such as length of growing season. The Gulf Stream current flows only a short distance off the North Carolina coast. Its direct effects are limited by the fact that the prevailing winds in winter are from the southwest most of the year and from the northeast in the winter

Lows usually form along the coast as "Cape Hatteras lows" and then move north along the coast. Winter's low-pressure storms are usually more intense because of the large north-to-south contrasts.

Winter's storms bring prolonged periods of steady rain and are responsible for most of the winter precipitation. The forms of precipitation in spring begin to change from these steady rains to occasional thunderstorms. The Gulf of Mexico's warm, moist air produces warm, humid weather throughout the summer. Rainfall comes from occasional thunderstorms that occur on an average of 45 days. Autumn is slightly drier than the other three seasons and is to many people the most pleasant with its many clear, warm days and cool nights with relatively little rain. This weather usually lasts from October through December.

Occasional hurricanes do have major impacts on Tyrrell, Washington, and Hyde Counties. The storms usually pass off the coast east of the Pocosin Lakes Refuge, but may bring large quantities of rain to the refuge. Most North Carolina tornadoes occur in the Piedmont and the interior of the coastal plain, which spares Tyrrell, Washington, and Hyde Counties.

The average annual precipitation is 51.51 inches, and the average snowfall is 4.2 inches. Snow accumulations of more than 1 inch for more than a day are rare. Rainfall is evenly distributed throughout the year without a pronounced wet or dry season: average monthly rainfall ranges from 3.10 in April and November to 6.39 in July. Eight months have average precipitation between four and six inches. Of the total annual precipitation, about 30 inches usually falls in April through September. The growing season for most crops falls within this period.

The average relative humidity in mid-afternoon is about 60 percent. Humidity is higher at night, and the average at dawn is about 85 percent. The sun shines 65 percent of the time in summer and 60 percent in winter. The prevailing wind is from the southwest. Average wind speed is highest, 11 miles per hour, in late winter and early spring. In January the average temperature is 42 degrees, the average daily minimum temperature is 30 degrees and the average daily maximum is 53 degrees. In July the average temperature is 78 degrees, the average daily maximum temperature is 89 degrees, and the average daily minimum is 67 degrees.

The average growing season is 192 days long. The average last date of frost in the spring is April 15 and the first frost in the fall is October 25.

# **GEOLOGY**

The Coastal Plain Province lies east of the Piedmont Province. The Piedmont begins at the "Fall Line," which is a broad transition zone where the crystalline rocks of the Piedmont (i.e., the igneous and metamorphic rocks that cause the rapids in the Roanoke River at Roanoke Rapids) become buried by the marine sediments of the Coastal Plain.

Thin beds of Quaternary sediments were deposited on the surface of the Coastal Plain during the past three million years (Riggs and Belknap 1988). This Quaternary history and the resulting surface veneer of unconsolidated sediments directly dictates the general characteristics of the Coastal Plain, including the regional morphology and character of the drainage systems and flooded estuaries, soil types, and potential land use. Quaternary sediments were deposited by the coastal system, which rapidly migrated back and forth across the Coastal Plain-Continental Shelf as sea-level fluctuated in response to repeated episodes of glaciation and deglaciation. Within this rapidly changing coastal system, extremely varied sediments (including gravel, sands, clays, and peat in all possible combinations) were deposited in river, estuarine, barrier island, and continental shelf environments. Thousands of feet of sedimentary rock underlie the refuge with sand and shale closer to the surface and limestone at greater depths.

#### SUBSURFACE RESOURCES

Sand and peat are the only subsurface resources occurring in economic quantities on the refuge. There are no commercial sand pits adjacent to the refuge.

#### SOILS

Soil types identified on the refuge are Pungo muck,\* Belhaven muck,\* Scuppernong muck.\* Ponzer muck,\* Dorovan muck,\* Wasda muck,\* Pettigrew muck,\* Gullrock muck,\* Longshoal muck,\* Arapahoe fine sandy loam,\* Hyde loam,\* Weeksville silt loam,\* Cape Fear loam,\* Portsmouth loam,\* Newholland mucky loamy sand,\* Udorthents (sands), Tomotley fine sandy loam,\* Perquimens silt loam,\* Augusta fine sandy loam, Altavista fine sandy loam, Argent silt loam\*, Seabrook fine sand, Roanoke loam\*, Fortescue silt loam,\* Arapahoe fine sandy loam,\* Conetoe loamy fine sand, Yonges loam,\* Chowan silt loam,\* Wysocking very fine sandy loam,\* and State loamy fine sand (USDA, Soil Conservation service, 1988) (Table 4). Soils with an asterisk are listed as hydric in "Hydric Soils of the United States" (USDA, Soil Conservation Service 1985) (Table 4) and (Figure 3). Hydric soils are . . . "soils that in their undrained condition are saturated, flooded or ponded long enough during the growing season to develop anaerobic conditions that favor the growth and regeneration of hydrophytic (water loving) vegetation" (USDA, Soil Conservation Service 1985). These soils have seasonally high water tables within a foot of the surface of the soil.

Pocosin wetlands are characterized by deep organic soils known as mucks or peats. The depth of organic soil depth over mineral soil, though not evident at the surface, has a tremendous influence on the potential uses of the land. Typically, the deeper the muck surface layer, the shorter the vegetation in the native plant community growing on the soil. The dominant species in the plant communities are dense shrubs tolerant of the wet, acid soils. Tall trees are unable to establish their deep root systems on the deep organic soils. Wind easily topples trees that do grow on the deep organic soils. Over the years, natural selection has favored trees that are shorter. Formation of peat is an ongoing process in areas sufficiently wet to prevent oxidation of organic matter deposited by plants.

Soils with more than 51 inches of muck over mineral soil identified in the refuge are Pungo (66,675 acres; 65 percent of land), Dorovan (3,644 acres; 3.5 percent), and Longshoal (13 acres). The following soils have surface layers of 16 to 51 inches of muck: Belhaven (16,490 acres; 16 percent), Scuppernong (6,179 acres; 5.9 percent), and Ponzer (3,289 acres: 3.1 percent). These six soils make up 95 percent of the terrestrial area of the refuge. They are excessively wet, characterized by layers of peat over mineral soil, and are mostly unsuitable for agriculture (Skaggs et al., 1980, Lilly 1981). Forest productivity is lower on these soils, compared to mineral soils with less than 16 inches of organic soil. With appropriate drainage and bedding, productivity can be increased. However, the refuge would not likely engage extensively in such practices on these deep organic soils due to accelerated oxidation of peat and release of nitrogen and mercury – a negative impact on water quality.

Table 4. Characteristics of soils of Pocosin Lakes National Wildlife Refuge

| Series      | Approximate<br>Acreage | Surface<br>Texture      | Muck<br>Depth | Water Table<br>Depth | Flooding<br>Frequency |
|-------------|------------------------|-------------------------|---------------|----------------------|-----------------------|
| Dorovan     | 3,644                  | Muck                    | 90"           | 0-1'                 | Frequent              |
| Longshoal   | 13                     | Mucky Peat              | 72"           | 0-0.5'               | Frequent              |
| Pungo       | 66,675                 | Muck                    | 65"           | 0-1'                 | Rare                  |
| Belhaven    | 16,490                 | Muck                    | 45"           | 0-1'                 | Rare                  |
| Scuppernong | 6,179                  | Muck                    | 33"           | 0-1'                 | Rare                  |
| Ponzer      | 3,289                  | Muck                    | 30"           | 0-1'                 | Rare                  |
| Wasda       | 710                    | Muck                    | 15"           | 0-1'                 | Rare                  |
| Conaby      | 418                    | Muck                    | 13"           | 0-1'                 | Rare                  |
| Gullrock    | 44                     | Muck                    | 13"           | 0-1'                 | Rare                  |
| Pettigrew   | 539                    | Muck                    | 12"           | 0-1'                 | Rare                  |
| Roper       | 218                    | Muck                    | 10"           | 0-1'                 | Rare                  |
| Hyde        | 1,306                  | Loam                    | None          | 0-1'                 | Rare                  |
| Cape Fear   | 648                    | Loam                    | None          | 0-1'                 | Rare                  |
| Portsmouth  | 635                    | Loam                    | None          | 0-1'                 | Rare                  |
| Perquimens  | 137                    | Loam                    | None          | 0-1'                 | Rare                  |
| Roanoke     | 35                     | Loam                    | None          | 0-1'                 | Never                 |
| Yonges      | 6                      | Loam                    | None          | 0-1'                 | Rare                  |
| Weeksville  | 779                    | Silt Loam               | None          | 0-1'                 | Rare                  |
| Argent      | 41                     | Silt Loam               | None          | 0-1'                 | Rare                  |
| Fortescue   | 37                     | Silt Loam               | None          | 0-0.5'               | Rare                  |
| Chowan      | 2                      | Silt Loam               | None          | 0-0.5'               | Frequent              |
| Tomotley    | 286                    | Fine Sandy<br>Loam      | None          | 0-1'                 | Rare                  |
| Arapahoe    | 33                     | Fine Sandy<br>Loam      | None          | 0-1'                 | Rare                  |
| Wysocking   | 1                      | Very Fine<br>Sandy Loam | None          | 0-1                  | Rare                  |
| Newholland  | 401                    | Mucky Loamy<br>Sand     | None          | 0-1'                 | Rare                  |
| Augusta     | 65                     | Fine Sandy<br>Loam      | None          | 1-2-                 | Never                 |
| Altavista   | 59                     | Fine Loamy<br>Sand      | None          | 1-2-                 | Never                 |
| Seabrook    | 37                     | Fine Sand               | None          | 2-3'                 | Rare                  |
| State       | 1                      | Loamy Fine<br>Sand      | None          | 4-6'                 | Never                 |
| Conetoe     | 7                      | Loamy Fine<br>Sand      | None          | >6'                  | Never                 |
| Udorthents  | 334                    | Sand                    | None          | >6'                  | Rare                  |
| Total Land  | 103,069                |                         |               |                      |                       |
| Water       | 7,000                  |                         |               |                      |                       |
| Total       | 110,069                |                         |               |                      |                       |

ALLIGATOR RIVER NC 84 ALBEMARLE SOUND New Lake Lake Phelps CHOWAN COUNTY Pungo Lake NC 35

Figure 3. Characteristics of soils of Pocosin Lakes National Wildlife Refuge

Four soils (1,929 acres, 1.9 percent) have less than 16 inches of muck over mineral soil: Wasda (710 acres, 0.6 percent), Pettigrew (539 acres), Conaby (418), Roper (218 acres), and Gullrock (44 acres). The native vegetation on these soils is typical of that on mineral soils and the productivity of the soils is similar to mineral soils. When drained, these soils are among the most productive agricultural soils in the area. The USDA, Natural Resources Conservation Service, classifies Wasda, Pettigrew, Conaby, Roper, and Gullrock as prime farmland soils. Part of the refuge farmland is in Conaby muck.

Mineral soils make up 4,850 acres (4.7 percent) of the land area of the refuge. The soil with the largest area is Hyde (1,306 acres mostly in the Frying Pan Unit, 1.2 percent of land area), followed by Weeksville (779 acres), Cape Fear (648), Portsmouth (635), Newholland (401), Udorthents (334), Tomotley (286), Perquimans (137), Augusta (65), Altavista (59), Argent (41), Seabrook (37), Roanoke (35), Fortescue (37), Arapahoe (33), Conetoe (7), Yonges (6), Chowan (2), Wysocking (1), and State (1). Most mineral soils are more productive than organic soils for crops as well as forest trees. Most on the refuge is poorly drained and would grow loblolly pine, bald cypress, Atlantic white cedar, or pond pine, and those underlain by clayey subsoil would be good for bottomland hardwoods, such as water oak, willow oak, and swamp white oak. The USDA, Natural Resources Conservation Service, classifies Altavista, Arapahoe, Augusta, Cape Fear, Conetoe, Fortescue, Hyde, Newholland, Perquimens, Portsmouth, Roanoke, State, Tomotley, Weeksville, Wysocking, and Yonges as prime farmland soils. Part of the refuge cropland is on Newholland, Portsmouth, and Seabrook soils.

The Udorthents, Augusta, Altavista, State, Conetoe, and Seabrook soils are well-drained to droughty and are more suitable for native tree species such as loblolly pine and upland oak species such as white oak and red oak. Udorthents are the dredge spoils from the Intracoastal Waterway and are extremely droughty.

The volume of peat on the Albemarle peninsula is probably less than half the original amount due to the effects of drainage, agriculture, and fire (Lilly 1995). There are descriptions of subsidence greater or equal to 3 feet as a consequence of drainage and agriculture (Ruffin 1861, Dolman and Buol 1967, Lilly 1981, Roberts and Cruikshank 1941, Whitehead and Oaks 1979). In general, drainage of organic soils results in the loss of at least one-third of the peat (Farnham and Finney 1965), and sometime much greater (Dolman and Buol 1967, Lilly 1981). Some of the initial loss in volume is due to mechanical shrinkage (Dolman and Buol 1967, Skaggs et al., 1980). In addition, drainage makes pocosins drier, increasing the frequency and severity of fires. Last, drainage causes peat to oxidize rather than accumulate. If subjected to drainage, fire, and tillage over a long enough period of time, all blackland soils will become mineral soils (Lilly 1981).

#### **HYDROLOGY**

Soil on the refuge is more than 99 percent hydric and is maintained as natural or managed wetlands. These wetlands are in the coastal plain province. Water is the driving force of the Pocosin Lakes Refuge's pocosin, marsh, and hardwood/pine forest communities. Water forms and maintains the wetlands by transporting and redistributing sediments from watersheds upstream. It provides seasonal access for aquatic organisms to the marsh and forest and transports nutrients and detritus across the marsh. Sources of water to the Albemarle Sound system include precipitation and runoff and groundwater that originate from it.

Ground water is the source of the area's water supply. The depth to freshwater is generally less than 100 feet in the vicinity of the Albemarle Sound and more than 400 feet in the center of the Peninsula. The freshwater is contained in the upper sandy and shally aquifer, which is capable of yielding up to 1,000 gallons per minute. The lower limestone aquifer is capable of yielding thousands of gallons per minute except near the Albemarle Sound where the water is salty. The maximum available

groundwater is estimated at one million gallons per day per square mile. The water is characteristically very hard and may contain excessive iron. Water from shallow wells may be hard or soft and may also contain excessive iron (Robison, T.M. 1977).

#### WATER QUALITY

The water quality on most of Pocosin Lakes National Wildlife Refuge is related directly to the water quality in Albemarle Sound, Scuppernong River, and Alligator River. Nutrient loading in the Albemarle Sound, Scuppernong River, and Alligator River and related non-point source pollution will affect the water quality on most of the refuge in the future.

There are sixteen facilities in the counties around the refuge in the National Pollution Discharge Elimination System (NPDES) (Table 5). The State of North Carolina has classified the water bodies around Pocosin Lakes National Wildlife Refuge for minimum water quality standards (Table 6). All the water bodies and streams meet the standards established for the minimum uses.

The high water tables in the soils in the three counties represent a great potential for non-point pollution. The residences in the three counties have onsite treatment of domestic wastewater. Those systems are more likely to fail on soils with high water tables. Agricultural operations are also more likely to pollute on the soils in the area. Nutrients and pesticides applied to crops have a great potential to reach the water table before plants utilize the nutrients or the pesticides break down. The drainage of organic soil has the potential to release nitrogen and mercury in the muck into the water table.

# AIR QUALITY

The laws of the State of North Carolina specify that no source of air pollution shall cause any listed ambient air quality standard (Section .0400) to be exceeded or contribute to a violation of any listed ambient air quality standard (Section .0400) except as allowed by Rules .0531 or .0532 [.0401(c), NCAC, Title 15A, Subchapter 2D - Air Pollution Control Requirements (North Carolina Department of Environment and Natural Resources)].

Subchapter 2D lists ambient air quality standards for sulfur oxides (measured as sulfur dioxide), total suspended particulates, carbon monoxide, ozone, hydrocarbons, nitrogen dioxide, lead, and particulate matter. Section 0.0520 (7) indicates that prescribed fires purposely set to forest lands for forest management practices acceptable to the North Carolina Division of Forestry and the Environmental Management Commission are permissible if not prohibited by ordinances and regulations of governmental entities having jurisdiction. The regulation also includes a disclaimer that addresses certain potential liabilities of prescribed burning even though permissible.

The area closest to the refuge that the Environmental Protection Agency monitors continuously is the Virginia Beach-Norfolk metropolitan area. Despite the large population with the industry, traffic, and power plants, the area did not violate any air quality standards in 2004, due to the breezes blowing through the area from the ocean. The North Carolina Department of Environment and Natural Resources monitors air sporadically at stations in Martin, Pitt, and Edgecombe Counties, west of the refuge. No reading at any of the three stations violated air quality standards in 2004.

Table 5. Active National Pollution Discharge Elimination System (NPDES) permits in Tyrrell, Washington, and Hyde Counties, North Carolina

| Permit Number | Applicant                  | Type of Facility           | Receiving Stream  |  |  |
|---------------|----------------------------|----------------------------|-------------------|--|--|
|               |                            |                            |                   |  |  |
|               |                            | Tyrrell County             |                   |  |  |
| NC0086924     | Tyrrell County             | Water Treatment Plant      | Bulls Bay         |  |  |
| NC0087092     | Tyrrell County             | Water Treatment Plant      | Riders Creek      |  |  |
| NC0007510     | Columbia                   | Water Treatment Plant      | Scuppernong River |  |  |
| NC0020443     | Columbia                   | Waste Treatment Plant      | Scuppernong River |  |  |
| NC0085081     | Dalton House               | Domestic Waste Treatment   | Scuppernong River |  |  |
|               | •                          | Hyde County                |                   |  |  |
| NC0068233     | Hyde County                | Water Treatment Plant      | Lake Mattamuskeet |  |  |
| NC0077992     | Hyde County                | Water Treatment Plant      | Pungo Lake Canal  |  |  |
| NC0000744     | Captain Charlie            | Industrial Waste Treatment | Far Creek         |  |  |
| NC0076571     | Gullrock Seafood           | Industrial Waste Treatment | Gray Ditch        |  |  |
| NC0070211     | Rose Bay Oyster            | Industrial Waste Treatment | Rose Bay          |  |  |
| NC0085002     | Eastern Fuels              | Groundwater Remediation    | Far Creek         |  |  |
| NC0035751     | Regional Housing authority | Domestic Waste Treatment   | Swanquarter Bay   |  |  |
|               | w                          | ashington County           |                   |  |  |
| NC0002313     | Plymouth                   | Water Treatment Plant      | Conaby Creek      |  |  |
| NC0020028     | Plymouth                   | Waste Treatment Plant      | Roanoke River     |  |  |
| NC0027600     | Creswell                   | Water Treatment Plant      | Scuppernong River |  |  |
| NC0031925     | Roper                      | Water Treatment Plant      | Main Canal        |  |  |

Table 6. Classifications of water bodies and streams surrounding the Pocosin Lakes National Wildlife Refuge

| Water Body or Stream  | Classification  | Minimum Uses                                |
|---|---|---|
| Albemarle Sound<br>Bulls Bay  | SB – Saltwater  | Primary Recreation, Fishing, Aquatic Life   |
| Intracoastal Waterway<br>Little Alligator River<br>Goose Pond   | SC – Saltwater<br>Sw – Swamp<br>Waters                                      | Secondary Recreation, Fishing, Aquatic Life |
| Grapevine Bay Rattlesnake Bay The Straits The Frying Pan Coopers creek Babbitt Bay  | SC – Saltwater<br>Sw – Swamp<br>Waters<br>ORW-Outstanding<br>Resource water | Secondary Recreation, Fishing, Aquatic Life |
| Phelps Lake<br>Goose creek<br>Second Creek  | B – Freshwater<br>Sw – Swamp<br>Waters<br>ORW-Outstanding<br>Resource Water | Primary Recreation, Fishing, Aquatic Life   |
| Pungo Lake  | C – Freshwater<br>Sw – Swamp<br>Waters<br>NSW- Nutrient<br>Sensitive Water  | Secondary Recreation, Fishing, Aquatic Life |
| Gum Neck Creek Southwest Fork, Alligator River Northwest Fork, Alligator River Juniper Creek Alligator River  | C – Freshwater<br>Sw – Swamp<br>Waters<br>ORW-Outstanding<br>Resource Water | Secondary Recreation, Fishing, Aquatic Life |
| Dunbar Creek Basnight Creek Grays Canal Bush Harrell Canal Riders Creek Second Creek Bee Tee Trail Bunton Creek (source to Bulls Bay) Bonana Creek Scuppernong River Old Canal New Lake | C – Freshwater<br>Sw – Swamp<br>Waters                                      | Secondary Recreation, Fishing, Aquatic Life |

# Visual Resources/Aesthetics

The Pocosin Lakes Refuge is part of an extensive complex of pocosins (shrub wetlands), forested wetlands, and freshwater marshes interspersed with cropland. Farmers and logging companies have cleared and drained many of these wetlands in the past, but conservation agencies and organizations have acquired and protected them. They have restored the areas or allowed them to go through succession to native vegetation. In addition to the 110,106-acre Pocosin Lakes National Wildlife Refuge, the counties have natural vegetative cover on 64,000 acres at the Mattamuskeet and Swanquarter Refuges, 47,000 acres at eight State game lands, 18,000 acres on the Buckridge National Estuarine Research Reserve, and 1,200 acres at the Pettigrew State Park.

Visitors to the refuge have the opportunity to experience solitude, wildness, uninterrupted quiet, spirit and adventure, and observe the signs and the sounds of activity in the pocosin, marsh, and forested wetlands. Most people will only experience the refuge from gravel roads due to the prevalence of deep, organic soil that will not support a person's weight. The casual observer will see large expanses of freshwater marsh and hardwood and pine forest. During the growing season, the marshes appear alive with neotropical songbirds, raptors, wading birds, marsh birds, mink, otter, and other wildlife species. The forests of loblolly pine, red maple, black gum, sweetgum, green ash, and wax myrtle echo the sounds of songbirds, wood ducks, red wolves, bear, and deer. The pocosins of evergreen shrubs attract songbirds and bears to their fruit-bearing branches.

#### **BIOLOGICAL RESOURCES**

# **HABITAT**

The term "pocosin" includes several distinct plant communities (Table 7) (Figure 4) (Richardson 1991, Weakely and Schafale 1991) whose characteristics and dynamics are still poorly understood (Weakely and Schafale 1991). In the great peatlands, fire frequency and depth of peat are two master factors determining the distribution and structure of many plant communities. Much of the land within Pocosin Lakes National Wildlife Refuge is not forest; yet forests clearly grew there in the past. Swamp forests are dynamic, not static (Drayton and Hook 1988, Hinsely 1999, Odum 1984). It is one thing to note the presence of tree residue, but it is more difficult to say exactly when these stands existed. Through the millennia, peat accumulated around these residues as they were deposited. Offsetting the process of accumulation were the effects of subsidence, mostly in response to drainage, as well as loss of peat in fires, both of which left material at the surface that might be very old. Some soil profiles contain strata composed of very different plant species, each group with different requirements for establishment and growth. Ruffin (1861) described a peat profile near Pungo Lake in which there were three major layers of embedded woody material: pond pine (upper), cypress (middle), and Atlantic white cedar (lower). Peat profiles near Pungo Lake also contain several distinct layers of tree residue (Dolman and Buol 1967).

Species composition of the swamp vegetation in eastern North Carolina has undergone several major changes through its history (Dolman and Buol 1968, Lewis and Cocke 1929, Whitehead and Oaks 1979). Otte (1981) said he had never observed a pocosin (underlain by deep peat soils) that had been dominated by a single vegetation type throughout the history of the wetland. No single vegetation type has always existed on these sites. Analysis reveals many localized changes and successional sequences during the

Table 7. Habitat types by approximate acreage for Pocosin Lakes National Wildlife Refuge

| Habitat Type   | Acreage |
|--|---------|
| Pocosin  | 63,896  |
| Bay Forest   | 4,280   |
| Peatland Atlantic White Cedar Forest   | 3,124   |
| Mixed Pine Flatwoods   | 13,649  |
| Hardwood Swamp Forest  | 14,045  |
| Cypress/Gum Swamp  | 970     |
| Marsh  | 987     |
| Xeric Sandhill Scrub   | 276     |
| Cropland   | 1,250   |
| Moist Soil Areas (Managed Wetlands)  | 443     |
| Natural Lake Shoreline   | 446     |
| Open Water   | 6,740   |
| TOTAL  | 110,106 |
| Roads, Roadsides   | 970     |
| Canals   | 909     |
| Firebreaks   | 1,200   |
| Administrative Areas   | 10      |
| NOTE: Roads, roadsides, canals, firebreaks, and administrative areas occur within the various habitat types listed above. Firebreak maintenance (mowing, burning, chemical treatment) results in these acres being maintained in a pocosin (grass stage) habitat type. |         |

last several thousand years, indicating a state of dynamic equilibrium and a modest capacity for self-repair over long periods without disturbance, say several centuries (Whitehead and Oaks 1979). This tenuous equilibrium is constantly threatened by activities of man. Preserving pocosin systems requires recognition of the many factors that permitted them to develop and of the variety of forces that have maintained them for thousands of years (Whitehead and Oaks 1979).

South of Phelps Lake, in the vicinity of Boerma Road and County Line Road, the peat is 7 to 9 feet thick (Pungo soil) and contains thousands of tons of logs and stumps. The age of the woody material is approximately 7000 years just above the sand at the bottom of the peat and approximately 3400 years at mid-depth (Courtney Hackney, University of North Carolina-Wilmington, personal communication). The woody material throughout the peat is Atlantic white cedar (Hackney, personal communication).

Other references from Hinsely's Forest Habitat Management Plan (1999) indicate that the vegetation south of Phelps Lake on present-day refuge land was mostly pond pine pocosin. There is no reference documenting the existence of Atlantic white cedar there in the last 150 years. The site is currently dominated by typical pocosin and bay forest habitats.

Hardwood Swamp Forest Natural Lake Shoreline Cypress/Gum Swamp Alligator River Mixed Pine Flatwoods Atlantic White Cedar Xeric Sandhill Scrub Moist Soil Unit Headquarters Habitat Types Open Water Bay Forest Cropland Marsh Legend V Vegetative Habitat Types of Pocosin Lakes NWR Lake Phelps Figure 4.

Figure 4. Vegetative Habitat Types of Pocosin Lakes NWR.

**Pocosins:** There are 63,896 acres of typical pocosin wetlands on the refuge. Pocosin wetlands, also called southeastern shrub bog, are characterized by high organic content peat soils and a dense layer of shrub vegetation. Shrub species include fetterbush (Lyonia lurida), inkberry (Ilex glabra), sweet gallberry (Ilex coriacea), and sweet pepperbush (Clethra alnifolia). An overstory of pond pine (Pinus serotina), from scattered to densely stocked, is also often present. Pocosins have been classified in many different ways. For example, Frost describes two types of low pocosin: true ombrotrophic low pocosin (influenced by nutrient deficient organic soils deeper than four feet) and fire-maintained low pocosin. The fire influenced low pocosin is maintained by frequent burn cycles from 1 to 7 years. Canebrakes and a large portion of the shrub-dominated pocosins on the refuge are fire-maintained pocosins on shallower peat soils (< four feet) These fire-maintained sites often have more nutrients available because of the shallower peat soils overlaying mineral soil. In the absence of frequent fire, the canebrake succeeds to shrub pocosin and eventually to climax community with a pine overstory and a shrub understory. Pitcher plant bogs occur throughout many of these pocosins, especially where ground fires have created potholes in the soil. Due to past land management practices (e.g., draining, clearing, timber harvest, agriculture, pasture, and wildfire). some of these areas contain mostly grasses, ferns, and other herbaceous vegetation.

In this Draft CCP/EA, we divide the pocosin habitat, including the 362 acres of true ombrotrophic low pocosin that occurs on the refuge, into three ecological successional stages based on the current vegetation. These three stages include forest (tree) pocosin, shrub pocosin, and herbaceous (grass) pocosin. In the grass stage, the recovering vegetation consists of low-growing grasses, forbs, ferns, and other herbaceous vegetation. In the shrub stage, mid-story shrub species dominate the site. Pond pine saplings may also be visible. In the forest (climax) stage, the site is characterized by a pond pine overstory, from widely scattered to fully stocked, with an extremely dense shrub understory.

The Nature Conservancy has ranked pond pine canebrake, a type of pocosin on shallow peat soils (< three feet), as a critically endangered ecosystem. Large tracts of this community type are found on the eastern side of the refuge.

Key wildlife species of management concern include the endangered red wolf, the endangered red-cockaded woodpecker, black bear, small mammals, brown-headed nuthatch, red-headed woodpecker, American bobwhite quail, Chuck-will's-widow, American woodcock, neotropical migratory birds, canebrake rattlesnake, carnivorous plants, and green treefrog.

Bay Forest: Bay forest is a special type of pocosin wetland. There are 4,280 acres of bay forest on the refuge. It has a dominant cover of loblolly bay (*Gordonia lasianthus*), sweetbay magnolia (*Magnolia virginiana*), and red bay (*Persea palustris*). Bay forests are late-successional communities, replacing peatland Atlantic white cedar or pond pine woodland after a long absence of fire (Buell and Cain 1943, Kologiski 1977). Other tree species, such as red maple (*Acer rubrum*), Atlantic white cedar (*Chamaecyparis thyoides*), pond pine (*Pinus serotina*), and bald cypress (*Taxodium distichum*), may be present in the understory or canopy. Bay forests typically have a dense shrub layer component. Shrub species include fetterbush (*Lyonia lurida*), inkberry (*Ilex glabra*), sweet gallberry (*Ilex coriacea*), and sweet pepperbush (*Clethra alnifolia*).

Key wildlife species of management concern in bay forests include: Swainson's warbler, American woodcock, and prothonotary warbler.

**Peatland Atlantic White Cedar Forest:** Atlantic white cedar forest is a special type of pocosin wetland. There are 3,124 acres of peatland Atlantic white cedar (*Chamaecyparis thyoides*) forest on the refuge. The Nature Conservancy has ranked Atlantic white cedar as an imperiled ecosystem. Historically, Atlantic white cedar was the most valuable tree on the Albemarle Peninsula. The

acreage of Atlantic white cedar today is probably less than five percent of the original (Davis et al., 1997, Frost 1987). Less than 10,000 acres of Atlantic white cedar remain in North Carolina, with more than half in Dare County (Davis et al., 1997). The occurrence of Atlantic white cedar is affected by the frequency and intensity of fires and other disturbances. Results are often unpredictable, resulting in conversion to hardwood swamps rather than Atlantic white cedar. Where possible, land managers must carefully control disturbance in order to encourage, not deter, cedar regeneration (Roman et al., 1990).

Atlantic white cedar forests are the product of a low frequency, relatively high intensity fire regime that is probably related to their marginally moist-soil conditions. Too frequent fire, either prescribed or as the result of lower water tables, will convert such areas to pocosin shrub bogs. Infrequent fires result in decreased importance of white cedar and pine (Christensen 1981). In other words, Atlantic white cedar stands will succeed to bay forests following a catastrophic wildfire and/or long-term fire suppression. The most extensive development of Atlantic white cedar forests occurred on medium to deep peat soils overlying sandy soil, or in sandy creek bottoms with soils high in organic matter. Fire intervals are 100 - 300 years (Frost 1995). One hundred years allow stands to mature and accumulate an extensive seed bank in the upper few inches of peat. Three hundred years is the approximate longevity of Atlantic white cedar, but at that age, too few trees still remain on the site to maintain a good seed bank or prevent succession to other species (Frost 1995). Atlantic white cedar stands can sustain themselves with fire intervals of 50 to 100 years; sometimes, small patches might appear with fire intervals of 13 to 25 years (Frost 1995). Atlantic white cedar, a pioneer species, often grows in dense, even-aged stands.

It appears that the limiting factors to Atlantic white cedar on the refuge are altered hydrology and the absence of a seed source, which prevents it from naturally regenerating after disturbances, including fire. For this reason, the Service should establish stands of Atlantic white cedar throughout the refuge to serve as a future source of regeneration (Hinsley 1999). Several plantings at Pocosin Lakes National Wildlife refuge have conclusively shown that seedlings grown to large transplants (three feet in height) give better results in the field, especially when subjected to browsing and heavy weed competition (Hughes 1995, Hinsley et al., 1999). As of 2001, approximately 425 acres south of Phelps Lake have been planted with Atlantic white cedar.

Key wildlife species of management concern in Atlantic white cedar forests include the black-throated-green warbler, American woodcock, Swainson's warbler, and yellow-throated warbler.

**Mixed Pine Flatwoods:** Mixed pine flatwoods is another special type of pocosin wetland. There are 13,649 acres of mixed pine flatwoods forest on the refuge, mostly in the northeast corner in the Frying Pan area, and in the area south of Columbia and west of State Route 94 where the organic soils are deeper than sixteen inches. This habitat type contains loblolly (*Pinus taeda*) and pond pine (*Pinus serotina*) and a wide variety of hardwood tree species. The hardwood species are soft mass species, such as red maple (*Acer rubrum*), swamp tupelo (*Nyssa biflora*), and slippery elm (*Ulmus rubra*).

Key wildlife species of management concern include the endangered red wolf, red-cockaded woodpecker, black bear, white-tailed deer and small mammals (red wolf prey base), brown-headed nuthatch, red-headed woodpecker, Chuck-wills's-widow, American woodcock, prothonotary warbler, Swainson's warbler, cerulean warbler, wood thrush, yellow-billed cuckoo, northern parula, yellow-throated warbler, rusty blackbird, hooded warbler, Kentucky warbler, yellow-throated vireo, summer tanager, yellow-crowned night-heron, acadian flycatcher, Louisiana waterthrush, and eastern wood-pewee.

In areas with surface water, additional species of concern are the threatened bald eagle, nesting and wintering wood duck, wintering black duck, anhinga, and the following anadromous fish species: blue back herring, alewife, and hickory shad.

Hardwood Swamp Forest: There are 14,045 acres of hardwood swamp forest, including examples of nonriverine swamp forest and wet hardwood forest on the refuge. These habitat types contain a variety of hard and soft mast bearing species of trees and ideally should contain a midstory of younger trees along with understories of ferns, grasses, forbs, and leaf litter. The swamp forests occur on soils with organic topsoil and have soft mass species, such as red maple (*Acer rubrum*), swamp tupelo (*Nyssa biflora*), and slippery elm (*Ulmus rubra*). The wet hardwood forests occur on mineral soil and have hard mast species, such as water oak (*Quercus nigra*), willow oak (*Quercus phellos*), laurel oak (*Quercus laurelifolia*), cherrybark oak (*Quercus pagodafolia*), and swamp chestnut oak (*Quercus michauxii*).

Key wildlife species of management concern in the forests include: endangered red wolf, wood duck, Swainson's warbler, American woodcock, cerulean warbler, American black duck, white-tailed deer, black bear, and other mammals.

**Cypress/Gum Swamps:** There are 970 acres of cypress/gum swamps on the refuge. This habitat type varies greatly in response to past management practices, hydrology, and soils. In general, it is some mixture of bald cypress (*Taxodium distichum*) and swamp hardwood species, including swamp tupelo (*Nyssa biflora*) in wetter areas, and black gum (*Nyssa sylvatica*) in drier areas.

Bald cypress usually occurs in even-aged groups in all-aged stands (Matoon 1915), and rarely constitutes more than 25 percent of the stand (Pinchot and Ashe 1897). Although much of the swampland west of Lake Phelps and Pungo Lake had bald cypress and swamp tupelo in the early 1800s (Ruffin 1839), today approximately 2,800 acres exist around Pungo Lake, and in Tyrrell County.

Key wildlife species of management concern in bald cypress/gum swamps include: endangered red wolf, threatened bald eagle, American alligator, black bear, wood duck, Swainson's warbler, cerulean warbler, and American woodcock.

**Marsh:** This habitat type includes 987 acres of freshwater marshes along the Alligator River and Intracoastal Waterway. The marshes are dominated by sawgrass (*Cladium jamaicense*). Invasion of common reed (*Phragmites australis*) has been a major problem in many of the marshes.

Key wildlife species of management concern include the endangered red wolf, American alligator, peregrine falcon, American black duck and other waterfowl, black bear, yellow rail, king rail, Virginia rail, American bittern, least bittern, and northern harrier.

**Xeric Sandhill Scrub:** This habitat type includes 276 acres on the sandy spoil banks created by excavating the Intracoastal Waterway along the southern edge of the refuge. It features an open canopy of loblolly pine (*Pinus taeda*) with an open to dense understory of scrub oaks and sparse to moderately dense herb layer, including wiregrass (*Aristida stricta*). It is the least productive of the longleaf pine-dominated communities, occupying the most xeric end of the gradient, but still subject to frequent low intensity fires. There is low plant diversity and the absence of most scrub oaks, other than turkey oak (*Quercus laevis*), helps distinguish this type.

Key wildlife species of management concern include the endangered red wolf, red-cockaded woodpecker, black bear, white-tailed deer and small mammals (red wolf prey base), brown-headed nuthatch, red-headed woodpecker, northern bobwhite, chuck-wills's-widow, American woodcock, prothonotary warbler, and Swainson's warbler.

**Cropland:** There are 1,250 acres of cropland on the refuge, all of which is on the Pungo Unit. It is managed primarily to provide grain and green browse for wintering waterfowl. The cropland is managed through a Cooperative Farming Program. Local farmers are allowed to farm the ground in exchange for leaving 20 percent (about 250 acres annually) of the crop standing in the field for wildlife. The refuge normally takes its share in corn and specifies to the farmer which rows to leave. Normally, about 200 acres of winter wheat are also planted behind corn and provides winter green browse for swans and geese. Some corn and wheat is harvested, stored in grain bins, and used to support waterfowl banding operations at refuges throughout eastern North Carolina.

**Moist-soil Units (Managed Wetlands):** There are 443 acres of moist-soil habitat on the refuge in six moist-soil units (Smartweed, Jones Pond, Marsh A, Van's Pond, Hyde Park, and Evan's Pond). There are also about 550 acres of other wetlands managed for waterfowl (Marsh C, North Smartweed, and part of the Triangle Block). The acreages for these areas are included under their appropriate habitat types, such as Hardwood Swamp Forest, Cypress/Gum Swamp, and Mixed Pine Flatwoods. Water supply (which has historically been from rainfall only) for flooding the moist-soil units in the fall has been a limiting factor in providing excellent habitat conditions for wintering, migratory waterfowl.

The 84-acre Smartweed impoundment is located between D-Canal Road and West Lake Drive. The Smartweed unit has been flooded annually since 1977, when dikes were constructed on the west and south side of the impoundment. Fifteen acres of the unit were in agricultural production from 1969 to 1978. In 1978, excellent stands of smartweed (*Polygonum spp.*), wild millet (*Echinochloa crusgalli*), and fall panicum (*Panicum dichotomiflorum*) were observed, resulting in a habitat management decision to convert the unit to a moist-soil impoundment. In 1988, a dike was constructed to completely impound the area to provide independent water management. The current habitat management strategy is to plow or burn the impoundment at 2- to 5-year intervals to maintain and restore desirable, early ecological successional plant species. If the unit is left undisturbed, these desirable species will be replaced with undesirable, later successional species, such as cattail (*Typha spp.*), black willow (*Salix nigra*), and wool grass (*Scirpus cyperinus*). The encroachment of invasive species, including sesbania (*Sesbania* sp.), common reed (*Phragmites austrailis*), and alligator weed (*Alternathera philoxeroides*), continues to be a management challenge in Smartweed. The refuge has used herbicide treatments, including a glyphosate product labeled for aquatic use and the herbicide, Habitat, successfully to set back invasive species encroachments.

Water levels for the impoundment are controlled at a water control structure at the southern end and the Hyde Park water control structure located four miles downstream. The structures are closed in September to flood the impoundment from October to December. Water in the Smartweed impoundment gradually spreads from the lower elevation located at the south end. Approximately two to three feet of water in the south end are required to provide flooding for the north end of the unit. This is the first moist-soil unit to flood each year.

The Service flooded the southern third of the 200-acre Jones Pond from 1973 to 1977, and has completely flooded the pond each winter since 1978. Historically, the staff flooded the impoundment from November through February to provide habitat for wintering, migratory waterfowl. To facilitate flooding capabilities, the staff places boards in the Hyde Park water control structure in September to provide gravity flow of water and to collect accumulated rainfall. In 2004, the Service installed an

artesian well and pump. This greatly increased water management capabilities in the Jones Pond unit for waterfowl and shorebird management. The staff inundated the area by blocking water at the Hyde Park structure. Boards were placed in the structure in September but flooding occurred from November-February, depending on rainfall. In October 1992, the Service completed dike construction to impound the entire unit. In 2004, the refuge installed a well and pump

Vegetation in the area includes black willow (*Salix nigra*), sweet gum (*Liquidambar styraciflua*), smartweed (*Polygonum spp.*), fall panicum (*Panicum dichotomiflorum*), sedges (*Carex spp.*), wool grass (*Scirpus cyperinus*), and river cane (*Arundinaria\_gigantea*). The Service plows or burns the areas very 2 to 5 years depending on the extent of encroachment by the undesirable, later successional species. The early detection of and rapid response to the exotic common reed (*Phragmites australis*) have continued to successfully minimize encroachment of this highly invasive species in Jones Pond. Herbicides labeled for aquatic use have been successfully implemented on small patches of common reed as part of the management program for this unit.

Marsh A was created in 1971. Water management in this 84-acre unit is extremely limited because the land elevation is too high to permit flooding in any but extremely wet years. The marsh was periodically burned until burning was eliminated in 1981. No management or manipulation was accomplished until the fall of 1988 when the area was double plowed. Marsh A was successfully burned by prescription in 1999. Three potholes were dug in 1989 and the area flooded in November. A small patch of the invasive common reed (*Phragmites australis*) continues to be managed with a formulation of the herbicide glyphosate, labeled for aquatic use. Three potholes were dug in 1989 and the area flooded in November. Two thousand ducks used the area consistently during the 1989-90 and 1990-91, and 500 ducks used the area in the 1996 and 1997 waterfowl seasons.

Van's Pond was created in late summer of 1987. Although much of this 10-acre unit was bare due to the lateness in the growing season, 250-500 tundra swans daily used the cleared area during most of the winter of 1987-88. During the 1997-98 waterfowl season, 80 tundra swans and 100 ducks were observed in the unit.

The Hyde Park structure controls the flooding of the area of Van's Pond. Normally, the staff closes the structure in September but the area normally does not flood until December – February, depending on rainfall.

The 25-acre Hyde Park Pond has been flooded annually since 1973. The Hyde Park water control structure, located at the southwest corner of the field, floods this pond, Jones Pond, and Smartweed Pond. The staff closes the structure in September, but this area normally does not flood until between December and February, depending on rainfall. This pond has the highest elevation on the drainage system and is the last to flood and the first to be dewatered.

Initially, cooperative farmers "clean" farmed this area for corn, milo, and soybeans with conventional tillage and application of pre-emergent herbicides before planting, cultivation in the early stages of the crop's development, and post-emergent herbicide use later in the crop's development. When a few excellent natural foods, such as giant foxtail (*Setaria magna*), were observed growing with the crops, the staff conducted some experiments to grow corn and natural foods together. The experimental treatments included the elimination of late tilling after crops are twelve inches high, the elimination of post-emergent herbicides, and the use of no till techniques to grow crops. Conclusions from the experiments showed that the longest sustained high use by waterfowl occurred when this area was clean farmed and the staff flooded the standing corn. Biologists have observed Canada geese in this unit.

The Service began initial waterfowl work on the 40-acre Evan's Pond unit in 1993, when the Service plowed the unit twice in July and August to set back succession and began pumping in December. The old dike had several leaks that have been scheduled for repair since 1994.

**Natural Lake Shoreline:** The majority of the 446-acre natural lake shoreline community on the refuge occurs around Pungo Lake, Phelps Lake, and New Lake. High water levels driven by wind tides prevent the establishment of trees. Vegetative cover in these areas includes rare, naturally occurring non-estuarine marshes. This community features a marsh and shrub zone along the lake shoreline. Common herbaceous species include broad-leaf cattail (*Typha latifolia*), common three-square (*Scirpus americanus*), and soft rush (*Juncus effusus*). The dominant tree species beyond the shrub zone include bald cypress (*Taxodium distichum*) and swamp tupelo (*Nyssa biflora*). Common reed or Phragmites (*Phragmites australis*) has encroached on the majority of the natural lake shoreline around Pungo Lake. Phragmites is a noninvasive species native to the northeastern United States, but invasive ecotypes entered the country from Europe as packing material on ships at the turn of the century (Saltonstahl 2002). The invasive ecotypes have spread throughout the east and are threatening marsh ecosystems throughout the area. The presence of Phragmites has also been observed around Lake Phelps and New Lake. Efforts to control the spread and eradicate the presence of Phragmites are essential to optimize natural lake shoreline ecosystems.

Key wildlife species of management concern on the natural lake shoreline include wood ducks and other waterfowl, marsh and wading birds, neotropical migratory birds, muskrat, and other mammal species.

**Open Water:** The 6,740 acres of open water include Pungo Lake and New Lake. The 2,800-acre Pungo Lake is a natural lake, which may have formed by ground fires that burned deep into the peat soils. The resulting depression filled with rainwater and became a lake. Remnant logs and stumps show evidence of historic Atlantic white cedar and bald cypress forests. Frequent fires converted these forests to the more common pocosin species, including titi (*Cyrilla racemiflora*), inkberry (*Ilex glabra*), waxmyrtle (*Myrica cerifera*), red maples (*Acer rubrum*), and scattered pond pine (*Pinus serotina*). The northern and western shorelines consist of swamp forest with a dominant species of swamp tupelo (*Nyssa biflora*)).

Pungo Lake can be lowered much easier than it can be refilled. Water inflow into the lake is from the property line drainage ditch through a one-way flap gate structure located on the west side of the lake. The property line ditch is not a significant water source, as it must be completely full before water can flow into the lake. Rainfall is essentially the only source of water for the lake. On the southeast part of the lake, a sixty inch-culvert with stopboard riser allows water to be released.

The lake water has a pH of 4.9 and is darkly stained by tannic acid and suspended organic matter that limits sunlight penetration. The lack of sunlight penetration and low pH prevents germination of aquatic plants in the lake. Potential waterfowl food production is along the natural lake shoreline. The lake level was lowered yearly from 1964 to 1971, and in 1976, 1981, and 1985. The exposed shoreline produced good stands of desirable natural foods, primarily American threesquare (*Scirpus americana*), and undesirable stands of black willow (*Salix nigra*) and Phragmites (*Phragmites australis*). There was seldom enough precipitation to refill the lake after the drawdowns.

Pungo Lake's primary benefit to waterfowl has been for roosting and resting. Maximum acreage should be maintained with water to accommodate the large number of birds that use it. Pungo Lake receives extensive use by tundra swans, snow geese, ducks, and Canada geese. Duck numbers peak when the lake is full and there is standing water in the lakeshore marshes and adjacent moist-soil units. Biologists have observed peaks of 38,000 tundra swans, 10,000 Canada geese, 80,000 snow geese (2006/07), and 60,000 ducks on the lake within the past 13 years.

Recommended water management is to maintain a year-round full lake level (ten feet above mean sea level) to ensure adequate water when migrating birds return in the fall; however, water levels in the lake fluctuate throughout the year due to climatic conditions.

The refuge includes 3,940 acres of the 4,800-acre New Lake (sometimes called Alligator Lake), and approximately half of its shoreline. The outflow of this lake is discharged through two water control structures. A landowner plugged the canal that was channeled into the lake in 1985 to fight a large wildfire in the summer of 1993. The lake was full for the first time since 1985 during the winter of 1995 and was full again at the end of 1997.

**Natural Areas:** In the early 1980s, the Coastal Energy Impact Program funded efforts to construct natural area inventories for Washington, Hyde, and Tyrrell Counties. This work was undertaken partly in anticipation of proposed peat mining activities in the region. Inventories excluded land already within Federal ownership. The mission was "... to identify natural areas containing highly unique, endangered, or rare natural features, or high-quality representations of relatively undisturbed natural habitats, and which may be vulnerable to threats and damage from land use changes. The resulting inventory and recommendations were designed to help State and Federal agencies, county officials, resource managers, landowners and developers work out effective land management and preservation mechanisms to protect outstanding or exemplary natural areas...."(Lynch and Peacock 1982a, 1982b: McDonald and Ash 1981).

These inventories are useful in developing a picture of plant communities that previously existed in certain areas and/or on certain soil types. Legrand and his associates prepared updated inventories of natural areas in the Albemarle-Pamilico Peninsula (Legrand et al., 1992). Natural areas total 62,300 acres, representing 58 percent of the terrestrial area within Pocosin Lakes National Wildlife Refuge. They suggested that management activities be directed toward maintaining and/or conserving the unique botanical and fauna of these areas. Under some situations, prescribed fire might be required. Due to the inaccessibility of some areas, active management is probably not feasible.

Hyde County: An area south and southeast of New Lake, extending to the Intracoastal waterway was called New Lake Fork Pocosin (9,300 acres total; 7,300 acres in Pocosin Lakes National Wildlife Refuge) (Lynch and Peacock 1982a). Prior to a severe fire that burned the entire area in 1982, it was mostly high pocosin, with some pond pine woodland. Legrand and his associates also included this area and suggested that the Service consider prescribed fire to perpetuate the type, especially if it could restore the wetland hydrology (Legrand et al., 1992).

Tyrrell County: The inventory of McDonald and Ashe included several natural areas within present-day refuge property in Tyrrell County. The largest was "Upper Alligator River Pocosin," the drainage basin for the Northwest Fork and Southwest Forks of Alligator River. The vegetation was mostly pond pine pocosin. The area, described as "vast inaccessible," was given a State Natural Heritage rating of "high" (statewide significance) (McDonald and Ashe 1982).

They described a small area on the western side as "forest that was cut within the last 15-20 years, but the loggers left behind some huge bald cypress trees (cull remnants of earlier logging), most with their tops blown out, and some as large as five feet in diameter." The authors speculated that the area might contain a State-record tree. Other trees were mostly blackgum (*Nyssa sylvatica*).

**Insect and Disease Pests of Habitats:** In recent years, the forest tent caterpillar (*Malacosoma disstria*) has caused widespread defoliation in the State (Collins 2005). Prolonged flooding and saturation on coastal plain soils adversely impacts the parasitic wasp that preys on the forest tent caterpillar. The parasitic wasp spends part of its life cycle in the ground. Prolonged flooding kills the wasp that can no longer serve as a check on the populations of the forest tent caterpillar. This may account for the large outbreaks resource managers have been observing the last decade on the coastal plain.

The gypsy moth (*Lymantria dispar* Linnaeus) is now well established as far south as northeastern North Carolina. The North Carolina Division of Plant Industry and the USDA Forest Service closely monitors gypsy moth populations. They utilize pheromone traps located throughout the State, including refuge lands. When they detect large-scale outbreaks, they use integrated pest management techniques to suppress the outbreak, but not necessarily eliminate the species from the area (McManus 1989).

Southern pine beetle (*Dendroctonus frontalis*) is becoming a more common pest of pines in northeastern North Carolina. The beetles feed on the inner bark of stress-weakened trees. The needles turn yellow or straw-colored within two or three weeks of the attack, before finally turning reddish-brown. Land managers treat infected stands by cutting down a swath of trees around the area where the beetles are actively feeding, thus removing their food and starving them. Managers must monitor their pine stands and investigate any trees that appear infected (Townsend and Rieske-Kinney 2000).

Fire ants (*Solenopsis* spp) were introduced into the United States from South America during the 1940s (Tvedten 2005). This species is associated with disturbed, open habitats, including roadsides, turf, farm fields, and firebreaks. The fire ant mounds are on average between 10 to 24 inches in diameter and approximately 18 inches in height. During prescribed burns, the drier soil, which makes up the ant mounds, often introduce ground fire in the peat soils on the refuge. This has resulted in a continual management challenge for the refuge's prescribed fire program.

### WILDLIFE

Many wildlife species occur in a variety of habitats across the refuge. Surveys are needed to document presence and establish population estimates for many of the classes of wildlife.

**Amphibians:** Although surveys have not been conducted, Pocosin Lakes National Wildlife Refuge may provide habitat for up to 36 species of amphibians. There are approximately 20 species of frogs and toads, including the more common spring peeper, gray and barking treefrogs, southern toad, and bullfrog. Over fifteen species of salamanders, including the eastern newt and spotted salamander, may occur on the refuge.

**Reptiles:** Over 40 species of reptiles, including lizards, snakes, turtles, and American alligator, occur throughout the refuge. Eight species of turtles frequently observed on the refuge include the yellow-bellied slider, painted turtle, spotted turtle, eastern box turtle, eastern musk turtle, eastern mud turtle, common snapping turtle, and Florida cooter. There are at least 9 species of lizards frequently observed on the refuge. The more common species include the green anole, broadhead skink, six-lined racerunner and five-lined skink.

The refuge provides habitat for a diverse array of snakes including four venomous snakes: copperhead, pigmy rattlesnake, timber rattlesnake (canebrake), and cottonmouth. Other common species of snakes observed on the refuge include black rat snake, redbelly water snake, and eastern hognose snake.

**Mammals:** Pocosin Lakes National Wildlife Refuge provides habitats for over forty mammal species including the endangered red wolf. Other species frequently observed on the refuge include black bear, white-tailed deer, Virginia opossum, raccoon, and the exotic nutria. Other more secretive mammals found on the refuge include river otter, bobcat, mink, and long-tailed weasel.

Although very little is known about the flying mammals on the refuge, approximately nine species of bats may occur on the refuge. Some of these include southeastern myotis, eastern pipistrel, red bat, big brown bat, and eastern big-eared bat.

During 2003 and 2004, graduate student Catherine Tredick from the Virginia Polytechnic Institute and State University conducted a study to determine population abundance and genetic structure of black bears on Pocosin Lakes Refuge, using noninvasive genetic techniques. Black bear density estimates were derived from DNA samples extracted from hair samples. The estimated densities on Pocosin Lakes Refuge were some of the highest reported in the literature and ranged from 1.23 to 1.66 bears per square kilometer in the areas sampled. The number of bears on Pocosin Lakes Refuge in suitable habitat (i.e., ~ 300 km2 of hardwood, pocosin, and cypress-gum forests) would range 369-498 bears. However, this range is likely an underestimate because bears also inhabit areas of low-quality habitat (i.e., low pocosin and marsh) at lower densities (C. Tredick 2005). Genetic variability and structure was substantially higher on the refuge compared to other bear populations in North America (C. Tredick 2005).

**Migratory Birds:** Throughout the year over 200 species of migratory birds (e.g., shorebirds, marsh birds, wading birds, waterfowl, and neotropical migratory songbirds) occur in the abundant habitats found at Pocosin Lakes Refuge. Additional surveys are needed to document the diversity of species that migrate through the refuge.

**Shorebirds and Marsh and Wading Birds:** More intensive surveys are required to document shorebird and marsh and wading bird use on the refuge. Climatic conditions, especially rainfall, determine habitat availability to support most shorebird species on the refuge. The most abundant and diverse shorebird species occur during drought years. The staff conducts shorebird surveys depending on habitat availability (exposed mudflats) around the lake, firebreaks, and moist-soil units.

**Waterfowl:** Intensive surveys, including bi-monthly ground surveys and bi-monthly aerial surveys, have documented waterfowl peak use and use days since the establishment of the Pungo Unit as Pungo National Wildlife Refuge in 1963. Over 1,000 acres of moist-soil units, other managed wetlands, and three lakes provide abundant wintering habitat for migratory waterfowl. The refuge provides breeding habitat for wood ducks, hooded mergansers, American black ducks, and mallards. See Tables 8 – 13 for waterfowl use of the refuge.

**Neotropical Migratory Birds and other Land Birds:** The refuge provides breeding, wintering, and stopover habitat for neotropical migratory birds and other land bird species. The staff must perform more intensive surveys to more accurately document population parameters for the various species that occur on the refuge throughout the year.

**Threatened and Endangered Species:** Three federally listed threatened and endangered species occur on the refuge. These include the endangered red wolf, the endangered red-cockaded woodpecker, and the threatened bald eagle. Biologists have documented the presence of American alligators on land adjacent to the refuge. This species is listed as "threatened" due to similarity of appearance to other endangered crocodilian species.

State listed species that do or could occur on the refuge include: Waccamaw killifish, star-nosed mole, Rafinesque's big-eared bat, Southern dismal swamp shrew, southern bald eagle, loggerhead shrike, Bachman's sparrow, black vulture, red-cockaded woodpecker, little blue heron, tri-colored heron, Cooper's hawk, American eastern peregrine falcon, glossy ibis, and American alligator.

Table 8. 1999-2000 Monthly peak waterfowl use on Pocosin Lakes National Wildlife Refuge

| Species           |         | PEAK USE |          |         |          |       |  |
|-------------------|---------|----------|----------|---------|----------|-------|--|
| Opecies           | October | November | December | January | February | March |  |
| Snow Geese        | 0       | 3,502    | 45,000   | 36,009  | 22,360   | 23    |  |
| Mallard           | 239     | 501      | 2,939    | 3,125   | 1,843    | 765   |  |
| Green-winged Teal | 432     | 779      | 2,530    | 1,720   | 4,280    | 1,132 |  |
| Ring-necked Duck  | 15      | 161      | 864      | 38      | 18       | 0     |  |
| Northern Pintail  | 3       | 172      | 791      | 613     | 314      | 3     |  |
| American Wigeon   | 25      | 401      | 583      | 1,375   | 1,046    | 119   |  |
| Black Duck        | 179     | 169      | 583      | 499     | 385      | 441   |  |
| Canada Geese      | 310     | 100      | 380      | 645     | 488      | 135   |  |
| Wood Duck         | 7       | 116      | 321      | 528     | 710      | 56    |  |
| Ruddy Duck        | 22      | 160      | 371      | 80      | 3        | 3     |  |
| Northern Shoveler | 0       | 94       | 190      | 383     | 274      | 134   |  |
| Bufflehead        | 4       | 87       | 168      | 13      | 10       | 27    |  |
| Gadwall           | 35      | 33       | 25       | 124     | 0        | 38    |  |
| Hooded Merganser  | 0       | 4        | 16       | 10      | 19       | 0     |  |
| Blue-winged Teal  | 30      | 3        | 0        | 0       | 0        | 2     |  |
| Redhead           | 0       | 0        | 0        | 25      | 0        | 0     |  |

Table 9. 1999-2000 Monthly waterfowl use days on Pocosin Lakes National Wildlife Refuge

| Species           |         |          | USE DAYS |         |          |        |  |  |
|-------------------|---------|----------|----------|---------|----------|--------|--|--|
| Ороспос           | October | November | December | January | February | March  |  |  |
| Snow Geese        | 0       | 27,618   | 707,854  | 813,016 | 539,980  | 356    |  |  |
| Mallard           | 7,332   | 8,598    | 58,249   | 63,106  | 50,682   | 12,508 |  |  |
| American Wigeon   | 11,036  | 11,334   | 29,971   | 40,920  | 73,834   | 24,955 |  |  |
| Ring-necked Duck  | 279     | 2,304    | 11,718   | 703     | 193      | 0      |  |  |
| Northern Pintail  | 465     | 2,418    | 10,986   | 9,992   | 4,408    | 46     |  |  |
| Black Duck        | 3,022   | 2,160    | 9,691    | 7,130   | 4,485    | 6,913  |  |  |
| Canada Geese      | 6,913   | 942      | 6,690    | 7,543   | 5,017    | 2,092  |  |  |
| Northern Shoveler | 0       | 912      | 5,326    | 6,045   | 5,104    | 3,240  |  |  |
| Wood Duck         | 108     | 1,224    | 4,290    | 6,851   | 11,349   | 868    |  |  |
| Ruddy Duck        | 512     | 966      | 2,982    | 827     | 48       | 46     |  |  |
| Bufflehead        | 62      | 522      | 1,290    | 134     | 126      | 418    |  |  |
| Hooded Merganser  | 0       | 48       | 273      | 103     | 203      | 0      |  |  |
| Gadwall           | 542     | 666      | 236      | 1,829   | 0        | 852    |  |  |
| Blue-winged Teal  | 465     | 18       | 0        | 0       | 0        | 31     |  |  |
| Redhead           | 0       | 0        | 0        | 258     | 0        | 0      |  |  |

Table 10. 1988-2005 annual peak waterfowl use on Pungo Unit

|           | PEAK USE |                 |               |                 |       |
|-----------|----------|-----------------|---------------|-----------------|-------|
| TOTAL     | Ducks    | Canada<br>Geese | Snow<br>Geese | Tundra<br>Swans | Coots |
| 1988-1989 | 35,000   | 4,500           | 15,000        | 30,000          | 20    |
| 1989-1990 | 60,000   | 10,000          | 17,000        | 34,000          | 30    |
| 1990-1991 | 26,200   | 1,436           | 16,000        | 20,000          | 5     |
| 1991      | 25,100   | 1,000           | 16,000        | 20,000          | 0     |
| 1991-1992 | 11,250   | 1,400           | 26,000        | 28,000          | 50    |
| 1992-1993 | 31,400   | 3,000           | 20,000        | 20,000          | 150   |
| 1993-1994 | 26,000   | 1,939           | 25,000        | 26,473          | 40    |
| 1994-1995 | 35,000   | 1,200           | 20,000        | 38,715          | 100   |
| 1994-1995 | 11,100   | 1,205           | 30,000        | 31,377          | 50    |
| 1996-1997 | 10,000   | 705             | 30,000        | 32,000          | 540   |
| 1997-1998 | 18,210   | 450             | 38,520        | 16,355          | 129   |
| 1998-1999 | 14,260   | 380             | 43,000        | 25,000          | 402   |
| 1999-2000 | 7,599    | 425             | 45,000        | 23,930          | 167   |
| 2000-2001 | 11,325   | 720             | 46,000        | 28,062          | 41    |
| 2001-2002 | 6,055    | 700             | 44,000        | 19,985          | 5     |
| 2002-2003 | 13,217   | 1,110           | 65,000        | 11,105          | 10    |
| 2003-2004 | 21,915   | 477             | 70,000        | 11,105          | 0     |
| 2004-2005 | 28,283   | 380             | 57,000        | 15,577          | 5     |

Table 11. 1988-2005 annual waterfowl use days on Pungo Unit

| \ <u></u> |           | USE             | DAYS          |                 |
|-----------|-----------|-----------------|---------------|-----------------|
| YEAR      | Ducks     | Canada<br>Geese | Snow<br>Geese | Tundra<br>Swans |
| 1988-1989 | 2,632,162 | 230,401         | 924,800       | 1,248,621       |
| 1989-1990 | 2,907,846 | 398,290         | 848,800       | 1,716,550       |
| 1990-1991 | 1,876,346 | 106,989         | 1,313,500     | 1,477,514       |
| 1991      | 2,090,760 | 103,495         | 1,277,150     | 1,496,439       |
| 1991-1992 | 834,680   | 103,915         | 1,406,365     | 1,904,175       |
| 1992-1993 | 1,959,909 | 130,529         | 1,245,300     | 1,734,334       |
| 1993-1994 | 1,235,086 | 89,694          | 1,685,375     | 1,623,989       |
| 1994-1995 | 2,513,940 | 78,716          | 1,043,666     | 1,562,838       |
| 1995-1996 | 837,529   | 56,157          | 1,419,140     | 1,984,691       |
| 1997-1998 | 888,740   | 35,516          | 1,548,799     | 2,087,401       |
| 1998-1999 | 570,563   | 34,727          | 2,017,493     | 818,669         |
| 1999-2000 | 540,946   | 20,085          | 1,992,877     | 1,451,992       |
| 2000-2001 | 527,363   | 12,504          | 1,579,964     | 592,300         |
| 2001-2002 | 374,310   | 60,620          | 1,341,091     | 359,950         |
| 2002-2003 | 281,232   | 14,926          | 1,321,375     | 696,666         |
| 2003-2004 | 1,261,648 | 38,071          | 2,407,533     | 1,317,500       |
| 2004-2005 | 434,712   | 22,496          | 2,512,536     | 787,443         |

Table 12. 2002-2005 (aerial survey only) annual peak waterfowl use on Pocosin Lakes National Wildlife Refuge (including the Pungo Unit)

| Year      | Ducks  | Canada<br>Geese | Snow Geese | Tundra<br>Swans | American<br>Coots |
|-----------|--------|-----------------|------------|-----------------|-------------------|
| 2002-2003 | 16,111 | 1,177           | 47,500     | 13,324          | 10                |
| 2003-2004 | 22,552 | 774             | 40,000     | 22,805          | 5                 |
| 2004-2005 | 30,161 | 795             | 23,000     | 23,000          | 5                 |

Table 13. 2002-2005 (aerial survey only) annual waterfowl use days on Pocosin Lakes National Wildlife Refuge (including the Pungo Unit)

| Year      | Ducks     | Canada<br>Geese | Snow Geese | Tundra<br>Swans | American<br>Coots |
|-----------|-----------|-----------------|------------|-----------------|-------------------|
| 2002-2003 | 814,758   | 75,354          | 1,876,450  | 822,260         | 100               |
| 2003-2004 | 1,879,796 | 69,718          | 2,272,300  | 2,850,600       | 202               |
| 2004-2005 | 1,059,211 | 34,696          | 1,318,854  | 1,104,580       | 183               |

Animal Damage Control: The majority of animal damage control is focused around beavers, white-tailed deer, rabbits, black bears, and nutria. Beavers can be a high maintenance challenge on the refuge by damming culverts and water control structures. White-tailed deer and rabbits have been a continual challenge to the refuge's Atlantic white cedar restoration. Seedlings below approximately 36 inches in height are severely browsed, resulting in stunting or killing the Atlantic white cedar seedlings. Dr. Eric Hinesley, a professor from North Carolina State University, has been researching various exclosure treatments to protect the seedlings. Nutria can potentially cause problems with erosion from their foraging behaviors. Although several litters of nutria are observed throughout the year, the nutria population appears to be heavily preyed upon by the red wolf and other predator species on the refuge. It is difficult to determine any adverse effects of the presence of nutria on the native muskrats due to unknown historic muskrat population estimates. However, more nutria are being observed than muskrats.

Visual observations of black bears on the refuge suggest an increase in the population. Bears are attracted to and will damage salt-treated lumber used to post staff gauges and signs and anything made of plastic or vinyl. There are legitimate concerns of bears becoming bold on the Pungo Unit. Bears seem to have learned to associate the sound of gunfire with food -- deer carcass. There have been increasing hunter complaints concerning bears tearing up deer stands and scratching truck beds that had residual deer scent from carcasses or blood remains present. Refuge bird banding programs are also experiencing bold bears taking over banding sites and damaging rocket net equipment. Valid, scientific data on population estimates is essential to develop black bear management strategies.

**Insects and Diseases:** Very little is known about the insect populations on the refuge. Several diseases potentially transmittable to humans associated with insects that do or potentially could occur on the refuge include: Lyme and other tick-borne diseases and West Nile's virus encephalitis and other mosquito-borne diseases.

Other diseases transmitted to humans documented on land adjacent to the refuge include rabies and distemper.

### INVASIVE AND/OR EXOTIC SPECIES

There are several invasive and/or exotic species found on the refuge. These include common reed or Phragmites (*Phragmites australis*), alligator weed (*Alternanthera philoxeroides*), Japanese stiltgrass (*Microstegium* sp.), parrot feather (*Myriophyllum aquaticum*), Sesbania (*Sesbania exaltata*), Japanese honeysuckle (*Lonicera japonica*), Canada thistle (*Cirsium arvense*), Chinese privet (*Ligustrum sinense*), fire ants (*Solenopsis invicta*), gypsy moth (*Lymantria dispar*), nutria (*Myocastor coypus*), European starling (*Sturnis vulgaris*), house sparrow (*Passer domesticus*), coyote (Canis latrans), and feral hog (*Sus scrofa*).

Alligator weed and parrot feather are exotic aquatic plants which out-compete native vegetation. Alligator weed has significantly spread and can be found in the majority of the refuge canals located on the east side of the refuge and, for the first time in 2005, on the Pungo Unit. Large mats of this weed are found floating in the Alligator River, Scuppernong River, and their tributaries, sometimes limiting or preventing accessibility to remote locations of the rivers. Parrot feather, originally an ornamental aquarium plant, is spreading at a slower rate but is becoming more frequently prevalent in refuge canals and small ponds.

The staff deploys up to five phermone-gypsy moth traps at high public use areas across the refuge to monitor the spread of gypsy moths. During the last 10 years of monitoring, two male moths were captured, one in 1997 and one in 1998.

Nutria, an exotic and invasive mammal species, was introduced in the United States in 1899. Nutria are polyestrus and can produce between 2 to 3 litters per year. This generalist species out competes the native muskrat and can cause erosion problems around dikes from their foraging behavior. Biologists observe sites that nutria use frequently in the Pungo Unit.

Fire ants have continued to spread throughout the refuge. Scientists know little about the adverse effects to ground nesting birds, herpetofauna, and small mammals on the refuge. The presence of large fire ant mounds has caused concerns for introducing ground fires during prescribed burn operations because the mounds are higher and drier than the surrounding terrain, burn more readily, and may carry the fire down into organic soil.

Small patches of Sesbania were first observed while conducting the 1999 vegetation surveys in the Smartweed impoundment. Within the last two growing seasons, the size of the patches has considerably increased. Treatments with glyphosate herbicide to eradicate this invasive species began during the fall of 2000 and continued through 2005. The presence of common reed will require continued early detection and rapid response to its detection through active management.

Control of common reed on the refuge is a top priority. This species has invaded approximately 300 acres of refuge habitat, including the natural shoreline community around Pungo Lake. Once established, this invasive species out-competes the preferred vegetation and eventually becomes a monoculture of reeds. Between 2000 and 2006, the refuge treated between 100 and 200 acres of Phragmites annually with with glyphosate or imazapyr herbicides.

# **CULTURAL RESOURCES**

There have been limited archaeological investigations within the refuge. No significant artifacts have been found. The wetland environment makes it unlikely that there are many cultural resources on the refuge. The small area of uplands (170 acres of the 110,106 acres on the refuge) is the most likely site of settlements or encampments. The staff must conduct management activities so as to avoid compromising sensitive sites.

## SOCIOECONOMIC ENVIRONMENT

The current area of Pocosin Lakes National Wildlife Refuge lies in Tyrrell, Washington, and Hyde Counties, North Carolina. Tyrrell, Washington, and Hyde Counties are in northeastern North Carolina with Dare County and the Atlantic Ocean to the east, Pamlico Sound to the south, Martin and Beaufort Counties, North Carolina, to the west, and the Albemarle Sound to the north. The areas have had little growth since 1900 despite rapid growth in Dare County on the coast to the East and the major highway to the coast passing through Tyrrell and Washington Counties. The lack of growth is due in large part to the poorly drained, deep organic soil that makes development expensive and environmentally hazardous. Unemployment and poverty rates are much higher than the State average; high school and college graduation rates are below the State average.

The area is still predominantly rural, and the largest towns and county seats are Columbia (2000 population: 819), Plymouth (2000 population 4,107), and Swan Quarter (2000 population 300). Like other rural areas throughout the country, outdoor activities are both popular and necessary. Hunting and recreational fishing are popular pastimes and farming, commercial fishing, and forestry are important elements of the economy.

## HISTORY OF THE AREA

**Tyrrell County:** The inhabitants of Tyrrell County at the time of European settlement were Coastal Algonquians called the Secotan. These Algonquians were the southernmost extent of a tribe that inhabited the Atlantic Coast north to Canada. They settled in relatively dispersed patterns with capital villages, villages, seasonal villages, and camps for specialized activities. The settlements were along the sounds, estuaries, major rivers, and tributaries. Some of the villages had regular internal organization with palisades and some were less organized with an open structure. They settled where they could conduct agriculture, fishing, shell fishing, hunting, and gathering close to the village. The farmsteads were occupied by extended families. The Coastal Algonquians grew corn, squash, sunflowers, beans, and native plants on sandy ridges. They traded extensively with the Tuscarora that inhabited the area west of the Tidewater region (Mathis, M.A. and J.J. Crow 2000).

The governor of colonial North Carolina established the Tyrrell Precinct in 1729 from parts of present-day Chowan, Bertie, Currituck, and Pasquotank Counties. The precinct was large and stretched from Roanoke Island to Tarboro. From 1774 to 1870, the governor formed Martin, Washington, and Dare Counties from parts of the Tyrrell Precinct. The North Carolina General Assembly chartered the town of Elizabeth in 1793, chartered it as the county seat in 1799, and changed its name to Columbia in

1810. The town had a population of 100 in 1810 and a diverse economy of mercantile trade, milling, county administration, and maritime occupations.

Agriculture and forest products have been important to the county from the time of early settlement. The rich soil with an organic topsoil layer has been the resource responsible for the county's high productivity. The first settlers farmed for survival and absentee landowners in Edenton. Landowners established large, nearly self-sufficient plantations. After the Civil War and the end of slavery, these large plantations failed and agricultural production declined, but the timber industry thrived. In the twentieth century, the use of mechanization and adoption of modern production techniques led the county's return to prominence as an agricultural area.

In the later part of the twentieth century, conservation agencies and organizations began to purchase areas less suited for agriculture and production forestry due to the deep organic soils. They managed those areas for wildlife habitat, the protection of unique ecological communities, and outdoor recreation. Recreation based on natural and cultural resources is a growing part of the local lifestyle.

**Hyde County:** The inhabitants of Hyde County at the time of European settlement were also Coastal Algonquians called the Machapungo and Mattamuskeets. By the early 1700s, most of the Indians lived on a reservation in the eastern part of the county. In 1711, the number of Indians was about 30, and by 1761, only 6 remained.

English explorers first arrived in the county in 1585. The early history of the county was dominated by maritime trade and featured the exploits of Edward Teach, also known as Blackbeard the Pirate. The first settlers were castaways from ships.

The North Carolina General Assembly formed Hyde County from Bath County in 1705, and originally named it Wickam County. It named the county Hyde County in 1712, in honor of Edward Hyde, the first governor of North Carolina.

In the 1800s, residents built many plantation homes in the county. The best known is the Octagon House in the eastern part of the county. With its rich soil with an organic topsoil layer, Hyde County has always had a good reputation for agricultural production, especially in corn. People traveled to the county from across the State for corn.

In 1837, the State Literary Board owned Lake Mattamuskeet and ordered the lake drained with a canal to the Pamlico Sound that decreased the size from 120,000 to 50,000 acres and its depth from a range of six to nine feet to two to three feet. The State established Mattamuskeet Drainage District to drain Lake Mattamuskeet completely with more drainage canals and a pumping plant in 1910 for crop production. The cost of maintaining the water levels necessary for production exceeded the profits from the crops. In 1932, the developers abandoned the operation. The large pumping plant built for the project was first converted into a hunting lodge and is now Mattamuskeet Lodge.

In 1934, the lake and the surrounding area became the Mattamuskeet National Wildlife Refuge. The lake attracts large populations of wintering waterfowl and the area is a haven for hunters and bird-watchers.

Agriculture has remained the most important part of the county's economy and lifestyle. The acreage in cropland increased dramatically in the 1970s, when soybean prices increased substantially. Much of that land was difficult to drain and maintain water levels necessary for production, and has been abandoned.

In the later part of the twentieth century, conservation agencies and organizations began to purchase areas less suited for agriculture and production forestry due to the deep organic soils. They manage those areas for wildlife habitat, the protection of unique ecological communities, and outdoor recreation. Recreation based on natural and cultural resources is a growing part of the local lifestyle. Some of the recreation has presented business opportunities to local residents in the form of guide services for hunting and fishing and the sale of hunting leases.

**Washington County:** The inhabitants of Washington County at the time of European settlement were also Coastal Algonquians called the Moratucs and the Secotans, who lived in the area as early as 10,000 years ago. By 1755, less than 100 years after settlement, the total Indian population in the northeastern part of North Carolina was less than 365 (Lee 1963).

Trapping, logging, and farming were the main sources of livelihood in the early years of the colony. Trade was begun with the West Indies and the northern colonies. The main exports were tar, pitch, turpentine, lumber, corn, and tobacco.

In 1702, entrepreneurs built a gristmill and sawmill in an area known as Lee's Mill. By 1799, the North Carolina General Assembly established Washington County and the town of Lee's Mill became the first county seat. Lee's Mill became Roper in 1890.

Several landowners built large estates in the county, chiefly Buncombe Hall, built in Roper, and Josiah Collins' Somerset Place on Lake Phelps. Traders shipped corn produced on Collins' plantation worldwide. Collins attempted to drain Lake Phelps into the Scuppernong River by way of a six-mile long canal 20 feet wide dug by 80 slaves imported directly from Africa. The canal helped with drainage, irrigation, and shipping. The plantation eventually grew to 100 buildings and 300 slaves (Tetterton 1998).

Plymouth, which was an important seaport until the Civil War, was laid out in 1785. It became the first incorporated town in the county in 1807 and is the present county seat. Its founders named it Plymouth, Massachusetts, from which the early settlers came (USDA Soil Conservation Service 1981).

During the Civil War, Union forces occupied the town from May 1862 to April 1864. Between April 17 and 20, 1864, 15,000 Confederate soldiers under the command of General Robert Hoke retook the town with the assistance of the ironclad ship C.S.S. Ram Albemarle. The Albemarle held the Union Navy on the Roanoke River. Three days later the Union Army and Navy retook Plymouth (Tetterton 1998).

In the twentieth century, life in Washington County evolved around agriculture, forest management, and the forest products industry.

#### LAND USE IN THE AREA

The historic land use in the area depended for the most part by the nature of the land. Hydric soils cover 97 percent of Tyrrell County, 99 percent of Hyde County, and 86 percent of Washington County. The hydric soils remained in forest, pocosin (shrubby plant communities), or marsh until the twentieth century. The major historic land uses have revolved around hunting upland game and waterfowl. Native Americans and farmers descended from European settlers cultivated crops on the uplands on the shoreline of the Albemarle Sound and Lake Mattamuskeet and terraces of streams for centuries. In the twentieth century, farmers drained much of the hydric mineral soil and shallow organic soil.

**Tyrrell County:** Today, Tyrrell County is 61 percent forested (153,400 acres) and 28 percent cropland (69,749 acres).

From 1997 to 2002, the land in farms increased 35 percent from 54,638 acres to 73,608 acres; the average size of farms increased 22 percent from to 661 acres to 809 acres; full-time farm operators increased 30 percent from 56 farms to 73 farms; total market value of agricultural products sold decreased 18 percent from \$35,687,000 to \$29,403,000; and average market value of agricultural products sold per farm decreased 24 percent from \$429,966 to \$323,110 (Table 14).

In 2002, soybeans accounted for 35,753 acres of cropland, the largest of any single crop in the county. Corn and wheat have also been important crops in Tyrrell County (Table 15) (USDA 2002).

**Hyde County:** Today, Hyde County is 60 percent forested (235,800 acres), 24 percent cropland (95,327 acres), and 11 percent marsh (44,729 acres).

From 1997 to 2002, the land in farms increased 8 percent from 95,327 acres to 103,089 acres; the average size of farms decreased 25 percent from 953 acres to 716 acres; full-time farm operators increased 22 percent from 74 farms to 90 farms; total market value of agricultural products sold decreased slightly from \$32,996,000 to \$32,868,000; and average market value of agricultural products sold per farm decreased 31 percent from \$329,965 to \$228,251 (Table 16).

In 2002, corn and soybeans accounted for 31,059 and 30,013 acres of cropland, the largest crops in the county. Cotton and wheat have also been important crops in Hyde County (Table 17) (USDA 2002).

**Washington County:** Today, Washington County is 38 percent forested (84,200 acres) and 45 percent cropland (100,388 acres).

From 1997 to 2002, the land in farms decreased 6 percent from 107,280 acres to 100,388 acres; the average size of farms increased 11 percent from 528 acres to 593 acres; full-time farm operators increased 13 percent from 126 farms to 143 farms; total market value of agricultural products sold decreased 32 percent from \$67,555,000 to \$46,149,000; and average market value of agricultural products sold per farm decreased 28 percent from \$332,784 to \$239,113 (Table 18).

In 2002, soybeans accounted for 33,365 acres of cropland, the largest of any single crop in the county. Corn, wheat, and cotton have also been important crops in Washington County (Table 19). The county produces more than six million broiler chickens (USDA 2002).

On the land surrounding the refuge, the major land use is farming and hunting. There is little residential construction in the wetlands surrounding the refuge. The well-drained areas of the county have had extensive residential and commercial development.

Table 14. Tyrrell County agricultural statistics from the 2002 USDA Census

| Number of Farms   | 91           |
|---|--------------|
| Acres in Farms  | 73,608       |
| Average Size of Farms (Acres)                             | 809          |
| Market Value of Land Per Farm                             | \$1,380,993  |
| Market Value of Land Per Acre                             | \$1,809      |
| Market Value of Equipment Per Farm                        | \$257,269    |
| Total Cropland (Acres)                                    | 68,406       |
| Market Value of All Products Sold                         | \$29,403,000 |
| Market Value of Products Sold Per Farm                    | \$323,110    |
| Market Value of Crops Sold                                | \$21,334,000 |
| Market Value of Livestock Sold                            | \$8,069,000  |
| Operators with Farm as Principal Occupation               | 73           |
| Operators with Another Occupation as Principal Occupation | 18           |
| Hogs in Inventory   | 0            |
| Hogs Sold   | 0            |
| Beef Cows in Inventory                                    | 214          |
| Beef Cows Sold  | 51           |
| Land in Soybeans (Acres)                                  | 35,753       |
| Land in Corn (Acres)                                      | 27,654       |
| Land in Wheat (Acres)                                     | 18,118       |
| Land in Cotton (Acres)                                    | 1,540        |

Table 15. Commodity production in Tyrrell County in 2002 and 1997 from the 2002 and 1997 USDA Census

| Commodity        | 2002 Production | 1997 Production | 1997-2002 Change |
|------------------|-----------------|-----------------|------------------|
| Soybeans (acres) | 35,753          | 27,490          | Increased 30%    |
| Corn (acres)     | 27,654          | 18,999          | Increased 45%    |
| Wheat (acres)    | 18,118          | 13,065          | Increased 39%    |
| Cotton (acres)   | 1,540           | 1,311           | Increased 17%    |
| Hog Inventory    | 0               | 39,087          | N/A              |
| Hogs Sold        | 0               | 156,539         | N/A              |
| Cattle Sold      | 51              | 250             | Decreased 80%    |

Table 16. Hyde County agricultural statistics from the 2002 USDA Census

| Number of Farms   | 144          |
|---|--------------|
| Acres in Farms  | 103,089      |
| Average Size of Farms (Acres)                             | 716          |
| Market Value of Land Per Farm                             | \$1,264,802  |
| Market Value of Land Per Acre                             | \$1,819      |
| Market Value of Equipment Per Farm                        | \$208,106    |
| Total Cropland (Acres)                                    | 91,524       |
| Market Value of All Products Sold                         | \$32,868,000 |
| Market Value of Products Sold Per Farm                    | \$228,251    |
| Market Value of Crops Sold                                | \$32,151,000 |
| Market Value of Livestock Sold                            | \$717,000    |
| Operators with Farm as Principal Occupation               | 90           |
| Operators with Another Occupation as Principal Occupation | 54           |
| Hogs in Inventory   | 3,300        |
| Hogs Sold   | 7,160        |
| Beef Cows in Inventory                                    | 180          |
| Beef Cows Sold  | 99           |
| Land in Corn (Acres)                                      | 31,059       |
| Land in Soybeans (Acres)                                  | 30,013       |
| Land in Cotton (Acres)                                    | 22,906       |
| Land in Wheat (Acres)                                     | 10,614       |

Table 17. Commodity production in Hyde County in 2002 and 1997 from the 2002 and 1997 USDA Census

| 0 "'             | 0000 D 1 4      | 4007 D          | 1000 1007 01     |
|------------------|-----------------|-----------------|------------------|
| Commodity        | 2002 Production | 1997 Production | 1992-1997 Change |
| Corn (acres)     | 31,059          | 31,990          | Decreased 3%     |
| Soybeans (acres) | 30,013          | 36,381          | Decreased 17%    |
| Cotton (acres)   | 22,906          | 4,212           | Increased 444%   |
| Wheat (acres)    | 10,614          | 18,989          | Decreased 44%    |
| Hog Inventory    | 3,300           | 9,890           | Decreased 67%    |
| Hogs Sold        | 7,160           | 25,059          | Decreased 71%    |
| Cattle Inventory | 180             | 427             | Decreased 58%    |
| Cattle Sold      | 99              | 142             | Decreased 30%    |

Table 18. Washington County agricultural statistics from the 2002 USDA Census

| Number of Farms   | 193          |
|---|--------------|
| Acres in Farms  | 114,423      |
| Average Size of Farms (Acres)                             | 593          |
| Market Value of Land Per Farm                             | \$1,124,786  |
| Market Value of Land Per Acre                             | \$1,924      |
| Market Value of Equipment Per Farm                        | \$157,276    |
| Total Cropland (Acres)                                    | 100,388      |
| Market Value of All Products Sold                         | \$46,149,000 |
| Market Value of Products Sold Per Farm                    | \$239,113    |
| Market Value of Crops Sold                                | \$34,027,000 |
| Market Value of Livestock Sold                            | \$12,122,000 |
| Operators with Farm as Principal Occupation               | 143          |
| Operators with Another Occupation as Principal Occupation | 50           |
| Broilers  | 6,051,300    |
| Hogs in Inventory   | 0            |
| Hogs Sold   | 9,090        |
| Beef Cows in Inventory                                    | 637          |
| Beef Cows Sold  | 643          |
| Land in Soybeans (Acres)                                  | 33,365       |
| Land in Corn (Acres)                                      | 28,346       |
| Land in Cotton (Acres)                                    | 26,901       |
| Land in Wheat (Acres)                                     | 15,727       |
| Land in Peanuts (Acres)                                   | 3,016        |
| Land in Tobacco (Acres)                                   | 311          |

Table 19. Commodity production in Washington County in 2002 and 1997 from the 2002 and 1997 USDA Census

| Commodity        | 2002 Production | 1997 Production | 1997-2002 Change |
|------------------|-----------------|-----------------|------------------|
| Soybeans (acres) | 33,365          | 40,792          | Decreased 18%    |
| Corn (acres)     | 28,346          | 30,734          | Decreased 8%     |
| Cotton (acres)   | 26,901          | 7,692           | Increased 250%   |
| Wheat (acres)    | 15,727          | 25,381          | Decreased 38%    |
| Peanuts (acres)  | 3,016           | 2,785           | Increased 8%     |
| Tobacco (acres)  | 311             | 449             | Decreased 31%    |
| Broilers         | 6,051,300       | 4,868,100       | Increased 24%    |
| Hog Inventory    | 0               | 72,730          | N/A              |
| Hogs Sold        | 9,090           | 201,676         | Decreased 95%    |
| Cattle Sold      | 643             | 607             | Increased 6%     |

### DEMOGRAPHICS IN THE AREA

**Tyrrell County:** Tyrrell County is primarily rural with a total estimated population of 4,149 in 2000 (U.S. Census Bureau 2000). The county gained 7.6 percent of its population between 1990 and 2000 (U.S Census Bureau 2000). Columbia, the county seat, is the largest town but the population is widely dispersed throughout the unincorporated areas of the county.

The population is 56.5 percent white, 39.4 percent black, 3.6 percent hispanic, 0.2 percent Native American, and 0.7 percent Asian (U.S. Census Bureau 2000). In 2000, the mean family income was \$21,616, substantially below the State average of \$35,320. The poverty rate was 25.7 percent of the population, well above the State average of 12.6 percent (U.S. Census Bureau 2000). The average unemployment rate 2004 was 7.8 percent, well above the State of North Carolina unemployment rate of 5.5 percent (North Carolina Employment Security Commission 2004).

The percentage of high school graduates in the population older than 25 is 51 percent; the percentage of college graduates is 7 percent. The state averages are 78.1 percent for high school graduation and 22.5 percent for college graduation (U.S. Census Bureau 2000). Home ownership rate is 74.9 percent, above the State average rate of 69.4 percent. There are 2.42 persons per household in Tyrrell County, slightly below the State average of 2.49.

**Hyde County:** Hyde County is primarily rural with a total estimated population of 5,826 in 2000 (U.S. Census Bureau 2000). The county gained 7.7 percent of its population between 1990 and 2000 (U.S. Census Bureau 2000). Swan Quarter, the county seat, is the largest town but the population is widely dispersed throughout the unincorporated areas of the county.

The population is 62.7 percent white, 35.1 percent black, 2.2 percent hispanic, 0.3 percent Native American, and 0.4 percent Asian (U.S. Census Bureau 2000). In 2000, the mean family income was \$23,568, substantially below the State average of \$35,320. The poverty rate was 24.8 percent of the population, well above the State average of 12.6 percent (U.S. Census Bureau 2000). The average unemployment rate in 2004 was 7.2 percent, well above the State of North Carolina unemployment rate of 5.5 percent (North Carolina Employment Security Commission 2004).

The percentage of high school graduates in the population older than 25 is 52 percent; the percentage of college graduates is 7 percent. The state averages are 78.1 percent for high school graduation and 22.5 percent for college graduation (U.S. Census Bureau 2000). Home ownership rate is 78.4 percent, above the State average rate of 69.4 percent. There are 2.36 persons per household in Hyde County, slightly below the State average of 2.49.

**Washington County:** Washington County is primarily rural with a total estimated population of 13,723 in 2000 (U.S. Census Bureau 2000). The county lost 2.0 percent of its population between 1990 and 2000 (U.S Census Bureau 2000). Plymouth, the county seat, is the largest town but the population is widely dispersed throughout the unincorporated areas of the county.

The population is 48.3 percent white, 48.91 percent black, 2.3 percent hispanic, 0.1 percent Native American, and 0.3 percent Asian (U.S. Census Bureau 2000). In 2000, the mean family income was \$27,726, substantially below the State average of \$35,320. The poverty rate was 20.5 percent of the population, well above the State average of 12.6 percent (U.S. Census Bureau 2000). The average unemployment rate in 2004 was 7.3 percent, well above the State of North Carolina unemployment rate of 5.5 percent (North Carolina Employment Security Commission 2004).

The percentage of high school graduates in the population older than 25 is 56 percent; the percentage of college graduates is 9 percent. The state averages are 78.1 percent for high school graduation and 22.5 percent for college graduation (U.S. Census Bureau 2000). Home ownership rate is 73.6 percent, above the State average rate of 69.4 percent. There are 2.52 persons per household in Hyde County, slightly above the State average of 2.49.

## EMPLOYMENT IN THE AREA

**Tyrrell County:** Agriculture is the largest employer in Tyrrell County, employing 186 of the county's 530 employees with an annual payroll of \$8.3 million in 2000 (U.S. Department of Commerce, County Business Patterns 2000). There is no single large employer in the county (North Carolina Economic Security Commission 2002).

In 2000, the sectors employing the largest numbers of persons were in decreasing order as follows: agriculture, retail trade, manufacturing, construction, finance, lodging, and food service (U.S. Census Bureau 2000).

**Hyde County:** Lodging and food service and retail trade are the largest employers in Hyde County, employing 277 and 223 of the county's 1,044 employees with an annual payroll of \$22.4 million in 2000 (U.S. Department of Commerce, County Business Patterns 2000). This is due in large part to the tourists attracted to the Outer Banks of Hyde County (North Carolina Economic Security Commission, 2002).

In 2000, the sectors employing the largest numbers of persons were in decreasing order as follows: lodging and food service, retail trade, agriculture, manufacturing, construction, wholesale trade, health care, finance, forestry and fishing, real estate, administrative support services, and recreation (U.S. Census Bureau, Economic Census 2000).

**Washington County:** Manufacturing is the largest employer in Washington County, employing more than 1,000 of the county's 3,998 employees with an annual payroll of \$129.8 million in 2000 (U.S. Department of Commerce, County Business Patterns 2000). This is due in large part to the wood products industry (North Carolina Economic Security Commission 2002).

In 2000, the sectors employing the largest numbers of persons were in decreasing order as follows: manufacturing, retail trade, health care, agriculture, lodging and food service, transportation, wholesale trade, transportation, administrative support, forestry and fishing, and finance (U.S. Census Bureau, Economic Census 2000).

#### FORESTRY IN THE AREA

**Tyrrell County:** Timber has always been a source of wealth for Tyrrell County. However, much of the timber was cleared in order to cultivate the land for corn, soybeans, and other crops.

Today, Tyrrell County is approximately 61 percent forested, with 153,400 acres of forestland. In contrast, 60 percent of North Carolina is forested. Fifty-four percent of the county's forest is in oakgum-cypress, 25 percent is in pine, 19 percent is in oak-pine, and 2 percent is in oak-hickory (USDA Forest Service 2002).

In 2000, private landowners and the Federal Government were the largest forest landowners and each owned 34 percent of the county's forested land. The State owned 19 percent and forest industry owned 13 percent (USDA Forest Service 2002).

**Hyde County:** Timber has always been a source of wealth for Hyde County. However, much of the timber was cleared in order to cultivate the land for corn, soybeans, and other crops.

Today, Hyde County is approximately 60 percent forested, with 235,800 acres of forestland. In contrast, 60 percent of North Carolina is forested. Fifty-two percent of the county's forest is in pine, 32 percent is in oak-gum-cypress, 11 percent is in oak-hickory, and 5 percent is in oak-pine (USDA Forest Service 2002).

In 2000, private landowners were the largest forest landowners with 55 percent of the county's forestland. The Federal Government owned 28 percent, forest industry owned 15 percent, and the State owned 2 percent (USDA Forest Service 2002).

**Washington County:** Timber has always been a source of wealth for Washington County. However, much of the timber was cleared in order to cultivate the land for corn, soybeans, and other crops.

Today, Washington County is approximately 38 percent forested, with 84,200 acres of forestland. In contrast, 60 percent of North Carolina is forested. Forty-one percent of the county's forest is in pine, 19 percent is in oak-gum-cypress, 18 percent is in oak-hickory, and 11 percent is in oak-pine, and 5 percent in elm-ash-cottonwood (USDA Forest Service 2002).

In 2000, private landowners were the largest forest landowners with 54 percent of the county's forestland. Forest industry owned 27 percent, the Federal Government owned 15 percent, and the State owned 4 percent (USDA Forest Service 2002).

### OUTDOOR RECREATION IN THE AREA

Fish and wildlife resources have had a profound effect on recreation in the area. Tyrrell, Hyde, and Washington Counties have always had an abundance of fish and game, due to its diversity of lands and waters. Early in history, sportsmen-established clubs were created in the area for the purpose of protecting game and wildlife. Later, as part of a comprehensive wildlife management program, Mattamuskeet, Swanquarter, and Pocosin Lakes National Wildlife Refuges were created to conserve and restore habitat for native wildlife and migratory birds. In addition to the refuges, there are eight North Carolina state game lands, a state park, an area managed by the Conservation Fund, and several parcels protected by the Nature Conservancy in the area.

Recreation in the area is also based on the water in the Albemarle and Pamlico Sounds, Scuppernong and Alligator Rivers, and Lake Phelps and Lake Mattamuskeet. Boat ramps provide access to the rivers and sounds. Numerous outfitters provide boats and guided tours. The North Carolina Coastal Plain Paddle Trails Guide lists eighty-nine miles on nine trails in Tyrrell, Hyde, and Washington Counties (North Carolina Division of Parks and Recreation 2001). Pettigrew State Park has 1,200 acres of land and 16,600 acres of water on Lake Phelps.

The State of North Carolina manages the 1,825-acre Lantern Acres Game Land; 614-acre Pungo River Game Land; 5,426-acre Bachelor Bay Game Land; 5,482-acre Van Swamp Game Land; 600-acre J. Morgan Futch Game Land; 1,394-acre New Lake Game Land; and 31,057-acre Gull Rock Game Land in Tyrrell, Hyde, and Washington Counties for wildlife management and hunting opportunities.

The Partnership for the Sounds is a non-governmental organization that promotes and supports ecotourism in the region and has been proactive in publicizing recreation opportunities on the refuge. The Partnership's headquarters is in Columbia at the North Carolina Department of Transportation's visitor center adjacent to the refuge office and visitor center.

## **OUTDOOR RECREATION ECONOMICS**

Fish and wildlife are the focus of the refuge, but they are also important to the local economy. First, a commercial fishery is present in both the Albemarle and Pamlico Sounds and the Alligator River. Blue crab and flounder are the major species harvested. Second, hunting and fishing are economically important to local businesses, both directly as the local population spends money and indirectly as an attraction that draws sportsmen from outside the county.

Unfortunately, a general lack of regard for the conservation of fish and wildlife resources combined with wetland clearing and draining, has led to the loss of valuable fishery spawning grounds and the loss of habitat for many wildlife species. In the attempt to restore and protect some of these resources, Pocosin Lakes National Wildlife Refuge serves an important role, not only by providing habitat for a diversity of plant and wildlife species, but also as a place where people can go to enjoy these resources, either through observation or through hunting or fishing.

The Fish and Wildlife Service surveyed participants in wildlife-dependent recreation in North Carolina in 2001. The survey documented an average expenditure of \$69 per day by anglers, \$74 per day for hunters, and \$199 per day for wildlife observers and photographers (U.S. Fish and Wildlife Service 2001).

The Partnership for the Sounds had a study done of the economic impact of its facilities. The study demonstrated that the average visitor spent \$108 per visit, with a range of \$63.70 to \$332.55 per day (Vogelsang 2001). A similar study of visitors at the Chincoteague National Wildlife Refuge in Virginia also showed a range of expenditures from \$62 to \$101 per day (U.S. Environmental Protection Agency 1997).

A study commissioned by the State of New Jersey demonstrated that the average visitor to the shorebird migration spent \$130 per day (New Jersey Department of Environmental Protection 2000). Birdwatchers on eight national wildlife refuges in New Jersey reported a range of expenditures from \$25 to \$41 per day (Kerlinger 1994).

Ecotourists on Dauphin Island, Alabama, spent an average of \$60 per visitor per day (Kerlinger 1999).

Bird watchers on High Island, Texas, reported an average expenditure of \$46 per day; and non-residents reported \$693 per trip (Eubanks, Kerlinger, and Payne 1993). The average visitor to the Great Texas Coastal Birding Trail spent \$78 per day (Eubanks and Stoll 1999).

Studies at the Santa Ana National Wildlife Refuge in south Texas demonstrated a range of expenditures from \$88 to \$145 per day on nature-based tourist activities. The Laguna Atascosa National Wildlife Refuge in south Texas reported a range of \$83 to \$117 per day (U.S. Environmental Protection Agency 1997).

Bird watchers to the Salton Sea National Wildlife Refuge in California spent an average of \$57 per day (National Audubon Society 1998).

When improved access, facilities, and staffing are added, Pocosin Lakes National Wildlife Refuge can serve as an important role in the economic life of the community. Local officials consider eco-tourism, hunting, fishing, wildlife observation and photography, and environmental interpretation elements of a desirable industry. As the population increases and the number of places left to enjoy wildlife decreases, the refuge may become even more important to the local community. It can benefit the community directly by providing recreational opportunities for the local population, and indirectly by attracting tourists from outside the county to generate additional dollars to the local economy.

Table 20. Economic and population data for northeastern North Carolina Counties

| County   | Average<br>Income <sup>1</sup> | Poverty<br>Rate (%) <sup>1</sup> | Average 2004<br>Unemployment<br>Rate (%) <sup>2</sup> | 2000<br>Population <sup>1</sup> | Population Trend <sup>1</sup> |  |  |
|--|--------------------------------|----------------------------------|---|---------------------------------|-------------------------------|--|--|
| N. Carolina  | \$35,320                       | 12.6                             | 5.5   |                                 | +21% since 1990               |  |  |
| Counties in the Vicinity of the Pocosin Lakes National Wildlife Refuge |                                |                                  |   |                                 |                               |  |  |
| Hyde   | \$23,568                       | 24.8                             | 7.2   | 5,826                           | -37% since 1900               |  |  |
| Tyrrell  | \$21,616                       | 25.7                             | 7.8   | 4,149                           | -17% since 1900               |  |  |
| Washington   | \$27,726                       | 20.5                             | 7.3   | 13,723                          | Same as 1960                  |  |  |
| Other Northeastern North Carolina Counties                             |                                |                                  |   |                                 |                               |  |  |
| Beaufort   | \$28,614                       | 17.4                             | 6.9   | 44,958                          | +6% since 1990                |  |  |
| Bertie   | \$22,816                       | 12.6                             | 8.2   | 19,773                          | Same as 1990                  |  |  |
| Camden   | \$35,423                       | 12.2                             | 3.8   | 6,885                           | +16% since 1990               |  |  |
| Carteret   | \$34,348                       | 11.8                             | 4.7   | 59,383                          | +13% since 1990               |  |  |
| Chowan   | \$27,900                       | 18.7                             | 4.9   | 14,526                          | +7% since 1990                |  |  |
| Craven   | \$33,214                       | 13.8                             | 4.9   | 91,436                          | +12% since 1990               |  |  |
| Currituck  | \$36,287                       | 10.8                             | 2.8   | 18,190                          | +166% since 1970              |  |  |
| Dare   | \$35,258                       | 8.1                              | 5.1   | 29,967                          | +328% since 1970              |  |  |
| Gates  | \$30,087                       | 15.4                             | 4.2   | 10,516                          | Same as 1900                  |  |  |
| Halifax  | \$24,471                       | 23.6                             | 8.1   | 57,370                          | Same as 1950                  |  |  |
| Hertford   | \$23,724                       | 23.1                             | 6.0   | 22,601                          | Same as 1960                  |  |  |
| Martin   | \$26,058                       | 20.1                             | 7.1   | 25,593                          | Same as 1940                  |  |  |
| Northampton  | \$24,218                       | 23.1                             | 7.3   | 22,086                          | Same as 1980                  |  |  |
| Pamlico  | \$28,629                       | 16.8                             | 4.7   | 12,934                          | +14% since 1990               |  |  |
| Pasquotank   | \$29,305                       | 19.0                             | 4.7   | 34,897                          | +11% since 1990               |  |  |
| Perquimens   | \$26,489                       | 19.5                             | 4.8   | 11,368                          | Same as 1920                  |  |  |

<sup>&</sup>lt;sup>1</sup> U.S. Census Bureau, 2000 Census of the United States <sup>2</sup> North Carolina Economic Security Commission, December 2004

## TOURISM IN THE AREA

Tourism in the area is based on the natural resources and cultural attractions in the area. Boat ramps provide access to the rivers, bays, and sounds for fishing, hunting, and boating. Numerous outfitters provide boats and guided tours. The Atlantic Ocean attracts swimmers, surfers, sunbathers, and anglers to the Outer Banks of Dare County. The Outer Banks attract seven million tourists per year.

More developed tourist attractions based on natural resources include the Mattamuskeet and Swanquarter National Wildlife Refuges, Alligator River National Wildlife Refuge, Buckridge National Estuarine Research Reserve, and Palmetto Peartree Preserve.

Pocosin Lakes National Wildlife Refuge could serve as an additional attraction to tourists visiting the area. If the Service provided better roads and more facilities within the refuge, tourists might stay longer in the area to enjoy the opportunities provided for wildlife-dependent recreation and environmental education. This could generate more income for the local economy.

## **TRANSPORTATION**

In its early days, residents of the area relied on water transportation. The rivers and streams that crisscross the counties served as a means for transportation, trade, and communication between almost every community in the area. The Scuppernong River, Alligator River, and Albemarle Sound were once the major transportation avenues in the area. As the area grew and the railroad arrived, river and boat traffic declined. The waterways are still important as sources of income and for recreation.

In the twentieth century with the popularity of automobiles, the State developed a network of highways connecting the county to all areas of the eastern United States. North Carolina Highway 32 and U.S. Highway 17 connect the refuge with the Virginia Beach, Norfolk, and Chesapeake areas. U.S. Highway 64 connects the refuge with Raleigh, North Carolina, and the northeastern United States by way of Interstate 95. A number of smaller roads connect the various communities in the area. There is an international airport in Norfolk/Virginia Beach 100 miles north of the refuge and a regional airport in Greenville 90 miles west of the refuge.

#### CULTURAL ENVIRONMENT

The local area features cultural activities in small local art galleries, antique shops, and at fairs and festivals.

Virginia Beach is in a major metropolitan area 100 miles north of the refuge that supports a wide range of cultural facilities and events. The Virginia Beach Pavilion is a 63,000-square-foot convention center that hosts dozens of events annually from craft shows to musical and theatrical performances. The Little Theater of Virginia Beach hosts plays throughout the year. The 20,000-seat Virginia Beach Amphitheater is the site of live musical performances. The Contemporary Art Center of Virginia features changing exhibitions by national and international artists, as well as performing arts performances. It attracts 400,000 visitors annually. The Atlantic Wildfowl Museum celebrates the art of decoy making that was instrumental in attracting the first settlers to the area.

The Scope in Norfolk is a 12,600-seat arena that hosts live music performances, as well as sports events. The 2,400-seat Chrysler Hall is the site of theatrical performances. The historic Wells Theater is the 600-seat home to the Virginia Stage Company. The 675-seat Attucks Theater is the site of African-American stage performances. The 1632-seat Harrison Opera House is home to the Virginia Opera. The Chrysler Museum of Art is a venue for 30,000 pieces of painting, sculptures, and decorative arts from the world over. The 12,067-seat Harbor Park is home to the Norfolk Tides baseball team.

#### REFUGE ADMINISTRATION AND MANAGEMENT

### LAND PROTECTION AND CONSERVATION

Congress established the 12,000-acre Pungo National Wildlife Refuge in 1963 by the authority of the Migratory Bird Conservation Act of 1929. The Service established the Pocosin Lakes National Wildlife Refuge in 1990 and made the Pungo Refuge a unit of the refuge. The refuge now includes 110,106 acres. The Service did not establish an acquisition boundary before establishment or since, so there is no approved acquisition boundary beyond the refuge ownership (Figure 5).

There are other lands in the area protected by State agencies and non-governmental organizations in Tyrrell, Washington, and Hyde Counties (Table 21).

Table 21. Protected lands in Tyrrell, Washington, and Hyde Counties

| Agency or Organization                          | Name of Property           | Acreage                    |
|---|----------------------------|----------------------------|
| North Carolina Division of Parks and Recreation | Pettigrew State Park       | Land-1,200<br>Water-16,600 |
| North Carolina Division of Coastal Management   | Buckridge Coastal Reserve  | 18,000                     |
| North Carolina Wildlife Resources Commission    | Lantern Acres Game Land    | 1,825                      |
| North Carolina Wildlife Resources Commission    | Pungo River Game Land      | 614                        |
| North Carolina Wildlife Resources Commission    | Bachelor Bay Game Land     | 5,426                      |
| North Carolina Wildlife Resources Commission    | Van Swamp Game Land        | 5,482                      |
| North Carolina Wildlife Resources Commission    | J. Morgan Futch            | 600                        |
| North Carolina Wildlife Resources Commission    | New Lake Game Land         | 1,394                      |
| North Carolina Wildlife Resources Commission    | Gull Rock Game Land        | 31,057                     |
| Conservation Fund                               | Palmetto Peartree Preserve | 9,700                      |
| The Nature Conservancy                          | Scuppernong River Preserve | 653                        |
| Total   |                            | 92,551                     |

DARE COUNTY VITIGATOR RIVER HYDE COUNTY NC 84 ALBEMARLE SOUND New Lake Lake Pheips WASHINGTON COUNTY CHOWAN COUNTY BEAUFORT COUNTY NC 308 BERTIE COUNTY US 284

Figure 5. Existing boundary of the Pocosin Lakes National Wildlife Refuge

## Visitor Services

The National Wildlife Refuge System Improvement Act of 1997 recognized six wildlife-dependent priority public uses as recreation activities the refuge should support if it had the staff and funding to conduct them safely. Those priority public uses are: hunting, fishing, wildlife observation, wildlife photography, and environmental education and interpretation.

In the FY 2007 Refuge Annual Performance Plan, the staff estimated approximately 65,850 people visited the refuge in FY 2006. The staff based this estimate on observations during daily refuge activities and the number of visitors signing the guest registration book at the refuge's visitor center in Columbia (which was open only 24 to 32 hours per week). A good method for measuring the total number of actual visitors a year is currently unavailable. Therefore, these estimates are probably not accurate. Many visitors to the refuge participate in wildlife observation (up to 20,000) and hunting (up to 10,000). Education and outreach efforts away from the refuge at local festivals, events, and field days are the leading tools in generating interest in the refuge. Visitation estimates were much higher in previous years but have declined since the loss of a visitor services' specialist position in 2005.

The refuge's visitor center/office complex (which opened in 2001) attracts many visitors to the refuge. The visitor center, dedicated as the Walter B. Jones, Sr., Center for the Sounds (named after a long-time North Carolina Congressional Representative), is adjacent to the North Carolina Department of Transportation's Tyrrell County Visitor Center in Columbia. The staff of the Partnership for the Sounds, Inc., which operates the visitor center, estimates that over 460,000 people stop for information. Therefore, actual refuge visitor numbers may be significantly higher than the estimates above. The refuge visitor center offers a range of displays and a gift shop. A video about the refuge and the Roanoke-Tar-Neuse-Cape Fear Ecosystem is available for the public to view in the 68-seat auditorium.

### **Access**

The location of the refuge headquarters is 205 South Ludington Drive, just south of North Carolina Highway 64 in Columbia, North Carolina, at the Walter B. Jones, Sr., Center for the Sounds. The new headquarters is located on the eastern bank of the Scuppernong River. There the refuge maintains a three-quarter-mile interpretive boardwalk and an outdoor classroom. The visitor center contains a gift shop and 68-seat auditorium. There is an environmental education classroom located in the office complex portion of the center and an outdoor classroom along the Scuppernong River Interpretive Boardwalk.

The refuge maintains a field station for interns and education programs at the former office headquarters in Creswell, North Carolina, on the west side of Lake Phelps at 3157 Shore Drive. The Pocosin Lakes Refuge maintenance facility is located on the southwest corner of the Pungo Unit at 601 Refuge Road in Pantego, North Carolina.

The Pungo Unit is accessible from North Carolina Highway 45 in Pantego. The Frying Pan Unit can be accessed from North Carolina Highway 94, south of Columbia. Other access points to the refuge are North Carolina Highway 94 and Northern Road south of Columbia, Shore Drive in Creswell, and New Lake Road.

The Pungo Unit comprises approximately 12,500 acres of the refuge. This unit includes Pungo Lake, which is roughly 2,800 acres, and several impoundments that provide food and a resting place for migratory waterfowl in winter. There is an observation tower and Kuralt Trail kiosk located on the south side of Pungo Lake (Figure 6). The Kuralt Trail of the refuge is composed of 12 miles of designated roads on the Pungo Unit.

The Frying Pan Unit is approximately 5,700 acres. Trux Road, on this unit, is open to all-terrain vehicles during the hunting season. This part of the refuge also offers good fishing opportunities. There is a State-maintained boat ramp located on refuge property that provides access to Frying Pan Lake and the Alligator River.

New Lake lacks adequate public access. Most access roads leading to the lake are private. Boundary Road, located south of New Lake Road away from the lake, is open to ATVs during the hunting season. Much of the road runs parallel to the Intracoastal Waterway.

Most of the interior of refuge is open to public use during daylight hours only. An area that is closed will either have a locked gate at the entrance with an "Area Closed" sign or will have the boundary posted with "Area Closed" signs. Gates and "No Vehicle" signs indicate when the public cannot drive on a road.

There are many opportunities to observe wildlife and participate in photographic opportunities throughout the refuge.

The refuge has approximately 250 miles of dirt roads which are accessible to the public. Approximately 80 miles of roads are open to public licensed vehicular travel. Horseback riding is also allowed on these roads with a special use permit. Another approximately 27 miles of roads are designated all-terrain vehicle trails that hunters may use to access remote hunting areas during the hunting season. The remaining roads are closed to all motorized vehicles. A person can walk or take a bicycle on all of the dirt roads, even those closed to motorized vehicles, unless the area is posted as a closed area due to refuge activities. No off-road vehicle travel of any kind is allowed.

Some refuge lands can be accessed by boat from the northwest and southwest forks of the Alligator River, the Intracosatal Waterway, the Scuppernong River, and the Alligator River (Frying Pan Unit).

# Hunting

State seasons and bag limits apply with the exception of the Pungo Unit. On the Pungo Unit, hunting with bow for deer begins on the date the State designates and lasts through the end of November. The refuge allows gun hunting for deer on the Pungo Unit by special permit only and accepts applications for the 1,125 permits issued. The refuge permit hunts usually consist of four to five two-day hunts on weekends beginning in late September and continuing into October. The Service does not allow general archery hunting during the two-day permit hunts although archery equipment, as well as muzzleloaders or shotguns, can be used by permitted hunters.

The service has closed Pungo and New Lakes to all hunting activities. Other areas closed to hunting are specified in regulations and on brochures.

Over 8,000 hunting visits occur on Pocosin Lakes National Wildlife Refuge each year.

DARE COUNTY VITICVIOR BIAER TARRELL COUNTY HYDE COUNTY NC 34 Columbia ALBEMARLE SOUND Lake Phetps WASHINGTON COUNTY CHOWAN COUNTY BEAUFORT COUNTY AC 308 BERTIE COUNTY US 284

Figure 6. Current visitor facilities at Pocosin Lakes National Wildlife Refuge

## **Fishing**

The Service allows fishing on the waters of Pungo from March 1 to October 31. All other waters on the Pungo Unit are open year-round except during the special two-day (Friday/Saturday) permit hunts in late September and October. Fishing in canals is popular during spring and summer months. Primary species caught include black fish, black crappie, several species of sunfish, and catfish. Approximately 1,500 anglers use the refuge every year.

The refuge permits fishing on New Lake except during the wintering waterfowl period (November – February), but access is difficult.

# **Interpretive and Environmental Education Programs**

The refuge staff gives twelve talks and slide presentations to various groups annually. The refuge has also participated in various local festivals and field days setting up displays and presenting educational demonstrations. The new visitor center/office complex provides a number of displays, both static and interactive. The gift shop offers a variety of merchandise including field guides, nature books, and other materials. Guided group tours or field trips are sometimes available upon request. The staff reached an estimated 200,000 people with education, interpretive, or outreach programs in 2004, but that number has dropped significantly since the abolishment of the park ranger position.

## Wildlife Observation and Photography

The majority of the refuge's 20,000 to 30,000 wildlife observers and photographers generally visit the Pungo Unit. This area of the refuge is known for its large concentration of wintering waterfowl and a dense population of black bear. The Pungo Unit has an elevated observation platform overlooking Pungo Lake, which the Service built in 1977, and replaced in 2004. The unit also contains several moist-soil units and impoundments that provide food and a resting place for wintering waterfowl.

The interpretive trail located on the Scuppernong River in Columbia is another area that may be used for observation and photography. Neotropical migratory songbirds and wildflowers are plentiful here during the spring and summer.

## Walking/Hiking/Bicycling

The Service permits walking and hiking anywhere on the refuge unless the area is posted as closed. Bicycling is allowed on all established roads and trails (off-road bicycling is not permitted). The Service considers these modes of transportation that facilitate the priority public uses.

# Canoeing/Kayaking/Boating

The Service does not allow boating on Pungo Lake and does not allow boating on New Lake from November through February. The parts of the refuge that have access by boat are the north and southwest forks of the Alligator River. Other local areas that allow boating include New Lake Fork Canal, Alligator and Scuppernong Rivers, and Frying Pan Lake. The Service considers these modes of transportation that facilitate the priority public uses.

PERSONNEL, OPERATIONS, AND MAINTENANCE

The refuge's current staff is listed in Table 22 below.

Table 22. Staff of the Pocosin Lakes National Wildlife Refuge

| Position   | Program                | Employment Status |  |  |  |
|--|------------------------|-------------------|--|--|--|
| Project Leader (GS-0485-13)  | Refuge                 | PFT               |  |  |  |
| Deputy Project Leader (GS-0485-12)   | Refuge                 | PFT               |  |  |  |
| Wildlife Biologist (GS-0486-11)  | Refuge                 | PFT               |  |  |  |
| *Park Ranger (GS-0025-09)  | Refuge                 | PFT               |  |  |  |
| Office Assistant (GS-0303-06)  | 50% Refuge<br>50% Fire | PFT               |  |  |  |
| *Office Assistant (GS-0303-04)   | Refuge                 | TFT               |  |  |  |
| Crane Operator (WG-5725-09)  | Refuge                 | PFT               |  |  |  |
| *Maintenance Mechanic (WG-5716-09)   | Refuge                 | PFT               |  |  |  |
| Equipment Operator (WG-5716-08)  | Refuge                 | PFT               |  |  |  |
| Fire Management Officer (GS-0401-11)   | Fire                   | PFT               |  |  |  |
| Equipment Operator (Fire) (WG-5716-08)   | Fire                   | PFT               |  |  |  |
| Equipment Operator (Fire) (WG-5716-08)   | Fire                   | PFT               |  |  |  |
| Equipment Operator (Fire) (WG-5716-08)   | Fire                   | PFT               |  |  |  |
| Forestry Technician (Fire) (GS-0462-06)  | Fire                   | PFT               |  |  |  |
| Forestry Technician (Fire) (GS-0462-05)  | Fire                   | PFT               |  |  |  |
| Forestry Technician (Fire) (GS-0462-04)  | Fire                   | PFT               |  |  |  |
| PFT = permanent full time, TFT = temporary full time, PS = permanent seasonal  |                        |                   |  |  |  |
| *Since this planning effort hegan, the Park Ranger, Maintenance Mechanic, and TET Office Assistant positions have been |                        |                   |  |  |  |

<sup>\*</sup>Since this planning effort began, the Park Ranger, Maintenance Mechanic, and TFT Office Assistant positions have been abolished.

The Fish and Wildlife Service administers Pocosin Lakes National Wildlife Refuge from an office located in Columbia along the Scuppernong River near the northeastern-most portion of the refuge. The Service houses the maintenance and fire crews at a shop facility on the Pungo Unit in the southwestern corner of the refuge.

The refuge staff administers 110,106 acres of fee title land in Tyrrell, Washington, and Hyde Counties, North Carolina. Most of the land is wetlands and much of those wetlands has peat soils that cannot support equipment, roads, or buildings. The refuge has an extensive road and drainage ditch system installed by previous owners. The principal habitat management activity is water management to provide optimum conditions for waterfowl, wading birds, and shorebirds in managed wetlands on the Pungo Unit and water table management throughout the natural habitat on the refuge. The staff conducts prescribed fire according to the fire management plan and maintains roads and roadsides as firebreaks to manage wild fires. Cooperative farmers manage the refuge cropland.

# **Refuge Infrastructure**

#### Roads and Trails

There are 250 miles of roads on the refuge that are open to the public. The Service allows use of these roads for travel by foot or bicycle for hunting, fishing, wildlife observation, wildlife photography, and environmental education and interpretation. Approximately 80 miles of these roads are open to public licensed vehicular travel and another approximately 27 miles of roads are open to all-terrain vehicle travel for hunting. The refuge also maintains roads for administrative access for wildlife and habitat management and law enforcement. The refuge has a three-quarter-mile interpretive trail on the east bank of the Scuppernong River outside the visitor center.

# Communication Systems

The refuge communications system is currently limited to mobile radios with base stations at the headquarters and shop. Cellular phones are also used for communication between the field and office.

Solid Waste Collection and Disposal

Presently, there is no solid waste collection and disposal on refuge lands.

# III. Plan Development

### PUBLIC INVOLVEMENT AND THE PLANNING PROCESS

Representatives from the Fish and Wildlife Service and State wildlife agency personnel attended initial planning meetings that included a review of the biological program. At these initial meetings, they discussed strategies for completing the comprehensive conservation plan, identified the staff's issues and concerns, and compiled a mailing list of likely interested government agencies, non-governmental organizations, businesses, and individual citizens. The Service invited these agencies, organizations, businesses, and citizens to participate in six public scoping meetings on February 15, 16, 20, 22, and 23, 2001, in Washington, Plymouth, Columbia, Swanquarter, and Manns Harbor, North Carolina. They introduced the audience to the refuge and its planning process and asked them to identify their issues and concerns. The Service published announcements giving the location, date, and time for the public meeting in the *Federal Register* and legal notices in local newspapers. They also sent press releases to local newspapers and public service announcements to television and radio stations. Fish and Wildlife Service personnel placed fifty posters announcing the meeting in local post offices, local government buildings, and stores.

The planning teams expanded the issues and concerns to include those generated by the agencies, organizations, businesses, and citizens from the local community. These issues and concerns formed the basis for the development and comparison of the objectives in the different alternatives described in the environmental assessment, which is Section B of this document.

The objectives were subjects of discussion at a second round of public meetings on April 25 and 28, 2001, in Plymouth and Columbia, North Carolina. The Service published announcements giving the location, date, and time for the public meeting as legal notices in local newspapers. Service personnel also sent press releases to local newspapers and public service announcements to television and radio stations. Service personnel placed seventy-five posters announcing the meetings in local post offices, local government buildings, and stores.

# **SUMMARY OF ISSUES, CONCERNS, AND OPPORTUNITIES**

A number of issues and concerns were generated from the input of local citizens and public agencies, the team members' knowledge of the area, and the resource needs identified by the refuge staff and biological review team. A Fish and Wildlife Service planning team (Section B, Chapter V) was assembled to evaluate the resource needs. The team then developed a list of goals, objectives, and strategies to shape the management of the refuge for the next fifteen years.

These issues provided the basis for developing the refuge's alternative management objectives and strategies. These issues played a role in determining the desired future conditions for the refuge and were considered in the preparation of the long-term comprehensive conservation plan. The issues and concerns are described below. They are of local, regional, and national significance and reflect similar issues that were, in part, identified by the public at the planning meetings.

### **HYDROLOGY**

### Drainage

Prior to refuge ownership, the previous landowners dug drainage ditches to facilitate crop production and logging. The ditches effectively lower the water table draining subsurface water in the vicinity of the ditch. The spoil piles parallel to the ditches also impound water behind them and flood the wetlands deeper and more frequently than they would naturally. The drainage affects the plant communities on the refuge by providing habitat for species adapted to better drainage close to the ditches and on the tops of spoil piles. The flooding of areas behind the spoil piles inhibits plant regeneration and favors species that are better adapted to more persistent and frequent flooding than would have occurred naturally.

### FISH AND WILDLIFE POPULATIONS

# **Threatened and Endangered Species**

Recovery and protection of threatened and endangered plants and animals is an important responsibility delegated to the Service and its national wildlife refuges. Four threatened or endangered animals are thought to use (or could use) Pocosin Lakes National Wildlife Refuge: the bald eagle, red-cockaded woodpecker, red wolf, and American alligator.

Threatened bald eagles travel the river corridor and shoreline of the Sound. The refuge's habitat protection and management activities provide suitable habitat for nesting or wintering eagles.

The endangered red-cockaded woodpecker currently inhabits Tyrrell County just north of the refuge. A December 2003 aerial survey observed six active colonies of red-cockaded woodpeckers in the Frying Pan Unit in the northeastern part of the refuge. As the forest ages and pine trees develop suitable nesting cavities, the refuge could support additional woodpecker colonies. Sustaining viable populations will require proper understory management.

American alligators reside in Tyrrell and Hyde Counties. They nest in grassy marshes on and around the refuge. The American alligator is listed as threatened due to similarity in appearance to other threatened crocodilian species.

The endangered red wolf currently inhabits large areas of habitat on the refuge. Northeastern North Carolina has the only wild surviving population of red wolves in the world.

#### Waterfowl

The scoping process identified the management of all refuge marshes, managed wetlands (moist-soil units), and forests for waterfowl and expanding waterfowl hunting opportunities as issues. In order to meet the refuge's waterfowl purpose, the refuge must manage the marshes, forests, and managed wetlands (moist-soil units) to meet waterfowl habitat needs, including sufficient rest areas to provide undisturbed resting and feeding areas for waterfowl. The Service can provide waterfowl hunting opportunities as the refuge acquires additional land outside the proclamation boundary within which the Service prohibits waterfowl hunting. The core waterfowl rest areas need to remain intact to meet the needs of waterfowl.

The refuge's waterfowl purpose guides all operation and management actions on the refuge. The refuge protects forested wetlands to meet the feeding, resting, and breeding needs of migratory and resident waterfowl. Staff of the Fish and Wildlife Service and cooperating agencies and organizations conducted a Biological Review of Pocosin Lakes National Wildlife Refuge in 1999 and 2000, as part of the comprehensive conservation planning process. They identified objectives to meet the minimum water, food, and resting/loafing habitat requirements of waterfowl.

# **Neotropical Migratory Birds**

Neotropical migratory birds are a species group of special management concern. Providing habitat (e.g., forests and marshes) for these birds is one of the refuge's major objectives. Strategic forest management compatible with the refuge's waterfowl habitat objectives would contribute to the forest needs of neotropical migratory birds. Neotropical migratory birds are also a major focus of the refuge wildlife observation program as many birders visit the refuge to observe nesting, feeding, and loafing birds.

#### **HABITATS**

## **Freshwater Marsh and Managed Wetlands**

Participants at the public scoping meetings expressed the expectation that the refuge was established to protect and manage the marshes in various locations on the refuge and managed wetlands (moist-soil units) on the Pungo Unit. Local interest still exists in managing the refuge. The area's cultural tradition has a strong history of fishing and hunting, and marsh and moist-soil unit management is the first step toward maintaining the opportunities for hunting on adjacent lands (primarily for waterfowl).

Pocosin Lakes National Wildlife Refuge is near several large marshes in the South Atlantic Coastal Plain Physiographic Zone. Cooperative private-State-Federal partnerships under the North American Waterfowl Management Plan, Partners in Flight, and the Atlantic Coast Joint Venture recommend maintenance and stabilization of the marsh. With strategic management, the staff can provide quality marsh habitat with the proper water management, prescribed burning, and aquatic weed control.

# **Woody Plant Communities**

There is public recognition of the role of the refuge's pocosins and forests in white-tailed deer, black bear, red wolf, and neotropical migratory bird populations and the public use associated with deer hunting and wildlife observation. At the public scoping meetings, the public also expressed an appreciation of the function of the forest in support of the other aspects of the refuge's public use program. The refuge has not developed a management plan for its forestlands, but does treat insect and disease infestations as they occur and conducts prescribed burning as opportunities present themselves. The public and the members of the biological review team encouraged the refuge staff to make forest management a higher priority than it has been.

### **WILDERNESS REVIEW**

Refuge planning policy requires a wilderness review as part of the comprehensive conservation planning process. The Wilderness Act of 1964 defines a wilderness area as an area of Federal land that retains its primeval character and influence, without permanent improvements or human inhabitation, and is managed so as to preserve its natural conditions and which:

- 1. generally appears to have been influenced primarily by the forces of nature, with the imprint of man's work substantially unnoticeable;
- 2. has outstanding opportunities for solitude or primitive and unconfined type of recreation;
- 3. has at least 5,000 contiguous roadless acres or is of sufficient size to make practicable its preservation and use in an unimpeded condition, or is a roadless island regardless of size;
- 4. does not substantially exhibit the effects of logging, farming, grazing, or other extensive development or alteration of the landscape, or its wilderness character could be restored through appropriate management at the time of review; and
- 5. may contain ecological, geological, or other features of scientific, educational, scenic, or historic value.

As a part of the planning process, the lands within the Pocosin Lakes National Wildlife Refuge boundary were reviewed for their suitability in meeting the criteria for wilderness, as defined by the Wilderness Act of 1964. The Wilderness Review identified 17, 342 acres that meet the criteria for a wilderness study area.

In examining the nature of the 17,342 acres selected as a wilderness study area more closely, it was determined that there would be mostly passive management whether the lands were designated as wilderness areas or not. There is little opportunity for recreation because the deep organic soils and dense understory vegetation allow for very little pedestrian traffic. The nature of the habitat does not invite pedestrian traffic and frequent pedestrian traffic would result in habitat destruction.

Any future land acquisition outside the currently approved acquisition boundary would be evaluated independently for possible proposed wilderness designation. The Wilderness Review is attached as Appendix X.

## **PUBLIC USE**

#### Visitor Services and Education

The refuge is in Tyrrell County, North Carolina (2000 population 4,149), Washington County, North Carolina (2000 population 13,723), and Hyde County, North Carolina (2000 population 5,826). There is a need to promote nature-based tourism in northeastern North Carolina in the rural counties that have an abundance of natural resources to attract tourists, but they are dominated by wetlands that limit traditional economic development. The Outer Banks attract seven million tourists per year who pass by the refuge on U.S. Highway 64. A few commercial interests guide canoeing and angling adventures. The refuge is an important link to other natural areas that together make these experiences possible. Carefully selected and managed staff, programs, and facilities will provide the wildlife-dependent environmental education and interpretation programs, as well as recreation opportunities visistors have come to expect.

# Hunting

Hunting is an integral part of rural North Carolina culture. It is not surprising that there is a considerable interest from State agencies and local citizens in expanding hunting opportunities. The initial refuge strategy must be maintenance of the quality of hunting at existing levels. Any additional hunting opportunities will be dependent on providing safe, quality experiences that are compatible with refuge purposes. The refuge requires additional law enforcement personnel to administer additional hunts. In the future, there may be an opportunity to add additional hunting opportunities on the refuge.

# **Fishing**

Anglers utilize the refuge canals, ditches, impoundments, a pier on the Scuppernong River, and State-maintained boat ramps for fishing opportunities. The public expressed an interest in improving access to the refuge for fishing. The refuge has the potential to add a boat ramp and expand safe access to bank fishing areas.

## Roads and Trails, Interior and Exterior

The Service limits access to refuge roads when wet conditions limit their use. The public expressed an interest in more and better access to the refuge. As resources are available for roads, the staff may consider increasing access to the refuge, based on compatibility with refuge objectives. The refuge must limit access to areas where wintering waterfowl rest and feed on the Pungo Unit and other areas where human disturbance would be detrimental to wildlife and habitat objectives.

#### RESOURCE PROTECTION

#### **Cultural Resources**

Local residents, the refuge staff, and the Fish and Wildlife Service in the regional and national office are all aware of the potential of the Pocosin Lakes National Wildlife Refuge for Native American sites.

# **Land Acquisition and Habitat Fragmentation**

When the Service established the Pungo National Wildlife Refuge, it established the refuge as an inviolate waterfowl sanctuary for wintering migratory waterfowl and other migratory birds. The refuge's role in providing managed wetlands (moist-soil units) was to provide additional habitat types for migratory waterfowl. Establishment of the Pocosin Lakes National Wildlife Refuge has added extensive areas of habitat that are more important for neotropical migratory songbirds (in support of Partners in Flight) and red wolves than they are for wintering migratory waterfowl habitat. These areas also provide important breeding habitat for wood ducks. In the biological review, the Service identified private properties for acquisition that have value as pine habitat for red-cockaded woodpecker, nonriverine swamp forest habitat for songbirds, and cropland for high-energy foods for wintering migratory waterfowl and other wildlife species. Those properties are important links in protecting areas along the Alligator and Scuppernong Rivers and the Albemarle Sound. To maintain the potential to protect these lands, the Service must have the ability and authority to manage and protect (through acquisition of fee title interest or conservation easements) the important habitat beyond the refuge's current acquisition boundary. Also, acquisition of fee title interest in new lands will provide expanded public use opportunities when compatible; conservation easements would not.

# Law Enforcement and Refuge Regulation

The refuge has enforced the applicable laws and regulations through the use of a dual function officer, currently the refuge manager, and the assistance of a law enforcement officer from Mattamuskeet National Refuge who covers four refuges. The use of the dual function officer to perform enforcement functions utilizes a great deal of the time he could devote to refuge administration and support of the biological, public use, and maintenance programs. This is particularly evident during hunting season when the law enforcement workload is at its highest. He is also limited in the amount of time he can devote to permit monitoring and enforcement of the conditions on the permits.

# **Other Resource Protection**

There are other threats to refuge resources that require closer monitoring and management. Pest plants and animals, as well as wildlife disease, are all issues which the refuge needs to diligently monitor and respond to rapidly in order to prevent degradation of ecological integrity.

As resources become available, natural hydrology is being restored on large tracts of pocosin habitat that were drained prior to refuge ownership.

# IV. Management Direction

#### **VISION**

The Pocosin Lakes National Wildlife Refuge will restore and maintain natural processes and biodiversity of a functional pocosin wetland and provide habitat for threatened, endangered, and other Federal trust species. On the Pungo Unit, the refuge will provide optimum wintering habitat for migratory waterfowl and breeding habitat for wood ducks throughout the refuge on suitable habitats in conjunction with other refuges in the National Wildlife Refuge System.

The refuge will reduce habitat fragmentation by establishing corridors to other protected areas in the central Albemarle - Pamlico Peninsula. The visitor center will be a gateway for visitors to refuges in eastern North Carolina. The refuge will serve as a destination for nature-based tourism that will contribute to the economic health of rural communities. It will provide opportunities for priority public uses. The refuge staff will continue to use partnerships to accomplish goals.

### **GOALS**

**Wildlife Populations:** Conserve, protect, and maintain healthy and viable populations of migratory birds, wildlife, fish, and plants, including Federal and State endangered and trust species.

**Habitat:** Restore, protect, and enhance pocosin wetlands and other natural habitats for optimum biodiversity. Intensively manage habitats specific to waterfowl on the Pungo Unit.

**Public Use:** Develop programs and facilities to increase public use opportunities, including hunting, fishing, wildlife observation, wildlife photography, and environmental education and interpretation.

**Resource Protection:** Protect and perpetuate refuge resources by limiting the adverse effects of human activities and development on refuge resources.

**Administration:** Acquire resources and infrastructure to accomplish the other refuge goals. Support local efforts to sustain economic health through nature-based tourism.

#### **OBJECTIVES AND STRATEGIES**

The goals, objectives, and strategies addressed below are the Service's response to the issues, concerns, and needs expressed by the planning team, the refuge staff, and the public. These goals, objectives, and strategies reflect the Services' commitment to achieve the mandates of the National Wildlife Refuge System Improvement Act of 1997, the mission of the National Wildlife Refuge System, the North American Waterfowl Management Plan, and the purpose and vision for Pocosin Lakes National Wildlife Refuge. The Service intends to accomplish these goals, objectives, and strategies during the next 15 years.

### FISH AND WILDLIFE POPULATIONS

#### Fish

Objective: Manage refuge resources to protect species of fish and other aquatic organisms in refuge and adjacent waters.

*Discussion:* There is little data about the fish and other aquatic resources on the refuge or the effect of refuge management on those resources. The North Carolina Wildlife Resources Commission has conducted species surveys of Lake Phelps, Pungo Lake, and New Lake in the past, but there have been no recent quantitative surveys. The plan provides for the Service to perform those surveys and cooperate with other agencies, organizations, and universities conducting studies.

# Strategies:

- Cooperate with other agencies, universities, and organizations performing studies and investigations on the refuge.
- Inventory fishery resources utilizing the technical assistance office fisheries biologist or a consultant.
- Explore management options in consultation with the technical assistance office fisheries biologist.

### **Invertebrate Species**

Objective: Document presence of invertebrate species.

*Discussion*: There is little data about the invertebrate species on the refuge or the effect of refuge management on those invertebrates. The plan provides for the Service to perform surveys systematically in moist-soil units and as opportunities occur on other places on the refuge.

### Strategies:

- Document presence of invertebrate species as they are encountered.
- Cooperate with other agencies, universities, and organizations performing studies and investigations on the refuge.

#### **Land Birds**

Objective: Provide resting, nesting, and foraging habitat for about 100 speices of land birds.

*Discussion*: There is little data about the land birds on the refuge or the effect of refuge management on those species. The plan provides for the Service to inventory land birds. The refuge will also coordinate management of turkey, quail, and mourning doves with the North Carolina Wildlife Resources Commission. Staffing constraints may limit management by permit hunting until the Service hires staff to coordinate the permit process.

# Strategies:

- Cooperate with other agencies, universities, and organizations performing studies and investigations on the refuge.
- Assist with banding activities as directed.
- Develop an inventory plan for neotropical migratory songbirds, including migration surveys with mist nets, within five years and implement the plan on selected habitats within ten years.
- Develop an inventory plan for raptors within five years and implement the plan on selected habitats within ten years.
- Identify priority species for management based on inventory results and status of the species found.
- Correlate land bird inventory results to habitat studies to give direction to habitat management.
- Inventory turkeys, quail, and mourning doves using the protocols used by the North Carolina Wildlife Resources Commission.
- Coordinate turkey management with the North Carolina Wildlife Resources Commission to maintain sustainable populations.

#### **Mammals**

*Objective*: Provide suitable habitat for and manage selected mammal populations associated with pocosin wetlands.

*Discussion*: Data about the mammals on the refuge are limited to white-tailed deer, red wolves, and black bears. There is little data on the effect of refuge management on those mammals. The plan provides for the Service to monitor selected mammals.

# Strategies:

- Cooperate with other agencies, universities, and organizations performing studies and investigations on the refuge.
- Maintain communication with the Red Wolf Recovery Team and its population monitoring efforts
- Monitor populations of black bear, white-tailed deer, and up to two other species (based on emerging management issues).
- Adapt management based on an evaluation of the data.
- Develop and implement a plan for managing black bear based on the results from USGS cooperative bear study within ten years of the completion of the study.

#### **Red Wolves**

Objective: Assist the Red Wolf Recovery Team with red wolf reintroduction.

*Discussion*: The Fish and Wildlife Service has established a population of red wolves to reintroduce this endangered species to the landscape. There is a Red Wolf Recovery Team headquartered in Manteo, North Carolina, that closely monitors the population. The staff assists the team by giving them access to the refuge through gates and on roads that are often in poor condition, assisting with outreach and hosting workshops for teachers and the general public. The staff is also assisting in the development of a small wolf eduation and veternairy care facility on refuge land south of Columbia.

# Strategies:

- Provide refuge access to Red Wolf Recovery Team.
- Maintain communication with the Red Wolf Recovery Team and its population monitoring efforts.
- Host workshops for teachers and the general public.
- Develop, operate, and maintain a wolf education and veternairy care facility in partnership with the Recovery Team and others.

### **Red-cockaded Woodpecker**

Objective: Monitor red-cockaded woodpecker nests and populations to document their presence in accordance with the red-cockaded woodpecker recovery plan.

*Discussion*: There is little data about the red-cockaded woodpeckers on the refuge or the effect of refuge management on those birds. The refuge staff has located cavity trees from the air and is attempting to cut trails to allow the staff to monitor the cavities from the ground. There are woodpecker populations on land surrounding the refuge. The Fish and Wildlife Service's Ecological Services office and the Conservation Fund are both involved in monitoring those populations. The plan provides for the Service to monitor red-cockaded woodpeckers on the refuge.

# Strategies:

- Develop and implement a refuge-specific red-cockaded woodpecker management plan based on the national recovery plan within five years.
- Survey the refuge aerially for the occurrence of red-cockaded woodpecker cavity trees according to the protocol in the plan.
- Document the location of cavity trees in a geographic information system (GIS) within three years.
- Clear and maintain roads and trails to active cavity trees on the ground by contract within five years.
- Monitor existing clusters according to the recovery plan.
- Band woodpeckers and manage existing cavities.
- Cooperate with other agencies, universities, and organizations performing studies and investigations on the refuge.

### **Reptiles and Amphibians**

Objective: Inventory use of selected sites on selected habitats by reptiles and amphibians.

*Discussion*: There is little data about the reptiles and amphibians on the refuge or the effect of refuge management on those species. The plan provides for the Service to inventory reptiles and amphibians.

- Develop and implement an inventory plan in selected habitats.
- Conduct two annual alligator surveys during May on selected sites.
- Cooperate with other agencies, universities, and organizations performing studies and investigations on the refuge.

### **Shorebirds and Marsh Birds**

*Objective*: Monitor shorebirds and marsh birds annually to document their populations and evaluate habitat management.

*Discussion*: The refuge staff has been conducting regular surveys of shorebirds in conjunction with waterfowl surveys. This plan continues that effort and also provides for intensive callback surveys of marsh birds.

### Strategies:

- Conduct weekly surveys during peak migration months (April, May, July, and August).
- Conduct intensive callback surveys of marsh birds annually in selected habitats.
- Assist and cooperate with other agencies, universities, and organizations performing studies and investigations on the refuge.

## **Wading Birds**

Objective: Survey wading birds annually to document their populations and evaluate habitat management.

*Discussion*: The refuge staff has been conducting regular surveys of wading birds in conjunction with waterfowl and shorebird surveys. This plan continues that effort and also provides for surveys of rookeries.

### Strategies:

- Conduct surveys annually in conjunction with shorebird and waterfowl surveys.
- Conduct two surveys annually on all potential rookery sites for rookeries.
- Assist and cooperate with other agencies, universities, and organizations performing studies and investigations on the refuge.

### Waterfowl

Objective: Monitor waterfowl annually to document their populations and evaluate habitat management.

- Monitor wintering waterfowl populations annually by conducting 12 aerial surveys performed every other week and 12 ground surveys performed every other week throughout the wintering waterfowl season.
- Conduct banding as directed.
- Assist with banding when requested.
- Continue supporting banding operations on refuges in eastern North Carolina with grain harvested from refuge croplands.
- Conduct productivity surveys of tundra swans and snow geese when requested.
- Check up to 100 wood duck boxes for productivity every 35-40 days during peak nesting season annually.
- Band summer wood ducks and other waterfowl as requested.

• Assist and cooperate with other agencies, universities, and organizations performing studies and investigations on the refuge.

#### HABITAT MANAGEMENT

#### **Pocosin**

Objective: Manage 61,288 acres of pocosin, including forest, shrub, and herbaceous stages, to maintain it as a natural community. Depending on locations and timing of oppoturnities, convert 2,900 acres of herbaceous or shrub stage pocosin to Atlantic white cedar, hardwood swamp forests, moist-soil units, and firebreaks.

*Discussion*: Altered hydrology has a great impact on the refuge staff's ability to manage the pocosin habitat for wildlife. Previous owners installed ditches and canals to farm and harvest timber in the area. When it is drained, the deep, organic soil oxidizes, decomposing and evaporating into the atmosphere. The drained soil also burns when wildfires occur. Finally, drained soil will not support the healthy hydrophytic plant communities typical of saturated organic soils or the wildlife populations that have evolved in those communities.

Successful maintenance or management of the pocosin will require restoration of hydrology to hold the water table at the surface of the soil. The saturated soil profile will sustain the vegetative community and allow prescribed burning and management of wildfires to achieve habitat manipulation.

The plan provides for hydrology restoration, fire management, habitat surveys, development and implementation of management plans, and conversion of some pocosin to Atlantic white cedar and hardwood swamp forest.

- Restore hydrology on areas specified in the hydrology restoration plan by installing infrastructure to facilitate water management within fifteen years.
- Manage hydrology to mimic the natural condition as closely as possible and in accordance with the hydrology restoration plan and the forest habitat management plan.
- Revise the fire management plan.
- Manage wildfires and prescribed burning as specified in the fire management plan.
- Initiate studies and surveys to provide baseline information on habitat conditions and use of habitat by wildlife within five years.
- Develop management plans based on the results of the studies and surveys within two years of the completion of studies and surveys.
- Implement management plans in selected areas.
- Monitor the effects of implementing the plans and change the plans as needed.
- Develop a refuge-specific red-cockaded woodpecker habitat management plan after receipt of the national plan and initiate implementation of the plan on habitat around active clusters within one year.
- Restore 700 acres of shrub or grass stage pocosin to Atlantic white cedar forest.
- Restore 1,500 acres of shrub or grass stage pocosin to bottomland hardwood forest.
- Assist and cooperate with other agencies, universities, and organizations performing studies and investigations on the refuge.

### **Peatland Atlantic White Cedar Forest**

Objective: Manage 3,824 acres (3,124 existing acres and 700 newly restored acres) of functional peatland Atlantic white cedar forest habitat to maintain it as a natural community.

*Discussion*: The refuge staff currently protects the peatland Atlantic white cedar forest from wildfires and conducts no surveys and little management. Researchers from the North Carolina State University and Christopher Newport University have conducted research on revegetation and community volunteers have planted a small area, known as the Millennium Forest. The plan provides for fire management, habitat surveys, development and implementation of management plans, and restoration of 700 acres from pocosin.

# Strategies:

- Revise the fire management plan.
- Manage wildfires and prescribed burning as specified in the fire management plan.
- Develop a forest management plan and implement it on selected areas within ten years.
- Convert 700 acres of pocosin habitat in the shrub or grass stage to peatland Atlantic white cedar forest.
- Assist and cooperate with other agencies, universities, and organizations performing studies and investigations on the refuge.

## **Hardwood Swamp Forest**

*Objective*: Manage 15,545 acres (14,045 existing acres and 1,500 newly restored acres) of healthy, functional hardwood swamp forest habitat to maintain it as a natural community.

*Discussion*: The refuge staff currently protects the hardwood swamp forest from wildfires and conducts no surveys or management. The plan provides for fire management, habitat surveys, and development and implementation of management plans.

# Strategies:

- Revise the fire management plan.
- Manage wildfires and prescribed burning as specified in the fire management plan.
- Plant 1,500 acres of pocosin with shallow peat soil in the shrub or grass stage to hardwoods to maintain a healthy, functional hardwood swamp forest habitat community.
- Inventory vegetation and correlate to wildlife occurrence within ten years.
- Develop a forest management plan and implement it on selected areas within ten years
- Assist and cooperate with other agencies, universities, and organizations performing studies and investigations on the refuge.

#### **Cypress Gum Swamp**

Objective: Manage 970 acres of healthy, functional cypress/gum swamp habitat to maintain it as a natural community.

*Discussion:* The refuge staff currently protects the cypress-gum swamp from wildfires and conducts no surveys or management. The plan provides for fire management, habitat surveys, and development and implementation of management plans.

# Strategies:

- Revise the fire management plan.
- Manage wildfires and prescribed burning as specified in the fire management plan.
- Develop management plans based on the results of the studies and surveys within ten years of the completion of the studies and surveys.
- Inventory vegetation and correlate to wildlife occurrence within ten years.
- Implement management plans in selected areas.
- Assist and cooperate with other agencies, universities, and organizations performing studies and investigations on the refuge.

#### Marsh

Objective: Manage 987 acres of healthy, functional marsh habitat to maintain it as a natural community.

*Discussion:* The refuge staff currently conducts no surveys or management in the marsh. The plan provides for fire management, habitat surveys, and development and implementation of management plans.

# Strategies:

- · Revise the fire management plan.
- Manage wildfires and prescribed burning as specified in the fire management plan.
- Develop management plans based on the results of the studies and surveys within ten years of the completion of the studies and surveys.
- Inventory vegetation and correlate to wildlife occurrence within ten years.
- Implement management plans in selected areas.
- Assist and cooperate with other agencies, universities, and organizations performing studies and investigations on the refuge.

### Cropland

Objective: Manage 1,410 acres (1,250 existing and 400 newly acquired acres) of cropland in accordance with the cropland management plan. Annually provide 400 acres of grain and 300 acres of green browse for wintering waterfowl.

*Discussion*: The refuge currently manages 1,250 acres of cropland habitat through the use of the cooperative farming program and provides up to 250 acres of standing corn and 200 acres of winter wheat for wintering waterfowl annually. The ultimate goal of the program is to provide 400 acres of unharvested corn for wintering waterfowl.

- Use cooperative farming program, contract farming, force account farming, or acquisition of land (fee simple purchase, easement purchase, or cooperative agreements) to provide 400 acres of unharvested corn and 300 acres of winter wheat annually.
- Revise the cooperative farming agreements annually.
- Assist and cooperate with other agencies, universities, and organizations performing studies and investigations on the refuge.

# Moist-soil Units (Managed Wetlands)

Objective: Manage 593 acres (443 existing and 150 newly acquired or converted acres) of moist-soil habitat and manage water on 550 acres of other wetlands (hardwood swamp forest, mixed pine flatwoods, etc.) to provide wintering habitat for migratory waterfowl, shorebirds, wading birds, and land birds and breeding habitat for marsh birds and land birds.

Discussion: The refuge's moist-soil units are one of the most intensively managed habitats on the refuge. They include the Smartweed, Jones Pond, Marsh A, Hyde Park, Van's Pond, and Evan's Pond units; however, the Evan's Pond unit is currently not managed due to a deteriorated dike system. The moist-soil units provide plants that produce high-quality seeds and other foods for waterfowl in the fall and winter and mudflats that produce invertebrates for shorebird food in the spring and late summer. Other managed wetlands include diked and partially diked areas where water levels can be managed.

# Strategies:

- Manage all areas according to the water management plan using a combination of natural water sources and pump/well systems.
- Manage the moist-soil habitat to achieve a 70 percent cover of moist-soil plants rated as good every year.
- Manage the moist-soil habitat to provide 50 percent of the acreage in mudflats during the peak of the spring migration (May).
- Construct two additional moist-soil habitat units of 150 acres total within ten years. This will
  require acquisition of additional prior converted farm land (fee simple purchase or cooperative
  agreements).
- Install five pump/well systems to provide dependable water supply to existing and proposed moist-soil habitat units within five years.
- Maintain dikes and renovate failed dikes.
- Construct new dikes for existing moist-soil areas without dikes (Hyde Park) and new moist-soil areas
- Raise existing dikes/roads and manage water to increase the amount of wetlands available for wintering waterfowl.
- Assist and cooperate with other agencies, universities, and organizations performing studies and investigations on the refuge.

### **Natural Lake Shoreline**

Objective: Manage 446 acres of healthy, functional natural lake shoreline habitat to maintain it as a natural community.

*Discussion*: The lake shoreline of Pungo Lake has great potential for producing high-quality waterfowl food plants, but common reed (*Phragmites australis*) currently occupies some of these areas. Refuge staff members are taking actions to manage this invasive species.

The plan provides for management of shoreline vegetation with fire and herbicide to reduce the encroachment of undesirable vegetation.

# Strategies:

- Revise the fire management plan.
- Manage wildfires and prescribed burning as specified in the fire management plan.
- Manage undesirable vegetation as necessary.
- Assist and cooperate with other agencies, universities, and organizations performing studies and investigations on the refuge.

# **Open Water**

Objective: Manage water levels to maximize the amount of open water and provide waterfowl food plants in the lake margins for wintering waterfowl.

Discussion: Pungo and New Lakes provide important roosting and loafing habitat for wintering waterfowl. Water levels in Pungo Lake fluctuate widely and are often not at optimum levels for the wintering waterfowl season. The lake margins of Pungo Lake have great potential for producing high quality waterfowl food plants, but common reed (*Phragmites australis*) currently occupies some of these areas. The refuge is taking actions to manage this invasive species. Fifteen percent of New Lake is privately owned.

# Strategies:

- Manage the water levels to maximize the amount of open water for wintering waterfowl in the 6,740 acres of lakes.
- Install a pump/well system and manage the margins of Pungo Lake for foraging habitat for waterfowl.
- Seek partnerships to conserve and manage refuge and private sections of New Lake for wintering waterfowl habitat.
- Assist and cooperate with other agencies, universities, and organizations performing studies and investigations on the refuge.

### Roads, Roadsides, and Canals

Objective: Maintain 80 miles of road surface for public vehicular access, 27 miles for hunting season all-terrain vehicle access, and up to 143 miles on a 1- to 3-year cycle for administrative, fire, and non-vehicular public access. Maintain 250 miles of canals to maintain water management capability. Manage roads, roadsides, and canals to optimize wildlife habitat.

Discussion: Roads on the refuge and throughout the Albemarle-Pamlico Peninsula were created by digging canals and using the spoil to create roadbeds. Maintenance of roads built on top of piles of organic soil is extremely difficult; driving on these roads is also extremely difficult, especially in wet weather. The staff currently tries to maintain 80 miles of road surface for public vehicular access. Construction (upgrading) of one all-weather road passing north and south through the refuge and one road passing east and west through the refuge is critical to dependable access to the refuge by the staff and the public. As the Service restores hydrology on the refuge, the refuge must raise the elevation of certain sections of roads to facilitate maintenance in areas that will be saturated to the current road surface. The staff will implement early detection and rapid response to invasive species during the road raising process. Presence of the exotic Japanese stiltgrass (*Microstegium vimineum*) has increased along roadsides throughout parts of the refuge. Roadsides have the potential to be

early successional habitat dominated by native grasses and wildflowers when they are managed properly with rotational mowing and prescribed fire.

# Strategies:

- Provide constant and continuous maintenance of road surface to assure passable condition.
- Provide all weather access on at least one north-south and one east-west road and one auto tour route within ten years.
- Raise the elevation of certain sections of roads as described in the hydrology restoration plan
  to facilitate hydrology restoration and provide continued access within fifteen years.
- Maintain all roads open to the public to Federal Highway Administration standards.
- Manage vegetation on 364 acres of roadside to provide early successional habitat for wildlife.
- Maintain 909 acres of canals according to the hydrology restoration plan.
- Implement early detection and rapid response to invasive species during the road raising process.

### **Wood Duck Nest Boxes**

Objective: Maintain up to 150 wood duck nest boxes in appropriate wood duck habitat annually.

Discussion: Wood ducks require large trees in flooded areas with cavities in which to nest. Due to the harvest of large trees in flooded habitat, the wood ducks need artificial cavities to replace the large trees. These artificial cavities are called wood duck nest boxes. They must be checked annually to document their use and evaluate the need to install more as the existing boxes are utilized. They also must have old nest material replaced and unhatched eggs removed. The boxes must be repaired as weather and black bears damage them.

#### Strategies:

- Check up to 150 wood duck boxes and clean and repair them annually.
- Erect 50 new boxes within five years.

#### **Firebreaks**

Objective: Manage 1,750 acres of firebreaks on a 3-year rotation according to the fire management plan to facilitate wild fire suppression and also provide early successional habitat for wildlife.

#### Strategies:

- Manage vegetation in firebreaks by mechanical means, with herbicides, and with prescribed burning.
- Maintain roads and canals as part of the firebreak system.

#### **PUBLIC USE**

#### Access

Objective: Maintain a level of access to the refuge during daylight hours that is compatible with refuge purposes.

*Discussion*: The entire refuge is currently open to the public during daylight hours throughout the year unless restricted by refuge operations or wildlife activity. The public has access to the Pungo impoundment areas during the period when waterfowl are resting and this access results in disturbance to the birds. The plan proposes to maintain the current access except for selected areas of impoundments when waterfowl are resting to minimize disturbance.

# Strategies:

- Continue to open the refuge to the public during daylight hours throughout the year unless restricted by refuge operations or wildlife activity.
- Restrict access to Pungo and New Lakes, selected Pungo impoundment areas, and other refuge areas as necessary to minimize waterfowl disturbance during the period November through February.
- Restrict access to Pungo Lake during the wood duck breeding season.
- Restrict access to the firearms range and maintenance and storage areas year-round.

# Hunting

Objective: Provide 10,000 annual quality daylight hunting opportunities for selected species of game animals during the State hunting season on the entire refuge except the Pungo Unit.

*Discussion*: The refuge currently provides up to 8,000 hunting opportunities annually. The plan provides for 10,000 annual hunting opportunities. It increases opportunities for hunting on the Pungo Unit by permit. It also provides consideration of a new bear hunting program based on the results of the 2005 black bear study, which demonstrated a bear population density that could sustain a conservative hunt. The U.S. Geological Survey (Cooperative Fish and Wildlife Research Unit at Virginia Tech) has conducted a thorough study of the black bear populations on the refuge. The results of the study also recommended continued monitoring of the black bear population to determine population increases and declines.

The State of North Carolina allows hunting on all the land in the Coastal Plain. Bears currently interfere with banding operations on the refuge, destroy wood duck nest boxes, and take deer shot by hunters before the hunters can retrieve the deer. There have also been numerous dangerous bear/human interactions reported by deer hunters, refuge interns, and other refuge staff. The black bears also attract many visitors to the refuge to observe the bears in their habitat. The number of incidental observations of bears on the refuge has declined since Hurricane Isabel in 2003.

- Provide up to 1,200 annual deer hunting opportunities during a permitted hunt with shotguns and muzzleloaders on the Pungo Unit.
- Provide 3,000 annual archery hunting opportunities on the Pungo Unit according to the hunt plan.
- Provide turkey hunting opportunities in coordination with the North Carolina Wildlife Resources Commission.
- Provide 50 annual night hunting opportunities for raccoon and opossum by permit on the entire refuge except the Pungo Unit.
- Sponsor one youth hunt annually.
- Revise refuge hunting regulation brochure annually.
- Adapt hunting program based on the biological and cultural carrying capacity.

- Consider providing black bear hunting opportunities based on the results of the study conducted by the U.S. Geological Survey (Cooperative Fish and Wildlife Research Unit at Virginia Tech) within five years.
- Increase law enforcement staffing to enforce regulations during hunts.

# **Fishing**

Objective: Provide fishing opportunities for 2,000 visits annually.

Discussion: The refuge currently provides fishing opportunities for 1,500 visits annually. The plan provides for an increase in opportunities by developing access to Lake Phelps and hosting one fishing event annually to publicize the refuge as a fishing destination.

# Strategies:

- Maintain boardwalk as a fishing pier.
- Develop a refuge fishing regulation brochure within five years.
- Develop boat ramp on the south side of Lake Phelps within five years.
- Develop a cooperative agreement with Pettigrew State Park on boat ramp access to the lake within ten years.
- Conduct one fishing event (such as fishing derby or fishing tourmament for youth) annually.

#### **Environmental Education**

Objective: Provide education opportunities for 3,600 users annually.

# Strategies:

- Maintain four environmental education facilities (e.g., auditorium, indoor classroom, outdoor classroom, and field station)
- Develop and provide eighteen planned environmental education programs annually.
- Participate in three environmental field days annually.
- Serve as an outdoor classroom for ten college course single day field trips annually.
- Utilize partners and volunteers to conduct education programs.
- Equip and develop the classroom/laboratory facility at the Center for the Sounds for use by refuge staff and local teachers within five years.
- Develop a plan for use of the outdoor classroom facility along the interpretive boardwalk and equip the facility within ten years.
- Develop programs in cooperation with the Partnership for the Sounds, Eastern North Carolina 4H Environmental Education Center, Tyrrell County Board of Education, Pocosin Arts Center, Pettigrew State Park, North Carolina Wildlife Resources Commission, and North Carolina Museum of Natural Science.

#### Interpretation

Objective: Provide interpretation opportunities for 400,000 visitors annually.

#### Strategies:

Conduct ten tours of the refuge by request annually.

- Relocate the Kuralt trail kiosk to the new northwest Pungo Lake observation platform.
- Develop and maintain a trail and universally accessible observation platform and boardwalk on the northwest side of Pungo Lake within ten years.
- Develop two kiosks at the Millennium Forest and Northern Road within fifteen years.
- Maintain seven information kiosks.
- Maintain the refuge web site.
- Maintain Scuppernong River interpretive boardwalk and trail.
- Develop additional and replacement exhibits for the Walter B. Jones Center for the Sounds as needed.
- Increase the amount of exhibit space in the Walter B. Jones Center for the Sounds within five years.
- Develop three videos over fifteen years and utilize the refuge videos as interpretive tools.
- Develop brochures on the refuge, wildlife, interpretive boardwalk, refuge trails, refuge native plants, Pungo auto tour route, and the Millennium Forest Trail within ten years or within two years of facility development.
- Revise one of the eight refuge brochures (refuge, refuge trails, refuge native plants, Pungo auto tour route, Millennium Forest Trail, wildlife brochure, interpretive boardwalk) annually.
- In cooperation with the Red Wolf Coalition, develop a captive red wolf viewing facility within ten years.
- Develop Millennium Forest Access Trail with signs within ten years.
- Maintain Millennium Forest Trail and parking lot.
- Develop a new trail and interpretive boardwalk through the pocosin off of Northern Road within ten years.
- Develop interpretive material for a new trail and interpretive boardwalk through the pocosin off of Northern Road within ten years.

#### Wildlife Observation

Objective: Provide wildlife observation opportunities for 50,000 users annually.

- Maintain the southeast Pungo Lake observation platform to facilitate observation.
- Develop and maintain a trail and universally accessible observation platform and boardwalk on the northwest side of Pungo Lake within ten years.
- Convert and maintain the fire tower on Allen Road to an observation tower within five years.
- Provide Kuralt Trail information to encourage use of auto tour route for observation.
- Develop and maintain a universally accessible boardwalk trail along Northern Road within five years.
- Promote the wildlife observation opportunities from the water on the Scuppernong River and Northwest Fork of the Alligator River within five years. Partner with Pettigrew State Park, which is actively purchasing property along the river.

# Wildlife Photography

Objective: Provide wildlife photography opportunities for 1,500 users annually.

### Strategies:

- Develop and maintain one photo-blind on north Pungo Lake within ten years.
- Maintain interpretative boardwalk and biking trail to facilitate photography continuously.
- Develop and maintain a trail and observation platform and boardwalk on the northwest side of Pungo Lake within five years.
- Convert and maintain the fire tower on Allen Road to an observation tower within five years.
- Develop and maintain a universally accessible boardwalk trail along Northern Road within five years.
- Provide Kuralt Trail information to encourage use of auto tour route for photography.
- Develop a brochure for the Pungo auto tour route within three years.
- Develop and maintain one canoe trail and associated signage and wildlife checklists within five years.

#### Outreach

*Objective*: Target outreach efforts for an audience of 16 million people in the Atlantic Coast states from New York to Georgia.

# Strategies:

- Participate in Swan Days, Wings over Water, Scuppernong River Festival, Farm City Days, International Migratory Bird Day, and the North Carolina State Fair annually.
- Develop a refuge-based wildlife festival and conduct it annually.
- Make six presentations to local organizations annually.
- Develop twelve news releases annually.
- Develop one traveling refuge exhibit within ten years.
- Conduct an open house every year in conjunction with the Scuppernong River Festival.
- Develop three videos over fifteen years and utilize the refuge videos as outreach tools.

#### **Reptile and Amphibian Collection and Harvest**

Objective: Allow collection and harvest of reptiles and amphibians if populations will allow collection and harvest.

*Discussion*: The refuge does not currently permit collection or harvest of reptiles or amphibians. There is traditional use of reptiles and amphibians in the local diet. The actual population size of frogs on the refuge is unknown but appears to be plentiful based on staff observations. They tend to be concentrated in ephemeral ponds and wet areas.

- Permit harvest of bullfrogs or southern leopard frogs by gigging at specified locations under special use permits.
- Permit no collection of turtles, snakes, lizards, toads, salamanders, and other frog species.

# **Refuge Support**

Objective: Develop and maintain local support for refuge programs.

### Strategies:

- Develop a Friends Group to support refuge programs.
- Work with the Partnership for the Sounds to promote nature-based tourism and public use in the region as an economic development strategy with refuges and other conservation lands providing the natural resource base.
- Work with the Red Wolf Coalition to support the red wolf program, the Pocosin Arts Center to support restoration efforts on the refuge, and the Conservation Fund to support land acquisition and restoration.

#### RESOURCE PROTECTION

#### **Cultural Resources**

Objective: Avoid all impacts to cultural resources by coordinating with the Regional Office.

*Discussion*: The refuge staff currently protects known cultural resource sites and coordinates with the Regional Archaeologist when construction is planned.

### Strategies:

- Evaluate all proposed projects and coordinate with the Regional Office before beginning a project.
- Protect identified cultural resource sites.

### **Interagency Coordination and Cooperative Agreements**

*Objective*: Facilitate and enhance refuge programs and protect refuge resources by coordinating with State, Federal, local, and public and private agencies.

*Discussion*: The plan provides for a continuation of the current level of coordination with other agencies and organizations. As the Service adds staff in specialized areas, such as law enforcement and environmental education, that coordination will be more effective since the staff will have adequate time to follow up after meetings and comply with the terms of agreements.

- Review and revise formal cooperative agreements annually.
- Coordinate with North Carolina Forest Service and other refuges on wildfire suppression activities annually.

### **Land Protection**

Objective: Develop land protection plans and acquire land from willing sellers.

Discussion: The refuge currently owns all the land within its approved acquisition boundary. Due to the opportunistic nature of former land acquisition, the refuge boundary is extremely irregular and does not extend to highways or other means of access. The nature of the boundary makes habitat management and law enforcement very difficult. The Service approved the acquisition boundary after the land was acquired and did not include valuable habitat such as red-cockaded woodpecker cavity trees and riparian corridors along streams, rivers, lakes, and sounds. An expansion of the approved acquisition boundary will give the refuge opportunities to conduct more effective wildlife and habitat management and law enforcement, and protect important habitat.

# Strategy:

 Develop minor expansion proposals and land protection plans to protect important habitat and facilitate habitat management and law enforcement.

#### Law Enforcement

Objective: Ensure public safety and protect refuge resources by enforcing refuge regulations.

Discussion: The refuge currently enforces regulations with a dual function law enforcement officer, the refuge manager, and assistance from the full-time officer at Mattamuskeet National Wildlife Refuge. The plan provides for the hiring of two full-time officers for the refuge who will substantially increase law enforcement visibility, protect visitors, and assist in conducting a safe hunting program.

#### Strategies:

- Post boundaries according to Service policy.
- Double the amount of regular law enforcement patrols.
- Implement a law enforcement outreach program.
- Provide assistance to and coordinate with appropriate State, Federal, and local law enforcement agencies to facilitate compliance with their laws.
- Develop written agreements with and improve cooperation with law enforcement agencies.

#### **Permits**

*Objective*: Protect refuge resources by evaluating use proposals on a case-by-case basis, developing conditions for the permits, and monitoring compliance with the conditions.

*Discussion*: The refuge staff currently has the capacity to review 40 proposals for use of the refuge annually. With an increased visibility of the refuge, the staff anticipates an increased number of proposals. Part of the duties of the increased staff proposed in the plan will be the evaluation of proposals, development of conditions of the permits, and monitoring compliance with the conditions.

### Strategies:

 Limit impacts to refuge resources by evaluating up to 80 use proposals per year on a case-bycase basis.

- Protect refuge resources by developing special conditions for those permitted uses that are compatible.
- Develop standardized special conditions where possible.
- Monitor permitted activities to ensure compliance and assess the effect of the use on the environment.

#### **Pest Animals**

Objective: Limit impacts to refuge resources by monitoring, controlling, or eradicating pest animals as necessary.

*Discussion*: The plan proposes to continue the current management. Red wolves currently seem to be controling the exotic nutria that damage herbaceous plant communities on the refuge. Feral hogs are numerous in the Frying Pan unit, are expanding to other areas on the refuge, and are causing significant damage. The refuge staff will maintain vigilance of nutria, feral hogs, coyotes, and other selected species that have an impact on refuge resources. As resources become available, staff will control the pests as necessary and evaluate the effectiveness of control measures.

# Strategies:

- Develop a Pest Animal Control Plan within five years.
- Train the staff to be aware of pest animals and report their occurrence.
- Monitor selected pest animals on a systematic basis.
- Implement pest animal control measures with refuge staff, contractors, volunteers, and permit holders.
- Evaluate the effectiveness of control measures.

#### **Pest Plants**

Objective: Improve plant communities and limit impacts to refuge resources by monitoring, controlling, or eradicating pest plants as necessary.

*Discussion*: The plan proposes to continue the current management. Phragmites and alligatorweed are the most dominant pest plants on the refuge, but others, such as sesbania, Japanese stiltgrass, Chinese privet, and Japanese honeysuckle, are highly visible. The refuge staff will maintain vigilance of the dominant species that have an impact on refuge resources. Pests will be controlled as necessary and the staff will evaluate the effectiveness of control measures.

- Develop and implement a Pest Plant Control Plan within five years. Include specific strategies for controlling phragmites and alligatorweed.
- Develop a cooperative agreement with the State of North Carolina and other agencies and organizations to control alligatorweed in waterways through and adjacent to the refuge.
- Train the staff to be aware of pest plants and report their occurrence.
- Monitor selected pest plants on a systematic basis.
- Implement early detection and rapid response pest plant control measures with refuge staff, contractors, and cooperating agencies and organizations.
- Evaluate the effectiveness of control measures.

# **Significant Natural Heritage Areas**

Objective: Limit impacts to the area to retain its natural character.

Discussion: The North Carolina Natural Heritage Program has recognized the nature of the vegetative communities on the refuge by designating most of the refuge as a Significant Natural Heritage Area. The Service has signed a non-binding agreement with the State of North Carolina to manage the areas to retain its natural character. The plan continues the current management. The primary management tool on the refuge is prescribed fire. The refuge staff establishes the fire frequency to mimic the natural fire cycle. The restoration of hydrology will not only maintain the existing vegetative communities, but also will ensure their long-term sustainability and facilitate fire management.

# Strategies:

- Limit impacts to the area to retain the natural character of the area.
- Revise the fire management plan with fire frequencies on Significant Natural Heritage Areas established to mimic natural fire cycles.
- Manage wildfires and prescribed burning as specified in the fire management plan.
- Implement a prescribed burning program as data becomes available to guide the program and as hydrology is restored.
- Review the fire management plan and update it to adapt the plan based on the results of prescribed fires on the refuge and research being conducted in pocosin habitats.
- Restore hydrology on the refuge.

#### Water Quali

Objective: Manage the refuge to maintain and monitor water quality.

*Discussion*: The Services manages the refuge with little disturbance that would cause erosion and sedimentation and few pesticides and nutrients that would pollute water. Cooperative farmers and refuge staff use pesticides and fertilizers according to pesticide labels and crop management plans. The plan continues the current management and implements monthly monitoring.

# Strategies:

- Monitor water quality in lakes, canals, and at pump stations quarterly.
- Cooperate with other agencies and organizations performing water quality sampling on the refuge.

# Wildlife Disease Control and Prevention

Objective: Limit impacts to refuge resources by coordinating with Federal, State, and local agencies as necessary to monitor and control wildlife disease.

*Discussion*: The refuge has not experienced any large-scale wildlife disease outbreaks in the past. With high concentrations of wintering waterfowl, the possibility exists that any disease organism that enters the wintering population could become a problem. Other wildlife species, such as raccoons and foxes, could contract rabies or other canine diseases. The plan continues the current management of training staff, maintaining vigilance, and cooperating with agencies and organizations.

# Strategies:

- Train refuge staff to recognize clinical signs of wildlife diseases and exercise vigilance of wildlife disease.
- Coordinate with Federal, State, and local agencies as necessary to monitor and control wildlife disease.

#### REFUGE ADMINISTRATION

#### **General Administration**

Objective: Obtain resources to meet requirements of budgets, such as making purchases, reporting progress, administering travel, maintaining filing system, maintaining computer systems, responding to information requests, developing and revising plans, performing compatibility determinations, and maintaining relationships with the public, local government officials, and congressional delegations.

# Strategies:

- Manage budgets, request funding from various sources, make purchases, report progress, and administer travel.
- Manage filing, computer systems, and databases.
- Respond to information requests.
- Develop and revise plans and perform compatibility determinations.
- Maintain relationships with the public, local government officials, and congressional delegations.

# **Capital Property Management**

Objective: Obtain resources to operate, effectively maintain, and dispose of capital property.

*Discussion*: The plan improves on the current management by providing for acquisition of all the equipment necessary to support refuge programs and replace equipment frequently enough to maximize the efficiency of refuge operations.

### Strategies:

- Acquire minimum equipment necessary to support refuge programs.
- Conduct a capital property inventory annually.
- Maintain adequate administrative records on capital and non-capitalized property.
- Evaluate the operating condition of capital property.
- Maintain and upgrade capital and non-capital property to ensure safety of staff and the general public.

### **Columbia Office and Visitor Center**

*Objective*: Operate and maintain the office space to ensure efficiency of operation, the safety of the staff and the public, and an aesthetically pleasing appearance.

*Discussion*: The plan improves on the current management by staffing the receptionist and maintenance worker functions at the office and visitor center with permanent full-time positions and staffing the visitor center full time.

### Strategies:

- Handle office reception duties with a permanent full-time receptionist.
- Maintain the visitor center and operate it a minimum of 40 hours per week in cooperation with the Partnership for the Sounds and volunteers.
- Utilize permanent full-time staff for maintenance of the office and visitor center.

# Pungo, Lake Phelps, and Columbia Shop Facilities

Objective: Operate and maintain the existing field station, house, and workspace in an adequate condition to ensure efficiency of operation and the comfort and safety of the staff and the public.

Discussion: The refuge was originally the 12,500-acre Pungo National Wildlife Refuge that is now known as the Pungo Unit in the southwest corner of the existing 110,106-acre refuge. The shop facility established to manage the Pungo National Wildlife Refuge is not centrally located to serve the entire refuge. Due to the wetland nature of the refuge, construction of a new shop facility in the current center of the refuge is not possible. The plan provides for the construction of a new additional shop facility near Columbia from which staff could serve the northern and eastern part of the refuge. There is a former refuge residence on the shore of Lake Phelps now called the Field Station. Interns, volunteers, and emergency firefighters use it as a residence. The building must be maintained to provide safe housing for these important personnel. The old office and a small residence (occupied by a resident with deeded life-time use of the house and yard) are located next to the Field Station.

#### Strategies:

- Construct a new maintenance facility near Columbia.
- Replace the old office building on Lake Phelps with a residential building for use by interns, volunteers, and emergency firefighters.
- Take over maintenance and make necessary repairs to small residence on Shore Drive between Field Station and old office when the life-time occupant vacates and use it to provide employee housing.
- Operate and maintain all maintenance and other facilities in an adequate condition to ensure efficiency of operation, as well as the comfort and safety of the staff.

### **Financial Management**

*Objective*: Develop budget and develop and administer contracts in accordance with Fish and Wildlife Service policy.

# Strategy:

 Manage budgets, request funding from various sources, make purchases, report progress, administer travel, and maintain databases in accordance with Fish and Wildlife Service policy.

# **Personnel Management**

Objective: Recruit, hire, and manage staff at adequate full-time equivalent levels (FTE) to accomplish all refuge goals and objectives (26 FTEs).

*Discussion*: The Draft CCP/EA provides for a moderate increase in staff to implement the proposed goals, objectives, and strategies. It also proposes to contract intermittent staff functions. Both the increased staff and contract employees will require additional personnel management. Service policy prescribes the level of management for evaluation, training, recruiting, and hiring.

### Strategies:

- Provide staff professional technical and leadership development training in accordance with Service policy.
- Evaluate and manage performance in accordance with Service policy.
- Recruit and hire additional staff positions in accordance with Service policy.

### **Real Property Management**

Objective: Manage resources to adequately maintain buildings, grounds, firebreaks, roads, bridges, structures, and public use facilities in a clean and acceptable condition that protects the health and safety of the refuge staff and the public.

*Discussion*: The plan improves on the current management by providing for not only the maintenance of existing facilities, but also the rehabilitation of refuge roads that severely limit access for staff and visitors.

- Acquire adequate buildings and structures to support refuge programs, as resources are available.
- Conduct one real property inventory annually.
- Manage all real property according to the Fish and Wildlife Service Manual.

# **Volunteer Management**

Objective: Recruit, train, support, and manage volunteers in accordance with Service policy.

Discussion: The refuge currently utilizes up to 2,500 hours of labor donated by volunteers to maintain the refuge, conduct biological surveys, and implement environmental education programs. College interns contribute the majority of the labor. The interns live in a refuge residence (the Field Station) on Lake Phelps and receive a stipend for food. The refuge has attempted to recruit volunteers from the community with limited success. The counties in which the refuge is located are some of the poorest in the State and residents with time to contribute are scarce. Area refuges have had a great deal of success recruiting workampers who contribute their labor in exchange for a pad for their recreational vehicle. The plan proposes to hire a part-time coordinator to recruit, train, and manage volunteers and develop recreational vehicle pads to attract workampers.

- Employ a part-time coordinator to support designated refuge programs by recruiting, training, and coordinating volunteers to donate 4,000 hours of service annually.
- Develop two pads at the Field Station for recreational vehicles to attract workamper volunteers.

# V. Plan Implementation

### **INTRODUCTION**

The Service will implement this plan utilizing existing staff, facilities, and equipment and by acquiring additional staff, facilities, and equipment. The tables below outline the strategies from Chapter IV and list the existing and new staff, facilities, and equipment required to implement the strategies. Appendix VIII contains details of the new staff, facilities, and equipment as Refuge Operation Needs System (RONS) Projects or Maintenance Management System (MMS) Projects. The appendix also includes the priorities of those projects. MMS funds were recently converted to the Service Asset Maintenance Management System (SAMMS). RONS and MMS project lists represent a snapshot in time of a dynamic set of projects and priorities. The refuge staff will implement the strategies associated with specific projects as the Service funds those projects.

#### PROPOSED PROJECTS

Table 23. Projects supporting fish and wildlife population strategies

| Personnel Projects  |  |  |
|---|--|--|
| Strategy  | Projects   |  |
| Conduct surveys, monitoring, studies, and investigations.               | Use existing wildlife biologist. Recruit, hire, and train two biological technicians (RONS 00011, 97001, 00005).   |  |
| Protect wildlife.   | Use existing dual function officer and law enforcement officer from Mattamuskeet NWR. Recruit, hire, and train one law enforcement officers (RONS 97009, 03001).   |  |
| Manage budget, contracts, personnel, and property.                      | Use existing refuge manager, assistant manager, wildlife biologist, fire management officer, and office assistant.  Recruit, hire, and train an assistant manager (RONS 00006) and an office assistant (RONS 99012). |  |
| Apply for flexible funding and other grants.                            | Use existing wildlife biologist. Recruit, hire, and train two biological technicians (RONS 00011, 97001, 00005).   |  |
| Equipment Projects  |  |  |
| Maintain, repair, and replace equipment to survey and protect wildlife. | Replace equipment (various MMS projects).<br>Replace vehicles (various MMS projects).  |  |

Table 24. Projects supporting habitat strategies

| Personnel Projects  |   |  |  |  |
|---|---|--|--|--|
| Strategy  | Projects  |  |  |  |
| Conduct surveys, monitoring, studies, and investigations.   | Use existing wildlife biologist. Recruit, hire, and train two biological technicians (RONS 00011, 97001, 00005).  |  |  |  |
| Conduct prescribed burning.                                 | Use existing fire management officer, wildlife biologist, forestry technicians, and engineering equipment operators.  |  |  |  |
| Protect habitat.  | Use existing dual function officer and law enforcement officer from Mattamuskeet Refuge. Recruit, hire, and train one law enforcement officers (RONS 97009, 03001).   |  |  |  |
| Manage budget, contracts, personnel, and property.          | Use existing refuge manager, assistant manager, wildlife biologist, fire management officer, and office assistant. Recruit, hire, and train an assistant manager (RONS 00006) and an office assistant (RONS 99012). |  |  |  |
| Apply for flexible funding and other grants.                | Use existing wildlife biologist. Recruit, hire, and train two biological technicians (RONS 00011, 97001, 00005)   |  |  |  |
| Equipment Projects  |   |  |  |  |
| Maintain, repair, and replace equipment to manage habitat.  | Replace equipment (various MMS projects). Replace vehicles (various MMS projects).  |  |  |  |
| Facility Projects   |   |  |  |  |
| Maintain, repair, and replace facilities to manage habitat. | Replace bulkheads and water control structures (various MMS projects).  |  |  |  |

Table 25. Projects supporting public use strategies

| Personnel Projects  |   |  |
|---|---|--|
| Strategy  | Projects  |  |
| Plan, design, and conduct programs and outreach.                                      | Use existing park ranger (public use) position that was recently lost and recruit, hire, and train a park ranger (environmental education) (RONS 99012), park ranger (volunteer coordinator) (RONS 01001), and recreation aid (visitor center). |  |
| Maintain education, interpretation, wildlife observation, and photography facilities. | Use existing maintenance staff and volunteers. Recruit, hire, and train two equipment operators and one maintenance worker.   |  |
| Protect visitors.   | Use existing dual function officer and law enforcement officer from Mattamuskeet Refuge. Recruit, hire, and train one law enforcement officer (RONS 97009, 03001).  |  |
| Manage budget, contracts, personnel, and property.                                    | Use existing refuge manager, assistant manager, park ranger, and office assistant.  Recruit, hire, and train a new assistant manager (RONS 00006) and office assistant (RONS 99012).  |  |
| Apply for flexible funding and other grants.  | Use existing refuge manager, assistant manager, wildlife biologist, and park ranger (public use). Recruit, hire, and train new park ranger (environmental education) (RONS 99012), and recreation aid (visitor center).                         |  |
| Equipment Projects  |   |  |
| Maintain, repair, and replace equipment to maintain facilities as necessary.          | Replace equipment (various MMS projects). Replace vehicles (various MMS projects).  |  |
| Facility Projects   |   |  |
| Maintain, repair, and replace facilities as necessary.                                | Replace parking lots, kiosks, boat ramp, and boat dock (various MMS projects).  |  |

Table 26. Projects supporting resource protection strategies

| Personnel Projects  |  |  |  |
|---|--|--|--|
| Strategy  | Projects   |  |  |
| Maintain cooperation with agencies, organizations, and permit holders. Review permits and develop conditions for uses allowed by permits. Monitor pest animals and plants and permitted uses. | Use existing refuge manager, assistant manager, and wildlife biologist. Recruit, hire, and train an assistant manager (RONS 00006) and two biological technicians (RONS 00011, 97001, 00005).                |  |  |
| Maintain equipment and facilities.  | Use existing maintenance staff and volunteers. Recruit, hire, and train two equipment operators, and one maintenance worker.   |  |  |
| Enforce regulations.  | Use existing dual function officer and law enforcement officer from Mattamuskeet Refuge. Recruit, hire, and train one law enforcement officer (RONS 97009, 03001).   |  |  |
| Manage budget, contracts, personnel, and property.  | Use existing refuge manager, assistant manager, fire management officer, and office assistant. Recruit, hire, and train an assistant manager (RONS 00006) and an office assistant/receptionist (RONS 99012). |  |  |
| Apply for flexible funding and other grants.  | Use existing refuge manager, assistant manager, and wildlife biologist. Recruit, hire, and train an assistant manager (RONS 00006) and two biological technicians (RONS 00011, 97001, 00005).                |  |  |
| Equipment Projects  |  |  |  |
| Maintain, repair, and replace equipment as necessary.   | Replace equipment (various MMS projects). Replace vehicles (various MMS projects).   |  |  |
| Facility Projects   |  |  |  |
| Maintain, repair, and replace facilities as necessary.  | Replace parking lots and kiosks (various MMS projects).  |  |  |

Table 27. Projects supporting refuge administration strategies

| Personnel Projects                                     |   |  |  |
|--|---|--|--|
| Strategy   | Projects  |  |  |
| Manage budget, contracts, personnel, and property.     | Use existing refuge manager, assistant manager, for management officer, and office assistant.  Recruit, hire, and train an assistant manager (RON 00006) and an office assistant/receptionist (RONS 99012). |  |  |
| Maintain equipment and facilities.                     | Use existing maintenance staff. Recruit, hire, and train two equipment operators one maintenance worker.  |  |  |
| Equipment Projects                                     |   |  |  |
| Maintain, repair, and replace equipment as necessary.  | Replace equipment (various MMS projects). Replace vehicles (various MMS projects).  |  |  |
| Facility Projects                                      |   |  |  |
| Maintain, repair, and replace facilities as necessary. | Replace bulkheads, water control structures, parking lots, wildlife observation platforms, and kiosks (various MMS projects).   |  |  |

## **REFUGE ADMINISTRATION**

Periodic upgrading of facilities is necessary for safety and accessibility and to support staff and management needs. The staff has identified funding and staffing needs for several projects, including additional facilities and equipment to support refuge operation and maintenance.

#### **FUNDING AND PERSONNEL**

Until recently, the Service had approved a staff of 7.5 full-time equivalent permanent positions for the refuge (the park ranger and maintenance mechanic positions were aboloished after becoming vacant). There are 7.5 full-time equivalent positions funded for fire management.

To complete the extensive wildlife habitat management and restoration projects and conduct the necessary inventorying, monitoring, and mapping activities, the refuge requires more staff. The proposed staffing plan (Table 28) would enable the refuge to achieve its plan objectives and strategies within a reasonable time. The annual cost (including salaries and benefits) would be \$2,151,000.

Table 28. Proposed staff for the Pocosin Lakes National Wildlife Refuge

| Position  | Program                | Employment Status |  |  |  |
|---|------------------------|-------------------|--|--|--|
| Management Staf   |                        |                   |  |  |  |
| Project Leader (GS-0485-13)*  | Refuge                 | PFT               |  |  |  |
| Deputy Project Leader (GS-0485-12)*   | Refuge                 | PFT               |  |  |  |
| Assistant Manager (Restoration) (GS-0485-9)**   | Refuge                 | PFT               |  |  |  |
| Office Assistant (GS-0303-07)*  | 50% Refuge<br>50% Fire | PFT               |  |  |  |
| Office Assistant/Receptionist (GS-0303-04)**  | Refuge                 | PFT               |  |  |  |
| Biological Staff  |                        |                   |  |  |  |
| Wildlife Biologist (GS-0486-11)*  | Refuge                 | PFT               |  |  |  |
| Biological Technician (GS-0404-9)**   | Refuge                 | PFT               |  |  |  |
| Biological Technician (GS-0404-7)**   | Refuge                 | PFT               |  |  |  |
| Visitor Service Sta   | ıff                    |                   |  |  |  |
| Park Ranger (GS-0025-09)*   | Refuge                 | PFT               |  |  |  |
| Park Ranger (Environmental Education)(GS-0025-07)**   | Refuge                 | PFT               |  |  |  |
| Refuge Aid (Visitor Center)(GS-0189-03)**   | Refuge                 | PFT               |  |  |  |
| Maintenance Staf  | f                      |                   |  |  |  |
| Crane Operator (WG-5725-09)*  | Refuge                 | PFT               |  |  |  |
| Maintenance Mechanic (WG-5716-08)*  | Refuge                 | PFT               |  |  |  |
| Equipment Operator (WG-5716-08)*  | Refuge                 | PFT               |  |  |  |
| Equipment Operator (WG-5716-09)**   | Refuge                 | PFT               |  |  |  |
| Equipment Operator (WG-5716-09)**   | Refuge                 | PFT               |  |  |  |
| Maintenance Worker (WG-5716-08)**   | Refuge                 | PFT               |  |  |  |
| Law Enforcement Staff   |                        |                   |  |  |  |
| Law Enforcement Officer (GS-0025-9)**   | Refuge                 | PFT               |  |  |  |
| Fire Management Staff   |                        |                   |  |  |  |
| Fire Management Specialist (GS-0401-11)*  | Fire                   | PFT               |  |  |  |
| Equipment Operator (Fire) (WG-5716-08)*   | Fire                   | PFT               |  |  |  |
| Equipment Operator (Fire) (WG-5716-08)*   | Fire                   | PFT               |  |  |  |
| Equipment Operator (Fire) (WG-5716-08)*   | Fire                   | PFT               |  |  |  |
| Forestry Technician (Fire) (GS-0462-06)*  | Fire                   | PFT               |  |  |  |
| Forestry Technician (Fire) (GS-0462-05)*  | Fire                   | PFT               |  |  |  |
| Forestry Technician (Fire) (GS-0462-04)*  | Fire                   | PFT               |  |  |  |
| * Existing Positions, ** Proposed Additional Positions<br>PFT = permanent full time, TFT = temporary full time, PS = permanent seasonal |                        |                   |  |  |  |

PFT = permanent full time, TFT = temporary full time, PS = permanent seasonal

### **VOLUNTEERS**

The refuge currently uses 2,000 hours of volunteer service annually. College interns contribute the majority of the volunteer service. The interns reside at the field station on Lake Phelps and receive a stipend for their meals. The plan projects an increase of volunteer service to 4,000 hours. The refuge will increase recruiting of college interns and volunteers from the community. The refuge will also construct pads for recreational vehicles to facilitate the recruitment of workampers, who volunteer on the refuge in exchange for the recreational vehicle pad.

### **PARTNERSHIP OPPORTUNITIES**

A major objective of this comprehensive conservation plan is to establish partnerships with local volunteers, landowners, private organizations, and State and Federal natural resource agencies. In the immediate vicinity of the refuge, opportunities exist to establish partnerships with sporting clubs, elementary and secondary schools, and community organizations. At regional and State levels, the Service might establish partnerships with organizations such as the North Carolina Wildlife Resources Commission, North Carolina Division of Marine Fisheries, The Nature Conservancy, Ducks Unlimited, and National Audubon Society.

#### STEP-DOWN MANAGEMENT PLANS

A comprehensive conservation plan is a strategic plan that guides the future direction of the refuge. Before the refuge staff can implement some of the strategies and projects, it must prepare or update detailed step-down management plans. To assist in preparing and implementing the step-down plans, the refuge staff will develop partnerships with local agencies and organizations. The plans will be developed in accordance with the National Environmental Policy Act, which requires the identification and evaluation of alternatives and public review and involvement prior to their implementation.

**Habitat Management Plan** (Develop). This plan will describe the overall desired future habitat conditions needed to fulfill refuge purpose and objectives. The plan will include sections on management for moist-soil and water-management units, forest habitat, croplands, and other habitat types. The staff will develop the procedures, techniques, and timetables for achieving desired future conditions into an overall plan.

**Moist Soil/Water Management Section of Habitat Management Plan** (Update). This plan will describe the strategies and procedures (timing and duration of flooding and disturbance) for manipulating the refuge's water management units to meet habitat management objectives.

**Forest Habitat Section of Habitat Management Plan** (Develop). This plan will describe strategies for meeting refuge forest management objectives. It will include direction on reforestation, stand improvement, and harvest. Also, the plan will address scrub/shrub habitat management.

**Fire Management Plan** (Update). This plan will describe wild and prescribed fire management techniques that the refuge will employ. Wildfire control descriptions will include initial attack strategies and cooperative agreements with other agencies.

**Biological Inventory/Monitoring Plan** (Develop). This plan will describe inventory and monitoring techniques and time frames. The refuge staff will inventory all plant communities and associations in the refuge; all trust species (migratory birds, including songbirds, neotropical passerines, and waterfowl); listed species (Federal and State threatened, endangered and species of concern); and key resident species. It will monitor population trends. These data are essential to guide wildlife habitat management.

Integrated Pest Management Plan (Develop and Update). This plan will address the complex issue of bringing exotic and nuisance plants and animals to a maintenance control level on the refuge. It will cover chemical pesticide use (aerial and ground application), mechanical eradication, and biological controls. The Nuisance/Exotic Animal and Plant Control plans will be sections of this plan.

**Nuisance/Exotic Animal Control Plan** (Update). This plan (as part of the Integrated Pest Management Plan) will describe survey, removal or control, and monitoring techniques for both terrestrial and aquatic nuisance and exotic animals (vertebrate and invertebrate). This plan will include nutria and feral hog control.

**Nuisance/Exotic Plant Control Plan** (Develop). This plan (as part of the Integrated Pest Management Plan) will describe survey, removal or control, and monitoring techniques for both terrestrial and aquatic nuisance and exotic plants.

*Visitor Services Plan* (Develop). This plan will describe the refuge's wildlife-dependent recreation programs. It will address specific issues or items, such as facility requirements, site plans, and handicapped accessibility. The environmental education and interpretation, fishing, hunting, and sign plans will be sections of this plan.

**Environmental Education Section of Visitor Services Plan** (Develop). This plan will reflect the objectives and strategies of the comprehensive conservation plan and address environmental education guidelines following Service standards.

**Fishing Section of Visitor Services Plan** (Update). This plan will address specific aspects of the refuge's fishing program. It will define fishing areas, methods, handicapped accessibility, facilities needed, and refuge-specific regulations.

**Hunting Section of Visitor Services Plan** (Update). This plan will address specific aspects of the refuge's hunting program. It will define species to be hunted, season structures, hunt areas, methods, all-terrain vehicle use, handicapped accessibility, facilities needed, and refuge-specific hunting regulations.

**Sign Section of Visitor Services Plan** (Update). This plan will describe the refuge's strategy for informing visitors via signage. It will incorporate Service guidelines.

**Law Enforcement Plan** (Update). This plan will provide a reference to station policies, procedures, priorities, and programs concerning law enforcement.

Land Protection Plan (Develop). This plan will propose to expand the boundaries of the approved acquisition boundaries to include land between irregular boundaries and roads, and important habitats (red-cockaded woodpecker habitat and riparian areas). The plan will facilitate habitat management (prescribed fire and water), law enforcement, and the protection of important habitats. As stated earlier in the plan, no acquisition boundary was identified when refuge was established.

### MONITORING AND ADAPTIVE MANAGEMENT

Adaptive management is a flexible approach to long-term management of biotic resources under which the staff utilizes the results of ongoing monitoring activities and other information to evaluate and change practices. More specifically, adaptive management is a process by which projects are implemented within a framework of scientifically driven experiments to test the predictions and assumptions outlined within a plan.

To apply adaptive management, the staff would adopt specific survey, inventory, and monitoring protocols for the refuge. It would evaluate habitat management strategies systematically to determine management effects on wildlife populations, and utilize the information to refine approaches and determine how effectively the objectives are being accomplished. Evaluations would include ecosystem team and other appropriate partner participation. If monitoring and evaluation indicate undesirable effects for target and non-target species and/or communities, then the refuge would alter management projects. Subsequently, the staff would revise the refuge's comprehensive conservation plan.

The Service would describe specific monitoring and evaluation activities in the step-down management plans.

### SECTION B. ENVIRONMENTAL ASSESSMENT

# I. Background

## PURPOSE AND NEED FOR THE ENVIRONMENTAL ASSESSMENT

The Fish and Wildlife Service prepared this Environmental Assessment (EA) for Pocosin Lakes National Wildlife Refuge in compliance with the National Environmental Policy Act and the National Wildlife Refuge System Improvement Act. The National Wildlife Refuge System Improvement Act requires the development of comprehensive conservation plans for all refuges. Following a public review and comment period on this Draft CCP/EA, a final decision will be made by the Fish and Wildlife Service that will guide Pocosin Lakes Refuge's management actions and decisions over the next 15 years, provide understanding about the refuge and management activities, and incorporate information and suggestions from the public and refuge partners.

An EA accompanies a Draft CCP for public review. The EA is used to determine and evaluate a reasonable range of alternatives for managing the refuge. Each alternative is generated with the potential to be fully developed in the Final CCP. The EA predicts and evaluates the biological, physical, and socioeconomic effectsof implementing each alternative, and identifies whether the impacts of implementing any of the alternatives are expected to have significant impacts on the human environment. With this information on the range of alternatives, a planning team identifies the proposed management action.

For Pocosin Lakes Refuge, the planning team, in accordance with guidelines of the National Environmental Policy Act, identified a number of issues, concerns, and needs through discussions with the public, agency managers, and professionals. From these issues, concerns, and needs, the Service's planning team identified four alternatives, evaluated the possible consequences of implementing each alternative, and selected Alternative 2 as the proposed management action. In the opinion of the Service and the planning team, Alternative 2 is the best approach to guiding the refuge's future management direction.

## **DECISIONS TO BE MADE**

Based on this EA, if no significant impacts on the human environment are identified, a Finding of No Significant Impact will be prepared. This determination will be based on an evaluation of the purposes for which the refuge was established, the missions of the Service and the National Wildlife Refuge System, and other legal mandates. Assuming that no significant impacts are found, implementation of the plan will begin, and the plan will be monitored on an annual basis and revised when necessary.

### **PLANNING STUDY AREA**

Pocosin Lakes National Wildlife Refuge is in northeastern North Carolina on the Albemarle-Pamlico Peninsula, south of the Albemarle Sound, north of the Pamlico Sound, and west of the Alligator River. The cities of Norfolk, Virginia, and Greenville, North Carolina, are the nearest major cities and are 90 miles north and 100 miles west of the refuge headquarters in Columbia.

The Service presently owns and manages 110,106 acres. The refuge has no approved acquisition boundary. This EA will identify management on existing refuge lands.

## **AUTHORITY, LEGAL COMPLIANCE, AND COMPATIBILITY**

A variety of international treaties, Federal laws, and Presidential executive orders guide the administration of Pocosin Lakes National Wildlife Refuge. Appendix III contains the documents and acts that allow the management options under the refuge's establishing authority and the National Wildlife Refuge System Improvement Act of 1997 (the legal and policy guidance for the operation of national wildlife refuges).

#### PLANNING PROCESS AND ASSOCIATED ISSUES

#### PLANNING PROCESS

Representatives from the Fish and Wildlife Service and State Wildlife Resources personnel attended initial planning meetings that included a review of the biological program. At these initial meetings, they discussed strategies for completing the plan, identified the staff's issues and concerns, and compiled a mailing list of likely interested government agencies, non-government organizations, businesses, and individual citizens. The Service invited these agencies, organizations, businesses, and citizens to participate in six public scoping meetings on February 15, 16, 20, 22, and 23, 2001, in Washington, Plymouth, Columbia, Swanquarter, and Manns Harbor, North Carolina. The audience was introduced to the refuge and its planning process and was asked to identify any issues and concerns. The Service published announcements giving the location, date, and time for the public meetings in the Federal Register and legal notices in local newspapers. Press releases announcing the meetings were sent to local newspapers and public service announcements were sent to television and radio stations. Service personnel placed fifty posters announcing the meeting in local post offices, local government buildings, and stores.

The planning teams expanded the issues and concerns to include those generated by the agencies, organizations, businesses, and citizens from the local community. These issues and concerns formed the basis for the development and comparison of the objectives in the different alternatives described in this EA.

The objectives were subjects of discussion at a second round of public meetings on April 25 and 28, 2005, in Plymouth and Columbia, North Carolina. The Service published announcements giving the location, date, and time for the public meeting as legal notices in local newspapers. Press releases were sent to local newspapers and public service announcements were sent to television and radio stations. Service personnel placed seventy-five posters announcing the meeting in local post offices, local government buildings, and stores.

#### PLANNING ISSUES

A number of issues and concerns were generated from the input of local citizens and public agencies, the team members' knowledge of the area, and the resource needs identified by the refuge staff and the biological review team. A Fish and Wildlife Service planning team (Appendix B) was assembled to evaluate the resource needs. The team then developed a list of goals, objectives, and strategies to shape the management of the refuge for the next 15 years.

The issues and concerns are of local, regional, and national significance and are described in the following paragraphs:

## **Hydrology**

## Drainage

Previous landowners dug drainage ditches to facilitate crop production and access for logging. The ditches effectively lower the water table, draining subsurface water in the vicinity of the ditch. The spoil piles parallel to the ditches impound water behind them deeper and more frequently than would naturally occur. The drainage affects the plant communities on the refuge by providing habitat for species adapted to better drainage close to the ditches and on the tops of spoil piles. The flooding of areas behind the spoil piles inhibits plant regeneration and favors species that are better adapted to more persistent and frequent flooding.

# **Fish and Wildlife Populations**

## Threatened and Endangered Species

Recovery and protection of threatened and endangered plants and animals are important responsibilities delegated to the Service and its national wildlife refuges. Three threatened or endangered animals are thought to use (or could use) Pocosin Lakes National Wildlife Refuge: the bald eagle, red-cockaded woodpecker, red wolf, and American alligator.

Threatened bald eagles travel the river corridor and shoreline of the Sound. The refuge's habitat protection and management activities provide suitable habitat for nesting eagles.

The endangered red-cockaded woodpecker currently inhabits the northeastern corner of the refuge and areas of Tyrrell County just north of the refuge. There is suitable habitat on the refuge in the pond pine woodland forest. As the forest ages and pine trees develop more suitable nesting cavities, the refuge could support more woodpeckers. Sustaining the existing and new populations will require proper understory management.

American alligators reside in Tyrrell and Hyde Counties. They nest in grassy marshes on and around the refuge.

#### Waterfowl

The scoping process identified the management of all refuge marshes, managed wetlands (moist-soil units), and forests for waterfowl and expanding waterfowl hunting opportunities as issues. In order to meet the refuge's waterfowl purpose, the refuge must maintain the marshes, forests, and managed wetlands (moist-soil units) to meet waterfowl habitat needs and provide sufficient rest areas to provide undisturbed resting and feeding areas for waterfowl. The Service can provide additional waterfowl hunting opportunities as the refuge acquires additional land outside the proclamation boundary within which the Service prohibits waterfowl hunting. The core waterfowl rest areas need to remain intact to meet the needs of waterfowl.

The refuge's waterfowl purpose guides all operation and management actions on the refuge. The refuge protects forested wetlands to meet the feeding, resting, and breeding needs of migratory and resident waterfowl. Staff of the Fish and Wildlife Service and cooperating agencies and organizations conducted a Biological Review of Pocosin Lakes Refuge in 1999 and 2000, as part of the comprehensive conservation planning process. The staff identified objectives to meet the minimum water, food, and resting/loafing habitat requirements of waterfowl.

#### Neotropical Migratory Birds

Neotropical migratory birds are a species group of special management concern. Providing habitat (i.e., forests and marshes) for these birds is one of the refuge's major objectives. Strategic forest management compatible with the refuge's waterfowl habitat objectives would contribute to the forest needs of neotropical migratory birds. The Biological Reviews cited in the Waterfowl section above identified objectives needed to meet the minimum feeding and nesting habitat requirements of neotropical migratory birds. Neotropical migratory birds are a major focus of the wildlife observation program, as many birders visit the refuge to observe nesting, feeding, and loafing birds.

#### **Habitats**

## Freshwater Marsh and Managed Wetlands

Participants at the public scoping meetings expressed the expectation that the refuge was established to protect and manage the marshes in various locations on the refuge and managed wetlands (moist-soil) on the Pungo Unit. Local interest still exists in managing the refuge. The area's cultural tradition has a strong history of fishing and hunting, and marsh and moist-soil unit management is the first step toward maintaining the opportunities for hunting on adjacent lands (primarily for waterfowl).

Pocosin Lakes National Wildlife Refuge is near several large marshes in the South Atlantic Coastal Plain Physiographic Zone. Cooperative private-State-Federal partnerships under the North American Waterfowl Management Plan, Partners in Flight, and the Atlantic Coast Joint Venture recommend maintenance and stabilization of the marsh. With strategic management, the staff can provide quality marsh habitat with the proper water management, prescribed burning, and aquatic weed control.

### Woody Plant Communities

There is public recognition of the role of the refuge's pocosins and forests in white-tailed deer and neotropical migratory bird populations, and the public use associated with deer hunting and bird-watching. At the public scoping meetings, the public also expressed an appreciation of the function of the forest in support of the other aspects of the refuge's public use program. The refuge has not developed a management plan for its forestlands, but does treat insect and disease infestations as they occur and conducts prescribed burning as opportunities present themselves. The public and the members of the Biological Review team encouraged them to make forest management a higher priority than it has been.

### **Public Uses**

#### Visitor Services and Education

The refuge is in Tyrrell County, North Carolina (2000 population 4,149), Washington County, North Carolina (2000 population 13,723), and Hyde County, North Carolina (2000 population 5,826). There is a need to promote nature-based tourism in northeastern North Carolina in the rural counties that have an abundance of natural resources to attract tourists, but they are dominated by wetlands that limit traditional economic development. The Outer Banks attracts seven million tourists per year who pass through the refuge on U.S. Highway 64. A few commercial interests guide canoeing and angling adventures. The refuge is an important link to the other natural areas that together make these experiences possible. Carefully selected and managed staff, programs, and facilities will provide the wildlife-dependent environmental education, interpretation, and recreation opportunities that refuge visitors have come to expect.

## Hunting

Hunting is an integral part of rural North Carolina culture. It is not surprising that there is a considerable interest from the State agencies and the local citizens in expanding hunting opportunities. The initial refuge strategy must be maintenance of the quality of hunting at existing levels. Any additional hunting opportunities will be dependent on providing safe, quality experiences that are compatible with refuge purposes.

#### **Fishing**

Anglers utilize the refuge ditches, impoundments, a pier on the Scuppernong River, and Statemaintained boat ramps for fishing opportunities. The public expressed an interest in improving access to the refuge for fishing. The refuge has the potential to add a boat ramp and expand safe access to bank fishing areas.

## Roads and Trails, Interior and Exterior

The Service limits access to refuge roads when wet conditions limit their use. The public expressed an interest in more and better access to the refuge. As resources become available to improve roads, the staff can consider increasing access to the refuge. The refuge must limit access to areas where waterfowl rest and feed to minimize disturbance.

#### **Resource Protection**

#### Cultural Resources

Local residents, the refuge staff, and the Fish and Wildlife Service are all aware of the potential of the Pocosin Lakes National Wildlife Refuge for Native American sites.

## Land Acquisition and Habitat Fragmentation

When the Service established the Pungo National Wildlife Refuge, the refuge's role in providing managed wetlands (moist-soil units) was providing additional habitat types for migratory waterfowl. Establishment of the Pocosin Lakes National Wildlife Refuge has added extensive areas of habitat that are more important for neotropical migratory songbirds (in support of Partners in Flight) and red wolves than they are for waterfowl habitat. The Service has identified surrounding areas in its biological review that have value as pine habitat for red-cockaded woodpeckers, nonriverine swamp forest habitat for songbirds, and cropland for high-energy foods for migrating waterfowl. Those areas are important links in protecting wildlife resources along the Alligator and Scuppernong Rivers and the Albemarle Sound. To maintain the potential of these lands, the Service must work with partners to protect these important habitats beyond the refuge's current boundary.

# Law Enforcement and Refuge Regulation

The refuge has enforced the applicable laws and regulations through the use of a dual function officer, currently the refuge manager. The use of the dual function officer to perform enforcement functions utilizes a great deal of time that could be devoted to refuge administration and support of the biological, public use, and maintenance programs. This is particularly evident during the hunting season when the law enforcement workload is at its highest.

## Other Resource Protection

There are other threats to refuge resources that require closer monitoring and management. Pest plants, animals, and wildlife diseases are all concerns to which the refuge should be paying closer attention.

# II. Affected Environment

For a description of the Affected Environment, see Section A, Chapter II.

# III. Description of Alternatives

### FORMULATION OF ALTERNATIVES

Alternatives are different approaches or combinations of management objectives and strategies designed to achieve the refuge purpose, vision, and the goals identified in the comprehensive conservation plan; the priorities and goals of the Roanoke-Tar-Neuse-Cape Fear Ecosystem Team; the goals of the National Wildlife Refuge System; and the mission on the Fish and Wildlife Service. Alternatives are formulated to address the important issues, concerns, and problems identified by the Service and the public during public scoping.

The four alternatives identified and evaluated represent different approaches to provide permanent protection, restoration, and management of the refuge's fish, wildlife, plants, habitats, and other resources. A major consideration in the formulation of the alternatives is the ability to obtain sufficient proprietary interest in lands to facilitate a physical and biological connection between habitats, and to restore the functions and values of wetlands.

Refuge managers assessed the biological conditions and analyzed the external relationships affecting the refuge. This information contributed to the development of goals and objectives and, in turn, helped to formulate the alternatives. As a result, each alternative presents different sets of objectives for reaching refuge goals. Each alternative was evaluated based on how much progress it would make and how it would address the identified issues related to fish and wildlife populations, habitats, land protection and conservation, education and visitor services, and refuge administration.

All of the management alternatives are designed for the area within the current boundary of 110,106 acres (Figure 5).

#### **DESCRIPTION OF MANAGEMENT ALTERNATIVES**

Serving as a basis for each alternative, goals and sets of objectives were developed by managers to achieve the refuge's purpose and the mission of the National Wildlife Refuge System. Objectives are desired conditions or outcomes that are grouped into sets and for this planning effort, consolidated into four alternatives. These alternatives, overall, represent a range of different management treatments or approaches for managing the refuge over a 15-year time frame. The four preliminary alternatives are summarized below and in Tables 29 through 33.

### ALTERNATIVE 1 - CURRENT MANAGEMENT

This alternative represents the status quo, i.e., no change from current management of the refuge. Under this alternative, the Service would protect, maintain, restore, and enhance 110,106 acres of refuge lands for resident wildlife, waterfowl, migratory nongame birds, and threatened and endangered species. The refuge staff would implement management programs with little baseline biological information except for inventory data on waterfowl, shorebirds, wading birds, and red wolves. The staff would direct all refuge management actions toward achieving the refuge's primary purposes (e.g., conserving migratory habitat for waterfowl, providing production habitat for wood ducks, and helping to meet the habitat conservation goals of the North American Waterfowl Management Plan), all the while contributing to other national, regional, and State goals to protect and restore red wolf, neotropical breeding bird, wood duck, and anadromous fish populations. The staff would practice active habitat management through water management in managed wetlands

(moist-soil units) and firebreak maintenance. Under this alternative, neither of the two wilderness study areas would be recommended for wilderness designation.

The Service would maintain the current level of wildlife-dependent recreation activities (e.g., hunting, fishing, wildlife observation, wildlife photography, and interpretation and environmental education). The refuge would make no improvements to interior or exterior roads to provide all-weather vehicular access to a broad segment of the public. Administrative roads would be available as hiking trails to support wildlife-dependent recreation to the extent that these opportunities do not interfere substantially with or detract from the achievement of wildlife conservation. The staff would maintain one visitor center, one boardwalk, one wildlife observation platform, one trail, and six interpretive kiosks (Figure 7). The refuge would continue quality hunting programs for 5,000-8,000 annual users consistent with sound biological principles, and would permit fishing for 1,500 annual users along the canals and managed wetlands. The staff would conduct twelve environmental education programs for students and programs for 2,400 annual users, would maintain interpretive materials and facilities for 200,000 annual users, and would conduct outreach for an audience of 4 million. They staff would maintain wildlife observation facilities for 30,000 annual users and wildlife photography facilities for 1,000 annual users.

Under this alternative, the refuge would continue to use outreach and partnerships with adjacent landowners; hunt clubs; Natural Resources Conservation Service (through cooperative agreements); and Federal programs, such as the Wetlands Reserve Program to protect additional wildlife resources outside of current refuge lands. These land conservation options would promote the linkage of forest and pocosin habitat with marsh tracts and habitat along the local streams and sounds, and contribute to overall natural resource conservation beyond the refuge boundaries.

The staff would consist of fifteen full-time equivalent positions. The volunteer program would have an annual target of 2,000 hours, coordinated by a collateral duty staff member, and would maintain the existing intern program.

#### ALTERNATIVE 2 - PROPOSED ALTERNATIVE

This alternative is the Service's proposed alternative. It represents a moderate increase in the level of management of the refuge. Under this alternative, the Service would conserve, restore, and protect 110,106 acres of refuge lands for resident wildlife, waterfowl, migratory nongame birds, and threatened and endangered species. The refuge staff would implement management programs with expanded baseline biological information on waterfowl, shorebirds, wading birds, red wolves, fish, land birds, mammals, red-cockaded woodpeckers, reptiles, and amphibians. All refuge management actions would be directed toward achieving the refuge's primary purposes (e.g., conserving and restoring unique pocosin wetlands, conserving migratory habitat for waterfowl, providing production habitat for wood ducks, and helping to meet the habitat conservation goals of the North American Waterfowl Management Plan), all the while contributing to other national, regional, and State goals to protect and restore red wolf, neotropical breeding bird, wood duck, and anadromous fish populations. The Service would practice active habitat management through water management in managed wetlands (moist-soil units), firebreak maintenance, and management of pocosins in selected areas. Under this alternative, neither of the two wilderness study areas would be recommended for wilderness designation.

The Service would moderately increase the level of wildlife-dependent recreation activities (e.g., hunting, fishing, wildlife observation, wildlife photography, and environmental education and interpretation). The refuge would make improvements to three interior and exterior roads to provide all-weather vehicular access to a broad segment of the public. Administrative roads would be

available as hiking trails to support wildlife-dependent recreation to the extent that these opportunities do not interfere substantially with, or detract from, the achievement of wildlife conservation. The staff would maintain one visitor center, one boardwalk, three wildlife observation platforms, one trail, one boat ramp, and seven interpretive kiosks (Figure 7). The refuge would continue quality hunting programs for 10,000 annual users consistent with sound biological principles. The refuge would permit fishing for 2,000 annual users along the canals and managed wetlands. The staff would conduct eighteen environmental education programs for students and programs for 3,600 annual users, would maintain interpretive materials and facilities for 400,000 annual users, and would conduct outreach for an audience of 16 million. The refuge would maintain wildlife observation facilities for 50,000 annual users and wildlife photography facilities for 1,500 annual users.

Under this alternative, the refuge would continue to use outreach and partnerships with adjacent landowners; hunt clubs; Natural Resources Conservation Service (through cooperative agreements); and Federal programs, such as the Wetlands Reserve Program to protect additional wildlife resources outside of current refuge lands. These land conservation options would promote the linkage of forest and pocosin habitat with marsh tracts and habitat along the local streams and sounds, and contribute to overall natural resource conservation beyond the refuge boundaries.

The staff would have twenty-five (seventeen and one half non-fire and seven and one half fire) members. The volunteer program would have an annual target of 4,000 hours, coordinated by a designated staff member, and would maintain the existing intern program.

### ALTERNATIVE 3 - SUBSTANTIAL INCREASE

This alternative represents a substantial increase in the level of management of the refuge. Under this alternative, the Service would conserve, restore, and protect 110,106 acres of refuge lands for resident wildlife, waterfowl, migratory nongame birds, and threatened and endangered species. The refuge staff would implement management programs with expanded baseline biological information on waterfowl, shorebirds, wading birds, red wolves, fish, land birds, mammals, red-cockaded woodpeckers, reptiles, and amphibians. All refuge management actions would be directed toward achieving the refuge's primary purposes (e.g., conserving migratory habitat for waterfowl; providing production habitat for wood ducks; and helping to meet the habitat conservation goals of the North American Waterfowl Management Plan), all the while contributing to other national, regional, and State goals to protect and restore red wolf, neotropical breeding bird, wood duck, and anadromous fish populations. The Service would practice active habitat management through water management in managed wetlands (moist-soil units), firebreak maintenance, and management of pond pine woodlands, pocosins, cypress-gum swamps, bottomland hardwood forests, and peatland Atlantic white cedar forests.

The refuge would substantially increase the level of wildlife-dependent recreation activities (hunting, fishing, wildlife observation, wildlife photography, and environmental education and interpretation). The refuge would make improvements to three interior and exterior roads to provide all-weather vehicular access to a broad segment of the public. Administrative roads would be available as hiking trails to support wildlife-dependent recreation to the extent that these opportunities do not interfere substantially with, or detract from, the achievement of wildlife conservation. The staff would maintain one visitor center, one boardwalk, four wildlife observation platforms, one trail, one boat ramp, and nine interpretive kiosks (Figure 7). The refuge would continue quality hunting programs for 20,000 annual users consistent with sound biological principles. The Service would permit fishing for 2,500 annual users along the canals and managed wetlands. The staff would conduct twenty-four environmental education programs for students, and programs for 7,200 annual users, maintain interpretive materials and facilities for 600,000 annual users, and conduct outreach for an audience of

25 million. They would maintain wildlife observation facilities for 90,000 annual users and wildlife photography facilities for 2,000 annual users.

Under this alternative, both of the wilderness study areas (17,342 acres) would be recommended for wilderness designation. Since Congress has reserved the authority to make final decisions on wilderness designation, the wilderness recommendations would be preliminary administrative determinations that would receive further review and possible modification by the Director of the Fish and Wildlife Service, the Secretary of the Interior, or the President of the United States. However, the analysis of the environmental consequences of this alternative is based on the assumption that Congress would accept the recommendation and designate both areas as wilderness.

If both areas were designated as wilderness, they would be managed according to the provisions of the Wilderness Act, Service wilderness management regulations (50 CFR 35), and wilderness management policy in the Refuge Manual (6 RM 8). The areas would be managed to accomplish refuge purposes while also preserving wilderness character and natural values for future generations. Use of motorized vehicles, motorized equipment, and mechanical transport would be allowed for emergency purposes and when necessary to meet minimum requirements for the administration of the area as Wilderness and to accomplish refuge purposes. Proposed or new refuge management activities, or refuge uses would be evaluated through a minimum requirements analysis and NEPA compliance to assess potential impacts and identify mitigating measures to protect wilderness character.

Under this alternative, the refuge would continue to use outreach and partnerships with adjacent landowners; hunt clubs; Natural Resources Conservation Service (through cooperative agreements); and Federal programs, such as the Wetlands Reserve Program to protect additional wildlife resources outside of current refuge lands. These land conservation options would promote the linkage of forest and pocosin habitat with marsh tracts and habitat along the local streams and sounds, and contribute to overall natural resource conservation beyond the refuge boundaries.

The staff would have thirty-two (twenty-five non-fire and seven fire) members. The volunteer program would have an annual target of 10,000 hours, coordinated by a full-time coordinator, and would maintain the existing intern program.

## ALTERNATIVE 4 - CARETAKER STATUS

This alternative represents a custodial level of management of the refuge. Under this alternative, the Service would conserve, restore, and protect 110,106 acres of refuge lands for resident wildlife, waterfowl, migratory nongame birds, and threatened and endangered species. The staff would implement management programs only in moist-soil units with biological information only on waterfowl populations and moist-soil unit vegetation. They would direct all refuge management actions towards achieving the refuge's primary purposes (conserving migratory habitat for waterfowl; providing production habitat for wood ducks; and helping to meet the habitat conservation goals of the North American Waterfowl Management Plan), all the while contributing to other national, regional, and State goals to protect and restore red wolf, neotropical breeding bird, wood duck, and anadromous fish populations. The Service would practice active habitat management through water management in managed wetlands (moist-soil units) and firebreak maintenance. Under this alternative, neither of the two wilderness study areas would be recommended for wilderness designation.

The refuge would decrease the level of wildlife-dependent recreation activities (e.g., hunting, fishing, wildlife observation, wildlife photography, and environmental education and interpretation) substantially below current levels. The refuge would make no improvements to interior or exterior roads to provide all-weather vehicular access to a broad segment of the public. Administrative roads would be available as

hiking trails to support wildlife-dependent recreation to the extent that these opportunities do not interfere substantially with, or detract from, the achievement of wildlife conservation. The staff would maintain one visitor center, one boardwalk, one wildlife observation platform, one trail, and five interpretive kiosks (Figure 7). The refuge would continue quality hunting programs for 2,000 annual users consistent with sound biological principles. The refuge would permit fishing for 1,000 annual users along the canals and managed wetlands. The staff would not conduct any environmental education programs for students, but would maintain interpretive materials and facilities for 70,000 annual users, and conduct outreach for an audience of 10,000. The staff would maintain wildlife observation facilities for 10,000 annual users and wildlife photography facilities for 500 annual users.

Under this alternative, the refuge would continue to use outreach and partnerships with adjacent landowners; hunt clubs; Natural Resources Conservation Service (through cooperative agreements); and Federal programs, such as the Wetlands Reserve Program to protect additional wildlife resources outside of current refuge lands. These land conservation options would promote the linkage of forest and pocosin habitat with marsh tracts and habitat along the local streams and sounds, and contribute to overall natural resource conservation beyond the refuge boundaries.

The staff would consist of twelve (four and one half non-fire, seven and one half fire) members. The volunteer program would have an annual target of 1,000 hours, coordinated by a collateral duty staff member. The existing intern program would be maintained.

#### FEATURES COMMON TO ALL ALTERNATIVES

### COMPATIBLE USES

The National Wildlife Refuge System Administration Act of 1966, as amended by the National Wildlife Refuge System Improvement Act of 1997, states that the Service must protect national wildlife refuges from incompatible or harmful human activities to ensure that Americans enjoy Refuge System lands and waters. Before the Service allows activities or uses on a national wildlife refuge, the staff must find the uses to be compatible. A compatible use does not materially interfere with or detract from the fulfillment of the mission of the Refuge System or the purposes of the refuge. The refuge may authorize wildlife-dependent recreational uses when they are compatible and not inconsistent with public safety.

An interim compatibility determination is a document that assesses the compatibility of an activity during the period of time the Service first acquires a parcel of land to the time a formal, long-term management plan for that parcel is prepared and adopted. The Service has completed an interim compatibility determination for the six priority general public uses of the Refuge System, as listed in the National Wildlife Refuge System Improvement Act. These uses are hunting, fishing, wildlife observation, wildlife photography, and environmental education and interpretation.

Universal Accessible Alligator River Maintenance Shop Observation Point Visitor Information Millennium Forest Refuge Boundary Red Wolf Center Auto Tour Route Field Station Parking Lot Boat Ramp Roads Frying Pan -egend K 🗠 🔼 📳 🖶 🌠 🚾 🗸 **Tyrrell County** ۵ •= Columbia \* 虫 0 126 •= Creswell 簽 **a** Hyde County 12 Miles 55 **℃**· Lake Phelps **=** Washington County **US 264** Pungo --80N antego

Figure 7. Proposed Visitor Facilities of the Pocosin Lakes National Wildlife Refuge.

### OTHER MANAGEMENT

The staff would conduct all management activities that could affect natural resources, including subsurface mineral reservations, utility lines and easements, soil, water and air, and historical and archaeological resources to comply with all laws and regulations. The Service has a legal responsibility to consider the effects of its actions on cultural resources. Under all alternatives, the Service would manage these resources in accordance with public law and agency policy. Individual projects would require additional consultation with the Advisory Council on Historic Preservation and the State of North Carolina's Historic Preservation Office. The Service would require additional consultation, surveys, and clearance when project development is on the refuge or when activities would affect properties that are listed or eligible for listing on the National Register of Historic Places.

#### LAND PROTECTION

Under this alternative, the refuge would continue to use outreach and partnerships with adjacent landowners; hunt clubs; Natural Resources Conservation Service (through cooperative agreements); and Federal programs, such as the Wetlands Reserve Program to protect additional wildlife resources outside of current refuge lands. These land conservation options would promote the linkage of forest and pocosin habitat with marsh tracts and habitat along the local streams and sounds, and contribute to overall natural resource conservation beyond the refuge boundaries. The Service would work with interested organizations to identify additional areas needing protection and provide technical assistance if needed.

### REFUGE REVENUE SHARING

Annual refuge revenue-sharing payments to Tyrrell, Washington, and Hyde Counties would continue at similar rates under each alternative. If the Service acquires lands and adds them to the refuge, the payments would increase accordingly.

### **EDUCATION AND VISITOR SERVICES**

As the refuge's visitor services program develops, the staff would continue to assess the program and its potential impact on refuge resources. The refuge would change the program as needed to address any impacts identified and to respond to anticipated wildlife population increases. To ensure a quality wildlife-dependent recreational experience while achieving the "wildlife first" mandate, the Service would limit the number of users and conflicts among users by the following: (1) permitting uses; (2) designating roads, trails, and sites for specific kinds of wildlife-dependent recreational use; and (3) permitting uses at certain times of the year.

There are a number of situations that may warrant future refuge closures or restrictions on access. Examples of these situations include, but are not limited to, the following: protection of endangered species; protection of nesting birds and bear den sites; restriction of recreation activities to achieve specific wildlife population objectives; and minimization of conflicts with other refuge management programs.

#### **COMPARISION OF ALTERNATIVES**

The alternatives are compared in Tables 29 through 33.

Table 29. Summary of wildlife objectives and strategies

| Species Craup | Activity   |       | Alternative  |                                  |       |  |  |  |
|---------------|--|-------|--|----------------------------------|-------|--|--|--|
| Species Group | Activity   | 1     | 2  | 3                                | 4     |  |  |  |
| Fish          | Refuge Management for Water Quality              | Yes   | Yes  | Yes                              | Yes   |  |  |  |
|               | Level of Participation in Cooperative Studies    | Allow | Allow and<br>Assist                                | Allow and<br>Assist              | Allow |  |  |  |
|               | Inventory  | No    | Yes  | Yes                              | No    |  |  |  |
|               | Management                                       | None  | Explore<br>Options                                 | Develop and<br>Implement<br>Plan | None  |  |  |  |
| Invertebrates | Level of Participation in Cooperative Studies    | Allow | Allow and<br>Assist                                | Allow and<br>Assist              | Allow |  |  |  |
|               | Document Presence or Absence                     | No    | Yes  | Yes                              | No    |  |  |  |
|               | Document Density in Moist-soil Units             | No    | No   | Yes                              | No    |  |  |  |
|               | Analyze Results of Studies                       | No    | No   | Yes                              | No    |  |  |  |
| Land Birds    | Species  | 100   | 100  | 100                              | 100   |  |  |  |
|               | Assist with Banding                              | No    | Yes  | Yes                              | No    |  |  |  |
|               | Level of Participation in Cooperative Studies    | Allow | Allow and<br>Assist                                | Allow and<br>Assist              | Allow |  |  |  |
|               | Inventory Turkeys<br>Utilizing State<br>Protocol | No    | Yes  | Yes                              | No    |  |  |  |
|               | Establish Inventory<br>Protocol                  | No    | Yes  | Yes                              | No    |  |  |  |
|               | Develop Inventory<br>Plan                        | No    | Yes  | Yes                              | No    |  |  |  |
|               | Implement Inventory<br>Plan                      | No    | On<br>Bottomland<br>Hardwoods<br>and<br>Grasslands | On All<br>Habitats               | No    |  |  |  |
|               | Identify Priority<br>Species                     | No    | Yes  | Yes                              | No    |  |  |  |
|               | Correlate Birds to Habitat                       | No    | Yes  | Yes                              | No    |  |  |  |

Table 29. Summary of wildlife objectives and strategies (continued)

| Species Group | Activity  |  | Altern                   | ative               |       |
|---------------|---|--|--------------------------|---------------------|-------|
| Species Group | Activity  | 1  | 2                        | 3                   | 4     |
| Mammals       | Monitor, Collect Data, Evaluate Data for Black Bear and White-tailed Deer | Yes  | Yes                      | Yes                 | No    |
|               | Level of Participation in Cooperative Studies                             | Allow  | Allow and<br>Assist      | Allow and<br>Assist | Allow |
|               | Black Bear Study<br>Follow-up   | Develop<br>Strategy  | Develop Plan             | Develop Plan        | None  |
|               | Black Bear Plan<br>Implementation   | As<br>Resources<br>Allow   | Yes                      | Yes                 | No    |
|               | Document Presence or Absence  | By<br>Incidental<br>Sightings<br>and<br>Trapping<br>Reports  | Yes                      | Yes                 | No    |
|               | Inventory All<br>Mammals  | No   | No                       | Yes                 | No    |
|               | Manage Based on Refuge Data   | No   | No                       | Yes                 | No    |
| Red-cockaded  | Develop Plan  | Yes  | Yes                      | Yes                 | No    |
| Woodpecker    | Implement Plan  | No   | Yes                      | Yes                 | No    |
|               | Level of Participation in Cooperative Studies                             | Allow  | Allow and<br>Assist      | Allow and<br>Assist | Allow |
|               | Cooperative Studies   | Data and eer pation  Allow Allow Assist dy Develop Strategy Allow Bence By Incidental Sightings and Trapping Reports  No No No No On No No Yes No Pation Allow Assist Allow Assist Allow Assist Allow Assist Allow Assist As Resources Allow Assist As Resources Allow | Yes                      | Yes                 | No    |
|               | Survey Aerially   | Resources  | Yes                      | Yes                 | No    |
|               | Survey on Ground  | Resources  | As<br>Resources<br>Allow | Yes                 | No    |
|               | Monitor Clusters  | Resources  | Yes                      | Yes                 | No    |
|               | Band Birds  | Resources  | As<br>Resources<br>Allow | Yes                 | No    |
|               | Manage Cavities   | Resources  | As<br>Resources<br>Allow | Yes                 | No    |

Table 29. Summary of wildlife objectives and strategies (continued)

| Species Group              | Activity  |                         | Alternative             |                     |       |  |
|----------------------------|---|-------------------------|-------------------------|---------------------|-------|--|
| Species Group              | Activity  | 1                       | 2                       | 3                   | 4     |  |
| Red Wolves                 | Support Recovery<br>Program                         | Yes                     | Yes                     | Yes                 | Yes   |  |
| Reptiles and<br>Amphibians | Document Presence or Absence                        | In Selected<br>Habitats | In Selected<br>Habitats | In All<br>Habitats  | No    |  |
|                            | Level of Participation in Cooperative Studies       | Allow                   | Allow and<br>Assist     | Allow and<br>Assist | Allow |  |
|                            | Alligator Surveys                                   | 0                       | 2                       | 8                   | No    |  |
|                            | Develop Inventory<br>Plan                           | No                      | Yes                     | Yes                 | No    |  |
|                            | Implement Inventory<br>Plan                         | No                      | In Selected<br>Habitats | In All<br>Habitats  | No    |  |
|                            | Adapt Management<br>Based on Inventory              | No                      | No                      | Yes                 | No    |  |
|                            | Analyze Studies                                     | No                      | No                      | Yes                 | No    |  |
| Shorebirds                 | Conduct 16 Weekly<br>Surveys                        | Yes                     | Yes                     | Yes                 | No    |  |
|                            | Assist with Banding                                 | No                      | No                      | Yes                 | No    |  |
|                            | Conduct Intensive<br>Callback Surveys               | No                      | Yes                     | Yes                 | No    |  |
|                            | Level of Participation in Cooperative Studies       | Allow                   | Allow and<br>Assist     | Allow and<br>Assist | Allow |  |
| Wading Birds               | Survey with<br>Shorebirds                           | Yes                     | Yes                     | Yes                 | No    |  |
|                            | Level of<br>Participation in<br>Cooperative Studies | Allow                   | Allow and<br>Assist     | Allow and<br>Assist | Allow |  |
|                            | Conduct Intensive<br>Callback Surveys               | No                      | In Selected<br>Habitats | In All<br>Habitats  | No    |  |

Table 29. Summary of wildlife objectives and strategies (continued)

| Species Group | Activity  | Alternative |                     |                     |                                  |  |
|---------------|---|-------------|---------------------|---------------------|----------------------------------|--|
|               |   | 1           | 2                   | 3                   | 4                                |  |
| Waterfowl     | Conduct 12 Aerial<br>Surveys                        | Yes         | Yes                 | Yes                 | As Funds<br>Allow                |  |
|               | Number of Weekly<br>Ground Surveys<br>Each Year     | 24          | 24                  | 24                  | 12 If Aerial<br>Surveys<br>Done, |  |
|               | Conduct/Assist with Banding                         | Yes         | Yes                 | Yes                 | No                               |  |
|               | Check Wood Duck<br>Boxes                            | 50          | 100                 | 200                 | No                               |  |
|               | Band Summer<br>Wood Ducks                           | Yes         | Yes                 | Yes                 | No                               |  |
|               | Level of<br>Participation in<br>Cooperative Studies | Allow       | Allow and<br>Assist | Allow and<br>Assist | Allow                            |  |

Table 30. Summary of habitat objectives and strategies

| Habitat | Activity  |                          | Alternative          |                    |                                 |  |  |
|---------|---|--------------------------|----------------------|--------------------|---------------------------------|--|--|
| Парітат | Activity  | 1                        | 2                    | 3                  | 4                               |  |  |
| Pocosin | Acreage   | 64,188                   | 61,288               | 59,638             | 64,188                          |  |  |
|         | Acreage Converted to Moist-soil                 | 0                        | 150                  | 300                | 0                               |  |  |
|         | Acreage Converted to Atlantic White Cedar       | 0                        | 700                  | 2,200              | 0                               |  |  |
|         | Acreage Converted to Firebreaks                 | 0                        | 550                  | 550                | 0                               |  |  |
|         | Acreage Restored to Bottomland Hardwoods        | 0                        | 1,500                | 1,500              | 0                               |  |  |
|         | Hydrology<br>Restoration                        | As<br>Resources<br>Allow | Within 15<br>Years   | Within 10<br>Years | As<br>Resources<br>Allow        |  |  |
|         | Water<br>Management                             | Yes                      | Yes                  | Yes                | Yes, with<br>Less<br>Monitoring |  |  |
|         | Wildfire<br>Management                          | Suppression              | According to<br>Plan | According to Plan  | Suppression                     |  |  |
|         | Prescribed Fire Management                      | According to Plan        | According to<br>Plan | According to Plan  | According to Plan               |  |  |
|         | Inventory Habitat                               | No                       | Yes                  | Yes                | No                              |  |  |
|         | Develop<br>Management Plan                      | No                       | Yes                  | Yes                | No                              |  |  |
|         | Implement<br>Management Plan                    | No                       | In Selected<br>Areas | In All<br>Areas    | No                              |  |  |
|         | Monitor Effects of<br>Plan                      | No                       | Yes                  | Yes                | No                              |  |  |
|         | Manage Firebreaks<br>to Maintain Grass<br>Stage | Yes                      | Yes                  | Yes                | Yes                             |  |  |

Table 30. Summary of habitat objectives and strategies (continued)

| Habitat              | Activity  |                   | Altern               | ative                |                   |
|----------------------|---|-------------------|----------------------|----------------------|-------------------|
|                      | Activity  | 1                 | 2                    | 3                    | 4                 |
| Open Water           | Existing<br>Acreage   | 6,740             | 6,740                | 6,740                | 6,740             |
|                      | Water Supply Investigation  | No                | Yes                  | Yes                  | No                |
|                      | Manage<br>Margin of<br>Pungo Lake<br>for Moist-soil<br>Vegetation | No                | Yes                  | Yes                  | No                |
|                      | Manage<br>Undesirable<br>Shoreline<br>Vegetation                  | No                | Yes                  | Yes                  | No                |
| Bay Forest           | Acreage   | 4,280             | 4,280                | 4,280                | 4,280             |
|                      | Wildfire<br>Management  | Suppression       | According to Plan    | According to<br>Plan | Suppression       |
|                      | Prescribed<br>Fire<br>Management                                  | According to Plan | According to Plan    | According to Plan    | According to Plan |
|                      | Inventory<br>Habitat  | No                | No                   | Yes                  | No                |
|                      | Develop<br>Management<br>Plan                                     | No                | Yes                  | Yes                  | No                |
|                      | Implement<br>Management<br>Plan                                   | No                | In Selected<br>Areas | In All Areas         | No                |
| Cypress/Gum<br>Swamp | Acreage   | 970               | 970                  | 970                  | 970               |
| Swamp                | Wildfire<br>Management  | Suppression       | According to Plan    | According to Plan    | Suppression       |
|                      | Prescribed<br>Fire<br>Management                                  | According to Plan | According to Plan    | According to Plan    | According to Plan |
|                      | Inventory<br>Habitat  | No                | No                   | Yes                  | No                |
|                      | Develop<br>Management<br>Plan                                     | No                | Yes                  | Yes                  | No                |
|                      | Implement<br>Management<br>Plan                                   | No                | In Selected<br>Areas | In All Areas         | No                |

Table 30. Summary of habitat objectives and strategies (continued)

| Hebitet                    | Activity  |                      | Alter                  | native               |                      |
|----------------------------|---|----------------------|------------------------|----------------------|----------------------|
| Habitat                    | Activity  | 1                    | 2                      | 3                    | 4                    |
| Hardwood<br>Swamp          | Acreage   | 14,045               | 15,545                 | 15,545               | 14,045               |
| Forest                     | Acreage<br>Restored from<br>Pocosin in<br>Grass Stage | 0                    | 1,500                  | 1,500                | 0                    |
|                            | Wildfire<br>Management                                | Suppression          | According to<br>Plan   | According to<br>Plan | Suppression          |
|                            | Prescribed Fire Management                            | According to<br>Plan | According to Plan      | According to Plan    | According to<br>Plan |
|                            | Inventory<br>Habitat                                  | No                   | No                     | Yes                  | No                   |
|                            | Develop<br>Management<br>Plan                         | No                   | Yes                    | Yes                  | No                   |
|                            | Implement<br>Management<br>Plan                       | No                   | In Selected<br>Areas   | In All Areas         | No                   |
| Mixed Pine Flatwoods       | Acreage   | 14,416               | 14,416                 | 14,416               | 14,416               |
| Tiatwoods                  | Wildfire<br>Management                                | Suppression          | According to Plan Plan |                      | Suppression          |
|                            | Prescribed Fire Management                            | According to<br>Plan | According to Plan      | According to Plan    | According to<br>Plan |
|                            | Inventory Habitat                                     | No                   | No                     | Yes                  | No                   |
|                            | Develop<br>Management<br>Plan                         | No                   | Yes                    | Yes                  | No                   |
|                            | Implement<br>Management<br>Plan                       | No                   | In Selected<br>Areas   | In All Areas         | No                   |
| Peatland<br>Atlantic White | Acreage   | 3,124                | 3,824                  | 5,324                | 3,124                |
| Cedar Forest               | Acreage<br>Restored from<br>Shrub Stage of<br>Pocosin | 0                    | 700 2,200              |                      | 0                    |
|                            | Wildfire<br>Management                                | Suppression          | According to Plan      | According to<br>Plan | Suppression          |
|                            | Prescribed Fire<br>Management                         | According to<br>Plan | According to Plan      | According to<br>Plan | According to<br>Plan |
|                            | Inventory Habitat                                     | No                   | No                     | Yes                  | No                   |

Table 30. Summary of habitat objectives and strategies (continued)

| Habitat                                    | A catinatan                                 |                      | Alter                | native               |                                       |
|--|---|----------------------|----------------------|----------------------|---------------------------------------|
| Habitat                                    | Activity                                    | 1                    | 2                    | 3                    | 4                                     |
| Peatland<br>Atlantic White<br>Cedar Forest | Develop<br>Management<br>Plan               | No                   | Yes                  | Yes                  | No                                    |
| (continued)                                | Implement<br>Management<br>Plan             | No                   | In Selected<br>Areas | In All Areas         | No                                    |
| Natural Lake<br>Shoreline                  | Acreage                                     | 515                  | 515                  | 515                  | 515                                   |
| Onorcinic                                  | Wildfire<br>Management                      | Suppression          | According to Plan    | According to Plan    | Suppression                           |
|  | Prescribed Fire<br>Management               | According to Plan    | According to Plan    | According to<br>Plan | According to Plan                     |
|  | Undesirable<br>Plant<br>Management          | Yes                  | Yes                  | Yes                  | No                                    |
| Marsh                                      | Acreage                                     | 987                  | 987                  | 987 According to     | 987                                   |
|  | Wildlife<br>Management                      | Suppression          | According to Plan    | According to Plan    | Suppression                           |
|  | Prescribed Fire Management                  | According to<br>Plan | According to Plan    | According to<br>Plan | According to Plan                     |
|  | Inventory<br>Habitat                        | No                   | No                   | Yes                  | No                                    |
|  | Develop<br>Management<br>Plan               | No                   | Yes                  | Yes                  | No                                    |
|  | Implement<br>Management<br>Plan             | No                   | In Selected<br>Areas | In All Areas         | No                                    |
| Roads,                                     | Acreage                                     | 1,879                | 1,879                | 1,879                | 1,879                                 |
| Roadsides,<br>and Canals                   | Basic Road<br>Maintenance                   | Yes                  | Yes                  | Yes                  | No, Most<br>Roads Closed<br>to Public |
|  | Road<br>Maintenance to<br>FHWA<br>Standards | No                   | No                   | Yes                  | No                                    |
|  | All-weather<br>Access Road                  | No                   | Yes                  | Yes                  | No                                    |

Table 30. Summary of habitat objectives and strategies (continued)

| Habitat                   | Activity   |                   | Altern               | native            |                            |
|---------------------------|--|-------------------|----------------------|-------------------|----------------------------|
| Habitat                   | Activity   | 1                 | 2                    | 3                 | 4                          |
| Roads,<br>Roadsides,      | Road Elevation   | No                | Selected<br>Areas    | 50 Miles          | No                         |
| and Canals<br>(continued) | Roadside<br>Management                                 | As Time<br>Allows | For Habitat          | For Habitat       | For Fire<br>Management     |
|                           | Canal Water<br>Management                              | Yes               | Yes                  | Yes               | Yes                        |
| Firebreaks                | Acreage  | 1,200             | 1,750                | 1,750             | 1,200                      |
|                           | Acreage<br>Converted from<br>Pocosin                   | 0                 | 550                  | 550               | 0                          |
|                           | Frequency of Disturbance Management (Rotation)         | 5 Years           | 3 Years              | 3 Years           | 5 Years                    |
| Cropland                  | Acreage  | 1,250             | 1,410                | 1,710             | 1,250                      |
|                           | Grain Acreage for Wintering Waterfowl                  | 240               | 400                  | 700               | 240                        |
| Wood Duck<br>Boxes        | Number of Boxes<br>Maintained                          | 100               | 150 200              |                   | 0                          |
|                           | New Boxes<br>Erected                                   | 0                 | 50                   | 100               | 0                          |
| Moist-soil                | Acreage  | 443               | 593                  | 743               | 443                        |
| Units                     | Acreage<br>Converted from<br>Shrub Stage of<br>Pocosin | 0                 | 150                  | 300               | 0                          |
|                           | Total Units  | 6                 | 8                    | 10                | 6                          |
|                           | New Units  | 0                 | 2                    | 4                 | 0                          |
|                           | Water Source   | Natural           | Natural and<br>Wells | Natural and Wells | Natural                    |
|                           | Good Vegetation<br>Goal                                | 70%               | 70%                  | 70%               | As Maintained by Fire Only |
|                           | Mudflat Goal   | 50%               | 50%                  | 50%               | 0%                         |
|                           | Wells  | 0                 | 5                    | 7                 | 0                          |
|                           | Dike<br>Maintenance<br>Activity                        | Repair            | Renovate             | Renovate          | Repair                     |
|                           | New Dike<br>Construction                               | No                | Yes                  | Yes               | No                         |

Table 31. Summary of public use objectives and strategies

| Public Use | Activity  |                    | Alter              | native             |                       |
|------------|---|--------------------|--------------------|--------------------|-----------------------|
| Public Use | Activity  | 1                  | 2                  | 3                  | 4                     |
| Access     | Areas Closed by Refuge<br>Operations and Waterfowl<br>Activity            | Yes                | Yes                | Yes                | Yes,<br>More<br>Often |
|            | Selected Impoundments<br>Closed Throughout<br>Wintering Waterfowl Season  | No                 | Yes                | Yes                | No                    |
|            | Firearms Range Closed   | Yes                | Yes                | Yes                | Yes                   |
|            | Develop Canoe Launch on New Lake  | No                 | No                 | Yes                | No                    |
| Hunting    | Total Annual Hunter Use<br>Days   | 5,000-<br>8,000    | 10,000             | 20,000             | 2,000                 |
|            | Road Condition  | Poor               | Good               | Excellent          | Poor                  |
|            | Night Hunting Opportunities   | 25                 | 50                 | 100                | 0                     |
|            | Shotgun/Muzzleloader Deer<br>Hunting on Pungo (Annual<br>Hunter Use Days) | 1,000 by<br>Permit | 1,200 by<br>Permit | 1,600 by<br>Permit | 1,000 by<br>Permit    |
|            | Archery Deer Hunting on<br>Pungo (Annual Hunter Use<br>Days)              | 3,000              | 3,000              | 3,000              | 750                   |
|            | Deer Hunting on Pocosin   | Yes                | Yes                | Yes                | Yes                   |
|            | Small Game Hunting on Pocosin   | Yes                | Yes                | Yes                | No                    |
|            | Small Game Hunting on Pungo   | No                 | No                 | No                 | No                    |
|            | Bear Hunts  | No                 | Yes                | Yes                | No                    |
|            | Turkey Hunts Coordinated with NCWRC                                       | Yes                | Yes                | Yes                | No                    |
|            | Number of Youth Hunts   | 0                  | 1                  | 2                  | 0                     |
|            | Hunting Brochure Revision   | Yes                | Yes                | Yes                | Yes                   |
|            | Big Game Hunting with Pursuit Hounds                                      | No                 | No                 | No                 | No                    |
| Fishing    | Annual Angler Use Days  | 1,500              | 2,000              | 2,500              | 1,000                 |
|            | Boat Ramp<br>Development  | 0                  | 1                  | 1                  | 0                     |
|            | New Boat Ramp<br>Maintenance  | 0                  | 1                  | 1                  | 0                     |
|            | Boardwalk Access  | Yes                | Yes                | Yes                | Yes                   |
|            | Fishing Brochure Development  | Yes                | Yes                | Yes                | No                    |

Table 31. Summary of public use objectives and strategies (continued)

| Public Use     | Activity   | Alternative |         |         |                  |  |
|----------------|--|-------------|---------|---------|------------------|--|
| Public Use     | Activity   | 1           | 2       | 3       | 4                |  |
| Environmental  | Annual Visitors  | 2,400       | 3,600   | 7,200   | 50               |  |
| Education      | Annual Student Programs  | 12          | 18      | 24      | 0                |  |
|                | Facilities   | 4           | 4       | 4       | 4                |  |
|                | Annual Field Days  | 3           | 3       | 3       | 1                |  |
|                | Elderhostel  | No          | No      | Yes     | No               |  |
|                | Annual College Field Trips   | 10          | 10      | 10      | 2                |  |
|                | Equip and Develop<br>Classroom/Lab   | No          | Yes     | Yes     | No               |  |
|                | Develop Training Materials for Classroom/Lab   | No          | No      | Yes     | No               |  |
|                | Develop Plan to Use<br>Outdoor Classroom   | No          | Yes     | Yes     | No               |  |
| Interpretation | Annual Visitors  | 200,000     | 400,000 | 600,000 | 70,000           |  |
|                | Frequency of Brochure Revisions  | 1/ Year     | 1/ Year | 1/ Year | 1/ 5<br>Years    |  |
|                | New Brochure Development   | 3           | 7       | 7       | 0                |  |
|                | Kiosk Maintenance  | 6           | 7       | 9       | 5                |  |
|                | New Kiosk Development  | 1           | 2       | 4       | 0                |  |
|                | Annual Tours   | 5           | 10      | 15      | 0                |  |
|                | Interpretative Boardwalk   | Yes         | Yes     | Yes     | Yes              |  |
|                | Develop Additional and<br>Replacement Exhibits for<br>Visitor Center As Needed                   | Yes         | Yes     | Yes     | No               |  |
|                | Increase Exhibit Space at Visitor Center   | No          | Yes     | Yes     | No               |  |
|                | Develop and Maintain Captive Red Wolf Facility   | Yes         | Yes     | Yes     | No               |  |
|                | Maintain Millennium Forest Interior Trail  | Yes         | Yes     | Yes     | Every 5<br>Years |  |
|                | Develop and Maintain<br>Millennium Forest Access<br>Trail with Interpretive Signs                | No          | Yes     | Yes     | No               |  |
|                | Develop and Maintain<br>Interpretive Trail and<br>Boardwalk through Pocosin<br>off Northern Road | No          | Yes     | Yes     | No               |  |
|                | Develop and Maintain Auto<br>Tour Route with Interpretive<br>Brochure                            | No          | Yes     | Yes     | No               |  |
|                | Develop and Maintain<br>Brochure for Wildlife Drive  | No          | No      | Yes     | No               |  |

Table 31. Summary of public use objectives and strategies (continued)

| Dublic Hos  | Activity  |           | Alternative |            |        |  |
|-------------|---|-----------|-------------|------------|--------|--|
| Public Use  | Activity  | 1         | 2           | 3          | 4      |  |
| Wildlife    | Annual Visitors   | 30,000    | 50,000      | 90,000     | 10,000 |  |
| Observation | Road Condition  | Poor      | Good        | Excellent  | Poor   |  |
|             | Facilities Maintained   | 1         | 3           | 4          | 1      |  |
|             | New Facilities Developed  | 0         | 2           | 3          | 0      |  |
|             | Maintain Tower on South Pungo Lake  | Yes       | Yes         | Yes        | Yes    |  |
|             | Build New Tower on west Pungo Lake  | No        | Yes         | Yes        | No     |  |
|             | Convert Fire Tower on Allen Road to Observation Tower                       | No        | Yes         | Yes        | No     |  |
|             | Build New Tower on Northern Road  | No        | No          | Yes        | No     |  |
|             | Build New Boardwalk Trail by Northern Road                                  | No        | Yes         | Yes        | No     |  |
|             | Promote Opportunities for<br>Observation from Water                         | No        | Yes         | Yes        | No     |  |
|             | Wildlife Drive with Directional Signage through Pocosin along Northern Road | No        | No          | Yes        | No     |  |
| Wildlife    | Annual Visitors   | 1,000     | 1,500       | 2,000      | 500    |  |
| Photography | Road Condition  | Poor      | Good        | Excellent  | Poor   |  |
|             | Blinds  | 0         | 1           | 1          | 0      |  |
| Outreach    | Target Audience   | 4 Million | 16 Million  | 25 Million | 10,000 |  |
|             | Annual Local Programs Off Refuge  | 3         | 6           | 6          | 0      |  |
|             | Annual Open House   | No        | Yes         | Yes        | No     |  |
|             | Annual Local Events   | 5         | 5           | 5          | 1      |  |
|             | Traveling Refuge Exhibit Developed  | 0         | 1           | 3          | 0      |  |
|             | Number of Annual News<br>Releases Developed                                 | 6         | 12          | 15         | 2      |  |
|             | Utilize Visitor Center for<br>Outreach                                      | Yes       | Yes         | Yes        | Yes    |  |
|             | Total Number of Different<br>Refuge Videos for<br>Utilization               | 1         | 4           | 7          | 1      |  |
|             | Number of New Refuge<br>Videos Developed                                    | 0         | 3           | 6          | 0      |  |

Table 32. Summary of resource protection objectives and strategies

| Topic                       | Activity  | Alternative            |   |   |                             |  |
|-----------------------------|---|------------------------|---|---|-----------------------------|--|
|                             |   | 1                      | 2   | 3   | 4                           |  |
| Cultural<br>Resources       | Protect Identified Sites                            | Yes                    | Yes                                       | Yes                                       | Yes                         |  |
|                             | Evaluate<br>Proposed<br>Projects                    | Yes                    | Yes                                       | Yes                                       | Yes                         |  |
|                             | Conduct<br>Comprehensive<br>Inventory               | No                     | No  | Yes                                       | No                          |  |
| Interagency<br>Coordination | Annual Formal and Informal Coordination Meetings    | 60                     | 60  | 60  | 20                          |  |
|                             | Revise<br>Agreements                                | Yes                    | Yes                                       | Yes                                       | Yes                         |  |
|                             | Coordinate with<br>North Carolina<br>Forest Service | Yes                    | Yes                                       | Yes                                       | Yes                         |  |
| Law<br>Enforcement          | Ensure Health and Safety by:                        | Enforce<br>Regulations | Enforce<br>Regulations<br>and<br>Outreach | Enforce<br>Regulations<br>and<br>Outreach | Enforce<br>Regulations      |  |
|                             | Post<br>Boundaries                                  | Yes                    | Yes                                       | Yes                                       | Yes                         |  |
|                             | Coordinate with<br>Others                           | Yes                    | Yes                                       | Yes                                       | Yes                         |  |
|                             | Develop Written<br>Agreements                       | No                     | Yes                                       | Yes                                       | No                          |  |
| Permits                     | Evaluation Capacity                                 | 40                     | 80  | 160                                       | 10                          |  |
|                             | Develop<br>Special Use<br>Conditions                | Yes                    | Yes                                       | Yes                                       | Yes                         |  |
|                             | Develop<br>Standardized<br>Conditions               | No                     | Yes                                       | Yes                                       | No                          |  |
|                             | Monitor<br>Permitted<br>Activities                  | No                     | Yes                                       | Yes                                       | No                          |  |
| Pest Animals                | Monitor,<br>Control,<br>Eradicate                   | Yes                    | Yes                                       | Yes                                       | As<br>Opportunity<br>Exists |  |
|                             | Use Trapping<br>by Permit to<br>Manage              | Yes                    | Yes                                       | Yes                                       | Yes                         |  |

Table 32. Summary of resource protection objectives and strategies (continued)

| Tonio                                    | Activity   | Alternative               |                           |                           |                           |  |
|--|--|---------------------------|---------------------------|---------------------------|---------------------------|--|
| Topic                                    |  | 1                         | 2                         | 3                         | 4                         |  |
| Pest Plants                              | Monitor,<br>Control,<br>Eradicate                      | Yes                       | Yes                       | Yes                       | As<br>Resoures<br>Allow   |  |
|  | Degree of<br>Control                                   | As Funding<br>Allows      | According to Plan         | According to Plan         | As<br>Resources<br>Allow  |  |
| Water Quality                            | Frequency of<br>Monitoring                             | None                      | Annual                    | Quarterly                 | None                      |  |
|  | Cooperate with Other Agencies                          | Yes                       | Yes                       | Yes                       | Yes                       |  |
| Wilderness<br>Areas                      | Acres<br>Nominated                                     | 0                         | 0                         | 17,342                    | 0                         |  |
|  | Areas<br>Nominated                                     | 0                         | 0                         | 2                         | 0                         |  |
|  | Wilderness<br>Area<br>Management                       | Per Service<br>Policy     | Per Service<br>Policy     | Per Service<br>Policy     | Per Service<br>Policy     |  |
| Significant<br>Natural<br>Heritage Areas | Limit Impacts to<br>Retain<br>Character                | Yes                       | Yes                       | Yes                       | Yes                       |  |
|  | Fire Strategy  | Aggressive<br>Suppression | Mimic<br>Natural<br>Cycle | Mimic<br>Natural<br>Cycle | Aggressive<br>Suppression |  |
| Wildlife<br>Disease                      | Coordinate with<br>Others to<br>Monitor and<br>Control | Yes                       | Yes                       | Yes                       | Yes                       |  |

Table 33. Summary of administration objectives and strategies

| Tonio                                  | A ativity                               | Alternative                          |                                      |  |                                      |  |
|--|---|--------------------------------------|--------------------------------------|--|--------------------------------------|--|
| Topic                                  | Activity                                | 1                                    | 2                                    | 3 4  |                                      |  |
| General<br>Administration              | Level of<br>Management<br>Effectiveness | Minimum                              | Adequate                             | Full   | Minimum                              |  |
| Capital<br>Property                    | Annual<br>Inventories                   | 1                                    | 1                                    | 1  | 1                                    |  |
|  | Maintain<br>Administrative<br>Records   | Yes                                  | Yes                                  | Yes  | Yes                                  |  |
|  | Evaluate Operating Condition            | No                                   | Yes                                  | Yes  | No                                   |  |
|  | Maintenance/<br>Replacement<br>Goal     | As Breaks<br>Down                    | Ensure Safety                        | Ensure<br>Safety and<br>Maximize<br>Efficiency | As Breaks<br>Down                    |  |
| Columbia Office Visitor Center Complex | Operation and<br>Maintenance<br>Goal    | Efficiency,<br>Safety,<br>Aesthetics | Efficiency,<br>Safety,<br>Aesthetics | Efficiency,<br>Safety,<br>Aesthetics           | Efficiency,<br>Safety,<br>Aesthetics |  |
| Shop Facilities                        | Operation and<br>Maintenance<br>Goal    | Efficiency and Safety                | Efficiency and Safety                | Efficiency and Safety                          | Efficiency and Safety                |  |
|  | Columbia Shop Facility                  | None                                 | Construct                            | Construct                                      | None                                 |  |
| Personnel                              | Total FTE Levels                        | 15                                   | 25                                   | 32   | 11                                   |  |
|  | Non-Fire FTE<br>Levels                  | 7.5                                  | 17.5                                 | 24.5   | 3.5                                  |  |
|  | Fire FTE levels                         | 7.5                                  | 7.5                                  | 7.5  | 7.5                                  |  |
|  | Training                                | As<br>Resources<br>Allow             | Per Service<br>Policy                | Per Service<br>Policy                          | As<br>Resources<br>Allow             |  |
|  | Performance<br>Evaluation               | Yes                                  | Yes                                  | Yes  | Yes                                  |  |
| Real Property                          | Maintenance<br>Goals                    | As<br>Resources<br>Allow             | Cleanliness<br>and Safety            | Cleanliness and Safety                         | As<br>Resources<br>Allow             |  |
|  | Building<br>Construction                | None                                 | To Adequate<br>Levels                | To Meet All<br>Needs                           | None                                 |  |
|  | Real Property<br>Inventory              | 1                                    | 1                                    | 1  | 1                                    |  |
|  | Real Property Management                | Per Manual                           | Per Manual                           | Per Manual                                     | Per<br>Manual                        |  |
| Volunteer                              | Target Hours                            | 2,000                                | 4,000                                | 10,000   | 1,000                                |  |
| Coordination                           | Coordination                            | Collateral<br>Duty                   | Designated<br>Staff Member           | Full Time<br>Coordinator                       | Collateral<br>Duty                   |  |
|  | Workamper Pads                          | 0                                    | 2                                    | 8  | 0                                    |  |

Table 34. Summary of projects proposed under each alternative

| Project Description   |   | Alternatives |   |   |  |
|---|---|--------------|---|---|--|
| Staff Projects (Fire = Fire-Funded Projects)  |   | 2            | 3 | 4 |  |
| Utilize existing GS-13 manager.   | Χ | Х            | Х | Χ |  |
| Utilize existing GS-12 assistant manager.   | Χ | Х            | Χ | Χ |  |
| Utilize existing GS-11 wildlife biologist.  | Χ | Х            | Χ |   |  |
| Utilize existing GS-11 fire management officer (fire).                                  | Χ | Х            | Х | Χ |  |
| Utilize existing GS-9 park ranger (public use).   | Χ | Х            | Χ |   |  |
| Utilize existing GS-6 office assistant (0.5 fire, 0.5 non-fire).                        | Χ | Х            | Χ | Χ |  |
| Utilize existing GS-4 office assistant (temporary).                                     | Χ |              |   |   |  |
| Recruit, hire, train a new GS-4 office assistant/receptionist (permanent) (RONS 99012). |   | Х            | Х |   |  |
| Utilize existing WG-9 crane operator.   | Χ | Χ            | Χ |   |  |
| Utilize existing WG-8 engineering equipment operator.                                   | Χ | Χ            | Χ | Χ |  |
| Utilize existing WG-9 mobile heavy equipment mechanic.                                  | Χ | Χ            | Χ |   |  |
| Utilize existing GS-6 forestry technician (fire).                                       | Χ | Χ            | Χ | Χ |  |
| Utilize existing GS-5 forestry technician (fire).                                       | Χ | Х            | Х | Χ |  |
| Utilize existing GS-4 forestry technician (fire).                                       | Χ | Χ            | Χ | Χ |  |
| Utilize existing WG-8 equipment operator (fire).  | Χ | Х            | Χ | Χ |  |
| Utilize existing WG-8 equipment operator (fire).  | Χ | Х            | Χ | Χ |  |
| Utilize existing WG-8 equipment operator (fire).  | Χ | Х            | Χ | Χ |  |
| Recruit, hire, and train a GS-9 biological technician (RONS 00011).                     |   | Χ            | Χ |   |  |
| Recruit, hire, and train a GS-9 assistant manager (RONS 00006).                         |   | Χ            | Χ |   |  |
| Recruit, hire, and train a second GS-7 biological technician (RONS 97001).              |   | Χ            | Х |   |  |
| Recruit, hire, and train a GS-9 park ranger (law enforcement) (RONS 97009).             |   | Х            | Х |   |  |
| Recruit, hire, and train a GS-5 park ranger (environmental education)(RONS 99012).      |   | Х            | Х |   |  |
| Recruit, hire, and train a GS-3 recreation aid (visitor center) (No RONS).              |   | Х            | Х |   |  |
| Recruit, hire, and train a WG-9 equipment operator (RONS 00008).                        |   | Х            | Χ |   |  |
| Recruit, hire, and train a WG-9 equipment operator (RONS 99014).                        |   | Х            | Χ |   |  |
| Recruit, hire, and train a WG-8 maintenance worker (No RONS).                           |   | Х            | Х |   |  |
| Recruit, hire, and train a WG-8 diesel mechanic (No RONS).                              |   |              | Χ |   |  |
| Recruit, hire, and train a WG-8 maintenance worker (No RONS).                           |   |              | Χ |   |  |
| Recruit, hire, and train a GS-7 park ranger (volunteer coordinator) (RONS 01001).       |   |              | Х |   |  |
| Recruit, hire, and train a third GS-7 biological technician (RONS 00005).               |   |              | Χ |   |  |
| Recruit, hire, and train a second GS-9 park ranger (law enforcement) (RONS 03001).      |   |              | Х |   |  |
| Recruit, hire, and train a GS-7 GIS/IT specialist (RONS 00012).                         |   |              | Χ |   |  |
| Recruit, hire, and train a GS-7 refuge operations specialist (No RONS).                 |   |              | Х |   |  |

Table 34. Summary of projects proposed under each alternative (continued)

| Description of Projects  |   | Alternative |   |   |  |
|--|---|-------------|---|---|--|
| Description of Projects  |   |             | 3 | 4 |  |
| Budget Projects  |   |             |   |   |  |
| Process payroll, travel, purchasing, and contract documents.                 | X | Χ           | Χ | Χ |  |
| Prepare annual budget, revise RONS and MMS.                                  | X | Χ           | Χ | Χ |  |
| Apply for grants.  | X | Χ           | Χ | Χ |  |
| Equipment Projects   |   |             |   |   |  |
| Maintain vehicles and boats.   | Х | Х           | Χ | Χ |  |
| Maintain heavy equipment and hand tools.                                     | Х | Χ           | Χ | Χ |  |
| Maintain computers and software.   | Х | Χ           | Χ | Χ |  |
| Replace Grain Bin Blower (MMS 92103184)                                      | Х | Χ           | Χ | Χ |  |
| Replace Tracks on Three D6 Dozers (MMS99002)                                 | Х | Χ           | Χ | Х |  |
| Replace Volume Lift Pumps (MMS 99103205)                                     | Х | Χ           | Χ | Χ |  |
| Replace Front End Loader (MMS 99103192)                                      | Х | Χ           | Χ | Χ |  |
| Replace Grapple Bucket (MMS 99103187)  | Х | Χ           | Χ | Χ |  |
| Replace Creekside Lowboy Trailer (MMS 00103214)                              | Х | Χ           | Χ | Х |  |
| Replace Case IH-780 Offset Disk Harrow (MMS 00115271)                        | Х | Χ           | Χ | Χ |  |
| Replace Unimog Truck Tractor (MMS 01103222)                                  | Х | Χ           | Χ | Χ |  |
| Replace Drop Neck Trailer (MMS 01103223)                                     | Х | Χ           | Χ | Χ |  |
| Replace Three Slip on fire Fighting Pumper Units (MMS 01103225)              | Х | Χ           | Χ | Χ |  |
| Replace Boom Ax Mower (MMS 01103227)   | Х | Χ           | Χ | Χ |  |
| Rehabilitate Troop Carriers to Meet Fire Readiness Objectives (MMS 01103228) | Х | Χ           | Х | Х |  |
| Replace PL 5 Bombardier Fire Unit Track System (MMS 01103229)                | Х | Χ           | Χ | Χ |  |
| Replace Wajax Pacific Fire Pumper Unit (MMS 01103231)                        | Х | Χ           | Χ | Χ |  |
| Replace 1996 Dodge Ram Pickup (MMS 01114833)                                 | Х | Χ           | Χ | Χ |  |
| Replace 1995 Ford Supercab Pickup (MMS 01114836)                             | Х | Χ           | Χ | Χ |  |
| Replace 2000 Ford Ranger (MMS 01114839)                                      | Х | Χ           | Χ | Χ |  |
| Replace 1998 Dodge Pickup, Extended Cab (MMS 01114843)                       | Х | Χ           | Χ | Χ |  |
| Replace 1998 Dodge Service Truck (MMS 01114845)                              | Х | Χ           | Χ | Х |  |
| Replace 1998 Dodge Pickup (MMS 01114846)                                     | Х | Χ           | Χ | Χ |  |
| Replace 1996 Ford Bronco (MMS 01114873)                                      | Х | Х           | Χ | Χ |  |
| Replace 1992 Ford Truck (MMS 01114876)                                       | Х | Х           | Χ | Χ |  |
| Replace 1991 GM Service Truck (MMS 01114892)                                 | Х | Χ           | Χ | Χ |  |
| Replace 1998 Ford Dump Truck (MMS 01114894)                                  | X | Χ           | Χ | Χ |  |
| Replace 1995 Ford Pickup (MMS 01114901)                                      | X | Χ           | Χ | Χ |  |
| Replace Fire Truck (MMS 01114903)  | X | Х           | Χ | Χ |  |
| Replace 1993 Ford L9000 Truck Tractor (MMS 01114907)                         | X | Х           | Χ | Χ |  |
| Replace 1992 Ford Truck Tractor (MMS 01114910)                               | X | Х           | Χ | Χ |  |

| Description of Projects   |   |   | Alternative |   |  |  |
|---|---|---|-------------|---|--|--|
| Description of Frojects   | 1 | 2 | 3           | 4 |  |  |
| Equipment Projects  |   |   |             |   |  |  |
| Replace 1984 IHC F-2574 Truck Tractor (MMS 01114911)              | X | Χ | Χ           | Χ |  |  |
| Replace 1992 Ford F800 Truck Tractor (MMS 01114923)               | X | Χ | Χ           | Χ |  |  |
| Replace 1994 Bombardier Fire Fighting Vehicle (MMS 01114935)      | X | Χ | Χ           | Χ |  |  |
| Replace 1998 John Deere 410E Backhoe (MMS 01115260)               | X | Χ | Χ           | Χ |  |  |
| Replace 1983 FMC Dragline (MMS 01115262)                          | X | Χ | Х           | Χ |  |  |
| Replace D6C Dozer (MMS 01115254)                                  | X | Χ | Χ           | Χ |  |  |
| Replace 1998 John Deere Excavator (MMS 01115265)                  | X | Χ | Х           | Χ |  |  |
| Replace Terra Torch Flame Thrower (MMS 01115267)                  | X | Χ | Χ           | Χ |  |  |
| Replace Rome Offset Disk (MMS 01117361)                           | X | Χ | Χ           | Χ |  |  |
| Replace John Deere 455 Riding Lawn Mowers (1 of 2) (MMS 01117379) | X | Χ | Х           | Χ |  |  |
| Replace John Deere 455 Riding Lawn Mowers (2 of 2) (MMS 01117389) | X | Χ | Χ           | Χ |  |  |
| Replace 1987 Hester Fire Plow (MMS 01117397)                      | X | Χ | Χ           | Χ |  |  |
| Replace Mathis Fire Plow (MMS 01117405)                           | Х | Χ | Х           | Χ |  |  |
| Replace 1993 Hester 4000 Fire Plow (1 of 2) (MMS 01117412)        | Х | Χ | Χ           | Χ |  |  |
| Replace Caterpillar 12G Motor Grader (MMS 03125735)               | X | Χ | Χ           | Χ |  |  |
| Replace John Deere 772CH Motor Grader (MMS 03125743)              | Х | Х | Х           | Χ |  |  |
| Replace John Deere Flex Wing Mower (MMS 04134232)                 | Х | Х | Χ           | Χ |  |  |
| Replace 1994 Bombardier Fire Fighting Vehicle (MMS 04134013)      | X | Χ | Χ           | Χ |  |  |
| Replace Caterpillar D-5 Dozer (MMS 04134198)                      | X | Χ | Χ           | Χ |  |  |
| Replace D5 Dozer (MMS 04134200)                                   | X | Χ | Χ           | Χ |  |  |
| Replace D6D Dozer (MMS 04134201)                                  | Х | Х | Χ           | Χ |  |  |
| Replace D3G Dozer (MMS 04134207)                                  | X | Χ | Х           | Χ |  |  |
| Replace D6D Dozer (MMS 04134209)                                  | X | Χ | Χ           | Χ |  |  |
| Replace Forklift (MMS 04134216)                                   | X | Χ | Χ           | Χ |  |  |
| Replace Bush Whacker Flex Wing Mower (MMS 04134226)               | X | Χ | Χ           | Χ |  |  |
| Replace Toro Riding Mower (MMS 04134228)                          | X | Χ | Χ           | Χ |  |  |
| Replace Gregory Roanoke Bush Axe Mower (MMS 04134234)             | X | Χ | Χ           | Χ |  |  |
| Replace John Deere Lift Type, 3 point Hitch Mower (MMS 04134235)  | X | Χ | Χ           | Χ |  |  |
| Replace Hyster 2 Disk Plow (MMS 04134237)                         | Х | Χ | Χ           | Χ |  |  |
| Replace Hyster 4 Disk Fire Plow (MMS 04134239)                    | X | Χ | Х           | Χ |  |  |
| Replace Three Slip-On Fire Fighting Pumper Units (MMS 04134507)   | Х | Χ | Χ           | Χ |  |  |
| Replace Two Volume Lift (Gator) Pumps (MMS 04134506)              | Х | Х | Χ           | Χ |  |  |
| Replace Two Portable Fire Fighting Pumper Units (MMS 04134508)    | Х | Х | Х           | Χ |  |  |
| Replace Irrigation Pump (MMS 04134510)                            | Х | Х | Х           | Χ |  |  |
| Replace 500 Gal Slip-on Fire Fighting Pumper Unit (MMS 04134511)  | Х | Х | Χ           | Χ |  |  |
| Replace Ford Tractor with Boom Mower (MMS 04134523)               | Х | Х | Χ           | Χ |  |  |
| Replace 1997 Ford New Holland Tractor (MMS 04134525)              | Х | Х | Χ           | Х |  |  |
| Replace John Deere 7810 Tractor (MMS 04134528)                    | Х | Х | Χ           | Χ |  |  |
| Replace Two Portable Bridge Trailers (MMS 04134531)               | Х | Х | Χ           | Χ |  |  |
| Replace 2004 Ford New Holland Tractor (MMS 04134572)              | Х | Х | Χ           | Χ |  |  |

Table 34. Summary of projects proposed under each alternative (continued)

| Description of Brainste  | Alternative |   |   |   |
|--|-------------|---|---|---|
| Description of Projects  | 1           | 2 | 3 | 4 |
| Equipment Projects   |             |   |   |   |
| Replace Cargo Trailer (MMS 04134579)                             | Х           | Χ | Х | Χ |
| Replace Fontaine Lowboy Trailer (MMS 04134583)                   | Х           | Χ | Х | Χ |
| Replace Two Boaz Lowboy Trailers (MMS 04134584)                  | Х           | Χ | Х | Χ |
| Replace Salem Travel Trailer (MMS 04134621)                      | Х           | Χ | Х | Χ |
| Replace GMC 2-1/2 Ton Stake Dump Truck (MMS 04134624)            | Х           | Χ | Х | Χ |
| Replace 1978 GMC Dump Truck (MMS 04134628)                       | Х           | Χ | Х | Χ |
| Replace 1996 Jeep (MMS 04134631)                                 | Х           | Χ | Х | Χ |
| Replace 2002 Ford Pickup (MMS 04134632)                          | Х           | Χ | Х | Χ |
| Replace 2002 Ford Explorer (MMS 04134637)                        | Х           | Χ | Х | Χ |
| Replace 2002 Ford F150 Truck (MMS 04134651)                      | Х           | Χ | Х | Χ |
| Replace 1999 Dodge Ram (MMS 04134658)                            | Х           | Χ | Χ | Χ |
| Replace 2003 Sterling Truck Tractor (MMS 04134660)               | Х           | Х | Х | Χ |
| Replace 2004 Sterling Truck Tractor (MMS 04134661)               | Х           | Χ | Х | Χ |
| Replace 1995 US Military Full Track Troop Carrier (MMS 04134664) | Х           | Χ | Х | Χ |
| Replace 1995 US Military Full Track Troop Carrier (MMS 04134665) | Х           | Χ | Х | Χ |
| Replace 1992 Military Personnel Carrier (MMS 04134666)           | Х           | Χ | Х | Χ |
| Replace 1992 Weather Stations (MMS 04134669)                     | Х           | Х | Х | Χ |
| Replace Two 2002 Rockwell Travel Trailers (MMS 04134670)         | Х           | Х | Х | Χ |
| Replace Geo-Boy Brush Cutter (MMS 04134672)                      | Х           | Х | Х | Χ |
| Replace 2004 GM Silverado Truck (MMS 04134673)                   | Х           | Х | Х | Χ |
| Replace Chevy Express Passenger Van (MMS 04134679)               | Х           | Х | Х | Χ |
| Replace 18' Sea Ox Boat (MMS 04134682)                           | Х           | Х | Х | Χ |
| Replace Two Trailer Mounted Air Compressors (MMS 04134685)       | Х           | Х | Х | Χ |
| Replace Canon Image Runner Copier (MMS 04134686)                 | Х           | Х | Х | Χ |
| Replace Dyna Packer (MMS 04134689)                               | X           | Χ | Χ | Χ |
| Replace Transplanter (MMS 04134691)                              | Χ           | Χ | Х | Χ |
| Replace Refuge 40x60 Tent (MMS 05138007)                         | Χ           | Χ | Х | Χ |
| Replace 2004 Dressta Dozer (MMS 05138009)                        | Χ           | Χ | Х | Χ |
| Replace 2005 Chevy Hybrid Truck (MMS 05138010)                   | Χ           | Χ | Х | Χ |
| Replace 2005 Ford Type 6 Wildland Fire Engine                    | Χ           | Χ | Х | Χ |
| Maintain roads   | Χ           | Χ | Х | Χ |
| Maintain parking lots and trails                                 | Χ           | Χ | Х | Χ |
| Maintain buildings   | Х           | Χ | Χ | Χ |
| Maintain visitor facilities                                      | Х           | Χ | Χ | Χ |
| Rehabilitate Office and Residence Interiors (MMS 93103203)       | Х           | Χ | Χ | Χ |
| Rehabilitate Boardwalk and Classroom (MMS 98103198)              | Х           | Χ | Χ | Χ |
| Repair Bulkhead Material (MMS 98103193)                          | Х           | Χ | Χ | Χ |
| Rehabilitate Flooring in Pole Shed and Shop (MMS 99103202)       | X           | Χ | Χ | Χ |

| Description of Projects  |   |   |   | ⁄e |
|--|---|---|---|----|
|  | 1 | 2 | 3 | 4  |
| Facility Projects  |   |   | ı |    |
| Construct Storage Building and Water Facility for the Equipment Wash Rack (MMS 99123340) | Х | X | Х | Х  |
| Rehabilitate Parking Areas (MMS 99103210)  | Χ | Χ | Χ | Χ  |
| Rehabilitate Ditches (MMS 99103201)  | Χ | Χ | Χ | Χ  |
| Replace Water Control Structures (MMS 99103195)  | Χ | Χ | Χ | Χ  |
| Repair Road to the Observation Tower (FHA Route 118)(MMS 00103211)                       | Χ | Χ | Χ | Χ  |
| Construct Red Wolf Education Center (MMS 00123336)                                       | Χ | Χ | Χ | Χ  |
| Replace Culverts and Risers (MMS 00103216)   | Χ | Χ | Χ | Χ  |
| Construct Interpretive Signs for Boardwalk and Outdoor Classroom (MMS 00103214)          | Х | Χ | Х | Х  |
| Replace S.R. Boardwalk Signs and Repair Pungo Kiosk (MMS 01103219)                       | Χ | Χ | Χ | Χ  |
| Rehabilitate Fire Control Shop (MMS 01103230)  | Χ | Χ | Χ | Χ  |
| Replace Office—Field Station (MMS 02124937)  | Χ | Χ | Χ | Χ  |
| Construct, Plan, and Design Maintenance Facility (MMS 03124956)                          | Χ | Χ | Χ | Χ  |
| Repair Northern Road, Public Use Road, FHWA Route 127 (5.48 miles) (MMS 03125602)        | Х | Χ | Х | Х  |
| Repair Nodwell Road, Public Use Road, FHWA Route 126 (2.22 miles) (MMS 03125604)         | Х | Χ | Х | Х  |
| Repair Middle Road, FHWA Route 124 (4.58 miles) (MMS 03125609)                           | Χ | Χ | Χ | Χ  |
| Repair Western Road, FHWA Route 122 (6.12 miles) (MMS 03125614)                          | Χ | Χ | Χ | Χ  |
| Repair Evans Road, Public Use Road, FHWA Route 113 (1.27 miles) (MMS 03125618)           | Х | Χ | Х | Х  |
| Repair Seagoing Road, Public Use Road, FHWA Route 123 (6.43 miles) (MMS 03125612)        | Х | Χ | Х | X  |
| Repair Harvester Road, Public Use Road, FHWA Route 114 (5.97 miles) (MMS 03125617)       | Х | Χ | Х | Х  |
| Repair DeHoog Road, Public Use Road, FHWA Route 112 (7.66 miles) (MMS 03125611)          | Х | Х | Х | Х  |
| Repair Smith Wick Road, Public Use Road, FHWA Route 129 (2.75 miles) (MMS 03125613)      | Х | Х | Х | Х  |
| Repair Clayton Road, Public Use Road, FHWA Route 120 (3.07 miles) (MMS 03125616)         | Х | Х | Х | Х  |
| Repair Coulbourn Road, Public Use Road, FHWA Route 121 (2.00 miles) (MMS 03125619)       | Х | Х | Х | Х  |
| Repair County Line Road, Public Use Road, FHWA Route 110 (1.00 mile) (MMS 03125623)      | Х | Х | Х | Х  |
| Repair Boerma Road, Public Use Road, FHWA Route 109 (6.09 miles) (MMS 03125626)          | Х | Χ | Χ | Х  |
| Repair F2 Road, Public Use Road, FHWA Route 106 (2.34 miles) (MMS 03126065)              | Χ | Χ | Χ | Х  |
| Repair Phelps Road, Public Use Road, FHWA Route 125 (1.22 miles) (MMS 03126067)          | Х | X | Χ | Х  |
| Repair Dike on Chinquipin Road North of Northern Road (MMS 03130539)                     | Χ | Χ | Χ | Х  |

| Description of Projects   |   |   | Alternative |   |  |
|---|---|---|-------------|---|--|
|   | 1 | 2 | 3           | 4 |  |
| Facility Projects   |   |   |             |   |  |
| Repair Pungo Lake Banding Site. Repairs include Replace Bulkhead Material. (MMS 04134890) | X | Χ | X           | Х |  |
| Repair Evans Pond Dike (MMS 04134891)   | Χ | Χ | Χ           | Х |  |
| Repair Property Line Road, FHWA 103 (MMS 04134971)  | X | Х | Х           | Χ |  |
| Repair West Lake Drive, Public Use Road, FHWA Route 104 (MMS 04134978)                    | X | Х | X           | X |  |
| Repair South Lake Drive, Public Use Road, FHWA Route 105 (MMS 04134985)                   | Х | Х | Х           | Х |  |
| Repair Allen Road, Public Use Road, FHWA Route 108 (MMS 04134988)                         | Х | Х | Χ           | Χ |  |
| Repair Fields Road, Public Use Road, FHWA Route 115 (MMS 04134991)                        | Х | Χ | Х           | Х |  |
| Repair Van Staalduinen Road, Public Use Road, FHWA Route 117 (MMS 04134994)               | X | Х | X           | X |  |
| Repair South Pungo Road, Public Use Road, FHWA Route 116 (MMS 04135001)                   | Х | Х | Х           | Х |  |
| Repair Hyde Park Road, Public Use Road, FHWA Route 119 (MMS 04135005)                     | Х | Х | Х           | Х |  |
| Repair Respess Road, Public Use Road, FHWA Route 102 (MMS 04135006)                       | Х | Х | Х           | Х |  |
| Repair D-Canal Road, Public Use Road, FHWA Route 101 (MMS 04135008)                       | Х | Х | Х           | Х |  |
| Repair Paved Parking Lot at HQ/VC (MMS 04136147)  | Х | Χ | Χ           | Χ |  |
| Repair Gravel Parking Lot East of Ludington Drive (MMS 04136160)                          | Х | Х | Χ           | Χ |  |
| Repair HQ/VC Overflow Parking Area No. 2 (MMS 04136165)                                   | Χ | Χ | Х           | Χ |  |
| Repair Field Station Parking Area #2 (MMS 04136173)                                       | Х | Χ | Х           | Χ |  |
| Repair Field Station Parking Area and Drive (MMS 04136215)                                | Х | Χ | Х           | Χ |  |
| Repair Pungo Observation Deck Parking Area (MMS 04136218)                                 | Х | Χ | Х           | Χ |  |
| Repair North Lake Drive Parking Area (south side of Respess) (MMS 04136221)               | Х | Χ | Χ           | Χ |  |
| Repair North Lake Parking Area (North Side of Respess Road) (MMS 04136226)                | Х | Χ | Χ           | Χ |  |
| Repair North Lake Drive Parking Area (West Side of Road) (MMS 04136227)                   | Х | Χ | Χ           | Х |  |
| Repair Parking Area at D Canal & North Pungo (MMS 04136242)                               | X | Х | Χ           | Χ |  |
| FY04 Storm Damage – Repair Trux Road (MMS 05137233)                                       | X | Χ | Χ           | Х |  |
| FY04 Storm Damage – Repair Smartweed Impoundment Dike (MMS 05137251)                      | X | Х | Х           | Х |  |
| FY04 Storm Damage – Repair Hurricane Related Damage to Northwest Fork Road (MMS 05137309) | Х | Х | Х           | Х |  |
| Repair Fire Control Building (MMS 05138031)   | X | X | Χ           | Χ |  |
| Clean Out of Hyde Park Canal (MMS 05138032)   |   |   |             | Χ |  |
| Clean Out of Hyde Park Canal (MMS 05138033)   | Χ | Χ | Χ           | Χ |  |
| Replace Water Control Structure – Pungo Lake Outfall (MMS 05138034                        | Χ | Χ | Х           | Х |  |
| Clean Out of Farm Field Ditches (MMS 05138042)  | Χ | Χ | Χ           | Χ |  |
| Clean Out of Farm Field Ditches (MMS 05138043)  | Χ | Χ | Х           | Χ |  |
| Repost 80 Miles of Refuge Boundary Line (MMS 05138044)                                    | Х | Χ | Χ           | Х |  |
| Rehabilitate Parking Lot #2 at Office and Visitor Center (MMS 05138045)                   | X | X | X           | Χ |  |

| able 34. Summary of projects proposed under each alternative (continued)  |   |   | Alternative |   |  |  |
|---|---|---|-------------|---|--|--|
| Description of Projects   | 1 | 2 | 3           | 4 |  |  |
| Facility Projects   |   |   |             |   |  |  |
| Clean Silt Out of Allen Canal (MMS 05138046)                              | Χ | Χ | Χ           | Х |  |  |
| Clean Silt Out of Clayton Canal (MMS 05138047)                            | Χ | Χ | Χ           | Х |  |  |
| Replace Water Control Structure on North Lake and (MMS 05138048)          | Χ | Χ | Χ           | Х |  |  |
| Repair South Lake Drive Public Use Road FHWA Rt (MMS 05138049)            | Χ | Χ | Χ           | Х |  |  |
| Remove Vegetation from Shore Drive Fire Break (MMS 05138050)              | Χ | Χ | Χ           | Х |  |  |
| Remove Vegetation from Evans Road Fire Break (MMS 05138051)               | Χ | Χ | Χ           | Χ |  |  |
| Repair Fire Control Building (MMS 05138053)                               | Χ | Χ | Χ           | Х |  |  |
| Clean Out of Hyde Park Canal (MMS 05138054)                               | Χ | Χ | Χ           | Χ |  |  |
| Replace Water Control Structure – Pungo Lake Outfall (MMS 05138055)       | Χ | Χ | Χ           | Х |  |  |
| Clean Out of Farm Field Ditches (MMS 05138056)                            | Χ | Χ | Χ           | Х |  |  |
| Clean Out County Line Canal (MMS 05138155)                                | Χ | Χ | Χ           | Χ |  |  |
| Clean Out of Farm Field Ditches (MMS 05138158)                            | Χ | Χ | Χ           | Χ |  |  |
| Clean Out Boerma Canal (MMS 05138159)                                     | Χ | Χ | Χ           | Х |  |  |
| Clean Out of Farm Field Ditches (MMS 05138160)                            | Χ | Χ | Χ           | Х |  |  |
| Clean Out Dehoog Canal (MMS 05138161)                                     | Χ | Χ | Χ           | Х |  |  |
| Clean Out of Farm Field Ditches (MMS 05138162)                            | Χ | Χ | Χ           | Х |  |  |
| Clean Out of Farm Field Ditches (MMS 05138163)                            | Χ | Χ | Χ           | Х |  |  |
| Clean Out of Farm Field Ditches (MMS 05138164)                            | Χ | Χ | Χ           | Х |  |  |
| Replace Water Control Structure (MMS 05138165)                            | Χ | Χ | Χ           | Х |  |  |
| Clean Out of Farm Field Ditches (MMS 05138166)                            | Χ | Χ | Χ           | Х |  |  |
| Clean Out of Farm Field Ditches (MMS 05138168)                            | Χ | Χ | Χ           | Х |  |  |
| Clean Out of Farm Field Ditches (MMS 05138170)                            | Χ | Χ | Χ           | Х |  |  |
| Clean Out of Farm Field Ditches (MMS 05138174)                            | Χ | Χ | Χ           | Х |  |  |
| Clean Out of Farm Field Ditches (MMS 05138176)                            | Χ | Χ | Χ           | Х |  |  |
| Replace Water Control Structure (MMS 05138178)                            | Χ | Χ | Χ           | Х |  |  |
| Replace Water Control Structure on North Boundary (MMS 05138180)          | Χ | Χ | Χ           | Х |  |  |
| Replace Water Control Structure on North Lake Road (MMS 05138181)         | Χ | Χ | Χ           | Х |  |  |
| Construct Maintenance Facility Columbia (MMS 97110627)                    |   | Χ | Χ           |   |  |  |
| Construct Addition to WB Jones, Sr. Center for the Sounds (MMS 03124975)  |   | Χ | Χ           |   |  |  |
| Convert the Allen Road Fire Tower to a Public Use Observation Tower (MMS  |   | Χ | Χ           |   |  |  |
| 03125915)   |   |   |             |   |  |  |
| Construct a Wildlife Photography Blind.                                   |   | Χ | Χ           |   |  |  |
| Construct a Wildlife Observation Platform on the North Side of Pungo Lake |   | Χ | Χ           |   |  |  |
| Construct a Wildlife Observation Platform on Northern Road                |   | Χ | Χ           |   |  |  |
| Construct an Interpretive Boardwalk on Northern Road                      |   | Χ | Χ           |   |  |  |
| Construct 2 Workamper Pads at the Field Station.                          |   | Χ | Χ           |   |  |  |
| Construct 2 Workamper Pads in Columbia, Two Pads at the Pungo Shop, and   |   |   | Χ           |   |  |  |
| Two Additional Pads at the Field Station.                                 |   |   |             |   |  |  |

#### PROPOSED ACTION

The planning team selected management Alternative 2 (Moderate Increase) as the proposed alternative for managing Pocosin Lakes National Wildlife Refuge over the next 15 years. Alternative 2 has the potential to meet the wildlife and habitat management, public use, and resource protection goals of the refuge. Alternative 2 does propose to more than double the size of the staff, and increase the number of visitors for various public uses from 100 to 150 percent.

Implementing the proposed alternative would result in better habitat management and increased public use opportunities, while meeting the refuge's primary purpose of protecting habitat for migratory birds. Specific results would include increased songbird and wood duck use and production; enhanced habitat and increased protection for other forest interior-dependent wildlife; enhanced resident wildlife populations; optimum wetland condition within a managed flow situation; and greater opportunities for a variety of compatible wildlife-dependent recreational and environmental education activities.

An overriding concern reflected in the Draft CCP/EA is that wildlife conservation is the first priority in refuge management. The Service allows public uses if they are compatible and appropriate with wildlife and habitat conservation. It emphasizes wildlife-dependent public uses (e.g., hunting, fishing, wildlife observation, wildlife photography, and environmental education and interpretation).

#### **COMPATIBLE SECONDARY USES**

The National Wildlife Refuge System Administration Act of 1966, as amended by the National Wildlife Refuge System Improvement Act of 1997, states that national wildlife refuges must be protected from incompatible or harmful human activities to ensure that Americans can enjoy Refuge System lands and waters. Before activities or uses are allowed on a national wildlife refuge, the uses must be found to be compatible. A compatible use "...will not materially interfere with or detract from the fulfillment of the mission of the refuge system or the purposes of the refuge." In addition, "wildlife-dependent recreational uses may be authorized on a refuge when they are compatible and not inconsistent with public safety."

An interim compatibility determination is a document that assesses the compatibility of an activity during the period of time the Service first acquires a parcel of land to the time a formal, long-term management plan for that parcel is prepared and adopted. The Service has completed an interim compatibility determination for the six priority general public uses of the system, as listed in the National Wildlife Refuge System Improvement Act of 1997. These uses are hunting, fishing, wildlife observation, wildlife photography, and environmental education and interpretation.

#### **OTHER MANAGEMENT**

The Service would manage all activities that could affect natural resources, including subsurface mineral reservations, utility lines and easements, soil, water, air, and historical and archaeological resources. The Service has a legal responsibility to consider the effects of its actions on cultural resources. Under all alternatives, the Service would manage these resources in accordance with public law and agency policy. Individual projects would require additional consultation with the Advisory Council on Historic Preservation and the State of North Carolina's Historic Preservation Office. The Service would require additional consultation, surveys, and clearance where it develops projects on the refuge or when activities would affect properties that are listed or eligible for listing in the National Register of Historic Places.

### IV. ENVIRONMENTAL CONSEQUENCES

#### **OVERVIEW**

This section analyzes and discusses the potential environmental effects or consequences that the implementation of each of the four management alternatives described in Section III of this environmental assessment would cause. The planning team selected the following impact topics for analysis: effects on the biological environment, effects on the physical environment, effects on the social environment, and effects on the economic environment. They chose these topics based on the important issues and concerns raised at the public scoping meetings and the planning team meetings. Each alternative portrays the expected outcomes for fish and wildlife species through 2020, varying as to the intensity of management. Table 35 outlines a comparison of the effects of Alternatives 2, 3, and 4 to the existing condition (Alternative 1).

#### COMPARISON OF EFFECTS AMONG MANAGEMENT ALTERNATIVES

The refuge's current management actions described in Alternative 1, such as its water management, prescribed burning, farming with cooperative farmers, and hunting program would have minimal to no effects on the biological or socioeconomic environment. The proposed management actions described in Alternative 2, such as monitoring a wider range of wildlife species and habitats; managing pocosins; developing additional programs for wildlife observation, wildlife photography, and environmental education and interpretation would have positive effects on the biological environment and society. The proposed management actions described in Alternative 3, such as monitoring even more wildlife species and habitats than those proposed in Alternative 2, managing all habitats and implementing a habitat management plan, and developing enhanced environmental education and wildlife observation programs, would have positive effects on the biological environment and society. The proposed decreased management described in Alternative 4, such as reducing monitoring to waterfowl and moist-soil vegetation; restricting access to the refuge; decreasing opportunities for hunting, fishing, wildlife observation, wildlife photography, and environmental education and interpretation would decrease the positive effects on the biological environment and society. Implementation of Alternatives 2 and 3 would produce economic opportunities from the salaries of the new staff, refuge expenditures in the local economy, and refuge visitors participating in outdoor recreation and environmental education opportunities. Implementation of Alternative 4 would reduce economic opportunities.

#### **BIOLOGICAL ENVIRONMENT**

Each alternative would protect existing habitat important to migratory birds, mammals, reptiles, amphibians, fish, and invertebrates. Alternative 2 would provide data on more species on the refuge and management of the pocosins. Alternative 3 would provide data on all species on the refuge and management of all habitats on the refuge. Alternative 4 would only provide data on waterfowl populations and moist-soil vegetation and only manage moist-soil areas.

Table 35. A comparison of the effects of Alternatives 2, 3, and 4 to Alternative 1

| Area of Concern                                | Alternative 2                 | Alternative 3                          | Alternative 4   |  |  |  |  |
|--|-------------------------------|--|-----------------|--|--|--|--|
| Effect on Biological Environment               |                               |  |                 |  |  |  |  |
|  | Fish and Wildlife Populations |  |                 |  |  |  |  |
| Fish Population                                | Slight Increase               | Moderate Increase                      | No Difference   |  |  |  |  |
| Invertebrate Population                        | Slight Increase               | Moderate Increase                      | No Difference   |  |  |  |  |
| Land Bird Population                           | Slight Increase               | Moderate Increase                      | No Difference   |  |  |  |  |
| Mammal Population                              | Slight Increase               | Moderate Increase                      | No Difference   |  |  |  |  |
| Pest Animal Populations                        | Slight Decrease               | Moderate Decrease                      | Slight Increase |  |  |  |  |
| Reptile and Amphibian Population               | Slight Increase               | Moderate Increase                      | No Difference   |  |  |  |  |
| Shorebird Population                           | Slight Increase               | Moderate Increase                      | No Difference   |  |  |  |  |
| Wading Bird Population                         | Slight Increase               | Moderate Increase                      | No Difference   |  |  |  |  |
| Waterfowl Population                           | Slight Increase               | Moderate Increase                      | Slight Decrease |  |  |  |  |
| Wildlife Disease                               | No Difference                 | No Difference                          | No Difference   |  |  |  |  |
|  | Wildlife H                    | labitat                                |                 |  |  |  |  |
| High Pocosin Condition                         | Slight Improvement            | Slight Improvement                     | No Difference   |  |  |  |  |
| Low Pocosin Condition                          | Slight Improvement            | Slight Improvement                     | No Difference   |  |  |  |  |
| Cypress-Gum Swamp Condition                    | No Difference                 | Slight Improvement                     | No Difference   |  |  |  |  |
| Bottomland Hardwood Forest Condition           | No Difference                 | Slight Improvement                     | No Difference   |  |  |  |  |
| Peatland Atlantic White Cedar Forest Condition | No Difference                 | Slight Improvement                     | No Difference   |  |  |  |  |
| Natural Lake Shoreline Condition               | No Difference                 | No Difference                          | No Difference   |  |  |  |  |
| Significant Natural<br>Heritage Area Condition | No Difference                 | No Difference                          | No Difference   |  |  |  |  |
| Pest Plant Population                          | Slight decrease               | Moderate Decrease                      | Slight Increase |  |  |  |  |
| Cropland Condition                             | No Difference                 | No Difference                          | No Difference   |  |  |  |  |
| Moist-soil Unit Condition                      | Slight Improvement            | Moderate<br>Improvement                | Slight Decline  |  |  |  |  |
|  | Resource P                    | rotection                              |                 |  |  |  |  |
| Wilderness Study Areas                         | No Difference                 | Recommend<br>Wilderness<br>designation | No Difference   |  |  |  |  |

Table 35. A comparison of the effects of Alternatives 2, 3, and 4 to Alternative 1

| Area of Concern                | Alternative 2      | Alternative 3           | Alternative 4    |  |  |  |  |
|--------------------------------|--------------------|-------------------------|------------------|--|--|--|--|
| Effect on Social Environment:  |                    |                         |                  |  |  |  |  |
|                                | Public             | Use                     |                  |  |  |  |  |
| Hunting                        | Slight Improvement | Moderate<br>Improvement | Moderate Decline |  |  |  |  |
| Fishing                        | Slight Improvement | Moderate<br>Improvement | Slight Decline   |  |  |  |  |
| Environmental Education        | Slight Improvement | Moderate<br>Improvement | Moderate Decline |  |  |  |  |
| Interpretation                 | Slight Improvement | Moderate<br>Improvement | Moderate Decline |  |  |  |  |
| Wildlife Observation           | Slight Improvement | Moderate<br>Improvement | Moderate Decline |  |  |  |  |
| Wildlife Photography           | Slight Improvement | Moderate<br>Improvement | Moderate Decline |  |  |  |  |
| Effect on Physical Enviro      | onment             |                         |                  |  |  |  |  |
| Air Quality                    | No Difference      | No Difference           | No Difference    |  |  |  |  |
| Water Quality                  | No Difference      | No Difference           | No Difference    |  |  |  |  |
| Soil Compaction                | No Difference      | No Difference           | No Difference    |  |  |  |  |
| Effect on Economic Environment |                    |                         |                  |  |  |  |  |
| Local Expenditures             | Slight Increase    | Moderate Increase       | Slight Decrease  |  |  |  |  |
| Local Property Taxes           | No Difference      | No Difference           | No Difference    |  |  |  |  |

The increased public use provided in Alternatives 2 and 3 may affect the refuge's wildlife populations due to disturbance and habitat trampling. However, nesting and foraging habitat for waterfowl and songbirds would improve under Alternatives 2 and 3 because of the improved habitat management. The decreased public use in Alternative 4 may affect wildlife less due to disturbance and trampling, but habitats would not be managed as intensively. Populations of all wildlife species remain the same under Alternative 4, would increase slightly under Alternative 2, and increase moderately under Alternative 3.

Each alternative would protect sites important to migrating waterfowl, shorebirds, wading birds, and land birds. Alternatives 2 and 3 have the potential to provide greater management capabilities and larger areas of habitat protection.

The deer population on the refuge is currently at a healthy carrying capacity. Under Alternatives 2 and 3, habitat management actions could increase the deer population. The refuge's natural habitats and croplands and adjacent croplands provide rich sources of forage for deer. Under Alternatives 1, 2, and 3, the staff would monitor deer populations and use hunting to manage their populations in order to provide a compatible recreational activity and prevent habitat damage. Under Alternative 4, there would be no monitoring, but the staff would still use hunting to manage populations. Hunting would also ensure the health of the deer herd and minimize the effects to other wildlife species and habitat.

The bear population on the refuge is at a very high level and bears interfere with management and public use activities. Bear management options will be based on the population estimates from the completed Black Bear Study conducted by Virginia Tech.

The staff would develop an integrated pest management plan under Alternatives 2 and 3. Whenever possible, all alternatives would use techniques other than pesticides to control these species. However, the staff would use some quantity of approved pesticides on an as needed basis.

All alternatives would provide additional protection of wetlands beyond the protection afforded by existing wetland regulations. They would also protect landscape characteristics, such as habitat connectivity, and would provide sufficient proprietary interest in properties to restore habitats for wildlife.

Under all public use alternatives, the plan would concentrate the level of recreation use and ground-based disturbance from pedestrians on boardwalks, trails, and the refuge's office and maintenance areas. Despite this and dispersed activities, including hunting, public use could still have a negative effect on nesting bird populations.

#### PHYSICAL ENVIRONMENT

One of the most critical issues on the refuge is the water quality in the streams, bays, and sounds surrounding it. The water in the sounds and bays has changed over the years from brackish to almost fresh in nature as natural inlets closed and tidal influences decreased. Non-point pollution has decreased water quality over the years. Submerged aquatic vegetation, which provides food for fish and diving ducks, has also decreased. The submerged aquatic vegetation has been a factor in making the counties of Tyrrell, Hyde, and Washington outstanding waterfowl and fish production areas.

None of the alternatives in this plan affect the water quality from sources off the refuge. All the alternatives mandate the management of the refuge to minimize water pollution.

All alternatives would positively affect soil formation processes on lands the refuge acquires by maintaining perennial natural vegetation on most of the refuge's area. Some disturbances to surface soils and topography would occur at those locations selected for administrative and public use facilities, maintenance operations, and habitat management.

All alternatives would positively affect the water quality in individual streams and wetlands due to a relatively low level of soil disturbance and fertilizer and pesticide application. Other positive effects would result from the protection of groundwater recharge areas, runoff prevention, sediment retention, and minimizing non-point source pollution.

Each alternative would protect the aesthetic characteristics associated with natural habitats. The staff would carry out habitat management activities designed to improve forest composition and structure in such a way to minimize any short- term aesthetic effects.

#### SOCIAL ENVIRONMENT

Alternative 1 concentrates on providing recreation opportunities for hunting. The North Carolina Wildlife Resources Commission sets statewide seasons and bag limits. The refuge permits hunting on the refuge when staff is available to administer the hunt and provide law enforcement. The refuge allows the other priority public uses (fishing, wildlife observation, wildlife photography, and environmental education and interpretation), but provides limited programs to support them. The staff conducts environmental education as requested and participates in major local outreach events.

Under Alternatives 2 and 3, hunting, fishing, wildlife observation, wildlife photography, and environmental education and interpretation opportunities would increase. Alternatives 2 and 3 would also stimulate eco-tourism and potentially increase tourism expenditures in the surrounding local communities. Alternative 3 would provide substantially more public use opportunities.

Alternative 4 would provide fewer recreation and education opportunities as roads are kept closed, facilities are not staffed, and programs are not offered.

Alternatives 2 and 3 would allow public access by vehicle, foot, or bicycle to facilitate compatible wildlife-dependent recreation. The Service would close some areas, such as waterfowl resting and feeding areas, seasonally, to all public entry to minimize disturbance to wintering waterfowl. Visitor access would increase under Alternatives 2 and 3, as the roads would be improved. The refuge staff would develop two interpretive trails, an auto tour route, and a photo blind, and offer more educational programs and tours. Alternative 3 would provide slightly more facilities and programs than Alternative 2.

Alternative 4 would keep most refuge roads closed to vehicular traffic although they would be open to foot and bicycle traffic. Refuge facilities would be open only when volunteers are available to staff them.

Visitor use management on refuges concentrates on the experience, not the number of people coming into a refuge. The type and intensity of visitor activities would vary from one habitat to another, depending on its size, habitat type(s), and wildlife uses. Because much of the land in the area is currently in private ownership, the general public realizes only minimal access privileges on that land. As the Service acquires more land and places it in the public trust, more opportunities for public access would become available.

#### **ECONOMIC ENVIRONMENT**

The wildlife-dependent recreational activities described under Alternatives 2 and 3 (i.e., expanded opportunities for hunting, fishing, wildlife observation, wildlife photography, and environmental education and interpretation) would increase visitation to the refuge and generate greater purchases of local goods and services in the economy of the surrounding communities. The activities described in Alternative 4 would decrease visitation and generate fewer purchases. An estimated 250,000 refuge visits were reported in 2000.

Under Alternatives 2 and 3, refuge visitation to support priority public uses would generally build over time as visitor service programs and facilities are developed and operational funds are provided. Initially, much of the public use on the refuge is expected to come from local, county, and State residents, and tourists visiting the area for another purpose. An increase in the number of spring and fall tourists is predicted for hiking and wildlife observation and photography. Programs developed for school children would bring the children to the refuge or knowledge of the refuge wildlife and habitats to area schools. The number of visitors would depend on the season and would probably increase as more public use programs are provided. Under Alternative 4, visitation would decline as roads are kept closed, facilities are not staffed, and programs are not offered.

Many of the wildlife-dependent recreational activities offered have yet to be discovered by local citizens. As a generator of economic benefits, each alternative identifies hunting and wildlife observation as important tourist attractions. Under Alternatives 2 and 3, development of wildlife-dependent recreation programs and facilities and improved publicity would lead to greater economic benefit from increased tourism. Alternative 2 provides programming for 500,000 visitors; Alternative 3

provides programming for 750,000 visitors. Alternative 4 provides programming for 83,000 visitors and would decrease the economic benefit from tourism.

The current 250,000 visitors spend an estimated \$25,000,000 on the area economy assuming an expenditure of \$100 per visitor day (Vogelsang 2001). The 500,000 visitors in Alternative 2 represent an additional \$25,000,000; the 750,000 visitors in Alternative 3 represent an additional \$50,000,000. The decrease to 83,000 visitors in Alternative 4 represents a decrease of \$16,700,000.

Because the Service is a Federal agency, it is not subject to State and local taxes. Under the Refuge Revenue Sharing Act, the Fish and Wildlife Service would make annual payments to the counties to offset the loss of property tax revenues. These annual refuge revenue-sharing payments for owned and acquired lands are computed on whichever of the following formulas is greatest: (1) three-fourths of 1 percent of the fair market value of the lands acquired in fee title; (2) 25 percent of the net refuge receipts collected; or (3) 75 cents per acre of the lands acquired in fee title within the counties. The Refuge Revenue Sharing Act also requires that Service lands be appraised every five years to ensure that payments to local governments remain equitable.

In 2002, Tyrrell County received a revenue-sharing payment of \$22,520 for 57,709 acres with an appraised value of \$6,193,340 at Pocosin Lakes National Wildlife Refuge. Hyde County received a revenue-sharing payment of \$16,466 for 34,271 acres with an appraised value of \$4,628,330 at Pocosin Lakes National Wildlife Refuge. Washington County received a revenue-sharing payment of \$9,202 for 18,089 acres with an appraised value of \$2,530,830 at Pocosin Lakes National Wildlife Refuge. This was only 48 percent of the amount due to the county under the Revenue Sharing Act. Congress did not appropriate sufficient funding to pay the full amount. If fully funded, revenue sharing would have paid \$46,450 to Tyrrell County, \$33,962 to Hyde County, and \$18,961 to Washington County.

The State of North Carolina recommends that counties tax undeveloped land based on the present use of the land. The State publishes a use-value manual based on the area of the State (Major Land Resource Area or MLRA) and the soil series of the land. Pocosin Lakes National Wildlife Refuge is in the Tidewater area (MLRA 153B).

In Tyrrell County, the refuge has 3,667 acres of Class I soils in natural vegetation, 7 acres of Class II soils in natural vegetation, 2 acres of Class III soils in natural vegetation, and 54,033 acres of Class V soils in natural vegetation (Table 36). The Tyrrell County tax rate is \$1.00 per \$100 of assessed value. The county would have taxed \$4,857,720 of assessed value \$48,577 if the 57,709 acres (\$.84 per acre) of land were privately owned. The revenue-sharing payment was \$22,520.

In Hyde County, the refuge has 554 acres of Class I soils in natural vegetation, 33 acres of Class III soils in natural vegetation, 27,457 acres of Class V soils in natural vegetation, 347 acres of Class VI soils in natural vegetation, 783 acres of Class I soils in cropland, 418 acres of Class II soils in cropland, and 40 acres of Class IV soils in cropland (Table 36). The Hyde County tax rate is \$.95 per \$100 of assessed value. The county would have taxed \$3,312,185 of assessed value \$31,466 if the 34,271 acres (\$.92 per acre) of land were privately owned. The revenue-sharing payment was \$16,466.

In Washington County, the refuge has 948 acres of Class I soils in natural vegetation, 5 acres of Class III soils in natural vegetation, 14,779 acres of Class V soils in natural vegetation (Table 36). The Washington tax rate is \$1.02 per \$100 of assessed value. The county would have taxed \$1,304,435 of assessed value \$13,305 if the 18,809 acres (\$.71 per acre) of land were privately owned. The revenue-sharing payment was \$9,202.

 Table 36. North Carolina present use value calculation.

| Tyrrell County |         |              |            |             |  |  |
|----------------|---------|--------------|------------|-------------|--|--|
| Soil           | Acreage | Class        | Value/Acre | Total Value |  |  |
| Belhaven       | 6,558   | V (Forest)   | \$60       | \$3,241,980 |  |  |
| Dorovan        | 3,197   |              |            |             |  |  |
| Ponzer         | 812     |              |            |             |  |  |
| Pungo          | 43,467  |              |            |             |  |  |
| Chowan         | 2       | III (Forest) | \$115      | \$230       |  |  |
| Conetoe        | 7       | II (Forest)  | \$290      | \$2,030     |  |  |
| Altavista      | 59      | I (Forest)   | \$440      | \$1,613,480 |  |  |
| Arapahoe       | 33      |              |            |             |  |  |
| Argent         | 41      |              |            |             |  |  |
| Augusta        | 55      |              |            |             |  |  |
| Cape Fear      | 529     |              |            |             |  |  |
| Hyde           | 1,293   |              |            |             |  |  |
| Perquimens     | 137     |              |            |             |  |  |
| Portsmouth     | 254     |              |            |             |  |  |
| Roper          | 142     |              |            |             |  |  |
| State          | 2       |              |            |             |  |  |
| Tomotley       | 238     |              |            |             |  |  |
| Wasda          | 321     |              |            |             |  |  |
| Weeksville     | 564     |              |            |             |  |  |
| Total          | 57,709  |              |            | \$4,857,720 |  |  |

Table 36. North Carolina present use value calculation (continued)

| Washington County |         |              |            |             |  |  |
|-------------------|---------|--------------|------------|-------------|--|--|
| Soil              | Acreage | Class        | Value/Acre | Total Value |  |  |
| Belhaven          | 1,937   | V (Forest)   | \$60       | \$886,740   |  |  |
| Dorovan           | 27      |              |            |             |  |  |
| Pungo             | 12,223  |              |            |             |  |  |
| Scuppernong       | 593     |              |            |             |  |  |
| Fortescue         | 5       | III (Forest) | \$115      | \$575       |  |  |
| Augusta           | 10      | I (Forest)   | \$440      | \$417,120   |  |  |
| Cape Fear         | 119     |              |            |             |  |  |
| Gullrock          | 44      |              |            |             |  |  |
| Hyde              | 8       |              |            |             |  |  |
| Pettigrew         | 539     |              |            |             |  |  |
| Roanoke           | 35      |              |            |             |  |  |
| Tomotley          | 48      |              |            |             |  |  |
| Wasda             | 14      |              |            |             |  |  |
| Water             | 2,357   | No Class     | \$0        | \$0         |  |  |
| Total             | 18,089  |              |            | \$1,304,435 |  |  |

|             | Hyde County |                  |            |             |  |  |  |
|-------------|-------------|------------------|------------|-------------|--|--|--|
| Soil        | Acreage     | Class            | Value/Acre | Total Value |  |  |  |
| Udorthents  | 334         | VI               | \$40       | \$13,360    |  |  |  |
|             |             | (Unproductive)   |            |             |  |  |  |
| Belhaven    | 7,995       | V (Forest)       | \$60       | \$1,647,420 |  |  |  |
| Dorovan     | 423         |                  |            |             |  |  |  |
| Ponzer      | 2,477       |                  |            |             |  |  |  |
| Pungo       | 10,976      |                  |            |             |  |  |  |
| Scuppernong | 5,586       |                  |            |             |  |  |  |
| Fortescue   | 32          | III (Forest)     | \$115      | \$3,795     |  |  |  |
| Wysocking   | 1           |                  |            |             |  |  |  |
| Acerdale    | 2           | I (Forest)       | \$440      | \$243,760   |  |  |  |
| Gullrock    | 1           |                  |            |             |  |  |  |
| Hydeland    | 7           |                  |            |             |  |  |  |
| Roper       | 77          |                  |            |             |  |  |  |
| Wasda       | 247         |                  |            |             |  |  |  |
| Weeksville  | 215         |                  |            |             |  |  |  |
| Yonges      | 6           |                  |            |             |  |  |  |
| Seabrook    | 40          | IV (Agriculture) | \$40       | \$1,600     |  |  |  |
| Conaby      | 418         | II (Agriculture) | \$1,010    | \$422,180   |  |  |  |
| Newholland  | 402         | I (Agriculture)  | \$1,200    | \$955,260   |  |  |  |
| Portsmouth  | 381         |                  |            |             |  |  |  |
| Water       | 4,643       | No Class         | \$0        | \$0         |  |  |  |
| Total       | 34,271      |                  |            | \$3,312,185 |  |  |  |

#### **EFFECTS COMMON TO ALL MANAGEMENT ALTERNATIVES**

#### HEALTH AND SAFETY EFFECTS

None of the four alternatives would have a significantly negative effect on public health and safety. The only potential safety problems involve the possibility of boat accidents of visitors gaining access to the refuge by water, hiking accidents occurring on the refuge's roads and trails, and accidents occurring during the hunting season. As indicated below in the mitigation/minimization section, national wildlife refuges have used time and space zoning successfully to minimize the possibility of potential accidents and conflicts between hunters and other refuge user groups.

#### REGULATORY EFFECTS

As indicated in Section A, Chapter I, the Service must comply with a number of Federal laws, administrative orders, and policies in the development and implementation of its management actions and programs. Among these mandates are the Endangered Species Act of 1973, the Clean Water Act of 1977, and compliance with Executive Orders 11990 (Protection of Wetlands) and 11988 (Floodplain Management). The implementation of any of the alternatives described in this environmental assessment would not lead to a violation of these or other mandates.

#### **CULTURAL AND HISTORIC RESOURCE EFFECTS**

All alternatives afford additional land protection and low levels of development, thereby producing little negative effect on the refuge's cultural and historic resources. Potentially negative effects could include logging and construction of new trails. In most cases, these management actions would require review by the Service's Regional Archaeologist in consultation with the State of North Carolina's Historic Preservation Office, as mandated by Section 106 of the National Historic Preservation Act. Therefore, the determination of whether a particular action within an alternative has the potential to affect cultural resources is an on-going process that would occur during the planning stages of every project.

Service acquisition of land with known or potential archaeological or historical sites provides two major types of protection for these resources--protection from damage by Federal activity and protection from vandalism or theft. The National Historic Preservation Act requires that the State Historic Preservation Office review any actions by a Federal agency that may affect archaeological or historical resources, and that the agency must avoid or mitigate identified effects. The Service's policy is to preserve these cultural, historic, and archaeological resources in the public trust, and avoid any adverse effects wherever possible.

Land acquisition by the Service would provide some degree of protection to important cultural and historic resources. If acquisition of private lands does not occur and these lands remain under private ownership, the landowner would be responsible for protecting and preserving cultural resources. Development of off-refuge lands has the potential to destroy archaeological artifacts and other historical resources, thereby decreasing opportunities for cultural resource interpretation and research.

#### **ENVIRONMENTAL JUSTICE**

The decision-making process used in developing this Draft CCP/EA followed the procedures in the National Environmental Policy Act (NEPA). The Service conducted public meetings in the area served by the refuge, and advertised the planning process and the meetings in the print media and with posters in government offices and business establishments. Management of the refuge does not

involve the use of hazardous substances. The management practice with the most potential for environmental harm is prescribed burning. The Service uses prescriptions developed by the State of North Carolina to minimize the effects of smoke on human health. The hazards presented by the smoke are distributed equally among all residents of the area.

#### WATER QUALITY, WETLANDS, AND FLOODPLAINS

The quality of the waters surrounding the refuge is only fair due to the abundance of organic matter in the soil through which the water drains. None of the proposed actions in this plan should reduce that water quality. The majority of the refuge is classified as wetlands. The Service would apply for the appropriate permits from the Federal and State agencies that regulate wetlands before starting any development on the refuge. The Service will avoid or minimize any disturbance to wetlands in its development process. The majority of the refuge also floods on a regular basis with the tides. The major activity in the areas subject to flooding will be prescribed burning, waterfowl hunting, and wildlife surveys in the marsh. None of these activities have impacts on the frequency or extent of flooding.

#### **PUBLIC HEALTH AND SAFETY EFFECTS**

None of the four alternatives would have a significantly negative effect on public health and safety. The only potential safety problems involve the possibility of hiking accidents occurring on the refuge's trails, and accidents occurring during the hunting season. The Service has used time and space zoning successfully on national wildlife refuges to minimize the possibility of potential accidents and conflicts between hunters and other refuge user groups.

#### **REFUGE REVENUE SHARING**

The Refuge Revenue Sharing Act provides for the Fish and Wildlife Service to make annual payments to the counties to offset the loss of property tax revenues. The Service computes these annual refuge revenue-sharing payments for owned and acquired lands on whichever of the following formulas is greatest: (1) three-fourths of 1 percent of the fair market value of the lands acquired in fee title; (2) 25 percent of the net refuge receipts collected; or (3) 75 cents per acre of the lands acquired in fee title within the counties. The Refuge Revenue Sharing Act also requires that the Service appraise its lands every five years to ensure that payments to local governments remain equitable.

#### **UNCERTAINTY OF FUTURE ACTION EFFECTS**

In general, one of the components of each alternative is the inventory and monitoring of fish and wildlife populations on the refuge. Once this information is known, the Service would develop detailed step-down management plans to manage the fish and wildlife populations on the refuge, based on the application of sound fish and wildlife management principles and concepts. The specific content of the step-down management plans would provide the basis for further analysis of environmental effects. The alternatives in this plan present sufficient information to assess the full potential environmental effects of plans to be developed in the future.

#### **CUMULATIVE EFFECTS**

Cumulative effects on the environment result from incremental effects of a proposed action when these are added to other past, present, and reasonably foreseeable future actions. While cumulative effects may result from individually minor actions, they may, viewed as a whole, become significant over time.

The implementation of any of the four alternatives described in this document includes actions relating to site development, fish and wildlife habitat and population management, land acquisition, and recreational use programs. These actions would have both direct and indirect effects (e.g., site development would result in increased public use, thus increasing littering, noise, and vehicular traffic); however, the cumulative effects of these actions over the 15-year planning period are not expected to be significant.

#### **MITIGATION MEASURES**

Described below are the measures used to mitigate and minimize the potential adverse effects.

#### WILDLIFE DISTURBANCES

Disturbance to wildlife at some level is an unavoidable consequence of any public use program, regardless of the activity involved. Obviously, some activities innately have the potential to be more disturbing than others. The refuge staff has carefully planned all of the proposed alternative public use activities contained in this document to avoid unacceptable levels of impact.

As currently proposed, the known and anticipated level of disturbance of the proposed alternative (Alternative 2) is not considered significant and is well within the tolerance level of known wildlife species and populations present in the area. Implementation of the proposed public use program would take place through carefully controlled time and space zoning, including the management of waterfowl rest areas, establishment of protection zones around key sites, such as rookeries and eagle nests, and the routing of roads and trails to avoid contact with sensitive areas, such as rookery habitats. In addition, the refuge would conduct all public hunting activities (e.g., season lengths, bag limits, and number of hunters) within the constraints of sound biological principles and refuge-specific regulations established to restrict illegal or non-conforming activities. Providing fishing opportunities would allow the use of a renewable natural resource without adversely impacting other resources. The North Carolina Wildlife Resources Commission sets the fishing seasons and bag and creel limits enforced on the refuge. Refuge hunts are held within the seasons set by the North Carolina Wildlife Resources Commission.

General wildlife observation/photography activities may result in minimal disturbances to wildlife. If visitors venture too close to foraging songbirds, waterfowl, wading birds, or other wildlife, disruption of foraging or resting activities could result in more severe disturbances. To mitigate these potential disturbances, the Service would design and construct all visitor trails and observation points with a buffer around key wildlife foraging and resting areas. The staff would educate the visitors through signs and brochures to avoid disturbing wildlife. Also, the refuge may close any area to the public if disturbance becomes excessive.

Temporary initial disturbances to wildlife and habitat would occur during the construction of new facilities, such as trails, wildlife observation platforms, photo blinds, and interpretive sites. However, once the construction of such facilities is completed, the experience gained by the public would offset these disturbances. Allowing these non-consumptive recreational opportunities on the refuge will help to maintain and build public support for the refuge and the Roanoke-Tar-Neuse-Cape Fear Ecosystem.

The refuge would monitor the impacts of activities through wildlife inventories and assessments of public use levels and activities, and adjust public use programs as needed to limit disturbance to acceptable levels.

#### **USER-GROUP CONFLICTS**

As public use levels expand across time, unanticipated conflicts between user groups may occur. The staff would adjust the refuge's public use programs as needed to eliminate or minimize each problem and provide quality wildlife-dependent recreational opportunities. Experience has proven that time and space zoning (e.g., establishment of separate use areas, use periods, and restrictions on the number of users) is an effective tool in eliminating conflicts between user groups. The current practice of discouraging all public uses except hunting during hunting season would continue.

#### EFFFECTS ON ADJACENT LANDOWNERS

Implementation of the proposed action would not impact adjacent or in-holding landowners. The plan allows essential access to private property through the issuance of special use permits. Future land acquisitions would occur on a willing-seller basis only and at fair market values. In addition, under the proposed alternative, the staff would conduct water quality sampling and monitoring activities to document current conditions and seek to improve the water quality, if necessary. Existing State water quality criteria and use classifications are adequate to achieve desired on-refuge conditions. Thus, implementation of the proposed alternative would not impact adjacent landowners or users beyond the constraints already implemented under existing State standards and laws.

#### LAND OWNERSHIP AND SITE DEVELOPMENT

Land acquisition within the approved acquisition boundary would result in changes in land and recreational use patterns, since all uses on national wildlife refuges must meet compatibility standards. Land ownership by the Service also precludes any future economic development by the private sector on these lands. The land within the approved acquisition boundary is subject to regulation under the Clean Water Act that would limit development of the land for residential, commercial, industrial, or agricultural use.

Potential development of access roads, buildings, trails, water control structures, visitor parking areas and other improvements could lead to minor short-term negative impacts on plants, soils, and some wildlife species. When the refuge proposes site development activities, each activity would receive the appropriate National Environmental Policy Act consideration during pre-construction planning. At that time, the staff would incorporate any required mitigation activities, if necessary, into the specific project to reduce the level of impacts to the human environment and to protect fish and wildlife and their habitats

As indicated earlier, one of the direct effects of site development is increased public use; this increased use may lead to increased littering, noise, and vehicle traffic. The Service would allocate funding and personnel to minimize these indirect effects as it would make the allocations for the public use programs.

### V. Consultation and Coordination

The Service formed a planning core team composed of representatives from various Service divisions to prepare the Draft Comprehensive Conservation Plan and Environmental Assessment (Table 37). Initially, the team focused on identifying the issues and concerns pertinent to refuge management. The team met on several occasions from December 2000 to June 2002. A biological review team (Table 38) met on the refuge four times between December 1999 and December 2000 to assess the habitats on the refuge and the needs of wildlife species in the ecosystem, and make recommendations on land management and acquisition needs. The core team also sought the contributions of experts (Table 39) from various fields.

Table 37. Pocosin Lakes National Wildlife Refuge Comprehensive Conservation Plan Core Planning Team Members

| Name and Title  | Station, Refuge, Location  |
|---|--|
| Howard Phillips, Refuge Manager<br>David Kitts, Assistant Manager<br>Wendy Stanton, Wildlife Biologist<br>Vince Carver, Fire Management Officer<br>Susan Russo, Former Park Ranger<br>Michelle Chappell, Former Park Ranger | Pocosin Lakes National Wildlife Refuge<br>U.S. Fish and Wildlife Service<br>Columbia, North Carolina |
| Robert Glennon, Natural Resource Planner<br>David Brown, Former Habitat Protection<br>Biologist   | Ecosystem Planning Office<br>U.S. Fish and Wildlife Service<br>Edenton, North Carolina               |

Table 38. Pocosin Lakes National Wildlife Refuge Comprehensive Conservation Plan Biological Review Team Members

| Name, Title  | Affiliation, Location   |
|--|---|
| Bob Noffsinger, Former Supervisory Wildlife Management Biologist | Migratory Bird Field Office,<br>U.S. Fish and Wildlife Service,<br>Manteo, North Carolina         |
| Frank Bowers, Former Migratory Bird<br>Coordinator               | Southeast Regional Office,<br>U.S. Fish and Wildlife Service,<br>Atlanta, Georgia                 |
| Chuck Hunter, Former Nongame Migratory Bird Coordinator          | Southeast Regional Office,<br>U.S. Fish and Wildlife Service,<br>Atlanta, Georgia                 |
| Ronnie Smith, Fisheries Biologist                                | Fisheries Assistance Office<br>U.S. Fish and Wildlife Service<br>Edenton, North Carolina          |
| John Stanton, Wildlife Biologist                                 | Mattamuskeet National Wildlife Refuge U.S. Fish and Wildlife Service Swan Quarter, North Carolina |
| Wendy Stanton, Wildlife Biologist                                | Pocosin Lakes National Wildlife Refuge U.S. Fish and Wildlife Service Columbia, North Carolina    |
| Dennis Stewart, Wildlife Biologist                               | Alligator River National Wildlife Refuge U.S. Fish and Wildlife Service Manteo, North Carolina    |
| Ralph Keel, Former Wildlife Biologist                            | Great Dismal Swamp National Wildlife Refuge U.S. Fish and Wildlife Service Suffolk, Virginia      |
| John Gallegos, Wildlife Biologist                                | Back Bay National Wildlife Refuge<br>U.S. Fish and Wildlife Service<br>Virginia Beach, Virginia   |
| David Allen, Nongame Wildlife Biologist                          | North Carolina Wildlife Resources Commission<br>New Bern, North Carolina                          |

Table 39. Expert Contributors to the Pocosin Lakes National Wildlife Refuge Comprehensive Conservation Plan and their Area(s) of Expertise.

| Name, Title, Affiliation, Location  | Area of Expertise   |
|---|---|
| Bill Grabill, Refuge Supervisor<br>U.S. Fish and Wildlife Service,<br>Atlanta, Georgia                            | Refuge Management   |
| Rufus Croom, District Conservationist<br>USDA, Natural Resources Conservation Service<br>Plymouth, North Carolina | Soil and Water Conservation<br>Federal Land Conservation Programs |
| John Gagnon, Soil Scientist<br>USDA, Natural Resources Conservation Service<br>Edenton, North Carolina            | Soil Science  |
| Kevin Moody, Former NEPA Specialist<br>U.S. Fish and Wildlife Service,<br>Atlanta, Georgia                        | National Environmental Policy Act                                 |
| John Ann Shearer, Private Lands Biologist U.S. Fish and Wildlife Service, Raleigh, North Carolina                 | Wetland Management, Partners for Fish and Wildlife Program        |
| Richard Kanaski, Regional Archaeologist<br>U.S. Fish and Wildlife Service,<br>Savannah, Georgia                   | Cultural Resources  |

To expand the range of issues and to generate potential alternatives, the core planning team met in January 2001. Shortly thereafter, on February 15, 16, 20, 22, and 23, in Washington, Swan Quarter, Plymouth, Columbia, and Manns Harbor, North Carolina, the planning team held public meetings to gain the insights of local citizens and their perceptions of the issues and concerns facing the refuge.

The issues and alternatives generated from these meetings, coupled with the input of the planning team, are summarized in Chapters 1 and 3 of this environmental assessment. After the team developed the alternatives, it held public meetings on April 25 and 28, 2005, in Plymouth and Columbia, North Carolina, to get public reaction to the alternatives.

#### **SECTION C. APPENDICES**

## Appendix I. Glossary

Adaptive Management A process in which projects are implemented within a framework

of scientifically driven experiments to test predictions and assumptions outlined within the comprehensive conservation plan. The analysis of the outcome of project implementation helps managers determine whether current management should continue as is or whether it should be modified to achieve

desired conditions.

Alternative Alternatives are different means of accomplishing refuge

purposes, goals, and objectives and contributing to the mission

of the National Wildlife Refuge System.

Approved Acquisition Boundary A project boundary that the Director of the Fish and Wildlife

Service approves upon completion of the detailed planning and

environmental compliance process.

Biological Diversity The variety of life and its processes, including the variety of

living organisms, the genetic differences among them, and the communities and ecosystems in which they occur. The National Wildlife Refuge System focus is on indigenous species, biotic

communities, and ecological processes.

Biological Integrity The biotic composition, structure, and functioning at genetic,

organism, and community levels comparable with historic conditions including the natural biological processes that shape

genomes, organisms, and communities.

Canopy A layer of foliage; generally the upper-most layer in a forest

stand. It can be used to refer to mid- or under-story vegetation in multi-layered stands. Canopy closure is an estimate of the

amount of overhead tree cover (also canopy cover).

Categorical Exclusion A category of actions that do not individually or cumulatively

have a significant effect on the human environment and have been found to have no such effect in procedures adopted by a federal agency pursuant to the National Environmental Policy

Act of 1969.

CFR Code of Federal Regulations.

Compatible Use A wildlife-dependent recreational use or any other use of a refuge

that, in the sound professional judgment of the refuge manager, will not materially interfere with, or detract from, the fulfillment of the mission or the purposes of the refuge. A compatibility determination supports the selection of compatible uses and identifies stipulations or limits necessary to ensure compatibility.

Comprehensive Conservation Plan A document that describes the desired future conditions of the

refuge; provides long-range guidance and management direction for the refuge manager to accomplish the purposes, goals, and objectives of the refuge; and contributes to the mission of the National Wildlife Refuge System and meets

relevant mandates.

Conservation Easement A legal document that provides specific land-use rights to a

secondary party. A perpetual conservation easement usually grants

conservation and management rights to a party in perpetuity.

Cooperative Agreement A simple habitat protection action in which no property right is

acquired. An agreement is usually long-term and can be modified by either party. Lands under a cooperative agreement do not necessarily become part of the National Wildlife Refuge System.

Corridor A route that allows movement of individuals from one region or

place to another.

Cover Type The present vegetation of an area.

Cultural Resources The remains of sites, structures, or objects used by people of

the past.

Cypress and Tupelo Swamp Found in low-lying areas, swales, and open ponds that hold

water several months, if not all of the year. Large hollow trees

are used as bear den sites.

Deciduous Pertaining to perennial plants that are leafless for sometime

during the year.

Ecological Succession The orderly progression of an area through time in the absence

of disturbance from one vegetative community to another.

Ecosystem A dynamic and interrelating complex of plant and animal

communities and their associated non-living environment.

Ecosystem Management Management of natural resources using systemwide concepts to

ensure that all plants and animals in ecosystems are maintained

at viable levels in native habitats and basic ecosystem

processes are perpetuated indefinitely.

Environmental Health It is the composition, structure, and functioning of soil, water, air,

and other abiotic features comparable with historic conditions,

including the natural abiotic processes that shape the

environment.

Even-Aged Forests Forests that are composed of trees with a time span of less than

20 years between oldest and youngest individuals.

Endangered Species A plant or animal species listed under the Endangered Species

Act that is in danger of extinction throughout all or a significant

portion of its range.

Endemic Species Plants or animals that occur naturally in a certain region and

whose distribution is relatively limited to a particular locality.

Environmental Assessment A concise document, prepared in compliance with the National

Environmental Policy Act, that briefly discusses the purpose and need for an action, alternatives to such action, and provides sufficient evidence and analysis of impacts to determine whether to prepare an environmental impact statement or finding of no

significant impact.

Fauna All the vertebrate or invertebrate animals of an area.

Federal Trust Species All species where the Federal Government has primary

jurisdiction including federally threatened or endangered species, migratory birds, anadromous fish, and certain marine

mammals.

Fee-title The acquisition of most or all of the rights to a tract of land.

There is a total transfer of property rights with the formal conveyance of a title. While a fee title acquisition involves most

rights to a property, certain rights may be reserved or not purchased, including water rights, mineral rights, or use reservation (the ability to continue using the land for a specified

time period, or the reminder of the owner's life).

Finding of No Significant Impact A document prepared in compliance with the National

Environmental Policy Act and supported by an environmental assessment that briefly presents why a federal action will have no significant effect on the human environment and for which an

environmental impact statement, therefore, will not be prepared.

Floodplain Woods Bottomland Hardwood Forests. Consists of hardwoods (old

growth and mid-succession age timber) and cypress tupelo stands found on low ridges that drain slowly and are subject to

flooding. Species include overcup, willow, water oaks,

sweetgum, and green ash, and old growth - typically exceeding 120 years of age. Red oaks were removed in the 1940s. Midsuccession - logged timber that may need restoration to improve

wildlife habitat; missing several key oak species.

Fragmentation The process of reducing the size and connectivity of habitat

patches; the disruption of extensive habitats into isolated and

small patches.

Goal Descriptive, open-ended, and often broad statements of desired

future conditions that convey a purpose but does not define

measurable units.

Geographic Information System A computer system capable of storing and manipulating spatial data.

Ground Story (flora) Vascular plants less than one meter in height, excluding tree

seedlings.

Herbaceous Wetland Annually or seasonally inundated with vegetation consisting

primarily of grasses, sedges, rushes, and cattail.

Historic Conditions These are the composition, structure, and functioning of

ecosystems resulting from natural processes that we believe, based on sound professional judgment, were present prior to

substantial human-related changes to the landscape.

Habitat The place where an organism lives. The existing environmental

conditions required by an organism for survival and

reproduction.

Indicator Species A species of plants or animals that is assumed to be sensitive to

habitat changes and represents the needs of a larger group of

species.

In-holding Privately owned land inside the boundary of a national wildlife

refuge.

Any unsettled matter that requires a management decision.

Migratory The seasonal movement from one area to another and back.

Monitoring The process of collecting information to track changes of

selected parameters over time.

National Environmental Policy Requires all agencies, including the Service, to examine the

environmental impacts of their actions, incorporate

environmental information, and use public participation in the planning and implementation of all actions. Federal agencies must integrate this Act with other planning requirements, and prepare appropriate policy documents to facilitate better

environmental decision-making.

National Wildlife Refuge A designated area of land, water, or an interest in land or water

within the National Wildlife Refuge System.

National Wildlife Refuge System

Various categories of areas administered by the Secretary of the Interior for the conservation of fish and wildlife, including species threatened with extinction, all lands, waters, and interests therein administered by the Secretary as wildlife refuges, wildlife ranges, game ranges, wildlife management areas, or waterfowl production areas.

Native Species

Species that normally live and thrive in a particular ecosystem.

Neotropical Migratory Bird

A bird species that breeds north of the United States/Mexican border and winters primarily south of that border.

Objective

An objective is a concise quantitative (where possible) target statement of what will be achieved. Objectives are derived from goals and provide the basis for determining management strategies. Objectives should be attainable and time-specific.

Planning Area

A planning area may include lands outside existing planning unit boundaries that are being studied for inclusion in the unit and/or partnership planning efforts. It may also include watersheds or ecosystems that affect the planning area.

Planning Team

A planning team prepares the comprehensive conservation plan. Planning teams are interdisciplinary in membership and function. A team generally consists of the a planning team leader; refuge manager, and staff biologists; staff specialists or other representatives of Service programs, ecosystems, or regional offices; and State partnering wildlife agencies, as appropriate.

Preferred Alternative

This is the alternative determined by the decision maker to best achieve the refuge purpose, vision, and goals; contributes to the Refuge System mission, addresses the significant issues; and is consistent with principles of sound fish and wildlife management.

Purpose of the Refuge

The purpose of the refuge is specified in or derived from the law, proclamation, executive order, agreement, public land order, donation document, or administrative memorandum establishing, authorizing, or expanding a refuge and refuge unit.

Refuge Operating Needs System

This is a national database that contains the unfunded operational needs of each refuge. Projects included are those required to implement approved plans and meet goals, objectives, and legal mandates.

Refuge Purposes

The purposes specified in or derived from the law, proclamation, executive order, agreement, public land order, donation document, or administrative memorandum establishing, authorizing, or expanding a refuge, refuge unit, or refuge subunit.

Seral Forest A forest in the mature stage of development, usually dominated

by large, old trees.

Sink A habitat in which local mortality exceeds local reproductive

success for a given species.

Sink Population A population in a low-quality habitat in which birth rate is

generally less than the death rate and population density is

maintained by immigrants from source populations.

Source A habitat in which local reproductive success exceeds local

mortality for a given species.

Source Population A population in a high-quality habitat in which birth rate greatly

exceeds death rate and the excess individuals leave as migrants.

Step-down Management Plans Step-down management plans provide the details necessary to

implement management strategies and projects identified in the

comprehensive conservation plan.

Strategy A specific action, tool, or technique or combination of actions,

tools, and techniques used to meet unit objectives.

Threatened Species Species listed under the Endangered Species Act that are likely

to become endangered within the foreseeable future throughout

all or a significant portion of their range.

Trust Species Species for which the Fish and Wildlife Service has primary

responsibility, including most federally listed threatened and endangered species, anadromous fish once they enter the

inland coastal waterways, and migratory birds.

Understory Any vegetation with canopy below or closer to the ground than

canopies of other plants.

Wildlife Corridor A landscape feature that facilitates the biologically effective transport

of animals between larger patches of habitat dedicated to

conservation functions. Such corridors may facilitate several kinds of traffic, including frequent foraging movement, seasonal migration, or the once in a lifetime dispersal of juvenile animals. These are transition habitats and need not contain all the habitat elements

required by migrants for long-term survival or reproduction.

Wildlife-Dependent Recreation A use of a refuge involving hunting, fishing, wildlife observation,

wildlife photography, and environmental education and interpretation. The National Wildlife Refuge System

Improvement Act of 1997 specifies that these are the six priority

general public uses of the system.

# Appendix II. References and Literature Cited

- Barick, F.B. and T.S. Critcher. 1975. Wildlife and land use planning with particular reference to coastal counties. North Carolina Wildlife Resources Commission. Raleigh, NC. 168 pp.
- Bellrose, F.C. 1976. Ducks, geese, and swans of North America. Stackhole Books, Harrisburg, PA. 544 pp.
- Buell, M.F., and R.L. Cain. 1943. The successional role of white cedar (Chamaecyparis thyoides) in southeastern North Carolina. Ecology 24:85-93
- Chapman, J. A., G. A Feldhamer. 1987. Wild Mammals of North America. p. 1059 1076. The Johns Hopkins University Press. Baltimore, MD.
- Christensen, N. L. 1981. Fire regimes in southeastern ecosystems. p. 112-136.*In*: H. A. Mooney et al. (eds). Fire regimes and ecosystem properties. USDA Forest Service General Technical Report. WO-26, Washington, DC.
- Christensen, N. L., R. B. Burchell, A. Liggett, and E. L. Simms. 1981. The structure and development of pocosin vegetation. p. 43-61. *In*: C. J. Richardson (ed.). Pocosin wetlands: an integrated analysis of Coastal Plain freshwater bogs in North Carolina. Hutchinson Ross. Stroudsburg, PA.
- Christopher Newport University. 1997. Proceedings of Symposium: Atlantic white cedar: ecology and management. Aug. 6-7, 1997, Newport News, VA.
- Collins, J. 2005. Tent Caterpillars. University of Kentucky, College of Agriculture, Department of Entomology. Accessed website on October 5, 2005. www.uky.edu/agriculture/entomology/entfacts/trees/ef424.htm.
- Cowardin, L. et. al. 1979. Classification of Wetlands and Deepwater Habitats of the United States.

  United States Fish and Wildlife Service Office of Biological Services FWS/OBS-79/31. 131 pgs.
- Cowardin, L. M., V. Carter, F. C. Golet, and E. T. Laroe. 1995. Classification of wetlands and deepwater habitats of the United States. U. S. Fish and Wildlife Service, Office of Biological Service, U.S. Department of the Interior, Washington, DC. FWS/OBS-79/31. 131 pp.
- Davis, K. N., B. Henderson and S. Daniels. 1997. Inventory of Atlantic white-cedar remnant stands in North Carolina. U. S. Air Force, BPA No. F31610-95-AV026
- Dolman, J. D. and S. W. Buol. 1968. Organic soils on the Lower Coastal Plain of North Carolina. Soil Science Society of America Proceedings 32: 414-418.
- Drayton, E. R. III and D. D. Hook. 1988. Water management of a baldcypress-tupelo wetland for timber and wildlife. p. 54-58. *In*: D. D. Hook and R. Lea (eds). Proceedings of Symposium The Forested Wetlands of the Southeastern United States, 12-14 July 1988. Orlando, FL Southeastern Forest Experiment Station, Clemson University, North Carolina State University, The Man and the Biosphere Program.

- Eubanks, Ted, Paul Kerlinger, and R.H. Payne 1993. High Island, Texas, A Case Study in Avitourism, Birding 25(6):415-420).
- Eubanks, Ted, and John Stoll. 1999. Avitourism in Texas: Two Studies of Birders in Texas and Their Potential Support for the Proposed World Birding Center. Texas Parks and Wildlife Contract No. 44467.
- Frayer, W.E., T.J. Monahan, D.C. Bowen and F.A. Graybill. 1983. Status and trends of wetlands and deepwater habitats in the conterminous United States: 1950's to 1970's. U.S. Fish and Wildlife Service, Washington, DC. 32pp.
- Fredrickson, L.H. and M.E. Heitmeyer. 1988. Waterfowl Use of Forested Wetlands of the Southern United States: An Overview. Pages 307-323 in M.W. Weller, editor. Waterfowl in Winter. University of Minnesota Press, Minnesota.
- Frost, C.C. 1987. Historical overview of Atlantic white cedar in the Carolinas. p. 257-264. *In*: A. D. Laderman (ed). Atlantic white cedar wetlands. Westview Press, Boulder, CO.
- Frost, C. C. 1995. Presettlement fire regimes in southeastern marshes, peatlands, and swamps. p. 39-60. *In:* S. I. Cerulean and R. T. Engstrom (eds). Fire in wetlands: a management perspective. Proceedings 19<sup>th</sup> Tall Timbers Research Conference, Tall Timbers Research Station, Tallahassee, FL.
- Frost, C. C., H. E. LeGrand, Jr., and R. E. Schneider. 1992. Regional inventory for critical natural areas, wetland ecosystems and endangered species habitats of the Albemarle-Pamlico estuarine region: phase 1. North Carolina Natural Heritage Program, Division of Parks and Recreation; Department of Environment, Health, and Natural Resources, Raleigh, NC. Albemarle-Pamlico Estuarine Study No. 90-01. 441 pp.
- Hamel, P.B. 1992. The Land Manager's Guide to the Birds of the South. The Nature Conservancy and the United States Department of Agriculture Forest Service. Atlanta, Georgia.
- Hefner, J.H. and J.D. Brown. 1984. Wetland trends in the southeastern United States. Wetlands 4:1-11.
- Hinesley, L.E. 1999. Pocosin Lakes National Wildlife Refuge Forest Habitat Management Plan. North Carolina State University. 80 pp.
- Hinesley, L. E. and A. M. Wicker. 1996. Atlantic white cedar wetland restoration project, Pocosin Lakes National Wildlife Refuge: report for 1<sup>st</sup> year of 319 Demonstration Project. North Carolina State University., Raleigh, NC, and U. S. Fish & Wildlife Service, Raleigh, NC. 30 pp.
- Hinesley, L. E. and A. M. Wicker. 1997. Atlantic white cedar wetland restoration project, Pocosin Lakes National Wildlife Refuge: report for 2<sup>nd</sup> year of 319 Demonstration Project. North Carolina State Univ., Raleigh, NC, and U. S. Fish & Wildlife Service, Raleigh, NC. 38 pp.
- Hinesley, L. E. and A. M. Wicker. 1998. Atlantic white cedar wetland restoration project, Pocosin Lakes National Wildlife Refuge: report for 3<sup>rd</sup> year of 319 Demonstration Project. North Carolina State University, Raleigh, NC, and U. S. Fish & Wildlife Service, Raleigh. NC, 16 pp.

- Hinesley, L. E. and A. M. Wicker. 1999. Atlantic white cedar wetland restoration project, Pocosin Lakes National Wildlife Refuge: report for 4th year of 319 Demonstration Project. North Carolina State University, Raleigh, NC, and U. S. Fish & Wildlife Service, Raleigh, NC. 17 pp.
- Hinesley, L. E., L. K. Snelling, G. A. Pierce, and A. M. Wicker. 1998. Effect of peat amendments, shade and seedling size on growth of Atlantic white cedar transplants. Southern Journal of Applied Forestry 23: 5-10.
- Hinesley, L. E., L. K. Snelling, G. A. Pierce, and A. M. Wicker. In press. Effect of peat amendments, shade and seedling size on growth of Atlantic white cedar transplants. Southern Journal of Appled Forestry.
- Hughes, J. 1995. Weyerhaeuser Company is helping with the effort to restore Atlantic white cedar in coastal North Carolina. Paper presented at workshop titled Current Developments with White-cedar Management. Sponsored by North Carolina Forest Service, Aug. 1-3, 1995. Washington, NC No published proceedings.
- Hunter, W.C., D.N. Pashley and R.E.F. Escano.1992. Neotropical migratory land bird species and their habitats of special concern within the Southeast region. Pages 159-169 in D.M.
- Hunter, W.C., L.H. Peoples, and J.A. Collazo. 2001. South Atlantic Coastal Plain Partners in Flight Bird Conservation Plan.
- Kerlinger, P. 1994. The Economic Impact of Birding Ecotourism on Communities Surrounding Eight National Wildlife Refuges.
- Kerlinger, P. 1999. Birding Tourism and Dauphin Island.
- Kologiski, R. 1977. The phytosociology of the Green Swamp, North Carolina. North Carolina Agricultural Experiment Station technical Bulletin No. 250.
- LeGrand, Jr., H. E., C. C. Frost, J. O. Fussell, III. 1992. Regional inventory for critical natural areas, wetland ecosystems and endangered species habitats of the Albemarle-Pamlico estuarine region: phase 2. North Carolina Natural Heritage Program, Division of Parks and Recreation, Department of Environment, Health, and Natural Resources, Raleigh, NC. Albemarle-Pamlico Estuarine Study No. 92-07, 506 pp.
- Lynch, J. M. and S. L. Peacock. 1982a. Natural areas inventory of Hyde County, North Carolina. North Carolina Coastal Energy Impact Program Rpt. No. 28. Department of Natural Resources and Community Development, Raleigh, NC.
- Lynch, J. M. and S. L. Peacock. 1982b. Natural areas inventory of Washington County, North Carolina. North Carolina Coastal Energy Impact Program Report No. 30. Department of Natural Resources and Community Development, Raleigh, NC.
- Mathis, M.A. and J.J. Crow. 2000. The Prehistory of North Carolina: An Archaeological Symposium.
- Matoon, W. R. 1915. Southern cypress. USDA Bulletin 272. 74 pp.

- McDonald, C. B. and A. M. Ash. 1981. Natural areas inventory of Tyrrell County, North Carolina. North Carolina Coastal Energy Impact Program Report No. 8. Department of Natural Resources and Community Development, Raleigh, NC.
- McManus, M., N. Schneeberger, R. Reardon, G. Mason, 1989, revised 1992. Forest Insect and Disease Leaflet. USDA, United States Forest Service. Accessed website on 10/5/2005. www.na.fs.fed.us/spfo/pubs/fidls/gypsymoth/gypsy.htm.
- Mitsch, W.J. and J.G. Gosselink. 1993. Wetlands. Second Edition. Van Nostrand Reinhold, New York, New York. 722 pp.
- National Audubon Society. 1998. Campaign on HR 3267.
- New Jersey Department of Environmental Protection, 2000. Wildlife-Associated Recreation on the New Jersey Delaware Bayshore.
- North Carolina Economic Security Commission. 2002. Largest Employers by County.
- North Carolina Economic Security Commission. 2004. Unemployment Rates by County.
- North Carolina Division of Parks and Recreation. 2001. North Carolina Coastal Plain Paddle Trails Guide.
- Odum, H. T. 1984. Summary: cypress swamps and their regional role. p. 416-443. *In*: C. E. Katherine and H. T. Odum (eds). 1984. Cypress swamps. University Presses of Florida, Gainsville, FL.
- Pinchot, G. and W. W. Ashe. 1897. Timber trees and forests of North Carolina. M. I. & J. C. Stewart, North Carolina Geological Survey Bulletin No. 6, 227 pp.
- Radford, A. E., H. E. Ahles, C. R. Bell. 1968. Manual of the Vascular Flora of the Carolinas. The University of North Carolina Press, Chapell Hill, NC, 1183 pp.
- Richardson, C. J. 1991. Pocosins: An ecological perspective. Wetlands 11: 335-354.
- Richardson, C. J., R. Evans, and D. Carr. 1981. Pocosins: an ecosystem in transition. p. 3-19. *In*: C. J. Richardson (ed). Pocosin wetlands: an integrated analysis of coastal plain freshwater bogs in North Carolina. Hutchinson Ross Publishing Company, Stroudsburg, PA.
- Riggs, S.R. and D.K. Belknap. 1988. Upper Cenozoic processes and environments of continental margin sedimentation: eastern United States, p. 131-176 *in* Sheridan, R.E., and J.A. Graw, eds. The Geology of North America, Vol. 1-2, the Atlantic Continental Margin, U.S. Geological Society of America.
- Robison, T.M. 1977. Public water supplies of North Carolina, Northern Coastal Plain. U.S. Department of the Interior, pp. 49-50.
- Roman, C. T., R. E. Good, and S. Little. 1990. Ecology of Atlantic white cedar swamps in the New Jersey pinelands. p. 163-173. *In*: D. F. Whigham, R. E. Good, J. Kvet, and N. F. Good (eds). Wetland ecology and management: case studies. (Tasks for vegetation science 25). Kluwer Academic Publishers, London.

- Ruffin, E. 1839. "Jottings Down in the swamps". Farmers Register III: 698-733. Edmund Ruffin, Publisher, Petersburg, VA.
- Ruffin, E. 1861. The origin and manner of geological formation of the great swamps of the Atlantic Coast. p. 155-249. *In*: Agricultural, geological and descriptive sketches of lower North Carolina and the similar adjacent lands. North Carolina Agricultural and Geological Survey, Raleigh, NC. Printed at the Institution for the Deaf & Dumb & the Blind, Raleigh, NC.
- Schafale, M.P. and Weakely, A.S. 1990. Classification of the Natural Communities of North Carolina. Third Approximation. North Carolina Natural Heritage Program. Raleigh, NC. 325 pp.
- Saltonstall, K. 2002. Cryptic invasion by a non-native genotype of *Phragmites australis* into North America. Proceedings of the National Academy of Sciences, USA. 99(4): 2445-2449.
- Tetterton B. and G. Tetterton. (1998) North Carolina County Fact Book. Vols. I and II. Broadfoot's of Wendell, Wendell, NC.
- Townsend, L., Rieske-kinney, L. 2000. Southern Pine Beetle Biology. University of Kentucky, College of Agriculture, Department of Entomology. Accessed website on October 5, 2005. www.uky.edu/agriculture/entomology/entfacts/trees/ef423.htm.
- Tuedten, S. accessed website on 10/5/2005. The Best Control (second ed). Fire Ant-Factoids. Biology and Identification of Fire Ants. www.safe2use.com/pests/fireants/factoids.htm.
- U.S. Department of Agriculture. 1997. Census of Agriculture, North Carolina, 1997. Washington, D.C.: U.S. Department of Agriculture.
- U.S. Department of Agriculture, Forest Service. 1991. Forest Statistics for North Carolina Counties 1991. Resource Bulletin SE-120, Washington, D.C.: U.S. Government Printing Office.
- U.S. Department of Agriculture, Natural Resources Conservation Service. 1999. Soil Survey of Hyde County, North Carolina.
- U.S. Department of Agriculture, Soil Conservation Service. 1988. Soil Survey of Tyrrell County, North Carolina.
- U.S. Department of Agriculture, Soil Conservation Service. 1981. Soil Survey of Washington County, North Carolina.
- U.S. Department of Agriculture. Soil Conservation Service. 1985. Hydric soils of the State of North Carolina 1985. U.S. Department of Agriculture, Soil Conservation Service in cooperation with the National Technical Committee for Hydric Soils. Washington, DC. unpaginated.
- U.S. Department of Commerce, Bureau of the Census. 2000. U.S.A. Counties 2000, General Profile, Hyde County, North Carolina. Washington, D.C.:U.S. Government Printing Office.
- U.S. Department of Commerce, Bureau of the Census. 1997. Economic Census, Hyde County, North Carolina. Washington, D.C.: U.S. Government Printing Office.

- U.S. Department of Commerce, Bureau of the Census, Small Area Income and Poverty Estimates Program. 2000. Model-Based Income and Poverty Estimates for Hyde County, North Carolina. Washington, D.C.: U.S. Government Printing Office.
- U.S. Department of Commerce, Bureau of the Census. 2000. U.S.A. Counties 2000, General Profile, Tyrrell County, North Carolina. Washington, D.C.:U.S. Government Printing Office.
- U.S. Department of Commerce, Bureau of the Census. 1997. Economic Census, Tyrrell County, North Carolina. Washington, D.C.: U.S. Government Printing Office.
- U.S. Department of Commerce, Bureau of the Census, Small Area Income and Poverty Estimates Program. 2000. Model-Based Income and Poverty Estimates for Tyrrell County, North Carolina. Washington, D.C.: U.S. Government Printing Office.
- U.S. Department of Commerce, Bureau of the Census. 2000. U.S.A. Counties 2000, General Profile, Washington County, North Carolina. Washington, D.C.:U.S. Government Printing Office.
- U.S. Department of Commerce, Bureau of the Census. 1997. Economic Census, Washington County, North Carolina. Washington, D.C.: U.S. Government Printing Office.
- U.S. Department of Commerce, Bureau of the Census, Small Area Income and Poverty Estimates Program. 2000. Model-Based Income and Poverty Estimates for Washington County, North Carolina. Washington, D.C.: U.S. Government Printing Office.
- U.S. Environmental Protection Agency. 1997. Nature-Based Tourism.
- U.S. Fish and Wildlife Service. 1981. Significant wildlife resource areas of North Carolina. U.S. Fish and Wildlife Service. Asheville Area Office. Asheville, NC. 139 pp.
- U.S. Fish and Wildlife Service. 2001. National Survey of Fishing, Hunting and Wildlife Associated Recreation.
- U.S. Fish and Wildlife Service. 2001. National Survey of Fishing, Hunting, and Wildlife Associated Recreation North Carolina.
- U.S. Fish and Wildlife Service. 2005. Banking on Nature 2004: The Economic Benefits to Local Communities of National Wildlife Refuge Visitation. 444 pp.
- Vogelsang, Hans, 2001. Assessing the Economic Impact of Ecotourism Developments on the Albemarle/Pamlico Region.
- Weakely, A. S. and M. P. Schafale . 1991. Classification of pocosins of the Carolina coastal plain. Wetlands 11: 355-374. North Carolina Natural Heritage Program, Raleigh, NC.
- Whitehead, D. R. 1972. Development and environmental history of the Dismal Swamp. Ecological Monograph 42: 301-305.
- Whitehead, D. R. and R. Q. Oaks, Jr. 1979. Developmental history of the Dismal Swamp. p. 25-43. *In*: P. W. Kirk (ed). The Great Dismal Swamp. University Press of Virginia, Charlottesville, VA.

## Appendix III. Relevant Legal Mandates

#### National Wildlife Refuge System Authorities

The mission of the Fish and Wildlife Service is to conserve, protect, and enhance the Nation's fish and wildlife and their habitats for the continuing benefit of the American people. The Service is the primary Federal agency responsible for migratory birds, endangered plants and animals, certain marine mammals, and anadromous fish. This responsibility to conserve our Nation's fish and wildlife resources is shared with other Federal agencies and State and Tribal governments.

As part of this responsibility, the Service manages the National Wildlife Refuge System. This system is the only nationwide system of Federal land managed and protected for wildlife and their habitats. The mission of the National Wildlife Refuge System is to administer a national network of lands and waters for the conservation, management, and where appropriate, restoration of the fish, wildlife, and plant resources and their habitats within the United States for the benefit of present and future generations of Americans.

Pocosin Lakes National Wildlife Refuge is managed as part of this system in accordance with the National Wildlife Refuge System Administration Act of 1966, as amended by the National Wildlife Refuge System Improvement Act of 1997, the Refuge Recreation Act of 1962, Executive Order 12996 (Management and General Public Use of the National Wildlife Refuge System), and other relevant legislation, executive orders, regulations, and policies.

#### Key Legislation/Policies for Plan Implementation

The Pocosin Lakes National Wildlife Refuge Draft Comprehensive Conservation Plan describes and illustrates management area projects with standards and guidelines for future decision-making and the staff may adjust them through monitoring and evaluation, as well as amendment and revision. The plan approval establishes conservation and land protection goals, objectives, and specific strategies for the refuge and its expansion. The refuge manager has identified and approved compatible recreation uses specific to the refuge. This plan provides for systematic stepping down from the overall direction as outlined when making project or activity level decisions. This level involves site-specific analysis (e.g., Forest Habitat Management Plan) to meet National Environmental Policy Act requirements for decision-making.

**Antiquities Act (1906):** Authorizes the scientific investigation of antiquities on federal land and provides penalties for unauthorized removal of objects taken or collected without a permit.

**Migratory Bird Treaty Act (1918):** Designates the protection of migratory birds as a federal responsibility. This Act enables the setting of seasons, and other regulations including the closing of areas, federal or non-federal, to the hunting of migratory birds.

**Migratory Bird Conservation Act (1929):** Establishes procedures for acquisition by purchase, rental, or gift of areas approved by the Migratory Bird Conservation Commission.

Migratory Bird Hunting and Conservation Stamp Act (1934): Authorized the opening of part of a refuge to waterfowl hunting.

**Fish and Wildlife Act (1956):** Established a comprehensive national fish and wildlife policy and broadened the authority for acquisition and development of refuges.

**Fish and Wildlife Coordination Act (1958):** Allows the Fish and Wildlife Service to enter into agreements with private landowners for wildlife management purposes.

**Refuge Recreation Act (1962):** Allows the use of refuges for recreation when such uses are compatible with the refuge's primary purposes and when sufficient funds are available to manage the uses.

**Land and Water Conservation Fund Act (1965):** Uses the receipts from the sale of surplus Federal land, outer continental shelf oil and gas sales, and other sources for land acquisition under several authorities.

National Wildlife Refuge System Administration Act of 1966 as amended by the National Wildlife Refuge System Improvement Act of 1997, 16 U.S.C. 668dd-668ee. (Refuge Administration Act): Defines the national wildlife refuge system and authorizes the Secretary of the Interior to permit any use of a refuge provided such use is compatible with the major purposes for which the refuge was established. The Refuge Improvement Act clearly defines a unifying mission for the Refuge System; establishes the legitimacy and appropriateness of the six priority public uses (hunting, fishing, wildlife observation, wildlife photography, and environmental education and interpretation); establishes a formal process for determining compatibility; established the responsibilities of the Secretary of the Interior for managing and protecting the Refuge System; and requires a comprehensive conservation plan for each refuge by the year 2012. This Act amended portions of the Refuge Recreation Act and National Wildlife Refuge System Administration Act of 1966.

**Architectural Barriers Act (1968):** Requires federally owned, leased, or funded buildings and facilities to be accessible to persons with disabilities.

**National Environmental Policy Act (1969):** Requires the disclosure of the environmental impacts of any major Federal action significantly affecting the quality of the human environment.

**Endangered Species Act (1973):** Requires all Federal agencies to carry out programs for the conservation of threatened and endangered species.

**Rehabilitation Act (1973):** Requires that programmatic and physical accessibility be made available in any facility funded by the Federal Government, ensuring that anyone can participate in any program.

**Clean Water Act (1977):** Requires consultation with the U.S. Army Corps of Engineers for major wetland modifications.

**Executive Order 11988 (1977):** Each Federal agency shall provide leadership and take action to reduce the risk of flood loss and minimize the impact of floods on human safety, and conserve the natural and beneficial values served by the flood plain.

**Emergency Wetlands Resources Act (1986):** The purpose of the Act is to promote the conservation of migratory waterfowl and to offset or prevent the serious loss of wetlands by the acquisition of wetlands and other essential habitat.

**Federal Noxious Weed Act (1990):** Requires the use of integrated management systems to control or contain undesirable plant species; and an interdisciplinary approach with the cooperation of other Federal and State agencies.

Americans with Disabilities Act (1992): Prohibits discrimination in public accommodations and services.

**Executive Order 12996 Management and General Public Use of the National Wildlife Refuge System (1996):** Defines the mission, purpose, and priority public uses of the National Wildlife Refuge System. It also presents four principles to guide management of the system.

**Executive Order 13007 Indian Sacred Sites (1996):** Directs Federal land management agencies to accommodate access to and ceremonial use of Indian sacred sites by Indian religious practitioners, avoid adversely affecting the physical integrity of such sacred sites, and where appropriate, maintain the confidentiality of sacred sites.

**Emergency Wetland Resources Act of 1986:** This Act authorized the purchase of wetlands with Land and Water Conservation Fund moneys, removing a prior prohibition on such acquisitions. The Act also requires the Secretary of the Interior to establish a National Wetlands Priority Conservation Plan, requires the states to include wetlands in their Comprehensive Outdoor Recreation Plans, and transfers to the Migratory Bird Conservation Fund an amount equal to import duties on arms and ammunition.

Endangered Species Act of 1973 (16 U.S.C. 1531-1544, 87 Stat. 884), as amended: Public Law 93-205, approved December 28, 1973, repealed the Endangered Species Conservation Act of December 5, 1969 (P.L. 91-135, 83 Stat. 275). The 1969 Act amended the Endangered Species Preservation Act of October 15, 1966 (P.L. 89-669, 80 Stat. 926). The 1973 Endangered Species Act provided for the conservation of ecosystems upon which threatened and endangered species of fish, wildlife, and plants depend, both through Federal action and by encouraging the establishment of State programs. The Act authorizes the determination and listing of species as threatened and endangered; prohibits unauthorized taking, possession, sale, and transport of endangered species; provides authority to acquire land for the conservation of listed species, using land and water conservation funds; authorizes establishment of cooperative agreements and grants-in-aid to states that establish and maintain active and adequate programs for threatened and endangered wildlife and plants; authorizes the assessment of civil and criminal penalties for violating the Act or regulations; and authorizes the payment of rewards to anyone furnishing information leading to arrest and conviction of anyone violating the Act and any regulation issued thereunder.

Environmental Education Act of 1990(20 USC 5501-5510; 104 Stat. 3325): Public Law 101-619, signed November 16, 1990, established the Office of Environmental Education within the Environmental Protection Agency to develop and administer a federal environmental education program. Responsibilities of the Office include developing and supporting programs to improve understanding of the natural and developed environment, and the relationships between humans and their environment; supporting the dissemination of educational materials; developing and supporting training programs and environmental education seminars; managing a federal grant program; and administering an environmental internship and fellowship program. The Office is required to develop and support environmental programs in consultation with other federal natural resource management agencies, including the Fish and Wildlife Service.

**Executive Order 11988, Flood Plain Management:** The purpose of this Executive Order, signed May 24, 1977, is to prevent Federal agencies from contributing to the adverse impacts associated with occupancy and modification of floodplains and the direct or indirect support of flood plain development. In the course of fulfilling their respective authorities, Federal agencies shall take action to reduce the risk of flood loss, to minimize the impact of floods on human safety, health and welfare, and to restore and conserve the natural and beneficial values served by flood plains.

**Fish and Wildlife Improvement Act of 1978:** This Act was passed to improve the administration of fish and wildlife programs and amends several earlier laws, including the Refuge Recreation Act, the National Wildlife Refuge System Administration Act, and the Fish and Wildlife Act of 1956. It authorizes the Secretary of the Interior to accept gifts and bequests of real and personal property on behalf of the United States. It also authorizes the use of volunteers on Service projects and appropriations to carry out volunteer programs.

Historic Preservation Acts include:

Antiquities Act (16 USC 431 - 433)--The Act of June 8, 1906, (34 Stat. 225): This Act authorizes the President of the United States to designate as National Monuments objects or areas of historic or scientific interests on lands owned or controlled by the United States. The Act required that a permit be obtained for examination of ruins, excavation of archaeological sites and the gathering of objects of antiquity on lands under the jurisdiction of the Secretaries of Interior, Agriculture, and Army, and provided penalties for violations.

Archaeological Resources Protection Act (16 U.S.C. 470aa - 47011) -- Public Law 96-95, approved October 31, 1979, (93 Stat. 721): This Act largely supplanted the resource protection provisions of the Antiquities Act for archaeological items. It established detailed requirements for issuance of permits for any excavation for or removal of archaeological resources from Federal and Indian lands. It also established civil and criminal penalties for the unauthorized excavation, removal, or damage of any such resources; for any trafficking in such resources removed from Federal and Indian lands in violation of any provision of Federal law; and for interstate and foreign commerce in such resources acquired, transported or received in violation of any State or local law.

Public Law 100-588, approved November 3, 1988, (102 Stat. 2983) lowered the threshold value of artifacts triggering the felony provisions of the Act from \$5,000 to \$500, made attempting to commit an action prohibited by the Act a violation, and required the land managing agencies to establish public awareness programs regarding the value of archaeological resources to the nation.

Archaeological and Historic Preservation Act (16 U.S.C. 469-469c) -- Public Law 86-523, approved June 27, 1960, (74 Stat. 220), and amended by Public Law 93-291, approved May 24, 1974, (88 Stat. 174): This Act directed Federal agencies to notify the Secretary of the Interior whenever a Federal, federally assisted, or licensed or permitted project may cause loss or destruction of significant scientific, prehistoric or archaeological data. The Act authorized use of appropriated, donated and/or transferred funds for the recovery, protection, and preservation of such data.

Historic Sites, Buildings and Antiquities Act (16 U.S.C. 461-462, 464-467) -- The Act of August 21, 1935, (49 Stat. 666) popularly known as the Historic Sites Act, as amended by Public Law 89-249, approved October 9, 1965, (79 Stat. 971): This Act declared it a national policy to preserve historic sites and objects of national significance, including those located on refuges. It provided procedures for designation, acquisition, administration and protection of such sites. Among other things, National Historic and Natural Landmarks are designated under authority of this Act. As of January 1989, thirty-one national wildlife refuges contained such sites.

National Historic Preservation Act of 1966 (16 U.S.C. 470-470b, 470c-470n) -- Public Law 89-665, approved October 15, 1966, (80 Stat. 915) and repeatedly amended: This Act provided for preservation of significant historical features (buildings, objects, and sites) through a grant-in-aid program to the states. It established a National Register of Historic Places and a program of matching grants under the existing National Trust for Historic Preservation (16 U.S.C. 468-468d).

The Act established an Advisory Council on Historic Preservation, which was made a permanent independent agency in Public Law 94-422, approved September 28, 1976 (90 Stat. 1319). That Act also created the Historic Preservation Fund. Federal agencies are directed to take into account the effects of their actions on items or sites listed in, or eligible for listing in, the National Register of Historic Places. As of January 1989, ninety-one such sites on national wildlife refuges are listed in this Register.

Land and Water Conservation Fund Act of 1948: This Act provides funding through receipts from the sale of surplus Federal land, appropriations from oil and gas receipts from the outer continental shelf, and other sources of land acquisition under several authorities. Appropriations from the fund may be used for matching grants to states for outdoor recreation projects and for land acquisition by various Federal agencies, including the Fish and Wildlife Service.

Migratory Bird Hunting and Conservation Stamp Act (16 U.S.C. 718-718j, 48 Stat. 452), as amended: The Duck Stamp Act, of March 16, 1934, requires each waterfowl hunter, 16 years of age or older, to possess a valid Federal hunting stamp. Receipts from the sale of the stamp are deposited in a special Treasury account known as the Migratory Bird Conservation Fund and are not subject to appropriations.

National and Community Service Act of 1960 (42 U.S.C. 12401:104 Stat. 3127), Public Law 101-610, signed November 16,1990: This Act authorizes several programs to engage citizens of the United States in full- and/or part-time projects designed to combat illiteracy and poverty, provide job skills, enhance educational skills, and fulfill environmental needs. Several provisions are of particular interest to the Fish and Wildlife Service.

American Conservation and Youth Service Corps: A Federal grant program established under Subtitle C of the law, the Corps offers an opportunity for young adults between the ages of 16-25, or in the case of summer programs, 15-21, to engage in approved human and natural resources projects which benefit the public or are carried out on Federal or Indian lands. To be eligible for assistance, natural resource programs must focus on improvement of wildlife habitat and recreational areas, fish culture, fishery assistance, erosion, wetlands protection, pollution control and similar projects. A stipend of not more than 100 percent of the poverty level will be paid to participants. A Commission established to administer the Youth Service Corps will make grants to States, the Secretaries of Agriculture and Interior, and the Director of ACTION to carry out these responsibilities.

National Environmental Policy Act of 1959 (P.L. 91-190, 42 U.S.C. 4321-4347, January 1, 1970, 83 Stat. 852) as amended by Public Law 94-52, July 3, 1975, 89 Stat. 258, and Public Law 94-83, August 9, 1975, 89 Stat. 424): Title I of the 1969 National Environmental Policy Act requires that all Federal agencies prepare detailed environmental impact statements for every recommendation or report on proposals for legislation and other major Federal actions significantly affecting the quality of the human environment. The 1969 statute stipulated the factors to be considered in environmental impact statements, and required that Federal agencies employ an interdisciplinary approach in related decision-making and develop means to ensure that unquantified environmental values are given appropriate consideration, along with economic and technical considerations. Title II of this statute requires annual reports on environmental quality from the President to the Congress, and established a Council on Environmental Quality in the Executive Office of the President with specific duties and functions.

National Wildlife Refuge System Improvement Act of 1997: Public Law 105-57, amended the National Wildlife Refuge System Act of 1966 (16 U.S.C. 668dd-ee), and provided guidance for management and public use of the Refuge System. The Act mandates that the Refuge System be consistently directed and managed as a national system of lands and waters devoted to wildlife conservation and management. The Act establishes priorities for recreational uses of the Refuge

System. Six wildlife-dependent uses are specifically named in the Act: hunting, fishing, wildlife observation, wildlife photography, and environmental education and interpretation. These activities are to be promoted in the Refuge System, while all non-wildlife-dependent uses are subject to compatibility determinations. A compatible use is one that, in the sound professional judgment of the refuge manger, will not materially interfere with, or detract from, fulfillment of the National Wildlife Refuge System mission or refuge purpose(s). As stated in the Act, the mission of the system is to administer a national network of lands and waters for the conservation, management, and where appropriate, restoration of the fish, wildlife, and plant resources and their habitats within the United States for the benefit of present and future generations of Americans. The Act also requires development of a comprehensive conservation plan for each refuge and that management is consistent with the plan. When writing a plan for expanded or new refuges, and when making management decisions, the Act requires effective coordination with other Federal agencies, State fish and wildlife or conservation agencies, and refuge neighbors. A refuge must also provide opportunities for public involvement when making a compatibility determination.

North American Wetlands Conservation Act (103 Stat. 1968; 16 U.S.C. 4401~4412) Public Law 101-233, enacted December 13, 1989: This Act provides funding and administrative direction for implementation of the North American Waterfowl Management Plan and the Tripartite Agreement on Wetlands between Canada, the United States, and Mexico. The Act converts the Pittman-Robertson account into a trust fund, with the interest available without appropriation through the year 2006, to carry out the programs authorized by the Act, along with an authorization for annual appropriation of \$15 million plus an amount equal to the fines and forfeitures collected under the Migratory Bird Treaty Act. Available funds may be expended, upon approval of the Migratory Bird Conservation Commission, for payment of not to exceed 50 percent of the United States' share of the cost of wetlands conservation projects in Canada, Mexico, or the United States (or 100 percent of the cost of projects on Federal lands). At least 50 percent and no more than 70 percent of the funds received are to go to Canada and Mexico each year.

**Refuge Recreation Act of 1952:** This Act authorizes the Secretary of the Interior to administer refuges, hatcheries, and other conservation areas for recreational use, when such uses do not interfere with the area's primary purposes. It authorizes construction and maintenance of recreational facilities and the acquisition of land for incidental fish and wildlife-oriented recreational development or protection of natural resources. It also authorizes the charging of fees for public uses.

Refuge Revenue Sharing Act (16 U.S.C. 715s): Section 401 of the Act of June 15,1935, (49 Stat. 383) provided for payments to counties in lieu of taxes, using revenues derived from the sale of products from refuges. Public Law 88-523, approved August 30, 1964, (78 Stat. 701) made major revisions by requiring that all revenues received from refuge products, such as animals, timber and minerals, or from leases or other privileges, be deposited in a special Treasury account and net receipts distributed to counties for public schools and roads. Public Law 93-509, approved December 3, 1974, (88 Stat. 1603) required that moneys remaining in the fund after payments be transferred to the Migratory Bird Conservation Fund for land acquisition under provisions of the Migratory Bird Conservation Act. Public Law 95-469, approved October 17, 1978, (92 Stat. 1319) expanded the revenue sharing system to include national fish hatcheries and Service research stations. It also included in the Refuge Revenue Sharing Fund receipts from the sale of salmonid carcasses. Payments to counties were established as follows: on acquired land, the greatest amount calculated on the basis of 75 cents per acre, three-fourths of one percent of the appraised value, or 25 percent of the net receipts produced from the land; and on land withdrawn from the public domain, 25 percent of net receipts and basic payments under Public Law 94-565 (31 U.S.C. 1601-1607, 90 Stat. 2662). This amendment also authorized appropriations to make up any difference between the amount in the fund and the amount scheduled for payment in any year. The stipulation that payments be used for schools and roads was removed, but counties were required to pass payments along to other units of local government within the county that suffer losses in revenues due to the establishment of Service areas.

**Wilderness Act of 1954:** Public Law 88-577, approved September 3, 1964, directed the Secretary of the Interior, within 10 years, to review every roadless area of 5,000 or more acres and every roadless island (regardless of size) within National Wildlife Refuge and National Park Systems for inclusion in the National Wilderness Preservation System.

# Appendix IV. Public Involvement

The Service invited these agencies, organizations, businesses, and citizens to participate in six public scoping meetings on February 15, 16, 20, 22, and 23, 2001, in Washington, Swan Quarter, Plymouth, Columbia, and Manns Harbor, North Carolina. The staff introduced the audience of 176 citizens to the refuge and its planning process and asked them to identify their issues and concerns. The Service published announcements giving the location, date, and time for the public meetings in the <a href="Federal Register">Federal Register</a> and legal notices in local newspapers. Press releases were also sent to local newspapers and public service announcements to television and radio stations. Service personnel placed fifty posters announcing the meeting in local post offices, local government buildings, and stores.

The planning teams expanded the issues and concerns to include those generated by the agencies, organizations, businesses, and citizens from the local community. These issues and concerns formed the basis for the development and comparison of the objectives in the different alternatives described in the environmental assessment.

The objectives were subjects of discussion at a second round of public meetings on April 25 and 28, 2005 in Plymouth and Columbia, North Carolina. The Service published announcements giving the location, date, and time for the public meetings as legal notices in local newspapers. Press releases were also sent to local newspapers and public service announcements to television and radio stations. Service personnel placed seventy-five posters announcing the meetings in local post offices, local government buildings, and stores.

The issues raised at the meetings are on the next pages, followed by worksheets the workshop participants completed at each workshop.

# POCOSIN LAKES NATIONAL WILDLIFE REFUGES COMPREHENSIVE CONSERVATION PLAN SCOPING MEETINGS FEBRUARY 15, 16, 20, 22, 23, 2001

| Area of Concern                  | Issue                                   | Disposition  |
|----------------------------------|---|--|
| Wildlife-General                 | Continue surveys.                       | In plan.   |
|                                  | Conduct surveys.                        | In plan.   |
|                                  | Consider non-game species in            | In plan.   |
|                                  | management.                             |  |
|                                  | Share data with other agencies.         | In plan.   |
| Wildlife-Invertebrates           | Investigate the occurrence of           | In Alternatives 2 and 3.                           |
|                                  | butterflies.                            |  |
| Wildlife-Mammals                 | Bear populations too high.              | Completed black bear study with                    |
|                                  |   | Virginia Tech. Results may justify                 |
|                                  |   | hunting for bear.                                  |
|                                  | Prevent deer and bear from              | Currently conducting population                    |
|                                  | damaging neighbors' crops.              | survey. Results may justify                        |
|                                  |   | hunting for bear. Deer hunting in                  |
|                                  |   | plan.  |
|                                  | Evaluate deer predation by red          | Being evaluated by red wolf                        |
|                                  | wolves.                                 | recovery team.                                     |
|                                  | Keep red wolves on the refuge.          | Not practical.                                     |
|                                  | Increase cooperation between red        | Recommendation forwarded to                        |
|                                  | wolf biologists and private             | Red Wolf Recovery Team.                            |
|                                  | landowners.                             | In Alternative 2                                   |
| Wildlife Dentiles and            | Investigate the occurrence of bats.     | In Alternative 3.                                  |
| Wildlife-Reptiles and Amphibians | Evaluate pygmy rattlesnake populations. | Inventory plan fully implemented in Alternative 3. |
| Wildlife-Waterfowl               | Control tundra swan and snow            | Control by hunting is a State                      |
| Wildine-Waterlowi                | goose populations that are too          | responsibility in cooperation with                 |
|                                  | high.                                   | migratory bird program.                            |
|                                  | Increase Tundra swan bag limits         | Control by hunting is a State                      |
|                                  | to control populations.                 | responsibility in cooperation with                 |
|                                  | то соли от роронального                 | migratory bird program.                            |
|                                  | Increase waterfowl bag limits.          | Control by hunting is a State                      |
|                                  |   | responsibility in cooperation with                 |
|                                  |   | migratory bird program.                            |
| Habitat-General                  | Allow natural species to dominate.      | Basis of plan.                                     |
|                                  | Utilize species natural                 | Basis of plan.                                     |
|                                  | requirements to manage habitats.        |  |
|                                  | Consider natural processes in           | Basis of plan.                                     |
|                                  | management.                             |  |
|                                  | Cooperate with State to ensure          | Refuge has no control over State                   |
|                                  | that natural processes take place.      | activities (fire control, pest control,            |
|                                  |   | etc.) beyond refuge boundaries.                    |
|                                  | Develop restoration objectives that     | Basis of plan.                                     |
|                                  | enable self-maintenance.                |  |
|                                  | Cooperate with the State to             | State has been involved in plan                    |
|                                  | develop cooperative management          | development and will be involved                   |
|                                  | plans.                                  | in step-down plan development.                     |

| Area of Concern         | Issue                                | Disposition                              |  |  |
|-------------------------|--------------------------------------|--|--|--|
| 732. 3. 3033            | Cooperate with Pettigrew State       | Can manage refuge land to                |  |  |
|                         | Park to improve water quality in     | improve water quality from refuge        |  |  |
|                         | Phelps Lake.                         | lands. The refuge cannot affect          |  |  |
|                         |                                      | pollution from private land.             |  |  |
|                         | Cooperate with Pettigrew State       | Can manage refuge land to                |  |  |
|                         | Park to reduce the threat of         | improve the conveyance of water          |  |  |
|                         | flooding to Tyrrell County.          | from refuge land to natural              |  |  |
|                         |                                      | streams and water                        |  |  |
|                         | Create corridors between refuges     | Will be addressed in land                |  |  |
|                         | to connect habitat.                  | protection plan.                         |  |  |
|                         | Develop and evaluate landscape       | Will be addressed in land                |  |  |
|                         | level inter-relationships.           | protection plan.                         |  |  |
|                         | Manage habitats for non-game         | Refuge managed for all species.          |  |  |
|                         | species.                             |  |  |  |
|                         | Create more habitat types across     | Service policy is to manage              |  |  |
|                         | the refuge.                          | natural habitats, not create             |  |  |
|                         |                                      | artificial habitats.                     |  |  |
|                         | Restore hydrology.                   | Basis of plan.                           |  |  |
|                         | Restore hydrology for                | Water control structures for             |  |  |
|                         | anadromous fish.                     | hydrology restoration will be            |  |  |
|                         |                                      | adapted as best as they can for          |  |  |
|                         |                                      | fish passage.                            |  |  |
|                         | Manage existing water control        | Basis of plan.                           |  |  |
|                         | structures.                          | ·  |  |  |
|                         | Improve water management.            | Hydrology restoration planned for        |  |  |
|                         |                                      | wetlands, pumps and wells                |  |  |
|                         |                                      | planned for waterfowl                    |  |  |
|                         |                                      | management areas.                        |  |  |
|                         | Design and install additional water  | Water control structures for             |  |  |
|                         | control structures.                  | hydrology restoration are planned.       |  |  |
|                         | Remove roads and ditches that        | Current roads and ditches serve          |  |  |
|                         | are no longer used.                  | as firebreaks as much as access          |  |  |
|                         |                                      | or drainage conduits.                    |  |  |
|                         |                                      |  |  |  |
|                         | Establish quail habitat.             | Potential is minimal in wetland habitat. |  |  |
|                         | Evaluate the use of controlled       | Emphasis in plan is on managing          |  |  |
|                         | burns to create quail habitat.       | natural habitats.                        |  |  |
|                         | Plant species that attract wildlife. | Potential is minimal in wetland          |  |  |
|                         | i iant species that attract whome.   | habitat.                                 |  |  |
| Habitat-Cropland        | Protect cropland adjacent to         | Cropland cannot realistically be         |  |  |
| ·                       | refuge.                              | protected from predation from            |  |  |
|                         |                                      | waterfowl.                               |  |  |
|                         | Develop cropland in the refuge       | Service policy does not allow for        |  |  |
|                         | interior to attract wildlife away    | converting wetlands to cropland.         |  |  |
|                         | from private land.                   | ·  |  |  |
| Habitat-Nonriverine Wet | Increase hardwood planting.          | In Alternatives 2 and 3.                 |  |  |
| Hardwood Forest         | Ī                                    | 1  |  |  |

| Area of Concern                        | Issue  | Disposition  |
|--|--|--|
| Habitat-Open Water                     | Improve fish habitat in Lake<br>Phelps.  | Can manage refuge land to improve water quality from refuge lands. The refuge cannot affect pollution from private land. Refuge does partner with Pettigrew State Park on fish |
| Public Use-General                     | Cooperate more with partners in providing public use opportunities.  | projects.  Refuge does cooperate with several partners. Cooperation will increase if park ranger is rehired.   |
|  | Cooperate more with communities in providing public use opportunities.   | Refuge does cooperate with schools and partners from the communities. Cooperation will increase if park ranger is rehired.   |
|  | Make public aware of priority public uses.   | New refuge brochure available since 2001.  |
|  | Consider public comments in decision-making.   | Required by the National Environmental Policy Act for major decisions.   |
|  | Revise proposed appropriate use policy to eliminate the need for an activity not to be possible in the area to be appropriate on the refuge. | Appropriate use policy dictated by the U.S. Fish and Wildlife Service national headquarters.   |
| Public Use-Hunting                     | Coordinate with state to change hunting regulations.   | Coordination on the refuge in plan.  |
|  | Increase waterfowl bag limits.   | State responsibility in cooperation with migratory bird program.   |
|  | Provide access for disabled hunters.   | Disabled hunter access is provided and covered in stepdown plan.   |
|  | Increase law enforcement presence during hunting season.   | Full time law enforcement officer planned in Alternatives 2 and 3.   |
|  | Establish safety buffers or no-<br>hunting zones adjacent to<br>neighbors.   | Several such buffers have been established.  |
| Public Use-<br>Environmental Education | Educate the public more on the effects of management practices.  | Will be incorporated into environmental education stepdown plan.   |
|  | Educate the public more on ecosystem functions across all habitats.  | Will be incorporated into environmental education stepdown plan.   |
|  | Educate the public more on the relationship between habitat and public use.  | Will be incorporated into environmental education stepdown plan.   |
| Public Use-Interpretation              | Improve access to view the full array of habitats on the refuge.   | Access will improve as funds become available to improve roads.  |

| Area of Concern         | Issue  | Disposition                            |
|-------------------------|--|--|
|                         | Develop list of plant species                          | Will be incorporated into              |
|                         | utilized by migratory birds.                           | interpretation step-down plan; lists   |
|                         | , , ,  | available in fact sheets and           |
|                         |  | books                                  |
| Public Use-Wildlife     | Allow more access for wildlife                         | Access will improve as funds           |
| Observation             | observation.   | become available to improve            |
|                         |  | roads.                                 |
|                         | Provide access for disabled                            | Not all facilities will be accessible, |
|                         | wildlife observers.                                    | but Scuppernong Trail and Pungo        |
|                         |  | Lake platform are accessible.          |
| Public Use-Access       | Establish one good north-south                         | Access will improve as funds           |
|                         | road and one good east-west                            | become available to improve            |
|                         | road.  | roads.                                 |
|                         | Restrict public access to the                          | Access not restricted due to use       |
|                         | refuge during hunting season.                          | for wildlife observation, but users    |
|                         | Destrict assess to large trucks                        | urged to be cautious.                  |
|                         | Restrict access to large trucks during hunting season. | Access dependent on road condition.    |
| Public Use-Non-Wildlife | Allow horseback riding on existing                     | Horseback riders may apply for         |
| Dependent Public Use    | public access roads.                                   | special use permits.                   |
| Dopondont i dono oco    | Allow uses that are compatible                         | Priority is given to the six priority  |
|                         | with local community objectives.                       | public uses. Manager does have         |
|                         |  | authority to approve special use       |
|                         |  | permits.                               |
|                         | Allow manager to make decisions                        | Manager does have authority to         |
|                         | on public use.   | approve special use permits.           |
| Public Use-Visitor      | Increase visibility of law                             | Full time law enforcement officer      |
| Protection              | enforcement officers.                                  | in Alternatives 2 and 3.               |
|                         | Patrol the refuge on weekends.                         | Full time law enforcement officer      |
|                         |  | in Alternatives 2 and 3.               |
|                         | Establish a hotline to report                          | The North Carolina Wildlife            |
|                         | violations.  | Resources Commission has a             |
|                         |  | hotline.                               |
|                         |  |  |
| Resource Protection-    | Acquire land from willing sellers.                     | In land protection step-down plan.     |
| Land Protection         | Consider corridor development in                       | In land protection step-down plan.     |
|                         | land protection planning.                              |  |
|                         | Consider uses of and public uses                       | In land protection step-down plan.     |
|                         | on adjacent land in land protection                    |  |
|                         | plans.   |  |
| Resource Protection-Law | Increase law enforcement activity.                     | Full time law enforcement officer      |
| Enforcement             |  | in Alternatives 2 and 3.               |
|                         | Eliminate bear poaching.                               | In plan.                               |
|                         | Establish, monitor, and enforce a                      | Not practical due to the number of     |
|                         | hunter sign-in area.                                   | hunters, multiple access points,       |
|                         |  | and shortage of staff.                 |
|                         | Develop a permit system to                             | Would not be more effective than       |
|                         | regulate hunter activity.                              | the current system.                    |

| Area of Concern                                | Issue  | Disposition   |  |  |  |
|--|--|---|--|--|--|
|  | Require hunter safety card.  | State hunter safety certification adequate.   |  |  |  |
|  | Develop a refuge hunter safety certification.  | State hunter safety certification adequate.   |  |  |  |
|  | Make hunters accountable for their actions.  | Increased law enforcement should enable the refuge to hold more hunters accountable.  |  |  |  |
|  | Create buffer zone between refuge and private property to minimize trespass onto private property. | Will be considered in the law enforcement step down plan.   |  |  |  |
|  | Educate public on their rights concerning defense from red wolf damage.                            | Will be considered in the law enforcement step down plan.   |  |  |  |
|  | Enforce poaching regulations on private lands from refuge rights-of-way.                           | Trespassing is the responsibility of county law enforcement officials; poaching is the responsibility of state wildlife officials.                              |  |  |  |
| Resource Protection-<br>Pest Animals           | Allow trapping to control pest animals.  | Trapping will be considered in pest animal control step-down plan.  |  |  |  |
| Resource Protection-<br>Wilderness             | Designate wilderness areas.  | No wilderness study areas are proposed, but certain areas will not be managed intensively due to site restrictions and the nature and condition of the habitat. |  |  |  |
| Resource Protection-<br>Wilderness (continued) | Do not designate wilderness areas.   | No wilderness study areas are proposed, but certain areas will not be managed intensively due to site restrictions and the nature and condition of the habitat. |  |  |  |
|  | Evaluate the limits on use of adjacent land by designating wilderness.                             | No wilderness study areas are proposed, but certain areas will not be managed intensively due to site restrictions and the nature and condition of the habitat. |  |  |  |
|  | Clarify approved uses in wilderness to the public before the designation.                          | No wilderness study areas are proposed, but certain areas will not be managed intensively due to site restrictions and the nature and condition of the habitat. |  |  |  |
|  | Consider the impacts of wilderness designation on prescribed fire.                                 | Prescribed fire can be designated as a minimum management tool.   |  |  |  |

| POCOSIN LAKES NATIONAL WILDLIFE REFUGE PLANNING ISSUES WORKSHEET |                               |           |          |          |  |  |
|--|-------------------------------|-----------|----------|----------|--|--|
| ACTIVITY   | WHAT WOULD YOU LIKE US TO DO? |           |          |          |  |  |
| ACTIVITY   | Keep the Same                 | Eliminate | Increase | Decrease |  |  |
| WILDLIFE SUF   | EVEYS AND MANA                | GEMENT    |          |          |  |  |
| Waterfowl Survey and Management                                  | 58%                           | 8%        | 34%      | 0%       |  |  |
| Shorebird Survey and Management                                  | 46%                           | 15%       | 31%      | 8%       |  |  |
| Land Bird Survey and Management                                  | 46%                           | 8%        | 31%      | 14%      |  |  |
| Reptile/Amphibian Survey and Management                          | 43%                           | 7%        | 35%      | 15%      |  |  |
| Fish Survey and Management                                       | 20%                           | 13%       | 67%      | 0%       |  |  |
| Endangered Species Survey and Management                         | 35%                           | 14%       | 43%      | 8%       |  |  |
| Black Bear Management  | 34%                           | 8%        | 50%      | 8%       |  |  |
| White-tailed Deer Management                                     | 55%                           | 9%        | 36%      | 0%       |  |  |
| WILDLIFE HABITAT ACTIVITIES                                      |                               |           |          |          |  |  |
| Water Management<br>(Farming, Moist Soil Management)             | 30%                           | 20%       | 40%      | 10%      |  |  |
| Prescribed Burning   | 50%                           | 10%       | 10%      | 30%      |  |  |
| Forest Thinning  | 34%                           | 8%        | 50%      | 8%       |  |  |
| Mechanical Vegetation Management (Mowing, Disking)               | 60%                           | 0%        | 30%      | 10%      |  |  |
| Chemical Vegetation Management                                   | 70%                           | 20%       | 0%       | 10%      |  |  |
| Shoreline Maintenance  | 50%                           | 17%       | 25%      | 8%       |  |  |
| Planting, Seeding, Clearing for Habitat Improvement              | 45%                           | 0%        | 55%      | 0%       |  |  |
| Habitat Restoration<br>(Hydrology, Reforestation)                | 29%                           | 7%        | 64%      | 0%       |  |  |
| Wildlife Management  | 36%                           | 0%        | 64%      | 0%       |  |  |
| Insect and Disease Management                                    | 33%                           | 22%       | 45%      | 0%       |  |  |
| Exotic and Invasive Species Eradication                          | 15%                           | 7%        | 78%      | 0%       |  |  |
| Special Protection Status (Wilderness)                           | 13%                           | 37%       | 50%      | 0%       |  |  |
| PUBLIC USE A   | CTIVITIES AND FA              | CILITIES  |          |          |  |  |
| Fishing  | 50%                           | 0%        | 50%      | 0%       |  |  |
| Hunting  | 50%                           | 13%       | 37%      | 0%       |  |  |

| POCOSIN LAKES NATIONAL WILD                    | LIFE REFUGE PLA               | NNING ISSU | IES WORKS | SHEET    |  |
|--|-------------------------------|------------|-----------|----------|--|
| ACTIVITY                                       | WHAT WOULD YOU LIKE US TO DO? |            |           |          |  |
| ACTIVITY                                       | Keep the Same                 | Eliminate  | Increase  | Decrease |  |
| PUBLIC USE ACTIVITIES AND FACILITIES (Cont'd)  |                               |            |           |          |  |
| Environmental Education (School Students)      | 33%                           | 0%         | 67%       | 0%       |  |
| Environmental Education (School Teachers)      | 35%                           | 0%         | 65%       | 0%       |  |
| Wildlife Interpretation (Formal Programs)      | 55%                           | 0%         | 45%       | 0%       |  |
| Wildlife Interpretation (Printed Material)     | 40%                           | 0%         | 60%       | 0%       |  |
| Wildlife Interpretation (Walking Trails)       | 36%                           | 0%         | 64%       | 0%       |  |
| Wildlife Interpretation (Canoeing Trails)      | 45%                           | 0%         | 55%       | 0%       |  |
| Wildlife Interpretation (Buildings, Kiosks)    | 45%                           | 10%        | 45%       | 0%       |  |
| PUBLI  | C USE ACTIVITIES              | 5          |           |          |  |
| Wildlife Interpretation (Interpretative Signs) | 40%                           | 10%        | 50%       | 0%       |  |
| Wildlife Photography Opportunities             | 41%                           | 0%         | 59%       | 0%       |  |
| Wildlife Observation Opportunities             | 45%                           | 0%         | 55%       | 0%       |  |
| Vehicle Parking Lots                           | 63%                           | 0%         | 37%       | 0%       |  |
| Access for Fishing, Boating, Canoeing          | 22%                           | 0%         | 78%       | 0%       |  |
| LAW ENFO                                       | PRCEMENT ACTIVI               | TIES       |           |          |  |
| Visitor Protection                             | 40%                           | 0%         | 60%       | 0%       |  |
| Wildlife Protection                            | 14%                           | 0%         | 86%       | 0%       |  |
| Trespass Violations                            | 17%                           | 0%         | 83%       | 0%       |  |
| Littering/Dumping Violations                   | 0%                            | 0%         | 100%      | 0%       |  |
| Hunting and Fishing Compliance Checks          | 20%                           | 0%         | 80%       | 0%       |  |
| OPERATIO                                       | N AND MAINTENA                | NCE        | _         |          |  |
| Canal Maintenance                              | 33%                           | 0%         | 67%       | 0%       |  |
| Road and Firebreak Maintenance                 | 50%                           | 0%         | 50%       | 0%       |  |
| Facilities Maintenance (Signs, Buildings)      | 60%                           | 0%         | 40%       | 0%       |  |
| Dike and Trail Maintenance                     | 40%                           | 0%         | 60%       | 0%       |  |
| Water Control Structures, Pump Stations        | 40%                           | 0%         | 60%       | 0%       |  |
| Boundary Posting                               | 50%                           | 0%         | 50%       | 0%       |  |

# Appendix V. Decisions and Approvals

# **INTRA-SERVICE SECTION 7 BIOLOGICAL EVALUATION**

Originating Person: Howard Phillips Telephone Number: 252-796-3004 E-Mail: howard phillips@fws.gov

**Date:** August 15, 2005

Project Name: Pocosin Lakes National Wildlife Refuge Comprehensive Conservation Plan

| I | Service | Program: |
|---|---------|----------|
|---|---------|----------|

- \_\_\_ Ecological Services
- \_\_\_ Federal Aid
- Clean Vessel Act
- \_\_\_ Coastal Wetlands
- \_\_\_ Endangered Species Section 6
- Partners for Fish and Wildlife
- \_\_\_ Sport Fish Restoration
- \_\_\_ Wildlife Restoration
- Fisheries
- X Refuges/Wildlife
- II. State/Agency: North Carolina/U.S. Fish and Wildlife Service
- III. Station Name: Pocosin Lakes National Wildlife Refuge
- IV. Description of Proposed Action (attach additional pages as needed): Implementation of the Comprehensive Conservation Plan for Pocosin Lakes National Wildlife Refuge by adopting the proposed alternative that provides guidance, management direction, and operation plans for the next 15 years.
- V. Pertinent Species and Habitat:
  - A. Include species/habitat occurrence map:
  - B. Complete the following table:

| SPECIES/CRITICAL HABITAT | STATUS     |
|--------------------------|------------|
| Bald Eagle               | Threatened |
| Red-cockaded Woodpecker  | Endangered |
| Red Wolf                 | Endangered |
| American Alligator       | Threatened |

# VI. Location (attach map):

- A. Ecoregion Number and Name: Roanoke-Tar-Neuse-Cape Fear, No. 34
- B. County and State: Tyrrell, Washington, and Hyde, North Carolina
- C. Section, township, and range (or latitude and longitude):
- **D. Distance (miles) and direction to nearest town:** Adjacent to and immediately south of Columbia, North Carolina

# E. Species/habitat occurrence:

Bald Eagle – Record of in Washington and Hyde Counties within 20 years, in Tyrrell County more than 20 years ago; occasionally observed on refuge during the winter.

Red-cockaded Woodpecker – Record of occurrence in counties within 20 years; observed on property adjacent to the refuge.

Red Wolf – Record of occurrence in counties within 20 years. Experimental population established and monitored on the refuge.

American Alligator – Record of occurrence in counties within 20 years; observed on property adjacent to the refuge

# VII. Determination of Effects:

A. Explanation of effects of the action on species and critical habitats in item V. B (attach additional pages as needed).

| SPECIES/CRITICAL HABITAT | IMPACTS TO SPECIES/CRITICAL HABITAT  |  |  |
|--------------------------|--|--|--|
| Bald Eagle               | Disturbance by staff and visitors during nesting season.                                 |  |  |
| Red-cockaded Woodpecker  | Disturbance by staff and visitors during nesting season.  Lack of understory management. |  |  |
| Red Wolf                 | Disturbance by staff and visitors. Saturation of habitat by hydrology restoration.       |  |  |
| American Alligator       | Disturbance by boaters and anglers. Water quality degradation and lack of marsh habitat. |  |  |

# B. Explanation of actions to be implemented to reduce adverse effects.

| SPECIES/CRITICAL HABITAT | ACTIONS TO MITIGATE/MINIMIZE IMPACTS  |
|--------------------------|---|
| Bald Eagle               | Restrict access to nesting area.  |
| Red-cockaded Woodpecker  | Restrict access to nesting area. Allow pines to grow old enough to develop cavities. Manage understory to maintain height below cavities.                 |
| Red Wolf                 | Restrict access to den sites when wolves are in the area. Monitor the effect of hydrology restoration.  |
| American Alligator       | Restrict access when alligators are in the area. Cooperate with State agencies to monitor and improve water quality. Monitor the status of marsh habitat. |

# VIII. Effect Determination and Response Requested:

| SPECIES/CRITICAL HABITAT | DETERMINATION |    | ΓΙΟΝ | RESPONSE               |
|--------------------------|---------------|----|------|------------------------|
|                          | NE            | NA | AA   | REQUESTED <sup>1</sup> |
| Bald Eagle               |               | Χ  |      |                        |
| Red-cockaded Woodpecker  |               | X  |      |                        |
| Red Wolf                 |               | Х  |      |                        |
| American Alligator       |               | Х  |      |                        |

<sup>&</sup>lt;sup>1</sup>DETERMINATION/RESPONSE REQUESTED:

NE = no effect. This determination is appropriate when the proposed action will not directly, indirectly, or cumulatively impact, either positively or negatively, any listed, proposed, candidate species or designated/proposed critical habitat. Response Requested is optional but a Concurrence is recommended for a complete Administrative Record.

NA = not likely to adversely affect. This determination is appropriate when the proposed action is not likely to adversely impact any listed, proposed, candidate species or designated/proposed critical habitat or there may be beneficial effects to these resources. Response Requested is a Concurrence.

AA = likely to adversely affect. This determination is appropriate when the proposed action is likely to adversely impact any listed, proposed, candidate species or designated/proposed critical habitat. Response Requested for listed species is Formal Consultation. Response Requested for proposed or candidate species is Conference.

| Signature (originating station) | Date |
|---------------------------------|------|
|                                 |      |
|                                 | _    |
| Title                           |      |

| IX.   | Reviewing Ecological Services Of | ffice Evaluation: |  |
|---|----------------------------------|-------------------|--|
|   | A. Concurrence None              | concurrence       |  |
|   | B. Formal consultation require   | ed                |  |
|   | C. Conference required           | <u> </u>          |  |
|   | D. Informal conference require   | ed                |  |
| E. Remarks (attach additional pages as needed): |                                  |                   |  |
|   |                                  |                   |  |
|   |                                  |                   |  |
|   | Signature                        | Date              |  |
|   |                                  |                   |  |
|   | -<br>Title                       | <br>Office        |  |

# APPROPRIATE USE DETERMINATIONS

An appropriate use determination is the initial decision process a refuge manager follows when first considering whether or not to allow a proposed use on a refuge. The refuge manager must find a use is appropriate before undertaking a compatibility review of the use. This process clarifies and expands on the compatibility determination process by describing when refuge managers should deny a proposed use without determining compatibility. If we find a proposed use is not appropriate, we will not allow the use and will not prepare a compatibility determination.

Except for the uses noted below, the refuge manager must decide if a new or existing use is an appropriate refuge use. If an existing use is not appropriate, the refuge manager will eliminate or modify the use as expeditiously as practicable. If a new use is not appropriate, the refuge manager will deny the use without determining compatibility. Uses that have been administratively determined to be appropriate are:

- Six wildlife-dependent recreational uses As defined by the National Wildlife Refuge System Improvement Act of 1997 (Improvement Act), the six wildlife-dependent recreational uses (hunting, fishing, wildlife observation, wildlife photography, and environmental education and interpretation) are determined to be appropriate. However, the refuge manager must still determine if these uses are compatible.
- Take of fish and wildlife under State regulations States have regulations concerning take of
  wildlife that includes hunting, fishing, and trapping. We consider take of wildlife under such
  regulations appropriate. However, the refuge manager must determine if the activity is
  compatible before allowing it on a refuge.

# Statutory Authorities for this policy:

National Wildlife Refuge System Administration Act of 1966, as amended by the National Wildlife Refuge System Improvement Act of 1997, 16 U.S.C. 668dd-668ee (Administration Act). This law provides the authority for establishing policies and regulations governing refuge uses, including the authority to prohibit certain harmful activities. The Administration Act does not authorize any particular use, but rather authorizes the Secretary of the Interior to allow uses only when they are compatible and "under such regulations as he may prescribe." This law specifically identifies certain public uses that, when compatible, are legitimate and appropriate uses within the Refuge System. The law states ". . . it is the policy of the United States that . . .compatible wildlife-dependent recreation is a legitimate and appropriate general public use of the System . . .compatible wildlifedependent recreational uses are the priority general public uses of the System and shall receive priority consideration in refuge planning and management; and . . . when the Secretary determines that a proposed wildlife-dependent recreational use is a compatible use within a refuge, that activity should be facilitated . . . the Secretary shall . . . ensure that priority general public uses of the System receive enhanced consideration over other general public uses in planning and management within the System . . . . " The law also states "in administering the System, the Secretary is authorized to take the following actions: . . . issue regulations to carry out this Act." This policy implements the standards set in the Administration Act by providing enhanced consideration of priority general public uses and ensuring other public uses do not interfere with our ability to provide quality, wildlifedependent recreational uses.

Refuge Recreation Act of 1962, 16 U.S.C. 460k (Recreation Act). This law authorizes the Secretary of the Interior to "... administer such areas [of the System] or parts thereof for public recreation when in his judgment public recreation can be an appropriate incidental or secondary use." While the Recreation Act authorizes us to allow public recreation in areas of the Refuge System when the use is an "appropriate incidental or secondary use," the Improvement Act provides the Refuge System mission and includes specific directives and a clear hierarchy of public uses on the Refuge System.

Other statutes that establish refuges, including the Alaska National Interest Lands Conservation Act of 1980 (ANILCA) (16 U.S.C. 410hh - 410hh-5, 460 mm - 460mm-4, 539-539e, and 3101 - 3233; 43 U.S.C. 1631 et seq.).

Executive Orders. We must comply with Executive Order (E.O.) 11644 when allowing use of off-highway vehicles on refuges. This order requires that we designate areas as open or closed to off-highway vehicles in order to protect refuge resources, promote safety, and minimize conflict among the various refuge users; monitor the effects of these uses once they are allowed; and amend or rescind any area designation as necessary based on the information gathered. Furthermore, E.O. 11989 requires us to close areas to off highway vehicles when we determine that the use causes or will cause considerable adverse effects on the soil, vegetation, wildlife, habitat, or cultural or historic resources. Statutes, such as ANILCA, take precedence over executive orders.

#### Definitions:

# Appropriate Use

A proposed or existing use on a refuge that meets at least one of the following four conditions:

- 1) The use is a wildlife-dependent recreational use as identified in the Improvement Act.
- 2) The use contributes to fulfilling the refuge purpose(s), the Refuge System mission, or goals or objectives described in a refuge management plan approved after October 9, 1997, the date the Improvement Act was signed into law.
- 3) The use involves the take of fish and wildlife under State regulations.
- 4) The use has been found to be appropriate as specified in Section 1.11.

#### Native American

American Indians in the conterminous United States and Alaska Natives (including Aleuts, Eskimos, and Indians) who are members of federally recognized tribes.

# Priority General Public Use

A compatible wildlife-dependent recreational use of a refuge involving hunting, fishing, wildlife observation, wildlife photography, and environmental education and interpretation.

#### Quality

The criteria used to determine a quality recreational experience include:

- Promotes safety of participants, other visitors, and facilities.
- Promotes compliance with applicable laws and regulations and responsible behavior.
- Minimizes or eliminates conflicts with fish and wildlife population or habitat goals or objectives in a plan approved after 1997.
- Minimizes or eliminates conflicts with other compatible wildlife-dependent recreation.
- Minimizes conflicts with neighboring landowners.
- Promotes accessibility and availability to a broad spectrum of the American people.

- Promotes resource stewardship and conservation.
- Promotes public understanding and increases public appreciation of America's natural resources and our role in managing and protecting these resources.
- Provides reliable/reasonable opportunities to experience wildlife.
- Uses facilities that are accessible and blend into the natural setting.
- Uses visitor satisfaction to help define and evaluate programs.

# Wildlife-Dependent Recreational Use

As defined by the Improvement Act, a use of a refuge involving hunting, fishing, wildlife observation, wildlife photography, and environmental education and interpretation.

Refuge Name: Pocosin Lakes National Wildlife Refuge

Use: Access for Public Uses

This form is not required for wildlife-dependent recreational uses, take regulated by the State, or uses already described in a refuge CCP or step-down management plan approved after October 9, 1997.

| Decision Criteria:   | YES | NO |
|--|-----|----|
| (a) Do we have jurisdiction over the use?  | Х   |    |
| (b) Does the use comply with applicable laws and regulations (Federal, State, Tribal, and local)?  | X   |    |
| (c) Is the use consistent with applicable executive orders and Department and Service policies?  | х   |    |
| (d) Is the use consistent with public safety?  | Х   |    |
| (e) Is the use consistent with goals and objectives in an approved management plan or other document?  | х   |    |
| (f) Has an earlier documented analysis not denied the use or is this the first time the use has been proposed?   | Х   |    |
| (g) Is the use manageable within available budget and staff?   | Х   |    |
| (h) Will this be manageable in the future within existing resources?   | Х   |    |
| (i) Does the use contribute to the public's understanding and appreciation of the refuge's natural or cultural resources, or is the use beneficial to the refuge's natural or cultural resources?  | X   |    |
| (j) Can the use be accommodated without impairing existing wildlife-dependent recreational uses or reducing the potential to provide quality (see Section 1.6D, 603 FW 1, for description), compatible, wildlife-dependent recreation into the future? | Х   |    |

Where we do not have jurisdiction over the use [no to (a)], there is no need to evaluate it further as we cannot control the use. Uses that are illegal, inconsistent with existing policy, or unsafe [no to (b), (c), or (d)] may not be found appropriate. If the answer is "no" to any of the other questions above, we will generally not allow the use.

If indicated, the refuge manager has consulted with State fish and wildlife agencies. Yes X No \_\_\_\_

| Based on an oversis:                        | all assessment of these factors, my s      | ummary conclusion is that the proposed use   |
|---|--|--|
| No  | Appropriate                                | Appropriate <u>X</u>                         |
|   |  |  |
| Refuge Manager:                             |  | Date:  |
| If found to be <b>not</b> sign concurrence. | appropriate and the use is a "new us       | se," the refuge supervisor does not need to  |
| If an existing use i concurrence.           | s found <b>not appropriate</b> outside the | CCP process, the refuge supervisor must sign |
| If the use is found                         | appropriate use, the refuge supervise      | sor must sign concurrence.                   |
|   |  |  |
| Refuge Superviso                            | r:   | Date:  |
|   |  |  |

Refuge Name: Pocosin Lakes National Wildlife Refuge

Use: Trapping of Selected Furbearers for Nuisance Animal Management

This form is not required for wildlife-dependent recreational uses, take regulated by the State, or uses already described in a refuge CCP or step-down management plan approved after October 9, 1997.

| Decision Criteria:   | YES | NO |
|--|-----|----|
| (a) Do we have jurisdiction over the use?  | Х   |    |
| (b) Does the use comply with applicable laws and regulations (Federal, State, Tribal, and local)?  | Х   |    |
| (c) Is the use consistent with applicable executive orders and Department and Service policies?  | X   |    |
| (d) Is the use consistent with public safety?  | Х   |    |
| (e) Is the use consistent with goals and objectives in an approved management plan or other document?  | х   |    |
| (f) Has an earlier documented analysis not denied the use or is this the first time the use has been proposed?   | Х   |    |
| (g) Is the use manageable within available budget and staff?   | Х   |    |
| (h) Will this be manageable in the future within existing resources?   | Х   |    |
| (i) Does the use contribute to the public's understanding and appreciation of the refuge's natural or cultural resources, or is the use beneficial to the refuge's natural or cultural resources?  | Х   |    |
| (j) Can the use be accommodated without impairing existing wildlife-dependent recreational uses or reducing the potential to provide quality (see Section 1.6D, 603 FW 1, for description), compatible, wildlife-dependent recreation into the future? | X   |    |

Where we do not have jurisdiction over the use [no to (a)], there is no need to evaluate it further as we cannot control the use. Uses that are illegal, inconsistent with existing policy, or unsafe [no to (b), (c), or (d)] may not be found appropriate. If the answer is "no" to any of the other questions above, we will generally not allow the use.

If indicated, the refuge manager has consulted with State fish and wildlife agencies. Yes X No \_\_\_\_

| Based on an overall assessme is:                        | nt of these factors, my summary conclusion is that the proposed use  |
|---|--|
| Not Appropriate   | AppropriateX   |
| Refuge Manager:   | Date:  |
| If found to be <b>not appropriate</b> sign concurrence. | and the use is a "new use," the refuge supervisor does not need to   |
| If an existing use is found <b>not</b> a concurrence.   | appropriate outside the CCP process, the refuge supervisor must sign |
| If the use is found <b>appropriate</b>                  | use, the refuge supervisor must sign concurrence.                    |
| Refuge Supervisor:                                      | Date:  |

Refuge Name: Pocosin Lakes National Wildlife Refuge

Use: Refuge Resource Research Studies

This form is not required for wildlife-dependent recreational uses, take regulated by the State, or uses already described in a refuge CCP or step-down management plan approved after October 9, 1997.

| Decision Criteria:   | YES | NO |
|--|-----|----|
| (a) Do we have jurisdiction over the use?  | Х   |    |
| (b) Does the use comply with applicable laws and regulations (Federal, State, Tribal, and local)?  | X   |    |
| (c) Is the use consistent with applicable executive orders and Department and Service policies?  | X   |    |
| (d) Is the use consistent with public safety?  | Х   |    |
| (e) Is the use consistent with goals and objectives in an approved management plan or other document?  | х   |    |
| (f) Has an earlier documented analysis not denied the use or is this the first time the use has been proposed?   | Х   |    |
| (g) Is the use manageable within available budget and staff?   | Х   |    |
| (h) Will this be manageable in the future within existing resources?   | Х   |    |
| (i) Does the use contribute to the public's understanding and appreciation of the refuge's natural or cultural resources, or is the use beneficial to the refuge's natural or cultural resources?  | Х   |    |
| (j) Can the use be accommodated without impairing existing wildlife-dependent recreational uses or reducing the potential to provide quality (see Section 1.6D, 603 FW 1, for description), compatible, wildlife-dependent recreation into the future? | х   |    |

Where we do not have jurisdiction over the use [no to (a)], there is no need to evaluate it further as we cannot control the use. Uses that are illegal, inconsistent with existing policy, or unsafe [no to (b), (c), or (d)] may not be found appropriate. If the answer is "no" to any of the other questions above, we will generally not allow the use.

If indicated, the refuge manager has consulted with State fish and wildlife agencies. Yes X No \_\_\_\_

| Based on an overall assessment of thes is:                           | e factors, my summary conclusion is that the proposed use    |
|--|--|
| Not Appropriate  | Appropriate <u>X</u>   |
| Refuge Manager:  | Date:  |
| If found to be <b>not appropriate</b> and the υ<br>sign concurrence. | use is a "new use," the refuge supervisor does not need to   |
| If an existing use is found <b>not appropria</b> concurrence.        | ate outside the CCP process, the refuge supervisor must sign |
| If the use is found appropriate use, the                             | refuge supervisor must sign concurrence.                     |
| Refuge Supervisor:   | Date:  |
|  |  |

Refuge Name: Pocosin Lakes National Wildlife Refuge

Use: Cooperative Farming Program

This form is not required for wildlife-dependent recreational uses, take regulated by the State, or uses already described in a refuge CCP or step-down management plan approved after October 9, 1997.

| Decision Criteria:   | YES | NO |
|--|-----|----|
| (a) Do we have jurisdiction over the use?  | Х   |    |
| (b) Does the use comply with applicable laws and regulations (Federal, State, Tribal, and local)?  | Х   |    |
| (c) Is the use consistent with applicable executive orders and Department and Service policies?  | X   |    |
| (d) Is the use consistent with public safety?  | Х   |    |
| (e) Is the use consistent with goals and objectives in an approved management plan or other document?  | х   |    |
| (f) Has an earlier documented analysis not denied the use or is this the first time the use has been proposed?   | Х   |    |
| (g) Is the use manageable within available budget and staff?   | Х   |    |
| (h) Will this be manageable in the future within existing resources?   | Х   |    |
| (i) Does the use contribute to the public's understanding and appreciation of the refuge's natural or cultural resources, or is the use beneficial to the refuge's natural or cultural resources?  | Х   |    |
| (j) Can the use be accommodated without impairing existing wildlife-dependent recreational uses or reducing the potential to provide quality (see Section 1.6D, 603 FW 1, for description), compatible, wildlife-dependent recreation into the future? | X   |    |

Where we do not have jurisdiction over the use [no to (a)], there is no need to evaluate it further as we cannot control the use. Uses that are illegal, inconsistent with existing policy, or unsafe [no to (b), (c), or (d)] may not be found appropriate. If the answer is "no" to any of the other questions above, we will generally not allow the use.

If indicated, the refuge manager has consulted with State fish and wildlife agencies. Yes X No \_\_\_\_

| Based on an overall assessment of these factors, my summary conclusion is that the proposed is: |                                | factors, my summary conclusion is that the proposed use  |
|---|--------------------------------|--|
| Not   | Appropriate                    | Appropriate <u>X</u>                                     |
| Refuge Manager:_  |                                | Date:  |
| If found to be <b>not</b> sign concurrence.   | appropriate and the use        | e is a "new use," the refuge supervisor does not need to |
| If an existing use i concurrence.   | s found <b>not appropriate</b> | outside the CCP process, the refuge supervisor must sign |
| If the use is found   | appropriate use, the re        | fuge supervisor must sign concurrence.                   |
| Refuge Superviso  | r:                             | Date:  |

Refuge Name: Pocosin Lakes National Wildlife Refuge

Use: Commercial Photography

This form is not required for wildlife-dependent recreational uses, take regulated by the State, or uses already described in a refuge CCP or step-down management plan approved after October 9, 1997.

| Decision Criteria:   | YES | NO |
|--|-----|----|
| (a) Do we have jurisdiction over the use?  | Х   |    |
| (b) Does the use comply with applicable laws and regulations (Federal, State, Tribal, and local)?  | Х   |    |
| (c) Is the use consistent with applicable executive orders and Department and Service policies?  | X   |    |
| (d) Is the use consistent with public safety?  | Х   |    |
| (e) Is the use consistent with goals and objectives in an approved management plan or other document?  | х   |    |
| (f) Has an earlier documented analysis not denied the use or is this the first time the use has been proposed?   | Х   |    |
| (g) Is the use manageable within available budget and staff?   | Х   |    |
| (h) Will this be manageable in the future within existing resources?   | Х   |    |
| (i) Does the use contribute to the public's understanding and appreciation of the refuge's natural or cultural resources, or is the use beneficial to the refuge's natural or cultural resources?  | Х   |    |
| (j) Can the use be accommodated without impairing existing wildlife-dependent recreational uses or reducing the potential to provide quality (see Section 1.6D, 603 FW 1, for description), compatible, wildlife-dependent recreation into the future? | X   |    |

Where we do not have jurisdiction over the use [no to (a)], there is no need to evaluate it further as we cannot control the use. Uses that are illegal, inconsistent with existing policy, or unsafe [no to (b), (c), or (d)] may not be found appropriate. If the answer is "no" to any of the other questions above, we will generally not allow the use.

If indicated, the refuge manager has consulted with State fish and wildlife agencies. Yes X No \_\_\_\_

| , my summary conclusion is that the proposed use    |
|---|
| Appropriate <u>X</u>                                |
| Date:   |
| new use," the refuge supervisor does not need to    |
| de the CCP process, the refuge supervisor must sign |
| upervisor must sign concurrence.                    |
| Date:   |
|   |

Refuge Name: Pocosin Lakes National Wildlife Refuge

Use: Commercial Tours and Guiding

This form is not required for wildlife-dependent recreational uses, take regulated by the State, or uses already described in a refuge CCP or step-down management plan approved after October 9, 1997.

| Decision Criteria:   | YES | NO |
|--|-----|----|
| (a) Do we have jurisdiction over the use?  | Х   |    |
| (b) Does the use comply with applicable laws and regulations (Federal, State, Tribal, and local)?  | X   |    |
| (c) Is the use consistent with applicable executive orders and Department and Service policies?  | х   |    |
| (d) Is the use consistent with public safety?  | Х   |    |
| (e) Is the use consistent with goals and objectives in an approved management plan or other document?  | х   |    |
| (f) Has an earlier documented analysis not denied the use or is this the first time the use has been proposed?   | Х   |    |
| (g) Is the use manageable within available budget and staff?   | Х   |    |
| (h) Will this be manageable in the future within existing resources?   | Х   |    |
| (i) Does the use contribute to the public's understanding and appreciation of the refuge's natural or cultural resources, or is the use beneficial to the refuge's natural or cultural resources?  | X   |    |
| (j) Can the use be accommodated without impairing existing wildlife-dependent recreational uses or reducing the potential to provide quality (see Section 1.6D, 603 FW 1, for description), compatible, wildlife-dependent recreation into the future? | Х   |    |

Where we do not have jurisdiction over the use [no to (a)], there is no need to evaluate it further as we cannot control the use. Uses that are illegal, inconsistent with existing policy, or unsafe [no to (b), (c), or (d)] may not be found appropriate. If the answer is "no" to any of the other questions above, we will generally not allow the use.

If indicated, the refuge manager has consulted with State fish and wildlife agencies. Yes X No \_\_\_\_

| Based on an overa<br>is:                    | ed on an overall assessment of these factors, my summary conclusion is that the proposed use |  |  |  |  |
|---|--|--|--|--|--|
| Not   | Appropriate  | Appropriate <u>X</u>                                     |  |  |  |
| Refuge Manager:                             |  | Date:  |  |  |  |
| If found to be <b>not</b> sign concurrence. | appropriate and the use  | is a "new use," the refuge supervisor does not need to   |  |  |  |
| If an existing use i concurrence.           | s found <b>not appropriate</b>   | outside the CCP process, the refuge supervisor must sign |  |  |  |
| If the use is found                         | appropriate use, the ref   | uge supervisor must sign concurrence.                    |  |  |  |
| Refuge Superviso                            | r:   | Date:  |  |  |  |

Refuge Name: Pocosin Lakes National Wildlife Refuge

Use: Wood and Reed Gathering and Cutting

This form is not required for wildlife-dependent recreational uses, take regulated by the State, or uses already described in a refuge CCP or step-down management plan approved after October 9, 1997.

| Decision Criteria:   | YES | NO |
|--|-----|----|
| (a) Do we have jurisdiction over the use?  | Х   |    |
| (b) Does the use comply with applicable laws and regulations (Federal, State, Tribal, and local)?  | X   |    |
| (c) Is the use consistent with applicable executive orders and Department and Service policies?  | х   |    |
| (d) Is the use consistent with public safety?  | Х   |    |
| (e) Is the use consistent with goals and objectives in an approved management plan or other document?  | х   |    |
| (f) Has an earlier documented analysis not denied the use or is this the first time the use has been proposed?   | Х   |    |
| (g) Is the use manageable within available budget and staff?   | Х   |    |
| (h) Will this be manageable in the future within existing resources?   | Х   |    |
| (i) Does the use contribute to the public's understanding and appreciation of the refuge's natural or cultural resources, or is the use beneficial to the refuge's natural or cultural resources?  | X   |    |
| (j) Can the use be accommodated without impairing existing wildlife-dependent recreational uses or reducing the potential to provide quality (see Section 1.6D, 603 FW 1, for description), compatible, wildlife-dependent recreation into the future? | Х   |    |

Where we do not have jurisdiction over the use [no to (a)], there is no need to evaluate it further as we cannot control the use. Uses that are illegal, inconsistent with existing policy, or unsafe [no to (b), (c), or (d)] may not be found appropriate. If the answer is "no" to any of the other questions above, we will generally not allow the use.

If indicated, the refuge manager has consulted with State fish and wildlife agencies. Yes X No \_\_\_\_

| Based on an overall assessment of these factors, my summary conclusion is that the proposed use s: |   |  |  |  |
|--|---|--|--|--|
| Not Appropriate  | Appropriate X   |  |  |  |
| Refuge Manager:  | Date:   |  |  |  |
| If found to be <b>not appropriate</b> and the us sign concurrence.                                 | se is a "new use," the refuge supervisor does not need to   |  |  |  |
| If an existing use is found <b>not appropriat</b> concurrence.                                     | te outside the CCP process, the refuge supervisor must sign |  |  |  |
| If the use is found appropriate use, the re  | efuge supervisor must sign concurrence.                     |  |  |  |
| Refuge Supervisor:   | Date:   |  |  |  |

Refuge Name: Pocosin Lakes National Wildlife Refuge

Use: Berry Picking

This form is not required for wildlife-dependent recreational uses, take regulated by the State, or uses already described in a refuge CCP or step-down management plan approved after October 9, 1997.

| Decision Criteria:   | YES | NO |
|--|-----|----|
| (a) Do we have jurisdiction over the use?  | Х   |    |
| (b) Does the use comply with applicable laws and regulations (Federal, State, Tribal, and local)?  | Х   |    |
| (c) Is the use consistent with applicable executive orders and Department and Service policies?  | Х   |    |
| (d) Is the use consistent with public safety?  | Х   |    |
| (e) Is the use consistent with goals and objectives in an approved management plan or other document?  |     | Х  |
| (f) Has an earlier documented analysis not denied the use or is this the first time the use has been proposed?   | Х   |    |
| (g) Is the use manageable within available budget and staff?   | Х   |    |
| (h) Will this be manageable in the future within existing resources?   | Х   |    |
| (i) Does the use contribute to the public's understanding and appreciation of the refuge's natural or cultural resources, or is the use beneficial to the refuge's natural or cultural resources?  |     | Х  |
| (j) Can the use be accommodated without impairing existing wildlife-dependent recreational uses or reducing the potential to provide quality (see Section 1.6D, 603 FW 1, for description), compatible, wildlife-dependent recreation into the future? | Х   |    |

Where we do not have jurisdiction over the use [no to (a)], there is no need to evaluate it further as we cannot control the use. Uses that are illegal, inconsistent with existing policy, or unsafe [no to (b), (c), or (d)] may not be found appropriate. If the answer is "no" to any of the other questions above, we will generally not allow the use.

If indicated, the refuge manager has consulted with State fish and wildlife agencies. Yes X No \_\_\_\_

| Based on an overall assessment of these fact is:                       | tors, my summary conclusion is that the proposed use    |
|--|---|
| Not Appropriate X  | Appropriate   |
| Refuge Manager:  | Date:   |
| If found to be <b>not appropriate</b> and the use is sign concurrence. | a "new use," the refuge supervisor does not need to     |
| If an existing use is found <b>not appropriate</b> ou concurrence.     | utside the CCP process, the refuge supervisor must sign |
| If the use is found appropriate use, the refug                         | e supervisor must sign concurrence.                     |
| Refuge Supervisor:   | Date:   |

A compatibility determination is required before the use may be allowed.

### FINDING OF APPROPRIATENESS OF A REFUGE USE

Refuge Name: Pocosin Lakes National Wildlife Refuge

Use: Pine Straw Gathering

This form is not required for wildlife-dependent recreational uses, take regulated by the State, or uses already described in a refuge CCP or step-down management plan approved after October 9, 1997.

| Decision Criteria:   | YES | NO |
|--|-----|----|
| (a) Do we have jurisdiction over the use?  | Х   |    |
| (b) Does the use comply with applicable laws and regulations (Federal, State, Tribal, and local)?  | X   |    |
| (c) Is the use consistent with applicable executive orders and Department and Service policies?  | X   |    |
| (d) Is the use consistent with public safety?  | Х   |    |
| (e) Is the use consistent with goals and objectives in an approved management plan or other document?  |     | X  |
| (f) Has an earlier documented analysis not denied the use or is this the first time the use has been proposed?   | X   |    |
| (g) Is the use manageable within available budget and staff?   | Х   |    |
| (h) Will this be manageable in the future within existing resources?   | Х   |    |
| (i) Does the use contribute to the public's understanding and appreciation of the refuge's natural or cultural resources, or is the use beneficial to the refuge's natural or cultural resources?  |     | Х  |
| (j) Can the use be accommodated without impairing existing wildlife-dependent recreational uses or reducing the potential to provide quality (see Section 1.6D, 603 FW 1, for description), compatible, wildlife-dependent recreation into the future? | Х   |    |

Where we do not have jurisdiction over the use [no to (a)], there is no need to evaluate it further as we cannot control the use. Uses that are illegal, inconsistent with existing policy, or unsafe [no to (b), (c), or (d)] may not be found appropriate. If the answer is "no" to any of the other questions above, we will generally not allow the use.

If indicated, the refuge manager has consulted with State fish and wildlife agencies. Yes X No \_\_\_\_

When the refuge manager finds the use appropriate based on sound professional judgment, the refuge manager must justify the use in writing on an attached sheet and obtain the refuge supervisor's concurrence.

| Based on an overall assessment of these fais:                       | actors, my summary conclusion is that the proposed use   |
|---|--|
| Not Appropriate X   | Appropriate  |
| Refuge Manager:   | Date:  |
| If found to be <b>not appropriate</b> and the use sign concurrence. | is a "new use," the refuge supervisor does not need to   |
| If an existing use is found <b>not appropriate</b> concurrence.     | outside the CCP process, the refuge supervisor must sign |
| If the use is found appropriate use, the ref                        | uge supervisor must sign concurrence.                    |
| Refuge Supervisor:  | Date:  |
| A compatibility determination is require                            | d before the use may be allowed.                         |

Section C. Appendices

### FINDING OF APPROPRIATENESS OF A REFUGE USE

Refuge Name: Pocosin Lakes National Wildlife Refuge

Use: Bee Keeping

This form is not required for wildlife-dependent recreational uses, take regulated by the State, or uses already described in a refuge CCP or step-down management plan approved after October 9, 1997.

| Decision Criteria:   | YES | NO |
|--|-----|----|
| (a) Do we have jurisdiction over the use?  | Х   |    |
| (b) Does the use comply with applicable laws and regulations (Federal, State, Tribal, and local)?  | X   |    |
| (c) Is the use consistent with applicable executive orders and Department and Service policies?  | х   |    |
| (d) Is the use consistent with public safety?  | Х   |    |
| (e) Is the use consistent with goals and objectives in an approved management plan or other document?  |     | X  |
| (f) Has an earlier documented analysis not denied the use or is this the first time the use has been proposed?   | х   |    |
| (g) Is the use manageable within available budget and staff?   | Х   |    |
| (h) Will this be manageable in the future within existing resources?   | Х   |    |
| (i) Does the use contribute to the public's understanding and appreciation of the refuge's natural or cultural resources, or is the use beneficial to the refuge's natural or cultural resources?  |     | X  |
| (j) Can the use be accommodated without impairing existing wildlife-dependent recreational uses or reducing the potential to provide quality (see Section 1.6D, 603 FW 1, for description), compatible, wildlife-dependent recreation into the future? | Х   |    |

Where we do not have jurisdiction over the use [no to (a)], there is no need to evaluate it further as we cannot control the use. Uses that are illegal, inconsistent with existing policy, or unsafe [no to (b), (c), or (d)] may not be found appropriate. If the answer is "no" to any of the other questions above, we will generally not allow the use.

If indicated, the refuge manager has consulted with State fish and wildlife agencies. Yes X No \_\_\_\_

When the refuge manager finds the use appropriate based on sound professional judgment, the refuge manager must justify the use in writing on an attached sheet and obtain the refuge supervisor's concurrence.

| Based on an overall assessment of these is:                         | factors, my summary conclusion is that the proposed use  |
|---|--|
| Not Appropriate X   | Appropriate  |
| Refuge Manager:   | Date:  |
| If found to be <b>not appropriate</b> and the use sign concurrence. | e is a "new use," the refuge supervisor does not need to |
| If an existing use is found <b>not appropriate</b> concurrence.     | outside the CCP process, the refuge supervisor must sign |
| If the use is found appropriate use, the re                         | fuge supervisor must sign concurrence.                   |
| Refuge Supervisor:  | Date:  |

A compatibility determination is required before the use may be allowed.

### FINDING OF APPROPRIATENESS OF A REFUGE USE

Refuge Name: Pocosin Lakes National Wildlife Refuge

Use: Meetings of Non-Service Agencies and Organizations

This form is not required for wildlife-dependent recreational uses, take regulated by the State, or uses already described in a refuge CCP or step-down management plan approved after October 9, 1997.

| Decision Criteria:   | YES | NO |
|--|-----|----|
| (a) Do we have jurisdiction over the use?  | Х   |    |
| (b) Does the use comply with applicable laws and regulations (Federal, State, Tribal, and local)?  | X   |    |
| (c) Is the use consistent with applicable executive orders and Department and Service policies?  | х   |    |
| (d) Is the use consistent with public safety?  | Х   |    |
| (e) Is the use consistent with goals and objectives in an approved management plan or other document?  | х   |    |
| (f) Has an earlier documented analysis not denied the use or is this the first time the use has been proposed?   | Х   |    |
| (g) Is the use manageable within available budget and staff?   | Х   |    |
| (h) Will this be manageable in the future within existing resources?   | Х   |    |
| (i) Does the use contribute to the public's understanding and appreciation of the refuge's natural or cultural resources, or is the use beneficial to the refuge's natural or cultural resources?  | X   |    |
| (j) Can the use be accommodated without impairing existing wildlife-dependent recreational uses or reducing the potential to provide quality (see Section 1.6D, 603 FW 1, for description), compatible, wildlife-dependent recreation into the future? | Х   |    |

Where we do not have jurisdiction over the use [no to (a)], there is no need to evaluate it further as we cannot control the use. Uses that are illegal, inconsistent with existing policy, or unsafe [no to (b), (c), or (d)] may not be found appropriate. If the answer is "no" to any of the other questions above, we will generally not allow the use.

If indicated, the refuge manager has consulted with State fish and wildlife agencies. Yes X No \_\_\_\_

When the refuge manager finds the use appropriate based on sound professional judgment, the refuge manager must justify the use in writing on an attached sheet and obtain the refuge supervisor's concurrence.

| Based on an overall assessment of these is:                         | factors, my summary conclusion is that the proposed use  |
|---|--|
| Not Appropriate   | Appropriate <u>X</u>                                     |
| Refuge Manager:   | Date:  |
| If found to be <b>not appropriate</b> and the use sign concurrence. | e is a "new use," the refuge supervisor does not need to |
| If an existing use is found <b>not appropriate</b> concurrence.     | outside the CCP process, the refuge supervisor must sign |
| If the use is found appropriate use, the re                         | fuge supervisor must sign concurrence.                   |
| Refuge Supervisor:  | Date:  |

A compatibility determination is required before the use may be allowed.

### FINDING OF APPROPRIATENESS OF A REFUGE USE

Refuge Name: Pocosin Lakes National Wildlife Refuge

Use: Group ATV Ride on Northwest Fork Road ATV Trail

This form is not required for wildlife-dependent recreational uses, take regulated by the State, or uses already described in a refuge CCP or step-down management plan approved after October 9, 1997.

| Decision Criteria:   | YES | NO |
|--|-----|----|
| (a) Do we have jurisdiction over the use?  | Х   |    |
| (b) Does the use comply with applicable laws and regulations (Federal, State, Tribal, and local)?  | X   |    |
| (c) Is the use consistent with applicable executive orders and Department and Service policies?  | х   |    |
| (d) Is the use consistent with public safety?  | Х   |    |
| (e) Is the use consistent with goals and objectives in an approved management plan or other document?  | х   |    |
| (f) Has an earlier documented analysis not denied the use or is this the first time the use has been proposed?   | Х   |    |
| (g) Is the use manageable within available budget and staff?   | Х   |    |
| (h) Will this be manageable in the future within existing resources?   | Х   |    |
| (i) Does the use contribute to the public's understanding and appreciation of the refuge's natural or cultural resources, or is the use beneficial to the refuge's natural or cultural resources?  |     | Х  |
| (j) Can the use be accommodated without impairing existing wildlife-dependent recreational uses or reducing the potential to provide quality (see Section 1.6D, 603 FW 1, for description), compatible, wildlife-dependent recreation into the future? | Х   |    |

Where we do not have jurisdiction over the use [no to (a)], there is no need to evaluate it further as we cannot control the use. Uses that are illegal, inconsistent with existing policy, or unsafe [no to (b), (c), or (d)] may not be found appropriate. If the answer is "no" to any of the other questions above, we will generally not allow the use.

If indicated, the refuge manager has consulted with State fish and wildlife agencies. Yes X No \_\_\_\_

When the refuge manager finds the use appropriate based on sound professional judgment, the refuge manager must justify the use in writing on an attached sheet and obtain the refuge supervisor's concurrence.

| se factors, my summary conclusion is that the proposed use    |
|---|
| Appropriate X   |
|   |
| Date:   |
| use is a "new use," the refuge supervisor does not need to    |
| iate outside the CCP process, the refuge supervisor must sign |
| e refuge supervisor must sign concurrence.                    |
| Date:   |
|   |

A compatibility determination is required before the use may be allowed.

### **COMPATIBILITY DETERMINATIONS**

### **Pocosin Lakes National Wildlife Refuge Compatibility Determination**

**Uses:** The following uses were considered for compatibility determination reviews: 1) hunting; 2) fishing; 3) wildlife observation and photography; 4) environmental education and interpretation; 5) access for public uses; 6) trapping of selected furbearers and feral hogs for nuisance animal management; 7) refuge resource research studies; 8) cooperative farming program; 9) commercial photography; 10) commercial tours and guiding; 11) wood and reed gathering and cutting; and 12) meetings of non-service agencies and organizations. A description and the anticipated biological impacts for each use are addressed separately in this compatibility determination.

Refuge Name: Pocosin Lakes National Wildlife Refuge.

Date Established: 1963

**Establishing and Acquisition Authorities:** 16 U.S.C. Sec. 664 (Migratory Bird Conservation Act of 1929), 16 U.S.C. Sec 3901 (b) 100 Stat. 3583 (Emergency Wetland Resources Act of 1986), and 16 U.S.C. Sec 742f (a) (4) (Fish and Wildlife Act of 1956)

**Refuge Purpose:** The purpose of Pocosin Lakes National Wildlife Refuge, as reflected in the refuge's authorizing legislation, is to protect and conserve migratory birds, and other wildlife resources through the protection of wetlands, in accordance with the following laws:

...for use as an inviolate sanctuary, or for any other management purpose, for migratory birds... 16 U.S.C. Sec. 664 (Migratory Bird Conservation Act of 1929);

...for the conservation of the wetlands of the Nation in order to maintain the public benefits they provide and to help fulfill international obligations contained in various migratory bird treaties and conventions... 16 U.S.C. Sec 3901 (b) 100 Stat. 3583 (Emergency Wetland Resources Act of 1986);

...for the development, advancement, management, conservation, and protection of fish and wildlife resources... 16 U.S.C. Sec 742f (a) (4) (Fish and Wildlife Act of 1956); and

...for the benefit of the United States Fish and Wildlife Service in performing its activities and services. Such acceptance may be subject to the terms of any restriction or affirmative covenant or condition of servitude... 16 U.S.C. Sec 742f (a) (4) (Fish and Wildlife Act of 1956).

The refuge's purpose and importance to migratory birds, particularly waterfowl, is: *To conserve* wintering habitat for waterfowl and wintering and production habitat for wood ducks to meet the habitat goals presented in the Ten-Year Waterfowl Habitat Acquisition Plan and the North American Waterfowl Management Plan.

### **National Wildlife Refuge System Mission:**

The mission of the System, as defined by the National Wildlife Refuge System Improvement Act of 1997, is:

... to administer a national network of lands and waters for the conservation, management, and where appropriate, restoration of the fish, wildlife and plant resources and their habitats within the United States for the benefit of present and future generations of Americans.

### Other Applicable Laws, Regulations, and Policies:

Antiquities Act of 1906 (34 Stat. 225)

Migratory Bird Treaty Act of 1918 (15 U.S.C. 703-711; 40 Stat. 755)

Migratory Bird Conservation Act of 1929 (16 U.S.C. 715r; 45 Stat. 1222)

Migratory Bird Hunting Stamp Act of 1934 (16 U.S.C. 718-178h; 48 Stat. 451)

Criminal Code Provisions of 1940 (18 U.S.C. 41)

Bald and Golden Eagle Protection Act (16 U.S.C. 668-668d; 54 Stat. 250)

Refuge Trespass Act of June 25, 1948 (18 U.S.C. 41; 62 Stat. 686)

Fish and Wildlife Act of 1956 (16 U.S.C. 742a-742j; 70 Stat.1119)

Refuge Recreation Act of 1962 (16 U.S.C. 460k-460k-4; 76 Stat. 653)

Wilderness Act (16 U.S.C. 1131; 78 Stat. 890)

Land and Water Conservation Fund Act of 1965

National Historic Preservation Act of 1966, as amended (16 U.S.C. 470, et seq.; 80 Stat. 915)

National Wildlife Refuge System Administration Act of 1966 (16 U.S.C. 668dd, 668ee; 80 Stat. 927)

National Environmental Policy Act of 1969, NEPA (42 U.S.C. 4321, et seq; 83 Stat. 852)

Use of Off-Road Vehicles on Public Lands (Executive Order 11644, as amended by

Executive Order 10989)

Endangered Species Act of 1973 (16 U.S.C. 1531 et seq; 87 Stat. 884)

Refuge Revenue Sharing Act of 1935, as amended in 1978 (16 U.S.C. 715s; 92 Stat. 1319)

National Wildlife Refuge Regulations for the Most Recent Fiscal Year (50 CFR

Subchapter C; 43 CFR 3101.3-3)

Emergency Wetlands Resources Act of 1986 (S.B. 740)

North American Wetlands Conservation Act of 1990

Food Security Act (Farm Bill) of 1990 as amended (HR 2100)

Property Clause of the U.S. Constitution Article IV 3, Clause 2

Commerce Clause of the U.S. Constitution Article 1, Section 8

The National Wildlife Refuge System Improvement Act of 1997 (Public Law 105-57, USC668dd)

Executive Order 12996, Management and General Public Use of the National Wildlife Refuge System. March 25, 1996

Title 50, Code of Federal Regulations, Parts 25-33

Archaeological Resources Protection Act of 1979

Native American Graves Protection and Repatriation Act of 1990

Compatibility determinations for each use listed were considered separately. Although the preceding sections (from Uses through Other Applicable Laws, Regulations, and Policies) are only written once for brevity, they are part of each descriptive use and become part of that compatibility determination if considered separately.

**Use:** Hunting

**Description of Use:** The refuge is a mixture of pocosins (shrub wetlands), forest blocks of pine and hardwoods, marshes, managed wetlands (moist-soil areas), and interconnected streams and ditches. The pocosins have bay species (red bay, sweetbay, loblolly bay), gallberry, sweet gallberry, sweet pepperbush, fetterbush, river cane, and pond pine. The forests have a great variety of tree species that includes bald cypress, tupelo gum, oaks, black gum, elm, Carolina ash, and willow. This rich forested wetland provides good habitat for a number of game species, including white-tailed deer, black bear, squirrel, raccoon, woodcock, and waterfowl.

Many of the local residents enjoy an informal, rural lifestyle that includes frequent recreational use of the area's natural resources. Hunting and fishing have been, and continue to be, popular uses of refuge lands. The refuge has permitted hunting since 1970 on the Pungo Unit, when the Service first approved hunting on that part of the refuge. Hunting has been allowed on the Pocosin Lakes part of the refuge since 1991, soon after establishment. The administration, as well as special regulations for hunting, has changed over time but the majority of the program has remained unchanged.

This use includes the take of big game (deer), migratory birds (ducks, geese, tundra swans, mourning doves, woodcock, rails, and snipe) and upland game (quail, squirrel, rabbit, raccoon, opossum, fox, beaver, and nutria) in accordance with state and refuge regulations. Feral hogs, an invasive species like nutria, appear to be increasing in number. The hunting/take of feral hogs is also included in this use. All hunts will fall within the framework of the State's open seasons and follow State regulations (except for minor variances for special refuge permit-only hunts that are coordinated with the State). Refuge-specific regulations are more restrictive than State regulations to ensure compatibility. The staff reviews refuge-specific regulations annually and incorporates them into the refuge hunting brochure. The comprehensive conservation plan will increase law enforcement presence during hunting seasons; will evaluate the hunt program annually; and will modify seasons, hunt areas, or regulations, if necessary.

**Availability of Resources:** Based on a review of the refuge's budget allocated for this activity, there is adequate funding to ensure compatibility and to administer this use at its current level. A permanent, full-time law enforcement officer and public use specialist are needed to assist with the hunting program administration and visitor services.

Anticipated Impacts of the Use: The deer herd has expanded and increased substantially since the refuge was established. Prior to refuge establishment, this portion of Tyrell, Washington, and Hyde Counties was subject to heavy deer hunting pressure with pursuit hounds and moderate poaching activity that maintained the deer herd at low levels. Following refuge establishment and initiation of an effective wildlife law enforcement program, the deer herd has increased substantially in and around the refuge. The refuge's pocosin, marsh, and forest habitats, combined with commercially harvested forests and agricultural fields adjacent to the refuge, provide ideal habitat conditions for white-tailed deer.

Harvest management of big game (white-tailed deer) is the art of combining wildlife science and landowner objectives for the attainment of a specific management goal. Refuge hunt plan objectives should determine harvest management strategies. A complete analysis of biological data should determine the objectives. Specific harvest objectives allow the setting of hunting regulations. The refuge staff will thoroughly evaluate the results of each hunting season to ensure that the harvest management program remains dynamic and responsive to an evolving management environment (Bookhout 1994).

Harvest management of upland small game and furbearers (squirrel, rabbit, raccoon, opossum, and beaver) is considerably different from that of both big game and migratory birds. Current literature suggests that user take (<50 percent of total mortality) of most upland game is compensatory; that factors, such as immigration from adjacent areas and density-dependent production, operate in most upland game populations; and that hunting does not significantly impact populations. Hunting is substituted for natural mortality. Production of large, annual surpluses of young allows for lengthy seasons and generous bag limits with little concern for over-harvest and minimal chance of population impacts in most areas (Bookhout 1994).

Harvest management of migratory birds (ducks, woodcock) is more difficult to assess. Migratory bird regulations are established at the Federal level each year following a series of meetings involving both State and Federal biologists. Harvest guidelines are based on population survey data with regulations that are subject to change each year, including bag limits, season lengths, and framework dates (Bookhout 1994). Schmidt (1993) states, "In general, all studies have demonstrated a high degree of compensation of hunting mortality by other 'natural' mortality factors for harvest levels experienced to date." He also reports, "The proportion of waterfowl populations subject to hunting on refuges is very low, thus hunting is not likely to have an adverse impact on the status of any recognized waterfowl population in North America."

The refuge's great variety and abundance of high-quality wetland areas provide outstanding habitat for a variety of wading birds. Primary species include the great blue heron, little blue heron, green heron, cattle egret, snowy egret, great egret, American bittern, Virginia rail, and king rail. Similar to wading birds, the area's habitat for neotropical migratory birds is outstanding. Neotropical migratory birds use the interior hardwood forested areas and edges. Disturbance to these birds will be minimal and temporary as the staff will alter habitat slightly for the betterment of these species.

Based on available information, biologists have not documented any threatened or endangered species, other than the red-cockaded woodpecker, red wolf, and bald eagle, on Pocosin Lakes National Wildlife Refuge. It is anticipated that the current levels and expected future levels of hunting or other wildlife-dependent recreation activities will not directly, indirectly, or cumulatively impact any listed, proposed, or candidate species or designated/proposed critical habitat. Data gathered from future biological surveys regarding the importance or potential importance of the refuge to threatened or endangered species or critical habitat (or proposed threatened, endangered, or critical habitat) could result in changes to public use activities across time; however, these changes will have no effect on listed species.

Incidental taking of other wildlife species, either illegally or unintentionally, may occur with any consumptive use program. At current and anticipated public use levels, incidental take will be small and will not directly or cumulatively impact current or future populations of wildlife either on this refuge or in the surrounding areas. Implementation of an effective law enforcement program and development of site-specific refuge regulations and special conditions will eliminate most incidental take problems.

|   | ······································        |
|---|---|
|   | _ Use is Not Compatible                       |
| Χ | Use is Compatible with Following Stipulations |

Determination (check one below).

**Stipulations Necessary to Ensure Compatibility:** The refuge permits hunting in accordance with State of North Carolina regulations and licensing requirements. An Environmental Assessment is on file at the refuge headquarters as part of the Hunting Plan. Upon completion of the comprehensive conservation plan, the staff will update the Hunting Plan. The following stipulations are necessary to ensure the refuge hunting program is compatible with refuge purposes.

- Migratory bird hunting is prohibited on the Pungo Unit.
- No hunting disturbance is allowed on the Pungo Unit during the wintering waterfowl season.
- Vehicles are restricted to designated refuge roads and parking lots.
- Firearms, bows, and other weapons are prohibited except during designated hunting seasons.
- Hunting deer with dogs is not allowed on the refuge due to disturbance to non-target species.

All hunts are designed to provide quality user opportunities based upon known wildlife population levels and biological parameters. Hunt season dates and bag limits will be adjusted, as needed, to achieve balanced wildlife population levels within carrying capacities, regardless of impacts to user opportunities.

As the staff collects additional data and develops a long-range hunt plan, it could implement additional refuge-specific regulations. These regulations could include, but may not be limited to, season dates that differ from those in surrounding state zones, refuge permit requirements, and closed areas on a permanent or seasonal basis. The objectives of the regulations may be to reduce disturbance to specific wildlife species or habitats, such as bird rookeries, wintering waterfowl, or threatened and endangered species, to allow hunting when staff is available to administer the program, or to provide for public safety.

**Justification:** Hunting is compatible with the purposes for which the refuge was established and the mission of the National Wildlife Refuge System. It is one of the public use recreational activities that the 1997 National Wildlife Refuge System Improvement Act specifically identifies as a use to be allowed where possible on refuges. The refuge uses the hunting of deer and other species as management tools to protect the diverse ecosystem.

| Mandatory 15-Year Re-evalu | uation Date: | <br> |
|----------------------------|--------------|------|
|                            |              |      |
|                            |              |      |
|                            |              |      |

Use: Fishing

**Description of Use:** Sport fishing is a common public use on the State waters, such as creeks, rivers, bays, and sounds. Fishing on the refuge includes fishing in these waters from the shorelines located on the Pocosin Lakes National Wildlife Refuge and in lakes, canals, and impoundments on the refuge. Fish creel limits, boating safety, and license requirements are in accordance with State of North Carolina regulations. The State maintains public boat ramps for small boats on streams adjacent to the refuge. Development of more public access to the water on and adjacent to the refuge will allow the public to utilize these important fishery resources. As identified in the comprehensive conservation plan, the refuge will provide additional access to the banks, conduct creel surveys, and perform water quality analyses in order to provide a quality fishing experience.

**Availability of Resources:** Based on a review of the refuge's budget allocated for this activity, there is adequate funding to ensure compatibility and to administer the use at its current level.

Anticipated Impacts of the Use: Recreational fishing should not adversely affect the fisheries resource, wildlife resource, endangered species, or any other natural resource of the refuge. There may be some limited disturbance to certain species of wildlife and some trampling of vegetation; however, this should be short-lived and relatively minor and will not negatively impact wetland values on the refuge. If the refuge identifies wildlife disturbance at these sites as a problem in future years, it will close the areas during sensitive seasons to eliminate this concern.

Improvement of access will create some disturbance to the natural environment during construction and lead to increased public use on the State and refuge waters. The refuge will carry out all construction activities with appropriate permits under Section 404 of the Clean Water Act and after State Historic Preservation Officer review of cultural resources. Engineers will incorporate soil stabilization features into the design of access points to minimize any future soil erosion potential and contractors would use sediment retention barriers during access improvement. Public use of the waters will increase as a result of improved access, but the level of use will not be expected to cause detrimental wildlife disturbance. Law enforcement activities will control the problems associated with littering and illegal take of fish. Providing information to refuge visitors about rules and regulations, along with increased law enforcement patrol, will keep these negative impacts to a minimum.

|   | _ Use is Not Compatible                       |
|---|---|
| Χ | Use is Compatible with Following Stipulations |

Determination (check one below).

Stipulations Necessary to Ensure Compatibility: Conflicts between fishermen and hunters or other visitors using the refuge for non-consumptive wildlife recreation have not been a problem in the past and are not expected to be a problem in the future. A continued law enforcement presence can minimize associated violations, such as taking under-sized fish, open fires, and littering. Upon completion of the comprehensive conservation plan, the refuge staff will update the Fishing Plan. The following stipulations will help ensure the refuge fishing program is compatible with refuge purposes:

- All fishing tackle will have to be attended at all times.
- Leaving boats on the refuge overnight will be prohibited.
- Fishing will be allowed during daylight hours only.

**Justification:** Refuge regulations permit fishing of State and refuge waters under State regulations. The goal of recreational fishing is to provide a quality fishing experience on a sustainable basis. The 1997 National Wildlife Refuge System Improvement Act lists fishing as a priority public use activity that the Service should provide and expand where possible. Improved access facilities will reduce bank erosion and habitat disturbance, while providing additional quality fishing opportunities.

**Use:** Wildlife Observation and Photography

**Description of Use:** Non-consumptive wildlife observation uses, such as bird watching, auto tour routes, hiking, and nature photography, are popular due to the area's abundant wildlife and proximity to the Tidewater Area of Virginia, the Outer Banks of North Carolina, and the availability of access and facilities. It is estimated that 27,000 visits per year are attributed to wildlife observation and related activities.

The refuge staff anticipates that an increase in non-consumptive wildlife-dependent uses will occur over the next few years as facilities and access are improved and especially as the public and conservation groups become more aware of the excellent birding and wildlife viewing opportunities on the refuge.

There are 80 miles of refuge roads minimally maintained for licensed public vehicle travel. The refuge maintains the 0.75-mile interpretive boardwalk trail for pedestrians on the east bank of the Scuppernong River, adjacent to the refuge office and visitor center. There is an observation platform on the south side of Pungo Lake. Additional infrastructure to support wildlife observation and photography is also planned, including additional trails, boardwalks, observation platforms, etc. **Availability of Resources:** Based on a review of the refuge's budget allocated for this activity, there will be adequate funding to ensure compatibility and to administer the use at its current level.

Anticipated Impacts of the Use: Wildlife observation and photography activities could result in some disturbance to wildlife, especially if visitors venture too close to bald eagle nests, colonial nesting bird rookeries, or resting waterfowl during migration. The staff will prohibit visitors from traveling in areas around nests, rookeries, and managed wetlands at critical times for wildlife. The refuge will locate refuge road systems, foot trails, boardwalks, and wildlife observation platforms open to pedestrian use by the public to minimize disturbance that could occur in these sensitive areas. If the refuge identifies unacceptable levels of disturbance at any time, it will close sensitive sites to public entry. Some minimal trampling of vegetation could occur.

Construction of foot trails, boardwalks, observation platforms, and upgrading refuge roads will alter small portions of the natural environment. Proper planning prior to construction, sediment retention, and grade stabilization features will reduce negative impacts to wetlands, threatened and endangered species, and species of special concern. Impacts, such as trampling vegetation and wildlife disturbance by refuge visitors do occur, but are presently not significant. Upgrading refuge roads will reduce soil erosion associated with the current dirt roads and trails. Visitors cause other potential negative impacts by violating refuge regulations, such as littering or illegally taking plants or wildlife. Use of refuge roads by the public does result in added maintenance costs.

## \_\_\_\_ Use is Not Compatible X Use is Compatible with Following Stipulations

**Determination (check one below):** 

**Stipulations Necessary to Ensure Compatibility:** Prior to construction, the refuge staff will obtain permits from local, State and Federal regulatory agencies to reduce the possibility of negatively impacting wetlands, cultural resources, or protected species. Law enforcement patrol of public use areas will continue to minimize violations of refuge regulations. The staff will close refuge roads to the public during nesting seasons and migratory waterfowl seasons to minimize wildlife disturbance. The staff will monitor visitors participating in wildlife observation and photography to document any negative impacts. If any negative impacts become noticeable, the Service will take corrective action to reduce or eliminate the effects on wildlife.

**Justification:** Wildlife observation and photography are important and preferred public uses on Pocosin Lakes National Wildlife Refuge and the National Wildlife Refuge System. The 1997 National Wildlife Refuge System Improvement Act identified wildlife observation and photography as priority public recreational uses refuges should facilitate. It is through permitted, compatible public uses such as this, that the public becomes aware of and provides support for our national wildlife refuges.

| Mandatory | 15-Year Re-evaluat | ion Date: |  |
|-----------|--------------------|-----------|--|
|           |                    |           |  |

**Use:** Environmental Education and Interpretation

**Description of Use:** Environmental education and interpretation are those activities that seek to increase the public's knowledge and understanding of wildlife, national wildlife refuges, ecology and land management, as well as contribute to the conservation of natural resources. This use includes participating in programs provided by refuge staff, volunteers, and others and receiving information from panels and other static and interactive exhibits. Environmental education programs are presented at various locations, including the Visitor Center, Indoor Classroom, Outdoor Classroom, and Field Station. Interpretation is provided along the Scuppernong River Interpretive Boardwalk, at kiosks, and other sites.

The refuge's environmental education and interpretation activities have served thousands of users annually. Interpretive and outreach programs reach most of those individuals, but systematic education programs have been largely nonexistent. The refuge staff plans to develop this program with structured activities conducted by refuge staff or trained volunteers. Refuge staff will develop and provide curriculum and support materials to area teachers for use both on and off the refuge. They will also develop informational kiosks and interpretive panels at key refuge entrance points and along trails, and construct wildlife observation platforms as part of the environmental education and interpretation program. In addition, a small building to house special red wolf education activities, as well as to provide wolf health care activities, is also being developed.

**Availability of Resources:** Based on a review of the refuge's budget allocated for these activities, funding is adequate to ensure compatibility and to administer these uses at current levels.

Anticipated Impacts of the Use: Construction of facilities, such as board walks, kiosks and observation platforms, will alter small portions of the natural environment on the refuge. Proper planning and placement of facilities will ensure that wetlands, threatened or endangered species, or species of special concern are not negatively impacted. The refuge staff will obtain proper permits through the county, State and Federal regulatory agencies prior to construction to ensure resource protection. The use of on-site, hands-on, action-oriented activities to accomplish environmental education and interpretive tours may impose a low-level impact on the sites used for these activities. These low-level impacts may include trampling of vegetation and temporary disturbance to wildlife species in the immediate area. Educational activities held off of the refuge will not create any biological impacts on the resource.

| Determination (check one below): |   |  |
|----------------------------------|---|--|
|                                  | Use is Not Compatible                         |  |
| Χ                                | Use is Compatible with Following Stipulations |  |

**Stipulations Necessary to Ensure Compatibility:** Zoning of visitor activities by time and space, clustering public use facilities, proper monitoring, educating visitors, and enforcement will ensure compatibility with the purposes of the refuge and mission of the National Wildlife Refuge System. Through periodic evaluation of trails and visitor contact points, the visitor services program will assess resource impacts. If the refuge staff determines that human impacts are detrimental to important natural resources, the staff will take actions to reduce or eliminate those impacts. Major portions of the refuge will remain undeveloped, without public interpretive facilities.

**Justification:** The 1997 National Wildlife Refuge System Improvement Act identified environmental education and interpretation as activities that refuges should provide and expand. Educating and informing the public through structured environmental education courses, interpretive materials, and guided tours about migratory birds, endangered species, wildlife management, and ecosystems will lead to improved support of the Service's mission to protect our natural resources.

| Mandator  | / 15-Year Re-evaluation Date: |  |
|-----------|-------------------------------|--|
| wanuatory | / 13-1eal Re-evaluation Date. |  |

**Use:** Refuge Access for Public Uses

**Description of Use:** The public gains access to the refuge in a number of ways to participate in the six priority public uses (hunting, fishing, wildlife observation, wildlife photography, and environmental education and interpretation) and compatible secondary uses. Most visitors utilize licensed four-wheeled motor vehicles and walk from their vehicles to off-road destinations. There are some visitors who utilize all-terrain vehicles, boats, bicycles, wheelchairs, and horses on refuge roads. The refuge allows access by all the means listed above with limitations on location and season of use.

**Availability of Resources:** Based on a review of the refuge's budget allocated for this activity, there will be adequate funding to ensure compatibility and to administer the use at its current level.

Anticipated Impacts of the Use: Providing access for public uses might result in some disturbance to wildlife, especially if visitors venture too close to bald eagle nests, colonial nesting bird rookeries, or resting waterfowl in migration. The staff will prohibit visitors from traveling in areas around nests, rookeries, and managed wetlands during critical periods for wildlife. The refuge will locate refuge road systems, all-terrain vehicle trails, boat ramps, foot trails, boardwalks, and wildlife observation platforms open to pedestrian use by the public to minimize disturbance that could occur in these sensitive areas. If the refuge identifies unacceptable levels of disturbance at any time, it will close sensitive sites to public entry. Some minimal trampling of vegetation could occur.

Construction of foot trails, boardwalks, observation platforms, and upgrading refuge roads will alter small portions of the natural environment. Proper planning prior to construction, sediment retention, and grade stabilization features will reduce negative impacts to wetlands, threatened and endangered species, and species of special concern. Impacts, such as trampling vegetation and wildlife disturbance by refuge visitors do occur, but are presently not significant. Upgrading refuge roads will reduce soil erosion associated with the current dirt roads and trails. Visitors cause other potential negative impacts by violating refuge regulations, such as littering or illegally taking plants or wildlife. Use of refuge roads by the public will incur added maintenance costs.

| Determination (check one below): |   |  |
|----------------------------------|---|--|
|                                  | _ Use is Not Compatible                       |  |
| Χ                                | Use is Compatible with Following Stipulations |  |

Stipulations Necessary to Ensure Compatibility: Access should be limited to that necessary to facilitate priority and compatible secondary uses. Driving, ATV riding, boating, bicycling, horseback riding, etc., solely for recreational purposes (such as racing, water skiing, personal watercraft, air boats, etc.,) should be prohibited. Law enforcement patrol of public use areas will continue to minimize violations of refuge regulations. The staff will close refuge roads to the public during nesting seasons and migratory waterfowl seasons to minimize wildlife disturbance. The staff will monitor roads, trails, and heavily used pedestrian areas to document any negative impacts. If any negative impacts occur, the Service will take corrective action to reduce or eliminate the effects on wildlife. Prior to construction of boardwalks, foot trails, and wildlife observation platforms, the refuge staff will obtain permits from local, State, and Federal regulatory agencies to reduce the possibility of negatively impacting wetlands, cultural resources, or protected species.

There are specific stipulations that should apply to specific means of access:

- Limit all access when necessary to protect nesting bald eagles, colonial nesting birds, resting waterfowl from disturbance, or for other management purposes.
- Limit access by licensed motorized vehicles to the 80 miles of public use roads when gates are open.
- Limit access by wheelchair to the 250 miles of dirt roads, boardwalks, and trails that have been hardened to support wheelchair traffic.
- Limit access by bicycle to the 250 miles of dirt roads.
- Limit access by foot (walking or hiking) to anywhere on the refuge except areas that are closed for nesting bald eagles, colonial nesting birds, resting waterfowl, or other management purposes.
- Limit access by all-terrain vehicles to 27 miles of refuge dirt roads that are designated allterrain vehicle trails during the hunting season to transport hunter and game and about 5 miles of road designated for disabled hunter access with a permit.
- Limit access by boat to New Lake from March 1 until October 31. No access should be allowed on New Lake from November 1 until February 28, or on Pungo Lake at any time.
   Small boats can be allowed in roadside canals year-round except for areas that are closed to prevent wildlife disturbance.
- Limit access for wildlife observation and wildlife photography by groups of one to six horseback riders to the 80 miles of public use roads, except for roads that are in areas open to big game hunting with firearms and for roads that are closed to prevent wildlife disturbance.
- Limit access for wildlife observation and wildlife photography by groups of seven to thirty horseback riders to the 80 miles of public use roads when the gates are open. A group of seven to thirty horses should be considered a trail ride and require a special use permit. No trail rides should be allowed on the Pungo Unit during the wintering waterfowl season or in any areas open to big game hunting with firearms. Prohibit groups of horseback riders larger than 30 to prevent wildlife disturbance.
- Access by horse will not be permitted during hunting seasons for white-tailed deer or other large game or during special hunts on the refuge.

**Justification:** The public must have access to the refuge to participate in the public uses on Pocosin Lakes National Wildlife Refuge and the National Wildlife Refuge System. It is through permitted, compatible public uses that the public becomes aware of and provides support for our national wildlife refuges.

| Mandatory | 10-Year | Re-evaluation Date |  |
|-----------|---------|--------------------|--|
| _         |         |                    |  |

**Use:** Trapping of Selected Furbearers and Feral Hogs for Management

Description of Use: This use includes the take of certain furbearers (raccoon, beaver, and nutria) and feral hogs by the use of traps. These species are at sufficiently high levels on the refuge to adversely affect ecosystem functions. Excessive numbers of raccoons can have negative effects on the reproduction of forest breeding birds and wood ducks. The nutria is an exotic animal that consumes great quantities of marsh grass and burrows into dikes of managed wetlands (moist-soil units). Feral hogs damage habitat by rutting the ground when grubbing for food. Beavers block culverts and water control structures, impairing wetland management operations and the drainage of adjacent landowners. Protection and management of habitat and improvements in game and nongame populations are central components of the comprehensive conservation plan. To this end, trapping and/or hunting remain the only viable methods to reduce population levels of raccoon, beaver, nutria, and feral hogs. The Service will issue special use permits to administer a trapping program consistent with sound biology, refuge purposes, and conservation of ecosystem functions.

**Availability of Resources:** Based on a review of the refuge's budget allocated for this activity, there is adequate funding to ensure compatibility and to administer the use at its current level.

Anticipated Impacts of the Use: Targeted removal of raccoon, beaver, nutria, and feral hogs from portions of the refuge will reduce the negative impacts these species are having on ecosystem functions. Regulated trapping of raccoon populations will reduce the nest predation this species causes to neotropical birds and wood ducks. Nutria and beaver management will protect marsh grass, dikes of managed wetlands (moist-soil units), roads, and drainage rights. Feral hog control will reduce habitat damage in pocosin habitat. However, no trapping program, regardless of how well it is designed, can prevent the possible take of other species. The refuge staff will require trappers to report the incidental take of other species. There will be a negligible impact on other wildlife species in both the short and long term.

# Determination (check one below): \_\_\_\_ Use is Not Compatible X Use is Compatible with Following Stipulations

**Stipulations Necessary to Ensure Compatibility:** The refuge staff should monitor the program closely to assess the potential adverse effects on other wildlife, as well as the benefits to game and nongame species and their habitats. The staff should modify the program as needed to maintain compatibility. Trappers should carry out all trapping activities under a refuge special use permit. The staff should limit trappers by number, area, and season in order to target problem areas and minimize any negative impacts. The staff should require each trapper to report the number and location of all traps and all wildlife taken. The implementation of a trapping program, under controlled conditions, should provide an essential population control management tool and is compatible with the purposes of the refuge.

**Justification:** The purposes of Pocosin Lakes National Wildlife Refuge emphasize conservation of wetlands and migratory birds. Trapping is a wildlife population management tool used to regulate the population of certain wildlife species when those species are disrupting ecosystem functions. There is documentation that raccoons cause negative impacts to forested wetlands and nesting birds. Nutria are exotic animals that cause negative impacts on marsh grass and the dikes of managed wetlands (moist-soil units). Beavers negatively impact water control structures and drainage. When these negative impacts become significant on the refuge, wildlife managers need trapping as a management tool to control the level of damage. Certainly, the native raccoons and beavers are important components of the ecosystem, but when their populations and negative impacts become significant, wildlife managers need a regulated trapping program to reduce their populations to acceptable levels.

**Use:** Refuge Resource Research Studies

**Description of Use:** This activity involves university students and professors, non-governmental researchers, and governmental scientists access to the refuge's natural environment to conduct both short-term and long-term research projects. The outcome of this research should result in better knowledge of our natural resources and improved methods to manage, monitor, and protect refuge resources. The refuge will support Fish and Wildlife Service and U.S. Geological Survey research of neotropical migratory birds, waterfowl, bottomland hardwood restoration, amphibians and reptiles, forest bats, yellow-crowned night herons, and other studies. The refuge will make efforts to expand partnerships with North Carolina State University and other area universities to conduct research on the refuge associated with neotropical migratory songbirds.

**Availability of Resources:** The refuge needs no additional fiscal resources to conduct this use if it is the university or agency conducting the research. The existing staff could administer permits and monitor use as part of routine management duties. Research initiated by the refuge will require funding through the Refuge Operations Needs System (RONS), Flex Fund Grants, USGS Research Grants, or other sources.

Anticipated Impacts of the Use: There should be no significant negative impacts from scientific research on the refuge. The knowledge gained from the research will provide information to improve management techniques and better meet the needs of trust resource species. Impacts, such as trampling vegetation and temporary disturbance to wildlife, will occur, but should not be significant. Researchers may collect a small number of individual plants or animals for further study. These collections should have an insignificant effect on refuge plant and animal populations.

| Determination (check one below): |   |  |
|----------------------------------|---|--|
|                                  | Use is Not Compatible                         |  |
| Χ                                | Use is Compatible with Following Stipulations |  |

**Stipulations Necessary to Ensure Compatibility:** The refuge should examine each request for use of the refuge for research on its individual merit. It should ask questions of who, what, when, where, and why in order to determine if the requested research will contribute to the refuge purposes and if the researchers will conduct it on the refuge without significantly affecting the resources. If so, the refuge should issue a special use permit to the researcher, which will likely include special conditions necessary to ensure compatibility. The staff should monitor the progress and require the researcher to submit annual progress reports and copies of all publications derived from the research.

**Justification:** The benefits derived from sound research will provide a better understanding of species and the environmental communities present on the refuge. These benefits far outweigh any short-term disturbance or loss of individual plant and animals that could occur.

| Mandatory | y 10-Year Re-evaluation Date: |  |
|-----------|-------------------------------|--|
|           | ,                             |  |

**Use:** Cooperative Farming Program

**Description of Use:** Pocosin Lakes National Wildlife Refuge manages cropland to provide highly nutritious annual grain crops and browse for waterfowl, songbirds, and mammals. The crops provide grain for geese, swans, and black bear; wheat browse for geese and white-tailed deer; and food and cover for mammals and neotropical migratory songbirds from perennial grasslands.

The crops are produced by local farmers working on the refuge under a cooperative farming agreement. The farmers till, plant, and harvest the crops. In lieu of paying rent for use of the refuge land, the farmers leave a percentage of the crop in the field where it is available for use by refuge wildlife. The cooperative farming agreement specifies crops to be planted, dates of planting, crops to be left in the field unharvested, pesticides to be used, and pesticide application techniques to be used.

**Availability of Resources:** Based on a review of the refuge's budget allocated for this activity, there is adequate funding for the staff to administer the cooperative farming program.

Anticipated Impacts of the Use: It is anticipated that cropland management will supplement the natural habitats on the refuge (Ringelman 1990). The refuge will direct cooperative farming operations at providing the types of grain and the proper balance of grain to browse from crops that meet the food cover requirements of the wildlife species of concern. The staff will monitor cooperative farmers' compliance with the annual cooperative farming agreement.

The operations will include tillage and the applications of nutrients and pesticides that enhance crop production, but that could cause non-point source pollution. Tillage performed in accordance with a conservation plan developed by the USDA, Natural Resources Conservation Service, should not cause erosion that will result in sedimentation into aquatic ecosystems or carry nutrients or pesticides into those ecosystems. Nutrient management in accordance with soil test reports specifying the rates, timing, and formulations of nutrients should not cause runoff or percolation of nutrients. Pest management in accordance with an integrated pest management plan should result in scouting to assess pest problems and consideration of mechanical, cultural, and chemical techniques to control pests. Application of approved chemical pesticides in accordance with label directions should minimize the drift, runoff, and percolation of pesticides into the environment.

The minimum short-term impacts from cooperative farming operations will include soil disturbance by disking, and the loss of standing cover of weed species by mowing, disking, and herbicide application. The sown crops quickly cover the soil disturbed by tillage and produce grain and browse selected to supplement natural habitats. Rotating crops throughout the cropland acreage will minimize the need for fertilizer and pesticides and alternates the heavy residue-producing crops (e.g., corn) with poor residue-producing crops (e.g., soybeans).

| Determination (check one below):   |
|--|
| Use is Not Compatible  |
| X Use is Compatible with Following Stipulations  |
| Stipulations Necessary to Ensure Compatibility: The refuge should carry out the cooperative farming program in accordance with national and regional policy and a management plan that specifies crops, crop rotation, tillage, nutrient management, and pest management. The refuge should direct cooperative farming operations at supplementing natural habitats found throughout the South Atlantic Coastal Plain. It should evaluate the impacts of the cropland, revise cropland management agreements, and carry out cropland management operations in a manner that would accomplish the refuge's cropland management objectives for migratory birds and resident wildlife.  Justification: The cooperative farming actions proposed in the comprehensive conservation plan for Pocosin Lakes National Wildlife Refuge are in accordance with Service guidelines for the protection, management, and enhancement of habitats for wildlife populations on the refuge. Adherence to the Cropland Management Plan supplements the natural habitats for both migratory birds and resident wildlife species; protects cultural resources; and provides opportunities for public recreation and environmental education. |
| Mandatory 10-Year Re-evaluation Date:  |

**Use:** Commercial Photography

**Description of Use:** Commercial photography includes capturing still photos and video for commercial gain. Commercial photography is a popular enterprise on the refuge due to the scenic natural habitats and abundant wildlife in an area. The area's proximity to the Tidewater Area of Virginia and the Outer Banks of North Carolina attracts several commercial photographers annually. Where commercial photography is beneficial because it expands public appreciation and understanding of wildlife, natural habitats, and the mission of the refuge system, it may involve vehicular and other access to areas that are otherwise closed. Infrastructure developed for visitors participating in recreational wildlife observation and photography could be used for commercial photography.

The refuge staff anticipates that an increase in commercial photography will occur over the next few years as the refuge gains visibility and areas of natural habitat in the area decrease.

**Availability of Resources:** Based on a review of the refuge's budget allocated for this activity, there is adequate funding to ensure compatibility and to administer the use.

Anticipated Impacts of the Use: Commercial wildlife photography activities could result in some disturbance to wildlife, especially if photographers venture too close to bald eagle nests, colonial nesting bird rookeries, or resting waterfowl in migration. The staff will prohibit photographers from traveling in areas around nests, rookeries, and managed wetlands during critical times for wildlife. The refuge will locate refuge road systems, foot trails, boardwalks and wildlife observation platforms open to use by photographers to minimize disturbance that could occur in these sensitive areas. If the refuge identifies unacceptable levels of disturbance at any time, it will close sensitive sites to public entry. Some minimal trampling of vegetation could occur.

Construction of foot trails, boardwalks, observation platforms, and upgrading refuge roads will alter small portions of the natural environment. Proper planning prior to construction, sediment retention, and grade stabilization features will reduce negative impacts to wetlands, threatened and endangered species and species of special concern. Impacts, such as trampling vegetation and wildlife disturbance by refuge visitors, do occur, but are presently not significant. Upgrading refuge roads will reduce soil erosion associated with the current dirt roads and trails. Visitors could cause other potential negative impacts by violating refuge regulations, such as littering or illegally taking plants or wildlife. Use of refuge roads by photographers will incur added maintenance costs.

| Determination (check one below):               |   |  |
|--|---|--|
| Use  | e is Not Compatible                       |  |
| _X_ Use  | is Compatible with Following Stipulations |  |
| Ctinulations Necessary to Engure Compatibility |   |  |

**Stipulations Necessary to Ensure Compatibility:** Law enforcement patrol of public use areas should continue to minimize violations of refuge regulations. The staff should close refuge roads to photographers during nesting seasons and migratory waterfowl seasons to minimize wildlife disturbance. The refuge should monitor use for commercial photography to document any negative impacts. If any negative impacts become noticeable, the refuge should take corrective action to reduce or eliminate the effects on wildlife. Specifically, commercial photography should be subject to the following stipulations:

- Manage commercial photography under special use permits that will stipulate the dates, times, and general locations that could be photographed and any special access that might be allowed.
- Consider requests for special use permits that include special access only if they demonstrate
  a means to enhance education, appreciation, and/or understanding of the natural resources
  and the Refuge System.
- Require commercial photographers to give proper credit to the refuge and the Fish and Wildlife Service in special use permits.

| Justification: | Commercial photography has the potential to inspire and educate the public about the |
|----------------|--|
| Refuge System  | natural habitats, and wildlife.  |

| Mandatory 10-Year Re-evaluation Date:_ |  |
|--|--|
| -                                      |  |

**Use:** Commercial Tours and Guiding

**Description of Use:** Commercial tours and guiding include tours to observe and photograph wildlife, educate the public about wildlife, and guided fishing and hunting trips. As the visibility of the refuge increases and the amount of land in the area available for outdoor recreation and education decreases, there will be an increased demand for recreation and education on the refuge. The demand for visitor services may exceed the refuge staff's ability to provide them. Some individuals and groups may want services on a timetable that meets their schedule and does not necessarily match the availability of the staff.

The refuge will manage commercial tours and guides through the review and issuance of special use permits.

**Availability of Resources:** Based on a review of the refuge's budget allocated for this activity, there will be adequate funding to ensure compatibility and to administer the use. The existing management, biological, and public use staff will review, approve, and enforce conditions on special use permits.

Anticipated Impacts of the Use: Commercial tours and guided experiences could result in some disturbance to wildlife, especially if customers venture too close to bald eagle nests, colonial nesting bird rookeries, or resting waterfowl in migration. The staff will prohibit the commercial tours and guided hunters and anglers from traveling in areas around nests, rookeries, and managed wetlands during critical times for wildlife. The refuge will locate refuge road systems, foot trails, boardwalks, and wildlife observation platforms open to use by customers to minimize disturbance that could occur in these sensitive areas. If the staff identifies unacceptable levels of disturbance at any time, sensitive sites will be closed to public entry. Some minimal trampling of vegetation could occur.

Construction of foot trails, boardwalks, observation platforms, and upgrading refuge roads will alter small portions of the natural environment. Proper planning prior to construction, sediment retention, and grade stabilization features will reduce negative impacts to wetlands, threatened and endangered species, and species of special concern. Impacts, such as trampling vegetation and wildlife disturbance by refuge visitors, do occur, but are presently not significant. Upgrading refuge roads will reduce soil erosion associated with the current dirt roads and trails. Customers could cause other potential negative impacts by violating refuge regulations, such as littering or illegally taking plants or wildlife. Use of refuge roads by customers will result in added maintenance costs.

### Determination (check one below):

|   | Use is Not Compatible                         |
|---|---|
| Χ | Use is Compatible with Following Stipulations |

Stipulations Necessary to Ensure Compatibility: Law enforcement patrol of public use areas will continue to minimize violations of refuge regulations. The staff will close refuge roads to commercial tours and guided hunters and anglers during nesting seasons and migratory waterfowl seasons to minimize wildlife disturbance. The staff will monitor use for commercial tours and guided experiences to document any negative impacts. If any negative impacts become noticeable, the Service will take corrective action to reduce or eliminate the effects on wildlife. Prior to construction of trails, boardwalks, and observation platforms, the refuge will obtain permits from local, State, and Federal regulatory agencies to reduce the possibility of negatively impacting wetlands, cultural resources, or

protected species. Specifically, commercial tours and guided experiences are subject to the following stipulations:

- Commercial tours and guided experiences should be managed under special use permits that stipulate the size of groups; type and number of vehicles or canoes and kayaks; frequency of tours; and the dates, times, and general locations that could be visited. At any one time, no more than one tour group, on one bus or three vans, should be allowed on the Pungo Unit during the wintering waterfowl season.
- Requests for special use permits should only be considered if they demonstrate a means to facilitate the priority public uses (hunting, fishing, wildlife observation, wildlife photography, and environmental education and interpretation) of the Refuge System.
- Commercial tour leaders and guides should be required to give proper credit to the refuge and the Fish and Wildlife Service in the special use permit.
- All guides should be required to possess valid State and Federal licenses, where applicable.
- Guide permit applicants that have serious criminal histories or a history of repeated local, State, or Federal fish or game violations should not be allowed.
- Guides should be required to maintain a minimum level of liability insurance adequate for local
  considerations, type of activity, etc. The insurance policy should have to contain an
  endorsement that the insurance company would notify the refuge before and upon
  cancellation of the policy.
- Guides should provide harvest information to the refuge, at least to the level of detail as reported by the public at harvest check stations.

**Justification:** Commercial tours and guides have the potential to facilitate the Refuge System's priority public uses beyond the ability of the refuge staff. They can also accommodate larger groups than the Service can handle and schedule tours and guided experiences to match the public's availability.

| Mandatory 10-Year Re-evaluation Date:_ |  |
|--|--|
| Mandatory 10-Year Re-evaluation Date:_ |  |

Use: Wood and Reed Gathering

**Description of Use:** Wood and reed gathering includes the gathering of dead and blown down trees and cutting vegetation from roads, road shoulders, firebreaks, ditch and canal banks, and other areas where vegetation is periodically maintained. The public gathers wood for personal firewood, personal net stakes (for commercial and recreational fishing), personal hunting blinds, or other personal uses. The public cuts the stems of common reed (*Phragmites australis*) and other exotic species for personal hunting blind concealment material.

The refuge manages these uses through the review and issuance of special use permits and enforcement of the conditions on the permits.

**Availability of Resources:** Based on a review of the refuge's budget allocated for this activity, there is adequate funding to ensure compatibility and to administer the use. The existing management, biological, and law enforcement staff will review, approve, and enforce conditions on the special use permits.

Anticipated Impacts of the Use: Wood and reed gathering and cutting could result in some disturbance to wildlife, especially if permit holders venture too close to bald eagle nests, colonial nesting bird rookeries, or resting waterfowl in migration. The refuge will prohibit the permit holders from operating in areas around nests, rookeries, and managed wetlands during critical periods for wildlife. If the refuge identifies unacceptable levels of disturbance at any time, sensitive sites will be closed to public entry. Some minimal trampling of vegetation could occur.

Impacts, such as trampling vegetation and wildlife disturbance by permit holders, do occur, but are presently not significant. Upgrading refuge roads will reduce soil erosion associated with the current dirt roads and trails. Permit holders could cause other potential negative impacts by violating refuge regulations, such as littering or illegally taking plants or wildlife. Use of refuge roads by permit holders will result in added maintenance costs.

Gathering of dead wood will reduce the fuel available to wildfires that are a threat to the refuge habitat and the organic soil on which the habitat depends. The tendency of the wood and reed gatherers to collect wood and reeds along refuge roads will minimize the fuel available to be ignited by cigarettes thrown from vehicles. It also will reduce the workload on the staff that maintains roadsides.

|   | ······································        |
|---|---|
|   | _ Use is Not Compatible                       |
| Х | Use is Compatible with Following Stipulations |

Determination (check one below).

Stipulations Necessary to Ensure Compatibility: Law enforcement patrol of public use areas should continue to ensure compliance with permit conditions. The staff should close refuge roads to wood and reed gatherers and cutters during nesting seasons and migratory waterfowl seasons to minimize wildlife disturbance. The staff should monitor wood and reed gathering and cutting to document any negative impacts. If any negative impacts were to occur, the Service should take corrective action to reduce or eliminate the effects on wildlife or habitats.

Specifically wood and reed cutters and gatherers should be subject to the following stipulations:

- Wood and reed gathering and cutting should be managed under special use permits that stipulate that the wood and reeds can be gathered for personal use only and give the dates and general locations where wood and reeds could be gathered and cut.
- Wood gathering and cutting should be limited to dead woody stems that are on the ground in natural habitat, or woody stems that are on the ground and leaning over roadsides, ditches, or
- Wood gathering and cutting should not include any live trees or standing dead trees in natural habitat.
- Reed cutting should be limited to common reed (*Phragmites australis*).

**Justification:** Wood and reed cutting and gathering have the potential to reduce wildfire potential

| and maintenance on the refuge and reduce the refuge workloa<br>the refuge wishes to control. | d. Common reed is an exotic specie |
|--|------------------------------------|
| Mandatory 10-Year Re-evaluation Date:  |                                    |

Use: Meetings of Non-Service Agencies and Organizations on the Refuge

**Description of Use:** Meetings of non-Service agencies and organizations include the meetings of government agencies, such as the North Carolina Wildlife Resources Commission, North Carolina Division of Forest Resources, North Carolina Division of Parks and Recreation, and non-government organizations, such as the Partnership for the Sounds and the American Red Cross, that cooperate with the refuge in natural resource conservation, environmental education and interpretation, employee training, or other functions beneficial to the refuge. These meetings occur in the conference room, visitor center auditorium, indoor classroom, outdoor classroom, field station, and other facilities.

The refuge manages meetings through the review of requests for meeting purpose, scheduling facilities, and monitoring participants for compliance with requirements.

**Availability of Resources:** Based on a review of the refuge's budget allocated for this activity, there is adequate funding to ensure compatibility and to administer the use. The existing management, biological, and law enforcement staff will review, approve, and enforce conditions on special use permits.

**Anticipated Impacts of the Use:** Hosting meetings by non-Service agencies and organizations could result in utility bills slightly larger than normal in order to provide electricity and water required for the meetings. The meetings may also cause slightly more maintenance in the rooms utilized.

Hosting meetings will foster goodwill with our partners who support the refuge management program, provide education and interpretation opportunities, and train staff.

| Determination (check one below):   |
|--|
| Use is Not Compatible  |
| X Use is Compatible with Following Stipulations  |
| Stipulations Necessary to Ensure Compatibility: The use of refuge meeting space should be limited to meetings that contribute to the mission of the refuge, the Refuge System, and the Service or to the conservation of natural resources. The refuge should close areas of buildings and grounds not required for the meetings to minimize maintenance. The staff should monitor meeting rooms to document any negative impacts. If any negative impacts were to become noticeable, the Service should take corrective action to reduce or eliminate the effects on refuge buildings and grounds. Refuge staff should clearly articulate requirements for use and enforce compliance by monitoring meeting participants. |
| <b>Justification:</b> Hosting meetings by non-Service agencies and organizations will have no significant impact on refuge buildings or grounds and will foster goodwill with cooperating agencies and organizations.  |
| Mandatory 10-Year Re-evaluation Date:  |
|  |
|  |

### **Literature Cited**

- Bookhout, T.A.. 1994. Research and management techniques for wildlife and habitats. Fifth edition. The Wildlife Society, Bethesda, MD 740pp.
- Ringelman, J.K. 1990. Managing agricultural foods for waterfowl. In Laubhan, M.K., and D. Hamilton. Waterfowl Management Handbook. U.S. Fish and Wildlife Service, Fort Collins, CO
- Schmidt, P.R. 1993. Memorandum Information request regarding impacts of hunting on national wildlife refuges. U.S. Department of the Interior, Fish and Wildlife Service, Office of Migratory Bird Management, Washington, D.C. 7pp.

### **Approval of Compatibility Determination**

The signature of approval is for all compatibility determinations considered within the comprehensive conservation plan. If one of the descriptive uses is considered for compatibility outside of the comprehensive conservation plan, the approval signature becomes part of that determination.

| Refuge Manager:  |                  |
|--|------------------|
|  | (Signature/Date) |
| Regional Compatibility<br>Coordinator:                                   |                  |
|  | (Signature/Date) |
| Refuge Supervisor:   |                  |
|  | (Signature/Date) |
| Regional Chief, National<br>Wildlife Refuge System,<br>Southeast Region: |                  |
| -  | (Signature/Date) |

### Appendix VI. Refuge Biota

### ANIMALS BIRDS

Total Species - 187, Breeding Species - 60

A = Abundant, C = Common, U = Uncommon, O = Occasional, R = Rare

\*species with confirmed breeding records

| SPECIES                   | SPRING | SUMMER | FALL | WINTER |
|---------------------------|--------|--------|------|--------|
| ANIMALS                   |        |        |      |        |
| BIRDS                     |        |        |      |        |
| Avocet, American          |        | R      |      |        |
| Bittern, American*        | U      | U      | U    | U      |
| Bittern, Least*           | U      | U      |      |        |
| Blackbird, Brewer's       |        |        |      | R      |
| Blackbird, Red-winged*    | А      | Α      | Α    | Α      |
| Blackbird, Rusty          |        |        |      | 0      |
| Bluebird, Eastern*        | 0      | 0      | 0    | 0      |
| Bobolink                  | 0      |        | 0    |        |
| Bobwhite, Northern*       | А      | Α      | Α    | А      |
| Bufflehead                |        |        | С    | С      |
| Bunting, Indigo*          | U      | U      |      |        |
| Bunting, Snow             |        |        |      | R      |
| Canvasback                |        |        | 0    | 0      |
| Catbird, Gray*            | С      | С      | С    | U      |
| Cardinal, Northern*       | С      | С      | С    |        |
| Chat, Yellow-breasted     | 0      | 0      | 0    |        |
| Chickadee, Carolina*      | С      | C      | C    | С      |
| Chuck-will's Widow        |        | 0      | 0    |        |
| Cormorant, Double-crested | С      | U      | C    | С      |
| Coot, American            | С      | 0      | C    | Α      |
| Cowbird, Brown-headed*    | С      | C      | С    | С      |
| Creeper, Brown            |        |        | 0    | 0      |
| Crow, Common*             | А      | Α      | Α    | Α      |
| Crow, Fish*               | С      | С      | С    | С      |
| Cuckoo, Black-billed      | R      |        | R    |        |
| Cuckoo, Yellow-billed*    | U      | U      |      |        |
| Dove, Ground              |        |        | R    |        |
| Dove, Mourning*           | С      | С      | С    | С      |
| Dove, Rock                | 0      | 0      | 0    | 0      |
| Dowitcher, Long-billed    | 0      |        | 0    | R      |
| Dowitcher, Short-billed   | R      |        | R    | R      |

| SPECIES                    | SPRING   | SUMMER | FALL | WINTER |
|----------------------------|----------|--------|------|--------|
| Duck, American Black*      | U        | U      | А    | Α      |
| ANIMALS (continued)        | <u>.</u> |        |      |        |
| BIRDS (continued)          |          |        |      |        |
| Duck, Ring-necked          |          |        | С    | С      |
| Duck, Ruddy                |          |        | С    | С      |
| Duck, Wood*                | A        | А      | А    | А      |
| Dunlin                     | R        |        |      |        |
| Eagle, Bald (Threatened)   | 0        | R      | 0    | 0      |
| Eagle, Golden              |          |        |      | R      |
| Egret, Cattle              | 0        | U      | 0    | R      |
| Egret, Great               | U        | U      | U    | U      |
| Egret, Snowy               | U        | 0      | 0    | U      |
| Falcon, Peregrine          |          |        | 0    | 0      |
| Finch, House               |          |        |      | U      |
| Finch, Purple              |          |        |      | U      |
| Flicker, Common*           | С        | С      | С    | С      |
| Flycatcher, Acadian*       | U        | U      |      |        |
| Flycatcher, Great Crested* | U        | U      |      |        |
| Gadwall                    | U        |        | Α    | А      |
| Gnatcatcher, Blue-gray*    | 0        | 0      | 0    | 0      |
| Goldeneye, Common          |          |        |      | R      |
| Goldfinch, American        |          |        | 0    | 0      |
| Goose, Canada*             | U        | U      | С    | С      |
| Goose, Snow                |          |        | Α    | А      |
| Goose, White-fronted       |          |        | R    | R      |
| Grackle, Boat-tailed       | U        | U      | U    | U      |
| Grackle, Common*           | A        | А      | А    | А      |
| Grebe, Pied-billed         | U        | U      | С    | С      |
| Grosbeak, Evening          |          |        | 0    | 0      |
| Gull, Bonaparte's          |          |        |      | R      |
| Gull, Great Black-backed   |          | R      |      | R      |
| Gull, Herring              | С        | 0      | С    | 0      |
| Gull, Laughing             | С        | 0      | 0    | R      |
| Gull, Ring-billed          | С        | С      | С    | С      |
| Harrier, Northern          | 0        |        | С    | С      |
| Hawk, Broad-winged         |          |        | 0    |        |
| Hawk, Cooper's             | 0        | 0      | 0    | 0      |
| Hawk, Red-tailed*          | С        | С      | С    | С      |
| Hawk, Sharp-shinned*       | С        | U      | С    | С      |
| Heron, Great Blue*         | С        | С      | С    | С      |
| Heron, Little Blue         | U        | U      | U    |        |

| SPECIES                     | SPRING | SUMMER | FALL | WINTER |  |
|-----------------------------|--------|--------|------|--------|--|
| Heron, Green-backed*        | С      | С      | U    |        |  |
| ANIMALS (continued)         |        |        |      |        |  |
| BIRDS (continued)           |        |        |      |        |  |
| Heron, Black-crowned Night  | U      | U      | U    | U      |  |
| Heron, Tri-colored          | 0      | 0      | 0    |        |  |
| Heron, Yellow-crowned Night | R      | R      |      |        |  |
| Hummingbird, Ruby-throated* |        | U      | U    |        |  |
| Ibis, Glossy                | 0      | 0      |      |        |  |
| Ibis, White                 |        | 0      |      |        |  |
| Jay, Blue*                  | U      | U      | U    | U      |  |
| Junco, Dark-eyed            | U      |        | U    | С      |  |
| Kestrel, American           | С      |        | С    | С      |  |
| Killdeer*                   | U      | U      | U    | 0      |  |
| Kingbird, Eastern*          | С      | С      | U    |        |  |
| Kingbird, Western           |        |        | R    |        |  |
| Kingfisher, Belted          | С      | С      | С    | С      |  |
| Kinglet, Golden-crowned     |        |        | 0    | 0      |  |
| Kinglet, Ruby-crowned       |        |        | 0    | 0      |  |
| Lark, Horned                |        |        |      | R      |  |
| Loon, Common                | R      |        |      | R      |  |
| Mallard*                    | U      | U      | А    | А      |  |
| Martin, Purple*             | С      | С      | 0    |        |  |
| Meadowlark, Eastern*        | Α      | А      | С    | А      |  |
| Merganser, Hooded           |        |        | 0    | 0      |  |
| Merganser, Red-breasted     | R      | R      | U    | U      |  |
| Merlin                      | 0      |        | 0    | С      |  |
| Mockingbird, Northern*      | Α      | А      | Α    | А      |  |
| Moorhen, Common             | U      | U      | R    | R      |  |
| Nighthawk, Common           |        | U      | U    |        |  |
| Nuthatch, Brown-breasted*   | U      | U      | U    | U      |  |
| Nuthatch, Red-breasted      |        |        | R    | R      |  |
| Nuthatch, White-breasted*   | U      | U      | U    | R      |  |
| Oldsquaw                    |        |        |      | R      |  |
| Oriole, Northern            | R      |        |      |        |  |
| Oriole, Orchard*            | U      |        |      |        |  |
| Osprey*                     | 0      | 0      | 0    |        |  |
| Ovenbird                    |        | 0      |      |        |  |
| Owl, Barred*                | U      | U      | U    | U      |  |
| Owl, Common Barn*           | U      | U      | U    | U      |  |
| Owl, Eastern Screech*       | U      | U      | U    | U      |  |
| Owl, Great Horned*          | U      | U      | U    | U      |  |

| SPECIES                   | SPRING | SUMMER | FALL | WINTER |
|---------------------------|--------|--------|------|--------|
| Owl, Long-eared           |        |        |      | R      |
| ANIMALS (continued)       | ·      |        |      | •      |
| BIRDS (continued)         |        |        |      |        |
| Owl, Saw Whet             | R      | R      | R    | R      |
| Phoebe, Eastern           | U      | U      | R    | С      |
| Pintail, Northern         | U      |        | Α    | Α      |
| Pipits, Water             |        |        |      | U      |
| Plover, Black-bellied     | R      |        | 0    | R      |
| Plover, Golden            |        |        | R    |        |
| Plover, Semipalmated      | 0      |        | U    |        |
| Rail, Black               | R      |        | R    | R      |
| Rail, King*               | U      | U      | U    | U      |
| Rail, Virginia*           |        |        | U    | U      |
| Rail, Yellow              |        |        |      | U      |
| Redhead                   |        |        | 0    | 0      |
| Redstart, American        |        | С      | С    |        |
| Robin, American*          | А      | А      | А    | Α      |
| Sandpiper, Least          | 0      |        | 0    | 0      |
| Sandpiper, Pectoral       | R      |        | R    |        |
| Sandpiper, Semipalmated   | 0      |        | U    |        |
| Sandpiper, Solitary       | R      |        | R    |        |
| Sandpiper, Spotted        | U      | U      | U    |        |
| Sandpiper, Upland         |        |        | 0    |        |
| Sandpiper, Western        | R      |        | U    |        |
| Sapsucker, Yellow-bellied | U      |        | U    | U      |
| Scaup, Lesser             |        |        | 0    | 0      |
| Shoveler, Northern        | U      |        | Α    | Α      |
| Shrike, Loggerhead        | 0      | 0      | 0    | 0      |
| Siskin, Pine              | U      |        |      | U      |
| Sora                      | 0      |        | 0    | 0      |
| Snipe, Common             | U      |        | U    | U      |
| Sparrow, Chipping         | U      | U      | U    | U      |
| Sparrow, Clay-colored     |        |        |      | R      |
| Sparrow, Dark-eyed        | U      |        | U    | С      |
| Sparrow, Field            | U      | U      | U    | U      |
| Sparrow, Fox              | U      |        | U    | U      |
| Sparrow, Grasshopper      |        |        |      | 0      |
| Sparrow, House            | R      | R      | R    | R      |
| Sparrow, Le Conte's       |        |        |      | R      |
| Sparrow, Lincoln's        |        |        |      | U      |
| Sparrow, Savannah         | U      |        | U    | С      |

| SPECIES                        | SPRING | SUMMER | FALL | WINTER |
|--------------------------------|--------|--------|------|--------|
| Sparrow, Seaside               | ?      | ?      | ?    | ?      |
| ANIMALS (continued)            |        |        |      |        |
| BIRDS (continued)              |        |        |      |        |
| Sparrow, Sharp-tailed          |        |        | R    | R      |
| Sparrow, Song                  | U      |        | U    | С      |
| Sparrow, Swamp                 | U      |        | U    | С      |
| Sparrow, Vesper                |        |        |      | 0      |
| Sparrow, White-crowned         |        |        | U    | U      |
| Sparrow, White-throated        | U      |        | С    | С      |
| Starling, European*            | А      | А      | А    | А      |
| Stilt, Black-necked            |        | R      |      |        |
| Swallow, Bank                  | 0      | 0      |      |        |
| Swallow, Barn                  | U      | U      |      |        |
| Swallow, Northern Rough-winged | U      | U      |      |        |
| Swallow, Tree*                 | С      | С      | С    | U      |
| Swan, Tundra                   | R      | R      | А    | А      |
| Swift, Chimney                 |        | 0      | 0    |        |
| Tanager, Summer                | U      | U      |      |        |
| Teal, American Green-winged    | U      |        | А    | А      |
| Teal, Blue-winged              | U      |        | U    | U      |
| Tern, Black                    | R      |        | R    |        |
| Tern, Caspian                  | 0      |        | 0    |        |
| Tern, Common                   |        | 0      |      |        |
| Tern, Forster's                | R      |        | R    |        |
| Tern, Royal                    |        | R      |      |        |
| Thrasher, Brown*               | С      | С      | С    | С      |
| Thrush, Hermit                 | U      |        | U    | U      |
| Thrush, Swainson's             | 0      |        | 0    |        |
| Thrush, Wood*                  | С      | С      | U    |        |
| Titmouse, Tufted*              | U      | U      | U    | U      |
| Towhee, Rufous-sided*          | С      | С      | С    | С      |
| Vireo, Red-eyed*               | U      | U      |      |        |
| Vireo, Solitary                |        |        |      | R      |
| Vireo, White-eyed              | U      | U      | U    |        |
| Vireo, Yellow-throated         | R      | U      |      |        |
| Vulture, Black*                | U      | U      | U    | U      |
| Vulture, Turkey*               | С      | С      | С    | С      |
| Warbler, Black-and-white       | R      | R      |      |        |
| Warbler, Hooded*               | U      | U      |      |        |
| Warbler, Magnolia              | R      |        |      |        |
| Warbler, Northern Parula       | 0      | 0      |      |        |

| SPECIES                         | SPRING                    | SUMMER                   | FALL | WINTER |
|---------------------------------|---------------------------|--------------------------|------|--------|
| Warbler, Orange-crowned         |                           |                          |      | R      |
| ANIMALS (continued)             |                           |                          |      |        |
| BIRDS (continued)               |                           |                          |      |        |
| Warbler, Palm                   |                           |                          | R    | R      |
| Warbler, Pine*                  | U                         | 0                        | U    | U      |
| Warbler, Prairie*               | U                         | U                        |      |        |
| Warbler, Prothonotary*          | U                         | U                        |      |        |
| Warbler, Swainson's             | 0                         | 0                        |      |        |
| Warbler, Worm-eating            | R                         |                          |      |        |
| Warbler, Yellow*                | 0                         | 0                        |      |        |
| Warbler, Yellow-rumped          | С                         |                          | Α    | Α      |
| Warbler, Yellow-throated*       | U                         | U                        |      |        |
| Waterthrush, Northern           | R                         |                          | R    |        |
| Waxwing, Cedar                  | 0                         |                          | 0    | 0      |
| Wigeon, American                | U                         |                          | А    | А      |
| Whip-poor-widow                 | 0                         | 0                        | 0    | 0      |
| Willet                          | U                         |                          | 0    | 0      |
| Woodcock, American              | 0                         | 0                        | U    | С      |
| Woodpecker, Downy               | U                         | U                        | U    | U      |
| Woodpecker, Hairy*              | U                         | U                        | U    | U      |
| Woodpecker, Pileated*           | U                         | U                        | U    | U      |
| Woodpecker, Red-bellied         | U                         | U                        | U    | U      |
| Woodpecker, Red-cockaded*       | U                         | U                        | U    | U      |
| Woodpecker, Red-headed*         | 0                         | 0                        | 0    | 0      |
| Wood-pewee, Eastern             | U                         | U                        | U    |        |
| Wren, Carolina*                 | U                         | U                        | С    | С      |
| Wren, House*                    | U                         | U                        | U    |        |
| Wren, Marsh*                    | U                         | U                        | U    | U      |
| Wren, Sedge                     |                           |                          | U    | U      |
| Wren, Winter                    |                           |                          |      | 0      |
| Yellow-throat, Common*          | С                         | С                        | U    | U      |
| Yellowlegs, Greater             | U                         | U                        |      | U      |
| Yellowlegs, Lesser              | 0                         |                          | 0    | 0      |
| ANIMALS (CONTINUED)             |                           |                          |      |        |
| MAMMALS                         |                           |                          |      |        |
| Bat, Big Brown Eptesicus fuscus |                           |                          |      |        |
| Bat, Eastern Big-eared          |                           | Corynorhinus rafinesquii |      |        |
| Bat, Evening                    |                           | Nycticelus numeralis     |      |        |
| Bat, Hoary                      | Lasiurus cinereus         |                          |      |        |
| Bat, Red                        | Lasiurus borealis         |                          |      |        |
| Bat, Silver-haired              | Lasionycteris noctivagans |                          |      |        |

| SPECIES                             | SPRING      | SUMMER                     | FALL          | WINTER |  |
|-------------------------------------|-------------|----------------------------|---------------|--------|--|
| ear, Black                          |             | Ursus americana            |               |        |  |
| Beaver                              |             | Castor canadensis          |               |        |  |
| ANIMALS (CONTINUED)                 |             |                            |               |        |  |
| MAMMALS (CONTINUED)                 |             |                            |               |        |  |
| Bobcat                              |             | Lynx rufus                 |               |        |  |
| Coyote                              |             | Canis latrans              |               |        |  |
| Deer, White-tailed                  |             | Odocoileus virgir          | nianus        |        |  |
| Fox, Gray                           |             | Urocyon cinereo            |               |        |  |
| Fox, Red                            |             | Vulpes fulva               | <u> </u>      |        |  |
| Mink                                |             | Mustela vison              |               |        |  |
| Mole, Eastern                       |             | Scalopus aquation          | cus           |        |  |
| Mole, Star-nosed                    |             | Condylura cristat          |               |        |  |
| Mouse, Cotton                       |             | Peromyscus gos             |               |        |  |
| Mouse, Eastern Harvest              |             | Reithrodontomys            |               |        |  |
| Mouse, Golden                       |             | Ochrotomys nutta           | alli          |        |  |
| Mouse, House                        |             | Mus musculus               |               |        |  |
| Mouse, White-footed                 |             | Peromyscus leud            | copus         |        |  |
| Muskrat                             |             | Ondatra zibethica          |               |        |  |
| Myotis, Southeastern                |             | Myotis austroriparius      |               |        |  |
| Nutria (Exotic)                     |             | Myocastor coypus           |               |        |  |
| Opossum                             |             | Didelphis virginiana       |               |        |  |
| Otter, River                        |             | Lutra canadensis           |               |        |  |
| Pipistrelle, Eastern                |             | Pipistrellus subflavus     |               |        |  |
| Rabbit, Eastern Cottontail          |             | Sylvilagus floridanus      |               |        |  |
| Rabbit, Marsh                       |             | Sylvilagus palustris       |               |        |  |
| Raccoon                             |             | Procyon lotor              |               |        |  |
| Rat, Hispid Cotton                  |             | Sigmodon hispidus          |               |        |  |
| Rat, Norway                         |             | Rattus norvegicus          |               |        |  |
| Rat, Rice                           |             | Oryzomys palustris         |               |        |  |
| Shrew, Carolina Short-tailed        |             | Blarina carolinensis       |               |        |  |
| Shrew, Dismal Swamp Southeastern (7 | Threatened) | Sorex longorostris fisheri |               |        |  |
| Shrew, Least                        |             | Crytotis parva             |               |        |  |
| Shrew, Short-tailed                 |             | Blarina brevicauda         |               |        |  |
| Shrew, Southeastern                 |             | Sorex longirostris         |               |        |  |
| Squirrel, Gray                      |             | Sciurus carolinensis       |               |        |  |
| Squirrel, Southern Flying           |             | Glaucomys volans           |               |        |  |
| Vole, Meadow                        |             | Microtus pennsylvanicus    |               |        |  |
| Weasel,, Long-tailed                |             | Mustela frenata            |               |        |  |
| Woodchuck                           | Woodchuck   |                            | Marmota monax |        |  |
| Wolf, Red (Endangered)              |             | Canis rufus                |               |        |  |
| FAUNA                               |             |                            |               |        |  |
| TURTLES                             |             |                            |               |        |  |

| SPECIES                  | SPRING | SUMMER                          | FALL          | WINTER |
|--------------------------|--------|---------------------------------|---------------|--------|
| Cooter, Florida          |        | Chrysemys florida               | ana floridana |        |
| Mudturtle, Eastern       |        | Kinosternon subrubrum subrubrum |               |        |
| FAUNA A (continued)      |        |                                 |               |        |
| TURTLES A (continued)    |        |                                 |               |        |
| Turtle, Eastern Box      |        | Terrapeme caroli                | na carolina   |        |
| Turtle, Eastern Musk     |        | Sternotherus odo                |               |        |
| Turtle, Eastern Painted  |        | Chrysemys picta                 |               |        |
| Turtle, Snapping         |        | Chelydra serpent                |               |        |
| Turtle, Spotted          |        | Clemmys guttata                 | -             |        |
| Turtle, Yellow-bellied   |        | Chrysemys script                | a scripta     |        |
| FAUNA (continued)        |        | ,                               |               |        |
| SNAKES                   |        |                                 |               |        |
| Copperhead, Southern     |        | Agkistrodon conto               | ortrix        |        |
| Cottonmouth, Eastern     |        | Agkistrodon pisci               |               |        |
| Rattlesnake, Pygmy       |        | Sistrusus miliarius             |               |        |
| Rattlesnake, Timber      |        | Crotalus horridus               |               |        |
| Snake, Banded Water      |        | Nerodia fasciata f              | fasciata      |        |
| Snake, Black Rat         |        | Elaphe obsoleta o               | obsoleta      |        |
| Snake, Black Swamp       |        | Elaphe obseleta d               |               |        |
| Snake, Brown             |        | Pseudonaja textil               |               |        |
| Snake, Brown Water       |        | Natrix taxispilota              |               |        |
| Snake, Corn              |        | Elaphe guttata guttata          |               |        |
| Snake, Eastern Garter    |        | Thamnophis sirtalis sirtalis    |               |        |
| Snake, Eastern Hognose   |        | Heterdon platyrhinos            |               |        |
| Snake, Eastern King      |        | Lampropeltis getulus getulus    |               |        |
| Snake, Eastern Mud       |        | Farancia abacura abacura        |               |        |
| Snake, Eastern Ribbon    |        | Thamnophis sauritus sauritus    |               |        |
| Snake, Glossy Crayfish   |        | Regina rigida                   |               |        |
| Snake, Northern Brown    |        | Storeria dekayi dekayi          |               |        |
| Snake, Northern Ringneck |        | Diadophis punctatus edwardsii   |               |        |
| Snake, Northern Water    |        | Natrix sipedon sipedon          |               |        |
| Snake, Pine Woods        |        | Rhadinae flavilata              |               |        |
| Snake, Rainbow           |        | Farancia erythrog               | ram           |        |
| Snake, Red-Bellied       |        | Storeria occipiton              | naculata      |        |
| Snake, Red-Bellied Water |        | Natrix erythrogas               |               | er     |
| Snake, Rough Green       |        | Opheodrys aestiv                |               |        |
| Snake, Southern Ringneck |        | Diadophis puncta                |               |        |
| Snake, Worm              |        | Carphophis vermis               |               |        |
| Snake, Yellow Rat        |        | Elaphe obsoleta quadrivittata   |               |        |
| FAUNA (continued)        |        |                                 |               |        |
| SALAMANDERS              |        |                                 |               |        |
| Amphiuma, Two-toed       |        | Amphiuma means                  |               |        |
| Mudpuppy, Dwarf          |        | Necturus punctatus              |               |        |
| Newt, Eastern            |        | Notophthalmus viridescens       |               |        |
| Salamander, Dwarf        |        | Eurycea quadridigitata          |               |        |
| Salamander, Eastern Mud  |        | Pseudotriton montanus montanus  |               |        |
| Salamander, Mabee's      |        | Amybstema mabeei                |               |        |
| Salamander, Many-Lined   |        | Stereochilus marginatus         |               |        |

| SPECIES                        | SPRING  | SUMMER                           | FALL                      | WINTER                                |  |
|--------------------------------|---------|----------------------------------|---------------------------|---------------------------------------|--|
| Salamander, Marbled            | 0.11    | Ambystoma opacum                 |                           |                                       |  |
| FAUNA (continued)              |         | Ambystoma opacum                 |                           |                                       |  |
| SALAMANDERS (continued         |         |                                  |                           |                                       |  |
| Salamander, Redback            |         | Plethodon cinere                 | 118                       |                                       |  |
| Salamander, Slimy              |         | Plethodone glutir                |                           | · · · · · · · · · · · · · · · · · · · |  |
| Salamander, Southern Dusky     |         | Desmognathus a                   |                           | 3                                     |  |
| Salamander, Spotted            |         | Ambystoma muc                    |                           |                                       |  |
| Salamander, Three-lined        |         | Eurycea quttoline                |                           |                                       |  |
| Salamander, Two-lined          |         | Eurycea bislinea                 |                           |                                       |  |
| Siren, Greater                 |         | Siren lacertina                  | ·u                        |                                       |  |
| FAUNA (continued               |         | On on lacorana                   |                           |                                       |  |
| LIZARDS                        |         |                                  |                           |                                       |  |
| Anole, Green (Carolina Anole)  |         | Anolis carolinens                | ie                        |                                       |  |
| Lizard, Eastern Fence          |         | Sceloporus undu                  |                           | inus                                  |  |
| Lizard, Eastern Glass          |         | Ophisaures venti                 |                           | irius                                 |  |
| Lizard, Slender Glass          |         | Ophisaures atten                 |                           |                                       |  |
| Racerunner, Six-Lined          |         | Cnemidophorus :                  |                           |                                       |  |
| Skink, Broad-Headed            |         | Eumeces laticeps                 |                           |                                       |  |
| Skink, Ground                  |         | Leiolopisma later                |                           |                                       |  |
| Skink, Five-Lined              |         | Eumeces fasciati                 |                           |                                       |  |
| Skink, Southeastern Five-Lined |         | Eumeces inexpe                   |                           |                                       |  |
| FAUNA (continued               |         | Larriocco irrexpo                | Jidido                    |                                       |  |
| FROGS AND TOADS                |         |                                  |                           |                                       |  |
| Bullfrog                       |         | Rana catesbeiana                 |                           |                                       |  |
| Frog, Brimley's Chorus         |         | Pseudarcris brimleyi             |                           |                                       |  |
| Frog, Carpenter                |         | Rana virgatipes                  |                           |                                       |  |
| Frog, Gray Tree                |         | Hyla chrysoscelis (diploid form) |                           |                                       |  |
| Frog, Green                    |         | Rana clamitans melanota          |                           |                                       |  |
| Frog, Green Tree               |         | Hyla gratiosa                    |                           |                                       |  |
| Frog, Little Grass             |         | Limnaoedus ocularis              |                           |                                       |  |
| Frog, Ornate Chorus            |         | Pseudacris ornata                |                           |                                       |  |
| Frog, Pickerel                 |         | Rana palustris                   |                           |                                       |  |
| Frog, Pine Woods Tree          |         | Hyla femoralis                   |                           |                                       |  |
| Frog, Southern Chorus          |         | Pseudacris nigrit                | <u> </u>                  |                                       |  |
| Frog, Southern Cricket         |         | Acris gryllus gyrll              |                           |                                       |  |
| Frog, Southern Leopard         |         | Rana utricularia                 |                           |                                       |  |
| Frog, Squirrel Tree            |         | Hyla squirella                   |                           |                                       |  |
| Peeper, Northern Spring        |         | Hyla cinera ciner                | <br>а                     |                                       |  |
| Spadefoot, Eastern             |         | Scaphiopus holbrooki holbrooki   |                           | i                                     |  |
| Toad, Eastern Narrow-Mouthed   |         |                                  | Gastrophryne carolinensis |                                       |  |
| pad, Fowler's                  |         | Bufo woodhousei fowleri          |                           |                                       |  |
| Toad, Oak                      | ad, Oak |                                  | Bufo quercicus            |                                       |  |
| Foad, Southern                 |         | Bufo terrestris                  |                           |                                       |  |
| FLORA                          |         |                                  |                           |                                       |  |
| TREES                          |         |                                  |                           |                                       |  |
| Ash, Carolina                  |         | Fraxinus caroliniana             |                           |                                       |  |
| Ash, Green                     |         | Fraxinus pennsylvanica           |                           |                                       |  |
| Bald cypress                   |         | Taxodium distichum               |                           |                                       |  |

| SPECIES                             | SPRING | SUMMER                       | FALL        | WINTER |
|-------------------------------------|--------|------------------------------|-------------|--------|
| FLORA (continued                    |        |                              |             |        |
| TREES (continued                    |        |                              |             |        |
| Bay, Loblolly                       |        | Gordonia lasianthus          |             |        |
| Bay, Sweet                          |        | Magnolia virginia            |             |        |
| Birch, River                        |        | Betula nigra                 |             |        |
| Boxelder                            |        | Acer negundo                 |             |        |
| Cedar, Atlantic White               |        | Chamaecyparis                | hyoides     |        |
| Cedar, Eastern Red                  |        | Juniperus virginia           |             |        |
| Cherry, Black                       |        | Prunus serotina              |             |        |
| Dogwood, Flowering                  |        | Cornus florida               |             |        |
| Elm, American                       |        | Ulmus americana              | <del></del> |        |
| Hickory, Mockernut                  |        | Carya tomentosa              |             |        |
| Hickory, Pignut                     |        | Carya glabra                 |             |        |
| Hickory, Water                      |        | Carya aquatica               |             |        |
| Holly, American                     |        | Ilex opaca                   |             |        |
| Locust, Black                       |        | Robinia pseudo-              | acacia      |        |
| Maple, Red                          |        | Acer rubrum                  |             |        |
| Maple, Silver                       |        | Acer saccharinui             | n           |        |
| Mulberry, Red                       |        | Morus rubra                  |             |        |
| Oak, Cherrybark                     |        | Quercus pagoda               | folia       |        |
| Oak, Laurel                         |        | Quercus laurifolia           |             |        |
| Oak, Southern Red                   |        | Quercus falcata              |             |        |
| Oak, Water                          |        | Quercus nigra                |             |        |
| Oak, Willow                         |        | Quercus phellos              |             |        |
| Pecan                               |        | Carya illinoensis            |             |        |
| Persimmon, Common                   |        | Diospyros virginiana         |             |        |
| Pine, Loblolly                      |        | Pinus taeda                  |             |        |
| Pine, Pond                          |        | Pinus serotina               |             |        |
| Sweetgum                            |        | Liquidambar styr             | aciflua     |        |
| Sycamore                            |        | Platanus occider             |             |        |
| Tree, Toothache                     |        | Zanthoxylum clava-herculis   |             |        |
| Tupelo, Swamp                       |        | Nyssa sylvatica var. biflora |             |        |
| Tupelo, Water                       |        | Nyssa aquatica               |             |        |
| Willow, Black                       |        | Salix nigra                  |             |        |
| Wilow, Coastal Plain, Ward's, Swamp |        | Salix caroliniana            |             |        |
| Wilow, Sandbar                      |        | Salix exigua                 |             |        |
| FLORA (continued                    | •      |                              |             |        |
| SHRUBS                              |        |                              |             |        |
| Alder, Common                       |        | Alnus serrulata              |             |        |
| Bayberry, Northern                  |        | Myrica pennsylvanica         |             |        |
| Blackberry, Serrate Leaf            |        | Rubus argutus                |             |        |
| Blackberry, Sand                    |        | Rubus cuneifolius            |             |        |
| Blueberry, Black Highbush           |        | Vaccinium atrococcum         |             |        |
| Blueberry, Elliott's                |        | Vaccinium elliotti           |             |        |
| Buttonbush                          |        | Cephalanthus occidentalis    |             |        |
| Dewberry, Prickly                   |        | Rubus flagellaris            |             |        |
| Dogwood, Silky                      |        | Cornus amomum                |             |        |

| SPECIES                         | SPRING              | SUMMER                       | FALL                | WINTER |  |
|---------------------------------|---------------------|------------------------------|---------------------|--------|--|
| FLORA (continued)               | 0                   |                              | . , , ,             |        |  |
| SHRUBS (continued)              |                     |                              |                     |        |  |
| Elder, Marsh                    |                     | Iva imbricata                |                     |        |  |
| Elderberry, American            |                     | Sambucus canad               | densis              |        |  |
| Fetterbush, Swamp               |                     | Leucothoe racen              |                     |        |  |
| Gallberry, Sweet or Large       |                     | Ilex coriacea                | 1000                |        |  |
| Groundsel Tree, High Tide Bush  |                     | Baccharis halimi             | folia               |        |  |
| Holly, Yaupon                   |                     | Ilex vomitoria               | Tona                |        |  |
| Huckleberry, Squaw              |                     | Vaccinium stami              | neum                |        |  |
| Inkberry, Bitter Gallberry      |                     | Ilex glabra                  | 104111              |        |  |
| Oak, Dwarf                      |                     | Quercus prinoide             | 2.5                 |        |  |
| Oak, Scrub                      |                     | Quercus marilan              |                     |        |  |
| Pepperbush, Sweet               |                     | Clethra alnofolia            | aroa                |        |  |
| Possumhaw                       |                     | Viburnum nudum               | 7                   |        |  |
| Redbay                          |                     | Persea borbonia              |                     |        |  |
| Redbay, Swamp                   |                     | Persea palustris             |                     |        |  |
| Privet, Chinese (Exotic)        |                     | Ligustrum chiner             | nse                 |        |  |
| Rose, Swamp                     |                     | Rosa palustris               |                     |        |  |
| Shadbush, Serviceberry          |                     | Amelanchier can              | densis              |        |  |
| Sumac, Winged                   |                     | Rhus copallina               |                     |        |  |
| Sweetspire, Virginia            |                     | Itea virginica               |                     |        |  |
| Titi                            |                     | Cyrilla racemiflora          |                     |        |  |
| Waxmyrtle                       |                     | Myrica cerifera              |                     |        |  |
| FLORA (continued)               |                     |                              |                     |        |  |
| WOODY VINES                     |                     |                              |                     |        |  |
| Creeper, Virginia               |                     | Parthenocissus quinquefolia  |                     |        |  |
| Grape, Muscadine                |                     | Vitis rotundifolia           |                     |        |  |
| Grape, Pigeon                   |                     | Vitis cinerea var. floridana |                     |        |  |
| Greenbrier, Cat                 |                     | Smilax gluca                 |                     |        |  |
| Greenbrier, Common              |                     | Smilax rotundifolia          |                     |        |  |
| Greenbrier, Ear-leaf            |                     | Smilax auriculata            |                     |        |  |
| Greenbrier, Laurel-Leaf         |                     | Smilax laurifolia            |                     |        |  |
| Greenbrier, Saw                 |                     | Smilax bona-nox              |                     |        |  |
| Honeysuckle, Coral              |                     | Lonicera semper              | virens              |        |  |
| Honeysuckle, Japanese (Exotic)l |                     | Lonicera japonic             | а                   |        |  |
| Ivy, Poison                     |                     | Rhus radicans                |                     |        |  |
| Trumpetcreeper                  |                     | Campsis radicans             |                     |        |  |
| Vine, Pepper                    |                     | Ampelopsis arborea           |                     |        |  |
| Wisteria (Exotic)               |                     | Wisteria chinensis           |                     |        |  |
| FLORA                           |                     |                              |                     |        |  |
| FORBS (BROADLEAF HERBACEOUS     | S PLANTS)           |                              |                     |        |  |
| Alligatorweed (Exotic)          |                     | Alternanthera philoxeroides  |                     |        |  |
| Arrow Arum                      |                     | Peltandra virginica          |                     |        |  |
| Arrowhead, Awl-leaf             | Arrowhead, Awl-leaf |                              | Sagittaria subulata |        |  |
| Arrowhead, Broadleaf            |                     | Sagittaria latifolia         |                     |        |  |
| Arrowhead, Bulltongue           |                     | Sagittaria lancifolia        |                     |        |  |
| Aster, Bushy                    |                     | Aster dumosus                |                     |        |  |

| SPECIES                     | SPRING       | SUMMER                             | FALL             | WINTER |  |
|-----------------------------|--------------|------------------------------------|------------------|--------|--|
| FLORA (continued)           |              |                                    |                  |        |  |
| FORBS (BROADLEAF HERBACEOUS | S PLANTS) (c | continued)                         |                  |        |  |
| Bean, Trailing Wild         |              | Strophostyles helvola              |                  |        |  |
| Bedstraw, Catchweed         |              | Galium aparine                     |                  |        |  |
| Beggarticks, Smooth         |              | Bidens laevis                      |                  |        |  |
| Bladderwort                 |              | Utricularia spp.                   |                  |        |  |
| Buttercup, Celery-Leaf      |              | Ranunculus scel                    | eratus           |        |  |
| Buttonweed                  |              | Diodia spp.                        |                  |        |  |
| Cactus                      |              | Opuntia compres                    | ssa              |        |  |
| Camphor Weed                |              | Pluchea purpura                    |                  |        |  |
| Centella                    |              | Centella asiatica                  |                  |        |  |
| Cherry, Ground              |              | Physalis visocos                   |                  | <br>a  |  |
| Chickweed, Mouse-Ear        |              | Cerastium vicosu                   |                  |        |  |
| Clover, Crimson (Exotic)    |              | Trifolium incarna                  |                  |        |  |
| Clover, White (Exotic)      |              | Trifolium repens                   |                  |        |  |
| Cocklebur, Rough            |              | Xanthium struma                    | arium            |        |  |
| Coontail                    |              | Ceratophyllum d                    |                  |        |  |
| Cranesbill, Carolina        |              | Geranium carolir                   |                  |        |  |
| Cress, Bitter               |              | Cardamine hairs                    |                  |        |  |
| Cucumber, Creeping          |              | Melothria pendul                   |                  |        |  |
| Cudweed, Narrow-Leaf        |              | Gnaphalium purpureum var. falcatum |                  |        |  |
| Daisy Fleabane              |              | Erigeron canadensis                |                  |        |  |
| Daisy, False                |              | Eclipta alba                       |                  |        |  |
| Dandelion, Dwarf            |              | Krigia virginica                   |                  |        |  |
| Dock, Curly                 |              | Rumex crispa                       |                  |        |  |
| Dock, Water                 |              | Rumex verticillatus                |                  |        |  |
| Dog Fennel, Small           |              | Eupatorium capillifolium           |                  |        |  |
| Dropwort, Water             |              | Oxypolis rigidior                  |                  |        |  |
| Duckweed, Greater           |              | Spirodela polythiza                |                  |        |  |
| Duckweed, Minute            |              | Lemna perpusilla                   |                  |        |  |
| Elephant's Foot             |              | Elephantopus nudatus               |                  |        |  |
| Feather, Parrot             |              | Myriophyllum brasiliense           |                  |        |  |
| Fimbry, Forked              |              | Fimbristylis dicho                 |                  |        |  |
| Fleabane                    |              | Pluchea pupuras                    |                  |        |  |
| Frogbit                     |              | Limnobium spon                     |                  |        |  |
| Frogfruit                   |              | Lippia lanceolata                  |                  |        |  |
| Goldenrod, Anisescented     |              | Solidago odora                     |                  |        |  |
| Goldenrod, Rough-leaved     |              | Solidago rugosa                    |                  |        |  |
| Goldentop, Slender          |              | Euthamia tenuifolia                |                  |        |  |
| Goldenrod, Sweet            |              | Euthamia graminifolia              |                  |        |  |
| Grasswort, Carolina         |              | Lilaeopsis carolinensis            |                  |        |  |
| Grasswort, Eastern          |              | Lilaeopsis chinensis               |                  |        |  |
| Grounsel, Wooly             |              | Senecio tomentosus                 |                  |        |  |
| Hemlock, Poison             |              | Cicuta maculata                    |                  |        |  |
| Hempweed, Climbing          |              |                                    | Mikania scandens |        |  |
| Horehound, Water            |              | Lycopus virginicus                 |                  |        |  |
| Hyssop, Water               |              | Bacopa monnieri                    |                  |        |  |

| SPECIES                     | SPRING            | SUMMER                    | FALL               | WINTER |
|-----------------------------|-------------------|---------------------------|--------------------|--------|
| FLORA (continued)           |                   |                           |                    |        |
| FORBS (BROADLEAF HERBACEOU  | S PLANTS) (d      | continued)                |                    |        |
| Ironweed, Tall              | <u> </u>          | Vernonia gigantea         |                    |        |
| Jessamine, Yellow           |                   | Gelsemium sem             |                    |        |
| Jimsonweed (Exotic)         |                   | Datura stramoniu          |                    |        |
| Lespedeza, Sericea (Exotic) |                   | Lespedeza cune            |                    |        |
| Lettuce, Wild               |                   | Lactuca canader           |                    |        |
| Lobelia, Downy              |                   | Lobelia puberula          |                    |        |
| Loosestrife, False          |                   | Ludwigia alternif         | olia               |        |
| Mallow, Seashore            |                   | Kosteletzkya virg         |                    |        |
| Mallow, Swamp Rose          |                   | Hibiscus mosche           |                    |        |
| Marigold, Nodding Bur       |                   | Bidens cernua             | <u></u>            |        |
| Medic, Black (Exotic)       |                   | Medicago lupalin          | <br>а              |        |
| Milfoil, Eurasian (Exotic)  |                   | Myriophyllum spi          |                    |        |
| Milfoil, Water              |                   | Myriophyllum exa          |                    |        |
| Monarda, Dotted             |                   | Monarda punctat           |                    |        |
| Morningglory, Saltmarsh     |                   | Ipomoea sagittat          |                    |        |
| Mudflower, Shade            |                   | Micranthemum u            |                    |        |
| Mudwort, Awl-leaf           |                   | Limosella subula          |                    |        |
| Nettle, Horse               |                   | Solanum caroline          |                    |        |
| Niad                        |                   | Najas quadalupe           |                    |        |
| Pea, Partridge              |                   | Cassia fasciculat         |                    |        |
| Pearlwort, Trailing         |                   | Sagina decumbens          |                    |        |
| Pennywort, Water            |                   | Hydrocotyle umbellata     |                    |        |
| Pennywort, Floating         |                   | Hydrocotyle ranunculoides |                    |        |
| Pennywort, False            |                   | Centella asiatica         |                    |        |
| Pickerelweed                |                   | Pontederia cordata        |                    |        |
| Pimpernel, Water            |                   | Samolus parviflorus       |                    |        |
| Pink, Sea                   |                   | Sabatia stellaris         |                    |        |
| Pinweed, Leggett's          |                   | Lechea pulchella          |                    |        |
| Plantain, Pale Seed         |                   | Plantago virginica        |                    |        |
| Pondweed, Leafy             |                   | Potamogeton foliosus      |                    |        |
| Pondweed, Sago              |                   | Potamogeton pectinatus    |                    |        |
| Pondweed, Clasping-Leaf     |                   | Potamogeton perfoliatus   |                    |        |
| Pondweed, Bushy             |                   | Najas flexilis            |                    |        |
| Pondweed, Horned            |                   | Zannichellia palustris    |                    |        |
| Pondweeds                   |                   | Najas spp.                |                    |        |
| Primrose, Evening           | Primrose, Evening |                           | Oenothera humifusa |        |
| Purslane, Water             |                   |                           | Ludwigia palustris |        |
| Rabbit Tobacco              |                   | Gnaphalium obtusifolium   |                    |        |
| Ragweed, Annual             |                   | Ambrosia artemisiifolia   |                    |        |
| Redstem, Pink               |                   | Ammania teres             |                    |        |
| Rocket, American Sea        |                   | Cakile edentula           |                    |        |
| Rocket, Harper's Sea        |                   | Cakile harperi            |                    |        |
| Salad, Corn                 |                   | Valerianella radiata      |                    |        |
| Sandmat, Seaside            |                   | Chamaesyce polygonifolia  |                    |        |
| Skullcap, Hyssop            |                   | Scutellaria integr        | ifolia             |        |

| SPRING                          | SUMMER                | FALL   | WINTER  |  |
|---------------------------------|-----------------------|--|---|--|
|                                 |                       |  |   |  |
| PLANTS) (c                      | ontinued)             |  |   |  |
| ,                               |                       | tatum  |   |  |
|                                 |                       |  |   |  |
|                                 | Glycine max           |  |   |  |
|                                 |                       | alum   |   |  |
|                                 |                       |  |   |  |
|                                 | Melilotus alba        | , ,  |   |  |
|                                 | Chenopodium ar        | mbrosioides  |   |  |
|                                 |                       |  |   |  |
|                                 |                       | ım   |   |  |
|                                 | Eupatorium hyss       | opifolium  |   |  |
|                                 |                       |  |   |  |
|                                 |                       |  |   |  |
|                                 |                       |  |   |  |
|                                 | Nasturtium officia    | nale   |   |  |
|                                 |                       |  |   |  |
|                                 |                       |  |   |  |
|                                 |                       | ulata  |   |  |
|                                 |                       |  |   |  |
|                                 |                       |  |   |  |
|                                 |                       |  |   |  |
|                                 |                       |  |   |  |
|                                 | Paspalum notatum      |  |   |  |
|                                 |                       |  |   |  |
|                                 |                       |  |   |  |
|                                 | Poa annua             |  |   |  |
|                                 | Andropogon glomeratus |  |   |  |
|                                 | <del>-</del>          |  |   |  |
|                                 | Andropogon ternarius  |  |   |  |
|                                 |                       |  |   |  |
|                                 |                       |  |   |  |
|                                 |                       |  |   |  |
|                                 |                       | ora  |   |  |
|                                 |                       |  |   |  |
|                                 |                       |  |   |  |
|                                 |                       | acea   |   |  |
|                                 |                       |  |   |  |
|                                 |                       |  |   |  |
| Dallisgrass (Exotic) Deertongue |                       | Dichanthelium clandestinum   |   |  |
| Eelgrass                        |                       |  |   |  |
| Fescue, Tall (Exotic)I          |                       |  |   |  |
|                                 | Setaria virdis        |  |   |  |
|                                 | Sacciolepis striata   |  |   |  |
|                                 |                       |  |   |  |
|                                 | Ruppia maritima       |  |   |  |
|                                 |                       |  |   |  |
|                                 | PLANTS) (c            | Rumex hastatulu Glycine max Hypericum strag Callitriche hetero Melilotus alba Chenopodium ar Salsola kali Cirsium horridulu Eupatorium hyss Linaria canadens Spiranthes verna Viola lanceolata Nasturtium officia Proserpinaca pa Cassia nictitans Chimaphila maca Hypericum hype Achillea millefolia  Paspalum notatu Echinochloa crus Cynodon dactylo Poa annua Andropogon glor Schizachyrium s Andropogon term Andropogon virg Spartina cynosus Spartina patens Spartina alternifi Zea mays Digitaria spp. Zizaniopsis milea Leersia oryzoide Paspalum dilatata Dichanthelium cl Vallisneria ameri Lolium arundina Setaria virdis Sacciolepis stria Sisyrinchium mu | Polygonum punctatum Rumex hastatulus Glycine max Hypericum stragalum Callitriche heterophylla Melilotus alba Chenopodium ambrosioides Salsola kali Cirsium horridulum Eupatorium hyssopifolium Linaria canadensis Spiranthes vernalis Viola lanceolata Nasturtium officinale Proserpinaca palustris Cassia nictitans Chimaphila maculata Hypericum hypericoides Achillea millefolium  Paspalum notatum Echinochloa crusgalli Cynodon dactylon Poa annua Andropogon glomeratus Schizachyrium scoparium Andropogon virginicus Spartina cynosuroides Spartina patens Spartina alterniflora Zea mays Digitaria spp. Zizaniopsis mileacea Leersia oryzoides Paspalum dilatatum Dichanthelium clandestinum Vallisneria americana Lolium arundinaceum Setaria virdis Sacciolepis striata Sisyrinchium mucronatum Ruppia maritima |  |

| SPECIES                   | SPRING | SUMMER                      | FALL    | WINTER |
|---------------------------|--------|-----------------------------|---------|--------|
| FLORA (continued)         |        |                             |         |        |
| GRASSES (continued)       |        |                             |         |        |
| Grass, Yellow-eyed        |        | Xyris jupicai               |         |        |
| Johnsongrass (Exotic)     |        | Sorghum halpen              | se      |        |
| Knotgrass                 |        | Paspalum distich            |         |        |
| Maidencane                |        | Panicum hemitor             |         |        |
| Millet (Exotic)           |        | Setaria spp.                |         |        |
| Orangegrass               |        | Hypericum genti             | anoides |        |
| Orchardgrass (Exotic)     |        | Dactylis glomera            |         |        |
| Panicgrass, Beaked        |        | Panicum anceps              |         |        |
| Panicgrass, Velvet        |        | Dichanthelium so            |         |        |
| Panicum, Fall             |        | Panicum dichoto             |         |        |
| Plumegrass, Sugarcane     |        | Saccharum giga              |         |        |
| Purpletop                 |        | Tridens flavus              |         |        |
| Reed, Common (Exotic)     |        | Phragmites aust             | ralis   |        |
| Ryegrass, Annual (Exotic) |        | Lolium multifloru           |         |        |
| Saltgrass, Seashore       |        | Distichlis spicata          |         |        |
| Sawgrass                  |        | Cladium jamaice             | nse     |        |
| Sorghum                   |        | Sorghum bicolor             |         |        |
| Switchgrass               |        | Panicum virgatui            | m       |        |
| Watergrass                |        | Hydrochloa spp.             |         |        |
| Wheat (Exotic)            |        | Triticum aestivum           |         |        |
| Woodoats, Slender         |        | Chasmanthium laxum          |         |        |
| FLORA (continued)         |        |                             |         |        |
| GRASSLIKE PLANTS          |        |                             |         |        |
| Beakrush, Clustered       |        | Rhynchospora glomerata      |         |        |
| Beakrush, Loosehead       |        | Rhynchospora chalorocephala |         |        |
| Bulrush, Softstem         |        | Scirpus validus             |         |        |
| Cattail, Common           |        | Typha latifolia             |         |        |
| Cattail, Narrow-leaf      |        | Typha angustifolia          |         |        |
| Cattail, Southern         |        | Typha domingensis           |         |        |
| Flatsedge, Slender        |        | Cyperus fillicinus          |         |        |
| Flatsedge, Strawcolored   |        | Cyperus strigosu            | IS      |        |
| Iris, Virginia            |        | Iris virginica              |         |        |
| Iris, Yellow Water        |        | Iris pseudoacoru            |         |        |
| Rush, Canada              |        | Juncus canaden              | sis     |        |
| Rush, Turnflower          |        | Juncus biflorus             |         |        |
| Rush, Black Needle        |        | Juncus roemerianus          |         |        |
| Rush, Leathery            |        | Juncus coriaceus            |         |        |
| Rush, Soft                |        | Juncus effusus              |         |        |
| Sedge, Egg-bracted        |        | Carex ovalis                |         |        |
| Spikerush, Blunt          |        | Eleocharis obtuse           |         |        |
| Spikerush, Dwarf          |        | Eleocharis parvula          |         |        |
| Spikerush, Foursquare     |        | Eleocharis quadrangulata    |         |        |
| Spikerush, Small-Fruit    |        | Eleocharis microcarpa       |         |        |
| Spikerush, Yellow         |        | Eleocharis flavescens       |         |        |
| Threesquare, Common       |        | Scirpus pungens             |         |        |

| SPECIES                      | SPRING               | SUMMER         | FALL  | WINTER |  |
|------------------------------|----------------------|----------------|-------|--------|--|
| FLORA (continued)            | FLORA (continued)    |                |       |        |  |
| GRASSLIKE PLANTS (continued) |                      |                |       |        |  |
| Threesquare, Olney           | Scirpus olneyi       |                |       |        |  |
| Woolgrass                    | Scirpus cyperinus    |                |       |        |  |
| FERN                         |                      |                |       |        |  |
| Fern, Cinnamon               | (                    | Osmunda cinnar | momea |        |  |
| Fern, Netted Chain           | Woodwardia areolata  |                |       |        |  |
| MOSS                         |                      |                |       |        |  |
| Moss, Spanish                | Tillandsia usneoides |                |       |        |  |

# Appendix VII. Priority Bird Species and Species Suites

| Habitat  | Extremely High Priority                       | High Priority   |
|--|---|---|
| Pocosin –Grass Stage,<br>Open Country                            | Bachman's Sparrow<br>Henslow's Sparrow        | Henslow's Sparrow Buff-breasted Sandpiper Bobolink Yellow Rail American Woodcock Short-eared Owl Sedge Wren                         |
| Pocosin – Shrub Stage  | Bachman's Sparrow<br>Henslow's Sparrow        | Henslow's Sparrow<br>American Woodcock<br>Prairie Warbler<br>Northern Bobwhite<br>Field Sparrow                                     |
| Pocosin-Conifer-<br>Hardwood                                     | Black-throated Green Warbler                  | Wood Thrush Northern Parula Hooded Warbler Worm-eating Warbler Yellow-throated Warbler  |
| Tall Pocosin – Pond Pine,<br>Forested Wetlands                   | Swainson's Warbler<br>Red-cockaded Woodpecker | Brown-headed Nuthatch Prairie Warbler Northern Bobwhite Cerulean Warbler American Woodcock American Black Duck Prothonotary Warbler |
| Emergent Wetland - Moist<br>Soil Units                           |   | Yellow Rail<br>King Rail<br>American Black Duck<br>Virginia Rail  |
| Mudflats (Drought Years,<br>Water Management in<br>Impoundments) |   | Stilt Sandpiper<br>Solitary Sandpiper<br>Buff-breasted Sandpiper  |

| Habitat  | Moderate Priority  | Local or Regional Interest  |
|--|--|---|
| Pocosin –Grass Stage,<br>Open Country                      | Grasshopper Sparrow<br>Loggerhead Shrike<br>Palm Warbler<br>Northern Harrier<br>Barn Owl | Eastern Kingbird<br>Eastern Meadowlark<br>Bald Eagle  |
| Pocosin – Shrub Stage                                      | Eastern Towhee<br>Palm Warbler   | White-eared Vireo<br>Orchard Oriole<br>Whip-poor-will   |
| Pocosin – Conifer -<br>Hardwood                            | Yellow-billed Cuckoo<br>Carolina Chickadee   | Acadian Flycatcher<br>Yellow-throated Vireos<br>Eastern Wood-peewee<br>Black-and-white Warbler                  |
| Tall Pocosin - Pond Pine,<br>Forested Wetlands             | Rusty Blackbird<br>Red-headed Woodpecker<br>Chuck-will's-widow<br>Pine Warbler           | Louisiana Waterthrush<br>Wood Duck<br>Mississippi Kite<br>Bald Eagle  |
| Colonial Tree and/or<br>Brush-nesting Waterbirds           |  | Great Blue Heron Black-crowned Night Heron Great Egret Snowy Egret Little Blue Heron Yellow-crowned Night Heron |
| Emergent Wetland - Moist<br>Soil Units                     | American Bittern<br>Least Bittern<br>Northern Harrier                                    | Peregrine Falcon<br>Bald Eagle  |
| Mudflats (drought years, water management in impoundments) | Least Sandpiper<br>Greater Yellowlegs, Pectoral<br>Sandpiper                             |   |

## Appendix VIII. Budget Requests

#### REFUGE OPERATION NEEDS SYSTEM (RONS) PROJECTS

Projects are ordered by the project number the first two digits of which stand for fiscal year the project was developed. The numbers are listed in the management alternatives.

Projects are listed as tier 1 projects that support approved critical mission or approved minimum staff or tier 2 projects that do not.

Project 97001 - Conduct Long-term Monitoring (2 half-time biological technicians)
Tier 2 Project
First Year Request \$130,000, Recurring Request \$69,000
Station Rank - 4

This project would provide the funding to hire two half-time GS-7 biological technicians to conduct long-term monitoring of wildlife populations and vegetative communities for the purposes of determining the effects of past management actions and to guide future management decisions. Key species to be monitored would include red-cockaded woodpeckers (endangered), black bear, American alligator, waterfowl, shorebirds, neotropical migratory birds, and other migratory birds. Key vegetative communities would include Atlantic white cedar stands (considered globally threatened) and intensively managed, seasonally flooded wetlands within moist-soil units. Because of the dense shrub understory layer in the pocosin wetlands, red-cockaded woodpecker cavity tree surveys must be done with aircraft, followed by cutting trails in to the site for monitoring/management access. These technicians would also monitor the refuge's 200+ wood duck boxes for nesting success, as well as assist with waterfowl banding and other research efforts.

Project 97008 - Enhance Restoration and Management of Pocosin and Moist-soil Wetlands Tier 2 Project First Year Request \$410,000, Recurring Request \$20,000 Station Rank -12

This project would provide the funding to enhance restoration of 20,000 acres of pocosin wetlands and improve management of 700 acres of seasonally flooded wetlands (moist-soil units). Pocosin is a unique type of wetland that is rapidly disappearing worldwide. Atlantic white cedar stands are often found within pocosins and this species is considered globally threatened. Intensively managed moist-soil units have become very important to waterfowl, shorebirds, and other migratory species due to the overall loss of wetland habitat nationwide. Pocosin Lakes Refuge protects vast expanses of pocosin and the Pungo Unit contains several important moist-soil units. Native trees, tree planting equipment, contract labor, a roller chopper, equipment transport vehicles, and other equipment are needed.

Project 97009 - Provide Essential Visitor and Resource Protection (Law Enforcement Officer) Tier 2 Project
First Year Request \$65,000, Recurring Request \$71,000
Station Rank - 1

This project would provide the funding to hire a full-time GS-9 law enforcement officer to protect refuge visitors and resources on this 113,000-acre refuge, spanning portions of three counties. The majority of the refuge is open to hunting of several game species. Nearly six months of open hunting seasons attract over 8,000 hunters annually. Private hunt clubs surround the refuge. A new visitor center/environmental education center was opened in 2002, and visitation is expected to eventually exceed 400,000 visitors annually. An additional full-time officer is needed to combat increasing incidences of vandalism, timber and other trespass, dumping, incidents involving reintroduced endangered red wolves and other issues, such as suspected drug problems. The current law enforcement strength is one full-time officer shared with another refuge and a dual-function officer, a position that will be soon phased out as part of the conversion to a more professional law enforcement cadre.

Project 97013 - Develop a Cultural Resource Plan Tier 2 Project First Year Request \$50,000, Recurring Request \$0 Station Rank - 999

Develop a cultural resource plan and coordinate with the State Historic Preservation Officer. Identify various sites. The refuge is over 113,000 acres in size and has never had a cultural resource survey. Native Americans are known to have utilized the area, but no sites are identified.

Project 97021 - Develop a Public Use Plan (Resource Specialist) Tier 2 Project First Year Request \$85,000, Recurring Request \$59,000 Station Rank - 999

This project would provide the funding to hire a GS-7 park ranger to develop a public use plan that describes the needs and the direction of the refuge's public use program, in coordination with the Regional Office and planning teams. The plan must be developed to implement the Partnership for the Sounds in joint educational/outreach efforts. This is one of the largest partnerships on the east coast. The 113,000-acre refuge would have 450,000 visitors with no plan.

Project 99001 - Improve Waterfowl Monitoring Projects Tier 2 Project First Year Request \$65,000, Recurring Request \$30,000 Station Rank - 999

This project would provide the funding to hire two quarter-time GS-5 biological technicians to capture and band 400 wood ducks from July – September, and capture, neck collar, and band 250 tundra swans from December - March. The capture would be accomplished with nets propelled by rockets and/or swim in traps. New wood duck boxes would also be erected while old boxes would be checked and repaired. Moist-soil plants would be surveyed to determine food quality and abundance before waterfowl arrive in the fall. Water levels would be maintained throughout the year to provide optimum plant growth conditions, as well as standing water during winter waterfowl months. Two seasonal technicians would be needed to accomplish activities.

Project 99002 - Monitor Endangered Red-cockaded Woodpeckers Tier 2 Project First Year Request \$30,000, Recurring Request \$20,000 Station Rank - 5

This project would provide the funding to conduct aerial and ground surveys of the endangered redcockaded woodpecker and manage its habitat in accordance with guidelines in the Service's Recovery and Management Plan for Red-cockaded Woodpeckers and their habitat. Because of the dense shrub understory layer in pocosin wetlands found in this area, red cockaded woodpecker cavity tree surveys must be conducted with aircraft followed by cutting trails in to the site for monitoring/management access.

Project 99009 - Purchase Boat, Motor, and Trailer Tier 2 Project First Year Request \$20,000, Recurring Request \$5,000 Station Rank - 999

This project would provide the funding to purchase a boat, which would be essential to management of several land tracts that have boat access only or to access portions of land tracks that have boat access only. Two partners' tracks - Buck Ridge and Roper Island - would require a boat for access as well as Frying Pan and a large portion of the refuge.

Project 99010 - Enhance Refuge Access for Protection, Management, and Public Use (Equipment Operator)

Tier 2 Project First Year Request \$65,000, Recurring Request \$59,000 Station Rank - 12

This project would provide the funding to hire a WG-9 equipment operator to enhance refuge access for fire fighting, prescribed burning, law enforcement, and other management purposes, as well as public use activities through improved maintenance of over 100 miles of refuge roads and 25 miles of firebreaks. All refuge roads are dirt and require constant maintenance due to the soil type (high organic peat) of the region. Catastrophic wildfires have occurred in and around the refuge, and the risk of these fires remains high. Roads and firebreaks provide the access needed to control fires while they are small. In addition, over 10,000 hunters and thousands of other visitors use many of these roads each year to pursue their recreational activities, resulting in road damage and increased maintenance requirements. Additional manpower (an equipment operator) is needed to properly maintain refuge roads and firebreaks.

Project 99012 - Effectively Operate the Walter B. Jones, Sr. Center for the Sounds (Park Ranger, Office Assistant/Receptionist)

Tier 2 Project

First Year Request \$140,000, Recurring Request \$149,000

Station Rank - 2

This project would provide the funding to hire a GS-5 park ranger and GS-5 office assistant to provide environmental education and interpretation to a projected 400,000 visitors annually at the Walter B. Jones, Sr., Center for the Sounds and Pocosin Lakes Refuge headquarters facility. Construction of this \$1.9 million facility was completed in FY 01. It is located adjacent to a rest area on U.S. Highway 64, the main route to North Carolina's outer banks beaches. More than one million vehicles pass the site every year. Maintenance services are needed to keep this highly visible, award-winning facility

clean and presentable to the public. Current refuge staffing is not adequate to perform this function and the building is already showing some signs of neglect. Brochures, cleaning supplies, utilities, and other materials are needed to properly operate the facility. Receptionists are needed to greet visitors in the Center and in the adjacent refuge administrative office. The Center is being operated in partnership with the non-profit Partnership for the Sounds, Inc.

Project 99013 - Survey Boundary (Resource Specialist – Surveyor)) Tier 2 Project First Year Request \$125,000, Recurring Request \$72,000 Station Rank - 999

This project would provide the funding to hire a GS-11 resource specialist (surveyor) to survey several miles of refuge boundary. The refuge is seven years old without adequate surveys. Some areas have surveys from 1919. This project includes 8 properties and includes three Farm Service Agency tracts and several out parcels in swamp areas. During the hunting season (6 months), public hunters often encroach on adjoining land and cause a lot of trouble. A good survey would eliminate some of these problems.

Project 99014 - Enhance Fire Suppression Capabilities (Equipment) Tier 2 Project First Year Request \$115,000, Recurring Request \$10,000 Station Rank - 15

This project would provide the funding to purchase a third fire engine (pumper truck) and a second irrigation system to improve wildfire fighting and prescribed burning capabilities, and a second remote weather station in Columbia, North Carolina to help monitor fire weather conditions in the eastern half of the refuge that is over 40 miles from west to east. Most of Pocosin Lakes Refuge's 113,000 acres consist of pocosin wetlands - southeastern shrub bog habitat that is highly susceptible to catastrophic wildfire. Attempts to drain much of the land prior to it becoming a refuge have artificially dried out thousands of acres increasing the potential for wildfires. Several catastrophic fires have occurred in and around the refuge in the past. Private structures adjacent to the refuge are at risk. The understory vegetation in pocosins will burn even after full green-up during the growing season and the high organic (peat) soil will also burn (called ground fire). Putting the ground fire out following the main fire often requires lots of water that is applied with pumper trucks and irrigation systems.

Project 99015 - Expand Hazardous Material Handling Capabilities Tier 2 Project First Year Request \$43,000, Recurring Request \$0 Station Rank - 999

This project would provide the funding to modify the storage building to contain fluid spills (if a spill should occur), according to new regulations. It would allow for the purchase of a dispensing system for oil and grease, and for the construction of a holding area for used oil and filters. It would also allow for the purchase of two self-contained oil houses for the Pungo maintenance site and new site in Columbia.

Project 00005 - Monitor and Control Phragmites and Other Invasive Species (Biological Technician) Tier 2 Project First Year Request \$65,000, Recurring Request \$59,000 Station Rank - 6

This project would provide the funding to hire a GS-7 biological technician to monitor and control invasive species on over 113,000 acres of refuge land. Giant reed (*Phragmites spp.*) forms extensive, dense monocultures in wetland areas displacing desirable vegetation used by waterfowl and other species managed on the refuge. Several hundred acres of Phragmites have become established on the refuge and our control efforts are not keeping pace with the spread of this plant. Other invasive species may also be present and this project would increase detection efforts for new threats by providing staff dedicated to invasive species management. The refuge is used by thousands of migrating swans, geese, ducks, and other birds annually, but the spread of Phragmites threatens the habitat these birds require. Local economically disadvantaged communities are promoting nature-based tourism for their economic development and depend on the resources managed by the refuge. A biological technician is needed to do the monitoring and treatment work.

Project 00006 - Restore Pocosin Wetlands (Assistant Refuge Manager) Tier 1 Project First Year Request \$65,000, Recurring Request \$63,000 Station Rank - 1

This project would provide the funding to hire a GS-9 assistant refuge manager to plan and coordinate the restoration of 20,000 acres of pocosin wetlands on the 113,700-acre refuge. Pocosin (a native American word meaning "upland swamp") habitat is associated with organic peat soils and is one of the most rapidly disappearing wetlands in the world. Only 10 percent of the original acreage is left, which is mostly on State and Federal land. This wetland type also supports Atlantic white cedar, whose population is threatened and reduced by 90 percent. Restoring these wetlands would provide much needed water control and flood control to resolve high water problems with 12 surrounding landowners. Water control structures will be placed in ditches; Atlantic white cedars would be planted; roads would be raised to allow higher water levels; and water levels would be monitored. An assistant refuge manager is needed to coordinate and supervise this restoration work.

Project 00008 - Improve Water Management Capabilities (Heavy Equipment Operator) Tier 1 Project First Year Request \$65,000, Recurring Request \$57,000 Station Rank - 3

This project would provide the funding to hire a WG-9 heavy equipment operator to replace existing dikes around two waterfowl impoundments and to maintain and repair an extensive dirt road (100 miles) system and canal/ditch (200 miles) system on the 113,700-acre refuge. The dikes on two waterfowl impoundments are not effective in manipulating water levels and need to be replaced. The replacement dikes are needed to allow controlled flooding of the waterfowl impoundments. The controlled flooding (or draining) of these impoundments on a seasonal basis creates prime growing conditions for various wetland plants. These wetland plants then provide a high-quality food source that is used by thousands of migrating waterfowl and shore birds. These trust species have food and water requirements that are not being met under current situations. The heavy equipment operator would use existing heavy equipment (e.g., bulldozers, excavators, and road graders) to maintain, repair, or replace dikes, canals, roads, and water control structures (20+) on the refuge, with an overall goal of restoring the natural hydrology on 19,000 acres of pocosin wetland habitat (upland swamp on predominantly organic peat soils).

Project 00009 - Expand Endangered Species Management and Protection (Forester, 2 Biological Technicians)

Tier 2 Project

First Year Request \$130,000, Recurring Request \$190,000

Station Rank - 13

This project would provide the funding to hire a GS-11 forester and two GS-7 biological technicians to manage and protect over 30 clusters of endangered red cockaded woodpeckers on the Palmetto-Peartree Preserve, a 10,000-acre endangered species mitigation project being carried out by the Service, the Conservation Fund, and the North Carolina Department of Transportation. Our partners are currently increasing the number of clusters on this site through habitat improvements. Once the target (31 clusters) is reached (projected for 2007), the Service expects the Conservation Fund to turn over the area to the refuge for maintenance and management. Red-cockaded woodpecker management would include habitat management (prescribed burning, thinning, understory control, installation of artificial cavities, etc.), population monitoring, capture and relocation of birds, and maintenance of infrastructure (such as roads and trails) for access. A comprehensive public use and environmental education program, including a large hunting program, is also being planned for the area.

Project 00011 - Improve Biological Monitoring and Management (Wildlife Biologist) Tier1 Project
First Year Request \$65,000, Recurring Request \$63,000
Station Rank - 2

This project would provide the funding to hire a GS-9 wildlife biologist to conduct essential biological surveys and to coordinate other tasks in the refuge's biological program. Biological monitoring surveys are necessary to ensure sound management of the wildlife and plant resources on the 110,106-acre refuge. The wildlife biologist would help to accomplish refuge objectives mandated for endangered species (red wolf and red-cockaded woodpecker), Service trust species (waterfowl and songbirds), important resident species (black bear, white-tailed deer, and river otter), and invasive pest species (Phragmites and southern pine beetle), which adversely affect the habitat of the above listed animal categories. Monitoring surveys that would be conducted or coordinated by the wildlife biologist would include the following: carbon sequestration, endangered red-cockaded woodpecker, black bear, American alligator, Phragmites, and declining populations of Henslow's sparrow, songbirds, shorebirds, bats, and amphibians.

Project 00012 - Improve Mapping Capabilities to More Effectively Document Refuge Projects and Management Practices (Biologist)

Tier 2 Project

First Year Request \$90,000, Recurring Request \$59,000

Station Rank - 999

This project would provide the funding to hire a GS-7 biologist to improve mapping capabilities to more effectively document law enforcement reports, refuge biological projects and fire management programs. Aerial and infrared photographs will greatly aid habitat and fire management by identifying vegetation and landscape characteristics on the refuge, including limited accessible areas. GIS maps produced with Global Positioning Systems data and recent aerial photographs would directly benefit many refuge programs, such as endangered species, invasive species control, fire, Service trust species, pocosin habitat restoration, and Atlantic white cedar restoration. Benefits would include increasing accuracy and effectiveness of monitoring, reporting, and distributing critical data to other cooperative organizations and future mitigation projects.

Project 00013 - Improve Refuge Fire Equipment in Support of Wildfire and Prescribed Burning Operations
Tier 2 Project
First Year Request \$54,000, Recurring Request \$0
Station Rank - 999

This project would provide the funding to purchase tools and equipment for the maintenance and fire program. We have large amounts of heavy equipment and very few tools to handle the maintenance. Improvement of outdated and hazardous equipment will allow the refuge fire staff to more efficiently complete projects in support of ecosystem objectives. Safety codes are not met with current equipment, subjecting staff and the public to potential hazards.

Project 00014 - Enhance Fire Suppression Capabilities (Heavy Equipment Operator)
Tier 2 Project
First Year Request \$65,000, Recurring Request \$59,000
Station Rank - 11

This project would provide the funding to improve wildfire fighting and prescribed burning capabilities. Most of Pocosin Lakes Refuge's 110,106 acres consist of pocosin wetlands - southeastern shrub bog habitat that is highly susceptible to catastrophic wildfire. Attempts to drain the land prior to it becoming a refuge have artificially dried out thousands of acres increasing the potential for wildfires. Several catastrophic fires have occurred in and around the refuge in the past. Private structures adjacent to the refuge are at risk. The understory vegetation in pocosins will burn even after full green-up during the growing season and the high organic (peat) soil will also burn. Increasing the number of firefighters will allow for faster, safer, and more efficient response to wildfire and more prescribed burning to reduce hazardous fuel loads (and enhance wildlife habitat). An additional WG-8 equipment operator is needed to strengthen the fire crew.

Project 00016 - Enhance Refuge Access for Protection, Management, and Public Use (Equipment) Tier 2 Project First Year Request \$200,000, Recurring Request \$10,000 Station Rank - 13

This project would provide the funding to enhance refuge access for fire fighting, prescribed burning, law enforcement, and other management purposes; hunting; fishing; wildlife observation; and other public use activities through improved maintenance of over 100 miles of refuge roads and 25 miles of firebreaks. All refuge roads are dirt and require constant maintenance due to the soil type (high organic peat) of the region. Catastrophic wildfires have occurred in and around the refuge, and the risk of these fires remains high. Roads and firebreaks provide the access needed to control fires while they are small. In addition, over 10,000 hunters and thousands of other visitors use many of these roads each year to pursue their recreational activities - usually resulting in road damage and increased maintenance requirements. Additional equipment (tractors with mowing and other implements) is needed to properly maintain refuge roads and firebreaks.

Project 00019 - Enhance Refuge Partnership Efforts Tier 1 Project First Year Request \$33,000, Recurring Request \$10,000 Station Rank - 4

This project would provide the funding to enhance partnership efforts with organizations such as Partnership for the Sounds, Red Wolf Coalition, Pocosin Arts, and Pettigrew State Park. The

available budget for support activities with these important partnerships has been declining. This project would enhance these partnerships by providing matching funds. For example, the Partnership for the Sounds has already spent over five million dollars on projects that benefit five refuges in the area. Matching refuge funds would have improved these projects and garnered more partnership support. Properly funded, existing and future programs and projects of these refuge partners will reach over 400,000 people. Being able to partner with these groups financially will enhance the overall mission and programs of not only Pocosin Lakes National Wildlife Refuge, but also other refuges (Alligator River, Mattamuskeet, and Roanoke River) in the immediate vicinity.

Project 01001 - Enhance Public Use Opportunities at Walter B. Jones Center for the Sounds (Park Ranger)

Tier 2 Project
First Year Request \$65,000, Recurring Request \$59,000
Station Rank - 14

This project would provide the funding to hire a GS-7 park ranger to conduct interpretive and educational programs to visitors, including school groups, making full use of the new center and the environmental education classroom that have been constructed. It would provide additional public use opportunities in the recently completed Walter B. Jones, Sr., Center for the Sounds (refuge visitor center). Construction of this facility was completed in 2001 and over 400,000 visitors are expected annually (approximately 1.2 million cars pass the site each year). The project will provide recreational and educational opportunities that should foster a greater understanding and appreciation of the refuge, the area's natural resources, and the Refuge System's mission. The center will be operated in partnership with the non-profit Partnership for the Sounds.

Project 01002 Monitor and Control Phragmites and Other Invasive Species Tier 2 Project First Year Request \$0, Recurring Request \$50,000 Station Rank - 7

This project would provide the funding to monitor and control invasive species on over 113,000 acres of refuge land. Giant reed (*Phragmites spp.*) forms extensive, dense monocultures in wetland areas, displacing desirable vegetation used by waterfowl and other species managed on the refuge. Several hundred acres of Phragmites have become established on the refuge and our control efforts are not keeping pace with the spread of this plant. Other invasive species may also be present and this project will increase detection efforts for new threats by providing staff dedicated to invasive species management. The refuge is used by thousands of migrating swans, geese, ducks, and other birds annually, but the spread of Phragmites threatens the habitat these birds require. Local economically disadvantaged communities are promoting nature-based tourism for their economic development and depend on the resources managed by the refuge. This project provides the pesticides, pesticide application contracts, and aerial photography needed to complete the work described in Project No. 00005.

Project 02001- Monitor Fire Effects in Pocosins (Biological Technician/Firefighter) Tier 2 Project First Year Request \$55,000, Recurring Request \$69,000 Station Rank - 10

This project would provide the funding to hire a GS-9 biological technician/firefighter to conduct long-term monitoring of the effects of wild and prescribed fires on the refuge's pocosin wetlands. It is suspected that pocosin wetlands historically burned very infrequently, maybe once every 100 years. Unfortunately,

due to the buildup of hazardous fuels over these time periods, the fires that occurred were normally catastrophic. If they occurred today, such fires would destroy property and take lives. More frequent controlled burns are needed today to reduce fuel loads, lessen the risk of catastrophic fire, and improve wildlife habitat. However, the effects of more frequent burning must be monitored in order to determine the optimum burning frequency that balances fire control and ecological health goals. The position is needed to monitor the effects of prescribed and wild fires on the pocosin wetlands and the variety of wildlife species, including endangered and threatened species that use them.

Project 03001 - Provide Adequate Visitor and Resource Protection (Law Enforcement Officer) Tier 2 Project First Year Request \$65,000, Recurring Request \$71,000 Station Rank - 3

This project would provide the funding to hire a GS-9 law enforcement officer for essential law enforcement protection to refuge visitors and resources. Basic law enforcement services are needed on this 110,106-acre refuge, spanning portions of three counties. The majority of the refuge is open to hunting of several game species. Nearly six months of open hunting seasons attract over 8,000 hunters annually. Private hunt clubs also surround the refuge. A new visitor center/environmental education center was opened in 2002, and is expected to eventually exceed 400,000 visitors annually. Vandalism, timber and other trespass, dumping, incidents involving reintroduced endangered red wolves, and other issues are increasing. Drug problems are suspected. This project will add a second GS-9 full-time law enforcement officer, thus providing adequate law enforcement protection for the refuge.

#### Pocosin Lakes National Wildlife Refuge Refuge Operation Needs System (RONS) Projects Listed by Project Number

|                          | Refuge Operation Needs System (RONS) Projects Listed by Project Number |                                    |           |   |  |
|--------------------------|--|------------------------------------|-----------|---|--|
| Station<br>Rank/<br>Tier | Project<br>Number  | Cost<br>(First Year,<br>Recurring) | Positions | Project Title   |  |
| 4/2                      | 97001  | \$130,000<br>\$69,000              | 1.0       | Conduct Long-Term Monitoring (2 Half-<br>Time Biological Technicians)                               |  |
| 12/2                     | 97008  | \$410,000<br>\$20,000              | 0.0       | Enhance Restoration and Management of Pocosin and Moist Soil Wetlands                               |  |
| 1/2                      | 97009  | \$65,000<br>\$71,000               | 1.0       | Provide Essential Visitor and Resource Protection (Law Enforcement Officer)                         |  |
| 999/2                    | 97013  | \$50,000<br>\$0                    | 0.0       | Develop a Cultural Resource Plan  |  |
| 999/2                    | 97021  | \$85,000<br>\$59,000               | 1.0       | Public Use Plan Development (Park Ranger)   |  |
| 999/2                    | 99001  | \$65,000<br>\$30,000               | 0.5       | Improve Waterfowl Monitoring Projects (2 Quarter Time Biological Technicians)                       |  |
| 5/2                      | 99002  | \$30,000<br>\$20,000               | 0.0       | Monitor Endangered Red-cockaded Woodpeckers   |  |
| 999/2                    | 99009  | \$20,000<br>\$5,000                | 0.0       | Purchase Boat, Motor, and Trailer   |  |
| 12/2                     | 99010  | \$65,000<br>\$59,000               | 1.0       | Enhance Refuge Access for Protection,<br>Management, and Public Use (Equipment<br>Operator)         |  |
| 2/2                      | 99012  | \$140,000<br>\$149,000             | 2.0       | Effectively Operate the Walter B. Jones, Sr., Center for the Sounds (Park Ranger, Office Assistant) |  |
| 999/2                    | 99013  | \$125,000<br>\$72,000              | 1.0       | Survey Boundary (Resource Specialist – Surveyor))   |  |
| 15/2                     | 99014  | \$115,000<br>\$10,000              | 0.0       | Enhance Fire Suppression Capabilities (Equipment)   |  |
| 999/2                    | 99015  | \$43,000<br>\$0                    | 0.0       | Expand Hazardous Material Handling<br>Capabilities  |  |
| 6/2                      | 00005  | \$65,000<br>\$59,000               | 1.0       | Monitor and Control Phragmites and Other Invasive Species (Biological Technician)                   |  |
| 1/1                      | 00006  | \$65,000<br>\$63,000               | 1.0       | Restore Pocosin Wetlands (Assistant Refuge Manager)   |  |

#### Pocosin Lakes National Wildlife Refuge Refuge Operation Needs System (RONS) Projects Listed by Project Number

|                          | <u> </u>          |                                    |           | <u> </u>  |
|--------------------------|-------------------|------------------------------------|-----------|---|
| Station<br>Rank/<br>Tier | Project<br>Number | Cost<br>(First Year,<br>Recurring) | Positions | Project Title   |
| 3/1                      | 80000             | \$65,000<br>\$57,000               | 1.0       | Improve Water Management Capabilities (Heavy Equipment Operator)                                    |
| 13/2                     | 00009             | \$130,000<br>\$190,000             | 3.0       | Expand Endangered Species Management and Protection (Forester, 2 Biological Technicians)            |
| 2/1                      | 00011             | \$65,000<br>\$63,000               | 1.0       | Improve Biological Monitoring and Management (Wildlife Biologist)                                   |
| 999/2                    | 00012             | \$90,000<br>\$59,000               | 1.0       | Improve Mapping Capabilities to Document<br>Refuge Projects and Management Practices<br>(Biologist) |
| 999/2                    | 00013             | \$54,000<br>\$0                    | 0.0       | Improve Refuge Fire Equipment In Support<br>Of Wildfire And Prescribed Burning<br>Operations        |
| 11/2                     | 00014             | \$65,000<br>\$59,000               | 1.0       | Enhance Fire Suppression Capabilities (Heavy Equipment Operator)(Fire)                              |
| 13/2                     | 00016             | \$200,000<br>\$10,000              | 0.0       | Enhance Refuge Access for Protection,<br>Management, and Public Use (Equipment)                     |
| 4/1                      | 00019             | \$33,000<br>\$10,000               | 0.0       | Enhance Refuge Partnership Efforts  |
| 14/2                     | 01001             | \$65,000<br>\$59,000               | 1.0       | Enhance Public Use Opportunities at Walter B. Jones Center for the Sounds (Park Ranger)             |
| 7/2                      | 01002             | \$0<br>\$50,000                    | 0.0       | Monitor and Control Phragmites and Other Invasive Species   |
| 10/2                     | 02001             | \$55,000<br>\$69,000               | 1.0       | Monitor Fire Effects in Pocosins (Biological Technician)(Fire)                                      |
| 3/2                      | 03001             | \$65,000<br>\$71,000               | 1.0       | Provide Adequate Visitor & Resource<br>Protection (Law Enforcement Officer)                         |

#### Pocosin Lakes National Wildlife Refuge Refuge Operation Needs System (RONS) Projects Listed by Tier and Station Rank

| Station<br>Rank/ | Project<br>Number | Cost<br>(First Year,<br>Recurring) | Positions | Project Title   |  |  |  |
|------------------|-------------------|------------------------------------|-----------|---|--|--|--|
|                  | Tier 1            |                                    |           |   |  |  |  |
| 1                | 00006             | \$65,000<br>\$63,000               | 1.0       | Restore Pocosin Wetlands (Assistant Refuge Manager)   |  |  |  |
| 2                | 00011             | \$65,000<br>\$63,000               | 1.0       | Improve Biological Monitoring and Management (Wildlife Biologist)                                   |  |  |  |
| 3                | 80000             | \$65,000<br>\$57,000               | 1.0       | Improve Water Management Capabilities (Heavy Equipment Operator)                                    |  |  |  |
| 4                | 00019             | \$33,000<br>\$10,000               | 0.0       | Enhance Refuge Partnership Efforts  |  |  |  |
|                  |                   |                                    | Tier 2    |   |  |  |  |
| 1                | 97009             | \$65,000<br>\$71,000               | 1.0       | Provide Essential Visitor & Resource<br>Protection (Law Enforcement Officer)                        |  |  |  |
| 2                | 99012             | \$140,000<br>\$149,000             | 2.0       | Effectively Operate the Walter B. Jones<br>Center for the Sounds (Park Ranger, Office<br>Assistant) |  |  |  |
| 3                | 03001             | \$65,000<br>\$71,000               | 1.0       | Provide Adequate Visitor and Resource<br>Protection (Law Enforcement Officer)                       |  |  |  |
| 4                | 97001             | \$130,000<br>\$69,000              | 1.0       | Conduct Long Term Monitoring (2 Half-<br>Time Biological Technicians)                               |  |  |  |
| 5                | 99002             | \$30,000<br>\$20,000               | 0.0       | Monitor Endangered Red-cockaded Woodpeckers   |  |  |  |
| 6                | 00005             | \$65,000<br>\$59,000               | 1.0       | Monitor and Control Phragmites and Other Invasive Species (Biological Technician)                   |  |  |  |
| 7                | 01002             | \$0<br>\$50,000                    | 0.0       | Monitor and Control Phragmites and other Invasive Species   |  |  |  |
| 8                | ?                 | ?                                  | ?         | ?   |  |  |  |
| 9                | ?                 | ?                                  | ?         | ?   |  |  |  |
| 10               | 02001             | \$55,000<br>\$69,000               | 1.0       | Monitor Fire Effects in Pocosins (Biological Technician)(Fire)                                      |  |  |  |

# Pocosin Lakes National Wildlife Refuge Refuge Operation Needs System (RONS) Projects Listed by Tier and Station Rank

|                  | Refuge Operation Needs System (NONS) Projects Listed by Tier and Station Rank |                                    |           |   |  |
|------------------|---|------------------------------------|-----------|---|--|
| Station<br>Rank/ | Project<br>Number   | Cost<br>(First Year,<br>Recurring) | Positions | Project Title   |  |
| 11               | 00014   | \$65,000<br>\$59,000               | 1.0       | Enhance Fire Suppression Capabilities (Heavy Equipment Operator)(Fire)                              |  |
| 12               | 99010   | \$65,000<br>\$59,000               | 1.0       | Enhance Refuge Access for Protection,<br>Management, and Public Use (Equipment<br>Operator)         |  |
| 12               | 97008   | \$410,000<br>\$20,000              | 0.0       | Enhance Restoration and Management of Pocosin and Moist Soil Wetlands                               |  |
| 13               | 00009   | \$130,000<br>\$190,000             | 3.0       | Expand Endangered Species Management and Protection (Forester, 2 Biological Technicians)            |  |
| 13               | 00016   | \$200,000<br>\$10,000              | 0.0       | Enhance Refuge Access for Protection,<br>Management, and Public Use (Equipment)                     |  |
| 14               | 01001   | \$65,000<br>\$59,000               | 1.0       | Enhance Public Use Opportunities at Walter B. Jones Center for the Sounds (Park Ranger)             |  |
| 15               | 99014   | \$115,000<br>\$10,000              | 0.0       | Enhance Fire Suppression Capabilities (Equipment)   |  |
| 999              | 97013   | \$50,000<br>\$0                    | 0.0       | Develop a Cultural Resource Plan  |  |
| 999              | 97021   | \$85,000<br>\$59,000               | 1.0       | Public Use Plan Development (Park Ranger)   |  |
| 999              | 99001   | \$65,000<br>\$30,000               | 0.5       | Improve Waterfowl Monitoring Projects (2 Quarter Time Biological Technicians)                       |  |
| 999              | 99009   | \$20,000<br>\$5,000                | 0.0       | Purchase Boat, Motor, and Trailer   |  |
| 999              | 99013   | \$125,000<br>\$72,000              | 1.0       | Survey Boundary (Resource Specialist - Surveyor)  |  |
| 999              | 99015   | \$43,000<br>\$0                    | 0.0       | Expand Hazardous Material Handling Capabilities   |  |
| 999              | 00012   | \$90,000<br>\$59,000               | 1.0       | Improve Mapping Capabilities to Document<br>Refuge Projects and Management Practices<br>(Biologist) |  |

MAINTENANCE AND MANAGEMENT SYSTEM (MMS) PROJECTS (Ordered by Project Number, Tables by Number and Rank Follow Descriptions)

| MMS Projects Organized by Number |   |             |      |  |
|----------------------------------|---|-------------|------|--|
| Number                           | Description   | Cost        | Rank |  |
| 92103184                         | Replace Grain Bin Blower  | \$26,000    | 5    |  |
| 93103203                         | Rehabilitate Office and Residence Interiors                               | \$26,000    | 9    |  |
| 97110627                         | Construct Maintenance Facility Columbia                                   | \$1,044,000 | 2    |  |
| 98103198                         | Rehabilitate Boardwalk and Classroom                                      | \$26,000    | 6    |  |
| 98103193                         | Repair Bulkhead Material  | \$26,0007   | 7    |  |
| 99103188                         | Replace Tracks on Three D6 Dozers   | \$63,000    | 4    |  |
| 99103205                         | Replace Volume Lift Pumps   | \$50,000    | 26   |  |
| 99103202                         | Rehabilitate Flooring in Pole Shed and Shop                               | \$32,000    | 14   |  |
| 99123340                         | Construct Storage Building and Water Facility for the Equipment Wash Rack | \$24,000    | 4    |  |
| 99103210                         | Rehabilitate Parking Areas  | \$14,000    | 12   |  |
| 99103201                         | Rehabilitate Ditches  | \$63,000    | 8    |  |
| 99103195                         | Replace Water Control Structures  | \$94,000    | 3    |  |
| 99103192                         | Replace Front End Loader  | \$98,000    | 24   |  |
| 99103187                         | Replace Grapple Bucket  | \$17,000    | 16   |  |
| 00103211                         | Repair Road to the Observation Tower (FHA Route 118)                      | \$113,000   | 22   |  |
| 00123336                         | Construct Red Wolf Education Center                                       | \$260,000   | 999  |  |
| 00103216                         | Replace Culverts and Risers   | \$125,000   | 4    |  |
| 00103214                         | Replace Creekside Lowboy Trailer  | \$66,000    | 22   |  |
| 00123337                         | Construct Interpretive Signs for Boardwalk and Outdoor Classroom          | \$38,000    | 999  |  |
| 00115271                         | Replace Case IH-780 Offset Disk Harrow                                    | \$19,000    | 36   |  |
| 01103219                         | Replace S.R. Boardwalk Signs & Repair Pungo Kiosk                         | \$26,000    | 10   |  |
| 01103222                         | Replace Unimog Truck Tractor  | \$110,000   | 2    |  |
| 01103223                         | Replace Drop Neck Trailer   | \$63,000    | 45   |  |
| 01103225                         | Replace Three Slip on fire Fighting Pumper Units                          | \$50,000    | 28   |  |
| 01103227                         | Replace Boom Ax Mower   | \$95,000    | 54   |  |
| 01103228                         | Rehabilitate Troop Carriers to Meet Fire Readiness<br>Objectives          | \$16,000    | 27   |  |
| 01103229                         | Replace PL 5 Bombardier Fire Unit Track System                            | \$16,000    | 25   |  |
| 01103230                         | Rehabilitate Fire Control Shop  | \$35,000    | 15   |  |

| MMS Projects Organized by Number |  |           |      |  |
|----------------------------------|--|-----------|------|--|
| Number                           | Description  | Cost      | Rank |  |
| 01103231                         | Replace Wajax Pacific Fire Pumper Unit             | \$27,000  | 53   |  |
| 01114833                         | Replace 1996 Dodge Ram Pickup                      | \$31,000  | 61   |  |
| 01114836                         | Replace 1995 Ford Supercab Pickup                  | \$31,000  | 19   |  |
| 01114839                         | Replace 2000 Ford Ranger                           | \$31,000  | 62   |  |
| 01114843                         | Replace 1998 Dodge Pickup, Extended Cab            | \$31,000  | 63   |  |
| 01114845                         | Replace 1998 Dodge Service Truck                   | \$31,000  | 64   |  |
| 01114846                         | Replace 1998 Dodge Pickup                          | \$31,000  | 69   |  |
| 01114873                         | Replace 1996 Ford Bronco                           | \$33,000  | 68   |  |
| 01114876                         | Replace 1992 Ford Truck                            | \$53,000  | 50   |  |
| 01114879                         | Replace 1990 Dodge Ram Pickup                      | \$31,000  | 999  |  |
| 01114892                         | Replace 1991 GM Service Truck                      | \$37,000  | 12   |  |
| 01114894                         | Replace 1998 Ford Dump Truck                       | \$115,000 | 68   |  |
| 01114901                         | Replace 1995 Ford Pickup                           | \$31,000  | 41   |  |
| 01114903                         | Replace Fire Truck                                 | \$31,000  | 40   |  |
| 01114907                         | Replace 1993 Ford L9000 Truck Tractor              | \$95,000  | 67   |  |
| 01114910                         | Replace 1992 Ford Truck Tractor                    | \$105,000 | 63   |  |
| 01114911                         | Replace 1984 IHC F-2574 Truck Tractor              | \$95,000  | 8    |  |
| 01114923                         | Replace 1992 Ford F800 Truck Tractor               | \$79,000  | 64   |  |
| 01114935                         | Replace 1994 Bombardier Fire Fighting Vehicle      | \$185,000 | 38   |  |
| 01115260                         | Replace 1998 John Deere 410E Backhoe               | \$80,000  | 74   |  |
| 01115262                         | Replace 1983 FMC Dragline                          | \$211,000 | 60   |  |
| 01115254                         | Replace D6C Dozer                                  | \$215,000 | 59   |  |
| 01115265                         | Replace 1998 John Deere Excavator                  | \$185,000 | 75   |  |
| 01115267                         | Replace Terra Torch Flame Thrower                  | \$10,000  | 37   |  |
| 01117361                         | Replace Rome Offset Disk                           | \$19,000  | 51   |  |
| 01117379                         | Replace John Deere 455 Riding Lawn Mowers (1 of 2) | \$9,000   | 23   |  |
| 01117389                         | Replace John Deere 455 Riding Lawn Mowers (2 of 2) | \$9,000   | 17   |  |
| 01117397                         | Replace 1987 Hester Fire Plow                      | \$10,000  | 49   |  |
| 01117405                         | Replace Mathis Fire Plow                           | \$10,000  | 48   |  |
| 01117412                         | Replace 1993 Hester 4000 Fire Plow (1 of 2)        | \$10,000  | 47   |  |
| 03124937                         | Replace Office—Field Station                       | \$313,000 | 5    |  |
| 03124956                         | Construct, Plan, and Design Maintenance Facility   | \$307,000 | 1    |  |

| MMS Projects Organized by Number |   |             |      |  |  |
|----------------------------------|---|-------------|------|--|--|
| Number                           | Description   | Cost        | Rank |  |  |
| 03124975                         | Construct Addition to Walter B. Jones Center for the Sounds         | \$1,044,000 | 3    |  |  |
| 03125602                         | Repair Northern Road, Public Use Road, FHA Route 127 (5.48 miles)   | \$1,348,000 | 11   |  |  |
| 03125604                         | Repair Nodwell Road, Public Use Road, FHA Route 126 (2.22 miles)    | \$546,000   | 13   |  |  |
| 03125609                         | Repair Middle Road, FHA Route 124 (4.58 miles)                      | \$1,127,000 | 31   |  |  |
| 03125614                         | Repair Western Road, FHA Route 122 (6.12 miles)                     | \$1,506,000 | 15   |  |  |
| 03125618                         | Repair Evans Road, Public Use Road, FHA Route 113 (1.27 miles)      | \$312,000   | 999  |  |  |
| 03125612                         | Repair Seagoing Road, Public Use Road, FHA Route 123 (6.43 miles)   | \$1,582,000 | 14   |  |  |
| 03125735                         | Replace Caterpillar 12G Motor Grader                                | \$193,000   | 65   |  |  |
| 03125617                         | Repair Harvester Road, Public Use Road, FHA Route 114 (5.97 miles)  | \$1,200,000 | 16   |  |  |
| 03125743                         | Replace John Deere 772CH Motor Grader                               | \$193,000   | 66   |  |  |
| 03125611                         | Repair DeHoog Road, Public Use Road, FHA Route 112 (7.66 miles)     | \$1,885,000 | 17   |  |  |
| 03125613                         | Repair Smith Wick Road, Public Use Road, FHA Route 129 (2.75 miles) | \$677,000   | 35   |  |  |
| 03125616                         | Repair Clayton Road, Public Use Road, FHA Route 120 (3.07 miles)    | \$755,000   | 20   |  |  |
| 03125619                         | Repair Coulbourn Road, Public Use Road, FHA Route 121 (2.00 miles)  | \$492,000   | 21   |  |  |
| 03126523                         | Repair County Line Road, Public Use Road, FHA Route 110 (1.00 mile) | \$246,000   | 19   |  |  |
| 03125626                         | Repair Boerma Road, Public Use Road, FHA Route 109 (6.09 miles)     | \$1,498,000 | 18   |  |  |
| 03125915                         | Convert the Allen Road Fire Tower to a Public Use Observation Tower | \$94,000    | 6    |  |  |
| 03126065                         | Repair F2 Road, Public Use Road, FHA Route 106 (2.34 miles)         | \$576,000   | 23   |  |  |
| 03126067                         | Repair Phelps Road, Public Use Road, FHA Route 125 (1.22 miles)     | \$300,000   | 24   |  |  |
| 03130539                         | Repair Dike on Chinquapin Road North of Northern Road               | \$84,000    | 11   |  |  |
| 04134232                         | Replace John Deere Flex Wing Mower                                  | \$10,000    | 67   |  |  |

| MMS Projects Organized by Number |   |           |      |  |
|----------------------------------|---|-----------|------|--|
| Number                           | Description                                       | Cost      | Rank |  |
| 04134013                         | Replace 1994 Bombardier Fire Fighting Vehicle     | \$185,000 | 20   |  |
| 04134198                         | Replace Caterpillar D-5 Dozer                     | \$150,000 | 999  |  |
| 04134200                         | Replace D5 Dozer                                  | \$190,000 | 76   |  |
| 04134201                         | Replace D6D Dozer                                 | \$215,000 | 47   |  |
| 04134207                         | Replace D3G Dozer                                 | \$100,000 | 70   |  |
| 04134209                         | Replace D6D Dozer                                 | \$215,000 | 61   |  |
| 04134216                         | Replace Forklift                                  | \$40,000  | 71   |  |
| 04134226                         | Replace Bush Whacker Flex Wing Mower              | \$10,000  | 83   |  |
| 04134228                         | Replace Toro Riding Mower                         | \$8,000   | 29   |  |
| 04134234                         | Replace Gregory Roanoke Bush Axe Mower            | \$15,000  | 66   |  |
| 04134235                         | Replace John Deere Lift Type, 3 point Hitch Mower | \$6,000   | 60   |  |
| 04134237                         | Replace Hyster 2 Disk Plow                        | \$6,000   | 59   |  |
| 04134239                         | Replace Hyster 4 Disk Fire Plow                   | \$7,000   | 58   |  |
| 04134507                         | Replace Three Slip-On Fire Fighting Pumper Units  | \$50,000  | 56   |  |
| 04134506                         | Replace Two Volume Lift (Gator) Pumps             | \$30,000  | 57   |  |
| 04134508                         | Replace Two Portable Fire Fighting Pumper Units   | \$40,000  | 55   |  |
| 04134510                         | Replace Irrigation Pump                           | \$20,000  | 35   |  |
| 04134511                         | Replace 500 Gal Slip-on Fire Fighting Pumper Unit | \$20,000  | 34   |  |
| 04134523                         | Replace Ford Tractor with Boom Mower              | \$60,000  | 69   |  |
| 04134525                         | Replace 1997 Ford New Holland Tractor             | \$50,000  | 72   |  |
| 04134528                         | Replace John Deere 7810 Tractor                   | \$90,000  | 73   |  |
| 04134531                         | Replace Two Portable Bridge Trailers              | \$75,000  | 65   |  |
| 04134572                         | Replace 2004 Ford New Holland Tractor             | \$80,000  | 77   |  |
| 04134579                         | Replace Cargo Trailer                             | \$6,000   | 71   |  |
| 04134583                         | Replace Fontaine Lowboy Trailer                   | \$32,000  | 70   |  |
| 04134584                         | Replace Two Boaz Lowboy Trailers                  | \$80,000  | 33   |  |
| 04134621                         | Replace Salem Travel Trailer                      | \$20,000  | 79   |  |
| 04134624                         | Replace GMC 2-1/2 Ton Stake Dump Truck            | \$30,000  | 48   |  |
| 04134628                         | Replace 1978 GMC Dump Truck                       | \$115,000 | 49   |  |
| 04134631                         | Replace 1996 Jeep                                 | \$30,000  | 42   |  |
| 04134632                         | Replace 2002 Ford Pickup                          | \$25,000  | 84   |  |
| 04134637                         | Replace 2002 Ford Explorer                        | \$25,000  | 73   |  |

| MMS Projects Organized by Number |  |           |      |  |
|----------------------------------|--|-----------|------|--|
| Number                           | Description  | Cost      | Rank |  |
| 04134651                         | Replace 2002 Ford F150 Truck   | \$22,000  | 74   |  |
| 04134658                         | Replace 1999 Dodge Ram   | \$25,000  | 72   |  |
| 04134660                         | Replace 2003 Sterling Truck Tractor  | \$105,000 | 78   |  |
| 04134661                         | Replace 2004 Sterling Truck Tractor  | \$105,000 | 79   |  |
| 04134664                         | Replace 1995 US Military Full Track Troop Carrier                          | \$230,000 | 43   |  |
| 04134665                         | Replace 1995 US Military Full Track Troop Carrier                          | \$230,000 | 30   |  |
| 04134666                         | Replace 1992 Military Personnel Carrier                                    | \$230,000 | 31   |  |
| 04134669                         | Replace 1992 Weather Stations  | \$40,000  | 9    |  |
| 04134670                         | Replace Two 2002 Rockwell Travel Trailers                                  | \$20,000  | 80   |  |
| 04134672                         | Replace Geo-Boy Brush Cutter   | \$200,000 | 77   |  |
| 04134673                         | Replace 2004 GM Silverado Truck  | \$20,000  | 75   |  |
| 04134679                         | Replace Chevy Express Passenger Van  | \$25,000  | 76   |  |
| 04134682                         | Replace 18' Sea Ox Boat  | \$15,000  | 44   |  |
| 04134685                         | Replace Two Trailer Mounted Air Compressors                                | \$20,000  | 45   |  |
| 04134686                         | Replace Canon Image Runner Copier  | \$8,000   | 46   |  |
| 04134689                         | Replace Dyna Packer  | \$30,000  | 80   |  |
| 04134691                         | Replace Transplanter   | \$20,000  | 78   |  |
| 04134890                         | Repair Pungo Lake Banding Site. Repairs include Replace Bulkhead Material. | \$30,000  | 12   |  |
| 04134891                         | Repair Evans Pond Dike   | \$30,000  | 13   |  |
| 04134971                         | Repair Property Line Road, FHWA 103  | \$62,000  | 30   |  |
| 04134978                         | Repair West Lake Drive, Public Use Road, FHWA Route 104                    | \$300,000 | 29   |  |
| 04134985                         | Repair South Lake Drive, Public Use Road, FHWA Route 105                   | \$957,000 | 28   |  |
| 04134988                         | Repair Allen Road, Public Use Road, FHWA Route 108                         | \$698,000 | 33   |  |
| 04134991                         | Repair Fields Road, Public Use Road, FHWA Route 115                        | \$330,000 | 44   |  |
| 04134994                         | Repair Van Staalduinen Road, Public Use Road, FHWA Route 117               | \$244,000 | 26   |  |
| 04135001                         | Repair South Pungo Road, Public Use Road, FHWA Route 116                   | \$659,000 | 25   |  |
| 04135005                         | Repair Hyde Park Road, Public Use Road, FHWA Route 119                     | \$512,000 | 27   |  |
| 04135006                         | Repair Respess Road, Public Use Road, FHWA Route 102                       | \$273,000 | 32   |  |

| MMS Projects Organized by Number |  |              |      |  |
|----------------------------------|--|--------------|------|--|
| Number                           | Description  | Cost         | Rank |  |
| 04135008                         | Repair D-Canal Road, Public Use Road, FHWA Route 101                       | \$866,000    | 34   |  |
| 04136147                         | Repair Paved Parking Lot at HQ/VC  | \$44,000     | 999  |  |
| 04136160                         | Repair Gravel Parking Lot East of Ludington Drive                          | \$25,000     | 41   |  |
| 04136165                         | Repair HQ/VC Overflow Parking Area No. 2                                   | \$21,000     | 42   |  |
| 04136173                         | Repair Field Station Parking Area #2                                       | \$10,000     | 10   |  |
| 04136215                         | Repair Field Station Parking Area and Drive                                | \$38,000     | 40   |  |
| 04136218                         | Repair Pungo Observation Deck Parking Area                                 | \$18,000     | 43   |  |
| 04136221                         | Repair North Lake Drive Parking Area (south side of Respess)               | \$58,000     | 36   |  |
| 04136226                         | Repair North Lake Parking Area (North Side of Respess Road)                | \$5,000      | 37   |  |
| 04136227                         | Repair North Lake Drive Parking Area (West Side of Road                    | \$3,000      | 38   |  |
| 04136242                         | Repair Parking Area at D Canal and North Pungo                             | \$15,000     | 39   |  |
| 05137233                         | FY04 Storm Damage – Repair Trux Road                                       | \$1,016      | 999  |  |
| 05137251                         | FY04 Storm Damage – Repair Smartweed Impoundment Dike                      | \$68,693     | 999  |  |
| 05137309                         | FY04 Storm Damage – Repair Hurricane Related Damage to Northwest Fork Road | \$1,476,000  | 999  |  |
| 05138007                         | Replace refuge 40x60 tent  | \$15,000     | 999  |  |
| 05138009                         | Replace 2004 Dressta Dozer   | \$190,000    | 999  |  |
| 05138010                         | Replace 2005 Chevy Hybrid Truck  | \$30,000     | 81   |  |
| 05138011                         | Replace 2005 Ford Type 6 Wildland Fire Engine                              | \$75,000     | 82   |  |
| 05138031                         | Repair Fire Control Building   | \$20,000     | 999  |  |
| 05138032                         | Clean Out of Hyde Park Canal   | \$20,000     | 999  |  |
| 05138033                         | Clean Out of Hyde Park Canal   | \$20,000     | 999  |  |
| 05138034                         | Replace Water Control Structure – Pungo Lake Outfall                       | \$40,000     | 999  |  |
| 05138042                         | Clean Out of Farm Field Ditches  | \$12,363,000 | 999  |  |
| 05138043                         | Clean Out of Farm Field Ditches  | \$53,000     | 999  |  |
| 05138044                         | Repost 80 Miles of Refuge Boundary Line                                    | \$8,000      | 999  |  |
| 05138045                         | Rehabilitate Parking lot #2 at Office and Visitor Center                   | \$21,000     | 7    |  |
| 05138046                         | Clean Silt Out of Allen Canal  | \$15,000     | 999  |  |
| 05138047                         | Clean Silt Out of Clayton Canal  | \$44,000     | 1    |  |
| 05138048                         | Replace Water Control Structures on North Lake and                         | \$67,000     | 999  |  |

| MMS Projects Organized by Number |  |          |      |  |
|----------------------------------|--|----------|------|--|
| Number                           | Description  | Cost     | Rank |  |
| 05138049                         | Repair South Lake Drive Public Use Road FHWA         | \$20,000 | 999  |  |
| 05138050                         | Remove Vegetation from Shore Drive Fire Break        | \$20,000 | 999  |  |
| 05138051                         | Remove Vegetation from Evans Road Fire Break         | \$30,000 | 51   |  |
| 05138053                         | Repair Fire Control Building                         | \$10,000 | 999  |  |
| 05138054                         | Clean Out of Hyde Park Canal                         | \$20,000 | 999  |  |
| 05138055                         | Replace Water Control Structure – Pungo Lake Outfall | \$40,000 | 5    |  |
| 05138056                         | Clean Out of Farm Field Ditches                      | \$53,000 | 52   |  |
| 05138155                         | Clean Out of County Line Canal                       | \$30,000 | 3    |  |
| 05138158                         | Clean Out of Farm Field Ditches                      | \$4,000  | 999  |  |
| 05138159                         | Clean Out Boerma Canal                               | \$46,000 | 6    |  |
| 05138160                         | Clean Out of Farm Field Ditches                      | \$5,000  | 999  |  |
| 05138161                         | Clean Out Dehoog Canal                               | \$58,000 | 2    |  |
| 05138162                         | Clean Out of Farm Field Ditches                      | \$1,000  | 999  |  |
| 05138163                         | Clean Out of Farm Field Ditches                      | \$7,000  | 53   |  |
| 05138164                         | Clean Out of Farm Field Ditches                      | \$4,000  | 54   |  |
| 05138165                         | Replace Water Control Structure                      | \$15,000 | 7    |  |
| 05138166                         | Clean Out of Farm Field Ditches                      | \$2,000  | 55   |  |
| 05138168                         | Clean Out of Farm Field Ditches                      | \$5,000  | 56   |  |
| 05138170                         | Clean Out of Farm Field Ditches                      | \$1,000  | 57   |  |
| 05138174                         | Clean Out of Farm Field Ditches                      | \$6,000  | 50   |  |
| 05138176                         | Clean Out of Farm Field Ditches                      | \$14,000 | 58   |  |
| 05138178                         | Replace Water Control Structure                      | \$15,000 | 8    |  |
| 05138180                         | Replace Water Control Structure on North Boundary    | \$15,000 | 9    |  |
| 05138181                         | Replace Water Control Structure on North Lake Road   | \$15,000 | 10   |  |

| MMS Projects Organized by Rank |          |   |             |  |  |
|--------------------------------|----------|---|-------------|--|--|
| Rank                           | Number   | Description   | Cost        |  |  |
| 1                              | 00123337 | Construct Interpretive Signs for Boardwalk and Outdoor Classroom          | \$38,000    |  |  |
| 1                              | 03124956 | Construct, Plan, and Design Maintenance Facility                          | \$307,000   |  |  |
| 1                              | 05138047 | Clean Silt Out of Clayton Canal   | \$44,000    |  |  |
| 2                              | 01103222 | Replace Unimog Truck Tractor  | \$110,000   |  |  |
| 2                              | 97110627 | Construct Maintenance Facility  | \$1,044,000 |  |  |
| 2                              | 05138161 | Clean Out Dehoog Canal  | \$58,000    |  |  |
| 3                              | 99103195 | Replace Water Control Structures  | \$94,000    |  |  |
| 3                              | 03124975 | Construct Addition to WB Jones, Sr. Center for the Sounds                 | \$1,044,000 |  |  |
| 3                              | 05138155 | Clean Out County Line Canal   | \$30,000    |  |  |
| 4                              | 99103188 | Replace Tracks on Three D6 Dozers   | \$63,000    |  |  |
| 4                              | 00103216 | Replace Culverts and Risers   | \$125,000   |  |  |
| 4                              | 99123340 | Construct Storage Building and Water Facility for the Equipment Wash Rack | \$24,000    |  |  |
| 5                              | 92103184 | Replace Grain Bin Blower  | \$26,000    |  |  |
| 5                              | 05138055 | Replace Water Control Structure – Pungo Lake Outfall                      | \$40,000    |  |  |
| 6                              | 98103198 | Rehabilitate Boardwalk and Classroom                                      | \$26,000    |  |  |
| 6                              | 03125915 | Convert the Allen Road Fire Tower to a Public Use Observation Tower       | \$94,000    |  |  |
| 6                              | 05138159 | Clean Out Boerma Canal  | \$46,000    |  |  |
| 7                              | 98103193 | Repair Bulkhead Material  | \$26,000    |  |  |
| 7                              | 02124937 | Replace Office – Field Station  | \$313,000   |  |  |
| 7                              | 05138045 | Rehabilitate Parking lot #2 at Office and Visitor Center                  | \$21,000    |  |  |
| 7                              | 05138165 | Replace Water Control Structure   | \$15,000    |  |  |
| 8                              | 99103201 | Rehabilitate Ditches  | \$63,000    |  |  |
| 8                              | 01114911 | Replace 1984 IHC F2574 Truck Tractor                                      | \$95,000    |  |  |
| 8                              | 05138178 | Replace Water Control Structure   | \$15,000    |  |  |
| 9                              | 93103203 | Rehabilitate Office and Residence Interiors                               | \$26,000    |  |  |
| 9                              | 04134669 | Replace 1992 Weather Stations   | \$40,000    |  |  |
| 9                              | 05138180 | Replace Water Control Structure on North Boundary                         | \$15,000    |  |  |
| 10                             | 01103219 | Replace S.R. Boardwalk Signs & Repair Pungo Kiosk                         | \$26,000    |  |  |
| 10                             | 04136173 | Repair Field Station Parking Area #2                                      | \$10,000    |  |  |

| MMS Projects Organized by Rank |          |  |             |
|--------------------------------|----------|--|-------------|
| Rank                           | Number   | Description  | Cost        |
| 10                             | 05138181 | Replace Water Control Structure on North Lake Road                         | \$15,000    |
| 11                             | 03130539 | Repair Dike Chinquapin Road North of Northern Road                         | \$84,000    |
| 11                             | 03125602 | Repair Northern Road, Public Use Road, FHWA Route 127 (5.48 miles)         | \$1,348,000 |
| 12                             | 04134890 | Repair Pungo Lake Banding site. Repairs include Replace Bulkhead Material. | \$30,000    |
| 12                             | 01114892 | Replace 1991 GM Service Truck  | \$37,000    |
| 12                             | 99103210 | Rehabilitate Parking Areas   | \$14,000    |
| 13                             | 04134891 | Repair Evans Pond Dike   | \$30,000    |
| 13                             | 03125604 | Repair Nodwell Road, Public Use Road, FHWA Route 126 (2.22 miles)          | \$546,000   |
| 14                             | 99103202 | Rehabilitate Flooring in Pole Shed and Shop                                | \$32,000    |
| 14                             | 03125612 | Repair Seagoing Road, Public Use Road, FHWA Route 123 (6.43 miles)         | \$1,582,000 |
| 15                             | 01103230 | Rehabilitate Fire Control Shop   | \$35,000    |
| 15                             | 03125614 | Repair Western Road, FHWA Route 122 (6.12 miles)                           | \$1,506,000 |
| 16                             | 99103187 | Replace Grapple Bucket   | \$17,000    |
| 16                             | 03125617 | Repair Harvester Road, Public Use Road, FHWA Route 114 (5.97 miles)        | \$1,200,000 |
| 17                             | 01117389 | Replace John Deere 455 Riding Lawn Mower (2 of 2)                          | \$9,000     |
| 17                             | 03125611 | Repair DeHoog Road, Public Use Road, FHWA Route 112 (7.66 miles)           | \$1,885,000 |
| 18                             | 03125626 | Repair Boerma Road, Public Use Road, FHWA Route 109 (6.09 miles)           | \$1,498,000 |
| 19                             | 01114836 | Replace 1995 Ford Supercab Pickup  | \$31,000    |
| 19                             | 03125623 | Repair County Line Road, Public Use Road, FHWA Route 110 (1.00 mile)       | \$246,000   |
| 20                             | 04134013 | Replace 1994 Bombardier Fire Fighting Vehicle                              | \$185,000   |
| 20                             | 03125616 | Repair Clayton Road, Public Use Road, FHWA Route 120 (3.07 miles)          | \$755,000   |
| 21                             | 03125619 | Repair Coulbourn Road, Public Use Road, FHWA Route 121 (2.00 miles)        | \$492,000   |
| 22                             | 00103214 | Replace Creekside Lowboy Trailer   | \$66,000    |
| 22                             | 00103211 | Repair road to the observation tower FHWA Route 118                        | \$113,000   |

| MMS Projects Organized by Rank |          |  |             |
|--------------------------------|----------|--|-------------|
| Rank Number Description        |          |  |             |
| 23                             | 01117379 | Replace John Deere 455 Riding Lawn Mower (1 of 2)                    | \$9,000     |
| 23                             | 03126065 | Repair F2 Road, Public Use Road, FHWA Route 106 (2.34 miles)         | \$576,000   |
| 24                             | 99103192 | Replace Front End Loader   | \$98,000    |
| 24                             | 03126067 | Repair Phelps Road, Public Use Road, FHWA Route 125 (1.22 miles)     | \$300,000   |
| 25                             | 01103229 | Replace PL 5 Bombardier Fire Unit Track System                       | \$16,000    |
| 25                             | 04135001 | Repair South Pungo Road, Public Use Road, FHWA Route 116             | \$659,000   |
| 26                             | 04134994 | Repair Van Staalduinen Road, Public Use Road, FHWA<br>Route 117      | \$244,000   |
| 26                             | 99103205 | Replace Volume Lift Pumps  | \$50,000    |
| 27                             | 04135005 | Repair Hyde Park Road, Public Use Road, FHWA Route 119               | \$512,000   |
| 27                             | 01103228 | Rehabilitate Troop Carriers to Meet Fire Readiness<br>Objectives     | \$16,000    |
| 28                             | 04134985 | Repair South Lakes Drive, Public Use Road, FHWA Route 105            | \$957,000   |
| 28                             | 01103225 | Replace Three Slip-on Fire Fighting Pumper Units                     | \$50,000    |
| 29                             | 04134978 | Repair West Lake Drive, Public Use Road, FHWA Route 104              | \$300,000   |
| 29                             | 04134228 | Replace Toro Riding Mower  | \$8,000     |
| 30                             | 04134971 | Repair Property Line Road, FHWA 103                                  | \$62,000    |
| 30                             | 04134665 | Replace 1995 US Military Full Track Troop Carrier                    | \$230,000   |
| 31                             | 03125609 | Repair Middle Road, FHA Route 124 (4.58miles)                        | \$1,127,000 |
| 31                             | 04134666 | Replace 1992 Military Personnel Carrier                              | \$230,000   |
| 32                             | 04135006 | Repair Respess Road, Public Use Road, FHWA Route 102                 | \$273,000   |
| 33                             | 04134988 | Repair Allen Road, Public Use Road, FHWA Route 108                   | \$698,000   |
| 33                             | 04134584 | Replace Two Boaz Lowboy Trailers                                     | \$80,000    |
| 34                             | 04135008 | Repair D-Canal Road, Public Use Road, FHWA Route 101                 | \$866,000   |
| 34                             | 04134511 | Replace 500 Gallon Slip-on Fire Fighting Pumper Unit                 | \$20,000    |
| 35                             | 03125613 | Repair Smith Wick Road, Public Use Road, FHWA Route 129 (2.75 miles) | \$677,000   |
| 35                             | 04134510 | Replace Irrigation Pump  | \$20,000    |
| 36                             | 00115271 | Replace Case IH-780 Offset Disk Harrow                               | \$19,000    |
| 36                             | 04136221 | Repair North Lake Drive Parking Area (S. Side Respess)               | \$58,000    |

| MMS Projects Organized by Rank |                         |  |           |  |
|--------------------------------|-------------------------|--|-----------|--|
| Rank                           | Rank Number Description |  |           |  |
| 37                             | 01115267                | Replace Terra Torch Flame Thrower                      | \$10,000  |  |
| 37                             | 04136226                | Repair North Lake Drive Parking Area (N. Side Respess) | \$5,000   |  |
| 38                             | 01114935                | Replace 1994 Bombardier Fire Fighting Vehicle          | \$185,000 |  |
| 38                             | 04136227                | Repair North Lake Drive Parking Area (W. Side Road)    | \$3,000   |  |
| 39                             | 04136242                | Repair Parking Area at D Canal & North Pungo           | \$15,000  |  |
| 40                             | 01114903                | Replace Fire Truck                                     | \$31,000  |  |
| 40                             | 04136215                | Repair Field Station Parking Area and Drive            | \$38,000  |  |
| 41                             | 01114901                | Replace 1995 Ford Pickup                               | \$31,000  |  |
| 41                             | 04136160                | Repair Gravel Parking Lot East of Ludington Drive      | \$25,000  |  |
| 42                             | 04134631                | Replace 1996 Jeep                                      | \$30,000  |  |
| 42                             | 04136165                | Repair HQ/VC Overflow Parking Area #2                  | \$21,000  |  |
| 43                             | 04134664                | Replace 1995 US Military Full Track Troop Carrier      | \$230,000 |  |
| 43                             | 04136218                | Repair Pungo Observation Deck Parking Area             | \$18,000  |  |
| 44                             | 04134991                | Repair Fields Road, Public Use Road, FHWA Route 115    | \$330,000 |  |
| 44                             | 04134682                | Replace 18' Sea Ox Boat                                | \$15,000  |  |
| 45                             | 01103223                | Replace Drop Neck Trailer                              | \$63,000  |  |
| 45                             | 04134685                | Replace Two Trailer Mounted Air Compressors            | \$20,000  |  |
| 46                             | 04134686                | Replace Canon Image Runner Copier                      | \$8,000   |  |
| 47                             | 04134201                | Replace D6D Dozer                                      | \$215,000 |  |
| 47                             | 01117412                | Replace 1993 Hester 4000 Fire Plow (1 of 2)            | \$10,000  |  |
| 48                             | 04134624                | Replace GMC 2-1/2 Ton Stake Dump Truck                 | \$30,000  |  |
| 48                             | 01117405                | Replace Mathis Fire Plow                               | \$10,000  |  |
| 49                             | 04134628                | Replace 1978 GMC Dump Truck                            | \$115,000 |  |
| 49                             | 01117397                | Replace 1987 Hester Fire Plow                          | \$10,000  |  |
| 50                             | 01114876                | Replace 1992 Ford Truck                                | \$53,000  |  |
| 50                             | 05138174                | Clean Out of Farm Field Ditches                        | \$6,000   |  |
| 51                             | 01117361                | Replace Rome Offset Disk Plow                          | \$19,000  |  |
| 51                             | 05138051                | Remove Vegetation from Evans Road Fire Break           | \$30,000  |  |
| 52                             | 05138056                | Clean Out of Farm Field Ditches                        | \$53,000  |  |
| 53                             | 01103231                | Replace Wajax Pacific Fire Pumper Unit                 | \$27,000  |  |
| 53                             | 05138163                | Cleanout of Farm Field Ditches                         | \$7,000   |  |
| 54                             | 01103227                | Replace Boom Ax Mower                                  | \$95,000  |  |

| MMS Projects Organized by Rank |          |   |           |  |
|--------------------------------|----------|---|-----------|--|
| Rank                           | Number   | Description                                       | Cost      |  |
| 54                             | 05138164 | Clean Out of Farm Field Ditches                   | \$4,000   |  |
| 55                             | 04134508 | Replace Two Portable Fire Fighting Pumper Units   | \$40,000  |  |
| 55                             | 08138166 | Clean Out of Farm Field Ditches                   | \$2,000   |  |
| 56                             | 04134507 | Replace Three Slip-on Fire Fighting Pumper Units  | \$50,000  |  |
| 56                             | 05138168 | Clean Out of Farm Field Ditches                   | \$5,000   |  |
| 57                             | 04134506 | Replace Two Volume Lift (Gator) Pumps             | \$30,000  |  |
| 57                             | 05138170 | Clean Out of Farm Field Ditches                   | \$1,000   |  |
| 58                             | 04134239 | Replace Hyster 4 Disc Fire Plow                   | \$7,000   |  |
| 58                             | 05138176 | Clean Out of Farm Field Ditches                   | \$14,000  |  |
| 59                             | 01115254 | Replace D6C Dozer                                 | \$215,000 |  |
| 59                             | 04134237 | Replace Hyster 2 Disk Plow                        | \$6,000   |  |
| 60                             | 01115262 | Replace 1983 FMC Dragline                         | \$211,000 |  |
| 60                             | 04134235 | Replace John Deere Lift Type, 3 point Hitch Mower | \$6,000   |  |
| 61                             | 04134209 | Replace D6D Dozer                                 | \$215,000 |  |
| 61                             | 01114833 | Replace 1996 Dodge Ram Pickup                     | \$31,000  |  |
| 62                             | 01114839 | Replace 2000 Ford Ranger                          | \$31,000  |  |
| 63                             | 01114910 | Replace 1992 Ford Truck Tractor                   | \$105,000 |  |
| 63                             | 01114843 | Replace 1998 Dodge pickup, Extended Cab           | \$31,000  |  |
| 64                             | 01114923 | Replace 1992 Ford F800 Truck Tractor              | \$79,000  |  |
| 64                             | 01114845 | Replace 1998 Dodge Service Truck                  | \$31,000  |  |
| 65                             | 03125735 | Replace Caterpillar 12G Motor Grader              | \$193,000 |  |
| 65                             | 04134531 | Replace Two Portable Bridge Trailers              | \$75,000  |  |
| 66                             | 03125743 | Replace John Deere 772CH Motor Grader             | \$193,000 |  |
| 66                             | 04134234 | Replace Gregory Roanoke Bush Axe Mower            | \$15,000  |  |
| 67                             | 01114907 | Replace 1993 Ford L9000 Truck Tractor             | \$95,000  |  |
| 67                             | 04134232 | Replace John Deere Flex Wing Mower                | \$10,000  |  |
| 68                             | 01114894 | Replace 1998 Ford Dump Truck                      | \$115,000 |  |
| 68                             | 01114873 | Replace 1996 Ford Bronco                          | \$33,000  |  |
| 69                             | 04134523 | Replace Ford Tractor with Boom Mower              | \$60,000  |  |
| 69                             | 01114846 | Replace 1998 Dodge Pickup Truck                   | \$31,000  |  |
| 70                             | 04134207 | Replace D3G Dozer                                 | \$100,000 |  |
| 70                             | 04134583 | Replace Fontaine Lowboy Trailer                   | \$32,000  |  |

| MMS Projects Organized by Rank |                         |   |           |  |
|--------------------------------|-------------------------|---|-----------|--|
| Rank                           | Rank Number Description |   |           |  |
| 71                             | 04134216                | Replace Forklift  | \$40,000  |  |
| 71                             | 04134579                | Replace Cargo Trailer   | \$6,000   |  |
| 72                             | 04134525                | Replace 1997 Ford New Holland Tractor                           | \$50,000  |  |
| 72                             | 04134658                | Replace 1999 Dodge Ram Pickup Truck                             | \$25,000  |  |
| 73                             | 04134528                | Replace John Deere 7810 tractor                                 | \$90,000  |  |
| 73                             | 04134637                | Replace 2002 Ford Explorer                                      | \$25,000  |  |
| 74                             | 01115260                | Replace 1998 John Deere 410E Backhoe                            | \$80,000  |  |
| 74                             | 04134651                | Replace 2002 Ford F150 Pickup Truck                             | \$22,000  |  |
| 75                             | 01115265                | Replace 1998 John Deere Excavator                               | \$185,000 |  |
| 75                             | 04134673                | Replace 2004 GM Silverado Pickup Truck                          | \$20,000  |  |
| 76                             | 04134200                | Replace D5 Dozer  | \$190,000 |  |
| 76                             | 04134679                | Replace Chevy Express Passenger Van                             | \$25,000  |  |
| 77                             | 04134572                | Replace 2004 Ford New Holland Tractor                           | \$80,000  |  |
| 77                             | 04134672                | Replace Geo-Boy Brush Cutter                                    | \$200,000 |  |
| 78                             | 04134660                | Replace 2003 Sterling Truck Tractor                             | \$105,000 |  |
| 78                             | 04134691                | Replace Transplanter  | \$20,000  |  |
| 79                             | 04134661                | Replace 2004 Sterling Truck Tractor                             | \$105,000 |  |
| 79                             | 04134621                | Replace Salem Travel Trailer                                    | \$20,000  |  |
| 80                             | 04134670                | Replace Two 2002 Rockwell Travel Trailers                       | \$20,000  |  |
| 80                             | 04134689                | Replace Dyna packer   | \$30,000  |  |
| 81                             | 05138010                | Replace 2005 Chevy Hybrid Truck                                 | \$30,000  |  |
| 82                             | 05138011                | Replace 2005 Ford Type 6 Wildland Fire Engine                   | \$75,000  |  |
| 83                             | 04134226                | Replace Bush Whacker Flex Wing Mower                            | \$10,000  |  |
| 84                             | 04134632                | Replace 2002 Ford Pickup Truck                                  | \$25,000  |  |
| 999                            | 00123336                | Construct Red Wolf Education Center                             | \$260,000 |  |
| 999                            | 97123339                | Construct Visitor information kiosks                            | \$44,000  |  |
| 999                            | 03125618                | Repair Evans Road, Public Use Road, FHWA Route 113 (1.27 miles) | \$312,000 |  |
| 999                            | 04134198                | Replace Caterpillar D5 Dozer                                    | \$150,000 |  |
| 999                            | 04136147                | Repair Paved Parking Lot at HQ/VC                               | \$44,000  |  |
| 999                            | 05137233                | FY04 Storm Damage – Repair Trux Road                            | \$1,016   |  |
| 999                            | 05137251                | FY04 Storm Damage – Repair Smartweed Impoundment Dike           | \$68,693  |  |

| MMS Projects Organized by Rank |                       |  |                  |
|--------------------------------|-----------------------|--|------------------|
| Rank                           | nk Number Description |  | Cost             |
| 999                            | 05137309              | FY04 Storm Damage – Repair Hurricane Related Damage to Northwest Fork Road | \$1,476,000      |
| 999                            | 05138007              | Replace Refuge 40x60 Tent  | \$15,000         |
| 999                            | 05138009              | Replace 2004 Dressta Dozer   | \$190,000        |
| 999                            | 05138031              | Repair Fire Control Building   | \$10,000         |
| 999                            | 05138032              | Clean Out of Hyde Park Canal   | \$20,000         |
| 999                            | 05138034              | Replace Water Control Structure – Pungo Lake Outfall                       | \$40,000         |
| 999                            | 05138042              | Clean Out of Farm Field Ditches  | \$12,363,00<br>0 |
| 999                            | 05138043              | Clean Out of Farm Field Ditches  | \$53,000         |
| 999                            | 05138044              | Repost 80 Miles of Refuge Boundary Line                                    | \$8,000          |
| 999                            | 05138046              | Clean Silt Out of Allen Canal  | \$15,000         |
| 999                            | 05138048              | Replace Water Control Structure on North Lake and                          | \$67,000         |
| 999                            | 05138049              | Repair South Lake Drive Public Use Road FHWA R                             | \$20,000         |
| 999                            | 05138050              | Remove Vegetation from Shore Drive Fire Break                              | \$20,000         |
| 999                            | 05138053              | Repair Fire Control Building   | \$10,000         |
| 999                            | 05138054              | Clean Out of Hyde Park Canal   | \$20,000         |
| 999                            | 05138158              | Clean Out of Farm Field Ditches  | \$4,000          |
| 999                            | 05138160              | Clean Out of Farm Field Ditches  | \$5,000          |
| 999                            | 05138033              | Clean Out of Hyde Park Canal   | \$20,000         |
| 999                            | 05138162              | Clean Out of Farm Field Ditches  | \$1,000          |

### Appendix IX. Wilderness Review

#### **BACKGROUD**

Wilderness reviews are a required component of the U.S. Fish and Wildlife Service comprehensive conservation planning process. The primary purpose of a wilderness review is to inventory the areas on refuges that might have wilderness character and identify each area as wilderness study area. A wilderness study area must be roadless and meet one of the following size criteria:

- 1. greater than 5,000 acres;
- 2. a roadless island of any size; or
- 3. less than 5,000 acres but of sufficient size to be practicably managed as wilderness.

A wilderness study area must also be natural and provide opportunities for solitude or primitive recreation. During the inventory phase of the wilderness review, the emphasis is on an assessment of wilderness character within the inventory unit. Sights and sounds originating from outside the unit, for example, those associated with military aircraft, cannot be used as justification to conclude that an area lacks wilderness character. Special values (e.g., ecological, geological, scenic, and historical) should be identified, but are not required. The determination to recommend (or not recommend) a wilderness study area to Congress for wilderness designation will be made through the comprehensive conservation plan decision-making process.

In May 2001, Fish and Wildlife Service staff met at Pocosin Lakes National Wildlife Refuge to gather information and conduct field exams for the refuge's wilderness review. The review team from that meeting is listed in the table below.

#### Wilderness Review Team

| Team Member       | Title/Affiliation   | Address                                     | Phone        |
|-------------------|---|---|--------------|
| David Kitts       | Acting Manager<br>Pocosin Lakes Refuge                                  | P.O. Box 329<br>Columbia, NC 27925          | 252/796/3004 |
| Wendy Stanton     | Wildlife Biologist P.O. Box 329 Pocosin Lakes Refuge Columbia, NC 27925 |   | 252/796/3004 |
| Michelle Chappell | Park Ranger<br>Pocosin Lakes Refuge                                     | P.O. Box 329<br>Columbia, NC 27925          | 252/796/3004 |
| Bob Glennon       | Natural Resource Planner<br>Ecosystem Planning Office                   | 1106 West Queen Street<br>Edenton, NC 27932 | 252/482-2364 |
| D.A. Brown        | Habitat Protection Biologist Ecosystem Planning Office                  | 1106 West Queen Street<br>Edenton, NC 27932 | 252/482-2364 |

Prior to the review, using database analysis of land status with a geographic information system, transportation system, and hydrographic information, ecosystem planning staff prepared a map of wilderness inventory units potentially meeting the wilderness study area criteria (Figure 8). These seven wilderness inventory units were evaluated over the course of the field exercise.

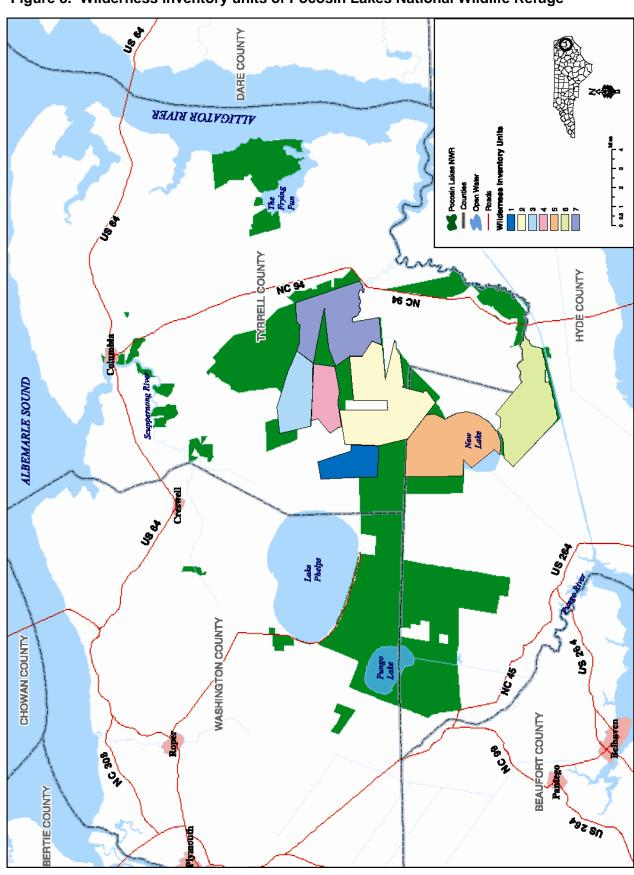


Figure 8. Wilderness inventory units of Pocosin Lakes National Wildlife Refuge

#### Wilderness inventory units - Pocosin Lakes National Wildlife Refuge

| Unit | Acreage | Habitat  |
|------|---------|--|
| 1    | 2,762   | Tall Pocosin   |
| 2    | 10,058  | Tall Pocosin   |
| 3    | 3,770   | Bottomland Hardwood Forest, Mixed Pine Hardwood Forest |
| 4    | 2,778   | Bottomland Hardwood Forest, Mixed Pine Hardwood Forest |
| 5    | 8,292   | Tall Pocosin   |
| 6    | 7,384   | Freshwater Marsh, Cypress-Gum Swamp, and Tall Pocosin  |
| 7    | 7,562   | Tall Pocosin, Mixed Pine Hardwood Forest               |

Participants also discussed the various steps, guidelines, and documentation requirements for conducting wilderness reviews; management goals, guidelines and restrictions for designated wilderness; potential resource management issues associated with each inventory unit; and management alternatives for each unit that should be analyzed in the Draft CCP/EA for Pocosin Lakes National Wildlife Refuge, which is a requirement of the National Environmental Policy Act.

#### **DOCUMENTATION REQUIREMENTS**

Photo documentation is required for each inventory unit to record existing wilderness character; any man-made features or "imprints of man's work" that affect the unit's naturalness; and condition of boundary roads. Photographs were taken during the field review; additional photographs were later taken from sounds and streams to give a complete impression of the inventory units. These photos will be keyed to text in the wilderness inventory evaluation reports and to maps.

#### **WILDERNESS MANAGEMENT**

The wilderness management policy and regulations allow motorized access and use of mechanized equipment for administrative purposes, provided such uses are the minimum necessary to accomplish wilderness objectives. For the purposes of analysis in the Draft CCP/EA, managers should assume that authorization of such uses would be temporary and rare in a wilderness area. If such restrictions would significantly limit Fish and Wildlife Service's ability to accomplish other resource management objectives, these impacts should be fully described in the environmental consequences sections of the Draft CCP/EA and would obviously be a factor for consideration in selecting a proposed alternative.

#### **RESOURCE MANAGEMENT ISSUES**

FIRE MANAGEMENT. A major concern is the need for controlled burning in areas where accumulated fuels could contribute to catastrophic wildfires, threatening the urban interface. The current smoke management guidelines have limited prescribed burns to 1,000 acres, so a burn on an entire 5,000-acre tract without firebreaks is not possible.

*NAVIGABLE WATERS.* Navigable waters (e.g., sounds, lakes, rivers, and creeks) bound most of the inventory units on Pocosin Lakes National Wildlife Refuge. These waters are under the jurisdiction of the State of North Carolina. The Fish and Wildlife Service has limited authority to restrict activities, such as motorized boating, on navigable bodies of water.

RED-COCKADED WOODPECKER. The federally listed red-cockaded woodpecker inhabits mature loblolly pine trees in mixed pine and hardwood forests and requires relatively open old-growth pine stands for nesting and feeding. The aggregate of nesting cavity trees is called a cluster and may include one to twenty or more cavity trees on three to sixty acres. There are clusters on the Pocosin Lakes River National Wildlife Refuge with a possibility for more clusters. The Red-cockaded Woodpecker Recovery Plan designated the Pocosin Lakes clusters as a support population rather than a recovery population. The staff will develop a Red-cockaded Woodpecker Management Plan for Pocosin Lakes National Wildlife Refuge after the National Recovery Plan is completed. Current management activities on the refuge consist of clearing trails to the cavity trees by using machetes and a brush saw, paint marking and numbering trees, notation of locations with a geographic positioning system, and monitoring of nesting activity.

SOUTHERN PINE BEETLE. The Southern pine beetle attacks all species of pines, including the pond pine found on Pocosin Lakes National Wildlife Refuge. The infestations are of concern because of the potential for killing red-cockaded woodpecker nest trees. On Alligator River National Wildlife Refuge in Dare County, immediately east of Pocosin Lakes Refuge, control measures have typically consisted of felling a buffer strip of green, uninfested trees at the spreading edge or front of the active infestation using a tracked feller-buncher. The width of the buffer strip is as wide as the average height of the trees.

#### MANAGEMENT SITUATIONS SUMMARY

A management situation summary will be prepared for each identified wilderness study area. The summary includes information regarding other important resource values and uses, which do not relate specifically to the key wilderness inventory criteria. It will be used primarily in evaluating alternatives and making management decisions during the study phase and in responding to questions from the public. Much of this information is required for the comprehensive conservation plan and can be summarized and the planning record referenced for more detail.

Maps of the area will be prepared showing roads, ditches, and special values, such as anadromous fish spawning areas, primary and secondary nurseries, outstanding resource waters, state natural heritage areas, and location of Federal and State listed threatened and endangered species. Surface disturbances would also be documented. Fish and Wildlife Service staff indicated that some roads and ditches might be abandoned at some point in the future, following a road review.

The following types of information should be included in a management situation summary:

- national wildlife refuge purposes;
- historic and existing public uses;
- historic and existing national wildlife refuge management activities;
- status of current step-down management plans (e.g., provisions of the fire management plan that relate to a specific wilderness study area);
- existing or proposed management practices requiring motorized access or equipment and/or mechanized transport;
- · compatibility determinations;
- special use permits;
- military uses and memorandums of understanding;
- research uses; and
- commercial uses.

#### SUMMARY OF WILDERNESS REVIEW FINDINGS

The review team identified two wilderness study areas at the refuge in the table below and in Figure 9.

#### Wilderness study areas - Pocosin Lakes National Wildlife Refuge

| Unit<br>Number | Suggested Name of WSA                       | Access                   | Acreage |
|----------------|---|--------------------------|---------|
| 2              | Harvester Road Wilderness Study Area        | Visual from<br>Perimeter | 10,058  |
| 6              | Intracoastal Waterway Wilderness Study Area | Visual from<br>Perimeter | 7,384   |
| Total          |   |                          | 17,342  |

The findings for each of the inventory units, including the wilderness study areas, are summarized below.

Unit 1 (2,762 acres) was inventoried as a small tract of tall pocosin with the potential to be added to Unit 2 if the road and ditch that separates the two units could be abandoned. The refuge staff indicates that that road and ditch are important for refuge management and hydrology restoration and cannot be abandoned.

Unit 2 (10,058 acres) meets the criteria for a wilderness study area. The unit is larger than 5,000 acres, apparently natural, and provides outstanding opportunities for solitude. It is a tall pocosin named by the North Carolina Natural Heritage Program as the Harvester Road Tall Pocosin. The roads and ditches on the perimeter of the unit are important to refuge management and hydrology restoration. There are no roads or ditches within the unit. Access for pedestrians within the wilderness study area is not safe because the deep organic soil will not support the weight of visitors' bodies. Visitors may view the wilderness study area from the roads on the perimeter.

Unit 3 (3,770 acres) was inventoried as a small tract of bottomland hardwood forest and mixed pine hardwood forest with the potential to be added to Unit 4 and/or 7 if the roads and ditches that separate the units could be abandoned. The refuge staff indicates that the roads and ditches are important for refuge management and hydrology restoration and cannot be abandoned. Farmers who own the adjacent land have the rights to maintain the ditches to ensure drainage of their land.

Unit 4 (2,778 acres) was inventoried as a small tract with the potential to be added to Unit 3 and/or 7 if the roads and ditches that separate the units could be abandoned. The refuge staff indicates that the roads and ditches are important for refuge management and hydrology restoration and cannot be abandoned. Farmers who own the adjacent land have the rights to maintain the ditches to ensure drainage of their land.

Unit 5 (8,292 acres) meets the criteria for a wilderness study area, but will be burned by prescription more frequently than the natural frequency in pocosins to meet wildlife management needs.

Unit 6 (7,384 acres) meets the criteria for a wilderness study area. The unit is larger than 5,000 acres, apparently natural, and provides outstanding opportunities for solitude. The vegetation in the unit is freshwater marsh, cypress-gum swamp, and tall pocosin. The unit is too wet to be burned by prescription. Access for pedestrians within the wilderness study area is not safe because the deep organic soil will not support the weight of visitors' bodies. Visitors may view the wilderness study area from the roads on the perimeter.

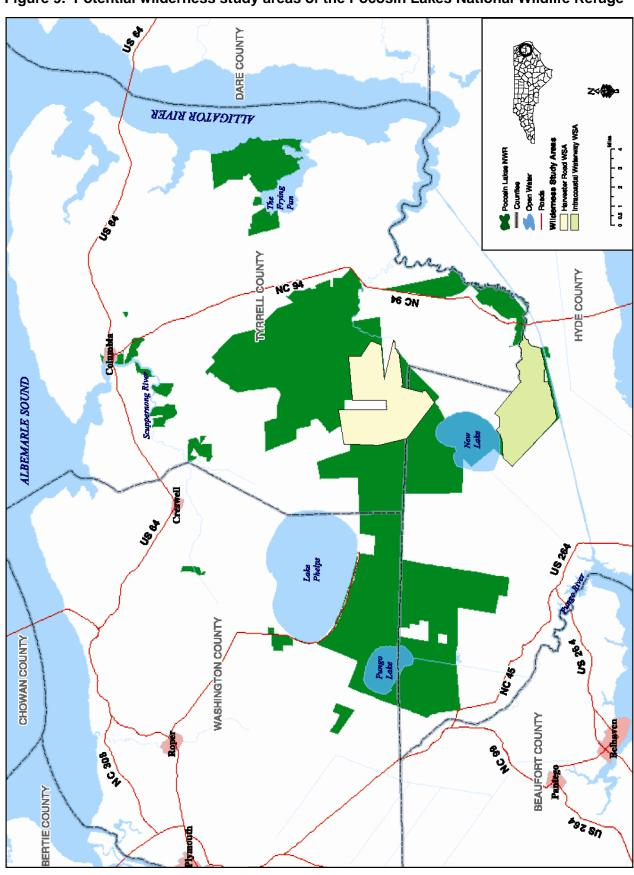


Figure 9. Potential wilderness study areas of the Pocosin Lakes National Wildlife Refuge

Unit 7 (7,562 acres) meets the criteria for a wilderness study area. The unit is larger than 5,000 acres, apparently natural, and provides outstanding opportunities for solitude. However, it will require intensive management to restore the Atlantic white cedar forest that once occupied the unit. The Atlantic white cedar was harvested decades ago and the site was not disturbed sufficiently to ensure regeneration of the stand. Other species now dominate the site. The unit will need intensive mechanical disturbance, herbicide application, and artificial regeneration.

The management needs that preclude consideration as a wilderness study area are summarized below.

# Management needs and other considerations in wilderness inventory units not considered wilderness study areas

| Unit<br>Number | Management Needs  | Other Considerations  | Acreage |
|----------------|---|---|---------|
| 1              | Hydrology Restoration   | Small Tract, Ditch Cannot be Filled to Join Other Units                                     | 2,762   |
| 3              | Hydrology Restoration   | Small Tract, Ditch Cannot be Filled to<br>Join Unit 4 or 7, Neighbors Depend on<br>Drainage | 3,770   |
| 4              | Hydrology Restoration   | Small Tract, Ditch Cannot be Filled to<br>Join Unit 3 or 7, Neighbors Depend on<br>Drainage | 2,778   |
| 5              | Prescribed Burning More<br>Frequent Than Natural<br>Frequency   | None  | 8,292   |
| 7              | Intensive Mechanical Disturbance, Herbicide Application, Artificial Regeneration for Atlantic White Cedar | None  | 7,562   |