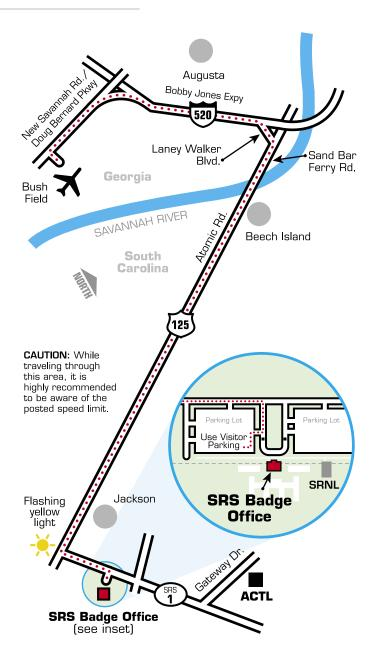
# Where We Are: Directions from Augusta, GA

#### **Directions:**

- From Bush Field Airport Augusta to SRS/SRNL & Aiken County Technology Laboratory (ACTL) - pg. 1
- From Bush Field Airport Augusta to Aiken pg. 2
- From Augusta/I-20 to SRS (Atlanta & beyond) pg. 3
- From Augusta/I-20 to Aiken (Atlanta & beyond) pg. 4

# From Bush Field Airport - Augusta to SRS/SRNL & Aiken County Technology Laboratory (ACTL)

- Exiting Bush Field Airport, turn right onto New Savannah Rd/Doug Bernard Pkwy
- Take Doug Bernard Pkwy approx. 2 miles to I-520 (Bobby Jones Expressway)
- Take entrance ramp to the left onto I-520 East toward North Augusta, SC
- Take I-520 to the Laney Walker Blvd exit
- At bottom of exit ramp, turn right onto Laney Walker Blvd
- Go approx. ½ mile to the end of Laney Walker
- Turn right onto Sand Bar Ferry Rd
- Take the Sand Bar Ferry Bridge across the Savannah River
- Continue straight and follow the signs for SC Highway 125
- Bear right up the ramp onto SC 125 South
- Continue on SC 125 through Beech Island and Jackson, SC
- One mile after passing through the traffic light in Jackson, turn left at the flashing caution light onto the Savannah River Site Road 1 (See the inset map for the Badge Office and parking). SRS/SRNL is on the right side of SRS Road 1 approx. 2.6 miles from SC 125
- To go to ACTL, continue on SRS Rd 1 for approximately 2.8 miles
- Turn left onto Gateway Drive and travel approximately 1.4 miles
- ACTL is on right, behind Research Center



MAP SIMPLIFIED AND NOT TO SCALE

# From Bush Field Airport - Augusta to Aiken

- Exiting Bush Field Airport, turn right onto New Savannah Rd/Doug Bernard Pkwy
- Take Doug Bernard Pkwy approx. 2 miles to I-520 (Bobby Jones Expressway)
- Take entrance ramp to the left onto I-520 East toward North Augusta, SC
- Take I-520 approx. 7 miles to the first exit in SC, US 1/78 (Aiken-Augusta Highway)
- Turn right at bottom of ramp onto US 1 / 78 (Aiken-Augusta Highway)
- Continue on US 1 for approx. 14 miles to the Aiken Bypass (SC 118)

If you wish to travel to south Aiken:

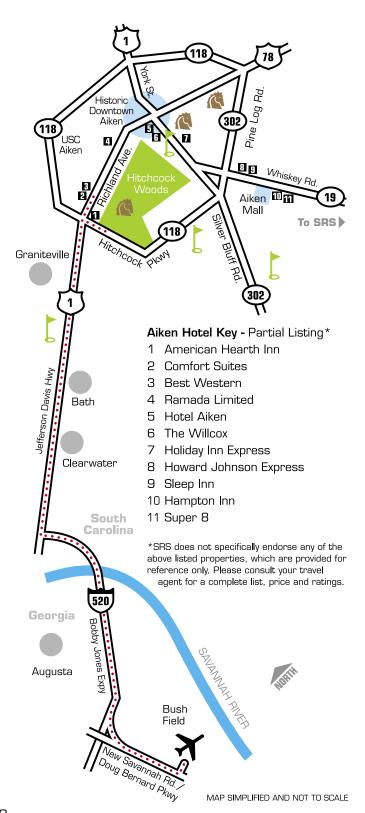
- Turn right onto SC 118 (Aiken Bypass); there is a Texaco Station on the right
- Travel approx. 5.2 miles on SC 118 to SC 19 (Whiskey Road)

Hotels and restaurants are north and south of the Whiskey Rd./Hwy 19 - Pine Log Rd./Hwy. 302 intersection. SRS/SRNL is south on Whiskey Rd./Hwy 19 - make a right at the Wendy's restaurant. Approx. 10 miles.

#### If you wish to travel to historic downtown Aiken:

 Continue on US 1/Richland Ave for approx. 3.2 more miles to the intersection of US 1/Richland Ave. and Chesterfield St.

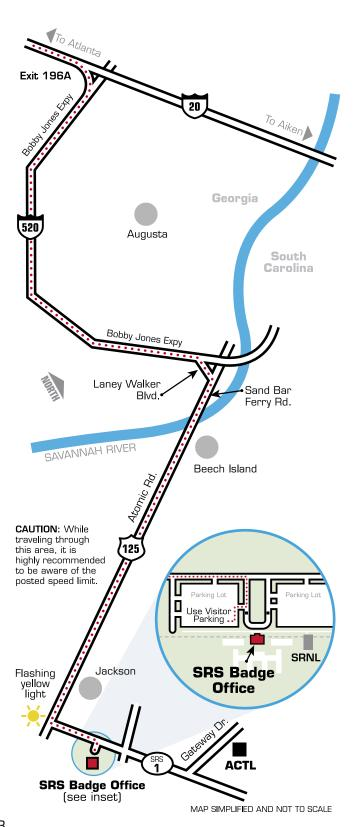
Hotels and restaurants are scattered throughout the Aiken historic district. SRS/SRNL is south on Chesterfield St., which turns into Whiskey Rd/Hwy 19. - approx. 12.5 miles.





### From Augusta/I-20 to SRS/SRNL

- Exit I-20 East using Bobby Jones Expressway/ I-520, at Exit 196A
- Follow the Bobby Jones Expressway/I-520 approx. 15.5 miles to the Laney Walker Blvd exit
- At bottom of exit ramp, turn right onto Laney Walker Blvd
- Go approx. 1/2 mile to the end of Laney Walker
- Turn right onto Sand Bar Ferry Rd
- Take the Sand Bar Ferry Bridge across the Savannah River
- Continue straight and follow the signs for SC Highway 125
- Bear right up the ramp onto SC 125 South
- Continue on SC 125 through Beech Island and Jackson, SC
- One mile after passing through the traffic light in Jackson, turn left at the flashing caution light onto the Savannah River Site Road 1 (See the inset map for the Badge Office and parking). SRS/SRNL is on the right side of SRS Road 1 approx. 2.6 miles from SC 125
- To go to Aiken County Technology Laboratory (ACTL), continue on SRS Rd 1 for approximately 2.8 miles
- Turn left onto Gateway Drive and travel approximately 1.4 miles
- ACTL is on right, behind Research Center



# From Augusta/I-20 to Aiken & SRS/ SRNL

- Take I-20 East from Augusta and cross into South Carolina, continue for approx. 18 miles
- Take Exit 18 and bear right/south onto Hwy 19
- Follow Hwy 19 approx. 5.5 miles Hwy 19 will become Laurens St.
- Turn left at the intersection of Laurens St. and Richland Ave onto Richland Ave.. You are now in Historic Downtown Aiken, Hotels and restaurants are scattered throughout this district.
- Go approx. 1/4 mile (2 blocks) on Richland Ave. to Chesterfield St.
- Turn right onto Chesterfield St. and continue South.
- Chesterfield St. becomes Whiskey Rd/Hwy 19
- Continue straight, Applebee's and Holiday Inn Express will be to your right in approx. 3.5 miles.
- Continuing straight for another 1.5 miles will put you at the intersection of Whiskey Rd. and Pine Log Road. You are now on the south side of Aiken, hotels and restaurants are available both north and south of this location.
- SRS/SRNL is straight ahead approx. 10 miles.
- After crossing Hwy 278, bear to your right onto Savannah River Site Road 1 (See the inset map for the Badge Office and parking). SRS/SRNL is on the left side of SRS Road 1 in approx. 4.6 miles. Just after the traffic signal at Green Pond Rd.

#### Aiken Hotel Key - Partial Listing\*

- 1 American Hearth Inn
- 7 Holiday Inn Express
- 2 Comfort Suites
- 8 Howard Johnson Express
- 3 Best Western
- 9 Sleep Inn
- 4 Ramada Limited
- 10 Hampton Inn
- 5 Hotel Aiken
- . -
- 6 The Willcox
- 11 Super 8

\*SRS does not specifically endorse any of the above listed properties, which are provided for reference only. Please consult your travel agent for a complete list, price and ratings.

