

integral 200 100 200 Feet 0 consulting inc.

Bathymetric Information: Multibeam bathymetric survey conducted by David Evans and Associates, Inc. from February 6 - March 6, 2004. Contours were derived from a Digital Terrain Model (DTM) based on a three-foot grid of multibeam data. Vertical Datum: North American Vertical Datum of 1988(NAVD88). Horizontal Datum: North American Datum of 1983 - 91 adjusted (NAD83/91), State Plane Coordinate System (SPCS), Oregon North Zone. Units: International Feet. Basemap: Basemap features updated in 2006 by David Evans and Associates. Ordinary high water line, top of bank, and other site features surveyed in April 2006.

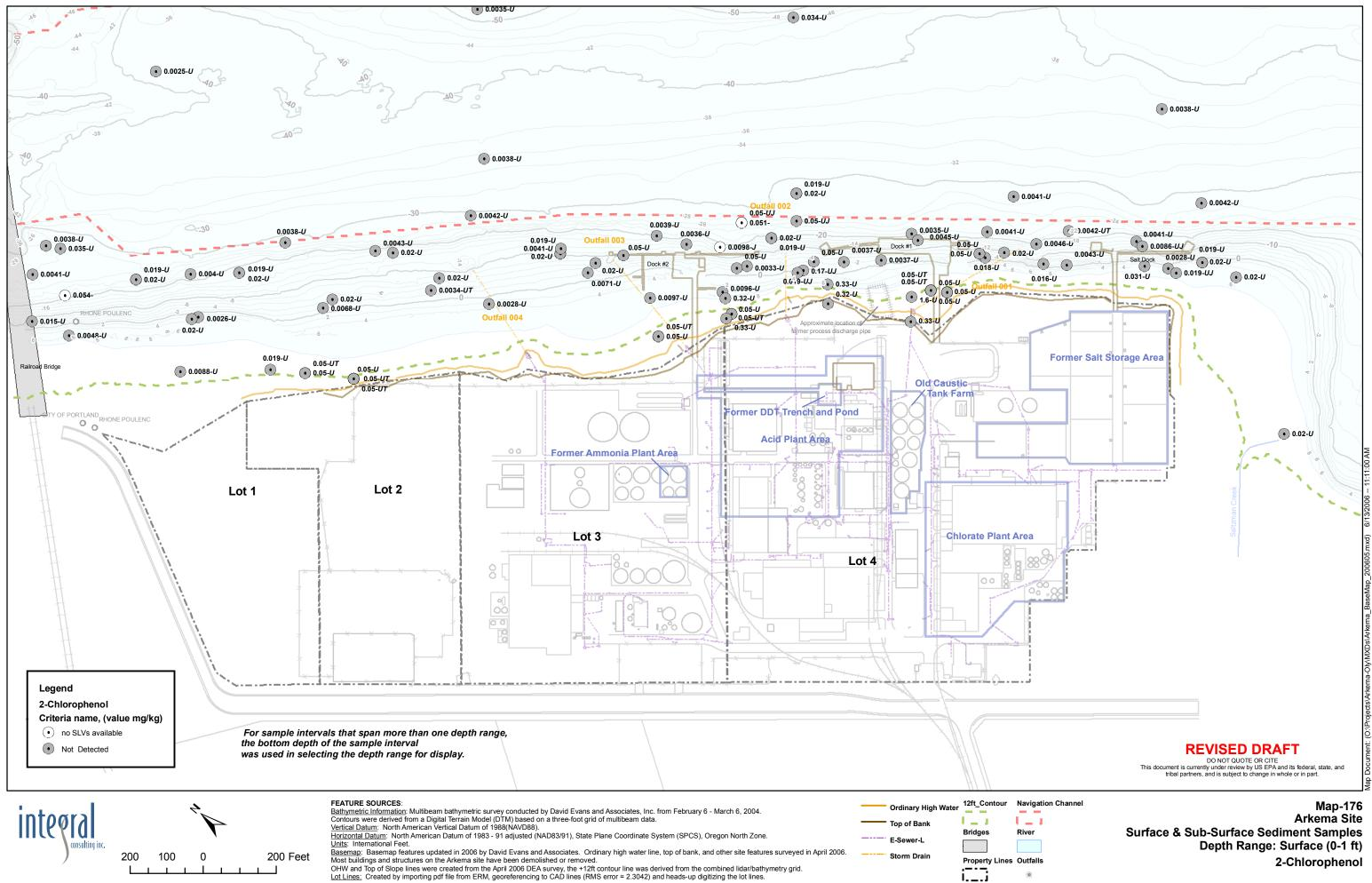


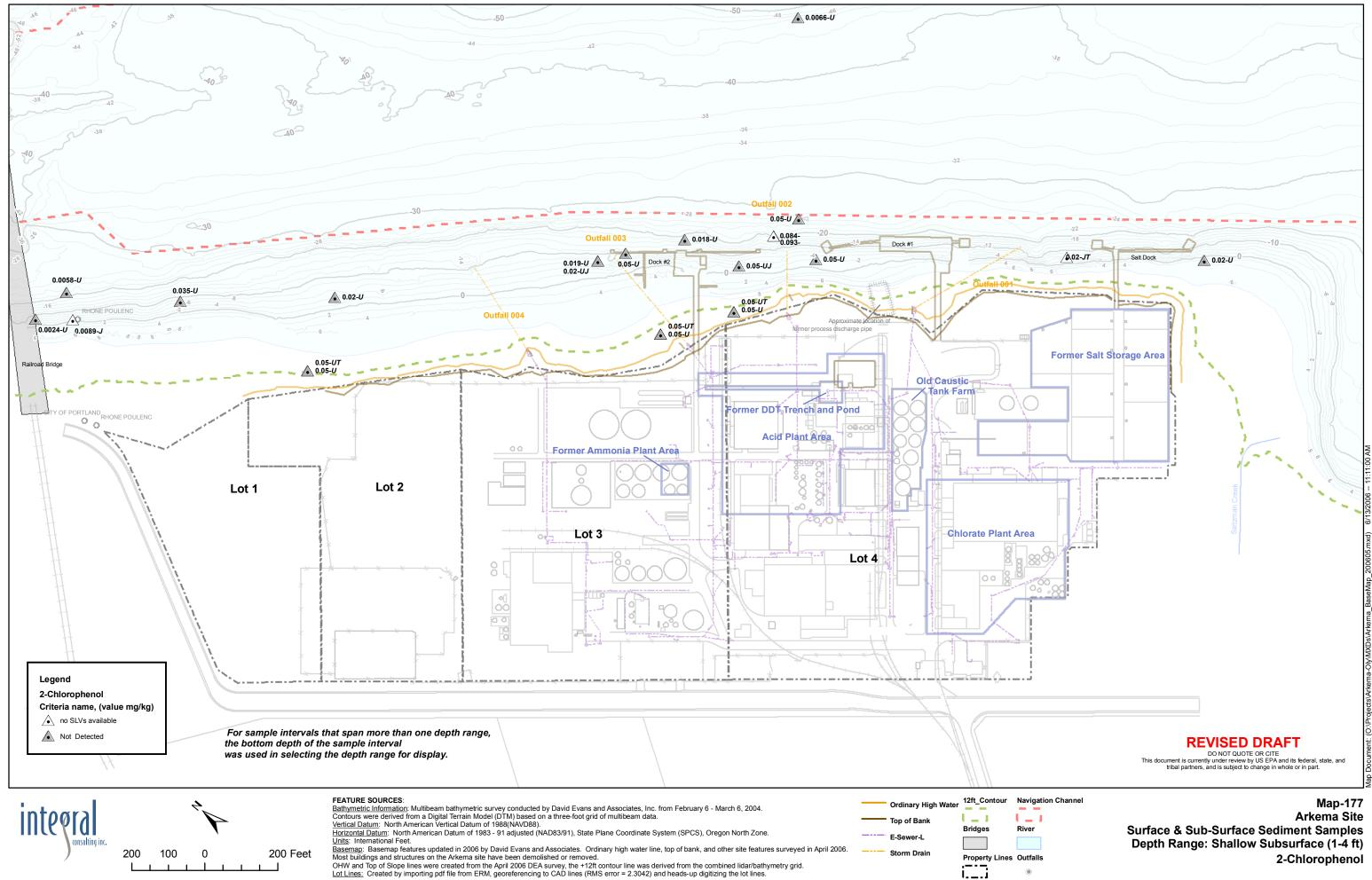
Top of Bank

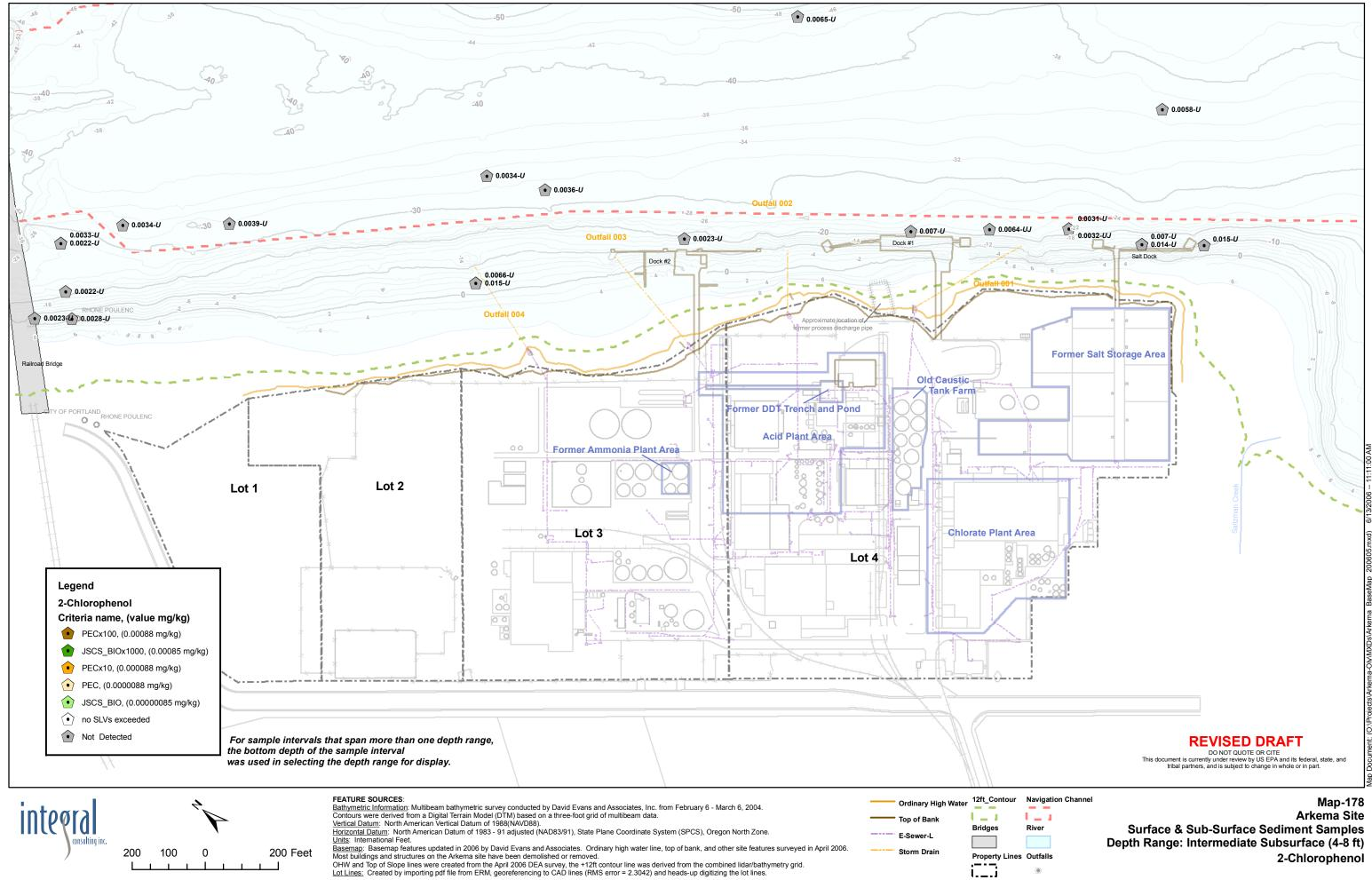
E-Sewer-L

Storm Drain

Arkema Site Surface Water, Transition Zone Water, and Groundwater Samples 2-Chlorophenol







i....i

۲

2-Chlorophenol

