Experience Your America Yosemite National Park

Vol.33, Issue No.2



Where to Go and What to Do in Yosemite National Park

July 23 - September 2

Yosemite Guide

Welcome to Yosemite

Keep this Guide with you to Get the Most Out of Your Trip to Yosemite National Park



The Vocemit

The Yosemite Experience

John Muir once wrote, "As long as I live, I'll hear waterfalls and birds and winds sing. I'll interpret the rocks, learn the language of flood, storm and the avalanche. I'll acquaint myself with the glaciers and wild gardens, and get as near the heart of the world as I can." Yosemite provides nearly 1,200 square miles of forests, meadows, granite cliffs, lakes and ponds, trails, roads, and pristine wilderness to do just that.

As Muir understood, there are as many ways to experience this amazing place as there are granite rocks in the Sierra Nevada landscape. To make the most of your time here, read through and enjoy edition of *Yosemite Guide*. The contents of this publication will first give you options for what experiences you choose to have here, help you plan those experiences, provide a listing of services and programs available in each area of the park, then provide more detailed



El Capitan looms over Yosemite Valley. Photo by Christine White Loberg

An Internationally Recognized Park

Designated a World Heritage Site in 1984, Yosemite is internationally recognized for its spectacular granite cliffs, waterfalls, clear streams, giant sequoia groves, and biological diversity.



High Sierra. Photo by Bob Roney



Half Dome. NPS Photo

information on topics such as camping and hiking.

Keep this guide with you as you make your way through the park. Pass it along to friends and family when you get home. Save it as a memento of your trip. This guide represents the collaborative energy of the National Park Service, The Yosemite Fund, DNC Parks & Resorts at Yosemite, Yosemite Association, The Ansel Adams Gallery, and Yosemite Institute—organizations dedicated to Yosemite and to making your visit enjoyable and inspiring (see page 23).

National parks were established to preserve what is truly special about America. They are places to be shared, places where everyone is welcome, places where we can re-connect with our spirit. Whether you are here for a few hours or a few days, let Muir's words and this guide—bring you nearer to the heart of Yosemite. During your visit to Yosemite, perhaps you too will make a lasting connection with this place.



Illustration by Tom Whitworth

What's Inside: 02 Exploring Yosemite 05 Wildlife 06 Protecting Your Park 07 Protecting Yourself

08 Kids Corner



Entering a National Park Prepare yourself for a wild experience. Yosemite is a place educational, ecological, and historic values; and provide opportunities for solitude and primitive recreation. To learn more about how Assistive Listening Devices are available upon advance request. Inquire at a visitor center.



where natural forces—such as rockfall, fire, and flood—are


constantly at work. Here, wildlife freely roams. This is a place where wilderness prevails. The National Park Service recognizes the importance of Yosemite's natural processes and is bound by its mission to protect them for the benefit and enjoyment of future generations. While you are enjoying your visit, be attentive to the special regulations in place to protect park resources (page 6) and those designed for your safety (page 7).

Fire – Police – Medical Emergency: Dial 911

Road, Weather, and General Park Information: 209/372-0200

Yosemite Wilderness

Congress has designated nearly 95 percent of Yosemite National Park as Yosemite Wilderness. Wilderness is meant to protect the land's natural conditions, scientific, to plan your trip and reduce your impact on the Wilderness during your visit, see pages 6 and 7.



The Yosemite Accessibility Guide is available at park entrance stations, visitor centers, and online at www.nps.gov/ yose/planyourvisit/accessibility.htm. TTYs are available inside Yosemite Lodge and The Ahwahnee, and outside the Valley Visitor Center and Curry Village office.

Accessible parking spaces are available just west of the Yosemite Valley Visitor Center. To reach these, enter the Valley on Southside Drive. Turn left on Sentinel Drive. Turn left on Northside Drive, and follow the blue-andwhite accessibility signs.

A sign language interpreter may be available for deaf and hard-of hearing visitors. Call 209/372-0296 to request an interpreter. Advance notice of 2 days is requested.

Weather

Sudden changes in weather are common in the Sierra Nevada. Check at a park visitor center for the most up-to-date weather forecast. The National Weather Service broadcasts weather information for Yosemite National Park 24 hours a day on NOAA Weather Radio station KAD-94, on a frequency of 162.450 MHz. Please note that reception may not be available in remote areas.

Road Information

Construction may cause short delays or detours on some park roads. Call 209/372-0200 for recorded road information.

Lost and Found

To inquire about items lost or found at one of Yosemite's restaurants, hotels, lounges, shuttle buses, or tour services, call 209/372-4357. For items lost or found in other areas of the park, call 209/379-1001.

- 09 Feature Story
- **10** Planning Your Trip
- 12 Yosemite Valley
- **16** Wawona
- **18** Tuolumne Meadows
- 20 Camping
- 21 Hiking
- 22 What's Happening
- **23** Supporting Your Park
- 24 Shuttle Map

Programs & Events:

- **14** In Yosemite Valley
- **17** In Wawona/Glacier Point
- **19** In Tioga Road Corridor

Where to Go and What to Do in Yosemite National Park

Exploring Yosemite

Spectacular Vistas and Quiet Corners of the Park



To experience the Valley on foot, see page 21 for a listing of popular day hikes and stop by a visitor center for a trail map.

To experience the Valley by bike, bring or rent a bike. Rentals are available daily, weather permitting. Baby-joggers, wheelchairs, and six-speed bikes with trailers can be rented as well. Rentals at Yosemite Lodge and Curry Village are both open 8:30 am to 8:30 pm. (7 pm starting August 18) Call 209/372-8319 for information.

To experience the Valley on an open-air tram tour, take the Valley Floor Tour. This 26-mile, 2-hour tour departs several times daily from Yosemite Lodge. Moonlight Tram Tours also available the days just prior to and after the full moon.

Experience the Valley by raft along the Merced River. Raft rentals are available daily, weather and river conditions permitting. Rentals at Curry Village are open 10 am to 4 pm. Call 209/372-8319 for information.

To experience the Valley on mule or horseback, rides depart daily. Call 209/372-8348. The stables are located at shuttle stop #18 and are open 7 am to 5 pm.



The Incomparable Yosemite National Park

Yosemite National Park embraces one of the world's most outstanding concentrations of spectacular mountain-and-valley scenery. Its Sierran setting harbors a grand collection of high waterfalls and forests, including three groves of giant sequoias. During your visit, experience as much of this glorious place as you desire. These three pages will touch on some ways to experience Yosemite Valley as well as explore the park's other areas and quiet corners.

Yosemite Valley

An unlimited array of possibilities await you in Yosemite Valley. Most involve sightseeing and learning about the scenery before you. See pages 12-15 for more information on program topics and visitor services available. From spring to fall, climbers come from all over the globe to scale El Capitan. Note: Please park on the **paved** road shoulder next to El Capitan Meadow. Delicate meadows are easily damaged by trampling, so please stay on footpaths. For a strenuous day hike, you can use this trailhead to reach Vernal Fall footbridge (³/₄ miles) and Nevada Fall (3¹/₂ miles). Visitors with mobility impairments can obtain a placard at the Valley Visitor Center or an entrance station that will authorize them to drive to the Nature Center at Happy Isles or Mirror Lake.

The base of **Lower Yosemite Fall** is an easy walk from shuttle stop #6. Impressive views of both the upper and lower falls are seen on the path to the base. This hike features educational exhibits and a picnic area, and is accessible to the mobility impaired. Although Yosemite Falls will dry up by the end of the summer, **Bridalveil Fall** is a year-round waterfall that you can visit by car on your way into or out of the Valley. Winds swirling about the cliff lift and blow the falling water in a delicate free-fall.

El Capitan, a massive granite monolith, stands 3,593 feet from base to summit.

Half Dome, Yosemite's most distinctive monument, dominates most views in Yosemite Valley. Forces of uplift, erosion from rivers and glaciers, and rockfall all shaped this famous feature into what we see today. Cook's Meadow, Sentinel Bridge, Tunnel View, Glacier Point, and Olmsted Point are just a few locations with stunning views of Half Dome.

Happy Isles is a place to see dramatic natural processes at work. It is easily reached by shuttle at stop #16. Cross the footbridges onto the Isles or wander through outdoor exhibits detailing Yosemite's geologic story. The Nature Center at Happy Isles has interactive exhibits and is a great place to take kids. The walk to **Mirror Lake/Mirror Meadow** is a moderately easy, one-mile walk from shuttle stop #17. During spring, you will see mirror reflections of Half Dome. The lake is naturally evolving into a meadow and dries up by summer's end.

Tunnel View, along Wawona Road (Hwy 41) provides a classic view of Yosemite Valley, including El Capitan, Half Dome, Sentinel Rock, Cathedral Rocks, and Bridalveil Fall. It is particularly spectacular at sunset or after the clearing of a storm.





Top Left: Biking through the Valley. *NPS Photo by P. Meierding* Top Right: Valley Visitor Center Desk. *NPS Photo* Bottom Right: Lower Yosemite Fall. *Photo by Ray Santos*

Yosemite Guide July – September 2008

Wawona

Located six miles from the park's South Entrance or a one-hour drive from the Valley, the Wawona area tells the story of Yosemite's human history and pioneer past. The charming 19thcentury Wawona Hotel and the Pioneer Yosemite History Center are a history buff's delight. The center is a collection of historic buildings associated with the people and events that shaped the national park idea in Yosemite. Interpretive signs and a brochure provide a self-guiding tour. In summer, take a journey through time on a horse-drawn stage ride. Hill's Studio, a painting studio from the 1880s, now operates as a visitor information station. To experience Wawona on mule or horseback, the Wawona Stable is open 7 am to 5 pm. Call 209/375-6502. Also in Wawona, you will find walks and hikes of varying difficulty to places like Wawona Meadow and Chilnualna Falls, one of the tallest outside Yosemite Valley.

A short drive from Wawona is the Mariposa Grove of Giant Sequoias, Yosemite's largest stand of giant sequoias (about 500 trees), and one of three groves of giant sequoias in the park (road closed to vehicles from sometime in November through May). Trail brochures are available in several languages. A one-hour tram tour of the upper and lower groves is available (normally operating between mid-May and mid-October, 9 am to 5 pm). This audio tour is available in five languages and for the visually impaired. Call 209/375-1621 for information. Note: To reduce traffic congestion and avoid parking delays, ride the free shuttle spring through fall from Wawona to the Grove. Trailers and vehicles 25 feet and longer are not allowed on the Mariposa Grove Road. Neither bikes nor dogs are allowed in the grove.


Glacier Point

The Glacier Point Road is open late May through sometime in November; Glacier Point is approximately a onehour drive from either Yosemite Valley or Wawona. The Glacier Point Road









takes you right to the brink of Yosemite Valley. Go to the railing's edge and catch your breath at an exhilarating view, looking down 3,214 feet to the Valley floor. The paved trail to Glacier Point is wheelchair-accessible. For a 360-degree panoramic view of Yosemite's unbelievable landscape, take the 1.1-mile hike from the Sentinel/Taft Trailhead to the top of Sentinel Dome. For a hike to deep fissures and an overhanging lookout point, choose the trail to Taft Point.

Top Right: Come take a ride with Buckshot, Yosemite's resident stagecoach driver. *Photo by Bob Roney*

Top Far Right: Glacier Point. *Photo by Christine White Loberg*

Middle Far Right: At Tunnel View. Photo by Bob Roney

Bottom Right: Valley Floor Tour. NPS Photo by P. Meierding

A wonderful place to learn about nature, history, and yourself

Tuolumne Meadows is a stunningly picturesque region at 8,600 feet up in the dramatic sky of Yosemite's high country. Contained in a basin about 2.5 miles long, this meadow system is one of the largest in the Sierra Nevada at the subalpine level.



Tuolumne Meadows and Lembert Dome before a storm. Photo by John Sun

Tuolumne Meadows

Tuolumne Meadows is only 55 miles (1.5 hrs) by road from Yosemite Valley, but it's a world apart. The hiking around Tuolumne Meadows is firstrate. The trails are varied, the scenery is exceptional, and the weather usually cooperative (but plan for afternoon thundershowers). A person could take a different hike every day of the week and still not exhaust the possibilities. Some popular hikes are those to Cathedral Lakes, Elizabeth Lake, Lembert Dome, Dog Lake, or along the Tuolumne River through Lyell Canyon. Stop at the Tuolumne Meadows Visitor Center for hiking information. For hiking adventures departing from Tuolumne Meadows and arriving in Yosemite Valley, take advantage of the Tuolumne Meadows Hikers' Bus, which departs from Yosemite Lodge at 8:20 am daily. Call 209/372-1240 for information. To experience the Tuolumne Meadows area on mule or horseback, visit the Tuolumne Meadows Stable. Open 7 am to 5 pm. Call 209/372-8427.

Tioga Road

Originally a wagon road built by the Great Sierra Consolidated Silver Company in 1883, the Tioga Road splits Yosemite National Park in two. Improved to its present condition and realignment in 1961, the road opened up some of Yosemite's most stunning country and allowed easier access to previously remote high-country destinations. This road is generally closed from November to late May or early June. There are

several stops along the road that are worth a visit.

At **White Wolf,** you could easily spend an entire afternoon exploring the lush meadows and forests of this Tioga Road retreat. Take a day hike to a peaceful lake, such as Harden Lake (a mostly flat six-mile round trip). You will find the trailhead located near the the park. Here, the sheer granite walls of Tenaya Canyon and Clouds Rest frame a magnificent view of Half Dome.

A few minutes east of Olmsted Point is **Tenaya Lake**, named for the leader of Yosemite Valley's native people when Euro-Americans arrived. Tenaya Lake is approximately eight miles west of Tuolumne Meadows, or 30 miles east of Crane Flat. This is one of the best places to have a picnic along the Tioga Road. The inviting sandy beach on the eastern shore is a wonderful spot, but if you decide to swim, be prepared for some cold water.

Hetch Hetchy

Hetch Hetchy Valley is accessible via the Big Oak Flat Road and Evergreen and Hetch Hetchy Roads; it is 40 miles from Yosemite Valley. The Hetch Hetchy Road has restricted hours. Call 209/372-0200 for the most up-to-date information. Vehicles over 25 feet are prohibited on the narrow Hetch Hetchy Road. Once considered a twin to Yosemite Valley, this valley was

described by John Muir as "a grand landscape garden, one of Nature's rarest and most precious mountain temples." Hetch Hetchy is located along the Tuolumne River in the northern part of the park and now contains a reservoir created by the O'Shaughnessy Dam. This dam was built to provide water for the city of San Francisco, and the dam was completed in 1923 and raised to its present height in 1938. Hetch Hetchy's towering cliffs and plunging waterfalls make this a popular hiking area from spring to fall. Hetch Hetchy's relatively low elevation gives the area one of the longest hiking seasons in Yosemite. Lake Eleanor is also nestled in the northwestern edge of Yosemite. Fishing, camping, swimming and motorless boating are permitted on this reservoir. The lake can be accessed from Highway 120.

Sight-Seeing By Motor Coach

Several motor coach sightseeing tours are available to destinations within Yosemite.

The Glacier Point Tour is a fourhour round trip from Yosemite Valley to Glacier Point, which departs daily at 8:30 and 10 am, and 1:30 pm from Yosemite Lodge. The Glacier Point Tour also offers a one-way ticket for adventurers to hike back down to Yosemite Valley. The Grand Tour is an eight-hour combination of Big Trees and Glacier Point tours and departs at 8:45 am daily from Yosemite Lodge.

Call 209/372-1240 for reservations or inquire at tour/transportation desks at the following

campground in the heart of White Wolf.

Olmsted Point is located about midway between White Wolf and Tuolumne Meadows. This overlook offers one of the most spectacular vistas anywhere in



Highcountry Meadow. Photo by Ken Watson

locations:

Yosemite Lodge Tour Desk 7 am to 9 pm (Mon. - Fri.) 7 am to 7 pm (Sat. & Sun.)

Village Store Tour Kiosk 9 am to 6 pm

Curry Village Tour Kiosk 7:30 am to 6 pm

Big Trees Tour Kiosk 9 am to 5 pm

Visit a tour desk to inquire about or purchase tickets for the Valley Floor Tour - a ranger guided open air tram tour (more information on page 2).



Backpacking near Red Peak Pass. Photo by Victoria Mates

Bears and Wildlife

Enjoying wildlife safely and responsibly



Sow and Cub. Photo by Christine White Loberg

Keeping Bears Wild (while protecting yourself and your property)

Top Three Ways to Keep Yosemite's Black Bears Wild and Alive:

1. Store Your Food Properly.

(see table below for details) 4,000 to 20,000 calories worth of grasses, berries, acorns, and grubs—that's the typical diet of most bears. It's a lot easier for a bear to eat the thousands of calories of food in an ice chest than it is to spend all day nibbling at grasses. Their incredible sense of smell allows them to detect things we can't, which helps them find food—a black bear can smell a dead deer three miles away. To top it off, bears have excellent vision and can see in color, so they recognize ice chests, grocery bags, and other food containers as potential food sources.

2. If you see a bear, scare it away or keep your distance.

You may not see a bear during your visit because they naturally avoid people. However, if you see one in a developed area (like a campground or parking lot), act immediately to scare it away: Make noise and yell as loud as possible. If there is more than one person, stand If you see a bear anywhere else, consider yourself lucky—but keep your distance (at least 50 yards, or about the distance made by four shuttle buses parked end to end). If you get too close, you will be helping the bear become used to being around people. Bears that become comfortable around humans lose their natural fear of us and may become too aggressive. When that happens, they sometimes have to be killed.

3. Drive the speed limit.

The most common human-related cause of death for a black bear in Yosemite is being hit by a car. Slow down! Driving too fast is almost always the cause of these accidental deaths.

Red Bear, Dead Bear

Did you notice the red bear markers as you drove through the park? Each of them mark a place where a bear was recently hit. Every year, bears, hundreds of deer, and countless other animals are killed while trying to cross park roads. Many of these deaths could have been avoided if drivers observed posted speed limits.

Please remember that Yosemite National Park is a wildlife preserve: by driving the speed limit, you are helping to protect the park and its wildlife.

Backpackers: Save Your Food, Save A Bear

Bear resistant food canisters are 2.7-pound containers that can be used to store five or more days of backpacker food when meals are carefully planned. Canisters have an inset lid that bears are unable to open. When used correctly, bears learn that—although they smell like food—the canisters are not worth investigating.

Bear canisters are available for \$5 per trip at the Valley Wilderness Center, the Wawona Information Station at Hill's Studio, Big Oak Flat Information Station, Tuolumne Meadows Wilderness Center, and the Hetch Hetchy Entrance Station. Canisters can be rented and retuned at any of these locations.

Report Bear Sightings!

To report bear sightings, improper food storage, trash problems, and other bear-related problems, leave a message for the Bear Management Team at 209/372-0322. Your call can be made anonymously.

For more information regarding bears and proper food storage, visit the park's website (www.nps.gov/yose/bears).

Mountain Lions



Mountain lions are a normal and important part of the park ecosystem. They are attracted to areas with healthy deer and raccoon populations, which include many areas of the park. Although lion attacks on humans are extremely rare, they are possible, just as is injury from any wild animal.

For your safety:

Do not leave pets or pet food outside and unattended. Pets can attract mountain lions.

Avoid hiking alone. Watch children closely and never let them run ahead or lag behind on the trail. Teach children what to do if they see a lion.

What should you do if you meet a mountain lion?

Never approach one, especially if it is with kittens. Most lions will avoid confrontation. Always give them a way to escape.

Don't run. Stay calm. Hold your ground, or back away slowly. Face the lion and stand upright. Do all you can to appear larger. Raise your arms. If you have small children with you, pick them up.

If the lion behaves aggressively, wave your arms, shout, and throw objects at it. The goal is to convince it that you may be dangerous. If attacked, fight back!

Mountain Lions are magnificent creatures and native to

together to present a more intimidating figure, but do not surround the bear.

How to Store Food

"Food" includes any item with a scent, regardless of packaging. This may include items that you do not consider food, such as canned goods, bottles, drinks, soap, cosmetics, toiletries, trash, ice chests (even when empty), and unwashed items used for preparing or eating meals.

LOCATION	FOOD STORAGE	WHY?	
Your Vehicle	You may store food in your car (with windows closed) only during daylight hours. Do not store food in your car after dark: use a food locker. Remember to clear your car of food wrappers, baby wipes, and crumbs in baby seats.	Bears can smell food, even if it's sealed in the trunk or glove compartment, and they recognize boxes and bags as potential food sources. They can easily and quickly break into all kinds of vehicles!	
Your Campsite or Tent Cabin	You must store all your food in food lockers—not in your tent or tent cabin. A food locker is available at each campsite and tent cabin. Food may be stored out of sight in hard-sided RVs with windows closed.	Bears may enter campsites when people are present, and some will even check food lockers to see if they're secured. Keep food lockers closed and latched at all times, even when you are in your campsite or tent cabin.	
Picnic Areas & on the Trails	Do not leave food unattended. Always keep food within arm's reach. Don't turn your back to your food.	Bears may investigate picnic areas or backpacks for food even when people are present, so be alert.	
Backpacking in the Wilderness	Bear resistant food containers are required throughout the Yosemite Wilderness. Hanging food is prohibited in Yosemite.	In Yosemite and the southern Sierra, bear canisters are the only effective and proven method of preventing bears from getting human food.	

Yosemite. Generally, they are calm, quiet, and elusive. Sightings are rare, so if you spot one, consider yourself privileged!



Note: Improper food storage may result in impoundment of your food or vehicle, a fine of up to \$5,000, and/or revocation of camping permit. Following these regulations and precautions decreases the chance of personal injury or property damage. However, bear damage and confrontations are still possible, even when all the regulations and guidelines are followed.

Protecting Your Park

Special Protection for Special Places

The Water Ways

Not long ago, many areas along the Merced River showed signs of human trampling. Now, because of the careful actions of park staff and visitors, many of these areas have been restored to more natural conditions. The plants, birds, insects, and animals that depend on living in or near the water have been able to return to these once barren areas. You can help continue this progress by entering and exiting the river at designated launch and removal points. Packing out what you pack in will also help keep the river free from trash and prevent animals from swallowing harmful plastic or aluminum.

Please observe the following safety tips to protect Yosemite's river and lakeshore habitats and to safely enjoy water activities throughout the park.

Swimming

Choose swimming areas carefully and swim only during low water conditions.

- Always supervise children closely.
- Avoid areas of whitewater, where streams flow over rocky obstructions.
- Never swim or wade upstream from the brink of a waterfall, even if the water appears shallow and calm. Each year, unsuspecting visitors are swept over waterfalls to their deaths when swimming in these areas.
- Swimming is not permitted in the Hetch Hetchy reservoir, May Lake or Emerald Pool.

River Crossings

In summer, rivers and creeks swollen by runoff from snowmelt are dangerous.

- Stay away from river and creek banks during high water conditions and avoid rock hopping. Stream-polished rocks along the water's edge are slippery when wet or dry.
- If you choose to cross a stream without a bridge, avoid places where the water is either swift or over your knees. Use a stick or pole for balance and try to cross where there is a gravel bottom. Crossing on a natural bridge of rocks or logs can be surprisingly

slippery. Consider where you will land if you fall. Never cross above rapids or falls. To prevent being pulled under by the weight or your pack, unbuckle the waist strap so you can shed it if you fall in. Do not tie yourself into safety ropes—they can drown you.

Rafting

Conditions permitting, rafting on the Merced River in Yosemite Valley (Stoneman Bridge to Sentinel Beach) and the South Fork of the Merced River in Wawona is open from 10 am to 6 pm daily to any type of non-motorized vessel or other flotation device.

- The entire length of the Merced River in Yosemite Valley is closed to all flotation devices whenever the river gauge at Sentinel Bridge reads 6.5 feet or higher.
- You must wear or have a U.S. Coast Guard-approved personal flotation device immediately available.
- Fallen trees and other natural debris in the river create important habitat for fish and other wildlife.
 Be alert—they can also create hazards for rafters.
- Fishing

- Trout season opens on the last Saturday in April and continues through November 15 (except Frog Creek near Lake Eleanor, which opens June 15).
- Special fishing regulations apply on the Merced River in Yosemite Valley from Happy Isles downstream to the Foresta Bridge in El Portal. Within these reaches of the river, it is catchand-release only for rainbow trout. Brown trout limits are five fish per day. Only artificial lures or flies with barbless hooks may be used.
- The use of live or dead minnows, bait fish or amphibians, non-preserved fish eggs or roe is prohibited.

Water Quality

To protect yourself from disease, treat any surface water before drinking.

- Treatment methods include boiling for five minutes, use of a Giardia-rated water filter, or iodine-based purifier.
- To prevent the spread of Giardia and other water-borne disease organisms, use restroom facilities where available, and always wash hands afterwards with soap and water. In natural areas where facilities are not available, wash, camp, and bury human waste

Our Guardians...

Visitors to Yosemite National Park are the park's most important guardians. With nearly 3.5 million people watching over its special plants, animals, historic, and archeological sites, imagine how well-protected these park resources could be!

During your visit to Yosemite be aware that there are people who either unknowingly or intentionally harm park resources. Please contact a park official if you see any of the following illegal acts:

- Feeding or approaching wildlife
- Collecting plants
- Hunting animals
- Collecting reptiles and butterflies
- Picking up archeological items such as arrowheads
- Using metal detectors to locate and collect historic objects
- Driving vehicles into meadows
- Camping outside of designated campgrounds
- Possession of weapons

If you see activities that could harm people or park resources, jot down any descriptions or a vehicle license plate number and call the park dispatch office at 209/379-1992.

FOR MORE INFORMATION

To find out more about Yosemite National Park regulations visit www.nps.gov/yose/plan yourvisit/yoursafety.htm and find a copy of the *Superintendent's Compendium*. This document is a compilation of designations, closures, permit requirements, and other restrictions made by the superintendent, in addition to what is contained in Title 36 of the *Code of Federal Regulations* (Chapter 1, Parts 1 through 7 and 34), and other applicable federal statutes and regulations.

Fishing in Yosemite is regulated under state law. A valid California sport-fishing license is required for those persons age 16 years and older. When fishing, the license must be plainly visible by attaching it to an outer layer of clothing above the waistline.

(6 inches deep) at least 100 feet away from any water source or trail.

Pets

Some visitors choose to bring pets along on their vacations. Kennels (open only in summer) are located at the Yosemite Valley Stable, should you need a place to board your dog (call (209/372-8348). Keep in mind, in Yosemite, pet owners have a few rules to follow:

- Pets are only allowed in developed areas and on roads and paved bike paths. They are not allowed on other trails, in wilderness areas, or where signs are posted indicating as such.
- Pets must be on a leash (6 feet or less) or otherwise physically restrained.
- For the courtesy of others, human companions are responsible for cleaning up and depositing pet feces in trash receptacles. This protects pets and wildlife from disease.
- Pets are not allowed in any lodging facilities or other buildings within the park and are not allowed in some campgrounds.
- Pets may not be tied to an object and left unattended.

Bicycling

Each season, plants are crushed from bicycle travel in meadows, campgrounds, and picnic areas. Please respect park resources and keep bicycles on paved roads and paved bicycle trails. They are not allowed to travel off-trail, on unpaved trails or in wilderness areas. Mountain biking opportunities are available in designated areas outside of Yosemite.

semite Fall NPS Photo

Upper Yosemite Fall. NPS Photo

Yosemite Guide July - September 2008

Protecting Yourself

Experience Yosemite —Safely



Keep yourself safe while exploring your park.

There are many ways to experience the wildness of Yosemite. While the forces of nature can create unexpected hazardous conditions, with a little common sense and some pre-planning, you can minimize the risks associated with many activities.

Traffic Safety

Roads leading to the park are two-lane, narrow, and winding. When traveling on park roads you can protect yourself, other visitors, and park wildlife by observing the following simple rules: Please obey posted speed limits. Yosemite's roads are used by both visitors and park wildlife. Use turnouts to pull completely out of the road, to take photos, consult the park map, or simply enjoy the park's scenery and wildlife.

Pack Water

Avoid dehydration or heat exhaustion; carry and drink plenty of water.

Effects of Altitude

Altitude sickness may develop in otherwise healthy and fit people who are exposed to rapid increases in altitude. It can develop at altitudes as low as 8,000 feet (Yosemite Valley's elevation is 4,000 feet). The risk of occurrence increases with age and with diseases of the heart and lungs. Symptoms include headache, nausea, insomnia, irritability, shortness of breath, general malaise and fatigue. The best way to avoid it is to slowly acclimatize yourself to higher elevations, over the span of two to three days by gradually gaining elevation until you reach 10,000 feet (Tioga Pass). Avoid alcohol, sugar and high-fat meals. Should altitude sickness develop, descend to a lower elevation. The Yosemite Medical Clinic in Yosemite Valley is experienced in diagnosing and treating this sickness.

Tell someone where you are going and when you are due back. Carry a signal mirror and whistle. Solo activities require increased precautions.

- Carry and know how to use a map and compass.
- Avoid scrambling in steep terrain or off-trail. If new to climbing, take a class to learn important safety techniques before venturing out alone.
- · Check weather forecasts prior to your trip. Sudden, extreme changes in weather can occur even in summer.
- Avoid dehydration or heat exhaustion; carry and drink plenty of water, and bring high-energy food.
- Be prepared to set up emergency shelter even when out just for the day.
- Know how to use your gear and carry basic repair materials.
- Avoid the combination of wetness, wind, and cold. Know symptoms and

motor vehicles are never allowed on Yosemite's wilderness trails.

Wilderness Permits

Free wilderness permits are required for all overnight trips into the Yosemite Wilderness. A limited number of overnight users are permitted to enter the wilderness for each day on each trail. Sixty percent of each daily trailhead quota is available by reservation, and 40% of trailhead quotas are available on a first-come, first-served basis the day of or one day in advance of departure. Trailhead quotas for popular trails often fill, but there is always space available at trailheads elsewhere in the park. No permit is required for day hiking. Permits are issued at wilderness centers located in Yosemite Valley, Tuolumne Meadows, Big Oak Flat, Wawona, and the Hetch Hetchy Entrance Station. For general hiking information or for information on

making a wilderness permit reservation,



Fire Safety

Each year campfires, cigarettes, and human carelessness cause unwanted fires in Yosemite. You can help prevent these fires by following a few fire safety tips.

Campfires

- Build small campfires in established campfire rings.
- Never leave a campfire unattended.
- Extinguish campfires by stirring with water a half hour before leaving the site. Carefully feel charred material to make certain the fire is cold and out.

Cigarettes

- Never throw lighted cigarettes on the ground or out of a car window.
- Crush cigarettes butts dead and out before discarding them in an ashtray or trash can.
- Do not smoke while walking on trails. Stop, smoke, and properly discard the cigarette butt before resuming your walk.

Charcoal Briquettes

• Never burn charcoal briquettes in a tent or vehicle. The carbon monoxide produced by burning charcoal is deadly in a confined

Hiking, Backpacking, **Rock Climbing and Scrambling**

• Be honest about your abilities and plan activities with the least experienced member of your group in mind. treatments for hypothermia. Carry fire starting materials and food.

Protect Yosemite's Wilderness

- Pack out all trash and toilet paper/ sanitary products.
- Use gas stoves rather than wood fires.
- Camp in an existing campsite at least 100 feet from water and trail. You must be four trail miles from any populated area and one mile from any road before camping.
- To minimize trampling of vegetation, bring a container to carry water to your camp from lakes or streams.
- Maximum group size is 15 people for trail travel and eight people for offtrail travel.
- Yosemite is a wildlife preserve. Pets, weapons, bicycles, strollers, and

visit any park wilderness center.

Backpackers who plan to visit during from May through September are encouraged to make a permit reservation. Reservations are taken from 24 weeks to two days in advance of the start of your trip. There is a \$5 per person reservation fee. To make a permit reservation, check the park's website for trailhead availability, plan an itinerary, and then call 209/372-0740.

More Information

www.nps.gov/yose/planyourvisit/ backpacking.htm

Leave No Trace www.lnt.org Friends of Yosemite Search and Rescue www.friendofyosar.org

space.

- After use, dunk burning briquettes in water until cold. Carefully check them to make sure the fire is out.
- Never throw burning or warm briquettes into trashcans or dumpsters.

Camping Stoves and Lanterns

- Refuel stoves or lanterns only when they are cold and in a well-ventilated area.
- Never use gas-fueled lanterns and stoves in tents, vehicles, or other confined spaces. These devices produce carbon monoxide gas which can be deadly.

Top Left: Wilderness Exploration. Photo by Bob Roney Top Right: Granite Walls. NPS Photo

Become a Junior Ranger

Featured Programs for Children and Families

Kids Corner

Yosemite offers a variety of walks, presentations, and storytimes in the park.

Join a National Park Ranger for a Junior Ranger Hike or Campfire program. These hands-on programs explore Yosemite's natural world.

Spend an evening lying in a meadow looking up at a brilliant sky at the Starry Skies over Yosemite program. This program is offered for a fee in Wawona and Yosemite Valley.

Wee Wild Ones is a 45-minute program packed with stories, games, and fun surprises specifically for pre-schoolers. LeConte Memorial Lodge offers family programs and walks geared for kids. Children's Storytime includes a 30-minute tale for children 7 and under. Children's Theatre offers a fun way for kids to connect through live performances. Here are just a few examples of the possibilities.

Visit the Nature Center at Happy Isles. See wildlife exhibits and a display of Yosemite at night or play in the children's corner. Open daily from late spring to September. Take the shuttle to stop #16.

Go into the Field! Join the Yosemite Institute on their fun and challenging residential field science program, a five-day introduction to Yosemite's outdoor classroom. Other custom programs for all ages are available. Contact the Yosemite Institute (for more information, see page 23).

Junior Rangers Wanted!

Complete the activities below, present the completed page to a park ranger, and earn a Junior Ranger badge.

For an expanded program of fun activities and to earn an official certificate and Junior Ranger patch (ages 7-13) or Little Cub button (ages 3-6), visit a park visitor center bookstore and pick up a self-guided booklet published by the Yosemite Association.



¡PRESENTANDO una guia nueva en espanol para Guardaparques Jòvenes! Por favor visiten un centro de visitantes

del parque para recoger su ejemplar. Una secunda gua en español que se llaman "Guias Oseznos" para niños vienen pronto.

1. Attend a guided park program (schedule pages 14-19) or visit with an Indian Cultural Demonstrator at the Yosemite Museum. Get the autograph of the program leader or demonstrator.

Name: _____Date: _____

2. Describe something new that you learned from the person above.

3. Collect a full bag of garbage and dispose of it properly in a bear proof dumpster

4. Find a special place in Yosemite. It could be a trail, forest, dome, or someplace else.

What do you hear?: _____

What do you smell? : _____

What can you feel?: _____

Draw this place:

Discover Yosemite Books. Learn about the park with Two Bear Cubs, an American Indian legend about El Capitan or The World of Small, which comes with a magnifying glass. To order these and other titles, call the Yosemite Association at 209/379-2648 or visit www.YosemiteStore.com.

> Take this page with you, visit a ranger at a visitor center, take your Jr. Ranger oath, and get your badge!

Yosemite Junior Rangers

<image>

Yosemite Ranger Shelton Johnson leads a guided walk. Photo by Ray Santos.

What is the best way to spend your family vacation in Yosemite?

Whether you want to have an adventure, to get acquainted with nature, or become part of a timeless tradition, many families rediscover Yosemite through the Junior Ranger program. Fun-filled experiences await those ready to explore.

Rediscovering Yosemite: The Junior Rangers As a boy growing up in inner-city Detroit, I recall summers in a world of asphalt and steel, a world seemingly far removed from the national park idea, but I always had this longing for mountains. You see, prior to living in Detroit, my family lived in Germany. I still remember a family trip to the Alps, can still feel the coldness, the mist, and the mountains. *Parks* initiative, echoes in Junior Ranger programs across the nation, and, more importantly, rings true in the minds of many parents.

Feature Article

meadow; and to hear the ancient music of water falling; yes, school is in session, and the lesson is that freedom, liberty, independence, interdependence, and empowerment are only words until they're felt in your heart.

So, should you put your kids on a Junior Ranger Program? Only if you want them to have an adventure, make new friends, and rediscover Yosemite. Only if you want to see them excited, a tension in their bodies like horses coiled behind a gate, ready to leap into air. Freedom will do that to you. The laughter of children learning and playing in Yosemite is the clear sound of memories being made, and the future of Yosemite being made secure, and isn't that reason enough for joy?

JUNIOR RANGER PROGRAM GOALS:

- 1. To engage children in learning about history and nature by participating in activities that enhance their national park experience.
- 2. To extend the program's reach to underserved audiences so that all parks can establish Junior Ranger programs.
- To develop and promote respect of, and appreciation for, our national treasures.
- JUNIOR RANGER FACTS: 1. 1960—Year the Junior Ranger program is thought to have begun.
- 2. 385,639—Junior Rangers sworn in during 2006.



by Ranger Shelton Johnson

For many school children, both here and abroad, summer means freedom, and freedom is more than a word that opens up the world. It conjures up a sense of liberty, independence, and empowerment.

Sadly, it's easy for adults to forget that wild tension of being in class in the last minute of the last hour on the last day of school—a bold urgency like horses bunched up behind the gates to the Kentucky Derby waiting to uncoil into air.

Kids know that summer is freedom, a time to have adventures with friends and family. It's really about being free to do as one desires, to move in a new direction, to explore. Wildness has a way of grabbing hold of you and never letting go. Now, I work as a park ranger in the business of facilitating memories that last a lifetime. The park's Junior Ranger Program is just one tool that helps build lasting connections for children and shape new park stewards.

A national movement to reconnect children to nature is gaining momentum. You can hear it clearly in Richard Louv's, *Last Child in the Woods*. It resonates in a new *Kids in* Here in Yosemite, families are now discovering the new Junior Ranger Center at the Happy Isles Nature Center and Junior Ranger handbooks, available in English and Spanish, with new activities for specific park areas and topics. More rangers are guiding Junior Ranger programs daily; including hikes, talks, and campfires!

Why? Because kids want to explore and every national park visit should be an adventure—an immersion into a new experience. In Yosemite, the classroom walls are granite cliffs rising into clouds; the floor is meadow, forest, or river; and the ceiling is the sky. To see the tracks of glaciers shining in rock; to feel the bark of the largest living things on earth; to breathe deep the atmosphere of a

Young Visitors and Snow Plant. Photo by Bob Roney

Entrance Fees

Reservations are NOT required to enter Yosemite National Park.

Vehicle \$20 Valid for 7 days

Individual \$10 In a bus, on foot, bicycle, motorcycle, or horse. Valid for 7 days.

Yosemite Pass \$40 Valid for one year in Yosemite.

Interagency Annual Pass \$80 Valid for one year at all federal recreation sites.

Interagency Senior Pass \$10 (Lifetime) For U.S. citizens or permanent residents 62 and over.

Interagency Access Pass Free (Lifetime) For permanently disabled U.S. citizens or permanent residents.

INFORMATION OUTSIDE THE PARK

West Highway 120 Yosemite Chamber of Commerce 800/449-9120 or 209/962-0429

Tuolumne County Visitors Bureau 800/446-1333 www.thegreatunfenced.com

Highway 41 Yosemite Sierra Visitors Bureau 559/683-4636 www.yosemitethisyear.com

Highway 132/49 Coulterville Visitor Center 209/878-3074

Highway 140/49

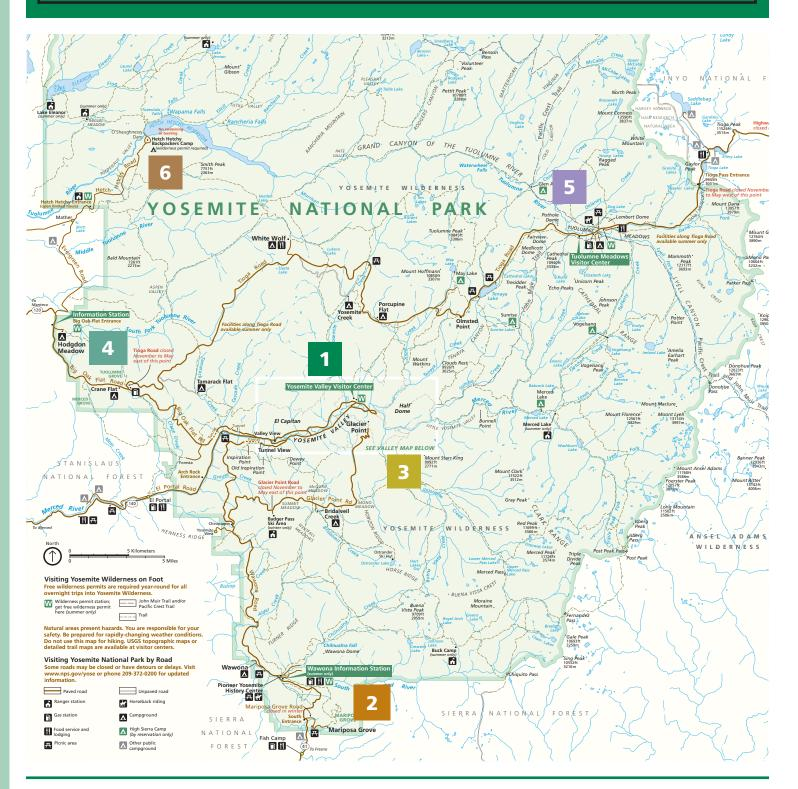
Yosemite Mariposa Tourism Bureau (also info for Fish Camp, Wawona, Yosemite West, and Buck Meadows) 866/425-3366 or 209/966-7081 www.homeofyosemite.com

Highway 120 East

Lee Vining Chamber of Commerce and Mono Lake **Visitor Center** 760/647-6629 www.leevining.com

Planning Your Trip

What do you want your experience to be?



Yosemite Valley

Yosemite Valley is world famous 1 for its impressive waterfalls, cliffs, and unusual rock formations. It is open year round and may be reached via Highway 41 from Fresno, Highway 140 from Merced, Highway 120 west from Manteca, and in late spring through late fall via the Tioga Road (Highway 120 East) from Lee Vining.

Glacier Point

Glacier Point, an overlook with a commanding view of Yosemite Valley, Half Dome, and the Sierra Nevada, is located 30 miles (a one-hour drive) from Yosemite Valley. From Yosemite Valley, take the Wawona Road (Highway 41), then turn left onto Glacier Point Road. Glacier Point Road is open from late May or early June through sometime in November. Mid-December through March, the road is plowed only as far as Badger Pass Ski Area.

Tuolumne Meadows and Tioga Road

The Tioga Road offers a 39-mile scenic drive past forests, meadows, lakes, and granite domes. It is generally open from late May or early June through sometime in November. The road's elevation ranges from 6,200 to just under 10,000 feet. Along this corridor lies Tuolumne Meadows. Here, the Tuolumne Wild and Scenic River meanders peacefully amidst wildflowers, domes, and views of high mountain peaks.

California Welcome Center, Merced 800/446-5353 or 209/384-2791 www.yosemite-gateway.org

Yosemite is open **YEAR-ROUND 24 HOURS** a day

Wawona and Mariposa Grove

The Mariposa Grove of Giant 2 Sequoias is located 36 miles (1¹/₄ hours) south of Yosemite Valley via the Wawona Road (Highway 41), two miles from the park's South Entrance station. The road to the Mariposa Grove is closed from sometime in December to April. The nearby Pioneer Yosemite History Center in Wawona is a collection of historic buildings associated with people and events that shaped the national park idea in Yosemite.

Crane Flat

Crane Flat is a pleasant forest and meadow area located 16 miles from Yosemite Valley at the junction of Big Oak Flat and Tioga Roads. To see giant sequoias, park at the Tuolumne Grove parking area located on the Tioga Road, and walk one steep mile down to the Tuolumne Grove of Giant Sequoias. Or, park at Merced Grove trailhead and walk 2 steep miles down to this small grove.

Hetch Hetchy

Hetch Hetchy Reservoir, a source of drinking water and hydroelectric power for the City of San Francisco, is also home to spectacular scenery and the starting point for many wilderness trails. Hetch Hetchy Reservoir is located 40 miles from Yosemite Valley via Highway 120 and Evergreen and Hetch Hetchy Roads. The Hetch Hetchy Road is open 7 am to 9 pm.


Your Visit to Yosemite National Park

Your experience in Yosemite depends on the time you have available and your interests. Many fine maps and books are sold in visitor centers and park stores to help plan your visit. Publications, such as the *Guidebook to Yosemite*, published by Yosemite Association, are available at visitor center bookstores or by mail.

(Yosemite Association Bookstore, P.O. Box 230, El Portal, CA 95318, 209/379-2648, fax 209/379-2486, or www.yosemitestore.com.)

If you have... 1 Day

Park your car in Yosemite Village and ride the free shuttle bus around Yosemite Valley to popular destinations. Be sure to stop at the Valley Visitor Center and Yosemite Museum to learn more about Yosemite's story and view the park's award-winning, 23-minute




film *Spirit of Yosemite*. Attend a special event, ranger program, or guided tour (see pages 12-19). The popular Valley Floor

Tour is a two-hour open-air tram tour that takes you past many of the Valley's unique features.

A great way to see any area of the park is to meander along a trail, bike path, or meadow boardwalk. Pick up self-guiding trail brochure, A Changing Yosemite, in front of the Valley Visitor Center and follow the trail posts around Cook's Meadow. The short walk to the base of Lower Yosemite Fall is well worth it, especially during the spring season, when the waterfall thunders down the Valley wall. See page 21 for some other trail options, including other self-guiding trails. Before leaving the park, visit giant sequoias in the Mariposa, Tuolumne, or Merced Groves.

2 Days

Consider the suggestions for one day, but perhaps choose two areas of the



a hike to Sentinel Dome or Taft Point. Choose a longer hike to venture more deeply into the Yosemite Wilderness. You might enjoy the features of Yosemite while pedaling a bike, floating on a leisurely raft trip, or riding on horseback. Travel back in time on a horsedrawn stage ride or during a blacksmith demonstration in Wawona. Hike or take a tram tour through the Mariposa Grove of Giant Sequoias.

Travel the Tioga Road, where spectacular scenery, vast meadows, and mountain lakes await you. Choose places to stop, picnic, hike, and spend more time based on what appeals most to you. Stop at Olmsted Point for incredible views of Half Dome, Clouds Rest, and Tenaya Canyon. Climb a dome near Tuolumne Meadows.

Nightly programs are available (see pages 12-19). Night sky programs, evening talks, campfires, and theater performances are just a few options that may be available on the nights you are here.

3 Days

For a three-day trip, you could visit all areas or spend your time becoming intimate with one. If your goal is to

cover as much of the park as possible, don't miss Yosemite Valley, Glacier Point, the Tioga Road, Tuolumne Meadows, and a giant sequoia grove. You might take advantage of an

art class at Yosem-



ite Art and Education Center or participate in a Yosemite Association Outdoor Adventures. To improve outdoor skills, Yosemite Mountaineering School offers programs, guide services, and classes.

or if you are... Returning

Visit a new area of the park—or focus your visit in just one favorite location. For unique scenery as well as access to the northern Yosemite Wilderness, perhaps travel to Hetch Hetchy. No matter where you are exploring, attend a program or event to learn something new. To increase your involvement, take part in a volunteer clean-up or resource protection project. Attend a park open house to learn about future projects and how to help shape Yosemite's future (see page 22). Explore the potential for becoming a Yosemite Association volunteer to spend a month living and volunteering in Yosemite.

Get More Info...

BY PHONE & WEB

Recorded General Park Information including: Road & Weather Conditions, Trip Planning Information, etc. 209/372-0200

Western U.S. National Parks 415/556-0560

ON THE WEB

Yosemite National Park www.nps.gov/yose

The Ansel Adams Gallery www.anseladams.com

Camping Reservations www.nps.gov/yose/planyourvisit/ camping.htm

DNC Parks & Resorts at Yosemite www.yosemitepark.com

Regional Information www.yosemite.com

Yosemite Area Regional Transportation System (YARTS) www.yarts.com

Yosemite Association www.yosemite.org

Yosemite Fund www.yosemitefund.org

Yosemite Institute www.yni.org/yi

RESERVATIONS

Campground Reservations (callers from U.S. and Canada) 877/444-6777 TTY (toll-free) 877/833-6777

Campground Reservations (International callers only) 518/885-3639

Lodging Reservations 801/559-5000 www.yosemitepark.com

VISITOR CENTERS

Excellent resources for park information, wilderness permits, and park-related publications and handouts.

Yosemite Valley Visitor Center Open daily all year.

Additional Information

Religious Services

YOSEMITE COMMUNITY CHURCH (Nondenominational Christian) Wedding information at www.yosemitevalleychapel.org

WORSHIP SERVICE/YOSEMITE VALLEY CHAPEL Sunday 9:15 am, 11 am and 6:30 pm Thursday 7 pm

Tuesday Bible Studies Call 209/372-4831 for information

A CHRISTIAN MINISTRIES IN THE NATIONAL PARKS

Campground Worship Services, Sunday, 9 am Lower Pines (Yosemite Valley) Wawona and Tuolumne Meadows

ROMAN CATHOLIC

Yosemite Valley Visitor Center Theater Saturday Mass 7:30 pm Sunday Mass 10 am

CHURCH OF CHRIST (NONDENOMINATIONAL)

El Portal Chapel/Worship Service Sunday 11 am Foresta Road, at top of Chapel Lane

CROSSWAY TRIBE OF JESUS (CHRISTIAN PROTESTANT) Worship Gathering Wednesday 7:30 pm Yosemite Valley Chapel

THE CHURCH OF JESUS CHRIST OF LATTER DAY SAINTS

Sacrament Meeting at Yosemite Valley Chapel Sunday 1 pm

SEVENTH-DAY ADVENTIST

Yosemite Valley at Lower River Amphitheater, across bridge from Housekeeping Camp or travel approx. ¹/₃ mile north of Stoneman Bridge and turn left at gate. Saturday Service

Music 9:45 am/Sabbath School 10 am/Worship Service 11 am/Potluck Picnic 12:30 pm Coordinators: Ray & Edie DeFehr 209/586-4325

Service Organizations ALCOHOLICS ANONYMOUS

7:30 pm Sunday, Tuesday, and Thursday DNC General Office Building (Employee Training Center) Yosemite Village

AL-ANON

No Al-Anon meetings are currently taking place. However, if you need to speak with someone, feel free to call Shari B. at 209/372-4812.

LIONS CLUB

Meets the first and third Thursdays of each month at noon, The Ahwahnee. Call 209/372-4475.

ROTARY INTERNATIONAL

Meets Thursdays for lunch at noon in The Ahwahnee Mural Room. Visiting Rotarian families and guests welcome. For meeting reservations or information, call 209/372-8459.

Current hours: 9 am to 7 pm

Big Oak Flat Information Station

Closed in winter; generally open spring through fall. Current hours: 8 am to 4:30 pm (Friday and Saturday to 5 pm)

Wawona

Information Station


at HIII's Studio (next to Wawona Hotel) Closed in winter; generally open spring through fall. Current hours: 8:30 am to 5 pm (Friday and Saturday until 6 pm)

Tuolumne Meadows Visitor Center


Closed in winter and spring; generally open June through September. Current hours: 9 am to 6 pm

Yosemite Valley

Where to Go & What to Do







Experience Yosemite Valley

A great variety of programs, services, and events are available in Yosemite Valley. The following four pages describe these offerings and hours of operation to help you guide your adventure.

Valley Visitor Center and Bookstore

Open 9 am to 7 pm and located in Yosemite Village just west of the main post office (shuttle stops #5 and #9), the visitor center offers information, maps, and books.

Explore the new exhibit hall and learn how Yosemite's spectacular landscape was formed, how people have interacted with it through the centuries, how wildlife adapts and survives, and how your national park continues to evolve.

FILM: SPIRIT OF YOSEMITE

This inspiring visitor-orientation film provides a stunning overview of Yosemite's splendor. It is shown every 30 minutes, Monday through Saturday between 9:30 am and 6:30 pm, and Sunday noon to 6:30 pm in the Valley Visitor Center Theater.

MUSEUM GALLERY

Open 10 am to noon and 1 pm to 4 pm. **GRANITE FRONTIERS: A CENTURY OF YOSEMITE CLIMBING**

Through October 27

The Yosemite Museum hosts an exhibit on the park's climbing history, featuring artifacts, movies, and stories covering the development of rock climbing. The exhibit is sponsored by The Yosemite Fund and was produced by the Yosemite Climbing Association.

The Indian Village of Ahwahnee

Located behind the Yosemite Museum and open daily, the village offers a selfguiding trail brochure and exhibits on Ahwahneechee life.



Valley Wilderness Center

Open 7:30 am to 5 pm and located in Yosemite Village next to The Ansel Adams Gallery, the center offers wilderness permits, bear canisters, maps, and guidebooks. Information on pre-trip planning, minimum-impact camping, and Yosemite Wilderness is also available.

Yosemite Theatre-LIVE

Join us for Yosemite Theatre! Shows presented live in the Valley Visitor Center Theater. Hear tales of John Muir, Buffalo Soldier Elizy Boman, or see renowned climber Ron Kauk, as filmed by Sterling Johnson. Tickets cost \$8 adults and \$4 children 12 and under, and are sold in advance at any tour desk, or at the door (if available). See page 15 for dates and times.

leaves and feathers, in watercolor. Otwell, working primarily in acrylic, employs brush and palette knife to create vivid landscapes.

Visitor Parking Information Station

Located in the main visitor parking area, and open 10 am to 4 pm, the station offers information about Yosemite.

LeConte Memorial Lodge

Open Wednesday through Sunday, 10 am to 4 pm, and located at shuttle stop #12. LeConte Memorial Lodge, Yosemite's first public visitor center, is operated by the Sierra Club and features a children's corner, library, and a variety of environmental education and evening programs. For more information, call 209/372-4542.

Yosemite Museum

Located in Yosemite Village next to the Valley Visitor Center.

INDIAN CULTURAL EXHIBIT

Open 9 am to 5 pm. The exhibit interprets the cultural history of Yosemite's native Miwok and Paiute people from 1850 to the present. Demonstrations of traditional skills are presented. No food or drink permitted.

YOSEMITE MUSEUM STORE

Open 9 am to 5 pm, the store offers traditional American Indian arts and crafts, and books on related subjects.

Indian Village. NPS Photo

Yosemite Cemetery

This historic cemetery is located just west of the Yosemite Museum, across the street. People buried here include American Indians and others who played an important role in the development of what is now Yosemite National Park. Guide to the Yosemite *Cemetery* is available at the Valley Visitor Center.

The Ansel Adams Gallery

Located in Yosemite Village next to the Valley Visitor Center and open daily from 9 am to 6 pm, the gallery offers the work of Ansel Adams, contemporary photographers, and other fine artists. Handcrafts, books, gifts, digital services, and photography supplies are available. The Gallery also offers camera walks, photography workshops, and classes. Scheduled activities are listed on the front porch. For more information, call 209/372-4413, or visit www.anseladams.com.

GALLERY EXHIBIT

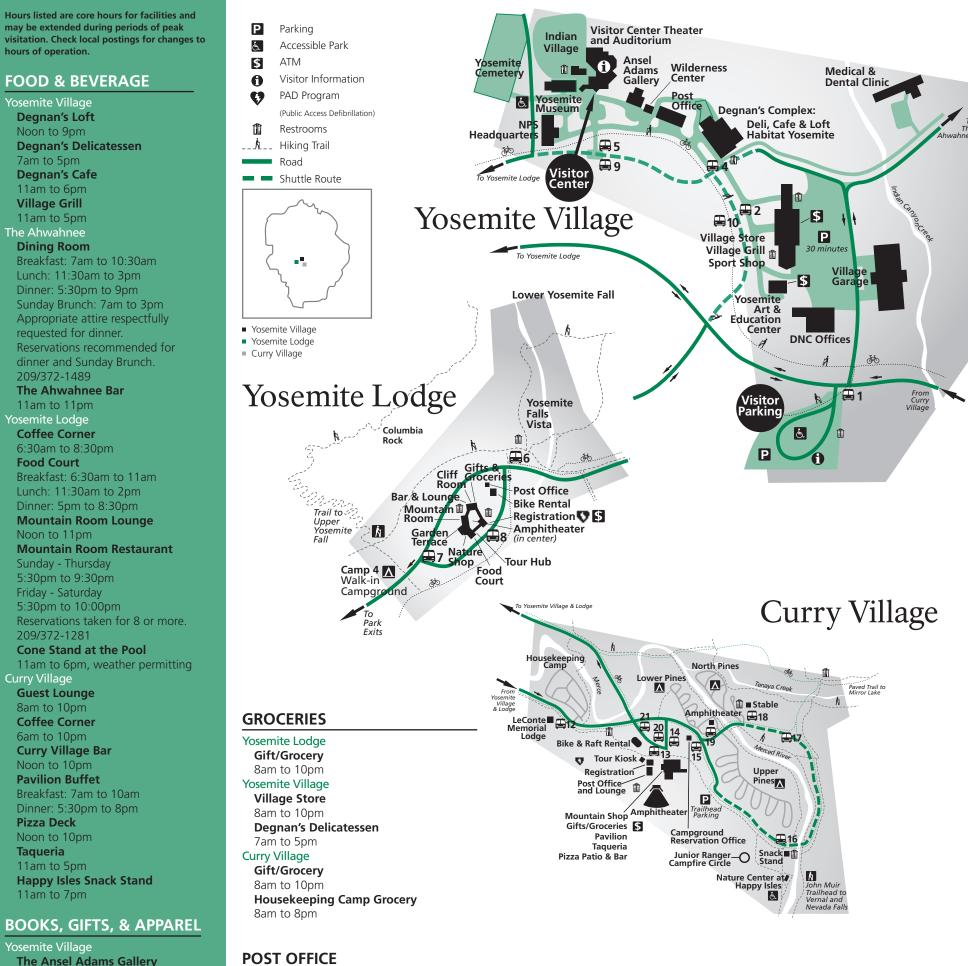
SALLY OWENS & PENNY OTWELL: INTERPLAY: YOSEMITE PAINTING

Owens is best known for her detailed portrayals of natural objects, such as

Nature Center at Happy Isles

Open 9:30 am to 5 pm. Designed for nature-exploring families, this center offers natural history exhibits, interactive displays, field guides, and maps. Daily Junior Ranger programs are held at 9:30 am, 1:30 pm and 7:30 pm. Nearby are short trails through forest, river, and fen. The center is a short walk from shuttle stop #16.

Above Left: Ranger Stroll. Photo by Bob Roney Above Middle: Half Dome. NPS Photo Above Right: Upper Yosemite Fall. Photo by Victoria Mates



The Ansel Adams Gallery 9am to 6pm Yosemite Art & Education Center 9am to 4:30pm closed for lunch Yosemite Bookstore Inside Yosemite Visitor Center 9am to 7pm Yosemite Museum Store

GENERAL SERVICES

Yosemite Medical Clinic Emergency care: 24 hours daily Drop-in and urgent care: 8am to 7pm Appointments: 8am to 5pm Monday to Friday Located on Ahwahnee Drive in Yosemite Valley, the clinic provides routine and emergency medical care, 24-hour paramedic/ambulance services, limited pharmacy, lab, x-ray, physical therapy, and Mountain Crisis Services for victims of domestic violence. 209/372-4637

Internet Access

Internet access is available to park visitors at three locations: Yosemite Lodge, Degnan's Café, and the Mariposa County Library (Girls Club), south of the Yosemite Cemetery. Access at the library is free, requires a sign-up and is available during limited hours Monday through Thursday (check at library for details). At Yosemite Lodge, kiosks and wireless access are available 24 hours for a fee. At Degnan's Café, kiosks are available 7 am to 5 pm for a fee.

9am to 5pm Valley Wilderness Center 7:30am to 5pm Village Store 8am to 10pm **Habitat Yosemite** 9am to 5pm **Sport Shop** 9am to 6pm Ahwahnee The Ahwahnee Gift Shop 8am to 10pm The Ahwahnee Sweet Shop 7am to 10pm Yosemite Lodge **Gift/Grocery** 8am to 10pm **Nature Shop** 10am to 8pm Curry Village **Mountain Shop** 8am to 8pm **Curry Village Gift/Grocery** 8am to 10pm Nature Center at Happy Isles Bookstore 9:30am to 5pm

El Portal Post Office

Yosemite Village

Main Office

Yosemite Lodge

Post Office

Monday-Friday: 8:30am to 5pm closed for lunch from 12:30 to 1:30

Monday-Friday: 12:30pm to 2:45pm

Monday-Friday: 8:30am to 5pm

Saturday: 10am to noon

GAS STATION & AUTO SERVICE

Gas outside Yosemite Valley El Portal

9am to noon, 1pm to 5pm Diesel available. Pay at the pump 24 hours with credit or debit card

Yosemite Village

Village Garage

NO GAS AVAILABLE IN YOSEMITE VALLEY 8am to 5pm Towing 24 hours. Propane available until 4pm. 209/372-8320

SHOWERS & LAUNDRY

Curry Village Curry Village Showers open 24 hours Housekeeping Camp Showers open 7am to 10pm Laundromat open 8am to 10pm

Dental Services

Adjacent to Yosemite Medical Clinic. For hours, call 209/372-4200. If no answer, call 209/372-4637

Babysitting

Limited babysitting is available for registered guests at Yosemite Lodge and The Ahwahnee. Call front desk or concierge in advance for more information.

Kennel

8am to 4:30pm

Located at the stable in Yosemite Valley. Dogs must be gentle, over 10 pounds; proof of shots and license are required. 209/372-8348

YOSEMITE MOUNTAINEERING SCHOOL AND GUIDE SERVICE

Yosemite Mountaineering School and Guide Service offers lessons and guided climbing at all levels, overnight backpacking, and guided day hikes to spectacular areas of Yosemite.

Curry Village

209/372-8344 8:30am to noon, 1pm to 5pm Tuolumne Meadows

209/372-8435 9am to 6pm

SCHEDULED EVENTS IN YOSEMITE VALLEY

July 23 – September 2, 2008



A DNC Interpreter engages young park visitors during a Wee Wild Ones program. Photo courtesy of DNC Parks & Resorts at Yosemite.

Outdoor Adventures

For more details and information on Yosemite Association's field seminars, pick up a catalog at any park visitor center, call 209/379-2321, or visit www.yosemite.org.

July 24-27 Family Camping Jamboree 2	Aug. 7-10 Half Dome the Easy Way		
July 25-27 Introduction to Sierra Natural History	Aug. 7-10 Tuolumne Meadows en Plein Air		
July 27-31 Women's Backpack	Aug. 16 Half Dome in a Day 2		
July 28-Aug. 1 Alpine Botany Basecamp Backpack	Aug. 16-23 Advanced Backpack to the North Park		
Aug.1-3 Stars over the High Country	Aug. 21-24 Tuolumne Elite Summits		
Aug. 1-3 Writing Your Children's Book	Aug. 30 Into the Gaylor Basin		
Aug. 1-3 Photographing High Country Habitats	Aug. 30 Birding Tuolumne Meadows		
Aug. 2-5 Mt. Conness-Young Lakes Backpack	Aug. 31 Cloud's Rest Dayhike		
Aug. 3 Yosemite's First People	Sep. 1 Tenaya Peak Climb		

Adventure Hikes

Join the Yosemite Mountaineering School for extended hikes to popular Valley destinations like Vernal and Nevada Falls. See program dates and times to the right. Call 209/372-8344.

Wednesday Night Art in the Village

Explore Yosemite through the eyes of an artist at the Yosemite Art and Education Center and The Ansel Adams Gallery. Every Wednesday evening from 5 pm to 6:30 pm, come join us for refreshments and celebrate and enjoy art in Yosemite.

Habitat Protectors of Yosemite

Fridays, 9 am to 1 pm, Yosemite Valley Visitor Center

Join NPS restoration efforts. Get your hands dirty and help preserve one of America's natural wonders. Volunteers will work on restoration projects and learn about efforts to help restore the Valley. Wear long pants and closed-toe boots. Long sleeves, water, snacks, and sunblock are recommended. Groups larger than ten are required to pre-register. To learn more, please contact Laura Elze at 209/379-3286 or Laura_Elze@nps.gov.

Free Art Classes

The Yosemite Art & Education Center offers free classes Monday through Saturday from 10 am to 2 pm. Children under 12 must be accompanied by an adult. Be prepared for a short walk and bring something to sit on. Bring your own supplies, or buy them at the center, located near the Village Store. Please register in advance.

July 21 – 26 Thor Ericson "Dramatic Watercolors" July 28 – Aug. 2 Linda Mitchell "Watercolors" Aug. 4 – 9 Frank Poulsen "Drawing with Colors" Aug. 11 – 16 David Deyell "Fun with Watercolor"

Aug. 18 – 23 Travis Wheeler "Drawing in Pastel"
Aug. 25 – 30 Pam Pederson "Travel Sketching"
Sept. 1 – 6 Osamu Saito "Watercolors"

	8:00am 9:30am	Coffee with a Ranger ½ hr. Lower Pines Campground Amphitheater. Bring a mug (NPS) JUNIOR RANGER WALK - TREES 2 hrs. Nature Center at Happy Isles, near shuttle stop #16 (NPS)
Sunday	10:00am	Discovery Hike- Vernal Falls Bridge 3½ hrs. Curry Village Mountaineering School. Tickets/info at any tour desk (YMS) \$ Ranger Stroll - Merced Meanders 1 ½ hrs. Shuttle stop #11 (NPS)
	11:00am	Mobile Command Bus (August 3 and 10 only) 3 hrs. Outside of the Visitor Center. Learn about hiking and water safety from Yosemite's Search and Rescue team (NPS)
	8:00am	Coffee with a Ranger ½ hr. Lower Pines Campground Amphitheater. Bring a mug (NPS)
	9:00am 9:30am	Bike to Hike Tour 2½ hrs. Curry Village bike stand. Tickets/info at any tour desk (YMS) \$ JUNIOR RANGER WALK – SMALL WONDERS
Monday	10:00am	2 hrs. Nature Center at Happy Isles, near shuttle stop #16 (NPS) Ranger Stroll – Yosemite's First People 1 ½ hrs. Front of Yosemite Museum (NPS)
Σ		WEE WILD ONES 45 min. Stories & activities for kids 6 & under. Curry Village Amphitheater (DNC)
		Art Class 4 hrs. Yosemite Art and Education Center. See details at left (YA)
	8:00am 9:00 am	Coffee with a Ranger ½ hr. Lower Pines Campground Amphitheater. Bring a mug (NPS) Photography Walk
>	9:30am	2 hrs. Limited space. Reservations required. Sign up and meet at The Ansel Adams Gallery (Conditions permitting) (AAG) JUNIOR RANGER WALK – GEOLOGY
Tuesday	5.500	2 hrs. Nature Center at Happy Isles, near shuttle stop #16 (NPS) Adventure Hike- Vernal/Nevada Falls
F	10:00am	6 hrs. Curry Village Mountaineering School. Tickets/info at any tour desk (YMS) \$ Ranger Stroll – Trees 1 ½ hrs. Ahwahnee, shuttle stop #3 (NPS)
		Art Class 4 hrs. Yosemite Art and Education Center. See details at left (YA)
	8:00am	Coffee with a Ranger ½ hr. Lower Pines Campground Amphitheater. Bring a mug (NPS)
	9:00am	Bike to Hike Tour 2½ hrs. Curry Village bike stand Tickets/info at any tour desk (YMS) \$ Ranger Hike - Vernal Fall
Wednesday	9:30am	3 hrs. One-way strenuous hike, 1 ½ miles, shuttle stop #16 (NPS) JUNIOR RANGER WALK – WATER
Wedr	10:00am	2 hrs. Nature Center at Happy Isles, near shuttle stop #16 (NPS) Ranger Stroll – Geology 1 ½ hrs. Front of Valley Visitor Center (NPS)
		Art Class 4 hrs. Yosemite Art and Education Center. See details at left (YA)
	8:00am 9:00 am	Coffee with a Ranger ½ hr. Lower Pines Campground Amphitheater. Bring a mug (NPS)
		2 hrs. Limited space. Reservations required. Meet at The Ansel Adams Gallery. (Conditions permitting) (AAG)
Thursday	9:30am	JUNIOR RANGER WALK – WILDLIFE 2 hrs. Nature Center at Happy Isles. near shuttle stop #16 (NPS) Discovery Hike- Vernal Fall Bridge
Thur	10:00am	3 ¹ / ₂ hrs. Curry Village Mountaineering School. Tickets/info at any tour desk (YMS) \$ Eight Women Who Changed Yosemite (except July 24) 1 ¹ / ₂ hrs. Front of Valley Visitor Center (NPS)
		Art Class 4 hrs. Yosemite Art and Education Center. See details at left (YA)
		WEE WILD ONES 45 min. Stories & activities for kids 6 & under. Curry Village Amphitheater (DNC)
	8:00am	Coffee with a Ranger (except August 8) ¹ / ₂ hr. Lower Pines Campground Amphitheater. Bring a mug (NPS)
	9:00am 9:30am	Habitat Restoration Volunteer Program 4 hrs. Valley Visitor Center. See details at left (NPS) JUNIOR RANGER WALK – AHWAHNEECHEE (except August 8)
		2 hrs. Nature Center at Happy Isles, near shuttle stop #16 (NPS) Adventure Hike – Secrets of the Valley 6 hrs. Ahwahnee Tickets/info at any tour desk (YMS) \$
Friday	10:00am	Ranger Stroll – Wild About Wildlife (except August 8) 1 ½ hrs. Front of Valley Visitor Center (NPS)
	10:30am	Art Class 4 hrs. Yosemite Art and Education Center. See details at left (YA) LeConte Memorial Lodge
		KIDS STORYTELLING: JOIN THE STORY OF LITTLE TYCOONEY & THE BIG YOSEMITE RACE (July 25 only) 1hr. Shuttle Stop #12 (SC)
	8:00am	Coffee with a Ranger 1/2 hr. Lower Pines Campground Amphitheater. Bring a mug (NPS)
	9:00am	Bike to Hike Tour 2½ hrs. Curry Village bike stand Tickets/info at any tour desk (YMS) \$ Photography Walk
	9:30am	2 hrs. Limited space. Reservations required. Sign up and meet at The Ansel Adams Gallery (Conditions permitting) (AAG) JUNIOR RANGER WALK – BEARS
rday	10:00am	2 hrs. Nature Center at Happy Isles, near shuttle stop #16 (NPS) Ranger Stroll – Ahwahneechee Stories and Games 1 ½ hrs. Front of Yosemite Museum (NPS)
Saturday		Art Class 4 hrs. Yosemite Art and Education Center. See details at left (YA) WEE WILD ONES
	10:30 am	45 min. Stories & activities for kids 6 & under. Curry Village Amphitheater (DNC) LeConte Memorial Lodge August 9: ADVENTURE WRITING FOR KIDS & FAMILIES IN YNP
		1hr. Shuttle Stop #12 (SC)

MORNING

Yosemite Renaissance Benefit Auction

Art lovers can join an auction of Yosemite art online (www.yosemiterenaissance.org) or live at the Ansel Adams Gallery on Wednesday and Thursday, August 27 and 28. A reception and final live auction take place at the gallery at 6 p.m. on Thursday Aug. 28.

Programs printed in **COLOR** are especially for **CHILDREN AND THEIR FAMILIES**

- NPS National Park Service
- DNC DNC Parks & Resorts at Yosemite, Inc.
- AAG The Ansel Adams Gallery
- AAC American Alpine Club
- SC Sierra Club
- YA Yosemite Association
- YMS Yosemite Mountaineering School
- YF Yosemite Fund
- **\$** Programs offered for a fee



bg

Indicates facilities accessible to visitors in wheelchairs. Short, steep inclines may be encountered.

A sign language interpreter may be available for deaf and hard-ofhearing visitors. Contact 209/372-4726 (TTY) or 209/ 372-0296 to request an interpreter. Advance notice of 2 days is requested.



Assistive Listening Devices are available upon advanced request. Inquire at a visitor center.

Yosemite Guide July – September 2008

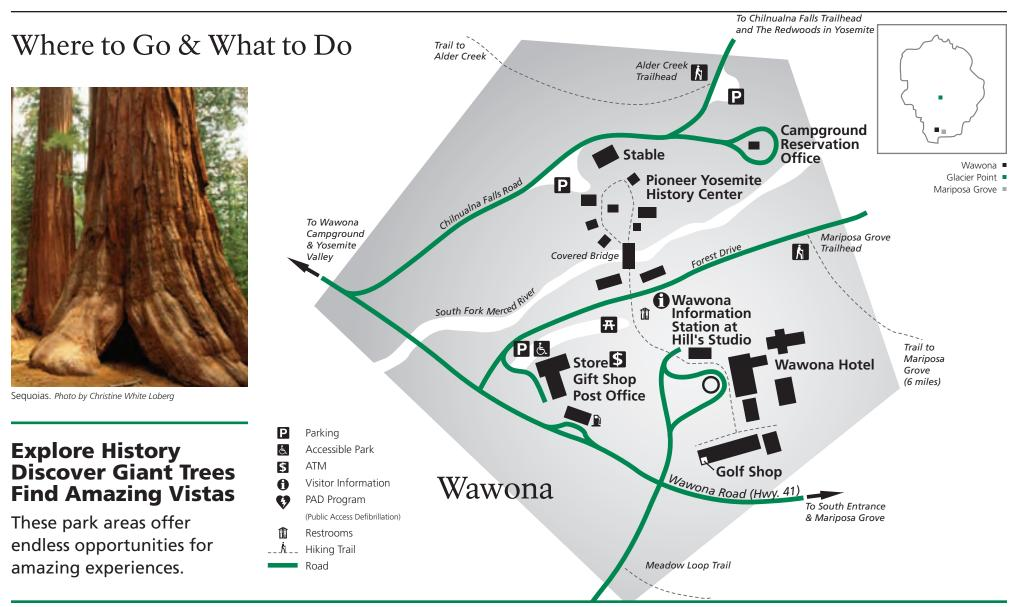
AFTERNOON AND EARLY EVENING

EVENING

		AFTERNOON AND EARLY EVENING		EVENING
Sunday	1:00pm 1:30pm	In the Footsteps of Ansel Adams/Seeing in Black & White 4 hrs. Limited space. Reservations required. Sign up/meet at The Ansel Adams Gallery (AAG) \$ JUNIOR RANGER WALK 1 hr. Nature Center at Happy Isles. near shuttle stop #16 (NPS)	7:00pm 7:30pm 8:00pm	LECONTE MEMORIAL LODGE – OPEN HOUSE (August 3 only) 2 hrs. Shuttle Stop #12 (SC) JUNIOR RANGER CAMPFIRE 1 hr. Sign up in advance at the Nature Center at Happy Isles, near shuttle stop #16 (NPS) Yosemite Theatre - LIVE: "Return to Balance," (High-definition rock climbing film) 1 % hrs. Visitor Center Theater Tickets at any Tour Deck or door \$ (DNC)
	2:00pm	Cliffs and Climbers Hike 2½ hrs. Curry Village Mountaineering School Tickets/info at any tour desk (YMS) \$ Curry Village History Walk 1 ¼ hrs., Meet at Curry Village Amphitheater (DNC) KIDS CRAFTS 1 hr. For kids aged 9-12. Yosemite Art & Education Center (YA)		 1 ½ hrs. Visitor Center Theater. Tickets at any Tour Desk or door \$ (DNC) LeConte Memorial Lodge July 27: Along the Continental Divide: Five Month Hike August 10, 17 & 24: Search & Rescue in Yosemite 1hr. Shuttle Stop #12 (SC)
	3:00pm	Ranger Stroll - Bears 1 ½ hrs. Lower Pines Campground Amphitheater (NPS)	8:30pm	Ranger Evening Program 1 hr. Lower Pines Campground Amphitheater (NPS) 🗟 Evening Program
	6:00pm 6:45pm	Twilight Stroll 1 hr. (Except August 3) Meets on The Ahwahnee back lawn (DNC) WEE WILD ONES 45 min. Stories & activities for kids 6 & under. Curry Village Amphitheater (DNC)		1 hr. Yosemite Lodge Amphitheater, check local postings for topic (DNC) Evening Program 1 hr. Curry Village Amphitheater, check local postings for topic (DNC)
	1:30pm	JUNIOR RANGER WALK	7:30pm	JUNIOR RANGER CAMPFIRE
۷	2:00pm	1 hr. Nature Center at Happy Isles. near shuttle stop #16 (NPS) Discovery Hike- Sentinel Dome & Taft Point 4 hrs. Curry Village Mountaineering School. Tickets/info at any tour desk (YMS) \$	8:00pm	1 hr. Sign up in advance at the Nature Center at Happy Isles, near shuttle stop #16 (NPS) Yosemite Theater LIVE: Yosemite Through the Eyes of a Buffalo Soldier, 1904 (Except July 28 & August 4) 1 ½ hrs. Visitor Center Theater. Tickets at any Tour Desk or at door. \$ (DNC) Ranger Evening Program
Monday	3:00pm	Curry Village History Walk 1 ¼ hrs., Meet at Curry Village Amphitheater (DNC) Ranger Stroll - Bears	8:30pm	1 hr. Lower Pines Campground Amphitheater (NPS) 🗟 Evening Program
	6:45pm	1 ½ hrs. Lower Pines Campground Amphitheater (NPS) WEE WILD ONES 45 min. Stories & activities for kids 6 & under. Yosemite Lodge Amphitheater (DNC)	9:00pm	1 hr. Yosemite Lodge Amphitheater. Check local postings for topic (DNC) Evening Program 1 hr. Curry Village Amphitheater. Check local postings for topic (DNC) STARRY SKIES OVER YOSEMITE VALLEY (August 18th only) 60-90 minutes. Tickets/info at any tour desk \$ (DNC)
	12:00pm	Yosemite Forum: Evolutionary History, Distributional Patterns, and Conservation of the Sierra Nevada Alpine Insects	7:30pm	JUNIOR RANGER CAMPFIRE
	1:00pm	(August 12 only) 1 hr. Yosemite Valley Visitor Center Auditorium (NPS) 🗟 Using Your Digital Camera Class	8:00pm	1 hr. Sign up in advance at the Nature Center at Happy Isles, near shuttle stop #16 (NPS) Yosemite Theatre LIVE: John Muir is Back—and Boy, is he Ticked Off! 1 ½ hrs, Visitor Center Theater, Tickets/info at any tour desk or at door \$ (DNC)
Tuesday	1:30pm	4 hrs. Reservations required. Sign up/meet at Ansel Adams Gallery (AAG) \$ JUNIOR RANGER WALK	8:30pm	Ranger Evening Program 1 hr. Lower Pines Campground Amphitheater (NPS)
	2:00pm	1 hr. Nature Center at Happy Isles, near shuttle stop #16 (NPS) CHILDREN'S THEATRE—LIVE! RANGER NED'S BIG ADVENTURE! 1 hr. Curry Village Amphitheater (DNC)		Evening Program 1 hr. Yosemite Lodge Amphitheater. Check local postings for topic (DNC) Evening Program
	3:00pm 6:00pm 6:45pm	Ranger Stroll - Bears 1 ½ hrs. Lower Pines Campground Amphitheater (NPS) Twilight Stroll 1 hr. Meets on The Ahwahnee back lawn (DNC) WEE WILD ONES 45 min. Stories & activities for kids 6 & under. Curry Village Amphitheater (DNC)	9:00pm	Evening Program 1 hr. Curry Village Amphitheater. Check local postings for topic (DNC) STARRY SKIES OVER YOSEMITE VALLEY—PEAK OF THE PERSEID METEOR SHOWER! (August 12th only) 60-90 minutes. Tickets/info at any tour desk \$ (DNC)
	1:00pm	NPS Open House (July 30 and August 27 only) 4 hrs. Come and learn about park improvement efforts. Valley Visitor Center Auditorium (NPS)	7:30pm	JUNIOR RANGER CAMPFIRE 1 hr. Sign up in advance at the Nature Center at Happy Isles. near shuttle stop #16 (NPS)
	1:30pm	JUNIOR RANGER WALK 1 hr. Nature Center at Happy Isles, near shuttle stop #16 (NPS)	8:00pm	Yosemite Theatre LIVE: Conversations with a Tramp 1 ½ hrs. Visitor Center Theater. Tickets/info at any tour desk or at door \$ (DNC)
sday	2:00pm	Discovery Hike - Vernal Fall Bridge 3 ½ hrs. Curry Village Mountaineering School. Tickets/info at any tour desk (YMS) \$ Curry Village History Walk	8:30pm	Ranger Evening Program 1 hr. Lower Pines Campground Amphitheater (NPS) 🗟 Evening Program
Wednesday	3:00pm 5:00pm	1 ¼ hr., Meet at Curry Village Amphitheater (DNC) Ranger Stroll - Bears 1 ½ hrs. Lower Pines Campground Amphitheater (NPS) Wednesday Night Art in the Village (through August 27) 1 ½ hrs. Yosemite Art		1 hr. Yosemite Lodge Amphitheater. Check local postings for topic (DNC/YF) Evening Program 1 hr. Curry Village Amphitheater. Check local postings for topic (DNC)
	5:30pm 6:00pm 6:45pm	& Education Center & The Ansel Adams Gallery. Details at left (YA/AAG) Mirror Lake Twilight Stroll (July 30 & Aug. 20 only.) 2 hrs. Shuttle stop # 17 (YF) FAMILY STROLL 1 hr, Housekeeping Camp. Meet at front desk (DNC) WEE WILD ONES 45 min. Stories & activities for kids 6 & under. Curry Village Amphitheater (DNC)	9:00pm	STARRY SKIES OVER YOSEMITE VALLEY (Except August 27th) 60-90 minutes. Tickets/info at any tour desk \$ (DNC)
	1:00pm	Using Your Digital Camera Class 4 hrs. Reservations required. Sign up/meet at The Ansel Adams Gallery (AAG) \$	7:30pm	JUNIOR RANGER CAMPFIRE 1 hr. Sign up in advance at the Nature Center at Happy Isles, near shuttle stop #16 (NPS)
	1:30pm	Cliffs and Climbers Hike 2 ½ hrs. Curry Village Mountaineering School. Tickets/info at any tour desk (YMS)\$ JUNIOR RANGER WALK	8:00pm	Yosemite Theatre LIVE: John Muir is Back—and Boy, is he Ticked Off! 1 ½ hrs, Visitor Center Theater, Tickets/info at any tour desk or at door \$ (DNC) Time Travelers, Shape Shifters, Innovators: YNP Natural History (August 14 only)
Thursday	2:00pm	1 hr. Nature Center at Happy Isles, near shuttle stop #16 (NPS) CHILDREN'S THEATRE—LIVE: RANGER NED'S BIG ADVENTURE! 1 hr. Curry Village Amphitheater (DNC)	8:30pm	1 hr. LeConte Memorial Lodge. Shuttle Stop #12 (SC) Ranger Evening Program 1 hr. Lower Pines Campground Amphitheater (NPS)
Thui	3:00pm 4:30 pm	Ranger Stroll - Bears 1 ½ hrs. Lower Pines Campground Amphitheater (NPS) Climate Change: An Inconvenient Truth Discussion (July 31 only) 1 hr. LeConte Memorial Lodge. Shuttle Stop #12 (SC)	9:00pm	Evening Program 1 hr. Yosemite Lodge Amphitheater. Check local postings for topic (DNC) Evening Program 1 hr. Curry Village Amphitheater. check local postings for topic. (DNC) STARRY SKIES OVER YOSEMITE VALLEY
	6:00pm 6:45pm	FAMILY STROLL (Except July 24th) 1 hr. Housekeeping Camp. Meet at front desk (DNC) WEE WILD ONES (Except July 24) 45 min. Stories & activities for kids 6 & under.		(Except July 24) 60-90 minutes. Tickets/info at any tour desk. \$ (DNC)
	1:00pm	Yosemite Lodge Amphitheater (DNC) In the Footsteps of Ansel Adams/Seeing in Black & White	7:30pm	JUNIOR RANGER CAMPFIRE (except August 8)
	1:30pm	4 hrs. Limited space. Reservations required. Sign up/meet at The Ansel Adams Gallery (AAG) \$ JUNIOR RANGER WALK	8:00pm	1 hr. Sign up in advance at the Nature Center at Happy Isles, near shuttle stop #16 (NPS) Yosemite Theatre LIVE: "Return to Balance," (High-definition rock climbing film) 1 ½ hrs. Visitor Center Theater. Tickets at any tour desk or door. \$ (DNC)
	3:00pm	(except August 8) 1 hr. Nature Center at Happy Isles, near shuttle stop #16 (NPS) Ranger Stroll - Bears		LeConte Memorial Lodge July 25: KIDS STORYTELLING: THE STORY OF LITTLE TYCOONEY & THE BIG YOSEMITE RACE
	6:00pm	(except August 8) 1 ½ hrs. Lower Pines Campground Amphitheater (NPS) Twilight Stroll		August 1: American Indian Storytelling & Flute August 8: ADVENTURING WRITING FOR KIDS

Friday	6:00pm 6:45pm	Twilight Stroll 1 hr. Meets on The Ahwahnee back lawn (DNC) WEE WILD ONES 45 min. Stories & activities for kids 6 & under. Yosemite Lodge Amphtheater (DNC)	8:30pm 9:00pm	August 8: ADVENTURING WRITING FOR KIDS August 15: Geology of Yosemite August 22: Along the John Muir Trail August 29: Views of the Solar System 1hr. Shuttle Stop #12 (SC) Ranger Evening Program (except August 8) 1 hr. Lower Pines Campground Amphitheater (NPS) Film - Ansel Adams 1 hr. Yosemite Lodge Amphitheater. Check venue listings for any time changes. (AAG) Evening Program 1 hr. Curry Village Amphitheater, check local postings for topic. (DNC) STARRY SKIES OVER YOSEMITE VALLEY 60-90 minutes. Tickets/info at any tour desk. \$ (DNC)
Saturday	1:00pm 1:30pm 2:00pm 3:00pm 6:00pm	 Discovery Hike - Four Mile Trail to Union Point 3 ½ hrs. Yosemite Lodge Amphitheater. Tickets/info at any tour desk (YMS) \$ JUNIOR RANGER WALK 1 hr. Nature Center at Happy Isles, near shuttle stop #16 (NPS) Curry Village History Walk 1 ¼ hours, Meet at Curry Village Amphitheater (DNC) Ranger Stroll - Bears 1 ½ hrs. Lower Pines Campground Amphitheater (NPS) Fine Print Viewing 1 hr. Very limited space. Sign up in advance inside The Ansel Adams Gallery (AAG) CHILDREN'S THEATRE—LIVE: RANGER NED'S BIG ADVENTURE! 1 hr. Curry Village Amphitheater (DNC) Twilight Stroll 1 hr. Meets on The Ahwahnee back lawn (DNC) 	7:30pm 8:00pm 8:30pm 9:00pm	 JUNIOR RANGER CAMPFIRE 1 hr. Sign up in advance at the Nature Center at Happy Isles, near shuttle stop #16 (NPS) LeConte Memorial Lodge July 26: Search & Rescue in Yosemite August 2: Surviving 60-foot Fall at Kings Canyon NP August 9: Meltdown: Rise & Recent Fall of Sierra Glaciers August 16: Challenge of Global Warming: Preserving Nature August 23: ACROSS THE RANGE: HIKE SEQUOIA TO MT. WHITNEY August 30: John Muir and the Animal Kingdom 1hr. Shuttle Stop #12 (SC) Ranger Evening Program 1 hr. Lower Pines Campground Amphitheater (NPS) Rock Climbing Program 1 hr. Yosemite Lodge at the Falls Amphitheater. Check local postings for topic (AAC) Evening Program 1 hr. Curry Village Amphitheater. Check local postings for topic (DNC) STARRY SKIES OVER YOSEMITE VALLEY (Except August 2 and 16) 60-90 minutes. Tickets/info at any tour desk \$ (DNC)
	1		1	

Wawona, Mariposa Grove and Glacier Point



Wawona

Wawona Information Station at Hill's Studio

Open 8:30 am to 5 pm (Fridays and Saturdays to 6 pm), the station offers park information, wilderness permits, books, maps, and bear canister rentals. Located on the grounds of the Wawona Hotel, Hill's Studio was the gallery and art studio of famous 19th-century landscape painter, Thomas Hill. Walk from the hotel or park at the Wawona Store and follow the path up the hill. For more information call 209/375-9531.

Evening Programs

the inspiration for national parks across America and around the world. The center is always open, and interpretive signs and brochures are available.

Live Demonstrations

See Page 17 for dates and times.

EXPERIENCE HORSE-DRAWN TRAVEL

Travel into history by taking a 10-minute horse-drawn stage ride. Tickets may be purchased at the Stage Office in the Pioneer Yosemite History Center. \$3/ adults and \$2/child (ages 3-12).

BLACKSMITH SHOP Smell the burning coal, hear the ring of the hammer on the anvil, and watch a demonstration of the ancient art of blacksmithing.

access road to the grove may close intermittently due to limited parking. Trailers are prohibited on the Mariposa Grove Road. Private vehicles longer than 25 feet are not permitted on this road.

FREE MARIPOSA GROVE & WAWONA SHUTTLE

A shuttle stops at the Wawona Store, South Entrance, and Mariposa Grove. Visitors may park at the Wawona Store to board the bus. Shuttles operate beginning at 9 am, and the last shuttle leaves the grove at 6 pm, or after the last tour. Please use this free bus service to help reduce congestion and parking delays.

Walking through the Grove

Trails into the grove extend uphill from the trailhead at the far end of the parking area. Interpretive signs between the trailhead and the California Tree provide a self-guiding tour. Written translations are available at the trailhead in Spanish, German, French and Japanese.

Dogs or bikes are not permitted anywhere in the Grove.

Distance & Elevation GRIZZLY GIANT

Distance from trailhead: 0.8 mile / 1.3km Elevation Gain: 400ft / 122m

Join pianist/singer Tom Bopp in the Wawona Hotel lobby from 5:30 pm to 9:30 pm, Tuesday through Saturday, as he performs songs and stories from Yosemite's past. Check with Tom at the piano for dates and times.

Ranger Evening Programs

Join in a park tradition by joining a ranger for an hour of stories, legends, and fun. Topics vary each night. See page 17 for dates, times, and locations.

Pioneer Yosemite History Center

Go back to a time of horse-drawn wagons, a covered bridge, and log cabins. A visit to the Pioneer Yosemite History Center explores Yosemite's history and explains how Yosemite was

OLD-FASHIONED "WET-PLATE" PHOTOGRAPHY DEMONSTRATION See the equipment and chat with a photographer about this 150-year-old method.

Mariposa Grove

Located near Yosemite's South Entrance, the Mariposa Grove is the park's largest stand of giant sequoias, with about 500 trees. A few of these giants are visible in the parking area. Information about access for disabled people is available at the tram boarding area.

Getting to Mariposa Grove

Allow 1½ hours driving time to reach the grove from the Valley. Cars are prohibited beyond the grove parking lot. The

FREE SHUTTLE SERVICE BETWEEN WAWONA AND YOSEMITE VALLEY

Bus departs daily from the Wawona Hotel at 8:30 am and from the Wawona Store at 8:35 am. Return trip departs from Yosemite Lodge at 3:30pm.

BIG TREES TRAM TOUR

A one-hour tram tour of the grove is available 9 am to 5 pm. This audio tour is available in five languages and for the visually impaired. Call 209/375-1621 or stop at a tour desk for more information.

Mariposa Grove Museum

Open 10 am to 4 pm. Located in the Upper Mariposa Grove, the museum offers information, displays on giant sequoias, and a small bookstore.

GROVE MUSEUM

Distance from trailhead: 2.1 miles / 3.5km Elevation Gain: 800ft / 292m

FALLEN TUNNEL TREE

Distance from trailhead: 2.5 miles / 4.0km Elevation Gain: 1,000ft / 305m

WAWONA POINT

Distance from trailhead: 3.0 miles / 4.8km Elevation Gain: 1,200ft / 438m

> Programs printed in COLOR are especially for Children & their Families

Yosemite Guide July - September 2008



Sunday

Monday

Tuesday

Wednesday

Thursday

Geology Hut. Photo courtesy Yosemite Research Library

Glacier Point

Ranger Walks

Join a ranger for a walk to discover Yosemite's unique, tucked-away places. See a pioneer cabin near a beautiful meadow, explore the red fir forest, or hike to a seldom-seen waterfall.

Evening Programs

Meet a ranger to enjoy the lengthening shadows in Yosemite Valley and the alpenglow on the Sierra high country, or come for the sunset and stay for the moonrise. Stargazing programs are offered, as well.

Hours listed are core hours for facilities and may be extended during periods of peak visitation. Check local postings for changes to hours of operation.

FOOD & BEVERAGE

Hill's Studio

(Bookstore and Information) 8:30am to 5pm (Fridays and

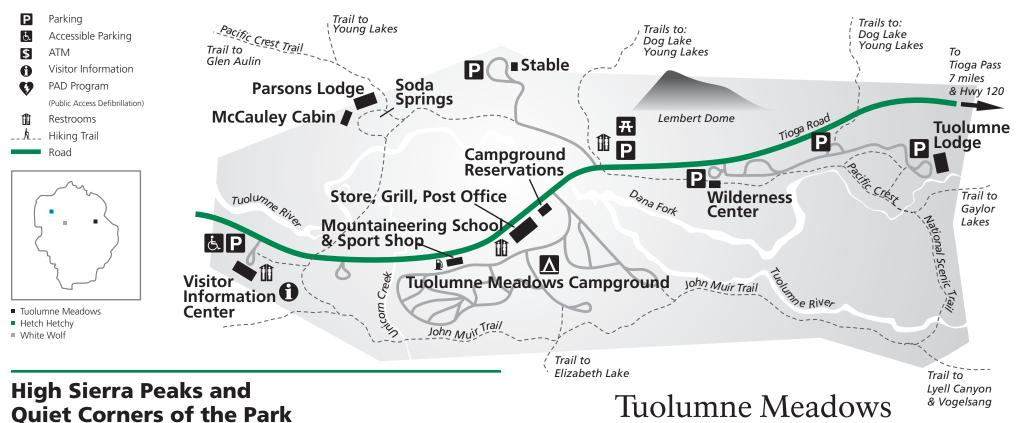
Wawona Hotel Dining Room Breakfast: 7:30am to 10am Lunch: 11:30am to 1:30pm Dinner: 5:30pm to 9pm Saturday BBQ: 5pm to 7pm Sunday Brunch: 10:30am to 1:30pm Reservations taken for 6 or more. 209/375-1425 **Glacier Point Snack Stand** 9am to 4pm GROCERIES Wawona Store & Pioneer Gift Shop 8am to 8pm **GIFTS & APPAREL** Golf Shop & Snack Stand 8:30am to 6pm Wawona Store & Pioneer Shop 8am to 8pm Wawona Information Station at

	WAWONA & MARIPOSA GROVE		GLACIER POINT
8:00am	Coffee with a Ranger 45 min. Bring a mug. Wawona Campground Amphitheater (NPS)	8:30am	Coffee with a Ranger 1 hr. Bridalveil Campground Camp Host Campsite. Bring a mug (NPS)
10:00am	1½ hrs. Lower Grove trailhead (NPS) JUNIOR RANGERS (except August 24 and 31) 2 hrs. Wawona Campground B Loop Amphitheater (NPS)	10:00am	Explore History – Discover McGurk's Historic Cabin With a Ranger 2 hrs. Meet at phone booth at Brid- alveil Campground (NPS)
10:00am	Habitat Walk 1 hr. Meet at Hill's Studio (NPS) n - 1:00pm / 2:00pm - 5:00pm Blacksmith Demonstration (except August 10) Pioneer Yosemite History Center (NPS) "Wet-Plate" Photography Demo (August 10 only) Pioneer Yosemite History Center (NPS)	2:00pm	Ranger Walk – Cliffs and Domes 2 hrs. Taft Point/Sentinel Dome parking area on Glacier Point Rd. (NPS)
10:00am	 Noon / 2:00pm - 4:00pm Horse-Drawn Stage Rides 10 min. each. Purchase tickets from Stage Office in the Pioneer Yosemite History Center (NPS) \$ 	Sunset	Sunset Ranger Talk 7:30 pm: July 27 and August 3 7:15 pm: August 10 and 17
1:00pm 2:00pm 6:00pm	A Glimpse of the Wawona Miwuk Indians (August 17 and 31 only) 1 hr. Pioneer Yosemite History Center (NPS) Nature Walk in the Mariposa Grove 1 ½ hrs. Lower Grove trailhead (NPS) Evening Stroll with a Ranger 1 hr. Wawona Hotel fountain (NPS)	After Dark	7:00 pm: August 24 and 31 ½ hr. Glacier Point railing, overlook- ing the Valley (NPS) 🗟 Campfire
7:30pm	Campfire Talk with a Ranger 1 hr. Wawona Campground Amphitheater (NPS)	Dark	8:00pm: July 27, August 3 and 10 7:30pm: August 17, 24, and 31
8:00am 9:00am	Coffee with a Ranger 45 min. Bring a mug. Wawona Campground Amphitheater (NPS) Meet With a Ranger Before Beginning Your Day On Wawona Hotel porch (NPS) JUNIOR RANGERS	2:00pm Sunset	Ranger Walk – Cliffs and Domes 2 hrs. Taft Point/Sentinel Dome parking area, Glacier Point Rd. (NPS) Sunset Ranger Talk 7:30 pm: July 28 and August 4
10:00am	2 hrs. Meet Wawona Hotel fountain (NPS) Nature Walk in the Mariposa Grove 1½ hrs. Lower Grove trailhead (NPS)		7:15 pm: August 11 and 18 7:00 pm: August 25 and September 1 ½ hr. Glacier Point railing (NPS) 🕃
7:30pm 9:00pm	Evening Stroll 1 hr. Meet at Hill's Studio (NPS) Campfire Talk with a Ranger 1 hr. Wawona Campground Amphitheater (NPS) STARRY SKIES OVER WAWONA 60-90 minutes. Tickets/info at any tour desk \$ (DNC)	After Dark	Ranger Walk – Night Prowl 8:30 pm: July 28, August 4, and 11 8:00 pm: Aug 18, 25, and Sept 1. 1hr. Bring flashlight. Bridalveil
			Campground Registration (NPS)
8:00am 10:00am	Coffee with a Ranger 45 min. Bring a mug. Wawona Campgr. Amphitheater (NPS) Meet With a Ranger Before Beginning Your Day On Wawona Hotel porch (NPS) History Walk 1 hr. Meet at Pioneer Yosemite History Center's Gray Barn (NPS) Nature Walk in the Mariposa Grove 1 ½ hrs. Lower Grove trailhead (NPS)	2:00pm	Ranger Walk – Cliffs and Domes 2 hrs. Taft Point/Sentinel Dome parking area on Glacier Point Road (NPS)
2:00pm 5:30pm 7:30pm	Nature Walk in the Mariposa Grove 1 ½ hrs. Lower Grove trailhead (NPS) Vintage Music of Yosemite 4 hrs. With pianist/singer Tom Bopp. Wawona Hotel (DNC) Evening Ranger Program 1 hr. Meeting room next door to the office of The Redwoods in Yosemite on Chilnualna Falls Rd. (NPS)	Sunset	Sunset Ranger Talk 7:30 pm: July 29 and August 5 7:15 pm: August 12 and 19 7:00 pm: August 26 and September 2 ½ hr. Glacier Point railing, overlook- ing the Valley (NPS)
8:00am	Coffee with a Ranger 45 min. Bring a mug. Wawona Campgr. Amphitheater (NPS) 🕃 Meet With a Ranger Before Beginning Your Day On Wawona Hotel porch (NPS)	2:00pm	Ranger Walk – Cliffs and Domes 2 hrs. Taft Point/Sentinel Dome
9:00am 10:00am 10:00am	JUNIOR RANGERS 2 hrs. Meet Wawona Hotel fountain (NPS) Nature Walk in the Mariposa Grove 11/2 hrs. Lower Grove trailhead (NPS) 1:00pm / 2:00pm - 5:00pm	Sunset	parking area on Glacier Point Road (NPS) Sunset Ranger Talk
10:00am	Blacksmith Demonstration (except August 6) Pioneer Yosemite History Center (NPS) "Wet-Plate" Photography Demo (August 6 only) Pioneer Yosemite History Center (NPS) - Noon / 2:00pm - 4:00pm		7:30 pm: July 23 and 30 7:15 pm: August 6 and 13 7:00 pm: August 20 and 27
2:00pm 5:30pm 7:30pm	Horse-Drawn Stage Rides 10 min. each. Stage Office, Pioneer Yose. Hist. Center (NPS) \$ Nature Walk in the Mariposa Grove 1½ hrs. Lower Grove trailhead (NPS) Vintage Music of Yosemite 4 hrs. Live music with Tom Bopp. Wawona Hotel (DNC) Campfire Talk with a Ranger (except July 30) 1 hr. Wawona Campgr. Amph. (NPS)		½ hr. Glacier Point railing, overlook- ing the Valley (NPS) 🛃
8:00am 10:00am	Coffee with a Ranger 45 min. Bring a mug. Wawona Campground Amphitheater (NPS) Meet With a Ranger Before Beginning Your Day On Wawona Hotel porch (NPS) Nature Walk in the Mariposa Grove 1½ hrs. Lower Grove trailhead (NPS)	10:00am	Ranger Walk to Westfall Meadow 2 hrs. Meet at phone booth at
	Bear Program 1 hr. Pioneer Yosemite History Center's Gray Barn (NPS) - 1:00pm / 2:00pm - 5:00pm	2:00pm	Bridalveil Campground (NPS) Ranger Walk – Cliffs and Domes 2 hrs. Taft Point/Sentinel Dome
10:00am	Blacksmith Demonstration (except August 7) Pioneer Yosemite History Center (NPS) "Wet-Plate" Photography Demo (August 7 only) Pioneer Yosemite History Center (NPS) - Noon / 2:00pm - 4:00pm	Sunset	parking area on Glacier Point Road (NPS) Sunset Ranger Talk
2:00pm 5:30pm 7:30pm	Horse-Drawn Stage Rides 10 min. each. Tickets:Pioneer Yosemite History Center (NPS) \$ Nature Walk in the Mariposa Grove 1 ½ hrs. Lower Grove trailhead (NPS) Vintage Music of Yosemite 4 hrs. With pianist/singer Tom Bopp. Wawona Hotel. (DNC) Evening Stroll 1 hr. Meet at Hill's Studio (NPS) (except August 28) Campfire Talk with a Ranger 1 hr. Wawona Campground Amphitheater (NPS) [S]		7:30 pm: July 24 and 31 7:15 pm: August 7 and 14 7:00 pm: August 21 and 28 ½ hr. Glacier Point railing (NPS)
8:00am	Coffee with a Ranger (except August 8) 45 min. Bring a mug. Wawona Campground Amphitheater (NPS) 🕃 Meet With a Ranger Before Beginning Your Day (except August 8)	8:30am	Coffee with a Ranger (except August 8) 1 hr. Bridalveil Campground Camp Host site. Bring a mug (NPS)
9:00am	Meet on Wawona Hotel porch (NPS) JUNIOR RANGERS (except August 8) 2 hrs. Meet at Wawona Campground B Loop Amphitheater (NPS)	10:00am	Explore History – McGurk's Historic Cabin (except August 8) 2 hrs. Meet at phone booth at
9:30am 10:00am	Wawona History Walk (except August 8) 11/2 hrs. Wawona Hotel fountain (NPS)	2:00pm	Bridalveil Campground (NPS) Ranger Walk – Cliffs and Domes (except Aug. 8) 2 hrs. Taft Pt./Sentinel

Friday	 River Walk (except Aug. 8) 1½ hrs. Meet at Chilnualna Falls parking (NPS) 10:00am - 1:00pm / 2:00pm - 5:00pm Blacksmith Demonstration (except August 8) Pioneer Yosemite History Center (NPS) "Wet-Plate" Photography Demo (Aug. 8 only) Pioneer Yosemite History Center (NPS) 10:00am - Noon / 2:00pm - 4:00pm Horse-Drawn Stage Rides (except August 8) 10 min. each. Purchase tickets from Stage Office in the Pioneer Yosemite History Center (NPS) \$ Nature Walk in the Mariposa Grove (except Aug. 8) 1½ hrs. Lower Grove trailhead (NPS) 5:30pm Vintage Music of Yosemite 4 hrs. Live with pianist Tom Bopp. Wawona Hotel. (DNC) 7:30pm Thr. Wawona Campground Amphitheater (NPS) 	Sunset 7:45pm 8:15pm	(except Aug. 8) 2 hrs. Taft Pt./Sentinel Dome parking, Glacier Point Rd. (NPS) Sunset Ranger Talk 7:30 pm: July 25 and August 1 7:15 pm: August 15 7:00 pm: August 22 and 29 ½ hr. Glacier Point railing (NPS) Full Moon Rising (August 15 only) ½ hr. Meet at Glacier Point railing (NPS) Stars Over Yosemite (except August 15) Glacier Pt. Amphitheater. Cancel if overcast (NPS)
	 8:00am Coffee with a Ranger 45 min. Bring a mug. Wawona Campground Amphitheater(NPS) Meet With a Ranger Before Beginning Your Day On Wawona Hotel porch (NPS) 8:30am 8:30am Wawona Nature Walk 2 hrs. The Redwoods in Yosemite meeting room on Chilnualna Falls Road (NPS) 9:00am JUNIOR RANGERS 2 hrs. Meet at Wawona Campground B Loop Amphitheater (NPS) 10:00am 10:00am - 1:00pm / 2:00pm 	8:30am 10:00am 2:00pm	Coffee with a Ranger 1 hr. Bridalveil Campground Camp Host Campsite. Bring a mug (NPS) JUNIOR RANGERS 2 hrs. Ages 7 -12 Meet at phone booth at Bridalveil Campground (NPS) Ranger Walk – Cliffs and Domes
Saturday	Blacksmith Demonstration (except August 9) Pioneer Yosemite History Center (NPS) ""Wet-Plate" Photography Demo (August 9 only) Pioneer Yosemite History Center (NPS) "10:00am - Noon / 2:00pm - 4:00pm Horse-Drawn Stage Rides 10 min. each. Purchase tickets from Stage Office in the Pioneer Yosemite History Center (NPS) \$ 1:00pm A Glimpse of the Wawona Miwuk Indians (August 16 and 30 only) 1 hr. Meet at George Anderson's cabin, Pioneer Yosemite History Center (NPS) \$ 2:00pm Nature Walk in the Mariposa Grove 1½ hrs. Lower Grove trailhead (NPS) \$ 5:30pm Vintage Music of Yosemite 4 hrs. Live with pianist/singer Tom Bopp. Wawona Hotel lounge (DNC)	Sunset 8:15pm	2 hrs. Taft Pt./Sentinel Dome parking area on Glacier Point Road (NPS) Sunset Ranger Talk 7:30 pm: July 26 and August 2 7:15 pm: August 9 and 16 7:00 pm: August 23 and 30 ½ hr. Glacier Point railing (NPS) 1hr. Bridalveil Campground, loop C (NPS) STARS OVER YOSEMITE (except Aug. 16) Glacier Point Amphitheater. Cancel if overcast (NPS)
		 10:00am - 1:00pm / 2:00pm - 5:00pm Blacksmith Demonstration (except August 8) Pioneer Yosemite History Center (NPS) "Wet-Plate" Photography Demo (Aug. 8 only) Pioneer Yosemite History Center (NPS) 10:00am - Noon / 2:00pm - 4:00pm Horse-Drawn Stage Rides (except August 8) 10 min. each. Purchase tickets from Stage Office in the Pioneer Yosemite History Center (NPS) \$ Nature Walk in the Mariposa Grove (except Aug. 8) 1½ hrs. Lower Grove trailhead (NPS) Vintage Music of Yosemite 4 hrs. Live with pianist Tom Bopp. Wawona Hotel. (DNC) 7:30pm Campfire Talk with a Ranger (except August 8) 1 hr. Wawona Campground Amphitheater (NPS) 8:00am Coffee with a Ranger 45 min. Bring a mug. Wawona Campground Amphitheater (NPS) 8:30am Coffee with a Ranger 45 min. Bring a mug. Wawona Campground Amphitheater (NPS) 9:00am JUNIOR RANGERS 2 hrs. Meet at Wawona Campground Amphitheater (NPS) 9:00am JUNIOR RANGERS 2 hrs. Meet at Wawona Campground B Loop Amphitheater (NPS) 10:00am 1:00pm / 2:00pm - 5:00pm Blacksmith Demonstration (except August 9) Pioneer Yosemite History Center (NPS) 10:00am - Noon / 2:00pm - 5:00pm Blacksmith Demonstration (except August 9 only) Pioneer Yosemite History Center (NPS) 10:00am - Noon / 2:00pm - 4:00pm Horse-Drawn Stage Rides 10 min. each. Purchase tickets from Stage Office in the Pioneer Yosemite History Center (NPS) \$ 10:00am - Noon / 2:00pm - 4:00pm Horse-Drawn Stage Rides 10 min. each. Purchase tickets from Stage Office in the Pioneer Yosemite History Center (NPS) \$ 10:00am - Noon / 2:00pm - 4:00pm Horse-Drawn Stage Rides 10 min. each. Purchase tickets from Stage Office in the Pioneer Yosemite History Center (NPS) \$ 100pm A Glimpse of the Wawona Miwuk Indians (August 16	I0:00am - 1:00pm / 2:00pm - 5:00pm Sunset Blacksmith Demonstration (except August 8) Pioneer Yosemite History Center (NPS)(\$ "Wet-Plate" Photography Demo (Aug. 8 only) Pioneer Yosemite History Center (NPS) \$ 10:00am - Noon / 2:00pm - 4:00pm Sunset Horse-Drawn Stage Rides (except August 8) 10 min. each. Purchase tickets from Stage Office in the Pioneer Yosemite History Center (NPS) \$ 2:00pm 7:45pm Nature Walk in the Mariposa Grove (except Aug. 8) 1½ hrs. Lower Grove trailhead (NPS) 5:30pm 7:45pm Yintage Music of Yosemite 4 hrs. Live with pianist Tom Bopp. Wawona Hotel. (DNC) 8:15pm 7:30pm Campfire Talk with a Ranger (except August 8) 1 hr. Wawona Campground Amphitheater (NPS)(\$ 8:30am 8:00am Coffee with a Ranger 45 min. Bring a mug. Wawona Campground Amphitheater (NPS) 8:30am 9:00am JUNIOR RANGERS 2 hrs. Meet at Wawona Campground B Loop Amphitheater (NPS) 8:30am 9:00am JUNIOR RANGERS 2 hrs. Meet at Wawona Campground B Loop Amphitheater (NPS) 10:00am 10:00am 10:00am - 1:00pm - 5:00pm 2:00pm Blacksmith Demonstration (except August 9) Pioneer Yosemite History Center (NPS)(\$ 2:00pm 10:00am - Noon / 2:00pm - 4:00pm Group - 4:00pm 2:00pm Blacksmith Demonstration (except August 9 only) Pioneer Yosemite History Center (NPS)(\$ Sunset 1:000am - Noon / 2:00pm - 4:00pm

Tuolumne Meadows, White Wolf, Crane Flat, and Hetch Hetchy

Where to Go & What to Do



These areas offer amazing vistas and opportunities for solitude. Hiking, backpacking, and ranger-led programs are popular activities.

Tuolumne Meadows

Tuolumne Meadows Visitor Center

Open 9 am to 6 pm. Park orientation, trail information, books, maps, and displays. Phone 209/372-0263.

Parsons Memorial Lodge, McCauley Cabin and Soda Springs

Two trails, both flat and ³/₄-mile long, lead to this historic area accessible only by walking. Parsons Memorial Lodge is open from 10 am to 4 pm through Sept. 20. Soda Springs are small, naturallycarbonated springs that attract birds and deer, especially at sunrise and sunset.

Free Olmsted Point/Tuolumne Meadows/Tioga Pass Shuttle Free shuttle service is available

Tuolumne Meadows Wilderness Center

Open 7:30 am to 5:00 pm. Located just south of Tioga Road, along the road to Tuolumne Meadow Lodge, at shuttle stop #3. The center offers trail information, wilderness permits, bear canister rental, maps, and guidebooks.

Just for Kids

Programs for children include Junior Rangers, a two-hour, ranger-led program for children (ages 7–12), and Campfire for Kids.

Ranger Walks

Join a ranger to explore new areas and learn about geology, birds, flowers, history, the Tuolumne River, and more. These walks range from one to eight

Big Oak Flat

Big Oak Flat Information Station

Open 8 am to 4:30 pm (Fridays and Saturdays until 5 pm), The station offers general park information, books, and maps. It also provides wilderness permits, bear canister rentals, and backpacking information.

Merced Grove

Yosemite's quietest stand of sequoias is the Merced Grove, a group of about 20 trees accessible only on foot. It's a four-mile round-trip hike (about three hours) into the grove from Big Oak Flat Road (Highway 120 West). Located 3¹/₂ miles north of Crane Flat and 4¹/₂ miles south of the Big Oak Flat Entrance, the trailhead is marked by a road sign and post labeled B-10.

PARSONS MEMORIAL LODGE SUMMER SERIES

These inspiring programs begin at 2 pm and last approximately one hour, unless noted. Allow 30 minutes to walk to Parsons Memorial Lodge from either Lembert Dome parking area or the Tuolumne Meadows Visitor Center. Admission is free.

- Saturday, July 26
- Bugs of the Underworld: The Natural History of Aquatic Insects Video and talk by Ralph and Lisa Cutter, naturalists and award-winning videographers
- Sunday, July 27 Reading the Land: A History of Geologic Research in Yosemite
- Slide presentation by Greg Stock, Park Geologist Saturday, August 2
- Saturday, August 2 Ocolation! Singers A performance of nature-inspired music by young singers led by Malcolm Dalglish. 7:30-10pm Practice and Process: Prints and Writings in the Mountain
- Slide presentation by artist Tom Killion and talk/ reading by writer/poet Gary Snyder Sunday, August 3
- Sunday, August 3 2-5pm Practice and Process: Prints and Writings in the Mountain
- Discussion of woodcut printing by artist Tom Killion and talk/reading by writer/poet Gary Snyder
- Celebrating Yosemite's Rivers and 40 Years of the Wild and Scenic Rivers Act

during the summer along the Tioga Road from Olmsted Point to Tioga Pass. Due to limited trailhead parking, use of the free shuttle is strongly advised. Shuttles travel between Tuolumne Meadows Lodge and Olmsted Point with stops along the Tioga Road, including Tuolumne Meadows Campground and the Tuolumne Meadows Visitor Center. The shuttle also makes morning and afternoon runs to Tioga Pass.

Service begins at Tuolumne Meadows Lodge at 7 am. Shuttles arrive at approximately 30-minute intervals between 7 am and 7 pm. The last shuttle leaves Olmsted Point at 6 pm. Schedules are subject to change. Please check route maps at the Tuolumne Meadows Visitor Center or shuttle stops for details. hours and, except for the long walks, are fairly easy. On Fridays end your day with a Music Walk. This easy stroll will inspire and delight.

Evening Activities

Join a ranger for campfire, songs, storytelling, and answers to some of your questions about Yosemite. Program topics vary, and are posted at the campground, Tuolumne Meadows Lodge, and Tuolumne Meadows Visitor Center. End your day with a Star Program or Night Prowl. Bring a pad to sit on for the Star Program and dress warmly. Sign up in advance for the Night Prowl at the Tuolumne Meadows Visitor Center.

Tuolumne Grove

This cluster of about 25 sequoias is near Crane Flat at the intersection of Big Oak Flat and Tioga Roads. The former route of the Big Oak Flat Road leads downhill from Crane Flat into the grove. Now closed to cars, this path drops 500 feet (150 meters) in one mile. The trip is moderately strenuous on the uphill return. Within the Tuolumne Grove there is an easy, half-mile, self-guiding nature trail.

Slide presentation by Kristina Rylands, NPS Tuolumne Planning Project Manage Sunday, August 10 Rock Glaciers as Refugia during Changing Climates: Pika, Plants, and Water Slide presentation by Connie Millar, Senior Scientist, USFS Saturday and Sunday, August 16 & 17 12th Annual Tuolumne Meadows Poetry Festival Poets David Hinton, Li-Young Lee, and Jav Leeming Musician Shira Kammen, violin and vielle turday, August 16 10-11:30am **Poetry of Place** Writing workshop with Jay Leeming 2-3:30pm Featured poets and music Open reading and music 7:30-10pm inday, August 17 10-11:30am The Wild Animal of Metaphor Poetry workshop with Jay Leeming 2-3:30pm Featured poets and music Saturday, August 23 Ansel Adams in the Sierra Nevada Slide presentation by Michael Adams, M.D., son of Virginia and Ansel Adams Sunday, August 24 2-5pm Good Summer Rain: Songs and Stories of Place Concert and writing workshop by winning singer/songwriter Erica Wheeler Saturday, August 30 Mono Lake's Tributaries: An Eventful Past, A Promising Future Slide presentation by Greg Reis, Mono Lake Committee

Supported by the National Park Service, Yosemite Association, Loralee Tucker Hiramoto Memorial Fund, Friends of Parsons Lodge, Institute for Law and Systems Research and Poets & Writers, Inc. through a grant it has received from The James Irvine Foundation.

Yosemite Guide July - September 2008

Hours listed are core hours for facilities and may be extended during periods of peak visitation. Check local postings for changes to hours of operation.

FOOD & BEVERAGE
Tuolumne Meadows
Tuolumne Meadows Grill
8am to 5pm
Tuolumne Meadows Lodge
Dining Room
Breakfast: 7am to 9am
Dinner: 5:50pm to 8pm Meals are served family style,
and reservations are required.
Call 209/372-8413
White Wolf
White Wolf Lodge
Breakfast: 7:30am to 9:30am
Take-out Lunch: noon to 2pm
Dinner: 6pm to 8pm
Reservations recommended.
Call 209/372-8416.
GROCERIES
Tuolumne Meadows
Store
8am to 8pm
Crane Flat
Store
8am to 8pm
White Wolf
Camp Store 8am to 8pm
Sam to Spin
GIFTS & APPAREL
Tuolumne Meadows
Mountaineering School
and Sport Shop
9am to 6pm
Tuolumne Meadows Bookstore
9am to 6pm
Inside the Tuolumne Meadows
Visitor Center

inside the fuolutine meddo
Visitor Center
Tuolumne Meadows Store
8am to 8pm
Tuolumne Meadows
Wilderness Center
7:30am to 5pm

POST OFFICE

Tuolumne Meadows		
Post Office		
Monday – Friday: 9am to 5pm		
Saturday: 9am to 1pm		

GAS STATIONS

Tuolumne Meadows
9am to 5pm
Gas & propane available.
Pay at the pump 24 hours with
credit or debit card.
Crane Flat
9am to 6pm
Diesel & propane available.
Pay at the pump 24 hours with
credit or debit card.

	TUOLUMNE MEADOWS	WHITE WOLF	CRANE FLAT / HODGDON MEADOW / HETCH HETCHY	
Sunday	8:00am Coffee with a Ranger 1 hr. Dana Circle in Tuolumne Meadows Campground. Bring questions and a cup (NPS) 9:00am Naturalist Walk: Flower Watching (July 27 & August 10 only) 3 hours. Tuolumne Meadows Lodge (YA) \$ 10:00am Ranger Hike—Lembert Dome 3 hrs. Moderately strenuous. 3 miles. Dog Lake Parking shuttle stop #2 Bring snacks & water (NPS) Writing Workshop — The Wild Animal of Metaphor (August 17 only) 1 ½ hrs. Parsons Lodge Bring pen and paper (NPS) 11:00am Tenaya Lake Walk and Clean-up with Climber Ron Kauk 1 ½ hrs. East end of Tenaya Lake shuttle stop #9 (NPS) 2:00pm Parsons Summer Series Program (except August 31) 1-3 hrs. See details on preceding page (NPS) 8:00pm Campfire 1 hr. Dana Circle in Tuolumne Meadows Campground (NPS)	10:00amRanger Walk – Lukens Lake (except August 31) 3 hrs. White Wolf Camp- ground entrance. Bring water&lunch (NPS)8:00pmRanger Campfire Program 	 2:00pm Ranger in the Grove 3 hrs. Informal talks in the Tuolumne Grove of Giant Sequoias (NPS) 7:00pm EVENING JUNIOR RANGERS 1 ½ hrs. Hodgdon Meadow Campground kiosk (NPS) 8:00pm Ranger Campfire Program (except August 24 & 31) 1 hr. Crane Flat Campfire Circle (NPS) 	
Monday	 7:00am Photographing Tuolumne (except August 18, 25 and September 1) 2 hrs. Tuolumne Meadows Visitor Center porch (NPS) 9:00am NATURALIST WALK: FAMILY NATURE ADVENTURE (July 28 and August 11 only) 3 hrs. Tuolumne Meadows Lodge (YA) \$ 10:00am Ranger Walk – Bears and Other Wildlife 2 hrs. Tuolumne Meadows Campground Reservation Office (NPS) 2:00pm Ranger Walk – Indians in the High Country 2 hrs. Lembert Dome Picnic Area (NPS) 3:00pm Dig Into Dana Walk 1½ hrs. Moderate. Tioga Pass Entrance (NPS) 7:00pm CAMPFIRE FOR KIDS 1 hr. Conness Circle, Loop C in Tuolumne Meadows Campground (NPS) 8:00pm Campfire 1 hr. Dana Circle in Tuolumne Meadows Campground 	 7:30am Coffee with a Ranger hr. White Wolf Campground Amphitheater Bring a mug (NPS) 10:00am Ranger Walk - Bears ½ hrs. White Wolf Campground entrance (NPS) 7:00pm Twilight Stroll ½ hrs. White Wolf Campground entrance (NPS) 	7:00pm Twilight Walk at Hetch Hetchy 1 ½ hrs. Meet at O'Shaughnessy Dam Bring water (NPS)	
Tuesday	 9:00am Ranger Hike - Tuolumne Fall 6-8 hrs. Moderately strenuous. 8 miles. Meet at Lembert Dome Picnic Area. Bring lunch, water & raingear (NPS) 10:00am Botanical Walks with Cathy Rose (except September 2) 2 hrs. July 29, August 5: Dana Gardens Meet just outside of Tioga Pass Entrance Station on north side of road August 12: Lower Mono Pass Trail Meet at Mono Pass trailhead August 19: Gaylor Ridge Meet just outside of Tioga Pass Entrance Station on north side of road August 26: Bennettville Meet at Tioga Lake turnout just east of Tioga Pass (NPS) 2:00pm JUNIOR RANGERS 2 hrs. Ages 7-12 Lembert Dome Picnic Area (NPS) 8:00pm Campfire 1 hr. Dana Circle in Tuolumne Meadows Camp (NPS) 	 7:30am Coffee with a Ranger 1 hr. White Wolf Camp ground Amphitheater. Bring a mug (NPS) 2:00pm FAMILY ADVENTURE WALK (Except August 5) 1½ hrs. White Wolf Campground Amphitheater (NPS) 	 7:30am Coffee with a Ranger hr. Crane Flat Campfire Circle Bring a mug (NPS) 10:00am Ranger in the Grove hrs. Informal talks in the Tuolumne Grove of Giant Sequoias (NPS) 7:00pm CAMPFIRE FOR KIDS (except September 2) 45 min. Crane Flat Campfire Circle (NPS) 	
Wednesday	 7:30am Ranger Walk – Birds 2 ½ hrs. Lembert Dome Picnic Area Binoculars available (NPS) 8:00am Coffee with a Ranger 1 hr. Dana Circle in Tuolumne Meadows Campground. Bring questions and a cup (NPS) 10:00am Ranger Walk – Geology 2 hrs. Pothole Dome shuttle stop #8 Road marker T-29 (NPS) Why Care for a Bear? 1 ½ hrs. Moderate. Junction Campground bridge, off Saddlebag Road, east of Tioga Pass (NPS) 1:30pm Ranger Walk – Along the River 2 hrs. Lembert Dome Picnic Area (NPS) 7:00pm CAMPFIRE FOR KIDS 1 hr. Conness Circle, Loop C in Tuolumne Meadows Campground (NPS) 8:00pm Campfire 1 hr. Dana Circle in Tuolumne Meadows Camp (NPS) 9:30pm Ranger Talk – Stars 1 hr. Lembert Dome Picnic Area. Bring pad to sit on and dress warmly (NPS) 	7:00pm CAMPFIRE FOR KIDS 45 min. White Wolf Campground Amphitheater (NPS)	9:00am JUNIOR RANGERS 1 ½ hrs. Crane Flat Campfire Circle (NPS) 7:00pm Twilight Stroll 1 ½ hrs. Hodgdon Meadow Group Campground (NPS)	
Thursday	10:00am Ranger Walk - History 2 hrs. Tuolumne Visitor Center shuttle stop #6 (NPS) JUNIOR RANGERS 2 hrs. Ages 7-12 Lembert Dome Picnic Area (NPS) 2:00pm Ranger Talk - Ranger on Horseback (except July 31) 2 hrs. Lembert Dome Picnic Area (NPS) 8:00pm Campfire 1 hr. Dana Circle in Tuolumne Meadows Campground (NPS) 9:15pm Ranger Walk - Night Prowl 1 ¼ hrs. Sign up at Tuolumne Meadows Visitor Center. 209/372-0263 (NPS)	 7:30am Coffee with a Ranger (July 31, August 7 and 28 only) 1 hr. White Wolf Campground Amphitheater Bring a mug (NPS) 8:00pm Ranger Campfire Program 1 hr. White Wolf Campground Amphitheater (NPS) 	 2:00pm History and the Big Trees 3 hrs. Informal ranger talks in the Merced Grove of Giant Sequoias (NPS) 8:00pm Ranger Campfire Program 1 hr. Crane Flat Campfire Circle (NPS) 	
ły	8:00am Coffee with a Ranger (except August 8) 1 hr. Dana Circle in Tuolumne Meadows Campground. Bring questions and a cup (NPS) 9:00am Naturalist Walk: Stories in the Rocks (July 25 and August 8 only) 3 hrs. Tuolumne Meadows Lodge (YA) \$ 10:00am Ranger Walk – Domes and Meadows (except August 8) 2 hrs. Pothole Dome shuttle stop #8 Road marker T-29 (NPS)	10:30am JUNIOR RANGERS (except August 8) 1 ½ hrs. White Wolf Campground Amphitheater (NPS) 8:00pm Ranger Campfire	8:00pm Ranger Campfire Program (except August 8) 1 hr. Crane Flat Campfire Circle (NPS) 9:30pm Starry, Starry Night	



Cathedral Peak. Photo by Christine White Loberg

Programs printed in **COLOR** are especially for **Children & their Families**

Friday	10:00am 2:00pm 6:30pm 8:00pm	Ranger Walk – Domes and Meadows (except August 8) 2 hrs. Pothole Dome shuttle stop #8 Road marker T-29 (NPS) Ranger Walk – The Secret Life of Plants (except August 8) 2 hrs. Lembert Dome Picnic Area (NPS) Ranger Walk – Music and Mountains (except August 8) 1 ¼ hrs. Lembert Dome Picnic Area (NPS) Campfire (except August 8) 1 hr. Dana Circle in Tuolumne Meadows Campground (NPS)	8:00pm	Campground Amphitheater (NPS) Ranger Campfire Program (except August 8) 1 hr. White Wolf Campground Amphitheater (NPS)	9:30pm	1 hr. Crane Hat Campfire Circle (NPS) Starry, Starry Night (except August 8) 1 ¼ hrs. Crane Flat Limited to 30 people. Sign-up required; Call 209/379-1899 (NPS)
Saturday	9:00am 9:15am 10:00am 2:00pm 7:30pm 8:00pm 9:30pm	 Planning for Tuolumne's Future (August 9 only) 4 hrs. Tuolumne River Plan public workshop at Parsons Lodge (NPS) Naturalist Walk: Flying with the Birds (July 26 and August 9 only) 3 hrs. Tuolumne Meadows Lodge (YA) \$ Ranger Hike—Mono Pass 6-8 hrs. Moderately strenuous. 8 mi. Meet at Mono Pass trailhead. Bring lunch, water, raingear (NPS) Ranger Walk—Bennettville Exploration 2 hrs. Moderate. Junction Campground bridge, off Saddlebag Road east of Tioga Pass Entrance Station (NPS) JUNIOR RANGERS 2 hrs. Ages 7-12 Lembert Dome Picnic Area (NPS) Writing Workshop — Poetry of Place (August 16 only) 1 1/2 hrs. Parsons Lodge. Bring pen and paper (NPS) Parsons Summer Series Program 1-3 hrs. See details on preceding page (NPS) Practice and Process: Prints and Writings in the Mountains (August 2 only) 2 ½ hrs. Parsons Lodge. Details on previous page (NPS) Ranger Talk – Stars 1 hr. Lembert Dome Picnic Area. Bring pad to sit on & dress warmly (NPS) 	9:00am 8:00pm	Ranger Hike – North Dome (except August 30) 7 hrs. Strenuous 11-mile hike. Porcupine Creek trailhead on Tioga Road, 1.2 miles east of Porcu- pine Flat Campground. Bring water, lunch & raingear (NPS) Ranger Campfire Program 1 hr. White Wolf Campground Amphitheater (NPS)	10:00am 7:00pm 8:00pm	Ranger Walk – Bears 1 ½ hrs. Crane Flat Campground kiosk (NPS) Twilight Walk at Hetch Hetchy (except August 23 & 30) 1 ½ hrs. Meet at O'Shaughnessy Dam Bring water (NPS) Ranger Campfire Program 1 hr. Crane Flat Campfire Circle (NPS)

Camping in Yosemite Park

Planning your camping experience



Camping in Yosemite. Photo by Ray Santos

General Info...

Services

- All sites include picnic tables, firepits or grills, tent space, parking, and a food locker (33"d x 45"w x 18"h). See page 5 for food storage regulations.
- Toilet facilities are available in campgrounds; however, Tamarack Flat, Yosemite Creek, and Porcupine Flat contain non-flushing vault toilets only and no potable water.
- Shower and laundry facilities are available year-round in Yosemite Valley.
- RVs over 24 feet are not recommended for Tamarack Flat, Yosemite Creek, and Porcupine Flat campgrounds, and RVs are not permitted in walk-in and group campsites. There are no hookups in Yosemite campgrounds, but there are sanitary dump stations in Yosemite Valley (all year), and summer only in Wawona and Tuolumne Meadows.

Regulations

- Proper food storage is required 24 hours a day.
- A maximum of six people (including children) and two vehicles are allowed per campsite.
- Quiet hours are from 10 pm

A primitive overnight experience

Yosemite National Park contains 13 popular campgrounds. Up to seven are on a reservation system, the rest are first-come, first-served. From April through September, reservations are essential and the first-come, first-served sites often fill by noon during these months.

Camping Reservations

Reservations are required year-round for campsites in Yosemite Valley's car campgrounds and summer through fall for Hodgdon Meadow, Crane Flat, Wawona, and half of Tuolumne Meadows. All other campgrounds (except group and stock campgrounds) are first-come, first-served. Campground reservations are available up to five months in advance, on the 15th of each month at 7 am Pacific time. Log onto the website or call as soon as possible as some campgrounds fill within several minutes of the opening period.

ARRIVAL DATE	FIRST DAY TO MAKE RESERVATIONS (7 AM PT)
Dec. 15 – Jan. 14	Aug. 15
Jan. 15 – Feb. 14	Sept. 15
Feb. 15 – Mar. 14	Oct. 15
Mar. 15 – Apr. 14	Nov. 15
Apr. 15 – May 14	Dec. 15
May 15 – Jun. 14	Jan. 15
Jun. 15 – Jul. 14	Feb. 15
Jul. 15 – Aug. 14	Mar. 15
Aug. 15 – Sep. 14	Apr. 15
Sep. 15 – Oct. 14	May 15
Oct. 15 – Nov. 14	Jun. 15
Nov. 15 – Dec. 14	Jul. 15

For campground reservations, visit www.recreation.gov (recommended) or call 877/444-6777 or TDD 877/833-6777 or 518/885-3639 from outside the US and Canada.

Hours:

7 am to 7 pm Pacific time (November through February)

7 am to 9 pm Pacific time (March through October)

Reservation centers in the park are located in the visitor parking area at Curry Village (shuttle bus stop #14), the Tuolumne Meadows Campground entrance, in Wawona off Chilnualna Falls Road, and at Big Oak Flat Information Station.

Yosemite Valley

There is a 30-day camping limit within Yosemite National Park in a calendar year; however, May 1 to September 15, the camping limit is 14 days and only seven of those days can be in Yosemite Valley or Wawona.

Camp 4 is a walk-in campground and is open all year on a first-come, firstserved basis; these campsites are not wheelchair accessible. Sites are available on a per-person basis, and six people will be placed in each campsite, regardless of number of people in your party. Camp 4 often fills before 9 am each day, May through September.

Camping in Areas Surrounding Yosemite

The U.S. Forest Service (USFS) operates a variety of campgrounds on a seasonal basis near Yosemite. For additional information, contact Groveland Ranger Station at 209/962-7825; Mariposa Ranger Station at 209/966-3638; Mono Lake Ranger Station at 760/647-3044; or Oakhurst Ranger Station at 559/683-4636. For private campgrounds outside Yosemite, call the respective chamber of commerce or visitor bureau listed on page 10.

Group Campgrounds

There are group campsites at Tuolumne Meadows, Hodgdon Meadow, Wawona, and Bridalveil Creek Campgrounds. Reservations can be made the same way as individual site reservations; 13 to 30 people are allowed in each group campsite. Tent camping only. Pets, RVs, and generators are not permitted in group sites.

Campgrounds in Yosemite National Park

CAMPGROUND	OPEN 2008 (APPROX)	MAX RV LENGTH	MAX TRAILER LENGTH	RESERVATIONS REQUIRED?	DAILY FEE	# OF SITES	PETS	WATER
------------	-----------------------	------------------	-----------------------	---------------------------	-----------	------------	------	-------

- to 6 am.
- Where permitted, pets must be on a leash and may not be left unattended.

Campfires


- In Yosemite Valley between May 1 and October 1, campfires are permitted between 5 pm and 10 pm. At other times of the year and in out-of-Valley campgrounds, fires are permitted at any time, as long as they are attended.
- Firewood collection (including pine cones and pine needles) is not permitted in Yosemite Valley; you may purchase firewood at stores near the campgrounds.

YOSEMITE VALLEY									
Upper Pines	All year	35 ft	24 ft	Yes	\$20	238	Yes	Тар	
Lower Pines	April 11 – Nov 3	40 ft	35 ft	Yes	\$20	60	Yes	Тар	
North Pines	Mar 21 – Oct 13	40 ft	35 ft	Yes	\$20	81	Yes	Тар	
Camp 4	All year	No RVs/trailers	n/a	First-come, first-served	\$5/pers.	35	No	Тар	
SOUTH OF YOSEMITE VALLEY	SOUTH OF YOSEMITE VALLEY								
Wawona	All year	35 ft	35 ft	Apr 20 – Sep 27	\$20	93	Yes	Тар	
Bridalveil Creek	July – Sep 1	35 ft	24 ft	First-come, first-served	\$14	110	Yes	Тар	
NORTH OF YOSEMITE VALLEY									
Hodgdon Meadow	All year	35 ft	27 ft	Apr 20 – Oct 9	\$20	105	Yes	Тар	
Crane Flat	Jun 20 – Oct 13	35 ft	27 ft	Yes	\$20	166	Yes	Тар	
Tamarack Flat late June – Oct 15 No RVs/trailers		First-come, first-served	\$10	52	No	Creek (boil)			
White Wolf	July – Sep 15	27 ft	24 ft	First-come, first-served	\$14	74	Yes	Тар	
Yosemite Creek	July – Sep 1	No RVs/trailers		First-come, first-served	\$10	40	Yes	Creek (boil)	
Porcupine Flat	July – Oct 15	24 ft (limited)	20 ft	First-come, first-served	\$10	52	No	Creek (boil)	
Tuolumne Meadows	July 15 – Sep 28	35 ft	35 ft	50%	\$20	304	Yes	Тар	

Yosemite Guide July – September 2008

Hiking On the Trails

Discover an easy stroll or a challenging hike



Choose your adventure

With over 800 miles of hiking trails, what better way to enjoy the beauty of Yosemite than on foot? Ask a ranger at any visitor center for one of several free, day-hike handouts. Excellent maps and guidebooks are available at bookstores throughout the park.

Yosemite Valley Day Hikes

TRAIL / DESTINATION	STARTING POINT	DISTANCE / TIME	DIFFICULTY / ELEVATION
Bridalveil Fall	Bridalveil Fall Parking Area	0.5 mile round-trip, 20 minutes	Easy
Lower Yosemite Fall	Lower Yosemite Fall Shuttle Stop #6	1.0 mile round-trip, 20 minutes	Easy
Upper Yosemite Fall Trail to Columbia Rock	Camp 4 Near Shuttle Stop #7	2 miles round-trip, 2–3 hours	Strenuous 1,000-foot gain
Top of Upper Yosemite Fall	Same as above	7.2 miles round-trip, 6–8 hours	Very Strenuous 2,700-foot gain
Mirror Lake (a seasonal lake)	Mirror Lake Shuttle Stop #17	2 miles round-trip, 1 hour	Easy
Vernal Fall Footbridge	Happy Isles Shuttle Stop #16	1.4 miles round-trip, 1–2 hours	Moderate, 400-foot gain
Top of Vernal Fall	Happy Isles Shuttle Stop #16	3 miles round-trip, 2–4 hours	Strenuous 1,000-foot gain
Top of Nevada Fall	same as above	7 miles round-trip, 5–6 hours	Strenuous 1,900-foot gain
Top of Half Dome	same as above	14 mi (via Mist Trail) or 16.3 mi (via John Muir Trail) round-trip, 10–12 hours	Extremely Strenuous, 4,800-foot gain
Four Mile Trail to Glacier Point	Southside Drive	4.8 miles one-way, 3–4 hours one-way	Very Strenuous, 3,200-foot gain
Valley Floor Loop	Lower Yosemite Fall Shuttle Stop #6	13 miles full loop, 5–7 hours full loop	Moderate

Day Hikes Outside of Yosemite Valley

TRAIL / DESTINATION	STARTING POINT	DISTIANCE / TIME	DIFFICULTY / ELEVATION
WAWONA			
Wawona Meadow Loop	Wawona Hotel	3.5 miles round-trip, 1.5 hours	Easy
Swinging Bridge Loop	Wawona Store / Pioneer Yosemite Hist. Ctr. Parking Area	4.75 miles round-trip, 2 hours	Moderate
GLACIER POINT ROAD	,		
Taft Point	Sentinel Dome Parking Area	2.2 miles round-trip, 2 hours	Easy to Moderate
Sentinel Dome	Sentinel Dome Parking Area	2.2 miles round-trip, 2 hours	Moderate
TUOLUMNE MEADOWS AREA			
Soda Springs / Parsons Lodge	Lembert Dome Parking Area	1.5 miles round-trip, 1 hour	Easy
Lembert Dome	Lembert Dome Parking Area	4 miles round-trip, 3 to 4 hours	Moderately Strenuous
John Muir Trail through Lyell Canyon	Dog Lake Parking Area	8 miles one-way, 3 to 4 hours	Easy, 200-foot gain
Elizabeth Lake	Tuolumne Meadows Group Campground	4.8 miles round trip, 4 to 5 hours	Moderate
TIOGA ROAD			
Lukens Lake	White Wolf ¹	5.4 miles round-trip, 3 to 4 hours	Moderate
Yosemite Valley via Porcupine Creek	Porcupine Creek ¹	7 miles one-way, 4 to 6 hours	Moderate, 3,500- to 4,000-foot loss
Yosemite Valley via Yosemite Creek	Lukens Lake Trailhead ¹	10.5 miles one-way, 5 to 9 hours	Moderately Strenuous 3,500- to 4,000-foot loss
Yosemite Valley via Clouds Rest	Tenaya Lake ¹	19 miles one-way, 10 to 12 hours	Strenuous
HETCH HETCHY			
Wapama Falls	O'Shaughnessy Dam	5 miles round-trip, 3 to 4 hours	Easy to Moderate

Self-Guided Trails

A Changing Yosemite

This one-mile-long walk through Cook's Meadow explores both natural and cultural stories of Yosemite. Brochure available at the Yosemite Valley Visitor Center.

Giant Sequoias

Two self-guiding trails in the Mariposa Grove, and one in the Tuolumne Grove, interpret the natural history and ecological dynamics of the giant sequoia community.

Mirror Lake

Mirror Lake interpretive trail is a short loop adjacent to Mirror Lake, a seasonal lake on Tenaya Creek. Exhibits focus on the rich natural history of the area, American Indian use, and history of this popular destination. To reach the start of the trail, walk one mile from shuttle stop #17 to the disabled parking spaces near the lake. The self-guiding trail begins here.

Indian Village

This short loop winds through

the Indian Village of Ahwahnee, a reconstructed Miwok-Paiute village. A booklet is available at the trailhead and in the Visitor Center. The trail begins behind the Yosemite Museum.

Curry Village

The Legacy of Curry Village is an easy stroll commemorating the early days of Camp Curry. Pick up a map and guide at the Curry Village front desk or tour desk.

Masthead: Hikers. *Illustration by Lawrence W. Duke* Top Left: Hikers. *Photo by Bob Roney*

Top Right: Hikers. Photo by Bob Roney

¹These are drop-off points via the Tuolumne Meadows Hikers' Bus.

What's Happening Improvement Efforts in Yosemite





During your visit

This year, visitors to Yosemite may notice a flurry of activity throughout the park. Many projects may be less apparent than others, while some may cause temporary inconveniences.

However, each one plays a valuable part in the bigger picture of Yosemite's future to improve the visitor experience while preserving the park's treasured natural and cultural resources, both today and for future generations.

Stay Connected

National parks help connect us with places that tell the stories of what is truly special about America. A visit to a national park can bring about memories that will last a lifetime. After you arrive home, these are some ways you can stay connected with your Yosemite experience:

- Learn more about the state of the park. A series of monthly open houses is conducted to inform visitors about the latest improvement projects occurring in the park.
- Sign up to be on the Yosemite mailing list. A quarterly Planning Update and a monthly e-mail newsletter are each available. To sign up for either or both of these publications, sign up at any visitor center or send your email address to yose_planning@nps.gov.
- Support one of Yosemite's park partner organizations (see page 23). The Yosemite Association and The Yosemite Fund are both nonprofit organizations that support the National Park Service's mission of protecting this special place for future generations.
- Volunteer your time or expertise. Individuals or groups can participate in service projects in Yosemite.



The park is now completing improvements at Tunnel View, one of the park's most popular scenic overlooks. Traffic patterns, pedestrian areas, trail access, and educational exhibits are being updated and improved. *Sketch courtesy of The Yosemite Fund, created by RHAA*.

Preparing for the next one hundred years: The Centennial Challenge

As the national park service nears its 100th anniversary in 2016, the parks are preparing for another century of environmental leadership, stewardship, recreational experience, education, and professional excellence. As a result, you will notice some positive changes. More park rangers are available to interact with you during your visit. More underserved students are able to attend Yosemite Institute's field science program. The Happy Isles Nature Center has become the hub of Junior Ranger Programs in the park, including extended hours and a greater variety of program options for youth visiting the park.

On-going Projects

Yosemite National Park is a complex place to manage. The National Park Service strives to protect park resources while providing an excellent experience for park visitors. In order to fulfill this important mission, a number of park improvement projects are currently underway, including:

- Management plans for the Merced and Tuolumne Rivers and their environs.
- Development of a Comprehensive Interpretive Plan to guide education and interpretation programming.

- Renovation of the Valley Visitor Center Theater, Lobby, and Exhibit Hall.
- Refurbishing roads, trails, and utilities throughout the park.

40th Anniversary of the Wild & Scenic Rivers Act

This year, the nation celebrates 40 years of free-flowing rivers thanks to the Wild and Scenic Rivers Act. Yosemite is world renowned for its domes and waterfalls. But equally iconic and central to the park's identity are its two federally designated wild and scenic rivers—the Merced and the Tuolumne. To learn

- Take part in a planning process. Yosemite's planning efforts can only truly succeed with the help of public involvement. As the park moves forward with plans for various improvements, let your voice be heard. Sign up on the park's mailing list or visit the planning web page at www.nps. gov/yose/parkmgmt/planning.
- Come back and spend some more time in this amazing park!

To Learn more about Park Improvement Efforts visit online at www.nps.gov/yose/parkmgmt/ planning Part of the Centennial Challenge is a landmark public-private partnership program. As part of this, The Yosemite Fund and Yosemite National Park have joined efforts to make improvements to the Tunnel View scenic overlook. To enhance visitor experience, protection of resources, and safety, members of The Yosemite Fund are contributing \$2 million, while \$1 million is coming from a special match from the National Park Service.

- Accessibility improvements for people with disabilities.
- Ecological restoration efforts that will improve meadow and river areas.

Entrance Fees

To help the National Park Service, Congress authorized the Recreation Fee Program. In addition to providing admission into Yosemite, your fees support projects in the park as well as other sites in the National Park System. When you visit a Fee site, you help the National Park Service preserve and protect our nation's heritage for future generations.

Projects Completed Include:

• Increasing ranger presence and interpretive programming in park campgrounds.

more about wild and scenic rivers, visit www.rivers.gov.



Above Left: Tuolumne River. Photo by Victoria Mates

Supporting Your Park

Providing for Yosemite's Future

Enhance the Visitor's Experience

It takes a legion of people working together to protect this special park for you and future generations of visitors. You, too, can extend your connection to Yosemite well after you return home by getting involved with the organizations that partner to preserve Yosemite.

This publication was made possible by the Yosemite Park Partners listed on this page. Read more below or visit www.yosemitepartners.org to learn more about helping these organizations provide for the future of Yosemite National Park.

The Ansel Adams Gallery

The Ansel Adams Gallery, owned by the family of photographer Ansel Adams since 1902, is a center that celebrates the arts and the natural grandeur of our environment. It cultivates an aesthetic appreciation and concern for our world by offering visitors a unique variety of literature and art, as well as programs that inspire creativity. Visit online at www.anseladamsgallery.com.

DNC Parks & Resorts at Yosemite

DNC Parks & Resorts at Yosemite (DNC) operates hotels, restaurants, sightseeing tours, recreational activities, interpretive programs, stores, shuttles and service stations in the park under contract with the U.S. Department of the Interior. DNC encourages its employees to develop a strong relationship with the park during their tenure. For more information and employment opportunities with DNC at Yosemite, visit online at www.YosemitePark.com.

Yosemite Association


The Yosemite Association is a nonprofit membership organization that provides opportunities for people to learn about, enjoy, and experience Yosemite National Park and the Sierra Nevada. The Association celebrates the majesty and grandeur of this region through its visitor services, publications, outdoor classroom, and membership activities, which give people of all ages the chance to forge an enduring and inspirational connection to Yosemite. This, in turn, builds a commitment to the long-term preservation and vitality of Yosemite and our National Parks. Since 1923, the Association has provided important services and financial support to the National Park Service. Anyone who loves Yosemite and wishes to be become more closely involved and affiliated with the park will enjoy membership in the Association. For more information, visit park bookstores or www.yosemite.org.

The Yosemite Fund

The Fund provides broad-based private funding from 27,000 members for projects that preserve, protect, or enhance Yosemite Park. Fund operations result in material improvement in the stewardship and quality of Yosemite's natural, cultural or historical resources or the visitor experience. Fund grants repair trails, restore habitat, conduct scientific research, enhance visitor education, preserve park history, and protect wildlife. Since 1988 the Fund has provided over \$50 million to complete more than 200 projects. Visit online at www.yosemitefund.org.

Yosemite Institute

Since 1971, thousands of school-age children have benefited from learning in "nature's classroom" through the residential field-science programs offered by Yosemite Institute (YI). A YI experience strives to foster a life-long connection to the natural world whether it is in Yosemite, on a city street or in our own backyards. YI also offers professional development for teachers, summer youth programs, backpacking adventures, community outreach programs and service learning projects. For more information, visit www.yni.org/yi.



Contact Us...

The Ansel Adams Gallery PO Box 455 Yosemite, CA 95389 209/372-4413 209/372-4714 fax www.anseladams.com

DNC Parks & Resorts at Yosemite PO Box 578 Yosemite, CA 95389 801/559-5000 www.yosemitepark.com

Yosemite Association PO Box 230 El Portal, CA 95318 209/379-2646 209/379-2486 fax www.yosemite.org

The Yosemite Fund

155 Montgomery St. #1104 San Francisco, CA 94104 800/469-7275 or 415/434-1782 www.yosemitefund.org

Yosemite Institute PO Box 487 Yosemite, CA 95389 209/379-9511 209/379-9510 fax

www.yni.org













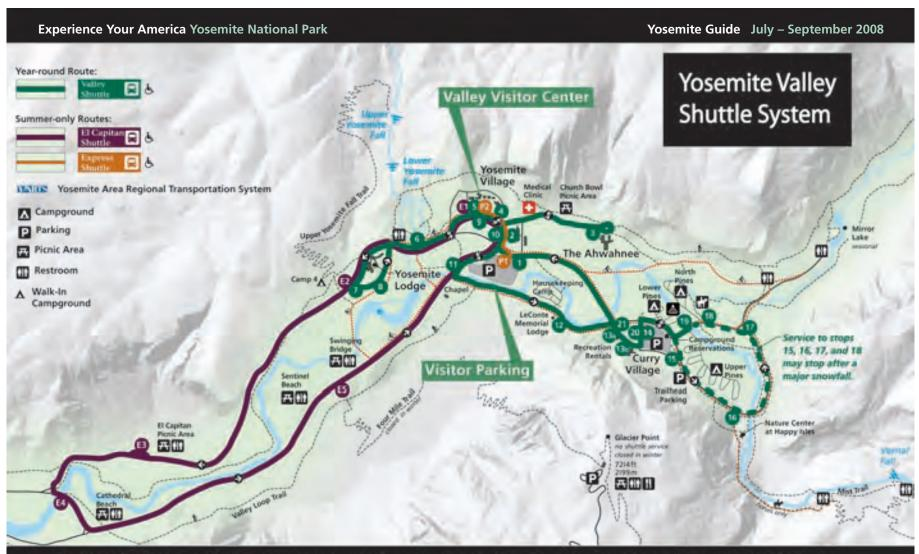
The Yosemite Fund®

Providing for Yosemite's Future



Above right: El Capitan. NPS Photo





Shuttles run daily every 10-20 minutes depending on the time of day. The Valley Visitor Shuttle operates from 7:00am - 10:00pm. The El Capitan and Express Shuttles operate from 9:00am - 6:00pm. All shuttles follow the same route, serving stops in numerical order. Service may be affected by construction projects. Check shuttle stops for more information.

itop #	Location				
00	Visitor Parking	C PENHA	Yosemite Lodge	6	Happy Isles
30	Yosemite Village	0	Sentinel Bridge	0	Mirror Lake Trailhead
D HATE	The Ahwahnee	0	LeConte / Housekeeping Camp	0	Stable
3	Degnan's Deli	00	Recreation Rentals	0	Pines Campgrounds
SOB B ILANIE	Valley Visitor Center	CO DENIOS	Curry Village	0	El Capitan Picnic Area
0	Lower Yosemite Fall	80	Curry Village Parking	6	El Capitan Bridge
20	Camp 4	0	Upper Pines Campground	6	Four Mile Trailhead

Third Class Mail Postage and Fee Paid US Department of the Interior G 83