Printzhof Nomination Form for the National Register

THEME: European Exploration and Settlement, other

, . ,	Form (Rev	10-300 UNITED	ONAL F	ITSTORIC LA DEPARTMENT C IONAL PARK SEI	NDMARK PTHE II RVICE	S NTERIOR		1	ennsylvania					
	••••					<u>.</u>		co	UNTY:					
		NATIONAL	L REG	STER OF HI	STORI	CPLAC	. E 3	L	elaware			_		
		INVE	NTOR	A HIMOH - Y	TION F	ORM			FOR NPS USE	ONLY				
								CEN	TRY DATE			_		
		(Type all	entries	- complete ap	plicable	e section	15)	<u> </u>						
	1.70	VAME	4.	3.4			_/,>	<u>`^`</u>				_		
	-	COMMON:					10-	WI	.077					
	1		Gover	nor Printz	Park				20 1977	· · · · · · ·	y-1			
	Ì	AND/OR HISTORIC:					(E-		.,,,,,,,,			1		
	1		The P	rintzhof				His	TOTIC TOC					
	2. ∘ 1	LOCATION			<u> </u>				<u> </u>			-		
		STREET AND NUMBER			C	d Crra	· +-	V /7	المحاسرة			l		
			Taylo	r Avenue &	Secon	a scree	CONGR	ESSION	AL GIOTRICT:					
	ļ	CITY OR TOWN:			•		Donne	. #7				1		
			Essin	gton		CODE	Penna			·, ,	T co0	E		
		STATE	_								45	_		
			Penns	ylvania		42	Delay	<u>valt</u>	× 1 2 2 3 3 4					
	3.	CLASSIFICATION		r				272		ACC	ESSIBLE			
n		CATEGORY (Check One)			OWNE	RSHIP	<u> </u>		STATÚS	TO TH	E PUBLI			
Z		District Bu	ilding	28 Public		c Acquisiti			⊠ Occupied	Ye:	s: stricted			
0		1	ructure	Private	1	in Pro			Unoccupied		restricted	1		
-		Object		☐ Both	Ì	☐ Being	Consider	eđ	Preservation work	☐ No				
-					ĺ				in progress					
U		PRESENT USE (Check	One or A	fore as Appropriat	(a)									
_				ernment	⊠ Port				Transportation	Com	iments			
		Agricultural		dustrial	-	rate Reside	en ce		Other (Specify)					
04		Commercial	_	litary	Reli									
 -		☐ Educational		·	☐ Scie	· .						[
v		☐ Entertainment			-		Section Section				NO 2%	× 1		
Z	4.	OWNER OF PROPER	<u>TY </u>	1.1 -6					cal and Museu		<u> </u>		4	
		OWNER S NAME:			renns	Alvani	a, 111	36011	CGZ GIIG IMOCO	***		en	*	,
ш		STREET AND NUMBE		lssion				·····		,,,,,,,,,,,,,,,,,,,,,,,,,,,,,,,,,,,,,,		Pennsylv	m	
		SIREE! AND HOMO		Museum Bu	41 <i>d</i> 4mc							Y		
ш		CITY OR TOWN:	State	Museum Du	TIGINE			ATE:			CODE] \{ \(\)	- 1	
S		CITY OR TOWN:	TT	(aha			Į p	enns1	yvania		42	ani		
		LOCATION OF LEG		isburg RIPTION	· 3. ·	. 1144	Marie Yor	· 1987)	Marian is were	. , ,	(\ \ \ \ \ \ \ \ \ \ \ \ \ \ \ \ \ \ \] ^{ps}		
	3.8	COURTHOUSE, REGIS	TRY OF	DEEDS, ETC:								U	0	
				ster of Dee	de							12	DUNTY	
		STREET AND NUMBE		3 			,		-			Delawar	3	
		1		ware County	Court	thouse						are		
		CITY OR TOWN:	DELA	Mare Sound			\$ 7	TATE			CODE	↓"	- 1	
			Media	*			17	ennsv	lvania	ì	42		,_	_
			Medra	a .			- 1	•				.j		
	6.	REPRESENTATION	IN EXIS	TING SURVEYS		Sec. 19.		. 34.000		5 Y X 12		4		
	Link	TITLE OF SURVEY:											E Z	
			Natio	onal Histor			3					-	2	7
		DATE OF SURVEY:	1961		08	Federal		State	County [Loca	1	4	Z	7
		DEPOSITORY FOR SU											2030	7
			Libr	ary of Cong	ress/	Annex				····		-	7	USE
		STREET AND NUMBE												0 2
			Divi	sion of Pri	nts a	nd Phot	ograp	hs	-		CODE	L		2
		CITY OR TOWN:										-	0	-
			Wash	ington			<u> </u>).C.			11	-	2	l

	1	
•		
r	T	
•	•	
r	T	
-	-	
-	_	,
	Z	
-4	C	•
Ł	^	I
_		
-	4	
	•	
7	Ü	
C	=	
_	_	
r	7	
-	1	
_	_	
C)	
Z		
~	*	

٤	DESCRIPTION	,		•	٠ . ٧	•		
					(Check One)		***************************************	***************************************
	CONDITION	Excellent	☐ Good	Foir,	Deteriorated	⊗ Ruins	Unexposed	
	COMMITTOR		(Check On	e)		(Che	ck One)	
		☐ Alte	ired	Unaltered		Moved ■ Moved	🔀 Original Site	
	PERCEIPE THE OF				······			

When Governor Printz began the construction of Fort New Gothenburg on Tinicum Island in 1643, the island was separated from the western bank of the Delaware by only a small stream. Today the stream is gone, and the island is part of the mainland. The log fort was built on a high point of the island, closely facing the river. On the shoreward side of the fort was the storehouse, also built of logs, and also fortified. Begun after the fort was the construction of the Printzhof; it was built of hewn logs, probably two stories high, and so arranged that it could be defended in case of attack. It contained ovens, two or more fireplaces with chimneys, made out of imported Swedish brick. The interior was constructed with Swedish lumber, and the windows had glass panes. The construction materials and the furnishings made the Printzhof one of the most elaborate structures in the New World. · Clustered around the fort were the simple wooden houses of the settlers, and a log chapel. There were barns and other farming structures as well. Following the 1645 fire and subsequent explosion of the powder magazine, only a single barn remained. In 1646, the fort was rebuilt, as was a new church with a belfry, a free-standing structure alongside the church in the Swedish style. The Printzhof was rebuilt in an enlarged and more elaborate manner, but on the same general plan. Today the stone foundations of the Printzhof, uncovered by archeological excavation in 1937, are the only visible remains of the settlement. The ruins are contained in the seven acre Governor Printz Park.

Aside from the uncovered foundations of the Printzhof, the park contains a statue of Johan Printz, and in the northwest corner, a maintenance shed. Bounded on the west by a hedgerow and fence, on the north and east by Second Street and Taylor Avenue respectively, and on the south by the Delaware River bank, the park, with its various trees and shrubs, is used primarily for recreation purposes. Across Second Street are private homes, and on the east and west are a restaurant and other commercial properties.

BOUNDARIES

Beginning at the SW intersection of Taylor Avenue and Second Street, proceed south along the fence marking the park boundary 913', thence west along the bank of the Delaware approximately 380', thence N along the western fence line 807', thence east at Second Street approximately 303' to the point of origin.

The contained property constitutes the extent of the open and relatively untouched land suitable for the archeological work necessary in developing the site.

IGNIFICANCE			
Pre-Calumbian , 15th Century	Appropriate) [] 16th Century [2] 17th Century	☐ 18th Century ☐ 19th Century	20th Century
SPECIFIC DATE(S) (Il Applicab			
AREAS OF SIGNIFICANCE (Che Aboriginal Prehistoric Historic Agriculture Architecture Art Commerce Communications	Education Education Engineering Industry Invention Landscape Architecture Military Music	Political Religion/Phi. Iosophy Science Sculpture Social/Human- itarian Theater Transportation	Urban Planning Other (Specity)

STATEMENT OF SIGNIFICANCE

On Tinicum Island, now Essington, Pennsylvania, stood the capital of New Sweden from 1643-54, the first permanent European settlement in what was to become the colony and, later, the Commonwealth of Pennsylvania. The settlement here was due largely to the energies of Governor Johan Printz, who constructed a log fort, "New Gothenburg", and within it his house, the "Printzhof", in addition to a log chapel, a storehouse, and a brewery. The site of the Printzhof is contained today in the seven acre Governor Printz Park. Archeological excavations have uncovered the stone foundations of the Printzhof, which are the only visible remains of the site.

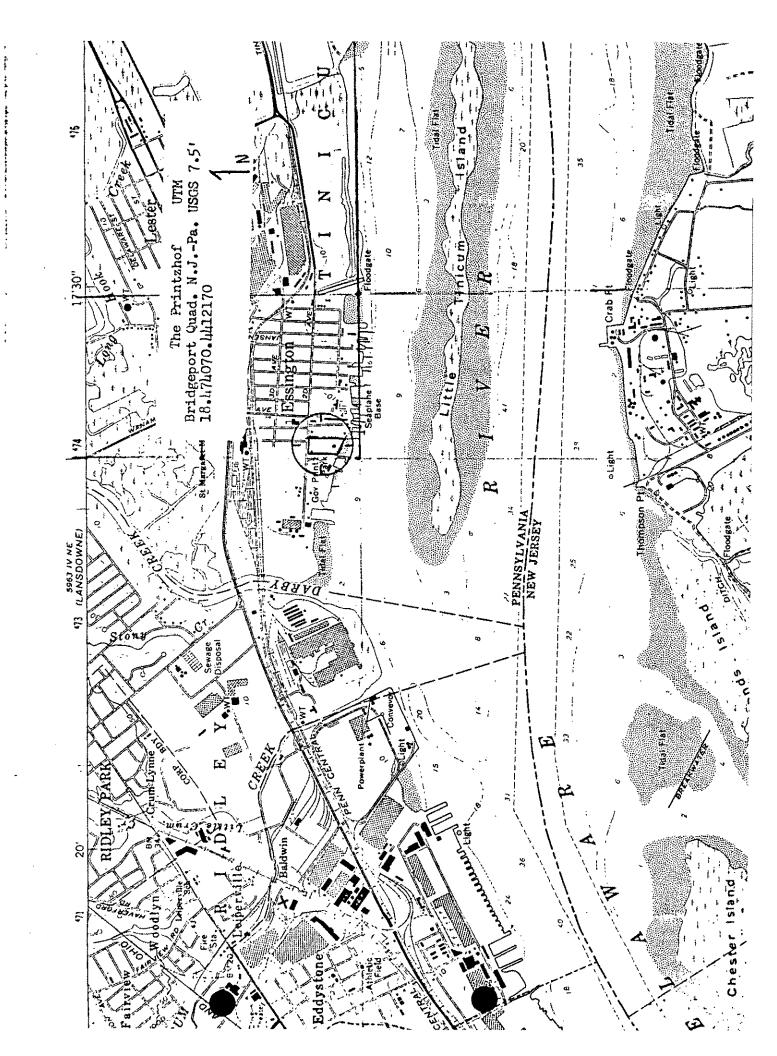
HISTORY

The infant colony of New Sweden on the Christina River at the site of modern Wilmington, Delaware, was virtually ignored by the homeland until the arrival in 1643 of Governor Printz, a large and imposing man who had been instructed to make New Sweden show a profit. He ordered the clearing of more land for agriculture, intensified the cultivation of tobacco, stepped up the beaver trade, and asserted the Swedish claim to a large trading area. Printz expanded the area of settlement by establishing Fort New Gothenburg and the Printzhof on Tinicum Island, further up the Delaware. A great fire swept the settlement in the winter of 1645, and despite the great hardship, Printz set about at once to rebuild the capital. Lumber shipped from Sweden was used in the interior of the reconstructed Printzhof, and two or more fireplaces with chimneys were constructed of brick. In addition, glass windows, drapes, and a library all contributed to make the Printzhof a very luxurious residence. increased trading by the Swedes soom sparked the Dutch of New Netherland into a hostile rivalry which manifested itself in Peter Stuyvesant's construction of Fort Casimir at what is now New Castle. After having quelled one mutiny, Printz despaired of receiving adequate support and sufficient settlers from home. He gave up his command in October, 1653, and returned to Sweden. His successor, Johan Rising, rashly seized Fort Casimir in the following year. His action was answered by Stuyvesant's capture of the entire Swedish colony a year later. The inhabitants, however, were allowed to continue their accustomed way of life.

9. MAJOR	BIBLIOGRAPHI	CALR	EFERENCE	S		*		-		- ,
			*****************************	······································		n the Delaware,	163	0 1614 = -		-
1 1	MEM IOLK' T	ソエエ。	reprints	od 1970)					*	1
Fede	ral Writers	Pro	iect of	the Work		Progress Adminis	ctto	tion of M		
J	ersey, The	Swede	s and Fi	nns in N	lew	Jersey (Bayonne	e. N	TOU OF New		
						(0-1) 0 1111	~, .,	···, x330).		
										1
										<u> </u>
	RAPHICAL DAT			ē s.						1
	LATITUDE AND L				0	DEFINING THE LE	rit LIH	POINT OF A PROPING	TES ERTY	<u> </u>
CORNER	LATITUDI	E	LONG	ITUOE	R	LATITUDE	32 (11)	LONGITUD		1
	Degrees Minutes S	econds	Degrees Min	ules Seconds	1	Degrees Minutes Sec	onds			
N#				•		UTM °18.474070.	4412	170 °	*	
SE	٠,		0	, ,	1				,	
SW	o .		0				ļ			
	MATE ACREAGE		····	· •		cres				
	STATES AND CO	UNTIES	FOR PROPE	RTIES OVER	LA	PPING STATE OR COUN	TY BO	UNDARIES	***************************************	S
STATE:				CODE	- °	OUNTY			CODE	m
STATE:		···		CODE	1.	OUNTY:				Ш
					٦,	OUNIT:			CODE	*****
STATE:			***************************************	CODE	+	OUNTY:	***************************************		CODE	Z
					1					i,
STATE:				CODE	c	OUNTY:		······································	CODE	-
					1_			!		7 0
NAME AND	PREPARED BY		3.00							_
Richa	rd E. Greenv	zoođ	Survey	Uictorio.		,			ı	O
ORGANIZA	ATION		Jurvey	HTOCAL IS	LI		·········	DATE		-i .
Histo	ric Sites Su	rvey	Landma	rk Review	w I	Project		8/14/74		-
THEET A	ND NUMBER:			······································	····			1 0/14//4		0
	L Street				,			,		z
CITY OR T					ł	ATE			3000	S
Washir	LIAISON OFFICE	ER CEI	TIFICATIO	N ve Yakiy	╁┸	.C.			11	
8.6% To 1 To 1 To 1	miniowit WI I IW	. 10 4 11 1	· in codit	11 18 14 78°	H	NATIONAL REG	SISTE	R VERIFICATION		
As the	fee innated Ctate	fiele-	Off: f	46 **					1	
	designated State: listoric Preservat					I hereby certify that thi	is pro	perty is included in	n the	
	I hereby nominal				11	National Register.				
	ational Register					I	andi	agrk: //		
	d according to th					Ī	Desig:	nated : A S.A.	1.161.	
	the National Par			ommended		!			ato:	
	significance of t					Director, Office of Arches	liğirnd	Cry College	lion	
Nat	ional [] Si	tate [Loca	1 🗇		(Lorn	relius Dun	× 7H	-24-
					r	Sate C	Chief.	Iliai. 6 di	ate)	•
Name							***************************************	Curvo re		
					′	TTEST:		-		
Maria e						C AB	loun!	cry Allmands)]]	
Title			·····			(LX)	Llax	Dear on 91	25/7H	
						Keeper of Th	19: Neu	onar Register d	alo	
Date					r	ate		_		

THE BLA GOVERNMENT PRINTING OFFICE - 1072-720-147/1442 2-4

F.7 Location Information for the Printzhof



Lazaretto Nomination Form for the National Register

Form 10-300 (July 1969)

UNITED STATES DEPARTMENT OF THE INTERIOR NATIONAL PARK SERVICE

NATIONAL REGISTER OF HISTORIC PLACES INVENTORY - NOMINATION FORM

(Type all entries - complete applicable sections)

STATE:	
Pennsylvania	
COUNTY;	
Delaware	
FOR NPS USE OF	(LY
ENTRY NUMBER	DATE

	(SOMMON)									
	The Least	- 7K.	Lazaretto :	~		į				
	profit of the second	IND	- agarero -							
			_							
1	الربوع مرواراً الربوع مرواراً	<u> </u>								
		<u></u>		.] _	. /	e ,				
	*ESESTOR NEE	es de Social	5 Wansma	ker are a	1 Dred U	1				
	Carried Control of Con		•							
	"Der Der	ESSIN	GTON			·····				
		0				ار سر دو جسس				
	. Yearsy tyania	PA	l 17 Delaw	173	04	ن لين				
3	CLASSIFICATION		- 1-45 <u>7</u> 284							
	CATEGORY		OWNERSHIP	STATUS	ACCESSIBLE					
	. (Check One)		*		TO THE PUBLI	c				
	District Building	☐ Public	· Public Acquisition:	N Occupied	Yes:	"ور				
	Site Structure	Privote ·	☐ In Process	Unoccupied	Restricted					
	Object '	☐ Both	Being Considered	Preservation work	Unrestricued					
				in progress	® No ∕	1				
	PRESENT USE /Chack One o	r More es Appropriets	· · · · · · · · · · · · · · · · · · ·	<u> </u>						
	PRESENT USE (Check One or More as Appropriate) Agricultural Government Park Transportation Comments									
	Agricultural Government Park Transportation Comments Commercial Industrial Private Residence Other (Specify)									
	L'ducational Military Religious									
	1,03	•			***************************************	-				
		Museum	Scientific							
4.	OWNER OF PROPERTY									
	OWNER'S NAME:									
				•		PC:				
	J. William and C	. Robert Wil	ls			Penns				
	J. William and C	-			,	Pennsyl				
	Wanamaker Avenue	-	treet	•		Pennsylve				
	Wanamaker Avenue	-	treet		code	Pennsylvani				
**********	Wanamaker Avenue	at Second S	treet STATE: Penn	sylvania	42 ·	Pennsylvania				
5.	Wanamaker Avenue city or town: Essington LOCATION OF LEGAL DE	at Second S	treet STATE: Penn	Sylvanda						
5.	Wanamaker Avenue city on town: Essington LOCATION OF LEGAL DES COURTHOUSE, REGISTRY OF	SCRIPTION	treet STATE: Penn	Sylvania						
5.	Wanamaker Avenue city on town: Essington LOCATION OF LEGAL DE: counthouse, registry of Delaware County	SCRIPTION	treet STATE: Penn	syl v an ia						
5.8	Wanamaker Avenue city or town: Essington LOCATION OF LEGAL DE: COURTHOUSE, REGISTRY OF Delaware County STREET AND NUMBER:	SCRIPTION STORE COURT House	treet STATE: Penn	sylvania						
5.	Wanamaker Avenue city or town: Essington LOCATION OF LEGAL DE: COURTHOUSE, REGISTRY OF Delaware County STREET AND NUMBER: Front and South	SCRIPTION STORE COURT House	treet STATE: Penn	syl v an ia	42-					
5.	Wanamaker Avenue city or town: Essington LOCATION OF LEGAL DE: COURTHOUSE, REGISTRY OF Delaware County STREET AND NUMBER: Front and South CITY OF TOWN:	SCRIPTION STORE COURT House	treet STATE: Penn							
5 -₹	Wanamaker Avenue city or town: Essington LOCATION OF LEGAL DE: COURTHOUSE, REGISTRY OF Delaware County STREET AND NUMBER: Front and South	SCRIPTION STORE COURT House	treet STATE: Penn	sylvania sylvania	42-					
	Wanamaker Avenue CITY OR TOWN: Essington LOCATION OF LEGAL DE: COURTHOUSE, REGISTRY OF Delaware County STREET AND NUMBER: Front and South CITY OR TOWN: Media	SCRIPTION SOLVEDS. ETC: Court House Avenue	treet STATE: Penn	sylvania	CODE 42					
	Wanamaker Avenue CITY OR TOWN: Essington LOCATION OF LEGAL DE: COURTHOUSE, REGISTRY OF Delaware County STREET AND NUMBER: Front and South CITY OR TOWN: Media REPRESENTATION IN EXIS	SCRIPTION SOLVEDS. ETC: Court House Avenue	treet STATE: Penn		42-	Delaware				
	Wanamaker Avenue city or town: Essington LOCATION OF LEGAL DE: COURTHOUSE, REGISTRY OF Delaware County STREET AND NUMBER: Front and South CITY OF TOWN: Media REPRESENTATION IN EXISTITLE OF SURVEY:	SCRIPTION STATES FOR DEEDS. ETC: Court House Avenue	treet STATE: Penn STATE Penn	sylvania	CODE 42	Delaware				
	Wanamaker Avenue city or town: Essington LOCATION OF LEGAL DE: COURTHOUSE, REGISTRY OF Delaware County STREET AND NUMBER: Front and South CITY OR TOWN: Media REPRESENTATION IN EXIS TITLE OF SURVEY: Historic America:	SCRIPTION STATES FOR DEEDS. ETC: Court House Avenue	treet STATE: Penn STATE Penn Survey Survey Survey State Penn Survey Survey Survey State Penn Survey Survey State Penn Survey Survey Survey State Penn State Penn Survey Survey Survey State Penn State Penn State Penn State Penn Penn	Bylvania	CODE 42	Delaware				
	Wanamaker Avenue CITY OR TOWN: Essington LOCATION OF LEGAL DE: COURTHOUSE, REGISTRY OR Delaware County STREET AND NUMBER: Front and South CITY OR TOWN: Media REPRESENTATION IN EXIS TITLE OF SURVEY: Historic America: DATE OF SURVEY:	SCRIPTION SCRIPT	treet STATE: Penn STATE Penn	sylvania	CODE 42	Delaware ENTRY				
	Wanamaker Avenue city or town: Essington LOCATION OF LEGAL DE: COURTHOUSE, REGISTRY OF Delaware County STREET AND NUMBER: Front and South CITY OR TOWN: Media REPRESENTATION IN EXIS TITLE OF SURVEY: Historic America:	SCRIPTION SCRIPT	treet STATE: Penn STATE Penn Survey Survey Survey State Penn Survey Survey Survey State Penn Survey Survey State Penn Survey Survey Survey State Penn State Penn Survey Survey Survey State Penn State Penn State Penn State Penn Penn	Bylvania	CODE 42	Delaware ENTRY				
	Wanamaker Avenue city or town: Essington LOCATION OF LEGAL DE: COURTHOUSE, REGISTRY OF Delaware County STREET AND NUMBER: Front and South CITY OR TOWN: Media REPRESENTATION IN EXIS TITLE OF SURVEY: DEPOSITORY FOR SURVEY F Library of Congre	SCRIPTION COURT House Avenue STING SURVEYS DECORDS:	treet STATE: Penn STATE Penn Survey Survey Survey State Penn Survey Survey Survey State Penn Survey Survey State Penn Survey Survey Survey State Penn State Penn Survey Survey Survey State Penn State Penn State Penn State Penn Penn	Bylvania	CODE 42	Delaware ENTRY				
	Wanamaker Avenue CITY OR TOWN: Essington LOCATION OF LEGAL DE: COURTHOUSE, REGISTRY OF Delaware County STREET AND NUMBER: Front and South CITY OR TOWN: Media REPRESENTATION IN EXIS TITLE OF SURVEY: DEPOSITORY FOR SURVEY F	SCRIPTION COURT House Avenue STING SURVEYS DECORDS:	treet STATE: Penn STATE Penn Survey Survey Survey State Penn Survey Survey Survey State Penn Survey Survey State Penn Survey Survey Survey State Penn State Penn Survey Survey Survey State Penn State Penn State Penn State Penn Penn	Bylvania	CODE 42	Delaware				
	Wanamaker Avenue CITY OR TOWN: Essington LOCATION OF LEGAL DE: COURTHOUSE, REGISTRY OF Delaware County STREET AND NUMBER: Front and South CITY OR TOWN: Media REPRESENTATION IN EXI: TITLE OF SURVEY: Historic America: DATE OF SURVEY: DEPOSITORY FOR SURVEY F Library of Congristreet and Number:	SCRIPTION COURT House Avenue STING SURVEYS DECORDS:	Survey Survey State State Penn State State	Bylvania	CODE 42	Delaware ENTRY				
	Wanamaker Avenue city or town: Essington LOCATION OF LEGAL DE: COURTHOUSE, REGISTRY OF Delaware County STREET AND NUMBER: Front and South CITY OR TOWN: Media REPRESENTATION IN EXIS TITLE OF SURVEY: DEPOSITORY FOR SURVEY F Library of Congre	SCRIPTION COURT House Avenue STING SURVEYS DECORDS:	treet STATE: Penn STATE Penn Survey Survey Survey State Penn Survey Survey Survey State Penn Survey Survey State Penn Survey Survey Survey State Penn State Penn Survey Survey Survey State Penn State Penn State Penn State Penn Penn	Bylvania	CODE 42	Delaware ENTRY				

L	^
r	Π
Γ	Π
_	-
7	_
Ļ	
-	ł
7	
C	=
C	`
	ł
-	
C	
2	
U	4

DESCRIPTION		J. 1888 9				
				(Check One)		
	☐ Excellent	□ x Good	Foir	Deteriorated	Ruins	Unexposed
CONDITION	•	(Check On	10)	•	(Che	ck Onė)
	☐ Alte	red	₩ Unaltered		☐ Moved	X Original Site
 	4	25.6.6				

The main building faces the river which was lined with a balustrade, two block houses and a wharf. The one block house which still stands, with its window within an inset arch, is the only Federal Style structure on the Lazaretto complex.

The main building is a very handsome mid-Georgian brick structure with slightly projecting central pavilion and flanking wings, very much in the tradition of seventeenth century English and eighteenth century American medical structures. Prototypes for the Lazaretto can be traced back at least as far as Robert Hooke's Bethlehem Hospital, or Bedlam, designed in 1674 and completed two years later. Demolished in 1816, this structure consisted of three pavilions with hipped roofs and cupolas within balustrades, connected by two long pitch roof winds with pedimented centers. Although on a far grander scale than the Lazaretto, the basic elements can be easily compared; the projecting three storey central pavilion with hipped roof, four corner chimneys, cupola and balustrade, the two storey flanking wings with gabled roofs, and the regular fenestration.

Although the ward wings have been made over into apartments, the central pavilion retains its original interior. Very much in the tradition of a grand Georgian home, there is a center hall plan, two rooms deep. The stairway with plain unfluted pilasters to dado height at the first floor landing, is to the left of the hall. The railing, with rampings and easings between the first and second floors, and the thin square balusters with channel mouldings on all four sides are very graceful.

The left front room on the first floor was probably the office and receiving room. The very handsome Welford-type mantel, perhaps by Zane and Chapman, with gouge carving and composite columns, has composite ion work baskets, flowers, garlands and urns.

The right front room was probably the dining room and opens into the right rear room by means of a folding paneled partition.

Each room on the three floors of the center section has a fireplace except the first floor left rear room. The built-in cupboards and outside door in this room suggest that this was a pantry and preparing room. Several feet from this outside doorway is an old brick structure, now a garage, whose window retains its original wooden shutters. The scar of a brick passageway around the exterior of the "pantry" doorway suggests that at one time this outbuilding was the kitchen, and a 1911 magazine clipping in the Amma Broomall Notebooks at the Delaware County Historical Society show that the end chimney was along the east wall where the garage doors have now been out.

The second and third floor rooms and the first floor right rear room are all similar in plan with a built-in cupboard to either the right or left of the fireplace. Each mantel is simply but well moulded, and the fireplace surrounds are plain except in the second floor right front room and the first floor back right room where the mantel shelves are supported

Form 10-300a (July 1969)

UNITED STATES PARTMENT OF THE INTERIOR NATIONAL PARK SERVICE

NATIONAL REGISTER OF HISTORIC PLACES INVENTORY - NOMINATION FORM

Pennsylvania	
COUNTY	
Delaware	
FOR NPS USE ON	LY
ENTRY NUMBER	DATE

(Continuation Sheet)

(Number all entries)

7. Description (con't)

by unfluted pilasters. The latter retains its original iron fireback.

The dados, innerside of the doors, and mantels have been repainted and the original color combinations were blue and yellow, green and beige and pink and yellow. The outerside of the doors and some of the mantels were stained to look like either walnut or mahogany.

Despite the fact that the rooms are filled with old airplane parts, they are in good original condition and could easily be restored.

SIGNIFIÇANCE			
PERIOD (Check One or More a	a Appropriate)		
Pre-Columbian	☐ 16th Century	18th Century	20th Century
15th Century	☐ 17th Century	19th Century	
SPECIFIC DATE(S) (If Applica	sble and Known) 1800	•	
AREAS OF SIGNIFICANCE (C	heck One or More se Appropr	(are)	* 1
Abor iginal	☐ Education	Political ·	Urban Planning
Prehistoric	Engineering	Religion/Phi-	Other (Specify)
Historie	☐ Industry	loxophy	Medical
Agriculture	☐ Invention	A Science	
Architecture	☐ Landscape	Sculpture	
☐ Art	Architecture	X Social/Human-	
Commerce	Literature	itarian	
Communications	Military	Theater	
· Conservation	" Music "	☐ Transportation	

STATEMENT OF SIGNIFICANCE

During the eighteenth and earlier part of the nineteenth centuries. the quarantine of afflicted persons was the only effective means of controlling epidemics. Quarantine stations, or lazarettos, were particularly necessary near seaports, where arriving vessels could bring in smallpox, cholera, yellow fever, and other diseases. The first quarantine station in Pennsylvania was near Fort Mifflin in Philadelphia, but was moved to Essington in 1800 when Philadelphians became alarmed over the proximity of the former. To operate the Lazaretto, the state legislature created a Board of Health with the power to levy taxes, yet controlled by Philadelphia. In 1798 a body called "Mangers of Marine City Hospital" was charged with selecting a site and establishing a quarantine station. The name Lazaretto first appears in the minutes of the Board of Health during the search for a site in early 1799. On May 5, 1799, the board reported having selected land "near the mouth of the Darby Creek on Tinicum," and reported its purchase of ten acres from Thomas Smith on May 21, 1799. The Board of Health started construction of the quarantine buildings immediately and by the close of 1800 had completed the steward's quarters or main building, a physician's residence, quarantine master's house, custom house, wharf, and various small buildings. Over the span of years that the Lazaretto operated there were seven major buildings and many minor ones on the property. Today the main building, one block house, the physician's residence (now headquarters for the Riverside Yacht Club), and two small brick building remain. فيدام عداكات بلا المجارية

It is clear from admonitions of the College of Physicians that the Lazaretto was intended to serve primarily for the quarantine of sick persons arriving on ships from foreign ports as well as American ports when necessary. But it was also to receive patients from Philadelphia.

In 1880 the Federal Government took over quarantine operations and moved them to Marcus Hook. By the turn of the twentieth century the Philadelphia Athletic Club had turned the Lazaretto into a pleasure resort for the wealthy. In 1913 Colonel Robert C. Glendinning and George C. Thomas set up a School of Flying with six planes. The good harbor and docking facilities gave these men an opportunity to pioneer in seaplane flying and they founded the Philadelphia Seaplane Base in 1915.

STATE OF THE STATE OF THE STATE OF THE STATE OF

Form 10-300a (July 1969)

UNITED STA DEPARTMENT OF THE INTERIOR

NATIONAL REGISTER OF HISTORIC PLACES INVENTORY - NOMINATION FORM

TA	
Pennsylvania	
OUNTY	
Delaware	
FOR NPS USE ON	LY
ENTRY NUMBER	DATE

(Continuation Sheet)

(Number all entries)

8. Significane (con't)

With the approach of war in 1916 the entire operation was taken over by the Army Signal Corps to train a squadron of flyers. The base was called Chambers Field and the Lazaretto was its main barracks and headquarters.


After World War I the Lazaretto saw a period of decline until Philadelphiad decided to put it up for sale in 1936. Frank Mills purchased the property and, with his brothers, is still operating the seaplane base.

The Lazaretto is of great importance not only for the role it played in the development of public health, but for its architectural beauty which makes it one of the most handsome Mid-Georgian structures in the United States.

9.	MAJOR 8	BIBLIOGE	RAPHICAL	REF	ERENCES	F 3 1	1.65.8	e section e diff. W	No. as decidente	Control of the Control	- CONTRACTOR	4".2"16002.	AC\$100.0000000000000000000000000000000000
	4 a b a .	ad Day	6 54		ame of D	aler	uara ('aunter	Ph (Loc	ia) nhía	1220		
					ory of D					ier burg	, 1007	•	1
Ì	Board	or her	aich Mini	ice	s, City	ATC	lloco	ruliac	erbura	- Tale t	adat mba	. ~	
	Corre	ge or i	rnysiciai	18	Minutes, History	_E	nrese Trese	or ray	91018B8	.160/	anerbu:	la Sinhen	1994
	SCHAT	r and	Mesecoet,	•	HISCOLA	OL .	LIITIAC	erbura	. 1003	1004.	ENTIRA	er burn	, 1004,
l													
		······································		····	garan e edeca de di	200 HODAL & V	25.2.2.2.2.2.2.2.2.2.2.2.2.2.2.2.2.2.2.	ta (talita), Land	ESA, 1881, 1881, 18	SANGERS SERVER	. 1688 1885 186	M : * * ###	
10	GEOGI	RAPHICA	L DATA	6000			-	Ť	ATITUDE	AND LON	SITUDE CO	ORDINA	res
	57511	LATITUDE	AND LONG!	TUE	E COORDINA	ATES ROPE!	RTY C		INING THE	E CENTER	POINT OF	A PROP	ERTY
					LONGIT	·	R	<u></u>	LATITUDE		T	ONGITUD	E
	CORNER	I	ATITUDE	_	······································					Seconds	Degrees	Minutes	Seconds
		Degrees M	linutes Secon	#	Degrees Minut	,	conas "	39°	_	38*	75 °	18	02
	NW	0	, .	.	۰	,	*	39	,),	.30	//	10	02
	. NE	۰	•	.	٥	,			•				
	S.E SW	o'		-	<u> </u>	٠]		*	······································	<u> </u>		
		IMATE AC	REAGE OF	OM	NATED PRO	PERT	Υ:	6 Acre	<u>s :</u>				
	LIST AL	L STATES	AND COUNT	IE\$	FOR PROPER	RTIES	OVERL	APPING 51	TATE OR C	OUNTY B	JUNUANIE	<u> </u>	CODE
•	STATE:				•	-	CODE	COUNTY	*	•	•	•	
													CODE
	STATE		•			-	CODE	COUNTY		•			
							CODE	COUNTY					CODE
	STATE:	•				-	COOL	CODATI	•	:			
							CODE	COUNTY					CODE
	STATE:					-				٠.			
ji da	<u> </u>			- 1902 - 1902	8884.4. 38884.2	<u>L</u>							
		PREPAR		4.383		1.4035446981	<u> </u>						
	Pen	nsvlva	nia Regi:	ste	er of His	tor	ic Sit	es and	Landma	rks			
	ORGANI	-			,					,	DATE		
	Penn	sylvan	ia Histo	ric	al and M	luse	um Coo	missio	n		Dec.	1970	
	1	AND NUM						,	• •				
	Box	1026			•		•						CODE
	CITY OF					·		STATE					
	Harr	isburg						Pen	nsylvar	ıia			42
Ti.	2. STAT	E LIAISO	NOFFICER	CÉ	RTIFICATI	ON ®			NATIONA	L>REGIS	ER®VERI	RIGATIC	N SSS SSS ST
1750	T							***************************************					1
	ĺ.,		in a State I	215	on Officer fo	r the	Na-	*					:
	ASTR	e designa	Dracarvatio	n A	ct of 1966 (F	Public	c Law	11			property is	nejude	, in the
	20.66	S) I hare	hy nominate	thi	s property fo	r incl	usion	Nation	ai Regist	er,			
	09-00	o National	l Register as	id c	ertify that it	has	been	1					
	an in	ated acco	ording to the	cri	teria and pro-	cedu	res set				*	•	:
	forth	by the Na	ational Park	Ser	vice. The re	ecom	nended	Chief	Office of	Archeolo	ev and His	storic Pre	eservation
	level	of signif	icance of th	s n	omination is:	:		0,,,,		***************************************	•		
	i	National								,			
	'							Data	4	* *	,		
				.•				Date_		•		•	
	Name							ATTE	ST:	•			
	.	State	e Liaisor	1 O	fficer					٠.			
		Exect	utive Di	tec	tor		-		·	* *			
	Title	Histor	CAT And	Min	seum Com	mis	sion		tr	me of The	National	Register	
			ve www	~ ^ \	The state of the s			and a second	Keep	MET OL 1116	tatte (nrst.)		
								Date					
	Date					·····	····	11				w	

Location Information for the Lazaretto






ARCH Home Search FAQ How To BHP Home PHMC Home

Return to Results Page

Site Name:	Lazaretto, The					
	Chambers Field (Seaplane Base)					
Other Name 2:						
National Register Status:	Listed					
	Wanamaker Ave. & 2nd St. (Essington)					
County:	Delaware					
Municipality:	Tinicum Township					
Resource type:	Building					
Year built:	1799					
Historic Functions & Subfunctions:	Function Subfunction Health Care Hospital					
Area of Significance:	Architecture Social/Humanitarian					
Style:	Georgian					
Architect(s):						
View the Application document(s) (*.pdf)	View NR Form					
Picture(s) of the Site:						
Click on the image	for a larger picture.					

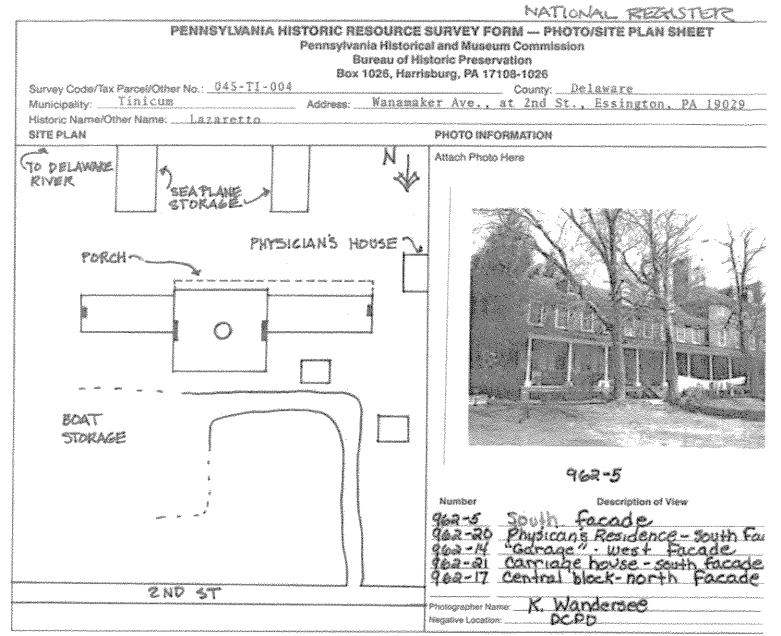
ARCH: Page 2 of 2



Contact Us at ra-arch@state.pa.us

Return to Results Page

Get Acrobat Reader



See reverse for additional instruction

F.10 Results of Historic Resource Noise Analysis

2006 Historic Plan D Noise Changes (45-60 dB)							
			BASELINE		PLAN D 2006 PLAN D 60-	DI ANI D 45	
NAME	COUNTY	STATE			65+ CHANGE 65 CHANGE		
NAME	COUNTY	SIAIL	2000	FLAN D 2006 (03+ CHANGE 03 CHANGE	60 CHANGE	DESCRIPTION OF SITE
Kreischer House	Richmond	New York	46.66775	51.32762		4.65987	An example of late Victorian (1875-1899) architecture and engineering.

2006 Historic Plan M Noise Chang	ges (65+ dB)						
NAN	ME COUNTY	STATE	BASELINE 2006			PLAN D 60- PLAN D 45 65 CHANGE 60 CHANG	
Lazaretto, The	Delaware	Pennsylvania	63.66456	66.50931	2.84475	2.84475	The Lazaretto: The first quarantine station in Philadelphia, this site housed sick people and infected cargo arriving in the City of Philadelphia. The Lazaretto is believed to be the only quarantine station left in the country.
Printzhof, The	Delaware	Pennsylvania	61.90678	65.67624	3.76946	3.76946	The Printzhof: Home and headquarters of Gov. Johan Printz from 1643-1653. The Printzhof was the first permanent white settlement in what became Pennsylvania. The significance of preservation is due to the site's relationship to the history of Sweden in America.

			BASELINE		PLAN D 2006	DI AN D CO	DI AN D 45	
NAME	COUNTY	STATE	2006	PLAN D 2006				
Belcher-Ogden House	Union	New Jersey	54.65287	62.63300		7.98013	7.98013	3 Belcher-Ogden Mansion: Built and owned by John Ogden, one of the first settlers in Elizabeth, in 1664. Owned by Governor Jonathan Belcher from 1751 1757.
BelcherOgden MansionPrice, BenjaminPriceBrittan Ho	Union	New Jersey	54.78794	62.82032		8.03238	8.03238	8 Belcher-Ogden Mansion: Built and owned by John Ogden, one of the first settlers in Elizabeth, in 1664. Owned by Governor Jonathan Belcher from 1751 1757.
Boxwood Hall	Union	New Jersey	54.35978	62.43688		8.0771	8.077	1 Boxwood Hall: Also known as the Elias Boudinot House. Constructed in the mix 18th century, this home has been used to entertain such figures as George Washington and Alexander Hamilton.
Elizabeth Station	Union	New Jersey	52.79493	61.29653		8.5016	8.5016	6 A stone and brick railroad station that was a transfer point between the Central, Reading and Baltimore & Ohio railroads.
First Presbyterian Church of Elizabeth	Union	New Jersey	53.50634	60.99302		7.48668	7.48668	8 Founded in 1664, the church is among the oldest in the United States. The church grounds were an important battle ground during the Revolutionary War.
Mid-Town Historic District	Union	New Jersey	52.39961 52.64320 52.95899 53.48675 53.95433 54.37698 54.48004	60.55605 60.79385 61.50426 60.60691 61.17517 61.87586 62.41737		8.15644 8.15065 8.54527 7.12016 7.22084 7.49888 7.93733	8.15065 8.54527 7.12016 7.22084	8
Printzhof, The	Delaware	Pennsylvania	61.90678	65.67624	3.76946	3.76946		The Printzhof: Home and headquarters of Gov. Johan Printz from 1643-1653. The Printzhof was the first permanent white settlement in what became Pennsylvania. The significance of preservation is due to the site's relationship to the history of Sweden in America.

2006 Historic Plan M Noise Changes (45-60 dB)									
NAME	COUNTY	STATE	BASELINE 2006		PLAN D 2006 PLAN D 60- F 65+ CHANGE 65 CHANGE 6	= ··· = ··•			
Alcorn, James, School	Philadelphia	Pennsylvania	46.68767	53.67051		6.98284 Late Gothic revival primary and secondary education school founded in 1877.			
Audenried, Charles Y., Junior High School	Philadelphia	Pennsylvania	46.67662	53.59385		6.91723 Colonial Revival school designed in the early 20th century by then superintendent Irwin Catharine.			
Belcher-Ogden House	Union	New Jersey	54.65287	62.63300	7.98013	7.98013 Belcher-Ogden Mansion: Built and owned by John Ogden, one of the first settlers in Elizabeth, in 1664. Owned by Governor Jonathan Belcher from 1751- 1757.			
BelcherOgden MansionPrice, BenjaminPriceBrittan House	Union	New Jersey	54.78794	62.82032	8.03238	 8.03238 Belcher-Ogden Mansion: Built and owned by John Ogden, one of the first settlers in Elizabeth, in 1664. Owned by Governor Jonathan Belcher from 1751- 1757. 			

NY/NJ/PHL Metropolitan Area Airspace Redesign EIS

Boxwood Hall	Union	New Jersey	54.35978	62.43688	8.0771	8.0771 Boxwood Hall: Also known as the Elias Boudinot House. Constructed in the mic 18th century, this home has been used to entertain such figures as George Washington and Alexander Hamilton.
Bridge in Ridley Park Borough	Delaware	Pennsylvania	46.25414	56.72491		10.47077 A road bridge constructed in the late 19th century.
Drexel Development Historic District	Philadelphia	Pennsylvania	46.23005	51.70950		5.47945 The Drexel Development Historic District: Created as examples of the typical Philadelphia row, it is made up of two small-scale developments. Both developments showcase superb examples of mid 19th century community development.
Elizabeth Station	Union	New Jersey	52.79493	61.29653	8.5016	8.5016 A stone and brick railroad station that was a transfer point between the Central, Reading and Baltimore & Ohio railroads.
First Presbyterian Church of Elizabeth	Union	New Jersey	53.50634	60.99302	7.48668	7.48668 Founded in 1664, the church is among the oldest in the United States. The church grounds were an important battle ground during the Revolutionary War.
Fowler, Charles N., House	Union	New Jersey	52.46164	58.81939		6.35775 Also known as the Vail-Deane School. A prestigious local school, still used today, and constructed in the mid-nineteenth century.
Garden Court Historic District	Philadelphia	Pennsylvania	45.65264	50.99481		5.34217 The Garden Court Historic District of University City: A 1920s district of Philadelphia, it's historical significance lies in the unique community
			45.68077	50.83628		5.15551 development. Designed to accommodate an automobile, the district contains
			45.71070	51.17753		5.46683 both low-income and wealthy living areas fairly close together, sometimes on
			45.73451	51.24107		5.50656 the same block.
			45.74972	50.94356		5.19384
			45.75165	51.18008		5.42843
			45.75276	50.80070		5.04794
			45.77076	51.20661		5.43585
			45.82801	51.36633		5.53832
			45.87207	51.35862		5.48655
			45.92872	51.17477		5.24605
			45.99981	51.12461		5.1248
			46.06175	51.71128		5.64953
			46.11431	51.65709		5.54278
Owner David Davids Control	District delication	D	46.22637	51.77343		5.54706
Grays Road Recreation Center	Philadelphia	Pennsylvania	47.11188	52.45469		5.34281
Hamilton Family Estate	Philadelphia	Pennsylvania	45.87448	51.55421		5.67973 Hamilton Family Estate: Part of a mid-19th century suburb of Philadelphia, the property once belonged to William Hamilton and his heirs. William Hamilton
			45.94598	51.46541		5.51943 was the landowner of much of West Philadelphia.
			46.08322	51.76279		5.67957
			46.13429	51.67285		5.53856
Landreth, David, School		Pennsylvania	47.84313	53.09901		5.25588 Constructed in the late 1800s, the Gothic building was used a school throughout most of the 20th century.
Leiper, Thomas, Estate	Delaware	Pennsylvania	43.39003	51.68102		8.29099 The Thomas Leiper Estate (circa 1785) located on Avondale Road is a nearly intact 18th century community that developed around the varied industrial and manufacturing activities of Thomas Leiper, merchant, inventor and patriot. The property has a great architectural integrity. The Joseph Sharpless House, "Wolley Stille," is located at the intersection of Harvey and Maple Roads. Built pre-1700 with expansions circa 1700, 1751, and 1916. A tunnel, since closed, once provide a surreptitious exit from the house; it was reputedly built in case of attack by Indians, and later, used in the Underground Railroad.
Liberty Hall	Union	New Jersey	51.38564 51.49287	57.80803 57.67141		6.42239 Liberty Hall: Built in 1772 for William Livingston, this house has been changed 6.17854 and added on to several times since. Livingston was elected the first Governor
Mid-Town Historic District	Union	New Jersey	52.39961	60.55605	8.15644	8.15644 Bounded by Broad, N. Broad, Dickinson, E. Grand, E. Jersey Sts., Commerce
Mid Town Historic District	Gillott	140W Jelsey	52.64320	60.79385	8.15065	8.15065 Place, Elizabeth Ave. and Martin L. King Plaza, Elizabeth sts. The district
			52.95899	61.50426	8.54527	8.54527 includes Elizabeth Station and the First Presbyterian Church.
			53.48675	60.60691	7.12016	7.12016 (550 acres, 115 buildings, 3 structures, 1 object)
			53.95433	61.17517	7.22084	7.22084
			54.37698	61.87586	7.49888	7.49888
			54.48004	62.41737	7.93733	7.93733
Morton Homestead	Delaware	Pennsylvania	49.50474	57.56112		8.05638 Swedish settlers had established a settlement along the Delaware River and Bayat the site of the Morton Homestead, the home of one of Pennsylvania's signers of the Declaration of Independence, John Morton.
Nothnagle, C. A., Log House	Gloucester	New Jersey	43.44838	50.98926		7.54088 C.A. Nothnagle Log House: The oldest log cabin in the United States, the C.A. Nothnagle House was supposedly built around 1638. The original house was constructed without the use of nails.
Old Main and Chemistry Building	Delaware	Pennsylvania	50.31756	55.49097		5.17341 A 1882 building built by John Curmp, located on the campus of Widner University.

Peirce, William S., School	Philadelphia Pennsylvania	47.15438	52.46883	5.31445 A late Gothic style school named after William Peirce. Peirce was an earnest advocate of emancipation, and was the counsel of the slave in nearly every fugitive-slave case that occurred in Philadelphia under the fugitive-slave act of 1850. In 1866 he became a judge of the court of common pleas in Philadelphia, which office he held by subsequent elections until his death.
Pinehurst Apartments	Philadelphia Pennsylvania	45.53938	50.64748	5.1081 The Pinehurst Apartments: A middle-class district of Western Philadelphia, Pinehurst Apartments were built in a grand scale, but were affordable. Although middle-class apartments in the area were fairly common, Pinehurst was unique due to it's monumental construction.
Ramcat Historic District	Philadelphia Pennsylvania	46.73930	51.92677	5.18747 Roughly bounded by Market, Twenty-third, and Bainbridge Sts., and RR yards Philadelphia, PA Also known as the Schuylkill Historic District. Early
		46.78252	51.83971	5.05719 Philadelphia records from the late 18th and early 19th century indicate that the
Smith, Walter George, School	Philadelphia Pennsylvania	47.70153	52.71875	5.01722 A school still in use today, named for Walter George Smith (1862-1924), lawyer, judge, President of the American Bar Association (1917), member of the American Committee for Armenian and Syrian Relief (1919),
St. Anthony de Padua Parish School	Philadelphia Pennsylvania	47.48309	52.90911	5.42602 St. Anthony's School was opened in September 1921 by Rev. Antonio Garritano. It operated for 50 years, closing after the graduation of the class of 1971.
U.S. Naval Home	Philadelphia Pennsylvania	46.73418	51.93507	5.20089 Naval Home: The United States Naval Asylum was the first home and hospital constructed in the U.S. for indigent and elderly naval personnel. The main hall
		46.95921 47.08913	52.39420 52.41579	5.43499 (Biddle Hall) is the most significant architectural resource of the Naval Home. 5.32666
University Avenue Bridge	Philadelphia Pennsylvania	46.77475	53.25052	6.47577 University Avenue Bridge: One of Philadelphia's only remaining drawbridges, the University Avenue Bridge was built by the nationally recognized Phillippe
		46.90700	53.14239	6.23539 Cret.
University of Pennsylvania Campus Historic District	Philadelphia Pennsylvania	46.51755	51.71616	5.19861 University of Pennsylvania Campus Historic District: This district is historically significant due to the fact that it has remained principally untouched by the
		46.55391	51.57418	5.02027 growth of the city around it. Retaining much of its original charm, the core of the
		46.81079	52.22987	5.41908 University remains fairly untouched by the sprawl that affects many other inner-
		47.06977	52.50470	5.43493 city colleges.
		47.58228	53.11710	5.53482
		47.78530	53.30521	5.51991
Vare, Edwin H., Junior High School	Philadelphia Pennsylvania	50.89101	55.89713	5.00612 A colonial revival style school constructed in the earl 20th century. The school is still in use today. Named for the second oldest brother of the Vare family, a family that dominated Philadelphia politics at the turn of the century.
Wayne, Anthony, School	Philadelphia Pennsylvania	48.27343	55.10542	6.83199 A late Gothic revival school built in the early 20th century. Named for Anthony Wayne (January 1, 1745 - December 15, 1796), a United States Army general and statesman. Wayne adopted a military career at the outset of the American Revolutionary War, where his military exploits and fiery personality quickly earned him a promotion to the rank of brigadier general.
West Philadelphia Streetcar Suburb Historic District	Philadelphia Pennsylvania	46.45789	51.46521	5.00732 West Philadelphia Streetcar Suburb Historic District: Evolving into it's current layout in the time period between 1850-1930, this district is distinctive from the areas around it due to its architectural style. Almost all American styles from the 1850's to 1930 have examples within this district.
West, Benjamin, Birthplace	Delaware Pennsylvania	43.46761	49.26603	5.79842 Located on the Swarthmore College Campus. Benjamin West (October 10, 1738 – March 11, 1820) was an Anglo-American painter of historical scenes around and after the time of the American Revolution. West is known for his large scale history paintings, which use expressive figures, colors and compositional schemes to help the spectator to identify with the scene represented.
Woodland Terrace	Philadelphia Pennsylvania	45.88604	51.72730	5.84126 Woodland Terrace: Built in 1861by Charles M.S. Leslie and designed by Samuel Sloan. Woodland Terrace is one of two remaining terraces built during "boom" period of West Philadelphia.
Woodlands, The	Philadelphia Pennsylvania	45.56655	51.46292	5.89637 The Woodlands features one of the most architecturally significant mansions in America, its Carriage House, and an active Rural Cemetery which was
		45.73573	52.09731	6.36158 incorporated in 1840. Andrew Hamilton purchased a 250-acre tract of land on
		46.27290	51.88308	5.61018 the outskirts of Philadelphia. The land holdings were inherited in 1747 by

2006 Historic Plan I NB Noise Changes (65+ dB)					
			BASELINE	PLAN D 2006 PLAN D 60- PLAN D 45-	
NAME	COUNTY	STATE	2006	PLAN D 2006 65+ CHANGE 65 CHANGE 60 CHANGE	DESCRIPTION OF SITE

NY/NJ/PHL Metropolitan Area Airspace Redesign EIS

Lazaretto, The	Delaware	Pennsylvania	63.66456	66.50944	2.84488	2.84488	The Lazaretto: The first quarantine station in Philadelphia, this site housed sick people and infected cargo arriving in the City of Philadelphia. The Lazaretto is believed to be the only quarantine station left in the country.
Printzhof, The	Delaware	Pennsylvania	61.90678	65.67638	3.7696	3.7696	The Printzhof: Home and headquarters of Gov. Johan Printz from 1643-1653. The Printzhof was the first permanent white settlement in what became Pennsylvania. The significance of preservation is due to the site's relationship to the history of Sweden in America.

2006 Historic Plan I NB Noise Changes (60-65 dB)								
NAME	COUNTY	STATE	BASELINE 2006	PLAN D 2006	PLAN D 2006 65+ CHANGE			
Belcher-Ogden House	Union	New Jersey	54.65287	62.62285		7.96998	7.96998	Belicher-Ogden Mansion: Built and owned by John Ogden, one of the first settlers in Elizabeth, in 1664. Owned by Governor Jonathan Belicher from 175 1757.
BelcherOgden MansionPrice, BenjaminPriceBrittan Ho	Union	New Jersey	54.78794	62.80950		8.02156	8.02156	Selcher-Ogden Mansion: Built and owned by John Ogden, one of the first settlers in Elizabeth, in 1664. Owned by Governor Jonathan Belcher from 175 1757.
Boxwood Hall	Union	New Jersey	54.35978	62.42467		8.06489	8.06489	Boxwood Hall: Also known as the Elias Boudinot House. Constructed in the mi 18th century, this home has been used to entertain such figures as George Washington and Alexander Hamilton.
Elizabeth Station	Union	New Jersey	52.79493	61.29572		8.50079	8.50079	A stone and brick railroad station that was a transfer point between the Central, Reading and Baltimore & Ohio railroads.
First Presbyterian Church of Elizabeth	Union	New Jersey	53.50634	60.98436		7.47802	7.47802	Prounded in 1664, the church is among the oldest in the United States. The church grounds were an important battle ground during the Revolutionary War.
Mid-Town Historic District	Union	New Jersey	52.39961 52.64320 52.95899 53.48675 53.95433 54.37698 54.48004	61.50416 60.60059 61.17182 61.87215 62.40734		8.15875 8.15093 8.54517 7.11384 7.21749 7.49517 7.9273	8.15093 8.54517	, 3
Printzhof, The	Delaware	Pennsylvania	61.90678	65.67638	3.7696	3.7696		The Printzhof: Home and headquarters of Gov. Johan Printz from 1643-1653. The Printzhof was the first permanent white settlement in what became Pennsylvania. The significance of preservation is due to the site's relationship to the history of Sweden in America.

2006 Historic Plan I NB Noise Changes (45-60 dB)						
			BASELINE		PLAN D 2006 PLAN D 60-	PI AN D 45-
NAME	COUNTY	STATE	2006		65+ CHANGE 65 CHANGE	
Alcorn, James, School	Philadelphia	Pennsylvania	46.68767	53.62664		6.93897 Late Gothic revival primary and secondary education school founded in 1877.
Audenried, Charles Y., Junior High School	Philadelphia	Pennsylvania	46.67662	53.54406		6.86744 Colonial Revival school designed in the early 20th century by then superintendent Irwin Catharine.
Belcher-Ogden House	Union	New Jersey	54.65287	62.62285	7.96998	7.96998 Belcher-Ogden Mansion: Built and owned by John Ogden, one of the first settlers in Elizabeth, in 1664. Owned by Governor Jonathan Belcher from 1751- 1757.
BelcherOgden MansionPrice, BenjaminPriceBrittan Ho	Union	New Jersey	54.78794	62.80950	8.02156	8.02156 Belcher-Ogden Mansion: Built and owned by John Ogden, one of the first settlers in Elizabeth, in 1664. Owned by Governor Jonathan Belcher from 1751- 1767.
Boxwood Hall	Union	New Jersey	54.35978	62.42467	8.06489	8.06489 Boxwood Hall: Also known as the Elias Boudinot House. Constructed in the mid 18th century, this home has been used to entertain such figures as George Washington and Alexander Hamilton.
Bridge in Ridley Park Borough	Delaware	Pennsylvania	46.25414	56.72519		10.47105 A road bridge constructed in the late 19th century.
Drexel Development Historic District	Philadelphia	Pennsylvania	46.23005	51.61258		5.38253 The Drexel Development Historic District: Created as examples of the typical Philadelphia row, it is made up of two small-scale developments. Both developments showcase superb examples of mid 19th century community development.
Elizabeth Station	Union	New Jersey	52.79493	61.29572	8.50079	8.50079 A stone and brick railroad station that was a transfer point between the Central, Reading and Baltimore & Ohio railroads.
First Presbyterian Church of Elizabeth	Union	New Jersey	53.50634	60.98436	7.47802	7.47802 Founded in 1664, the church is among the oldest in the United States. The church grounds were an important battle ground during the Revolutionary War.
Fowler, Charles N., House	Union	New Jersey	52.46164	58.81408		6.35244 Also known as the Vail-Deane School. A prestigious local school, still used today, and constructed in the mid-nineteenth century.
Garden Court Historic District Grays Road Recreation Center Hamilton Family Estate	Philadelphia	Pennsylvania Pennsylvania Pennsylvania	45.65264 45.68077 45.773451 45.73451 45.7457 45.75165 45.77076 45.82801 45.82801 45.92872 45.99981 46.06175 46.11431 46.22637 47.11188	51.17751 50.86800 51.11264 51.13750 51.29561 51.28226 51.08460 51.02463 51.63088 51.56921 51.67989		5.28108 The Garden Court Historic District of University City: A 1920s district of Philadelphia, it's historical significance lies in the unique community 5.08552 development. Designed to accommodate an automobile, the district contains 5.40418 both low-income and wealthy living areas fairly close together, sometimes on 5.443 the same block. 5.11828 5.36099 5.36674 5.4676 5.41019 5.15588 5.02482 5.56913 5.4549 5.45352 5.29629 A Colonial Revival structure built in the 1920s by John Windrim 5.61069 Hamilton Family Estate: Part of a mid-19th century suburb of Philadelphia, the
,	·	•	45.94598 46.08322 46.13429	51.38565 51.68288 51.58369		property once belonged to William Hamilton and his heirs. William Hamilton 5.43967 was the landowner of much of West Philadelphia. 5.59966 5.4494
Landreth, David, School	Philadelphia	Pennsylvania	47.84313	53.03902		5.19589 Constructed in the late 1800s, the Gothic building was used a school throughout most of the 20th century.
Leiper, Thomas, Estate	Delaware	Pennsylvania	43.39003	51.67911		8.28908 The Thomas Leiper Estate (circa 1785) located on Avondale Road is a nearly intact 18th century community that developed around the varied industrial and manufacturing activities of Thomas Leiper, merchant, inventor and patriot. The property has a great architectural integrity. The Joseph Sharpless House, "Wolley Stille," is located at the intersection of Harvey and Maple Roads. Built pre-1700 with expansions circa 1700, 1751, and 1916. A tunnel, since closed, once provide a surreptitious exit from the house; it was reputedly built in case of attack by Indians, and later, used in the Underground Railroad.
Liberty Hall	Union	New Jersey	51.38564 51.49287	57.81340 57.66571		6.42776 Liberty Hall: Built in 1772 for William Livingston, this house has been changed 6.17284 and added on to several times since. Livingston was elected the first Governor

Mid-Town Historic District	Union I	New Jersey	52.39961	60.55836	8.15875	8.15875 Bounded by Broad, N. Broad, Dickinson, E. Grand, E. Jersey Sts., Commerce
			52.64320	60.79413	8.15093	8.15093 Place, Elizabeth Ave. and Martin L. King Plaza, Elizabeth sts. The district
			52.95899	61.50416	8.54517	8.54517 includes Elizabeth Station and the First Presbyterian Church.
			53.48675	60.60059	7.11384	7.11384 (550 acres, 115 buildings, 3 structures, 1 object)
			53.95433	61.17182	7.21749	7.21749
			54.37698	61.87215	7.49517	7.49517
			54.48004	62.40734	7.9273	7.9273
Morton Homestead	Delaware I	Pennsylvania	49.50474	57.56128		8.05654 Swedish settlers had established a settlement along the Delaware River and Bayat the site of the Morton Homestead, the home of one of Pennsylvania's
Nothnagle, C. A., Log House	Gloucester I	New Jersey	43.44838	51.19995		signers of the Declaration of Independence, John Morton. 7.75157 C.A. Nothnagle Log House: The oldest log cabin in the United States, the C.A.
Notifiagle, C. A., Log House	Gloucestei	ivew Jersey	43.44636	31.19993		Nothnagle House was supposedly built around 1638. The original house was constructed without the use of nails.
Old Main and Chemistry Building	Delaware I	Pennsylvania	50.31756	55.49080		5.17324 A 1882 building built by John Curmp, located on the campus of Widner University.
Peirce, William S., School	Philadelphia I	Pennsylvania	47.15438	52.41917		5.26479 A late Gothic style school named after William Peirce. Peirce was an earnest
						advocate of emancipation, and was the counsel of the slave in nearly every fugitive-slave case that occurred in Philadelphia under the fugitive-slave act of 1850. In 1866 he became a judge of the court of common pleas in Philadelphia, which office he held by subsequent elections until his death.
Pinehurst Apartments	Philadelphia I	Pennsylvania	45.53938	50.59012		5.05074 The Pinehurst Apartments: A middle-class district of Western Philadelphia.
Therius Aparthetis	i illadelpilla l	i emisyivama	43.33330	30.33012		Pinehurst Apartments were built in a grand scale, but were affordable. Although middle-class apartments in the area were fairly common, Pinehurst was unique due to it's monumental construction.
Ramcat Historic District	Philadelphia I	Pennsylvania	46.73930	51.89294		5.15364 Roughly bounded by Market, Twenty-third, and Bainbridge Sts., and RR yards
						Philadelphia, PA Also known as the Schuylkill Historic District. Early
			46.78252	51.84316		5.06064 Philadelphia records from the late 18th and early 19th century indicate that the
Smith, Walter George, School	Philadelphia I	Pennsylvania	47.70153	52.71122		5.00969 A school still in use today, named for Walter George Smith (1862-1924), lawyer, judge, President of the American Bar Association (1917), member of the
St. Anthony de Padua Parish School	Philadelphia I	Donnovlyonio	47.48309	52.86053		American Committee for Armenian and Syrian Relief (1919), 5.37744 St. Anthony's School was opened in September 1921 by Rev. Antonio
St. Aninony de Padua Parish School	Priliadelprila	Pennsylvania	47.46309	52.00053		Garritano. It operated for 50 years, closing after the graduation of the class of 1971.
U.S. Naval Home	Philadelphia I	Pennsylvania	46.73418	51.89872		5.16454 Naval Home: The United States Naval Asylum was the first home and hospital constructed in the U.S. for indigent and elderly naval personnel. The main hall
			46.77672	51.79514		5.01842 (Biddle Hall) is the most significant architectural resource of the Naval Home.
			46.95921	52.34816		5.38895
			47.08913	52.36932		5.28019
University Avenue Bridge	Philadelphia I	Pennsylvania	46.77475	53.22083		6.44608 University Avenue Bridge: One of Philadelphia's only remaining drawbridges, the University Avenue Bridge was built by the nationally recognized Phillippe
University of Pennsylvania Campus Historic District	Philadelphia I	Dannauluania	46.90700 46.51755	53.10318 51.59547		6.19618 Cret. 5.07792 University of Pennsylvania Campus Historic District: This district is historically
University of Pennsylvania Campus Historic District	Philadelphia i	Pennsylvania	46.51755	51.59547		significant due to the fact that it has remained principally untouched by the
			46.81079	52.17335		5.36256 growth of the city around it. Retaining much of its original charm, the core of the
			47.06977	52.46074		5.39097 University remains fairly untouched by the sprawl that affects many other inner-
			47.58228	53.06956		5.48728 city colleges.
			47.78530	53.25525		5.46995
Wayne, Anthony, School	Philadelphia I	Pennsylvania	48.27343	55.02815		6.75472 A late Gothic revival school built in the early 20th century. Named for Anthony Wayne (January 1, 1745 - December 15, 1796), a United States Army general and statesman. Wayne adopted a military career at the outset of the American Revolutionary War, where his military exploits and fiery personality quickly earned him a promotion to the rank of brigadier general.
West, Benjamin, Birthplace	Delaware I	Pennsylvania	43.46761	49.25701		5.7894 Located on the Swarthmore College Campus. Benjamin West (October 10, 1738 – March 11, 1820) was an Anglo-American painter of historical scenes around and after the time of the American Revolution. West is known for his large scale history paintings, which use expressive figures, colors and compositional schemes to help the spectator to identify with the scene represented.
Woodland Terrace	Philadelphia I	Pennsylvania	45.88604	51.66559		5.77955 Woodland Terrace: Built in 1861by Charles M.S. Leslie and designed by Samuel Sloan. Woodland Terrace is one of two remaining terraces built during
Woodlands, The	Philadelphia I	Pennsylvania	45.56655	51.42541		"boom" period of West Philadelphia. 5.8586 The Woodlands features one of the most architecturally significant mansions in America, its Carriage House, and an active Rural Cemetery which was
			45.73573	52.08777		6.35204 incorporated in 1840. Andrew Hamilton purchased a 250-acre tract of land on
			46.27290	51.79145		5.51855 the outskirts of Philadelphia. The land holdings were inherited in 1747 by

2011 Historic Plan D Noise Changes (45-60 dB)						
			BASELINE	PI AN	D 2011 PLAN D 60- PLAN D 45-	
NAME	COUNTY	STATE			HANGE 65 CHANGE 60 CHANGE	DESCRIPTION OF SITE
Kreischer House	Richmond	New York	46.31633	51.49918	5.18285 /	An example of late Victorian (1875-1899) architecture and engineering.

NAME	COUNTY	STATE	BASELINE 2011	DI AN D 2011	PLAN D 2011 65+ CHANGE			DESCRIPTION OF SITE
Alcorn, James, School		Pennsylvania	45.76165	51.00778		05 CHANGE		Late Gothic revival primary and secondary education school founded in 1877.
Audenried, Charles Y., Junior High School	Philadelphia	Pennsylvania	45.65116	50.92050			5.26934	Colonial Revival school designed in the early 20th century by then superintendent Irwin Catharine.
Belcher-Ogden House	Union	New Jersey	54.17967	61.63975		7.46008	7.46008	Belcher-Ogden Mansion: Built and owned by John Ogden, one of the first settlers in Elizabeth, in 1664. Owned by Governor Jonathan Belcher from 1751 1757.
BelcherOgden MansionPrice, BenjaminPriceBrittan Ho	Union	New Jersey	54.30346	61.79693		7.49347	7.49347	Belcher-Ogden Mansion: Built and owned by John Ogden, one of the first settlers in Elizabeth, in 1664. Owned by Governor Jonathan Belcher from 1751 1757.
Boxwood Hall	Union	New Jersey	53.87683	61.49971		7.62288	7.62288	Boxwood Hall: Also known as the Elias Boudinot House. Constructed in the mi 18th century, this home has been used to entertain such figures as George Washington and Alexander Hamilton.
Bridge in Ridley Park Borough	Delaware	Pennsylvania	45.78777	54.81204			9.02427	A road bridge constructed in the late 19th century.
Elizabeth Station	Union	New Jersey	52.30797	60.59413		8.28616		A stone and brick railroad station that was a transfer point between the Central, Reading and Baltimore & Ohio railroads.
First Presbyterian Church of Elizabeth	Union	New Jersey	53.10662	60.13299		7.02637	7.02637	Founded in 1664, the church is among the oldest in the United States. The church grounds were an important battle ground during the Revolutionary War.
Fowler, Charles N., House	Union	New Jersey	51.78868	58.58442			6.79574	Also known as the Vail-Deane School. A prestigious local school, still used today, and constructed in the mid-nineteenth century.
Leiper, Thomas, Estate	Delaware	Pennsylvania	42.67556	49.96503			7.28947	The Thomas Leiper Estate (circa 1785) located on Avondale Road is a nearly intact 18th century community that developed around the varied industrial and manufacturing activities of Thomas Leiper, merchant, inventor and patriot. The property has a great architectural integrity. The Joseph Sharpless House, "Wolley Stille," is located at the intersection of Harvey and Maple Roads. Built pre-1700 with expansions circa 1700, 1751, and 1916. A tunnel, since closed, once provide a surreptitious exit from the house; it was reputedly built in case o attack by Indians, and later, used in the Underground Railroad.
Liberty Hall	Union	New Jersey	50.91132 51.07352	57.50921 57.58868				Liberty Hall: Built in 1772 for William Livingston, this house has been changed and added on to several times since. Livingston was elected the first Governor
Mid-Town Historic District	Union	New Jersey	51.87133	60.11093		8.2396		Bounded by Broad, N. Broad, Dickinson, E. Grand, E. Jersey Sts., Commerce
			52.06171	60.38912		8.32741		Place, Elizabeth Ave. and Martin L. King Plaza, Elizabeth sts. The district
			52.36369	60.98598		8.62229		includes Elizabeth Station and the First Presbyterian Church.
			53.11978 53.58964	59.74722 60.27197		6.68233	6.68233	(550 acres, 115 buildings, 3 structures, 1 object)
			53.99422	60.89386		6.89964	6.89964	
			54.01611	61.45972		7.44361	7.44361	
Morton Homestead	Delaware	Pennsylvania	48.73378	56.06425				Swedish settlers had established a settlement along the Delaware River and Bayat the site of the Morton Homestead, the home of one of Pennsylvania's signers of the Declaration of Independence, John Morton.
Nothnagle, C. A., Log House	Gloucester	New Jersey	42.73890	50.94142			8.20252	C.A. Nothnagle Log House: The oldest log cabin in the United States, the C.A. Nothnagle House was supposedly built around 1638. The original house was constructed without the use of nails.
Ogden House	Delaware	Pennsylvania	42.11617	47.86807			5.7519	This two and one-half story stone house was built 1740-46 on an original Penn land grant by the youngest son of David Ogden who came with Penn on the 'Welcome.' It retains many of the original 'Quaker' details; some windows have the original spoon glass and one has the original pegged frame; rafters are
West, Benjamin, Birthplace	Delaware	Pennsylvania	42.37857	48.95235			6.57378	pegged and marked with Roman numerals. Located on the Swarthmore College Campus. Benjamin West (October 10, 1738 – March 11, 1820) was an Anglo-American painter of historical scenes around and after the time of the American Revolution. West is known for his large scale history paintings, which use expressive figures, colors and compositional schemes to help the spectator to identify with the scene represented.

2011 Historic Plan I NB Noise Changes (45-60 dB and 60-65 of							
			BASELINE		PLAN D 2011 PLAN D 60-		
NAME Alcorn, James, School	COUNTY	STATE	2011 45.76165		65+ CHANGE 65 CHANGE		DESCRIPTION OF SITE
Alcorn, James, School	Philadelphia	Pennsylvania	45.76165	51.05605		5.2944 La	te Gothic revival primary and secondary education school founded in 1877.
Audenried, Charles Y., Junior High School	•	Pennsylvania	45.65116			su	plonial Revival school designed in the early 20th century by then perintendent Irwin Catharine.
Belcher-Ogden House	Union	New Jersey	54.17967	61.63696	7.45729		elcher-Ogden Mansion: Built and owned by John Ogden, one of the first ttlers in Elizabeth, in 1664. Owned by Governor Jonathan Belcher from 1751 57
BelcherOgden MansionPrice, BenjaminPriceBrittan Ho	Union	New Jersey	54.30346	61.79391	7.49045	7.49045 Be	elcher-Ogden Mansion: Built and owned by John Ogden, one of the first ttlers in Elizabeth, in 1664. Owned by Governor Jonathan Belcher from 1751
Boxwood Hall	Union	New Jersey	53.87683	61.49439	7.61756	7.61756 Bo 18	bxwood Hall: Also known as the Elias Boudinot House. Constructed in the mi th century, this home has been used to entertain such figures as George ashington and Alexander Hamilton.
Bridge in Ridley Park Borough	Delaware	Pennsylvania	45.78777	54.81167		9.0239 A ı	road bridge constructed in the late 19th century.
Elizabeth Station	Union	New Jersey	52.30797	60.58787	8.2799		stone and brick railroad station that was a transfer point between the Central, sading and Baltimore & Ohio railroads.
First Presbyterian Church of Elizabeth	Union	New Jersey	53.10662	60.12681	7.02019		ounded in 1664, the church is among the oldest in the United States. The urch grounds were an important battle ground during the Revolutionary War.
Fowler, Charles N., House	Union	New Jersey	51.78868	58.57721			so known as the Vail-Deane School. A prestigious local school, still used day, and constructed in the mid-nineteenth century.
Leiper, Thomas, Estate	Delaware	Pennsylvania	42.67556	49.96085		int ma pro "W pre on	ie Thomas Leiper Estate (circa 1785) located on Avondale Road is a nearly act 18th century community that developed around the varied industrial and anufacturing activities of Thomas Leiper, merchant, inventor and patriot. The operty has a great architectural integrity. The Joseph Sharpless House, folley Sille," is located at the intersection of Harvey and Maple Roads. Built e-1700 with expansions circa 1700, 1751, and 1916. A tunnel, since closed, ice provide a surreptitious exit from the house; it was reputedly built in case o ack by Indians, and later, used in the Underground Railroad.
Liberty Hall	Union	New Jersey	50.91132				perty Hall: Built in 1772 for William Livingston, this house has been changed
Mid-Town Historic District	Union	New Jersey	51.07352 51.87133 52.06171 52.36369 53.11978 53.58964 53.99422 54.01611	60.10509 60.38321 60.98061 59.74194 60.27161	8.23376 8.3215 8.61692 6.68197 6.90194 7.44049	8.23376 Bo 8.3215 Pla 8.61692 inc 6.62216 (55 6.68197 6.90194	d added on to several times since. Livingston was elected the first Governor unded by Broad, N. Broad, Dickinson, E. Grand, E. Jersey Sts., Commerce ace, Elizabeth Ave. and Martin L. King Plaza, Elizabeth sts. The district sludes Elizabeth Station and the First Presbyterian Church. 50 acres, 115 buildings, 3 structures, 1 object)
Morton Homestead	Delaware	Pennsylvania	48.73378	56.06430		Ba	wedish settlers had established a settlement along the Delaware River and iyat the site of the Morton Homestead, the home of one of Pennsylvania's iners of the Declaration of Independence, John Morton.
Nothnagle, C. A., Log House	Gloucester	New Jersey	42.73890	51.18520		8.4463 C./ No	A. Nothnagle Log House: The oldest log cabin in the United States, the C.A. othnagle House was supposedly built around 1638. The original house was instructed without the use of nails.
Ogden House	Delaware	Pennsylvania	42.11617	47.85375		5.73758 Th lar 'W the	iis two and one-half story stone house was built 1740-46 on an original Penn and grant by the youngest son of David Ogden who came with Penn on the elecome. It retains many of the original 'Quaker' details; some windows have e original spoon glass and one has the original pegged frame; rafters are gged and marked with Roman numerals.
West, Benjamin, Birthplace	Delaware	Pennsylvania	42.37857	48.94167		17 arc lar co	cated on the Swarthmore College Campus. Benjamin West (October 10, 38 – March 11, 1820) was an Anglo-American painter of historical scenes ound and after the time of the American Revolution. West is known for his ge scale history paintings, which use expressive figures, colors and impositional schemes to help the spectator to identify with the scene presented.

			DACE! INC		DIAN DOMA DIAN DOS	DI ANI DI 45	
NAME	COUNTY	STATE	BASELINE 2011		PLAN D 2011 PLAN D 60- 65+ CHANGE 65 CHANGE		DESCRIPTION OF SITE
Ackerman, David, House	Bergen	New Jersev	40,73362	45.84826	03+ CHANGE 03 CHANGE		A Colonial style settlement home constructed in the mid 18th century.
Ackerman-Demarest House	Bergen	New Jersey	40.42245	45.49981			A Colonial style settlement home constructed in the mid 18th century.
Ackerman-Van Emburgh, House	Bergen	New Jersey	40.78206	45.89922			Also known as Maple Homestead, an early settlement home in the Bergen area
	. 5.	,					Was also the site of a Revolutionary war skirmish.
Ackerson, John G., House	Bergen	New Jersey	36.55479	47.57023		11.01544	Private residence of the Ackerson family, the operators of the Campbell
							Wampum Mill.
Alcorn, James, School	Philadelphia	Pennsylvania	45.76165	52.00247		6.24082	Late Gothic revival primary and secondary education school founded in 1877.
Audenried, Charles Y., Junior High School	Philadelphia	Pennsylvania	45.65116	52.14438		6.49322	Colonial Revival school designed in the early 20th century by then
· · · · · · · · · · · · · · · · · · ·		*					superintendent Irwin Catharine.
Banta, John, House	Bergen	New Jersey	38.29390	47.17719			A settlement home constructed in the mid 18th century. Was also the site of a
Belcher-Ogden House	Union	New Jersey	54.17967	61.55030	7.37063		Revolutionary war skirmish. Belcher-Ogden Mansion: Built and owned by John Ogden, one of the first
Beicher-Ogden House	Union	New Jersey	54.17967	61.55030	7.37063		settlers in Elizabeth, in 1664. Owned by Governor Jonathan Belcher from 175
							1757.
BelcherOgden MansionPrice, BenjaminPriceBrittan Ho	Union	New Jersey	54.30346	61.71669	7.41323		Belcher-Ogden Mansion: Built and owned by John Ogden, one of the first
beioner Ogder Mansion Thoe, benjamin Thee Britain Ho	Official	ricw ocracy	04.00040	01.7 1003	7.41020		settlers in Elizabeth, in 1664. Owned by Governor Jonathan Belcher from 175
							1757.
Blauvelt-Demarest House	Bergen	New Jersey	38.47973	47.51625			Family home of one of the Bergen areas first leading g families. Constructed in
	· ·	•					the mid 18th century.
Boxwood Hall	Union	New Jersey	53.87683	61.37154	7.49471	7.49471	Boxwood Hall: Also known as the Elias Boudinot House. Constructed in the mi
							18th century, this home has been used to entertain such figures as George
Delder in Didler Ded Descript	Delemen	B	45 70777	FF 40000			Washington and Alexander Hamilton.
Bridge in Ridley Park Borough	Delaware	Pennsylvania	45.78777	55.18093		9.39316	A road bridge construed in the late 19th century.
Brookside	Morris	New Jersey	42.67491	47.72758		5.05267	Also known as Water Street. Bounded by Tingley Rd., E. and W. Main Sts.,
biookside	IVIOTTIS	New Jersey	42.07491	41.12130			Cold Hill Rd. and Cherry Ln., Mendham Township, Brookside. A multi-use area
							continuously utilized since the mid 18th century.
Cadmus House	Bergen	New Jersey	36.13083	45.55436			Cadmus House: One of around 200 Bergen County early stone homes, the
	9	,					Cadmus house was created sometime between 1804 and 1815.
Cary, Stephen, House	Morris	New Jersey	42.00139	47.31859		5.3172	A Federal-style house built in the early 19th century. Both the main dwelling ar
			42.20449	47.29248			many of the outbuildings remain intact.
Combs Hollow	Morris	New Jersey	41.14603	48.26793		7.1219	Combs Hollow Historic District: The Combs Hollow historic site provides
			41.17994	48.30310			historical significance based on its use as an iron mine and manufacturing
			41.76326	48.29949			starting in 1735.
			41.80747	48.35177		6.5443	
			41.87194	47.99271		6.12077	
			41.87808	48.16750		6.28942	
			41.91800	48.41335		6.49535	
			41.92294	48.32628		6.40334	
			41.99219	48.17262		6.18043	
			42.18367	47.92862		5.74495	
			42.39841	48.06226		5.66385	
			42.69540	47.74147		5.04607	
Cooper, Gen. Nathan, Mansion	Morris	New Jersey	40.11961	45.49882			The house of Gen. Cooper, the original owner and builder of the Cooper Mill,
							and an original deed from 1736 for the 331 acres now known as Milltown and Chester Borough.
Cooper, Thunise & Richard, House	Bergen	New Jersey	43,29869	50.45696			House constructed in the 1760s.
Debaun, Isaac, House	Bergen	New Jersey	37.58819	46.68366			Early 18th century stone house
Debaun-Demarest House	Bergen	New Jersey	44.04691	50.13616			Early 18th century house
Demarest House	Bergen	New Jersey	43.15895	49.97118			Demarest House (one of): The best surviving Bergen Dutch sandstone cottage.
	9	,					The house is actually the Paulinson Homestead, and has been named the Demarest House due to historical confusion.
DemarestBloomer House	Bergen	New Jersey	44.24735	50.01216			One in a series of houses erected by the Demarest family, a Huguenot family
	. 3.	/					who first colonized the Bergen area.
DesMarest, Jacobus, House	Bergen	New Jersey	44.07003	49.74745			One in a series of houses erected by the Demarest family, a Huguenot family
							who first colonized the Bergen area.
Drexel Development Historic District	Philadelphia	Pennsylvania	45.23795	50.54816			The Drexel Development Historic District: Created as examples of the typical
							Philadelphia row, it is made up of two small-scale developments. Both
							developments showcase superb examples of mid 19th century community
2			00.055	10.00=			development.
Durie, Garret, House	Bergen	New Jersey	38.95052	46.90739			The 18th century house of one of the founding families of Bergen.
Eckerson House	Bergen	New Jersey	33.53886	46.93897			The Eckerson House is thought to have originally been a one or a one-and-a-
							half story, side-gambreled Dutch Colonial home of rural tradition, which is typic for this area. The house was constructed in the late 18th century.

Elizabeth Station	Union	New Jersey	52.30797	60.28361	7.97564	7.97564 A stone and brick railroad station that was a transfer point between the Central
		-			7.57504	Reading and Baltimore & Ohio railroads.
First Presbyterian Church of Elizabeth	Union	New Jersey	53.10662	59.92142		6.8148 Founded in 1664, the church is among the oldest in the United States. The church grounds were an important battle ground during the Revolutionary War
Forshee-Van Orden House	Bergen	New Jersev	33,74675	47.46397		13.71722 Constructed in the mid 18th century.
Fowler, Charles N., House	Union	New Jersey	51.78868	58.87496		7.08628 Also known as the Vail-Deane School. A prestigious local school, still used today, and constructed in the mid-nineteenth century.
Garden Court Historic District	Philadelphia	Pennsylvania	44.36161	49.72145		5.35984 The Garden Court Historic District of University City: A 1920s district of Philadelphia, it's historical significance lies in the unique community
			44.37597	49.85697		5.481 development. Designed to accommodate an automobile, the district contains
			44.43380	49.76112		5.32732 both low-income and wealthy living areas fairly close together, sometimes on
			44.47024 44.49048	49.88591 50.07167		5.41567 the same block. 5.58119
			44.53388	50.14133		5.60745
			44.53698	50.09571		5.55873
			44.56559	50.12818		5.56259
			44.67442	50.28565		5.61123
			44.72174	50.29419		5.57245
			44.73851	50.18525		5.44674
			44.80358	50.18469		5.38111
			45.04914	50.57637		5.52723
			45.08800	50.53944		5.45144
			45.25670	50.59156		5.33486
Hamilton Family Estate	Philadelphia	Pennsylvania	44.79034	50.44806		5.65772 Hamilton Family Estate: Part of a mid-19th century suburb of Philadelphia, the property once belonged to William Hamilton and his heirs. William Hamilton
			44.83666	50.39468		5.55802 was the landowner of much of West Philadelphia.
			45.09076	50.60742		5.51666
Hillsdale Station	D	Mana Innana	45.11569 38.84576	50.54771 48.72162		5.43202
Holdrum-Van Houten House	Bergen Bergen	New Jersey New Jersey	34.00128	47.17046		9.87586 Constructed in 1870, a railroad station still in use today 13.16918 The plan of the house is the classic type of local Dutch architecture having a
Tiolidan-van Tiolien Tiolise	Dergen	New Jersey	34.00120	47.17040		broad façade aligned to catch the sun, topped with a gambrel roof and featurin a central hall flanked on both sides with living rooms to the front and bedrooms in the rear. The house was constructed in the 1770s.
Leiper, Thomas, Estate	Delaware	Pennsylvania	42.67556	50.99443		8.31887 The Thomas Leiper Estate (circa 1785) located on Avondale Road is a nearly intact 18th century community that developed around the varied industrial and manufacturing activities of Thomas Leiper, merchant, inventor and patriot. The property has a great architectural integrity. The Joseph Sharpless House, "Wolley Stille," is located at the intersection of Harvey and Maple Roads. Built pre-1700 with expansions circa 1700, 1751, and 1916. A tunnel, since closed, once provide a surreptitious exit from the house; it was reputedly built in case of attack by Indians, and later, used in the Underground Railroad.
Liberty Hall	Union	New Jersey	49.69333	54.76731		5.07398 Liberty Hall: Built in 1772 for William Livingston, this house has been changed
,			50.01378	55.68879		5.67501 and added on to several times since. Livingston was elected the first Governo
			50.91132	58.01211		7.10079 of the State of New Jersey. The house was renamed Ursino in the 1800s, but
			51.07352	57.51200		6.43848 was changed back to Liberty Hall in 1974 when it was declared a National
Media Armory	Delaware	Pennsylvania	42.40742	47.88293		5.47551 An armory is built for a military unit called the Cooper Rifles. It later houses Company M, 111th Infantry of Pennsylvania. The architecture has been described as Tudor Revival.
Mendham Historic District	Morris	New Jersey	41.34723	46.50313		5.1559 Roughly bounded by Halstead St. and Country Ln. on W. and E. Main St., Mountain Ave., Hilltop Rd. and Prospect St., Mendham Borough. The district has been in continuous use since the early 18th century.
Mid-Town Historic District	Union	New Jersey	51.87133	59.94622		8.07489 Bounded by Broad, N. Broad, Dickinson, E. Grand, E. Jersey Sts., Commerce
			52.06171	60.31937	8.25766	8.25766 Place, Elizabeth Ave. and Martin L. King Plaza, Elizabeth sts. The district
			52.36369	60.87447	8.51078	8.51078 includes Elizabeth Station and the First Presbyterian Church.
			53.11978	59.54288		6.4231 (550 acres, 115 buildings, 3 structures, 1 object)
			53.58964	60.14633	6.55669	6.55669
			53.99422	60.80863	6.81441	6.81441
Morton Homestead	Doloviere	Donnaulyania	54.01611	61.35566	7.33955	7.33955
MORON FIORIESTEAU	Delaware	Pennsylvania	48.73378	57.84922		9.11544 Swedish settlers had established a settlement along the Delaware River and Bayat the site of the Morton Homestead, the home of one of Pennsylvania's signers of the Declaration of Independence, John Morton.
Mount Arlington Historic District	Morris	New Jersey	37.47030	45.86419		8.39389 A historic district covering 270 acres and containing 15 historic structures. The
<u> </u>	· ·		37.48523	45.53055		8.04532 district is bounded by Howard Blvd., Edgemere and Windemere Aves.
			37.51787	45.89276		8.37489
Nothnagle, C. A., Log House	Gloucester	New Jersey	42.73890	51.16298		8.42408 C.A. Nothnagle Log House: The oldest log cabin in the United States, the C.A. Nothnagle House was supposedly built around 1638. The original house was constructed without the use of nails.

Ogden House	Delaware	Pennsylvania	42.11617	49.45351	7.33734 This two and one-half story stone house was built 1740-46 on an original Penn land grant by the youngest son of David Ogden who came with Penn on the Welcome. It retains many of the original 'Quaker' details; some windows have the original spoon glass and one has the original pegged frame; rafters are pegged and marked with Roman numerals.
Oradell Station	Bergen	New Jersey	42.75827	50.35856	7.60029 Now on the Pascack Valley Line, Oradell's Victorian station was originally constructed in 1890 on the former Erie RR's New Jersey-New York Line. The Victorian station was a train register station (telegraph call CD), located at the end of the double track from Hackensack.
Park Ridge Station	Bergen	New Jersey	36.26989	46.78518	10.51529 The Park Ridge station is among the original Victorian style Railroad Gothic stations on the Pascack Valley Line of the NJNYRR. Built by the people of Park Ridge in 1871 to entice the NJ&NY to extend beyond Hillsdale, with the condition that all trains stop there, it is still a vital commuter rail station and center of the community.
Perry, Peter D., House	Bergen	New Jersey	37.58819	46.68366	9.09547 The mid-18th century family home of the Perr family, one of the foremost families in the Bergen area.
Pinehurst Apartments	Philadelphia	Pennsylvania	44.15792	49.37559	5.21767 The Pinehurst Apartments: A middle-class district of Western Philadelphia, Pinehurst Apartments were built in a grand scale, but were affordable. Although middle-class apartments in the area were fairly common, Pinehurst was unique due to it's monumental construction.
Post, Peter P., House	Bergen	New Jersey	37.57859	48.25119	10.6726 An architecturally-significant home constructed in the mid 18th century.
Ralston Historic District	Morris	New Jersey	40.65002	46.74239	6.09237 The Ralston Historic District comprises a general store, neighboring homes, two mills and a cemetery. The Ralston General Store, built in 1785 by John Ralston as a store and base for his extensive trading business, houses a collection of 18th and 19th century home implements and tools arranged in a store setting. The site is open to the public.
Ringling, Alfred T., Manor	Morris	New Jersey	40.91616	46.05835	5.14219 The third of the Ringling brothers, the 28-room country estate of Alfred T. Ringling. Ringling, looking for somewhere to build his country estate, bought 1000 acres of Petersburg Pond and the surrounding land. The Rockaway River was dammed in two places partly to provide water for the circus animals.
Risley, Dr. Samuel D., House	Delaware	Pennsylvania	42.50560	48.01748	5.51188 Built 1877-1878 for Quaker, Elton Gifford, an executive with a Philadelphia dry-goods firm. Granite for the residence came from the quarry of J Howard Lewis in nearby Springfield township. Philadelphia physician, Dr. Risley, purchased the residence in 1886
Seven Chimneys	Bergen	New Jersey	40.59955	45.92063	5.32108 Also known as the Nicholas Zbariskie house, the house is an early 19th century house constructed by the grandson of Albert Zabriskie.
Terhune-Hopper House	Bergen	New Jersey	39.85865	45.10658	5.24793 A mid 18th century house.
Thompson, David, House	Morris	New Jersey	41.29249	46.50064	5.20815 A private residence constructed by Daniel Casey in the mid 18th century.
Thunderbird Lodge	Delaware	Pennsylvania	42.60175	47.92658	5.32483 Consists of 16 acres, 3 buildings, 1 structure, 1 object. Constructed by William Lightfoot Price in the Bungalow/Craftsman style
Townley, James, House	Union	New Jersey	49.76195	55.23069	5.46874 c. 1790 the house is an example of a late 18th, early 19th century farmhouse, it is particularly significant as one of the few extant period buildings eflective of the area's early rural character in what is now a predominantly urban environment.
University Avenue Bridge	Philadelphia	Pennsylvania	46.15276	51.39115	5.23839 University Avenue Bridge: One of Philadelphia's only remaining drawbridges, the University Avenue Bridge was built by the nationally recognized Phillippe Cret.
University of Pennsylvania Campus Historic District	Philadelphia	Pennsylvania	44.76629	49.84672	5.08043 University of Pennsylvania Campus Historic District: This district is historically significant due to the fact that it has remained principally untouched by the growth of the city around it. Retaining much of its original charm, the core of the University remains fairly untouched by the sprawl that affects many other innercity colleges.
Vaill, Edward W., House	Bergen	New Jersey	42.07230	49.91993	7.84763 Also known as Craftsman House #104, an example of Bungalow/Craftsman style constructed in the early 20th century.
Van Buskirk-Oakley House	Bergen	New Jersey	42.35279	50.36846	8.01567 A Greek revival home constructed in the early 19th century.
West, Benjamin, Birthplace	Delaware	Pennsylvania	42.37857	50.51292	8.13435 Located on the Swarthmore College Campus. Benjamin West (October 10, 1738 – March 11, 1820) was an Anglo-American painter of historical scenes around and after the time of the American Revolution. West is known for his large scale history paintings, which use expressive figures, colors and compositional schemes to help the spectator to identify with the scene represented.
Westervelt-Lydecker House	Bergen	New Jersey	37.85732	45.20870	7.35138 A settlement home constructed in the early 18th century.
Westlawn	Delaware	Pennsylvania	42.36865	49.03471	6.66606 Also known as the Charles Essing House, as Queen Anne style home built in the late 19th century.
WFIL Studio	Philadelphia	Pennsylvania	44.46442	49.50496	5.04054 The site of the American Bandstand broadcasts from 1952 through 1990.
Woodland Terrace	Philadelphia	Pennsylvania	44.85889	50.57568	5.71679 Woodland Terrace: Built in 1861by Charles M.S. Leslie and designed by Samuel Sloan. Woodland Terrace is one of two remaining terraces built during "boom" period of West Philadelphia.

NY/NJ/PHL Metropolitan Area Airspace Redesign EIS

Woodlands, The	Philadelphia Pennsylva	nia 44.43536	50.31938	5.88402 The Woodlands features one of the most architecturally significant mansions in America, its Carriage House, and an active Rural Cemetery which was
		44.71552	50.83240	6.11688 incorporated in 1840. Andrew Hamilton purchased a 250-acre tract of land on
		45.34949	50.64525	5.29576 the outskirts of Philadelphia. The land holdings were inherited in 1747 by
		45.66888	51.18592	5.51704 Hamilton's grandson, William, who also had a passion for architecture and
Wortendyke Barn	Bergen New Jersi	ey 36.23517	47.71183	11.47666 The barn, in addition to its attending red sandstone farmhouse across the street, is all that remains of the Wortendyke Farm which originally covered over 460 acres in northeastern Bergen County in the town of Pascack, now called Park Ridge. The main feature of the museum is the barn building, an outstanding example of the vernacular architecture referred to as a "New World Dutch Barn."
Wortendyke, Frederick, House	Bergen New Jerse	ey 37.41495	48.23242	10.81747 A 18th century red sandstone farmhouse on the ground of the Wortendyke
		38.03145	48.19991	10.16846 Barn.
Zabriskie, Albert J., Farmhouse	Bergen New Jerse	ey 41.63179	46.85455	5.22276 The original family house of the Zabriskie family, a 18th century family of wealthy fur traders.
Zabriskie, Nicholas, House	Bergen New Jerse	ey 40.61540	45.95369	5.33829 Also known as seven chimney, a early 19th century house constructed by the grandson of Albert Zabriskie.