

High Grade Gold Zone <u>Mt</u> Remarkable

Australian Securities Exchange Announcement

28/06/18

High Grade Gold Results

- Visible gold and high-grade assay results returned from eastern most drill line at Trudi main prospect, close spaced RC grid drilling:
 - 2m @ 16.78g/t Au including 1m @ 31.80g/t Au from 15m in KMRC115.
- High grade drill result from the deepest grid hole where interpretation of historic drilling indicated low grade mineralisation:
 - 10m @ 1.53g/t Au including 1m @ 9.33g/t Au from 60m in KMRC114
- Visible Gold observed in first diamond hole at the Trudi Main, eastern high-grade zone.

King River Copper Ltd (ASX:KRC) is pleased to announce that its RC and diamond drill programme is continuing to return high-grade gold results from the current grid drilling on the Trudi Vein, at the Mt Remarkable Project (200km south of Kununurra). These results are subsequent to previously announced visible gold intersections of 4m @ 113.29/t Au including 1m at 346g/t Au from KMRC0078 and 3m @ 34.8g/t Au including 1m @ 50.5g/t Au from KMRC0077 (KRC ASX announcement 4/6/18) and the very high-grade results announced 20/6/18.

Twelve samples from 2 holes were flown to Perth for priority analysis due to strong indications of mineralization and the importance of their location:

- Visible gold was observed during panning of a sample (15-16m) from RC hole KMRC115 (Figure 1) on the eastern most drill line at Trudi Vein grid drilling,
- High silver and copper was returned from niton analysis of samples in deeper hole KMRC114 suggesting possible higher-grade gold mineralisation.

Significant initial results have been returned with 2m @ 16.78g/t Au including 1m @ 31.80g/t Au from 15m for KMRC115 and 10m @ 1.53g/t Au including 1m @ 9.33g/t Au from 60m for KMRC114. Nearly all samples were mineralized (>0.1g/t Au) and intersections may be wider when the remainder of the assays are analysed.




Figure 1 (a) & (b) Photo of visible gold observed in first diamond hole (scale 1mm per bar), (c)- Gold tail in pan from KMRC0115: 15 to 16m (approx. 1kg of RC material panned).



The high-grade result from KMRC115 is a continuation to the very high-grade gold zone announced 4/6/18 and 20/6/18 and is still open to the east and at depth (with assays pending for the deeper holes on the same section - Figure 2). This new very high value of 31.8g/t Au and the presence of a significant visible gold tail in the pan show that the grade has increased from the previous section where the highest value returned was 19.30g/t Au in KMRC0083.

The high-grade result (9.33g/t Au) from deeper hole KMRC114 (Figure 2 and 3) is a newly identified high grade zone, close to where historic drilling returned broad lower grade mineralisation (06WRC60: 21m @ 0.97g/t Au). This new high-grade result shows that high grade zones are continuing to occur at depth within an overall broad lower grade mineralized envelope. This new high-grade zone is open to the east and at depth on an easterly plunge.

The result from these two RC holes is very encouraging demonstrating that high grade mineralization can be present even where interpretation of broad spaced historic drilling has implied lower grade mineralisation. KRC now strongly believes that continued close spaced testing of other areas on the Trudi Vein will reveal additional new high-grade gold shoots. Also it is interpreted that the overall trend of mineralization follows the intersection of the Grahame vein, another mineralized quartz adularia vein, with the Trudi Vein. This trend is untested by historical drilling beyond the main zone (Figure 4).

Exploration RC drilling is planned to track both the Grahame and the Trudi vein to the east (see new drill intersection of a 38m quartz adularia structure – assays pending; ASX announcement 12/6/18) and then test the intersection zone as it plunges to the east (Figure 4). The closer spaced grid drilling will continue to be extended along the known high-grade trends as well as testing for new zones.

Diamond drilling has commenced and will continue over the next month. The first hole has been completed with visible gold observed in HQ3 drill core between 24.4m to 25m in a 4m quartz adularia structure with disseminated chalcocite, chalcopyrite and malachite (Figure 1). The hole was designed to provide structural information on the previously announced high grade drill intersection in KMRC00078 and was targeted just above and to the west of this intersection (Figure 2). Structural measurements and interpretation are underway, and samples will be cut and sent to Perth once the core has been analysed and logged.

Assay results are still pending for: 20 RC holes from the Trudi Grid (Figure 2), 5 exploration holes (including 3 drilled more than 120m east of the main Trudi grid drilling - Figure 4), 11 RC grid drill holes on the Northern Gemma vein and the first diamond drill hole.



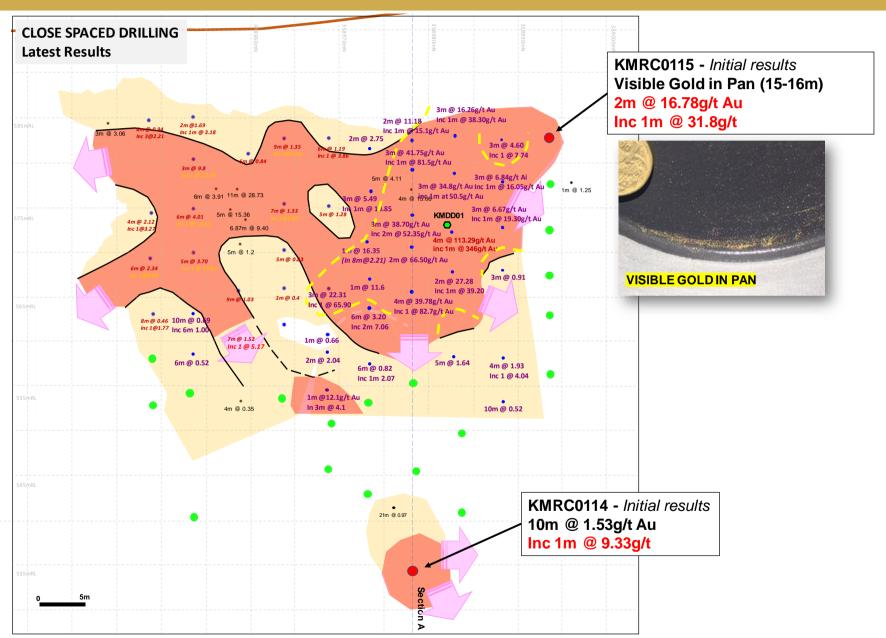


Figure 2: Long Projection, looking north, of Trudi high grade area targeted by close spaced drilling: new very high grade down hole intersects (in text boxes), drilled holes (blue dots), holes with assays pending (green dots), diamond drill hole – green hexagon, > 10 gram metre of gold (red polygon), yellow – 1gram metre.



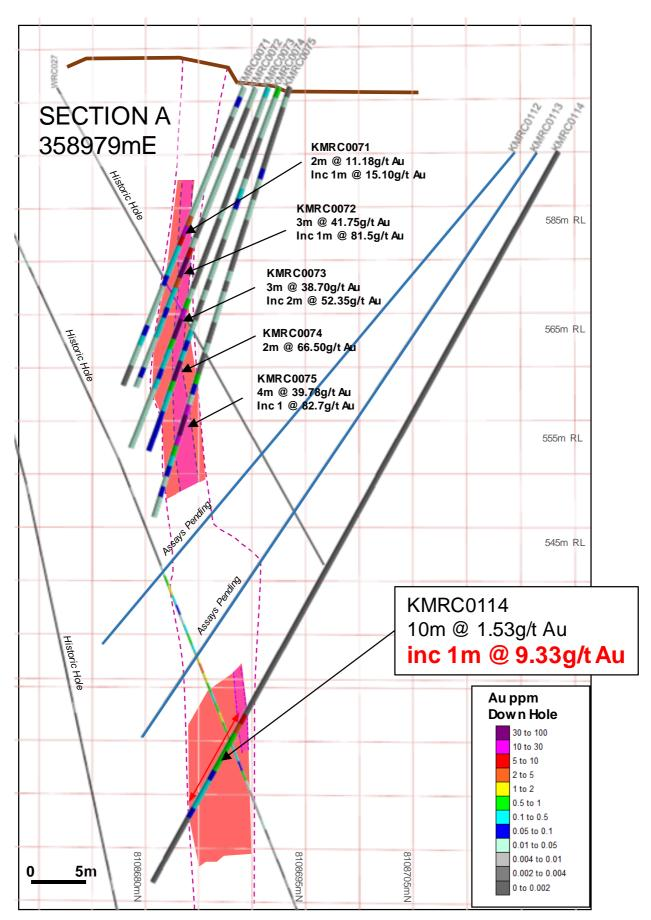


Figure 3 Figure 1 Cross Section- 358979mE, looking west, showing new high grade gold result for KMRC0114. Pink zone >5g/t, red >0.1g/t Au, dashed line broad structure.



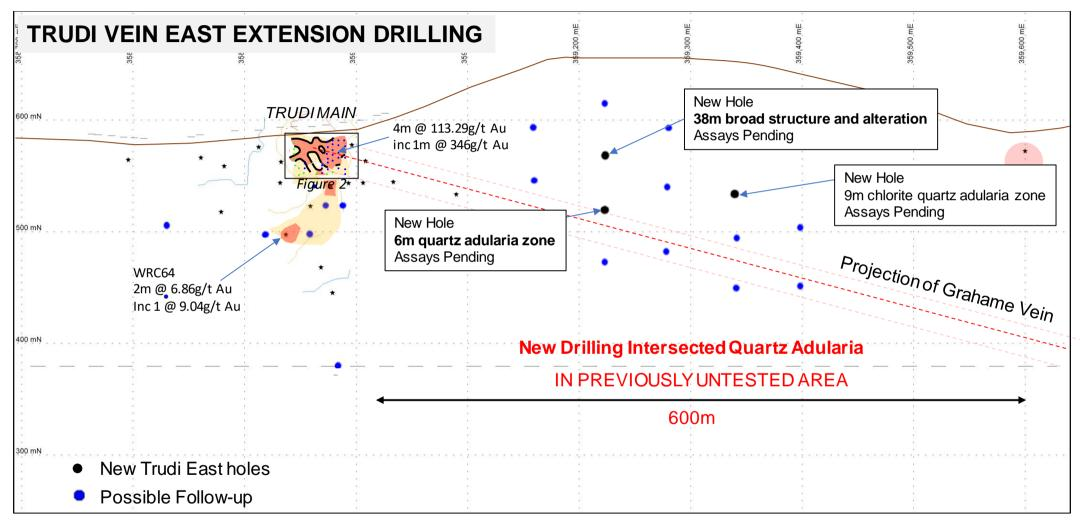


Figure 4: Long Projection, looking north, showing know extents of the Trudi Vein with Trudi high grade area currently being grid drilled (black box – figure 3) and intersection with Grahame Vein plunging to east. Intersections to east previously announced in KRC ASX announcement 12/6/18.

.



Background

The Mt Remarkable Project is located 200km south west of Kununurra in the East Kimberley, Western Australia, and is 100% owned by KRC.

KRC completed two Reverse Circulation ("RC") drill programmes at Mt Remarkable in 2017, totaling 2,130m with results reported on the 29th October 2017, 10th, 21st and 27th November 2017, and 20 December 2017.

Drilling at the Trudi vein confirmed historical high grade drill intersects (such as historic intersection of 5m at 15.4g/t, see KRC:ASX 5 April 2016 release) with one scissor hole returning 11m at 27.9g/t Gold (Au) including 1m @ 90.7g/t Au from RC hole KMRC026 and also with high grade results from two twin holes which returned 5m @ 4.11g/t Au including 1m @ 16.9g/t Au (KRRC0027) and 4m @ 5.72g/t Au including 1m @ 15.95g/t Au.

Other drilling results have now extended the main Trudi vein system to a potential strike length of nearly 1km with mineralised intersections obtained 600m to the east and 100m to the west of the original historical drilling. High grade mineralization (+5g/t) was also returned at the eastern part of the Gemma Veins, adjacent to areas of structural complexity with large vein widths. Gold mineralisation has also been intersected at other locations, including at the Grahame vein, an area west at the Catherine vein, and an intersection of mineralised veining near previously reported 30.8g/t Au rock chip sample.

Directors Comment

This strategy of close space drilling on the Trudi Vein is proving highly effective in the identification and delineation of high grade gold shoots.

KRC has formed the view that there is genuine potential for repeats of similar high grade gold shoots to be placed along the known ~1 km of mineralised strike at Trudi.

Evidence of structural changes some ~600 metres East of the Trudi main area, with a zone potentially widening to 25+ metres, is also most encouraging.

The next focus of the coming month will be to target zones along the Trudi Vein where the Grahame Vein is modelled to be in close proximity, as this is interpreted to be the control on bonanza type grades recorded to date.

Identifying high grade epithermal gold mineralisation, at such shallow depths, so early in this exploration program greatly enhances the prospectivity of the numerous other under-explored vein systems that KRC have mapped at and around Mt Remarkable.



Table 1: RC Drill Hole Location Details

Hole ID	Prospect	Drill Type	Easting MGA94 (m)	Northing MGA94 (m)	Elevation (m)	Dip (degrees)	Azimuth (degrees)	Depth (m)
KMRC0103	Trudi - Grid	RC	8108702	358949	593	-68	180	48
KMRC0104	Trudi - Grid	RC	8108703	358949	593	-70	180	60
KMRC0105	Trudi - Grid	RC	8108701	358954	593	-70	180	54
KMRC0106	Trudi - Grid	RC	8108702	358954	593	-72	180	66
KMRC0107	Trudi - Grid	RC	8108716	358964	590	-51	180	54
KMRC0108	Trudi - Grid	RC	8108715	358969	590	-53	180	60
KMRC0109	Trudi - Grid	RC	8108716	358970	590	-56	180	60
KMRC0110	Trudi - Grid	RC	8108714.5	358974	590	-53	180	54
KMRC0111	Trudi - Grid	RC	8108716.5	358974	590	-58	180	66
KMRC0112	Trudi - Grid	RC	8108714.5	358979	590	-50	180	60
KMRC0113	Trudi - Grid	RC	8108716.5	358979	590	-56	180	66
KMRC0114	Trudi - Grid	RC	8108718.5	358979	590	-61	180	78
KMRC0115	Trudi - Grid	RC	8108692	358994	596	-59	180	30
KMRC0116	Trudi - Grid	RC	8108693	358994	596	-64	180	30
KMRC0117	Trudi - Grid	RC	8108694	358994	596	-67	180	36
KMRC0118	Trudi - Grid	RC	8108695	358994	596	-69	180	42
KMRC0119	Trudi - Grid	RC	8108696	358994	596	-70	180	54
KMRC0120	Trudi - Grid	RC	8108697	358994	596	-72	180	60
KMRC0121	Trudi - Grid	RC	8108718	358984	590	-50	180	60
KMRC0122	Trudi - Grid	RC	8108720	358984	590	-55	180	72
KMDD001	Trudi - Grid	RC	8108699.5	358949	592	-52	180	27

Table 2: RC Down Hole Assay Intersections (>0.1g/t Au)

Holeld	Prospect	From	То	Interval	Au	Ag	As	Bi	Cu	Pb	Sb	Te
Units		m	m	m	ppm	ppm	ppm	ppm	ppm	ppm	ppm	ppm
KMRC0114	Trudi Grid	60	61	1	9.33	83.7	-5	-2	2090	438	-5	50
KMRC0114	Trudi Grid	61	62	1	2.75	10	-5	2	334	82	-5	-10
KMRC0114	Trudi Grid	62	63	1	0.602	3.9	-5	-2	125	44	-5	-10
KMRC0114	Trudi Grid	63	64	1	0.582	2.5	-5	2	113	36	-5	-10
KMRC0114	Trudi Grid	64	65	1	0.57	19	-5	2	330	83	-5	20
KMRC0114	Trudi Grid	65	66	1	0.882	58.1	-5	6	809	167	-5	40
KMRC0114	Trudi Grid	66	67	1	0.092	6.8	-5	-2	279	28	-5	-10
KMRC0114	Trudi Grid	67	68	1	0.124	9.3	-5	2	215	47	-5	10
KMRC0114	Trudi Grid	68	69	1	0.243	22.9	-5	-2	408	58	6	10
KMRC0114	Trudi Grid	69	70	1	0.157	11.9	-5	-2	80	20	5	-10
KMRC0114	Trudi Grid	70	71	1	0.055	6.5	-5	-2	43	4	-5	-10
KMRC0115	Trudi Grid	15	16	1	31.8	36.2	-5	2	175	22	-5	20
KMRC0115	Trudi Grid	16	17	1	1.76	15.6	-5	3	149	10	-5	10



Competent Persons Statement

The information in this report that relates to Exploration Results is based on information compiled by Ken Rogers and Andrew Chapman and fairly represents this information. Mr. Rogers is the Chief Geologist and an employee of the Company, and a member of both the Australian Institute of Geoscientists (AIG) and The Institute of Materials Minerals and Mining (IMMM), and a Chartered Engineer of the IMMM. Mr. Chapman is a Consulting Geologist contracted with the Company and a member of the Australian Institute of Geoscientists (AIG). Mr. Rogers has sufficient experience of relevance to the styles of mineralisation and the types of deposits under consideration, and to the activities undertaken, to qualify as a Competent Person as defined in the 2012 Edition of the Joint Ore Reserves Committee (JORC) Australasian Code for Reporting of Exploration Results, Mineral Resources and Ore Reserves. Mr Chapman and Mr. Rogers consent to the inclusion in this report of the matters based on information in the form and context in which it appears.



254 Adelaide Tce Perth WA 6000

PO Box Z5518, Perth WA 6831

PHONE: +61 (0)8 9221 8055 FAX: +61 (0)8 9325 8088 WEB: <u>www.kingrivercopper.com.au</u>



Appendix 1: King River Copper Limited Mt Remarkable Project JORC 2012 Table 1

The following section is provided to ensure compliance with the JORC (2012) requirements for the reporting of exploration results:

SECTION 1: SAMPLING TECHNIQUES AND DATA

Criteria	JORC Code explanation	Commentary
Sampling Techniques	iques specific specialised industry standard measurement tools appropriate to the minerals under investigation, such as down hole gamma sondes, or handheld XRF instruments, etc.). These examples should not be taken as limiting the broad meaning of sampling.	This ASX Release dated 28 June 2018 reports on KRC's 2018 Reverse Circulation ("RC") drill programme at the Company's Mt Remarkable Project. Historical Drilling Drill and assay data for historical drilling was sourced from annual mineral exploration reports downloaded through WAMEX and historical quarterly activity reports submitted to ASX by Northern Star Resources Ltd. Historical licences were E80/2427 and E80/4001
		For historical holes (WRC<001 – WRC<026) initial sample taken by spear with all significant results later riffle split.
		For historical holes (08WRC059<08WRC088) 3<5kg 1m samples taken direct from static cone splitter or 4m comps taken by spearing 1m samples. Field standards and duplicates inserted at regular intervals.
		No details on sampling are available on historical RC holes WRC027 – WRC058 or diamond core holes WCD01<02.
		Onsite XRF analysis is conducted on rock chip samples using a hand-held Niton XRF Model XL3T 950 Analyser. These results are only used for onsite interpretation and preliminary assessment subject to final geochemical analysis by laboratory assays.
		Current RC Programme
		RC Sampling: All samples from the RC drilling are taken as 1m samples. Samples are sent to ALS Laboratories in Perth for assaying.
		Appropriate QAQC samples (standards, blanks and duplicates) are inserted into the sequences as per industry best practice. Samples are collected using cone or riffle splitter. Geological logging of RC chips is completed at site with representative chips being stored in drill chip trays.
		Onsite XRF analysis is conducted on the fines from RC chips using a hand-held Niton XRF Model XL3T 950 Analyser. These results are only used for onsite interpretation and preliminary assessment subject to final geochemical analysis by laboratory assays. It is mentioned in the



Criteria	JORC Code explanation	Commentary
		text that gold was detected by the niton – actual values are not quoted and the results are used as an interpretive tool for further drill hole design. Detection of gold by the niton device is not considered reliable as it is possible that a mineral with similar characteristics was detected.
Sampling	Include reference to measures taken to ensure sample representivity	Historic RC Sampling:
Techniques (continued)	and the appropriate calibration of any measurement tools or systems used.	Drill and assay data for historical drilling was sourced from annual mineral exploration reports downloaded through WAMEX and historical quarterly activity reports submitted to ASX by Northern Star Resources Ltd. Historical licences were E80/2427 and E80/4001
		For historical holes (WRC<001 – WRC<026) initial sample taken by spear with all significant results later riffle split.
		For historical holes (08WRC059<08WRC088) 3<5kg 1m samples taken direct from static cone splitter or 4m comps taken by spearing 1m samples. Field standards and duplicates inserted at regular intervals.
		No details on sampling are available on historical RC holes WRC027 – WRC058 or diamond core holes WCD01<02.
		Historical Geological logging of RC is available in historic reports. Downhole surveys of dip and azimuth were taken as single shots by the driller with every 50 to 100m depending on depth of hole. The drill-hole collar locations were recorded using a hand held GPS, which has an accuracy of +/- 10m.
		Current RC Programme
		The RC drilling rig has a cone splitter built into the cyclone on the rig. Samples are taken on a one meter basis and collected directly from the splitter into uniquely numbered calico bags. The calico bag contains a representative sample from the drill return for that metre. This results in a representative sample being taken from drill return, for that metre of drilling. The remaining majority of the sample return for that metre is collected and stored in a green plastic bag marked with that specific metre interval. The cyclone is blown through with compressed air after each plastic and calico sample bag is removed. If wet sample or clays are encountered then the cyclone is opened and cleaned manually and with the aid of a compressed air gun.
		Geological logging of RC chips is completed at site with representative chips being stored in drill chip trays. Downhole surveys of dip and azimuth are conducted using a single shot camera every 50m to 100m to detect deviations of the hole from the planned dip and azimuth (every 10m for close spaced infill drilling. The drill-hole collar locations were recorded using a hand held GPS,



Criteria	JORC Code explanation	Commentary		
		which has an accuracy of +/- 10m. At a later date the drillhole collar may be surveyed with a DGPS to a greater degree of accuracy (close spaced infill drilling is pegged and picked up with DGPS).		
	Aspects of the determination of mineralisation that are Material to the Public Report.	RC Sampling: Sampling is done from the 1m splits in altered or mineralised rock and at 4m composites in unaltered/unmineralised rock.		
	In cases where 'industry standard' work has been done this would be relatively simple (e.g. 'reverse circulation drilling was used to obtain 1 m samples from which 3 kg was pulverised to produce a 30 g charge for fire assay'). In other cases more explanation may be required, such as where there is coarse gold that has inherent sampling problems. Unusual commodities or mineralisation types (e.g. submarine nodules) may warrant disclosure of detailed information.	KRC Samples are assayed by ALS Laboratory for multi <elements (inductively="" a="" acid="" analysis="" and="" assay="" assayed="" atomic="" au,="" being="" by="" coupled="" dependent="" digest="" either="" element="" emission="" fire="" followed="" for="" four="" grade="" icp<aes="" icp<aes.<="" icp<ms="" mass="" multi="" on="" or="" pd="" plasma="" processed="" pt="" ranges).="" spectrometry)="" spectroscopy)="" td="" using="" with=""></elements>		
		Laboratory QAQC procedures summary:		
		Following drying of samples at 85°C in a fan forced gas oven, material <3kg was pulverised to 85% passing 75µm in a LM<5 with samples >3kg passing through a 50:50 riffle split prior to pulverisation. Fire assay was undertaken on a 30g charge using lead flux Ag collector fire assay with aqua regia digestion and ICP <aes 0.25g="" a="" acid="" acids="" and="" combination="" completed="" determination="" digestion.="" element="" finish.="" for="" four="" hydrofluoric="" icp<aes="" icp<ms="" including="" instrumentation.<="" methodology="" multiple="" near="" of="" on="" td="" total="" undertaken="" using="" was="" with=""></aes>		
Drilling techniques	Drill type (e.g. core, reverse circulation, open <hole (e.g.="" air="" and="" auger,="" bangka,="" blast,="" core="" details="" diameter,="" etc.)="" hammer,="" rotary="" sonic,="" td="" triple<=""><td>Historic Drilling:</td></hole>	Historic Drilling:		
techniques	or standard tube, depth of diamond tails, face <sampling bit="" or="" other<="" td=""><td>Drill type was Reverse Circulation (RC) and Diamond Core (DC).</td></sampling>	Drill type was Reverse Circulation (RC) and Diamond Core (DC).		
	type, whether core is oriented and if so, by what method, etc.).	RC holes were drilled with a standard face sampling 5.5" RC hammer.		
		RC holes (WRC<001 – WRC<026) was drilled by Grovebrook Drilling using a GMC 150 rig mounted on a Mercedes Benz 4x4 model 1750l Unimog with a Ingersoll <rand (08wrc059<08wrc088)="" (1150="" 1800cfm="" 2100="" 3.5="" 350="" 400psi="" 500="" 750="" 800psi="" 825cfm="" <="" @="" a="" air="" and="" at="" board="" booster="" by="" cfm="" compressor="" cummins="" drilled="" drilling="" engine.="" flooded="" head="" holes="" horsepower="" hr="" hydco="" inch="" kl150="" ktta19="" ltd,="" model="" mounted="" oil="" on="" psi="" pty="" ranger="" rc="" research="" rig="" rig).<="" rods.="" rotary="" rpm="" screw="" services="" speed="" stage="" sullair="" td="" twin="" two="" used="" using="" was="" with=""></rand>		
		DC holes (NQ) were drilled by Orbit Drilling using a Toyota Landcruiser mounted rig.		
		Current RC Programme		
		The RC drilling uses a 140 mm diameter face hammer tool. High capacity air compressors on the		



Criteria	JORC Code explanation	Commentary
		drill rig are used to ensure a continuously sealed and high pressure system during drilling to maximise the recovery of the drill cuttings, and to ensure chips remain dry to the maximum extent possible.
Drill sample recovery	Method of recording and assessing core and chip sample recoveries and results assessed, Measures taken to maximise sample recovery and ensure representative nature of the samples. Whether a relationship exists between sample recovery and grade and whether sample bias may have occurred due to preferential loss/gain of fine/coarse material.	Historic Drilling: Sample quality of historical data is unknown however all quoted data has been checked against previous ASX reported tables and intersects by experienced KRC geologists. ASX and departmental reports were of a high standard demonstrating Northern Stars professional standards. Current RC Programme RC samples are visually checked for recovery, moisture and contamination. Geological logging is completed at site with representative RC chips stored in chip trays. Samples are collected using cone or riffle splitter. Geological logging of RC chips is completed at site with representative chips being stored in drill chip trays.
		To date, no detailed analysis to determine the relationship between sample recovery and grade has been undertaken for any drill program. This analysis will be conducted following any economic discovery. The nature of epithermal gold <silver<copper and="" any="" are="" bias="" competent="" considered="" due="" felsic="" gain.<="" host="" issue="" loss="" material="" mineralisation="" of="" or="" possible="" quartz="" reduce="" sample="" significantly="" td="" to="" veins="" volcanics="" within=""></silver<copper>
Logging	 Whether core and chip samples have been geologically and geotechnically logged to a level of detail to support appropriate Mineral Resource estimation, mining studies and metallurgical studies. Whether logging is qualitative or quantitative in nature. Core (or costean, channel, etc.) photography. The total length and percentage of the relevant intersections logged. 	Historic Drilling: Holes were geologically logged. KRC will make enquiries as to whether any historic chip trays were kept/stored. Current RC Programme Geological logging is carried out on all drill holes with lithology, alteration, mineralisation, structure and veining recorded. Logging of RC samples records lithology, mineralogy, mineralisation, structures (foliation), weathering, colour and other noticeable features. Selected chip trays recording mineralised intervals were photographed in both dry and wet form.
		All drill holes are geologically logged in full and detailed lithogeochemical information is collected



Criteria	JORC Code explanation	Commentary
		by the field XRF unit to help determine potential mineralised intersections. The data relating to the elements analysed is used to determine further information regarding the detailed rock composition and mineralised intervals.
Sub <sampling and="" preparation<="" sample="" td="" techniques=""><td> If core, whether cut or sawn and whether quarter, half or all core taken. If non<core, and="" dry.<="" etc.="" li="" or="" riffled,="" rotary="" sampled="" sampled,="" split,="" tube="" wet="" whether=""> For all sample types, the nature, quality and appropriateness of the sample preparation technique. Quality control procedures adopted for all sub<sampling li="" maximise="" of="" representivity="" samples.<="" stages="" to=""> Measures taken to ensure that the sampling is representative of the in situ material collected, including for instance results for field duplicate/second<half li="" sampling.<=""> Whether sample sizes are appropriate to the grain size of the material being sampled. </half></sampling></core,></td><td>Historic Drilling: KRC will make enquiries as to whether any historic chip trays/diamond trays were kept/stored. The sample type and method was of a high standard, and all data was checked against previously reported ASX announcements. The sample sizes are considered to be appropriate to correctly represent the gold<silver<copper (crms)="" (epithermal="" 35="" 75="" 78="" 9001:2008.<="" a="" aid="" also="" analytical="" and="" are="" assay="" at="" available.="" based="" be="" before="" being="" bias="" blank,="" blanks="" can="" certified="" chip="" chips="" client="" collected="" completed="" cone="" consistency="" consists="" core="" crms="" current="" diamond="" drill="" drilling="" dry="" duplicate="" duplicates.="" eliminate="" ensure="" entire="" errors,="" facility="" field="" fire="" for="" form.="" geological="" in="" includes="" including="" intersections="" introduced="" is="" iso="" logging="" lot="" material="" materials="" maximise="" maximising="" method="" method,="" methodology.="" microns="" mineralisation="" minimum="" mt="" multi-element="" no="" of="" on="" one="" or="" potential="" preparation="" procedures="" programme="" project="" pulverised="" qc="" quartz="" rc="" reference="" remarkable="" removes="" representative="" representivity="" riffle="" run="" sample="" samples="" samples.="" sampling="" sampling:="" significant="" site="" splitter="" stage.="" standards="" stored="" style="" sub-sample="" sub-sampling="" taken.="" td="" that="" the="" thickness="" this="" three="" to="" trays.="" two="" undertaken.="" up="" use="" using="" vein),="" when="" with=""></silver<copper></td></sampling>	 If core, whether cut or sawn and whether quarter, half or all core taken. If non<core, and="" dry.<="" etc.="" li="" or="" riffled,="" rotary="" sampled="" sampled,="" split,="" tube="" wet="" whether=""> For all sample types, the nature, quality and appropriateness of the sample preparation technique. Quality control procedures adopted for all sub<sampling li="" maximise="" of="" representivity="" samples.<="" stages="" to=""> Measures taken to ensure that the sampling is representative of the in situ material collected, including for instance results for field duplicate/second<half li="" sampling.<=""> Whether sample sizes are appropriate to the grain size of the material being sampled. </half></sampling></core,>	Historic Drilling: KRC will make enquiries as to whether any historic chip trays/diamond trays were kept/stored. The sample type and method was of a high standard, and all data was checked against previously reported ASX announcements. The sample sizes are considered to be appropriate to correctly represent the gold <silver<copper (crms)="" (epithermal="" 35="" 75="" 78="" 9001:2008.<="" a="" aid="" also="" analytical="" and="" are="" assay="" at="" available.="" based="" be="" before="" being="" bias="" blank,="" blanks="" can="" certified="" chip="" chips="" client="" collected="" completed="" cone="" consistency="" consists="" core="" crms="" current="" diamond="" drill="" drilling="" dry="" duplicate="" duplicates.="" eliminate="" ensure="" entire="" errors,="" facility="" field="" fire="" for="" form.="" geological="" in="" includes="" including="" intersections="" introduced="" is="" iso="" logging="" lot="" material="" materials="" maximise="" maximising="" method="" method,="" methodology.="" microns="" mineralisation="" minimum="" mt="" multi-element="" no="" of="" on="" one="" or="" potential="" preparation="" procedures="" programme="" project="" pulverised="" qc="" quartz="" rc="" reference="" remarkable="" removes="" representative="" representivity="" riffle="" run="" sample="" samples="" samples.="" sampling="" sampling:="" significant="" site="" splitter="" stage.="" standards="" stored="" style="" sub-sample="" sub-sampling="" taken.="" td="" that="" the="" thickness="" this="" three="" to="" trays.="" two="" undertaken.="" up="" use="" using="" vein),="" when="" with=""></silver<copper>
		Field duplicates were taken every 20 th sample for RC samples.



Criteria	JORC Code explanation	Commentary
		The sample sizes are considered to be appropriate to correctly represent the gold <silver (epithermal="" and="" at="" based="" consistency="" intersections="" methodology.<="" mineralisation="" of="" on="" project="" quartz="" sampling="" style="" td="" the="" thickness="" vein),=""></silver>
Quality of assay data and laboratory tests	The nature, quality and appropriateness of the assaying and laboratory procedures used and whether the technique is considered partial or total.	Historical holes (WRC<001 – WRC<032) 1 metre samples analysed using 50g lead collection with ICP Optical (Atomic) Emission. o Historical holes (WRD<001 – WRD<002) Samples analysed using 50g lead collection fire assay and analysed by flame Atomic Absorption Spectrometry and 25 gram Aqua <regia (08wrc059<08wrc088)="" (approximate)="" (atomic)="" (inductively="" (nitric,="" (so="" (wrc<033="" 1="" 40g="" 40gm="" 45="" a="" acid="" acids="" acids)="" acids.="" ag,="" als="" also="" analysed="" analysis="" analytical="" and="" aqua="" are="" as="" as,="" assay="" assayed="" at="" atomic="" au,="" ba,="" being="" bi,="" by="" certified="" coupled="" cu,="" current="" degrees="" dependent="" determined="" digest="" digested="" disc="" dried="" drill="" efficient="" either="" element="" emission="" emission.="" enhanced="" extraction="" extremely="" facility="" fe,="" field="" finished="" fire="" firing="" followed="" for="" four="" from="" gold.="" grade="" hg="" hg,="" historical="" holes="" hydrochloric="" hydrochloric,="" hydrofluoric="" hydrofluoric,="" icp="" icp<aes="" icp<aes.="" icp<ms="" icpms="" icpoes.="" in="" including="" inductively="" is="" iso<="" k="" laboratory="" mass="" metre="" minimum="" mixture="" mn,="" mo,="" multi="" multi<elements="" necessary="" nitric,="" not="" o="" of="" on="" only="" optical="" or="" partial="" pb,="" pd="" pd,="" perchloric="" plasma="" portion="" processed="" programme="" pt="" pt,="" pulverised="" pulveriser.="" ranges).="" rb,="" rc="" received="" refluxed="" regia="" regia.="" s,="" sample.="" samples="" sb,="" sorted,="" spectrometry="" spectrometry)="" spectroscopy)="" split="" sr,="" td="" te="" test="" th,="" the="" then="" this="" tl,="" to="" trace,="" u,="" ultra="" using="" vaporised)="" vibrating="" w,="" was="" were="" where="" with="" wrc<058)="" zn,="" –=""></regia>
	For geophysical tools, spectrometers, handheld XRF instruments, etc., the parameters used in determining the analysis including instrument make and model, reading times, calibrations factors applied and their derivation, etc.	9001:2008. A handheld XRF instrument (Niton XRF Model XL3T 950 Analyser) is used to systematically analyse the RC chips onsite. Reading time was 60 seconds. The instruments are serviced and calibrated at least once a year. Field calibration of the XRF instrument using standards is undertaken each day. It is mentioned in the text that gold was detected by the niton – actual



Criteria	JORC Code explanation	Commentary
		values are not quoted and the results are used as an interpretive tool for further drill hole design. Detection of gold by the niton device is not considered reliable as it is possible that a mineral with similar characteristics was detected.
	Nature of quality control procedures adopted (e.g. standards, blanks, duplicates, external laboratory checks) and whether acceptable levels of accuracy (i.e. lack of bias) and precision have been established.	RC Samples: Laboratory QA/QC involves the use of internal lab standards using certified reference material, blanks, splits and replicates as part of in house procedures. The Company will also submit an independent set of field duplicates (see above).
Verification of sampling and assaying	The verification of significant intersections by either independent or alternative company personnel.	RC Samples: Data entry carried out by field personnel thus minimizing transcription or other errors. Careful field documentation procedures and rigorous database validation ensure that field and assay data are merged accurately. Significant intersections are verified by the Company's Chief Geologist and Senior Consulting Geologist.
	The use of twinned holes.	KRC has conducted validation drilling of a selection of the historic holes including twin and scissor drilling.
Verification of	Documentation of primary data, data entry procedures, data verification,	Historic Drilling:
sampling and assaying (continued)	data storage (physical and electronic) protocols.	o All quoted data has been checked against previous ASX reported tables and intersections by experienced KRC geologists.
(0011111101011)		o Rigorous database validation ensures assay data are compiled accurately.
		o No adjustments have been made to the historic assay data.
		o WRD001 was drilled to twin WRC<018 with sampling produced similar grades. WRD002 was drilled near WRC<021 with grades also comparable to the RC equivalent.
		Current RC Programme
		Geological data was collected using handwritten log sheets and imported in the field onto a laptop detailing geology (weathering, structure, alteration, mineralisation), sampling quality and intervals, sample numbers, QA/QC and survey data. This data, together with the assay data received from the laboratory and subsequent survey data was entered into the Company's database.
	Discuss any adjustment to assay data.	No adjustments or calibrations will be made to any primary assay data collected for the purpose of reporting assay grades and mineralised intervals.
Location of data points	Accuracy and quality of surveys used to locate drill holes (collar and down <hole and="" estimation.<="" in="" locations="" mine="" mineral="" other="" resource="" surveys),="" td="" trenches,="" used="" workings=""><td>Historic Drilling o Holes pegged and picked up with hand held GPS 4<10m accuracy. End of hole down hole survey single shots were taken with an electronic multishot tool for most holes. Some holes were</td></hole>	Historic Drilling o Holes pegged and picked up with hand held GPS 4<10m accuracy. End of hole down hole survey single shots were taken with an electronic multishot tool for most holes. Some holes were



Criteria	JORC Code explanation	Commentary
		surveyed with a multishot camera. o All locations reported in GDA94 Zone 52. o Location of most drill holes checked by KRC during reconnaissance using hand held gps. Current RC Programme
		GPS pickups of exploration and step out drilling is considered adequate however infill drilling at the main Trudi vein requires more accurate pickups so a DGPS has been used. KRC has picked up historic and KRC holes with a sub metre accuracy DGPS.
	Specification of the grid system used.	All rock samples, drill collar and geophysical sample locations recorded in GDA94 Zone 52.
	Quality and adequacy of topographic control.	Historic Drilling: Topographic locations interpreted from GPS and DGPS pickups, DEMs and field observations (m RL). Some holes have no RL levels listed in the historic data and KRC will calculate these depths based on DEMs and later field observations/hole pickups.
		Current RC Programme Topographic locations interpreted from GPS pickups (barometric altimeter), DGPS pickups, DEMs and field observations. Adequate for first pass reconnaissance. Best estimated RLs were assigned during drilling and are to be corrected at a later stage. For infill drilling at the main Trudi vein DGPS pickups are used. KRC has picked up historic and KRC holes with a sub metre accuracy DGPS.
Data spacing	Data spacing for reporting of Exploration Results.	Historic Drilling:
and distribution		Sample spacing was based on expected target structure width, transported overburden, depth of weathering, expected depth of hole penetration and sectional horizontal coverage of each hole at 60 degrees dip.
		Current RC Programme
		The current close spaced drilling is on a 5m spaced vein intersection grid based on interpretation of structure. Exploration holes vary from 20m to 500m spacing.
	Whether the data spacing and distribution is sufficient to establish the degree of geological and grade continuity appropriate for the Mineral	Historic Drilling:
	Resource and Ore Reserve estimation procedure(s) and classifications applied.	Sample spacing was based on expected target structure width, transported overburden, depth of weathering, expected depth of hole penetration and sectional horizontal coverage of each hole at 60 degrees dip. Drilling at the Mt Remarkable Project is at the exploration stage and mineralisation and not yet appropriate for the Mineral Resource and Ore Reserve estimation procedure(s) and classifications to be applied.



Criteria	JORC Code explanation	Commentary
		Current RC Programme
		Drilling at the Project is at the exploration stage and mineralisation has not yet demonstrated to be sufficient in both geological and grade continuity appropriate for the Mineral Resource and Ore Reserve estimation procedure(s) and classifications to be applied.
	Whether sample compositing has been applied.	Historic Drilling:
		RC drill samples were taken at one metre lengths and adjusted where necessary to reflect local variations in geology or where visible mineralised zones are encountered, in order to preserve the samples as representative.
		Current RC Programme
		RC drill samples are taken at one metre lengths and adjusted where necessary to reflect local variations in geology or where visible mineralised zones are encountered, in order to preserve the samples as representative.
Orientation of	lata in relation possible structures and the extent to which this is known, considering the deposit type.	Historic Drilling:
data in relation to geological structure		The drill holes were drilled at an angle of -60 degrees (unless otherwise stated) on an azimuth designed to intersect the modelled mineralised zones at a near perpendicular orientation. However, the orientation of key structures may be locally variable.
		Current RC Programme
		The drill holes are drilled at an angle from -50 to 74 degrees (unless otherwise stated) on an azimuth designed to intersect the modelled mineralised zones at a near perpendicular orientation. However, the orientation of key structures may be locally variable and any relationship to mineralisation has yet to be identified.
	If the relationship between the drilling orientation and the orientation of key mineralised structures is considered to have introduced a sampling bias, this should be assessed and reported if material.	No orientation based sampling bias has been identified in the data to date.
Sample security	The measures taken to ensure sample security.	KRC Samples: Chain of Custody is managed by the Company until samples pass to a duly certified assay laboratory for subsampling and assaying. The rock chip and RC sample bags are stored on secure sites and delivered to the assay laboratory by the Company or a competent agent. When in transit, they are kept in locked premises. Transport logs have been set up to track the progress of samples. The chain of custody passes upon delivery of the samples to the assay laboratory.
		Library samples collected and slabbed to allow resampling and further analysis where required during and after the wet season. Pulps will be stored until final results have been fully interpreted.



Criteria	JORC Code explanation	Commentary
		Historic Samples: o Sample security is not discussed in the historic data/reports, however all quoted data has been checked against previous ASX reported tables and intersections by experienced KRC geologists. A well knc-was used for analysis.
Audits or Reviews	The results of ay audits or reviews of sampling techniques and data.	Sampling techniques and procedures are regularly reviewed internally, as is data. To date, no external audits have been completed on the drilling programme.



SECTION 2: REPORTING OF EXPLORATION RESULTS

Criteria	JORC Code explanation	Commentary
Mineral tenement and land tenure status	Type, reference name/number, location and ownership including agreements or material issues with third parties such as joint ventures, partnerships, overriding royalties, native title interests, historical sites, wilderness or national park and environmental settings. The security of the tenure held at the time of reporting along with any known impediments to obtaining a licence to operate in the area.	The Mt Remarkable Project consists of ten tenements, granted exploration licence E80/5007 and nine applications (E80/5133, E80/5176<5178, E80/5192<5196), 100% owned by Speewah Mining Pty Ltd (a wholly owned subsidiary of King River Copper Limited). The granted licence is located 200km SW of Kununurra in the NE Kimberley. The granted tenement is in good standing and no known impediments exist. It is within the Yurriyangem Taam native title claim area (WC2010/13). Speewah Mining also holds tenements within the Speewah Dome to the north
Exploration done by other parties	Acknowledgment and appraisal of exploration by other parties.	Exploration by previous holders is listed in the 'other substantive exploration' section of this table. Historical licences were E80/2427 and E80/4001.
		o Ashton JV (1974<1983) – Kimberlite exploration including stream sediment sampling. Several kimberlites identified in the region outside current tenement.
		o Uranerz Australia Ltd (1980 to 1982) – Uranium/Base Metal Exploration including stream sampling, geological mapping, ground magnetics and radiometry. Middleton Prospect (Cu <pb<mo) (ne="" identified="" new="" of="" portion="" td="" tenement).<=""></pb<mo)>
		o Hunter Resources (1988<1991) – Gold exploration including BLEG stream sampling, no anomalous values.
		o Panorama Resources NL (1993<1998) – Kimberlite/Base Metal and Gold exploration including stream, rock chip and RC drilling. 6 RC holes at Middleton Prospect (within current tenement) with no significant gold. Rock Chip sampling along strike at Middleton had no anomalous gold however one sample assayed 64ppm Ag, 8.38% Cu 600m north of Middleton.
		o Northern Star Resources were the last holders of the ground (2003<2009) – see the 'other substantive exploration' section of this table.
Geology	Deposit type, geological setting and style of mineralisation.	Exploration is targeting low to intermediate sulphidation epithermal gold <silver<copper and="" cu<au="" exist="" for="" gold="" grade="" high="" in="" kimberly="" level="" litho<structural="" mineralisation="" ne="" porphyry="" potential="" proterozoic="" rocks.="" shallow="" structural="" systems="" targets="" td="" the="" traps.<="" within=""></silver<copper>
Drill hole Information	A summary of all information material to the understanding of the exploration results including a tabulation of the following information for all Material drill holes: o easting and northing of the drill hole collar	Drill information reported in this announcement relates to KRC's 2018 RC drilling and is presented in Tables 1-2 and Figures 1 to 4.



Criteria	JORC Code explanation	Commentary
	 elevation or RL (Reduced Level – elevation above sea level in metres) of the drill hole collar dip and azimuth of the hole down hole length and interception depth hole length. If the exclusion of this information is justified on the basis that the information is not Material and this exclusion does not detract from the understanding of the report, the Competent Person should clearly explain why this is the case. 	
Data aggregation methods	In reporting Exploration Results, weighting averaging techniques, maximum and/or minimum grade truncations (e.g. cutting of high grades) and cut <off and="" are="" be="" grades="" material="" should="" stated.<="" td="" usually=""><td> o Intersections calculated using a weighted average of grade vs metres. o All single metre assays also quoted. o No metal equivalent calculations used. o No upper cuts used in intersection calculations. </td></off>	 o Intersections calculated using a weighted average of grade vs metres. o All single metre assays also quoted. o No metal equivalent calculations used. o No upper cuts used in intersection calculations.
	Where aggregate intercepts incorporate short lengths of high grade results and longer lengths of low grade results, the procedure used for such aggregation should be stated and some typical examples of such aggregations should be shown in detail.	The RC downhole drill intersects in this report have been reported as averages of the interval >0.1g/t Au and up to 2m of internal waste. Where high grades are included in an interval then they are quoted as 'including'. Individual sample results for each intersection that is listed are given in Table 2.
	The assumptions used for any reporting of metal equivalent values should be clearly stated.	No metal equivalent values are used for reporting exploration results.
Relationship between mineralisation widths and intercept lengths	These relationships are particularly important in the reporting of Exploration Results. If the geometry of the mineralisation with respect to the drill hole angle is known, its nature should be reported. If it is not known and only the down hole lengths are reported, there should be a clear statement to this effect (e.g. 'down hole length, true width not known').	o Down hole widths have been quoted in this report. Main targeted structures are sub vertical meaning true widths will be approximately 1/2 to 2/3rds of the quoted width. o Drill holes were drilled perpendicular to structure strike where possible. o Mt Remarkable is a newly acquired project and a full interpretation of the respective prospects is still yet to be done. KRC believes that additional high grade targets will be revealed with further drilling and after a full geological review of the project is completed.
Diagrams	Appropriate maps and sections (with scales) and tabulations of intercepts should be included for any significant discovery being reported These should include, but not be limited to a plan view of drill hole collar locations and appropriate sectional views.	Section and Long Projections are included in the body of the ASX Release: Figures 2 &4 long projection showing location of close spaced drilling on the main Trudi Vein, Figure 3 cross section showing holes with results from the current close spaced drill programme.
Balanced reporting	Where comprehensive reporting of all Exploration Results is not practicable, representative reporting of both low and high grades and/or widths should be practiced to avoid misleading reporting of Exploration Results.	Reports on recent exploration can be found in ASX Releases that are available on our website at www.kingrivercopper.com.au . The exploration results reported are representative of the mineralisation style with grades and/or widths reported in a consistent manner.
Other substantive exploration data	Other exploration data, if meaningful and material, should be reported including (but not limited to): geological observations; geophysical survey results; geochemical survey results; bulk samples – size and method of treatment; metallurgical test results; bulk density, groundwater, geotechnical and rock characteristics; potential deleterious or contaminating substances.	The last holders of the ground were Northern Star Resources Ltd who initially were exploring the tenement as a private company in 2002<2003. Northern Star Resources were listed as an ASX company in 2004 and from 2004<2009 undertook airborne magnetics and radiometric surveys, GAIP and DDIP geophysical surveys, soil/stream sediment/rock chip sampling. Also three phases of RC drilling were completed, and two diamond core holes were drilled. Towards the end of their tenure Northern Star employed a consultant geologist to review the project.



Criteria	JORC Code explanation	Commentary
Further work	The nature and scale of planned further work (e.g. tests for lateral extensions or depth extensions or large <scale and="" areas="" areas,="" clearly="" commercially="" diagrams="" drilling="" drilling).="" extensions,="" future="" geological="" highlighting="" including="" information="" interpretations="" is="" main="" not="" of="" possible="" provided="" sensitive.<="" step<out="" th="" the="" this=""><th>Exploration at Mt Remarkable aims to extend current high grade mineralisation, identify new high grade shoots on known mineralised veins and identify new mineralised veins/structures.</th></scale>	Exploration at Mt Remarkable aims to extend current high grade mineralisation, identify new high grade shoots on known mineralised veins and identify new mineralised veins/structures.