

79 ACRE MONEE FLORA MEADOWS FARM

Crete/Monee Road Monee IL 60449

For more information contact:

Mark Goodwin 1-815-741-2226 mgoodwin@bigfarms.com

Goodwin & Associates Real Estate, LLC is an AGENT of the SELLERS.





County:WillTownship:MoneeGross Land Area:79 AcresProperty Type:Agricultural

Possible Uses: Agricultural Production/Future Development

Total Investment: \$687,300.00 **Unit Price:** \$8700.00 per acre

Productivity Index (PI): 115.3

Buildings: This property is free of buildings



This 79 acre farm is gently rolling with good production with a soil PI of 115.3, The farm sits on north and south side of Crete-Monee Road. Approximately 30 acres on the north and 49 on the south. There are approximately 5350 cars passing daily.



79 Acre Monee Flora Meadows Farm

Crete/Monee Road Monee IL 60449

www.bigfarms.com

LISTING DETAILS

GENERAL INFORMATION

Listing Name: 79 Acre Monee Flora Meadows Farm

Tax ID Number/APN: 21-14-23-200-007-0000 21-14-23-400-006-0000

21-14-23-400-006-0000

Possible Uses: Agriculture and Future Development

AREA & LOCATION

School District: Crete Monee Community Unit School District 201-U

Location Description: This 79 acre farm is located north and south of Crete-Monee road 2.5 miles east of Downtown

Monee and 35 miles south of Downtown Chicago. The farm is also located 2.5 miles north of the

Boundary Agreement with the future Peotone Airport.

Site Description: The 79 acre parcel is gently rolling land with a soil PI of 115.3.

Side of Street: This farm is located on both the north and south side of Crete Monee Road.

Highway Access: The I-57 Interchange is 4 miles to the west. Manhattan Road and Governor's Highway are also

nearby.

Road Type: The road is asphalt black top construction.

Property Visibility: The property has frontage along Crete-Monee road with approximately 5300 cars passing daily.

Largest Nearby Street: This 79 acre farm is located on Crete-Monee Road. Governor's Highway is 3 miles to the east.

The Metra Electric line is located in University Park, which is 2.0 miles to the north. Residents can

also take the Pace Bus 360 route to the Metra station.

LAND RELATED

Lot Frontage (Feet): The north section of the 79 acre farm has 1304 feet of Crete-Monee frontage and the south section

has 1578 feet of frontage.

Tillable Acres: This farm's 79 acres is mostly tillable.

Lot Depth: The north section is 945 feet from south to north and the south section is 1288 feet north to south.

Buildings: There are no buildings on the property.

Flood Plain or Wetlands: There is a small section, .69 acres on the far north end of the parcel that has FEMA AE flood zone.

See the wetland and FEMA Report for further information.

Topography: This 79 acre parcel is gently rolling. Greater detail can be found on the Topography, Contours and

Hillshade maps in the brochure.

Soil Type: Beecher Silt Loam (298B)

Ashkum Silty Clay Loam (232A) Markham Silt Loam (531C2)

Available Utilities: Utilities are available

FINANCIALS

Finance Data Year: 2019 taxes paid in 2020

Real Estate Taxes: 21-14-23-200-007-0000 \$785.20 21-14-23-400-006-0000 \$904.34

21-14-23-400-002-0000 \$574.40

For a total of \$2263.94 or \$28.66 per acre.

Investment Amount: The total investment for this property is \$687,300.00 or \$8700.00 per acre.

LOCATION

Address: Crete-Monee Road

Monee, IL 60339

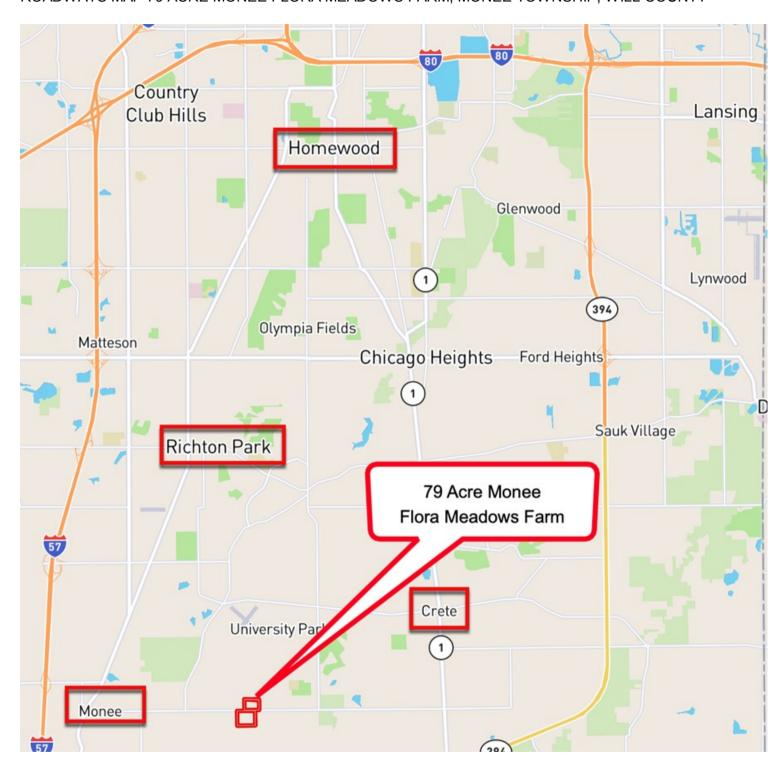


County: Will County





ROADWAYS MAP 79 ACRE MONEE FLORA MEADOWS FARM, MONEE TOWNSHIP, WILL COUNTY







AREA MAP 79 ACRE MONEE FLORA MEADOWS FARM, MONEE TOWNSHIP, WILL COUNTY







AERIAL MAP 79 ACRE MONEE FLORA MEADOWS FARM, MONEE TOWNSHIP, WILL COUNTY

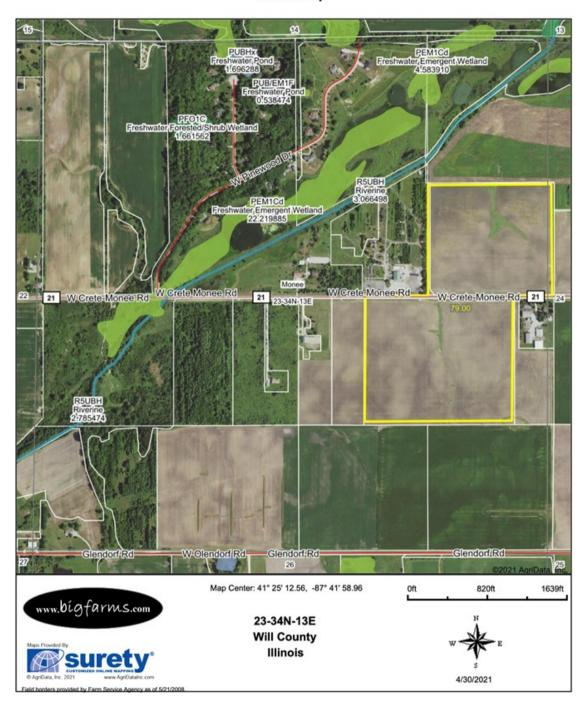






FSA MAP 79 ACRE MONEE FLORA MEADOWS FARM, MONEE TOWNSHIP, WILL COUNTY

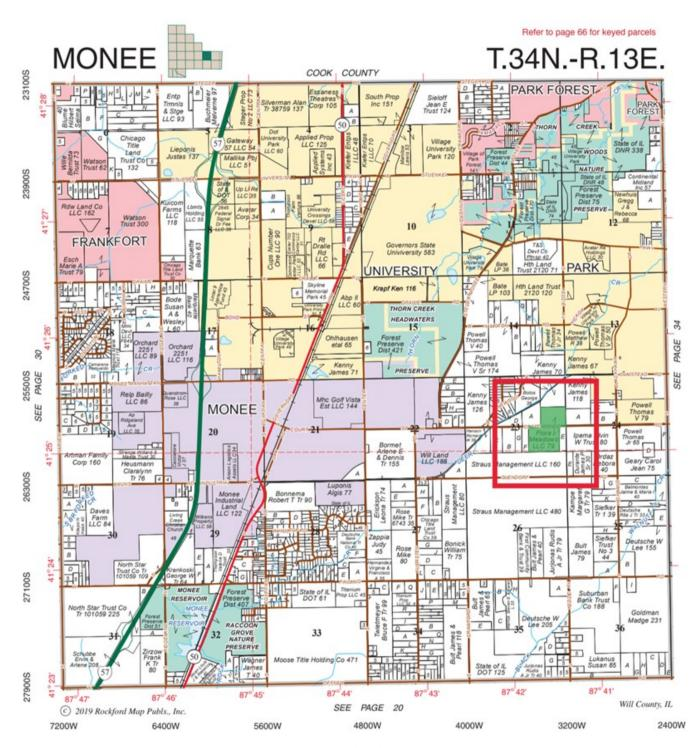
Aerial Map







PLAT MAP 79 ACRE MONEE FLORA MEADOWS FARM, MONEE TOWNSHIP, WILL COUNTY



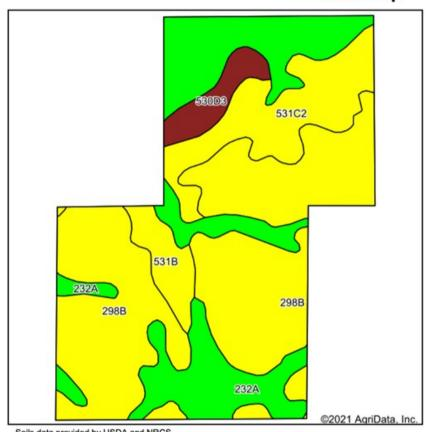
Plat Map reprinted with permission of Rockford Map Publishers, Inc.

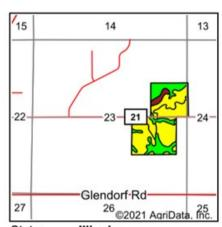




SOIL MAP 79 ACRE MONEE FLORA MEADOWS FARM, MONEE TOWNSHIP, WILL COUNTY

Soils Map





State: Illinois
County: Will

Location: 23-34N-13E

Township: Monee Acres: 79

Date: 4/30/2021







OUIIO	Gata	pio	VIGE	u by	00	חטי	and	14116	,0.
	_					_			

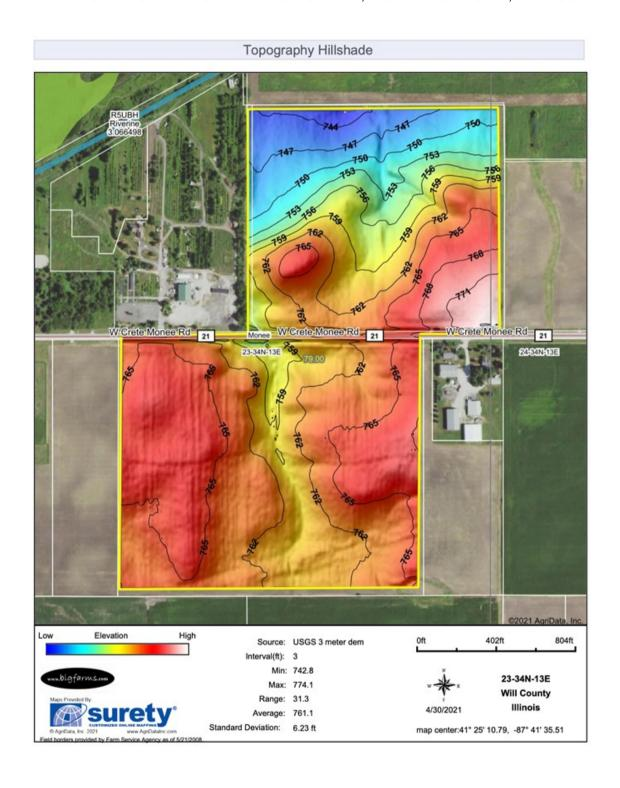
Area Symbol: IL197, Soil Area Version: 15									
Code	Soil Description		Percent of field	II. State Productivity Index Legend	Corn Bu/A	Soybeans Bu/A	Crop productivity index for optimum management		
**298B	Beecher silt loam, 2 to 4 percent slopes		50.3%		**150	**50	**113		
232A	Ashkum silty clay loam, 0 to 2 percent slopes		27.1%		170	56	127		
**531C2	Markham silt loam, 4 to 6 percent slopes, eroded	11.20	14.2%		**147	**48	**108		
**531B	Markham silt loam, 2 to 4 percent slopes	3.53	4.5%		**153	**50	**113		
**530D3	Ozaukee silty clay loam, 6 to 12 percent slopes, severely eroded	3.12	3.9%		**129	**40	**94		
Weighted Average						50.9	115.3		

Table: Optimum Crop Productivity Ratings for Illinois Soil by K.R. Olson and J.M. Lang, Office of Research, ACES, University of Illinois at Champaign-Urbana. Version: 1/2/2012 Amended Table S2 B811





HILLSHADE MAP 79 ACRE MONEE FLORA MEADOWS FARM, MONEE TOWNSHIP, WILL COUNTY

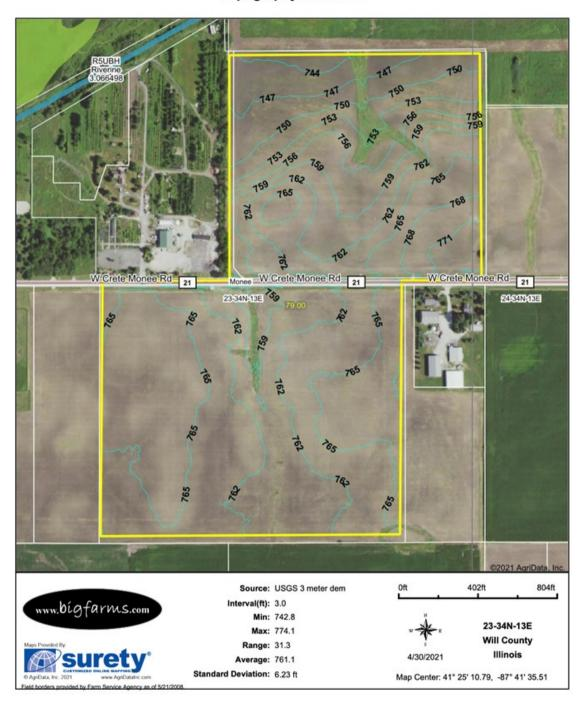






CONTOURS MAP 79 ACRE MONEE FLORA MEADOWS FARM, MONEE TOWNSHIP, WILL COUNTY

Topography Contours

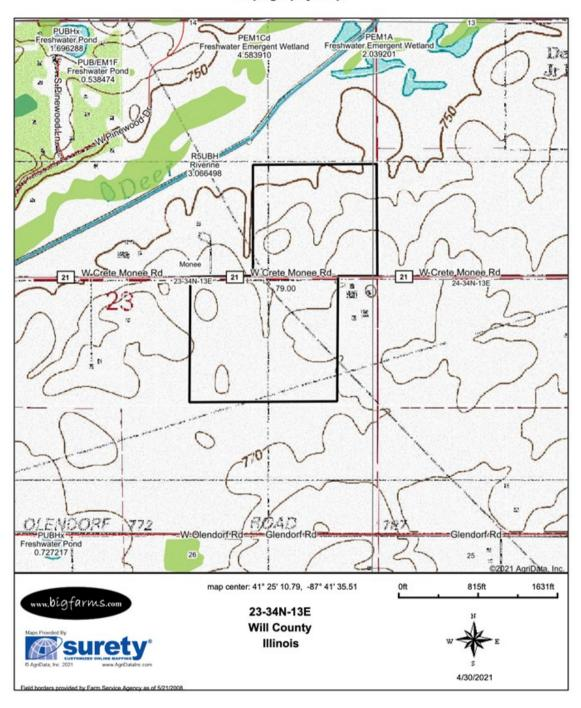






TOPOGRAPHY MAP 79 ACRE MONEE FLORA MEADOWS FARM, MONEE TOWNSHIP, WILL COUNTY

Topography Map







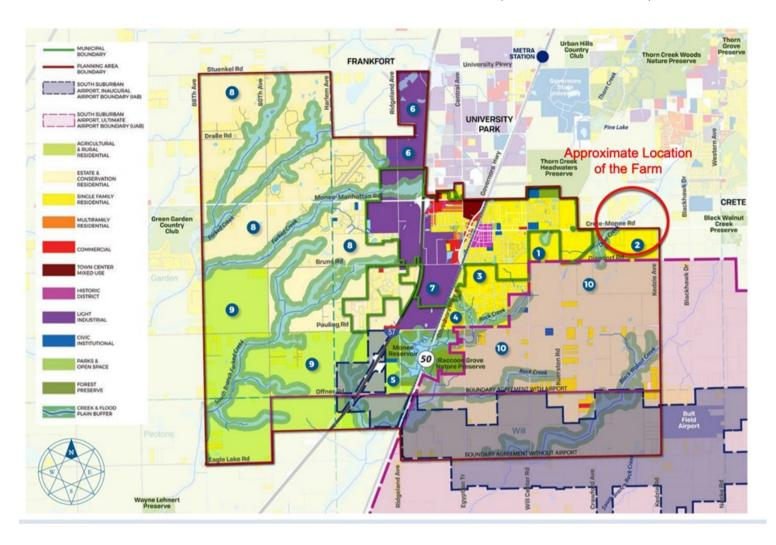
CURRENT LAND USE MAP 79 ACRE MONEE FLORA MEADOWS FARM, MONEE TOWNSHIP, WILL COUNTY

Existing Land Use Map MUNICIPAL BOUNDARY PLANNING AREA BOUNDARY UNIVERSITY PARK ThornCreek Approximate Location Headwaters Preserve of the Form SINGLE FAMILY RESIDENTIAL Garden BOUNDARY AGREEMENT WITH AIRPORT **AGRICUTLURAL** BOUNDARY AGREEMENT WITHOUT AIRPORT





FUTURE LAND USE MAP 79 ACRE MONEE FLORA MEADOWS FARM, MONEE TOWNSHIP, WILL COUNTY

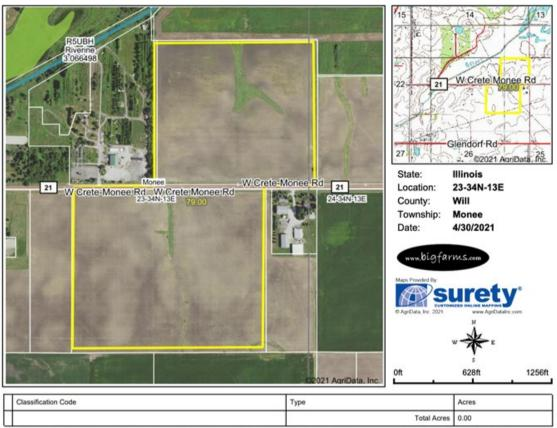






WETLAND MAP 79 ACRE MONEE FLORA MEADOWS FARM, MONEE TOWNSHIP, WILL COUNTY

Wetlands Map



Data Source: National Wetlands Inventory website. U.S. Dol, Fish and Wildlife Service, Washington, D.C. http://www.fws.gov/wetlands/

Field borders provided by Farm Service Agency as of 5/21/2008.





FEMA REPORT 79 ACRE MONEE FLORA MEADOWS FARM, MONEE TOWNSHIP, WILL COUNTY

FEMA Report W Crete Monee Rd W Crete Monee Rd Monee W Crete Monee Rd 21 21 Glendorf Rd 17197C0362G eff. 2019-02-15 17197C03660 eff. 2019-02-1 Acres: 79 County: Will Date: 4/30/2021 23-34N-13E Location: Township: Monee www.bigfarms.co W-Olendorf-Rd-Glendorf-Rd-W-Olendorf-Rd 92021 AgriData, Inc. Name Number County NFIP Participation Percent Acres WILL COUNTY 170695 Will Regular 79 100% Total 79 100% Map Change Date Percent 0 0% SubType AREA OF MINIMAL FLOOD HAZARD Outside 500-year Floodplain 78.31 99.1% AE 100-year Floodplain 0.69 0.9% Total 79.00 100% Effective Date 17197C0362G 2/15/2019 79 100% Total 79 100%

Flood related information provided by FEMA





MARK GOODWIN PROFESSIONAL BIOGRAPHY

Goodwin & Associates Real Estate, LLC is an experienced Illinois land brokerage firm located in Shorewood, Illinois. We specialize in vacant land sales including farmland and commercial/residential development land. Managing Illinois Land Broker and owner, Mark Goodwin, has extensive background in both agriculture and Real Estate, which provides him the knowledge to effectively negotiate and close transactions.

Since 1996, Mark Goodwin has successfully provided brokerage services to landowners throughout the Midwest earning him the title of Accredited Land Consultant, (ALC) designated by the Realtors Land Institute. Throughout his life experiences Mark has acquired a unique background of understanding both the agricultural side of land sales as well as the development side and has made numerous valuable contacts with land owners, brokers and developers. Mark was awarded Illinois Land Broker of the Year in 2011 by the Illinois RLI Chapter.



AGENCY DISCLOSURE

Goodwin & Associates Real Estate, LLC has previously entered into an agreement with a client to provide certain real estate Illinois brokerage services through a Broker Associate who acts as that client's designated agent. As a result, **Broker Associate will not be acting as your agent but as agent of the seller**.

DISCLAIMER

These materials were prepared by Goodwin & Associates Real Estate, LLC, and contain selected information pertaining to the Property, and do not purport to be all-inclusive or to contain all of the information which prospective investors or users may desire. Additional information and an opportunity to inspect the Property will be made available upon request. Neither the Owner nor Goodwin & Associates Real Estate, LLC, nor any of their respective directors, officers, employees, shareholders or affiliates have made any representation or warranty, express or implied, as to the accuracy or completeness of this Presentation of any of its contents, and no legal commitment or obligation shall arise by reason of the Presentation or its contents. While we obtained the information above from sources we believe to be reliable, we have not verified the occupancy and make no guaranty, warranty or representation about it. It is submitted subject to the possibility of errors, corrections, change of price, or withdrawal without notice. If we have included projections, opinions, assumptions, or estimates they are for the purpose of example only, and may not represent current or future performance of the property. You, your tax, and legal advisers should conduct your own investigations of the property and the transaction.

